U.S. Fish & Wildlife Service

2012 Annual Report

Migratory Bird Conservation Commission



On the Cover: Wood Duck Drake. $Painting\ by\ Joseph\ Hautman\ for\ the\ 2012–2013\ Federal\ Duck\ Stamp.$

Inside illustrations: Bob Hines

Table of Contents

The Service's Legacy of Conserving Migratory Waterfowl Habitat / 2

The Migratory Bird Conservation Commission / 3

The Migratory Bird Conservation Fund (MBCF) / 4

MBCF Approvals for Fiscal Year 2012 / 5

MBCF Land Acquisitions for Fiscal Year 2012 / 6

National Wildlife Refuge System: Boundary Addition Approvals and Disposals for Fiscal Year 2012 / 9

Boundary Addition Approvals and Maps / 10

Disposal / 18

National Migratory Bird Refuge Areas and Waterfowl Production Areas / 20

Notes on Tables 1 and 2/20

National Migratory Bird Refuge Areas Map / 21

Table 1. National Migratory Bird Refuges / 22

Wetland Management Districts Map / 31

Table 2. Waterfowl Production Areas by State / 32

North American Wetlands Conservation Fund:

MBCC Approvals for Fiscal Year 2012 / 38

Table 3. U.S. Wetlands Conservation Standard Grants Proposals / 39


Table 4. U.S. Wetlands Conservation Small Grant Proposals / 40

Table 5. Canadian Wetlands Conservation Proposals / 41

Table 6. Mexican Wetlands Conservation Proposals / 41

MBCC Membership Chart / 42

The Service's Legacy of Conserving Migratory Waterfowl Habitat



For more than 80 years, the Federal Duck Stamp Program and Migratory Bird Conservation Program have helped secure key habitats to sustain migratory bird populations. They protect wetlands, help dissipate storm runoff, purify water supplies, and store flood water. As we look forward to the future conservation of these critical resources, we can find inspiration in these programs' extraordinary history of success.

t the turn of the 20th century, overeager hunters and the commercial demand for meat and feathers had decimated waterfowl populations. At the same time, periodic droughts caused wetlands and other valuable waterfowl habitat to disappear. In the late 1920s, conservationists, hunters, and government officials worked together to create the Migratory Bird Conservation Act, which Congress passed in 1929. This landmark legislation authorized the Federal government to acquire and permanently protect wetlands for waterfowl. It also created the Migratory Bird Conservation Commission—composed of Federal and State officials-to consider and approve proposals for land acquisition.

Although the Act gave the government authority to create migratory bird refuges, it did not provide a permanent source of acquisition funding. This problem was addressed in the 1930s when President Franklin D. Roosevelt appointed Jav N. "Ding" Darling, a nationally known wildlife conservationist and political cartoonist, to serve as the Chief of the Bureau of Biological Survey. Darling was instrumental in the creation of a stamp, to be purchased by all waterfowl hunters, that would generate funds to pay for the acquisition of waterfowl habitat. In 1934, Congress passed the Migratory Bird Hunting and Conservation Stamp Act, which required all hunters older than 16 to purchase and possess a Federal Duck Stamp while hunting waterfowl. Revenues from Duck Stamp sales are

now deposited in the Migratory Bird Conservation Fund. The fund also includes import duties collected on arms and ammunition, receipts from permits for rights-of-way across refuge lands, and any appropriations from the Wetlands Loan Act, which Congress authorized in 1961 as an advance of funds against future revenues from sale of Duck Stamps.

Since 1934, the Service has spent more than \$1 billion Migratory Bird Conservation Fund dollars to permanently protect more than five million acres of important waterfowl habitat—including nearly three million acres of waterfowl production areas in the U.S. Prairie Pothole Region. In 2012 alone, the Service used approximately \$55.5 million in funds from the Migratory Bird Conservation Fund to purchase, lease, or protect via easement more than 13,000 acres of waterfowl habitat at migratory bird refuges and close to 50,000 acres in the Prairie Pothole Region.

Today as in the past, the Federal Duck Stamp Program and Migratory Bird Conservation Program depend on the support of people who understand and connect with our natural world—people who understand the importance of our wildlife resources and take action. What can you do? Buy a Federal Duck Stamp. Tell people how important Federal Duck Stamps are to ensuring healthy populations of all migratory birds and other wildlife. For more information, visit our Federal Duck Stamp Web site < www.fws.gov/ duckstamps/> or our Division of Realty Web site < www.fws.gov/ refuges/realty>.

The Migratory Bird Conservation Commission

Section 2 of the Migratory Bird Conservation Act of 1929 established the Migratory Bird Conservation Commission. It reads as follows:

Section 2, as amended. A Commission to be known as the Migratory Bird Conservation Commission, consisting of the Secretary of the Interior, as Chairman; the Administrator of the Environmental Protection Agency; the Secretary of Agriculture; two Members of the Senate, to be selected by the President of the Senate; and two Members of the House of Representatives, to be selected by the Speaker, is created and authorized to consider and pass upon any area of land, water, or land and water that may be recommended by the Secretary of the Interior for purchase or rental under this Act, and to fix the price or prices at which such area may be purchased or rented; and no purchase or rental shall be made of any such area until it has been duly approved for purchase or rental by said Commission.

Any Member of the House of Representatives, who is a member of Congress, if reelected to the succeeding Congress, may serve on the Commission notwithstanding the expiration of a Congress. Any vacancy on the Commission shall be filled in the same manner as the original appointment. The ranking officer of the branch or department of a State to which is committed the administration of its game laws, or his authorized representative, shall be a member ex officio of said Commission for the purpose of considering and voting on all questions relating to the acquisition, under said sections, of areas in his State. For purposes of said sections, the purchase or rental of any area of land, water, or land and water includes the purchase or rental of any interest in any such area of land, water, or land and water.

Additional Act

In 1989, the Commission acquired the additional responsibility of approving project funding under the North American Wetlands Conservation Act. This Act provides Federal funding to encourage partnerships to protect, enhance, restore, and manage wetlands and other habitats for migratory birds and other fish and wildlife. The North American Wetlands Conservation Council, which was created by the legislation, submits project recommendations to the Commission for funding approval.

2012 Membership

Hon. Kenneth L. Salazar Secretary of the Interior, Chairman

Hon. Tom Vilsack Secretary of Agriculture

Hon. Lisa P. Jackson Administrator, Environmental Protection Agency

Hon. Thad Cochran Senator from Mississippi

Hon. Mark Pryor Senator from Arkansas

Hon. John D. Dingell Representative from Michigan

Hon. Robert J. Wittman Representative from Virginia

A Eric Alvarez


Secretary to the Commission
Telephone: 703/358 1716

The Migratory Bird Conservation Fund

The Migratory Bird Hunting and Conservation Stamp Act of March 18, 1934 (Duck Stamp Act) created the Migratory Bird Conservation Fund (MBCF) to provide the Department of the Interior with monies to acquire migratory bird habitat.

There are three major sources of funds deposited into the MBCF account. The most well-known source is the revenue received from the sale of Migratory Bird Hunting and Conservation Stamps, commonly known as Duck Stamps, as provided for under the Duck Stamp Act. The other two major sources include appropriations authorized by the Wetlands Loan Act of October 4, 1961, as amended, and import duties collected on arms and ammunition, as provided for under the Emergency

The MBCF finances two Service land acquisition programs which are administered by the Division of Realty. The first program acquires waterfowl habitat in major migratory bird conservation areas under the authority of the Migratory Bird Conservation Act of 1929. The second program acquires small natural wetlands, grasslands, and interests, known as Waterfowl Production Areas, under the authority of the Duck Stamp Act. Waterfowl Production Areas are located primarily in the Prairie Pothole Region of the upper Midwest of the United States.



A total of \$55,500,550 was available for obligation from the MBCF during fiscal year 2012. Disbursements for all MBCF land acquisition functions during the fiscal year totaled \$59,108,041, which included \$3,607,491 in disbursements from prior year obligations. The disbursement total includes \$24,078,530 for the acquisition of land and interests in land totaling 13,474 acres at major migratory bird conservation areas, and \$33,255,788 for land and interests in land totaling 48,922 acres at Waterfowl Production Areas. Printing expenses for the Federal Duck Stamp and other support costs make up the remaining \$1,773,723.

Migratory Bird Conservation Fund (MBCF) Approvals for Fiscal Year 2012

Area Approvals: Boundary Additions			
A	State	$Approval \ Date$	4
Area Chickasaw NWR	Tennessee	03/07/12	Acres
Red Rock Lakes NWR			2,552
	Montana	09/12/12	12,352
San Bernard NWR	Texas	09/12/12	1,441
Trinity River NWR	Texas	06/06/12	88
Trinity River NWR	Texas	09/12/12	200
Total			16,633
Price Approvals			
Area	State	$Approval \ Date$	Acres
Blackwater NWR	Maryland	03/07/12	112
Cache River NWR	Arkansas	03/07/12	165
Chickasaw NWR	Tennessee	03/07/12	357
Grasslands WMA	California	03/07/12	275
Montezuma NWR	New York	09/12/12	625
Red Rock Lakes NWR	Montana	09/12/12	6,644
San Bernard NWR	Texas	09/12/12	1,441
Trinity River NWR	Texas	06/06/12	88
Trinity River NWR	Texas	09/12/12	200
Tualatin River NWR	Oregon	09/12/12	24
Tulare Basin WMA	California	03/07/12	508
Tulare Basin WMA	California	09/12/12	164
Umbagog NWR	New Hampshire	03/07/12	4,532
Waccamaw NWR	South Carolina	09/12/12	1,543
Total			16,677
Price Re-Approvals			
Area	State	$Approval \ Date$	Acres
Dahomey NWR	Mississippi	03/07/12	260
Lacassine NWR	Louisiana	06/06/12	640
Panther Swamp NWR	Mississippi	06/06/12	640
Total			1,540
Disposals		A 222222227	
Area	State	$Approval \ Date$	Acres
Rocky Mountain Arsenal NWR	Colorado	06/06/12	-35
Total			-35
Grand Total			34,815

MBCF Land Acquisitions for Fiscal Year 2012

Land Contracted for Purchase, Permanent Easement, or Lease $Refuge \ Acquisition \ Program$

\$3,690,000	Acres	State	Area
	1,465	Utah	Bear River MBR
\$492,000	49	West Virginia	Canaan Valley NWR
\$479,680	278	Tennessee	Chickasaw NWR
\$1,000,000	2,255	Minnesota	Glacial Ridge NWR
\$1,727,449	576	Tennessee	Lower Hatchie NWR
\$310,066	310	Louisiana	Red River NWR
\$5,895,318	4,897	Texas	San Bernard NWR
\$129,496	28	Oregon	Tualatin River NWR
\$1,700,000	2,125	New Hampshire	Umbagog NWR
\$5,117,900	1,987	Louisiana	Upper Ouachita NWR
\$20,541,909	13,969		Total
Cos	Acres	State	Area
			Permanent Easement Acquisitions
\$148,050	531	South Dakota	Dakota Grassland CA
\$570,000	273	California	Grasslands WMA
\$1,716,933	775	California	Tulare Basin WMA
\$2,434,983	1,579		Total
			Leases
Cos	Acres	State	Area
\$1,690	260	Mississippi	Dahomey NWR
\$1,512	640	Montana	Halfbreed Lake
\$25,600	640	Louisiana	Lacassine NWR
\$1,800	345	Utah	Ouray NWR*
\$19,200	640	Mississippi	Panther Swamp NWR
\$15,565	502	Mississippi	St. Catherine Creek
\$65,367	3,027		Total
	502		St. Catherine Creek

^{*} The Service renewed a 344.6-acre lease at Ouray NWR for \$1,800, but did not renew leases totaling 2,073.75 acres.


MBCF Land Acquisitions for Fiscal Year 2012

Land Contracted for Purchase, Permanent Easement, or Lease $Small\ Wetlands\ Acquisition\ Program$

Waterfowl Production Areas

Permanent Easement Acquisitions		
State	Acres	Cost
Minnesota	1,216	\$1,725,525
Montana	16,266	\$2,386,400
North Dakota	7,341	\$7,029,538
South Dakota	23,742	\$13,075,725
Total	48,565	\$24,217,188
Fee Title Acquisitions		
State	Acres	Cost
Iowa	238	\$1,453,610
Minnesota	1,735	\$3,135,075
Montana	760	\$1,559,200
North Dakota	349	\$690,129
South Dakota**	-2,876	\$278,300
Wisconsin	572	\$1,834,000
Total	778	\$8,950,314
Leases		
State	Acres	Cost
Montana	1,560	\$4,203
Total	1,560	\$4,203
Small Wetlands Acquisition Program Net Total	50,903	33,171,705
Grand Total	67,404	\$56,213,964

^{**} The Service purchased 314 fee acres of WPA lands for \$278,300 in South Dakota. However, the Service also exchanged previously acquired WPA lands in the State for other lands to consolidate land holdings, improve land management efficiency, and eliminate confusion for the visiting public.



New Boundary & Disposal Approvals

Following are the National Wildlife Refuge System approvals for Fiscal Year 2012.

Boundary Addition Approvals

Chickasaw National Wildlife Refuge

Lauderdale County, Tennessee

Red Rock Lakes National Wildlife Refuge

Beaverhead County, Montana

San Bernard National Wildlife Refuge

Brazoria County, Texas

Trinity River National Wildlife Refuge

Liberty County, Texas

Disposals

Rocky Mountain Arsenal National Wildlife Refuge

Adams County and the City and County of Denver, Colorado

Boundary Addition Approval

Chickasaw National Wildlife Refuge

Lauderdale County, Tennessee

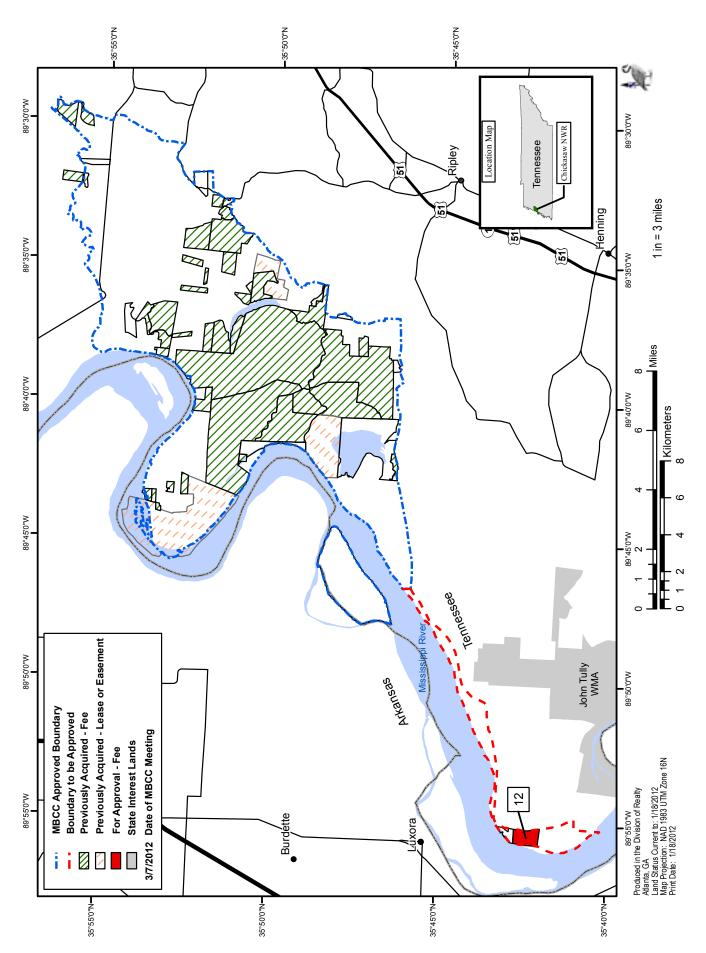
On March 7, 2012, the Migratory Bird Conservation Commission granted boundary approval for 2,552 acres at Chickasaw National Wildlife Refuge, and price approval for the fee title acquisition of 357 acres.

Chickasaw NWR is 45 miles north of Memphis, Tennessee, in the Mississippi Alluvial Valley. It is a key conservation area for a variety of migratory birds. Among them, the waterfowl species that most benefit are wood duck, mallard, gadwall, American wigeon, green-and blue-winged teal, and mottled duck.

The boundary addition and tract approved for acquisition lie along the Mississippi River and extend south, creating a narrow wildlife corridor between Chickasaw NWR and Lower Hatchie NWR. The corridor also includes the State's John M. Tully Wildlife Management Area and Fort Pillow State Park. The Service plans to manage the fee tract for compatible wildlife-dependent recreation such as hunting, wildlife observation, and environmental education.



${\bf Boundary\ Addition\ Approval\ } Chickasaw\ National\ Wildlife\ Refuge$



Boundary Addition Approval

Red Rock Lakes National Wildlife Refuge

Beaverhead County, Montana

On September 12, 2012, the Migratory Bird Conservation Commission granted boundary approval for 12,352 acres at Red Rock Lakes National Wildlife Refuge, and price approval for the fee title acquisition of 810 acres and the lease of 5,834 acres.

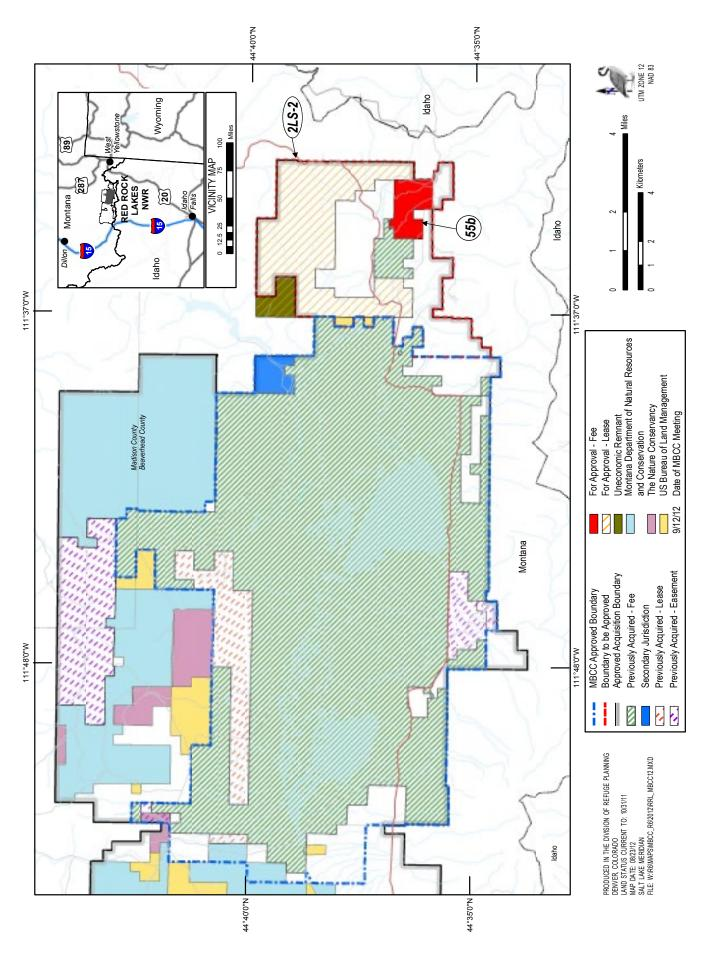
Red Rock Lakes NWR is located approximately 60 miles southeast of Dillon, Montana. The Lower Red Rock Lake area of the Refuge supports one of the highest densities of breeding lesser scaup on the continent. The Refuge and Centennial Valley support

the highest density of breeding trumpeter swans in the tri-state flock (Idaho, Montana, Wyoming). Swans in the Refuge and Centennial Valley produce more cygnets than any other single area in the western United States.

The approved acquisition includes very important water rights that will help ensure future water supplies for the existing Red Rock Lakes wetland complex. The Service plans to manage the fee tract for compatible wildlifedependent recreation.



Boundary Addition Approval $Red\ Rock\ Lakes\ National\ Wildlife\ Refuge$



Boundary Addition Approval

San Bernard National Wildlife Refuge

Brazoria County, Texas

On September 12, 2012, the Migratory Bird Conservation Commission granted boundary and price approval for the fee title acquisition of 1,441 acres at the Austin's Woods Unit of the San Bernard National Wildlife Refuge.

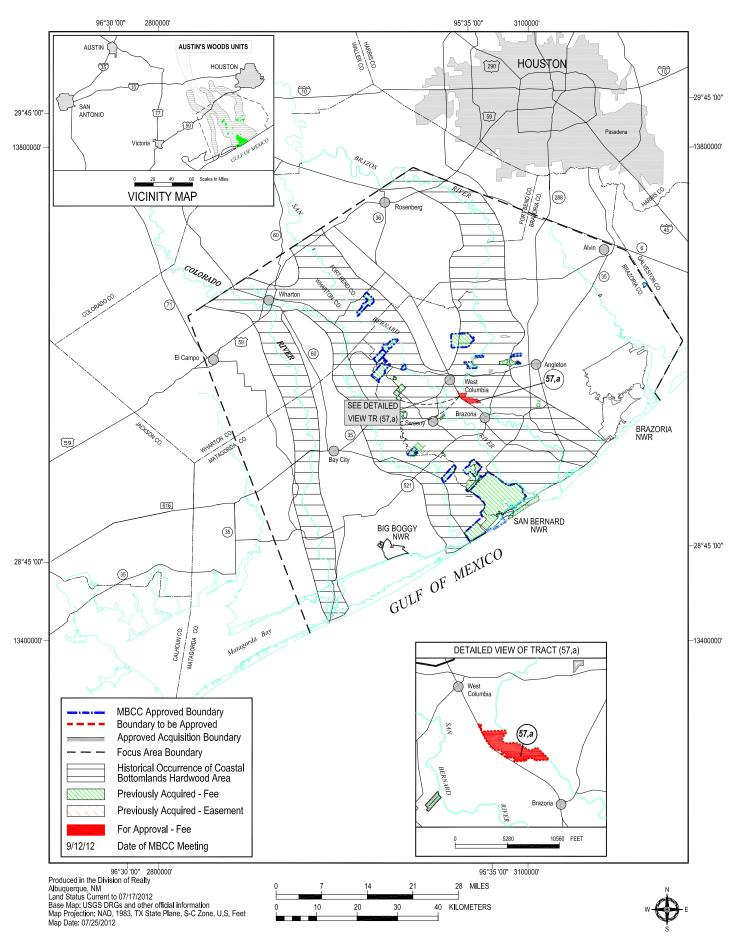
The Austin's Woods Unit is located 50 miles south of Houston, Texas. It is a productive and valuable wetland complex that provides habitat for migrating, wintering, and resident waterfowl, wading birds, neo-tropical migratory birds, and other wetland-dependent wildlife species. Thousands

of waterfowl winter in the area, including mottled ducks, mallards, northern pintails, gadwalls, widgeons, northern shovelers, blue- and greenwinged teal, black-bellied whistling ducks, and ruddy ducks.

The acquired tract abuts the Brazos River for several miles and contains a mix of fresh water marsh, wetland forest, and grasslands. The Service will manage the land as habitat for waterfowl, wading birds, neo-tropical migrants, and other wildlife, as well as for compatible public use such as hunting, fishing, bird watching, photography, and canoeing.



Boundary Addition Approval $San\ Bernard\ National\ Wildlife\ Refuge$



Boundary Addition Approval

Trinity River National Wildlife Refuge

Liberty County, Texas

During Fiscal Year 2012, the Migratory Bird Conservation Commission granted boundary and price approval for the fee title acquisition of 287.5 acres at Trinity River National Wildlife Refuge. This included Commission boundary and price approvals of 87.5 acres in June, and 200 acres in September.

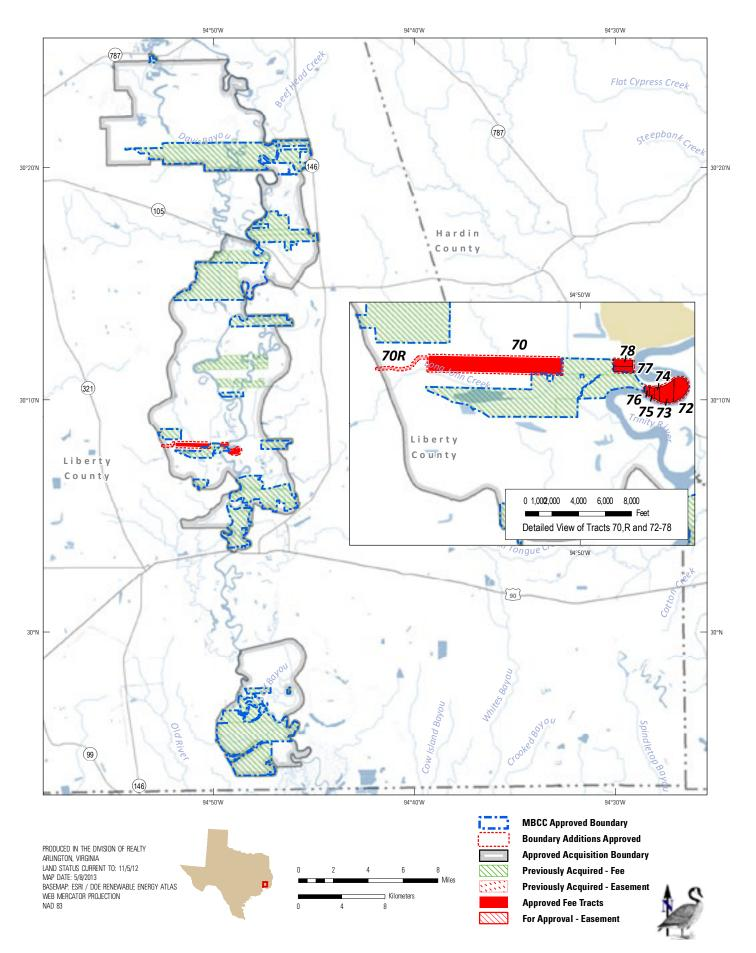
Trinity River NWR is located 45 miles northeast of Houston in Liberty County, Texas. The Refuge protects important remnant bottomland hardwood and associated habitats for migrating, wintering, and breeding waterfowl, including wood duck,

mallard, gadwall, American widgeon, green- and blue-winged teal, and mottled duck. Mature cavity trees provide important nesting habitat for wood ducks and black-bellied whistling ducks.

The 287.5 acres approved for acquisition contain flood-prone bottomland hardwood habitat. The Service will manage the tracts to protect important waterfowl habitat in the Trinity River floodplain. The Service will also offer compatible public use such as hunting, wildlife observation, environmental education, and interpretation.



${\color{red} \textbf{Boundary Addition Approval } Trinity \ River \ National \ Wildlife \ Refuge} \\$



Disposals

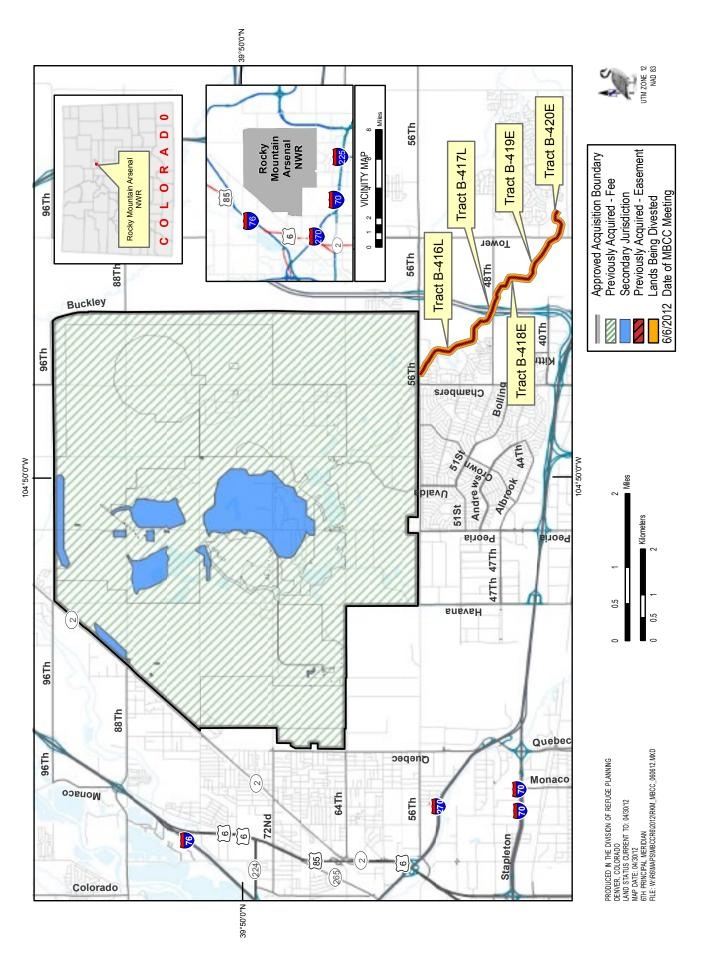
Rocky Mountain Arsenal National Wildlife Refuge

Adams County and the City and County of Denver, Colorado

At its June 6, 2012, meeting, the Migratory Bird Conservation Commission approved the disposal of a 35-acre easement on an abandoned water canal at Rocky Mountain Arsenal National Wildlife Refuge. The abandoned portion is the Derby lateral of the High Line Canal, which, in the past, transported non-potable water to the Refuge. The canal is entirely manmade, so the Commission's action did not dispose of a natural waterway.

Rocky Mountain Arsenal NWR is in the northeast portion of the Denver metropolitan area. It lies within and adjacent to the cities of Denver and Montbello. Years of drought triggered major reductions in water deliveries to the Refuge through the Derby lateral. By the Spring of 2004, such deliveries were no longer feasible, and soon after, the Refuge entered into a non-potable water lease agreement through which it receives recycled water from Denver. That lease agreement ended the Refuge's need for the Derby lateral.

By disposing of its easement interest in the Derby lateral, the Service allows the three fee owners to widen a road, and improve storm drains. The Refuge Administration Act (16 U.S.C. 668dd (a)(5)) allows the sale of refuge lands with the approval of the Migratory Bird Conservation Commission. The Act requires that surplus refuge property be sold for not less than appraised fair market value. It also requires that aggregate proceeds from the sale go into the Migratory Bird Conservation Fund.




National Migratory Bird Refuges & Waterfowl Production Areas

The information contained in this report includes those acquisitions and dispositions of land and interests therein that are purchased with Migratory Bird Conservation Fund monies or acquired under the authority of the Migratory Bird Conservation Act. It also includes other migratory bird areas such as those that are transferred to the Fish and Wildlife Service under the authority of Public Law 80-537 to carry out a migratory bird management program.

Notes on Tables 1 and 2

In an ongoing effort to improve data quality, the figures in Tables 1 and 2 may show minor changes from previous annual reports. Lands in which the Service previously acquired a less-than-fee interest (leases and easements) may be purchased in fee during the year, and the number of easement or lease acres will show a decrease, and the number of purchased acres will show an increase. The acreage appearing in the Approvals section of this report will not appear in Tables 1 or 2 until after the Service acquires the tracts and expends the funds. Also, a newly approved refuge will not appear on Table 1 until the Service acquires the tract(s).

For information on all lands and interests under U.S. Fish and Wildlife Service control, refer to the Annual Report of Lands Under Control of the U.S. Fish and Wildlife Service. This report is available from the U.S. Fish and Wildlife Service, Division of Realty at <www.fws.gov/refuges/realty>, or by calling 703/358 1713.



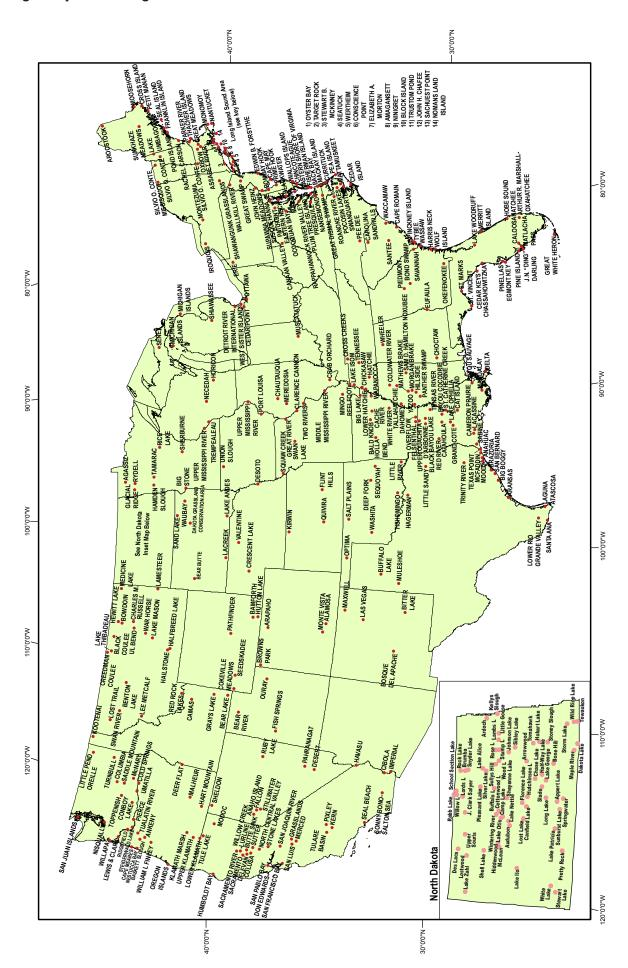


Table 1. National Migratory Bird Refuges

State and Unit							МВ	AT END OF FISCA			
		Purc	chased	Easeme	nt or Lease	Purc	hased		ent or Lease	All Other	Total
	Ī	Acres	Cost	Acres	Cost	Acres	Cost	Acres	Cost	Acres	Acres
Alabama											
Choctaw		0.00	\$0.00	0.00	\$0.00	0.00	\$0.00	0.00	\$0.00	4,218.00	4,218.00
Eufaula	(1)	0.00	\$0.00	0.00	\$0.00	0.00	\$0.00	0.00	\$0.00	7,953.19	7,953.19
FSA Interest AL	***	0.00	\$0.00	0.00	\$0.00	0.00	\$0.00	0.00	\$0.00	842.64	842.64
Wheeler		0.00	\$0.00	0.00	\$0.00	0.00	\$0.00	0.00	\$0.00	34,430.66	34,430.66
State Total	3	0.00	\$0.00	0.00	\$0.00	0.00	\$0.00	0.00	\$0.00	47,444.49	47,444.49
Arizona											
Cibola	(2)	0.00	\$0.00	0.00	\$0.00	0.00	\$0.00	0.00	\$0.00	13,199.34	13,199.34
Havasu	(2)	0.00	\$0.00	0.00	\$0.00	0.00	\$0.00	0.00	\$0.00	30,279.82	30,279.82
Imperial	(2)	0.00	\$0.00	0.00	\$0.00	0.00	\$0.00	0.00	\$0.00	17,809.76	17,809.76
State Total	3	0.00	\$0.00	0.00	\$0.00	0.00	\$0.00	0.00	\$0.00	61,288.92	61,288.92
Arkansas											
Bald Knob		0.00	\$0.00	0.00	\$0.00	4,748.40	\$3,427,000.00	0.00	\$0.00	10,273.95	15,022.35
Big Lake		0.00	\$0.00	0.00	\$0.00	562.91	\$31,854.69	0.25	\$3.00	10,483.79	11,046.95
Cache River		0.00	\$0.00	0.00	\$0.00	49,150.98	\$48,351,291.92	0.00	\$0.00	17,678.51	66,829.49
Felsenthal		0.00	\$0.00	0.00	\$0.00	0.00	\$0.00	0.00	\$0.00	64,902.14	64,902.14
FSA Interest AR	***	0.00	\$0.00	0.00	\$0.00	0.00	\$0.00	0.00	\$0.00	3,461.90	3,461.90
Holla Bend		0.00	\$0.00	0.00	\$0.00	690.45	\$336,903.00	0.00	\$5,175.00	5,608.58	6,299.03
Overflow		0.00	\$0.00	0.00	\$0.00	13,416.75	\$10,943,020.50	9.60	\$0.00	0.00	13,426.35
Wapanocca		0.00	\$0.00	0.00	\$0.00	5,629.25	\$1,528,416.00	0.00	\$0.00	0.00	5,629.25
White River		0.00	\$0.00	0.00	\$0.00	10,684.67	\$5,923,070.37	413.22	\$22.00	150,071.20	161,169.09
State Total	8	0.00	\$0.00	0.00	\$0.00	84,883.41	\$70,541,556.48	423.07	\$5,200.00	262,480.07	347,786.55
California	_		73.33		7333	3,000	411,011,000110		45,255		,
Butte Sink		0.00	\$0.00	0.00	\$0.00	514.98	\$1,650,700.00	10,310.64	\$12,816,903.00	217.88	11,043.50
Cibola	(3)*	0.00	\$0.00	0.00	\$0.00	0.00	\$0.00	0.00	\$0.00	5,245.33	5,245.33
Colusa	(0)	0.00	\$0.00	0.00	\$0.00	2,384.74	\$107,313.30	0.00	\$0.00	1,655.24	4,039.98
Delevan		0.00	\$0.00	0.00	\$0.00	5,796.54	\$2,345,739.00	0.00	\$175,000.00	0.00	5,796.54
Don Edwards San Fran. Bay		0.00	\$0.00	0.00	\$0.00	0.00	\$0.00	0.00	\$0.00	29,416.57	29,416.57
FSA Interest CA	***	0.00	\$0.00	0.00	\$0.00	0.00	\$0.00	0.00	\$0.00	6,673.24	6,673.24
Grasslands		0.00	\$0.00	272.70	\$570,000.00	6,442.28	\$9,158,896.00	73,112.80	\$40,794,459.00	13,176.17	92,731.25
Havasu	(3)*	0.00	\$0.00	0.00	\$0.00	0.00	\$0.00	0.00	\$0.00	7,235.34	7,235.34
Humboldt Bay	(0)	0.00	\$0.00	0.00	\$0.00	2,884.34	\$6,492,650.00	0.00	\$0.00	667.55	3,551.89
Imperial	(3)*	0.00	\$0.00	0.00	\$0.00	0.00	\$0.00	0.00	\$0.00	8,198.19	8,198.19
Kern	(0)	0.00	\$0.00	0.00	\$0.00	10,543.86	\$579,912.00	0.00	\$0.00	705.31	11,249.17
Lower Klamath	(4)	0.00	\$0.00	0.00	\$0.00	4,530.53	\$3,390,123.00	0.00	\$0.00	39,764.02	44,294.55
Merced	` '	0.00	\$0.00	0.00	\$0.00	3,803.82	\$2,180,000.00	0.00	\$0.00	1.76	3,805.58
Modoc		0.00	\$0.00	0.00	\$0.00	5,359.58	\$1,077,634.19	0.00	\$0.00	1,711.65	7,071.23
North Central Valley		0.00	\$0.00	0.00	\$0.00	1,033.28	\$4,445,531.00	9,446.32		7,365.52	17,845.12
Pixley		0.00	\$0.00	0.00	\$0.00	0.00	\$0.00	0.00		7,156.66	7,156.66
Sacramento		0.00	\$0.00	0.00	\$0.00	10,775.61	\$150,498.00	0.00	\$0.00	43.39	10,819.00
Sacramento River		0.00	\$0.00	0.00	\$0.00	126.40	\$145,000.00	0.00		11,495.69	11,622.09
San Joaquin River		0.00	\$0.00	0.00	\$0.00	1,239.18	\$7,030,819.00	0.00		9,461.71	10,700.89
San Luis		0.00	\$0.00	0.00	\$0.00	7,422.41	\$2,171,055.00	703.00	\$2,284,000.00	10,337.00	18,462.41
San Pablo Bay		0.00	\$0.00	0.00	\$0.00	248.00	\$243,400.00	0.00	\$0.00	16,251.72	16,499.72
Seal Beach		0.00	\$0.00	0.00	\$0.00	0.00	\$0.00	0.00		910.71	910.71
Sonny Bono Salton Sea		0.00	\$0.00	0.00	\$0.00	9,342.14	\$294,461.80	637.00		27,679.73	37,658.87
Stone Lakes		0.00	\$0.00	0.00	\$0.00	214.61	\$1,240,000.00	138.56		6,058.90	6,412.07
Sutter		0.00	\$0.00	0.00	\$0.00	2,590.16	\$291,281.80	0.00		0.00	2,590.16
Tulare Basin		0.00	\$0.00	774.60	\$1,716,933.00	0.00	\$0.00	3,437.60	\$6,411,518.00	89.44	3,527.04
Tule Lake		0.00	\$0.00	0.00	\$0.00	0.00	\$0.00	0.00	\$0.00	39,116.58	39,116.58
Willow Creek-Lurline		0.00	\$0.00	0.00	\$0.00	0.00	\$0.00	5,786.70		77.41	5,864.11
State Total	24	0.00	\$0.00	1,047.30	\$2,286,933.00	75,252.46	\$42,995,014.09	103,572.62		250,712.71	429,537.79
Colorado											
Alamosa		0.00	\$0.00	0.00	\$0.00	10,904.78	\$2,377,463.16	0.00	\$24,035.90	1,121.59	12,026.37
Arapaho		0.00	\$0.00	0.00	\$0.00	17,811.33	\$4,798,286.00	23.23		7,686.84	25,521.40
Browns Park		0.00	\$0.00	0.00	\$0.00	5,275.63	\$614,976.00	0.00		6,874.25	12,149.88
FSA Interest CO	***	0.00	\$0.00	0.00	\$0.00	0.00	\$0.00	0.00	\$0.00	1,206.64	1,206.64
Monte Vista		0.00	\$0.00	0.00	\$0.00	13,950.66	\$2,241,750.00	0.00	\$0.00	883.33	14,833.99
State Total	4	0.00	\$0.00	0.00	\$0.00	47,942.40	\$10,032,475.16	23.23	\$127,513.32	17,772.65	65,738.28
Connecticut		0.03	\$5.50	0.00	\$5.50	,0 12. 10	Ţ.5,53£, 1, 5.10	20.20	Ţ.=7,010.0E	,,,,	33/700.20
Stewart B. Mckinney		0.00	\$0.00	0.00	\$0.00	361.24	\$2,263,560.00	0.00	\$0.00	585.94	947.18
State Total	1	0.00	\$0.00	0.00	\$0.00 \$0.00	361.24 361.24	\$2,263,560.00 \$2,263,560.00	0.00		585.94	947.18

Table 1. National Migratory Bird Refuges

		FISC <i>A</i>	AL YEAR MBC	F ACQUISI	TION				TEND OF FISCA	L YEAR	
		Purch	ased	Easeme	nt or Lease	Purc	MB(hased		nt or Lease	All Other	Total
State and Unit		Acres	Cost	Acres	Cost	Acres	Cost	Acres	Cost	Acres	Acres
Delaware		710.00		710.00	000.	110.00	333.	710.00	333.		
Bombay Hook		0.00	\$0.00	0.00	\$0.00	15,551.48	\$2.074.738.56	0.00	\$1.00	779.28	16,330.76
FSA Interest DE	***	0.00	\$0.00	0.00	\$0.00	0.00	\$0.00	0.00	\$0.00	2.60	2.60
Prime Hook		0.00	\$0.00	0.00	\$0.00	8,285.70	\$3,735,464.16	79.19	\$5,346.20	1,788.20	10,153.09
State Total	2	0.00	\$0.00	0.00	\$0.00	23,837.18	\$5,810,202.72	79.19	\$5,347.20	2,570.08	26,486.45
Florida											
Arthur R. Marshall		0.00	\$0.00	0.00	\$0.00	2,549.77	\$118,511.97	0.00	\$0.00	141,404.00	143,953.77
Caloosahatchee		0.00	\$0.00	0.00	\$0.00	0.00	\$0.00	0.00	\$0.00	40.00	40.00
Cedar Keys		0.00	\$0.00	0.00	\$0.00	0.00	\$0.00	0.00	\$0.00	891.15	891.15
Chassahowitzka		0.00	\$0.00	0.00	\$0.00	22,556.82	\$267,529.26	0.00	\$0.00	8,286.09	30,842.91
Egmont Key		0.00	\$0.00	0.00	\$0.00	0.00	\$0.00	0.00	\$0.00	328.30	328.30
FSA Interest FL	***	0.00	\$0.00	0.00	\$0.00	0.00	\$0.00	0.00	\$0.00	3,057.15	3,057.15
Great White Heron		0.00	\$0.00	0.00	\$0.00	1,326.54	\$906,195.00	0.00	\$0.00	116,395.99	117,722.53
Hobe Sound		0.00	\$0.00	0.00	\$0.00	0.00	\$0.00	0.00	\$0.00	1,035.63	1,035.63
J. N. Ding Darling		0.00	\$0.00	0.00	\$0.00	541.98	\$372,370.00	0.00	\$0.00	5,864.81	6,406.79
Lake Woodruff		0.00	\$0.00	0.00	\$0.00	18,413.39	\$1,340,310.75	0.00	\$0.00	3,145.63	21,559.02
Matlacha Pass		0.00	\$0.00	0.00	\$0.00	0.00	\$0.00	0.00	\$0.00	564.73	564.73
Merritt Island	(4)	0.00	\$0.00	0.00	\$0.00	0.00	\$0.00	0.00	\$0.00	139,196.47	139,196.47
Okefenokee Ding Joland	(1)	0.00	\$0.00	0.00	\$0.00	0.00	\$0.00	0.00	\$0.00	3,724.48	3,724.48
Pine Island Pinellas		0.00	\$0.00 \$0.00	0.00	\$0.00	0.00	\$0.00 \$0.00	0.00	\$0.00 \$0.00	608.48	608.48 394.35
St. Marks		0.00	\$0.00	0.00	\$0.00 \$0.00	30,742.44	\$0.00	0.00	\$0.00	394.35 40,269.28	71,011.72
St. Vincent		0.00	\$0.00	0.00	\$0.00	12,358.20	\$2,035,000.00	0.00	\$0.00	131.73	12,489.93
State Total	16	0.00	\$0.00	0.00	\$0.00 \$0.00	88,489.14	\$5,141,621.77	0.00	\$0.00	465,338.27	553,827.41
Georgia	10	0.00	Ş0.00	0.00	\$0.00	00,403.14	\$3,141,021.77	0.00	\$0.00	403,330.27	333,027.71
Bond Swamp		0.00	\$0.00	0.00	\$0.00	256.41	\$1,000,000.00	0.00	\$0.00	6,615.94	6,872.35
Eufaula	(5)*	0.00	\$0.00	0.00	\$0.00	0.00	\$0.00	0.00	\$0.00	3,231.00	3,231.00
FSA Interest GA	***	0.00	\$0.00	0.00	\$0.00	0.00	\$0.00	0.00	\$0.00	4,940.33	4,940.33
Harris Neck		0.00	\$0.00	0.00	\$0.00	0.00	\$0.00	0.00	\$0.00	2,822.68	2,822.68
Okefenokee	(6)*	0.00	\$0.00	0.00	\$0.00	344,341.83	\$867,318.12	0.00	\$0.00	55,052.99	399,394.82
Piedmont		0.00	\$0.00	0.00	\$0.00	473.97	\$44,000.00	0.00	\$0.00	34,493.01	34,966.98
Savannah	(7)	0.00	\$0.00	0.00	\$0.00	8,027.84	\$1,705,352.40	0.00	\$0.00	6,135.64	14,163.48
Wassaw		0.00	\$0.00	0.00	\$0.00	0.00	\$0.00	0.00	\$0.00	10,053.30	10,053.30
Wolf Island		0.00	\$0.00	0.00	\$0.00	4,587.82	\$120,813.52	0.00	\$0.00	538.00	5,125.82
State Total	6	0.00	\$0.00	0.00	\$0.00	357,687.87	\$3,737,484.04	0.00	\$0.00	123,882.89	481,570.76
Idaho											
Bear Lake		0.00	\$0.00	0.00	\$0.00	626.57	\$212,279.30	0.00	\$1.00	17,582.09	18,208.66
Camas		0.00	\$0.00	0.00	\$0.00	10,437.05	\$202,700.84	0.00	\$0.00	139.88	10,576.93
Deer Flat	(4)	0.00	\$0.00	0.00	\$0.00	242.89	\$26,415.50	0.00	\$0.00	11,172.06	11,414.95
FSA Interest ID	***	0.00	\$0.00	0.00	\$0.00	0.00	\$0.00	0.00	\$0.00	1,300.57	1,300.57
Grays Lake		0.00	\$0.00	0.00	\$0.00	4,038.18	\$1,843,000.00	32.49	\$4,518.30	16,054.41	20,125.08
Kootenai		0.00	\$0.00	0.00	\$0.00	2,774.15	\$708,100.00	0.00	\$0.00	0.14	2,774.29
State Total	5	0.00	\$0.00	0.00	\$0.00	18,118.84	\$2,992,495.64	32.49	\$4,519.30	46,249.15	64,400.48
Illinois											
Chautauqua		0.00	\$0.00	0.00	\$0.00	44.54	\$2,525.38	0.00	\$0.00	6,543.45	6,587.99
Crab Orchard		0.00	\$0.00	0.00	\$0.00	651.07	\$0.00	0.00	\$0.00	43,324.46	43,975.53
FSA Interest IL	***	0.00	\$0.00	0.00	\$0.00	0.00	\$0.00	0.00	\$0.00	806.40	806.40
Great River	(8)	0.00	\$0.00	0.00	\$0.00	1,559.87	\$353,202.72	0.00	\$0.00	6,410.76	7,970.63
Meredosia	(0)	0.00	\$0.00	0.00	\$0.00	0.00	\$0.00	0.00	\$0.00	3,400.80	3,400.80
Middle Mississippi River Port Louisa	(8)	0.00	\$0.00 \$0.00	0.00	\$0.00 \$0.00	0.00	\$0.00 \$0.00	0.00	\$0.00 \$0.00	6,398.94 1,470.89	6,398.94 1,470.89
Two Rivers	(19)	0.00	\$0.00	0.00	\$0.00	796.17	\$346,943.75	0.00	\$0.00	7,237.03	8,033.20
State Total	7	0.00	\$0.00	0.00	\$0.00	3,051.65	\$702,671.85	0.00	\$0.00 \$0.00	75,592.73	78,644.38
Indiana	- 1	0.00	90.00	0.00	φυ.υ υ	3,031.03	ψ102,011.03	0.00	φυ.υυ	13,332.13	, 0,044.30
FSA Interest IN	***	0.00	\$0.00	0.00	\$0.00	0.00	\$0.00	0.00	\$0.00	689.20	689.20
Muscatatuck		0.00	\$0.00	0.00	\$0.00	7,713.53	\$3,582,837.72	0.00	\$0.00	88.69	7,802.22
State Total	1	0.00	\$0.00	0.00	\$0.00	7,713.53 7,713.53	\$3,582,837.72	0.00	\$0.00 \$0.00	777.89	8,491.42
lowa	- 1	0.00	40.00	0.00	φυ.υυ	7,710.00	ψο,σοε,σο1.12	3.00	φυ.υυ	777.03	U,7J1.4Z
Desoto	(10)	0.00	\$0.00	0.00	\$0.00	3,444.79	\$639,117.53	0.00	\$0.00	57.98	3,502.77
Port Louisa	(10)	0.00	\$0.00	0.00	\$0.00	47.50	\$16,000.00	0.00	\$0.00	22,596.86	22,644.36
Union Slough	(11)	0.00	\$0.00	0.00	\$0.00	2,845.24	\$210,406.69	70.70	\$608.00	0.00	2,915.94

Table 1. National Migratory Bird Refuges

		FIS	CAL YEAR MBC	F ACQUISI	TION		CUMULATIV	E TOTALS A	T END OF FISCA	L YEAR		
		Puro	chased	Easeme	nt or Lease	Dura	MB chased		nt or Lease	All Other	Total	
State and Unit	-	Acres	Cost	Acres	Cost	Acres	Cost	Acres	Cost	Acres	Acres	
Kansas		7.0.00	0001	7.0.00	•	110.00	5551	7.0.00	5551			
Flint Hills		0.00	\$0.00	0.00	\$0.00	0.00	\$0.00	0.00	\$0.00	18.463.36	18,463.36	
FSA Interest KS	***	0.00	\$0.00	0.00	\$0.00	0.00	\$0.00	0.00	\$0.00	116.50	116.50	
Kirwin		0.00	\$0.00	0.00	\$0.00	0.00	\$0.00	0.00	\$0.00	10,778.00	10,778.00	
Quivira		0.00	\$0.00	0.00	\$0.00	21,820.10	\$2,059,238.00	0.00	\$0.00	199.20	22,019.30	
State Total	3	0.00	\$0.00	0.00	\$0.00	21,820.10	\$2,059,238.00	0.00	\$0.00	29,557.06	51,377.16	
Kentucky												
Reelfoot	(14)	0.00	\$0.00	0.00	\$0.00	2,039.64	\$418,450.15	0.00	\$0.00	0.00	2,039.64	
State Total	1	0.00	\$0.00	0.00	\$0.00	2,039.64	\$418,450.15	0.00	\$0.00	0.00	2,039.64	
Louisiana												
Bayou Cocodrie		0.00	\$0.00	0.00	\$0.00	4,913.60	\$3,697,578.00	0.00	\$0.00	9,804.91	14,718.51	
Bayou Sauvage		0.00	\$0.00	0.00	\$0.00	2,027.40	\$1,112,500.00	0.00	\$0.00	22,623.33	24,650.73	
Black Bayou Lake		0.00	\$0.00	0.00	\$0.00	88.60	\$150,000.00	0.00	\$0.00	4,433.71	4,522.31	
Cameron Prairie		0.00	\$0.00	0.00	\$0.00	9,621.30	\$5,090,650.00	0.00	\$0.00	14,926.73	24,548.03	
Cat Island		0.00	\$0.00	0.00	\$0.00	1,641.44	\$2,576,000.00	0.00	\$0.00	8,832.91	10,474.35	
Catahoula		0.00	\$0.00	0.00	\$0.00	14,869.86	\$2,190,082.25	0.00	\$0.00	10,154.05	25,023.91	
D'Arbonne		0.00	\$0.00	0.00	\$0.00	0.00	\$0.00	0.00	\$0.00	17,419.63	17,419.63	
Delta		0.00	\$0.00	0.00	\$0.00	34,462.73	\$233,324.17	0.00	\$0.00	14,338.68	48,801.41	
FSA Interest LA	***	0.00	\$0.00	0.00	\$0.00	0.00	\$0.00	0.00	\$0.00	10,873.54	10,873.54	
Grand Cote		0.00	\$0.00	0.00	\$0.00	264.56	\$876,173.00	0.00	\$0.00	5,997.00	6,261.56	
Lacassine		0.00	\$0.00	0.00	\$25,600.00	9,886.29	\$999,156.43	640.00	\$337,600.00	23,839.97	34,366.26	
Lake Ophelia		0.00	\$0.00	0.00	\$0.00	3,064.90	\$1,451,930.00	0.00	\$0.00	14,496.56	17,561.46	
Mandalay		0.00	\$0.00	0.00	\$0.00	0.00	\$0.00	0.00	\$0.00	4,619.73	4,619.73	
Red River		309.53	\$310,066.00	0.00	\$0.00	3,850.96	\$3,992,901.00	0.00	\$0.00	9,474.50	13,325.46	
Sabine		0.00	\$0.00	0.00	\$0.00	566.66	\$14,000.51	0.00	\$0.00	125,223.42	125,790.08	
Tensas River		0.00	\$0.00	0.00	\$0.00	1,507.78	\$1,220,227.00	0.00	\$0.00	74,739.43	76,247.21	
Upper Ouachita State Total	16	1,987.30 2,296.83	\$5,117,900.00 \$5,427,966.00	0.00 0.00	\$0.00 \$25,600.00	44,810.48 131,576.56	\$27,530,802.00 \$51,135,324.36	0.00 640.00	\$1,823,540.00 \$2,161,140.00	2,030.14 373,828.24	46,840.62 506,044.80	
Maine	10	2,230.03	\$3,427,300.00	0.00	\$23,000.00	131,370.30	431,133,324.30	040.00	\$2,101,140.00	3/3,020.24	300,044.00	
Aroostook		0.00	\$0.00	0.00	\$0.00	0.00	\$0.00	0.00	\$0.00	5,252.25	5,252.25	
Cross Island		0.00	\$0.00	0.00	\$0.00	0.00	\$0.00	0.00	\$0.00	1,723.10	1,723.10	
Franklin Island		0.00	\$0.00	0.00	\$0.00	0.00	\$0.00	0.00	\$0.00	11.94	11.94	
FSA Interest ME	***	0.00	\$0.00	0.00	\$0.00	0.00	\$0.00	0.00	\$0.00	622.08	622.08	
Moosehorn		0.00	\$0.00	0.00	\$0.00	19,782.52	\$2,023,308.59	0.00	\$0.00	9,557.82	29,340.34	
Petit Manan		0.00	\$0.00	0.00	\$0.00	1,472.30	\$350,000.00	0.00	\$0.00	4,935.76	6,408.06	
Pond Island		0.00	\$0.00	0.00	\$0.00	0.00	\$0.00	0.00	\$0.00	10.00	10.00	
Rachel Carson		0.00	\$0.00	0.00	\$0.00	2,870.31	\$1,539,347.75	2.97	\$3,100.00	2,675.09	5,548.37	
Seal Island		0.00	\$0.00	0.00	\$0.00	0.00	\$0.00	0.00	\$0.00	65.00	65.00	
Sunkhaze Meadows		0.00	\$0.00	0.00	\$0.00	1,170.00	\$250,500.00	0.00	\$0.00	10,265.71	11,435.71	
Umbagog	(36)*	0.00	\$0.00	0.00	\$0.00	3,993.24	\$1,926,119.70	0.00	\$0.00	3,937.58	7,930.82	
State Total	9	0.00	\$0.00	0.00	\$0.00	29,288.37	\$6,089,276.04	2.97	\$3,100.00	39,056.33	68,347.67	
Maryland												
Blackwater		0.00	\$0.00	0.00	\$0.00	20,491.19	\$12,435,183.86	0.00	\$0.00	7,580.82	28,072.01	
Chincoteague	(16)*	0.00	\$0.00	0.00	\$0.00	417.81	\$13,780.42	0.00	\$0.00	0.00	417.81	
Eastern Neck		0.00	\$0.00	0.00	\$0.00	2,286.27	\$1,606,145.09	0.00	\$0.00	0.00	2,286.27	
FSA Interest MD	***	0.00	\$0.00	0.00	\$0.00	0.00	\$0.00	0.00	\$0.00	67.94	67.94	
Martin	(16)	0.00	\$0.00	0.00	\$0.00	1,853.57	\$61,027.00	0.00	\$0.00	2,569.86	4,423.43	
Patuxent		0.00	\$0.00	0.00	\$0.00	431.93	\$7,667.57	0.00	\$0.00	12,409.00	12,840.93	
Susquehanna	-	0.00	\$0.00	0.00	\$0.00	0.00	\$0.00	0.00	\$0.00	3.79	3.79	
State Total	5	0.00	\$0.00	0.00	\$0.00	25,480.77	\$14,123,803.94	0.00	\$0.00	22,631.41	48,112.18	
Massachusetts		0.00	#0.00	0.00	60.00	100.00	¢125 272 02	0.00	#0.00	2 220 20	2 222 52	
Assabet River		0.00	\$0.00 \$0.00	0.00	\$0.00	103.38 2,902.81	\$125,273.00 \$2,209,918.90	0.00	\$0.00 \$0.00	2,229.20	2,332.58	
		0.00	\$0.00	0.00	\$0.00 \$0.00	7,435.46	\$2,209,918.90	0.00	\$0.00	947.00 168.54	3,849.81 7,604.00	
Great Meadows Monomov				0.00	\$0.00	0.00	\$10,339.00	0.00	\$0.00	24.00	24.00	
Monomoy	ĺ	በ በበ			φυ.υυ	0.00	φυ.υυ	0.00	φυ.υυ	24.00		
Monomoy Nantucket		0.00	\$0.00 \$0.00		ያበ በድ	0.00	ቀበ በወ	በ በበ	ድበ በወ	628 በበ	ይኃይ በበ	
Monomoy Nantucket Nomans Land Island		0.00	\$0.00	0.00	\$0.00 \$0.00	0.00	\$0.00 \$0.00	0.00	\$0.00 \$0.00	628.00 1 677 02		
Monomoy Nantucket Nomans Land Island Oxbow		0.00 0.00	\$0.00 \$0.00	0.00 0.00	\$0.00	0.00	\$0.00	0.00	\$0.00	1,677.02	1,677.02	
Monomoy Nantucket Nomans Land Island Oxbow Parker River	(41)*	0.00 0.00 0.00	\$0.00 \$0.00 \$0.00	0.00 0.00 0.00	\$0.00 \$0.00	0.00 4,617.79	\$0.00 \$107,740.84	0.00 0.00	\$0.00 \$0.00	1,677.02 109.42	1,677.02 4,727.21	
Monomoy Nantucket Nomans Land Island Oxbow	(41)*	0.00 0.00	\$0.00 \$0.00	0.00 0.00	\$0.00	0.00	\$0.00	0.00	\$0.00	1,677.02	628.00 1,677.02 4,727.21 793.42 22.00	

Table 1. National Migratory Bird Refuges

		FIS	CAL YEAR MBC	F ACQUISI	TION		L YEAR				
		Puro	chased	Easeme	nt or Lease	D	MB			All Other	Total
State and Unit	-	Acres	Cost	Acres	Cost	Acres	chased Cost	Easeme Acres	nt or Lease Cost	Acres	Acres
Michigan		Acics	0031	Acics	0031	AUIUS	UUSI	Acics	OUSE		
Detroit River		0.00	\$0.00	0.00	\$0.00	283.95	\$1,749,068.00	0.00	\$0.00	5,476.51	5,760.46
FSA Interest MI	***	0.00	\$0.00	0.00	\$0.00	0.00	\$0.00	0.00	\$0.00	5,220.70	5,220.70
Michigan Islands		0.00	\$0.00	0.00	\$0.00	0.00	\$0.00	0.00	\$0.00	744.39	744.39
Seney		0.00	\$0.00	0.00	\$0.00	44,201.80	\$127,726.66	0.00	\$0.00	51,062.86	95,264.66
Shiawassee		0.00	\$0.00	0.00	\$0.00	8,376.46	\$1,401,015.67	0.00	\$0.00	1,178.05	9,554.51
State Total	4	0.00	\$0.00	0.00	\$0.00	52,862.21	\$3,277,810.33	0.00	\$0.00	63,682.51	116,544.72
Minnesota	-		73.03		*****	,	44,211,011110			00,000.00	,
Agassiz		0.00	\$0.00	0.00	\$0.00	700.11	\$40,226.04	0.00	\$0.00	60,800.82	61,500.93
Big Stone		0.00	\$0.00	0.00	\$0.00	0.00	\$0.00	0.00	\$0.00	11,585.42	11,585.42
FSA Interest MN	***	0.00	\$0.00	0.00	\$0.00	0.00	\$0.00	0.00	\$0.00	8,906.20	8,906.20
Glacial Ridge		2,255.00	\$1,000,000.00	0.00	\$0.00	14,030.47	\$3,000,000.00	0.00	\$0.00	5,754.58	19,785.05
Hamden Slough		0.00	\$0.00	0.00	\$0.00	3,136.45	\$1,832,872.00	73.40	\$0.00	0.00	3,209.85
Rice Lake		0.00	\$0.00	0.00	\$0.00	6,435.60	\$197,329.77	0.00	\$0.00	10,036.68	16,472.28
Rydell		0.00	\$0.00	0.00	\$0.00	0.00	\$0.00	0.00	\$0.00	2,070.00	2,070.00
Sherburne		0.00	\$0.00	0.00	\$0.00	29,516.90	\$3,273,341.05	0.00	\$0.00	160.94	29,677.84
Tamarac		0.00	\$0.00	0.00	\$0.00	35,151.38	\$612,159.93	0.00	\$0.00	45.50	35,196.88
State Total	8	2,255.00	\$1,000,000.00	0.00	\$0.00	88,970.91	\$8,955,928.79	73.40	\$0.00	99,360.14	188,404.45
Mississippi	_	,	. ,		7-1.50	,	, , , , , , , , , , , , , , , , , , , ,		72.00	. ,	,
Coldwater River		0.00	\$0.00	0.00	\$0.00	2,694.10	\$2,198,450.00	0.00	\$0.00	94.26	2,788.36
Dahomey		0.00	\$0.00	0.00	\$1,690.00	0.00	\$0.00	260.00	\$63,180.00	8,906.80	9,166.80
FSA Interest MS	***	0.00	\$0.00	0.00	\$0.00	0.00	\$0.00	0.00	\$0.00	18,268.64	18,268.64
Hillside		0.00	\$0.00	0.00	\$0.00	291.43	\$164,500.00	0.00	\$0.00	15,407.37	15,698.80
Mathews Brake		0.00	\$0.00	0.00	\$0.00	2,406.07	\$1,691,446.00	0.00	\$0.00	8.64	2,414.71
Morgan Brake		0.00	\$0.00	0.00	\$0.00	7,241.28	\$4,517,482.20	0.00	\$0.00	222.49	7,463.77
Panther Swamp		0.00	\$0.00	0.00	\$19,200.00	32,243.96	\$20,453,483.00	640.00	\$244,710.00	7,765.06	40,649.02
Sam D. Hamilton Noxubee		0.00	\$0.00	0.00	\$0.00	1,427.14	\$145,413.05	0.00	\$0.00	45,827.46	47,254.60
St. Catherine Creek		0.00	\$0.00	0.00	\$15,565.10	24,429.29	\$12,925,167.00	502.10	\$164,799.92	160.00	25,091.39
Tallahatchie		0.00	\$0.00	0.00	\$0.00	2,324.14	\$1,361,000.00	0.00	\$0.00	2,070.00	4,394.14
Yazoo		0.00	\$0.00	0.00	\$0.00	12,940.43	\$2,659,743.78	0.00	\$32,760.00	2.21	12,942.64
State Total	10	0.00	\$0.00	0.00	\$36,455.10	85,997.84	\$46,116,685.03	1,402.10	\$505,449.92	98,732.93	186,132.87
Missouri			·							-	
Clarence Cannon		0.00	\$0.00	0.00	\$0.00	3,736.04	\$1,163,649.25	0.00	\$0.00	14.44	3,750.48
FSA Interest MO	***	0.00	\$0.00	0.00	\$0.00	0.00	\$0.00	0.00	\$0.00	6,343.75	6,343.75
Great River	(11)*	0.00	\$0.00	0.00	\$0.00	1,119.78	\$460,000.00	0.00	\$0.00	988.15	2,107.93
Middle Mississippi River	(11)*	0.00	\$0.00	0.00	\$0.00	0.00	\$0.00	0.00	\$0.00	1,704.17	1,704.17
Mingo		0.00	\$0.00	0.00	\$0.00	21,535.95	\$298,615.82	11.86	\$27.00	113.24	21,661.05
Squaw Creek		0.00	\$0.00	0.00	\$0.00	801.32	\$38,275.46	1.00	\$0.00	6,612.57	7,414.89
Swan Lake		0.00	\$0.00	0.00	\$0.00	5,379.32	\$355,193.19	0.00	\$0.00	6,113.65	11,492.97
Two Rivers	(11)*	0.00	\$0.00	0.00	\$0.00	0.00	\$0.00	0.00	\$0.00	232.00	232.00
State Total	4	0.00	\$0.00	0.00	\$0.00	32,572.41	\$2,315,733.72	12.86	\$27.00	22,121.97	54,707.24
Montana											
Benton Lake		0.00	\$0.00	0.00	\$0.00	147.64	\$5,315.00	60.94	\$8,763.00	12,250.86	12,459.44
Black Coulee		0.00	\$0.00	0.00	\$0.00	0.00	\$0.00	0.00	\$0.00	1,308.88	1,308.88
Bowdoin		0.00	\$0.00	0.00	\$0.00	0.00	\$0.00	0.00	\$0.00	15,551.97	15,551.97
Charles M. Russell		0.00	\$0.00	0.00	\$0.00	0.00	\$0.00	0.00	\$0.00	918,326.19	918,326.19
Creedman Coulee		0.00	\$0.00	0.00	\$0.00	0.00	\$0.00	0.00	\$0.00	2,728.00	2,728.00
FSA Interest MT	***	0.00	\$0.00	0.00	\$0.00	0.00	\$0.00	0.00	\$0.00	2,065.12	2,065.12
Hailstone		0.00	\$0.00	0.00	\$0.00	0.00	\$0.00	0.00	\$0.00	920.00	920.00
Halfbreed Lake		0.00	\$0.00	0.00	\$1,512.00	3,279.02	\$291,000.00	640.00	\$33,450.20	399.22	4,318.24
Hewitt Lake		0.00	\$0.00	0.00	\$0.00	0.00	\$0.00	0.00	\$0.00	1,360.92	1,360.92
Lake Mason		0.00	\$0.00	0.00	\$0.00	4,100.45	\$0.00	0.00	\$0.00	12,714.07	16,814.52
Lake Thibadeau		0.00	\$0.00	0.00	\$0.00	0.00	\$0.00	0.00	\$0.00	3,868.48	3,868.48
Lamesteer		0.00	\$0.00	0.00	\$0.00	0.00	\$0.00	0.00	\$0.00	800.00	800.00
Lee Metcalf		0.00	\$0.00	0.00	\$0.00	2,696.29	\$799,680.00	0.00	\$0.00	103.23	2,799.52
Lost Trail		0.00	\$0.00	0.00	\$0.00	4,693.20	\$1,728,205.00	1,029.04	\$4,128.48	3,182.87	8,905.11
Medicine Lake		0.00	\$0.00	0.00	\$0.00	2,513.26	\$25,460.00	0.00	\$0.00	29,020.45	31,533.71
Red Rock Lakes		0.00	\$0.00	0.00	\$0.00	3,540.28	\$4,167,191.00	3,106.32	\$46,312.90	76,031.93	82,678.53
Swan River		0.00	\$0.00	0.00	\$0.00	1,568.81	\$901,645.00	0.00	\$0.00	0.00	1,568.81
UI Bend		0.00	\$0.00	0.00	\$0.00	9,688.19	\$577,280.00	0.00	\$0.00	46,401.37	56,089.56
										•	
War Horse		0.00	\$0.00	0.00	\$0.00	0.00	\$0.00	0.00	\$0.00	3,392.87	3,392.87

Table 1. National Migratory Bird Refuges

		FIS	CAL YEAR MBO	F ACQUISI	TION		CUMULATIN	/E TOTALS A	T END OF FISCA	L YEAR	
		Puro	chased	Easeme	nt or Lease		МВ			All Other	Total
State and Unit	-	Acres	Cost	Acres	Cost	Puro Acres	chased Cost	Easemei Acres	nt or Lease Cost	Acres	Acres
Nebraska		Acres	CUSI	Acres	CUSI	Acres	CUSI	Acres	CUSI		
		0.00	\$0.00	0.00	60.00	3.710.00	\$31.048.00	21.40	e2 100 00	42 252 00	4E 00E 2E
Crescent Lake Desoto	/10*	0.00	\$0.00 \$0.00	0.00	\$0.00 \$0.00	3,710.00	\$31,048.00	31.49 0.00	\$3,189.00 \$0.00	42,253.86 663.88	45,995.35 4,324.20
FSA Interest NE	(19)* ***	0.00	\$0.00	0.00	\$0.00	0.00	\$0.00	0.00	\$0.00	3,070.18	3,070.18
Valentine		0.00	\$0.00	0.00	\$0.00	6,158.34	\$62,747.00	0.00	\$0.00	66,939.75	73,098.09
State Total	2	0.00	\$0.00 \$0.00	0.00	\$0.00	13,528.66	\$685,302.20	31.49	\$0.00 \$3,189.00	112,927.67	126,487.82
Nevada		0.00	\$0.00	0.00	\$0.00	13,320.00	\$000,302.20	31.43	\$3,105.00	112,327.07	120,407.02
		0.00	40.00	0.00	60.00	0.00	40.00	0.00	#0.00	047.70	047.70
Anaho Island		0.00	\$0.00	0.00	\$0.00	0.00	\$0.00	0.00	\$0.00	247.73	247.73
Desert		0.00	\$0.00	0.00	\$0.00	320.00	\$5,600.00	0.00	\$0.00 \$0.00	1,614,993.49	1,615,313.49
Fallon		0.00	\$0.00 \$0.00	0.00	\$0.00	0.00 3,915.60	\$0.00 \$500,000.00	0.00	\$0.00	17,901.94	17,901.94 5,382.74
Pahranagat		0.00	\$0.00	0.00	\$0.00		\$208,437.25	0.75		1,466.39	39,926.10
Ruby Lake	(4)	0.00		0.00	\$0.00	29,945.73		0.00	\$0.00	9,980.37	
Sheldon	(4)	0.00	\$0.00 \$0.00		\$0.00	23,143.67	\$2,002.00 \$0.00	0.00	\$0.00 \$0.00	549,752.48	572,896.15 88,752.22
Stillwater State Total	7	0.00	\$0.00 \$0.00	0.00 0.00	\$0.00 \$0.00	0.00 57,325.00	\$0.00 \$716,039.25	0.00 0.75	\$0.00 \$0.00	88,752.22 2.283.094.62	2.340.420.37
	,	0.00	\$0.00	0.00	\$0.00	37,323.00	\$/10,039.23	0.73	\$0.00	2,203,094.02	2,340,420.37
New Hampshire	/401*	0.00	40.00	0.00	00.00	0.000.00	40 700 045 55	2.45	A0 054 55	4 707 00	7 404 40
Silvio O. Conte	(42)*	0.00	\$0.00	0.00	\$0.00	2,690.09	\$2,733,645.50	3.40	\$2,054.50	4,767.63	7,461.12
Umbagog	(37)	2,125.00	\$1,700,000.00	0.00	\$0.00	10,656.39	\$6,135,246.58	0.00	\$1.00	13,918.12	24,574.51
State Total	1	2,125.00	\$1,700,000.00	0.00	\$0.00	13,346.48	\$8,868,892.08	3.40	\$2,055.50	18,685.75	32,035.63
New Jersey											
Cape May		0.00	\$0.00	0.00	\$0.00	4,564.56	\$5,038,193.00	0.00	\$0.00	7,528.66	12,093.22
Edwin B. Forsythe		0.00	\$0.00	0.00	\$0.00	40,002.73	\$17,903,592.97	0.00	\$1,300.00	7,380.10	47,382.83
Great Swamp		0.00	\$0.00	0.00	\$0.00	2,808.67	\$3,577,691.05	0.00	\$0.00	4,964.45	7,773.12
Supawna Meadows		0.00	\$0.00	0.00	\$0.00	2,526.83	\$968,744.00	0.00	\$0.00	746.52	3,273.35
Wallkill River	(39)*	0.00	\$0.00	0.00	\$0.00	1,382.51	\$3,001,912.50	2.08	\$1.00	4,017.18	5,401.77
State Total	4	0.00	\$0.00	0.00	\$0.00	51,285.30	\$30,490,133.52	2.08	\$1,301.00	24,636.91	75,924.29
New Mexico											
Bitter Lake		0.00	\$0.00	0.00	\$0.00	10,753.66	\$52,304.00	0.00	\$0.00	13,854.98	24,608.64
Bosque Del Apache		0.00	\$0.00	0.00	\$0.00	56,850.31	\$125,311.00	0.00	\$0.00	480.87	57,331.18
Las Vegas		0.00	\$0.00	0.00	\$0.00	8,672.08	\$2,121,150.00	0.00	\$0.00	0.00	8,672.08
Maxwell		0.00	\$0.00	0.00	\$0.00	2,791.69	\$423,370.79	0.00	\$0.00	906.90	3,698.59
State Total	4	0.00	\$0.00	0.00	\$0.00	79,067.74	\$2,722,135.79	0.00	\$0.00	15,242.75	94,310.49
New York											
Amagansett		0.00	\$0.00	0.00	\$0.00	0.00	\$0.00	0.00	\$0.00	35.84	35.84
Conscience Point		0.00	\$0.00	0.00	\$0.00	0.00	\$0.00	0.00	\$0.00	60.40	60.40
Elizabeth A. Morton		0.00	\$0.00	0.00	\$0.00	0.00	\$0.00	0.00	\$0.00	187.19	187.19
FSA Interest NY	***	0.00	\$0.00	0.00	\$0.00	0.00	\$0.00	0.00	\$0.00	2,710.64	2,710.64
Iroquois		0.00	\$0.00	0.00	\$0.00	10,757.81	\$1,279,615.46	0.00	\$0.00	70.25	10,828.06
Montezuma		0.00	\$0.00	0.00	\$0.00	7,937.78	\$2,595,718.56	0.00	\$0.00	1,215.06	9,152.84
Oyster Bay		0.00	\$0.00	0.00	\$0.00	0.00	\$0.00	0.00	\$0.00	3,204.08	3,204.08
Seatuck		0.00	\$0.00	0.00	\$0.00	0.00	\$0.00	0.00	\$0.00	209.23	209.23
Shawangunk Grasslands		0.00	\$0.00	0.00	\$0.00	0.00	\$0.00	0.00	\$0.00	566.53	566.53
Target Rock		0.00	\$0.00	0.00	\$0.00	0.00	\$0.00	0.00	\$0.00	80.09	80.09
Wallkill River	(40)	0.00	\$0.00	0.00	\$0.00	0.00	\$0.00	0.00	\$0.00	307.69	307.69
Wertheim		0.00	\$0.00	0.00	\$0.00	188.70	\$193,217.80	0.00	\$0.00	2,499.09	2,687.79
State Total	11	0.00	\$0.00	0.00	\$0.00	18,884.29	\$4,068,551.82	0.00	\$0.00	11,146.09	30,030.38
North Carolina											
Cedar Island		0.00	\$0.00	0.00	\$0.00	12,498.77	\$389,171.21	0.00	\$0.00	1,997.55	14,496.32
Currituck		0.00	\$0.00	0.00	\$0.00	3,762.23	\$8,689,434.00	225.76	\$120,000.00	4,331.70	8,319.69
FSA Interest NC	***	0.00	\$0.00	0.00	\$0.00	0.00	\$0.00	0.00	\$0.00	7,335.58	7,335.58
Great Dismal Swamp	(16)	0.00	\$0.00	0.00	\$0.00	2,790.60	\$3,155,540.00	0.00	\$1.00	24,811.80	27,602.40
Mackay Island	(16)	0.00	\$0.00	0.00	\$0.00	6,370.24	\$1,172,606.95	0.00	\$0.00	1,015.56	7,385.80
Mattamuskeet		0.00	\$0.00	0.00	\$0.00	252.04	\$1,285.35	0.00	\$0.00	49,921.89	50,173.93
Pea Island		0.00	\$0.00	0.00	\$0.00	5,787.97	\$40,401.86	0.00	\$0.00	46.40	5,834.37
Pee Dee		0.00	\$0.00	0.00	\$0.00	8,438.94	\$2,561,851.76	0.00	\$0.00	27.66	8,466.60
Pocosin Lakes		0.00	\$0.00	0.00	\$0.00	12,350.35	\$1,682,157.99	0.00	\$0.00	97,756.29	110,106.64
Roanoke River		0.00	\$0.00	0.00	\$0.00	15,692.43	\$8,338,258.00	0.00	\$0.00	4,870.00	20,562.43
Swanquarter		0.00	\$0.00	0.00	\$0.00	15,492.76	\$60,920.93	0.00	\$0.00	918.33	16,411.09
State Total	10	0.00	\$0.00	0.00	\$0.00	83,436.33	\$26,091,628.05	225.76	\$120,001.00	193,032.76	276,694.85
North Dakota											
Appert Lake		0.00	\$0.00	0.00	\$0.00	0.00	\$0.00	0.00	\$0.00	907.75	907.75
Ardoch		0.00	\$0.00	0.00	\$0.00	288.13	\$2,739.00	0.00	\$0.00	2,408.00	2,696.13

Table 1. National Migratory Bird Refuges

	FIS	SCAL YEAR MBO	CF ACQUISITION	ON			T END OF FISCA	L YEAR		
	Pur	chased	Easement	or Lease	Purc	MB hased		nt or Lease	All Other	Total
State and Unit	Acres	Cost	Acres	Cost	Acres	Cost	Acres	Cost	Acres	Acres
North Dakota (Continued)										
Arrowwood	0.00	\$0.00	0.00	\$0.00	2,097.51	\$46,906.58	0.00	\$0.00	13,845.35	15,942.86
Audubon	0.00	\$0.00	0.00	\$0.00	0.00	\$0.00	0.00	\$0.00	14,739.19	14,739.19
Bone Hill	0.00	\$0.00	0.00	\$0.00	0.00	\$0.00	0.00	\$0.00	640.00	640.00
Brumba	0.00	\$0.00	0.00	\$0.00	0.00	\$0.00	0.00	\$0.00	1,977.48	1,977.48
Buffalo Lake	0.00	\$0.00	0.00	\$0.00	0.00	\$0.00	0.00	\$0.00	1,563.72	1,563.72
Camp Lake	0.00	\$0.00	0.00	\$0.00	0.00	\$0.00	0.00	\$0.00	584.70	584.70
Canfield Lake	0.00	\$0.00	0.00	\$0.00	3.10	\$100.00	0.00	\$0.00	310.13	313.23
Chase Lake	0.00	\$0.00	0.00	\$0.00	4,449.47	\$25,611.00	0.00	\$0.00	0.00	4,449.47
Cottonwood Lake	0.00	\$0.00	0.00	\$0.00	0.00	\$0.00	0.00	\$0.00	1,013.47	1,013.47
Dakota Lake	0.00	\$0.00	0.00	\$0.00	0.00	\$0.00	0.00	\$0.00	2,799.78	2,799.78
Des Lacs	0.00	\$0.00	0.00	\$0.00	631.63	\$6,893.60	2.70	\$0.00	18,912.81	19,547.14
Florence Lake	0.00	\$0.00	0.00	\$0.00	1,468.40	\$31,485.00	0.00	\$0.00	419.80	1,888.20
FSA Interest ND	*** 0.00	\$0.00	0.00	\$0.00	0.00	\$0.00	0.00	\$0.00	4,770.20	4,770.20
Half-Way Lake	0.00	\$0.00	0.00	\$0.00	0.00	\$0.00	160.00	\$0.00	0.00	160.00
Hiddenwood	0.00	\$0.00	0.00	\$0.00	0.00	\$0.00	568.35	\$0.00	0.00	568.35
Hobart Lake	0.00	\$0.00	0.00	\$0.00	236.49	\$5,165.00	0.00	\$0.00	1,840.61	2,077.10
Hutchinson Lake	0.00	\$0.00	0.00	\$0.00	0.00	\$0.00	0.00	\$0.00	478.90	478.90
J. Clark Salyer	0.00	\$0.00	0.00	\$0.00	21,649.95	\$306,352.60	50.52	\$0.00	37,675.93	59,376.40
Johnson Lake	0.00	\$0.00	0.00	\$0.00	0.00	\$0.00	0.00	\$0.00	2,007.91	2,007.91
Kellys Slough	0.00	\$0.00	0.00	\$0.00	0.00	\$0.00	0.00	\$0.00	1,269.50	1,269.50
Lake Alice	0.00	\$0.00	0.00	\$0.00	8,027.86	\$2,067,184.00	8.00	\$0.00	4,059.68	12,095.54
Lake George	0.00	\$0.00	0.00	\$0.00	0.00	\$0.00	0.00	\$0.00	3,118.81	3,118.81
Lake IIo	0.00	\$0.00	0.00	\$0.00	3,178.30	\$78,582.98	0.00	\$0.00	854.82	4,033.12
Lake Nettie	0.00	\$0.00	0.00	\$0.00	2,420.60	\$148,245.00	0.00	\$0.00	634.30	3,054.90
Lake Otis	0.00	\$0.00	0.00	\$0.00	0.00	\$0.00	0.00	\$0.00	320.00	320.00
Lake Patricia	0.00	\$0.00	0.00	\$0.00	0.00	\$0.00	0.00	\$0.00	800.23	800.23
Lake Zahl	0.00	\$0.00	0.00	\$0.00	3,178.98	\$53,275.00	0.00	\$0.00	644.21	3,823.19
Lambs Lake	0.00	\$0.00	0.00	\$0.00	0.00	\$0.00	0.00	\$0.00	1,206.67	1,206.67
Little Goose	0.00	\$0.00	0.00	\$0.00	0.00	\$0.00	0.00	\$0.00	288.41	288.41
Long Lake	0.00	\$0.00	0.00	\$0.00	12,578.82	\$77,180.00	217.35	\$10.00	9,702.33	22,498.50
Lords Lake	0.00	\$0.00	0.00	\$0.00	0.00	\$0.00	0.00	\$0.00	1,915.29	1,915.29
Lost Lake	0.00	\$0.00	0.00	\$0.00	0.00	\$0.00	0.00	\$0.00	960.21	960.21
Lostwood	0.00	\$0.00	0.00	\$0.00	3,148.01	\$24,553.00	0.00	\$0.00	24,440.57	27,588.58
Maple River	0.00	\$0.00	0.00	\$0.00	0.00	\$0.00	0.00	\$0.00	712.00	712.00
Mclean	0.00	\$0.00	0.00	\$0.00	344.00	\$12,516.00	0.00	\$0.00	416.00	760.00
Pleasant Lake	0.00	\$0.00	0.00	\$0.00	0.00	\$0.00	0.00	\$0.00	897.80	897.80
Pretty Rock	0.00	\$0.00	0.00	\$0.00	0.00	\$0.00	0.00	\$0.00	800.00	800.00
Rabb Lake	0.00	\$0.00	0.00	\$0.00	0.00	\$0.00	0.00	\$0.00	260.80	260.80
Rock Lake	0.00	\$0.00	0.00	\$0.00	0.00	\$0.00	0.00	\$0.00	5,665.96	5,665.96
Rose Lake	0.00	\$0.00	0.00	\$0.00	0.00	\$0.00	0.00	\$0.00	836.30	836.30
School Section Lake	0.00	\$0.00	0.00	\$0.00	0.00	\$0.00	0.00	\$0.00	297.30	297.30
Shell Lake	0.00	\$0.00	0.00	\$0.00	710.20	\$17,902.00	0.00	\$0.00	1,124.90	1,835.10
Sheyenne Lake	0.00	\$0.00	0.00	\$0.00	0.00	\$0.00	0.00	\$0.00	797.30	797.30
Sibley Lake	0.00	\$0.00	0.00	\$0.00	0.00	\$0.00	0.00	\$0.00	1,077.40	1,077.40
Silver Lake	0.00	\$0.00	0.00	\$0.00	0.00	\$0.00	0.00	\$0.00	3,347.64	3,347.64
Slade	0.00	\$0.00	0.00	\$0.00	0.00	\$0.00	0.00	\$0.00	3,000.20	3,000.20
Snyder Lake	0.00	\$0.00	0.00	\$0.00	0.00	\$0.00	0.00	\$0.00	1,550.18	1,550.18
Springwater Stowart Lake	0.00	\$0.00	0.00	\$0.00	0.00	\$0.00	0.00	\$0.00	640.00	640.00
Stewart Lake	0.00	\$0.00	0.00	\$0.00	0.00	\$0.00	0.00	\$0.00	2,230.40	2,230.40
Storm Lake	0.00	\$0.00	0.00	\$0.00	0.00	\$0.00 \$0.00	0.00	\$0.00 \$0.00	880.00	880.00
Stump Lake	0.00	\$0.00 \$0.00	0.00	\$0.00	0.00	\$0.00			685.90	685.90
Stump Lake	0.00		0.00	\$0.00	0.00		0.00	\$0.00	27.39	27.39 327.51
Sunburst Lake Tewaukon	0.00	\$0.00 \$0.00	0.00	\$0.00	-	\$0.00 \$460,122.00	0.00	\$0.00 \$0.00	327.51	8,363.62
		\$0.00		\$0.00	6,790.23				1,573.39	8,363.62 440.00
Tomahawk Upper Souris	0.00		0.00	\$0.00	0.00	\$0.00	0.00 3.76	\$0.00	440.00	
Upper Souris White Lake	0.00	\$0.00 \$0.00	0.00	\$0.00	2,939.17	\$41,220.00	0.00	\$0.00 \$0.00	29,359.32	32,302.25
Wild Rice Lake	0.00	\$0.00	0.00	\$0.00 \$0.00	1,040.00	\$28,800.00	0.00		778.80	1,040.00 778.80
			0.00		0.00	\$0.00		\$0.00		
Willow Lake	0.00	\$0.00 \$0.00	0.00	\$0.00 \$0.00	0.00	\$0.00 \$0.00	0.00	\$0.00 \$0.00	2,620.38 239.26	2,620.38 239.26
Mintorina Divor	0.00	20.00	0.00	20.00	0.00	20.00	0.00	\$0.00	239.20	239.26
Wintering River Wood Lake	0.00	\$0.00	0.00	\$0.00	0.00	\$0.00	0.00	\$0.00	280.00	280.00

Table 1. National Migratory Bird Refuges

		FIS	CAL YEAR MBC	F ACQUISI	TION		CUMULATIV	VE TOTALS A	T END OF FISCA	L YEAR	
		Puro	chased	Easemei	nt or Lease		МВ			All Other	Total
State and Unit	-	Acres	Cost	Acres	Cost	Acres	chased Cost	Acres	nt or Lease Cost	Acres	Acres
Ohio		Acies	Cust	Acies	GUST	Auto	CUST	Acies	COST		
Cedar Point		0.00	\$0.00	0.00	\$0.00	0.00	\$0.00	0.00	\$0.00	2,449.77	2,449.77
Ottawa		0.00	\$0.00	0.00	\$0.00	5,172.11	\$2,572,893.55	590.80	\$2.00	940.98	6,703.89
West Sister Island		0.00	\$0.00	0.00	\$0.00	0.00	\$0.00	0.00	\$0.00	80.13	80.13
State Total	3	0.00	\$0.00	0.00	\$0.00	5,172.11	\$2,572,893.55	590.80	\$2.00	3,470.88	9,233.79
Oklahoma											
Deep Fork		0.00	\$0.00	0.00	\$0.00	1,571.50	\$421,000.00	0.00	\$0.00	8,176.78	9,748.28
Little River		0.00	\$0.00	0.00	\$0.00	12,262.16	\$9,881,540.94	0.00	\$0.00	1,397.88	13,660.04
Optima		0.00	\$0.00	0.00	\$0.00	0.00	\$0.00	0.00	\$0.00	4,332.81	4,332.81
Salt Plains		0.00	\$0.00	0.00	\$0.00	1,117.39	\$50,837.00	0.00	\$0.00	31,079.92	32,197.31
Sequoyah		0.00	\$0.00	0.00	\$0.00	0.00	\$0.00	0.00	\$0.00	20,800.00	20,800.00
Tishomingo		0.00	\$0.00	0.00	\$0.00	0.00	\$0.00	0.00	\$0.00	16,464.18	16,464.18
Washita	_	0.00	\$0.00	0.00	\$0.00	0.00	\$0.00	0.00	\$1.00	8,075.37	8,075.37
State Total	7	0.00	\$0.00	0.00	\$0.00	14,951.05	\$10,353,377.94	0.00	\$1.00	90,326.94	105,277.99
Oregon							***				
Ankeny		0.00	\$0.00	0.00	\$0.00	2,796.33	\$893,600.00	0.00	\$0.00	0.00	2,796.33
Baskett Slough		0.00	\$0.00	0.00	\$0.00	2,492.33	\$941,985.00	0.00	\$0.00	0.00	2,492.33
Cape Meares Cold Springs		0.00	\$0.00 \$0.00	0.00	\$0.00 \$0.00	0.00 386.88	\$0.00 \$2,760.00	0.00	\$0.00 \$0.00	138.51 2,729.95	138.51 3,116.83
Deer Flat	(21)*	0.00	\$0.00	0.00	\$0.00	0.00	\$2,760.00	0.00	\$0.00	2,729.95	220.57
FSA Interest OR	(Z1) ***	0.00	\$0.00	0.00	\$0.00	0.00	\$0.00	0.00	\$0.00	1,562.56	1,562.56
Hart Mountain		0.00	\$0.00	0.00	\$0.00	54,837.26	\$216,114.58	0.00	\$0.00	216,129.67	270,966.93
Klamath Marsh		0.00	\$0.00	0.00	\$0.00	18,288.86	\$2,070,694.00	0.00	\$0.00	22,756.32	41,045.18
Lewis And Clark		0.00	\$0.00	0.00	\$0.00	2,850.63	\$469,250.00	0.00	\$0.00	9,316.22	12,166.85
Lower Klamath	(2)*	0.00	\$0.00	0.00	\$0.00	0.00	\$0.00	0.00	\$0.00	6,618.13	6,618.13
Malheur		0.00	\$0.00	0.00	\$0.00	47,953.58	\$2,461,939.35	0.00	\$0.00	139,173.36	187,126.94
Mcnary	*	0.00	\$0.00	0.00	\$0.00	0.00	\$0.00	0.00	\$0.00	1,185.10	1,185.10
Nestucca Bay		0.00	\$0.00	0.00	\$0.00	20.81	\$105,000.00	0.00	\$0.00	979.06	999.87
Oregon Islands		0.00	\$0.00	0.00	\$0.00	0.00	\$0.00	0.00	\$0.00	748.55	748.55
Sheldon	(15)*	0.00	\$0.00	0.00	\$0.00	627.48	\$4,079.00	0.00	\$0.00	0.00	627.48
Tualatin River	(00)	27.50	\$129,496.00	0.00	\$0.00	480.81	\$2,671,796.00	0.80	\$4,375.00	1,717.97	2,199.58
Umatilla Upper Klamath	(26)	0.00	\$0.00 \$0.00	0.00	\$0.00 \$0.00	0.00 4,146.10	\$0.00	0.00	\$0.00 \$0.00	8,907.37	8,907.37 24,982.68
William L. Finley		0.00	\$0.00	0.00	\$0.00	5,697.06	\$123,476.00 \$2,600,006.00	8.94	\$6,797.00	20,836.58	5,706.00
State Total	14	27.50	\$129,496.00	0.00	\$0.00	140,578.13	\$12,560,699.93	9.74	\$11,172.00	433,019.92	573,607.79
Pennsylvania			4.120/100.00	5.65	Ç	110,010.10	+12/000/000	U	411/172.00		0,0,00,00
Erie		0.00	\$0.00	0.00	\$0.00	7,962.81	\$911,480.12	0.00	\$0.00	837.42	8,800.23
John Heinz		0.00	\$0.00	0.00	\$0.00	80.33	\$20,966.00	0.00	\$0.00	912.84	993.17
State Total	2	0.00	\$0.00	0.00	\$0.00	8,043.14	\$932,446.12	0.00	\$0.00	1,750.26	9,793.40
Rhode Island											
Block Island		0.00	\$0.00	0.00	\$0.00	0.00	\$0.00	0.00	\$0.00	132.72	132.72
John H. Chafee		0.00	\$0.00	0.00	\$0.00	0.00	\$0.00	0.00	\$0.00	549.35	549.35
Ninigret		0.00	\$0.00	0.00	\$0.00	0.00	\$0.00	0.00	\$0.00	868.40	868.40
Sachuest Point		0.00	\$0.00	0.00	\$0.00	0.00	\$0.00	0.00	\$0.00	241.90	241.90
Trustom Pond		0.00	\$0.00	0.00	\$0.00	0.00	\$0.00	0.00	\$0.00	777.30	777.30
State Total	5	0.00	\$0.00	0.00	\$0.00	0.00	\$0.00	0.00	\$0.00	2,569.67	2,569.67
South Carolina							A.= ·				***
Cape Romain		0.00	\$0.00	0.00	\$0.00	22,237.29	\$17,218.18	0.00	\$0.00	44,049.89	66,287.18
Carolina Sandhills	***	0.00	\$0.00	0.00	\$0.00	580.20	\$38,352.75	0.00	\$0.00	45,266.09	45,846.29
FSA Interest SC	***	0.00	\$0.00 \$0.00	0.00	\$0.00	0.00	\$0.00	0.00	\$0.00	1,783.13	1,783.13 4,052.70
Pinckney Island Santee		0.00	\$0.00	0.00	\$0.00 \$0.00	0.00 4,322.43	\$0.00 \$549,953.57	0.00	\$0.00 \$0.00	4,052.70 8,193.98	4,052.70 12,516.41
Santee	(1)*	0.00	\$0.00	0.00	\$0.00	7,991.40	\$1,554,443.30	0.00	\$0.00	7,019.97	15,011.37
Tybee	(1)	0.00	\$0.00	0.00	\$0.00	0.00	\$0.00	0.00	\$0.00	100.00	100.00
Waccamaw		0.00	\$0.00	0.00	\$0.00	1,292.41	\$1,400,000.00	0.00	\$0.00	25,389.47	26,681.88
State Total	6	0.00	\$0.00	0.00	\$0.00	36,423.73	\$3,559,967.80	0.00	\$0.00	135,855.23	172,278.96
South Dakota											
Bear Butte		0.00	\$0.00	0.00	\$0.00	0.00	\$0.00	0.00	\$0.00	374.20	374.20
Dakota Grassland	(49)	0.00	\$0.00	531.47	\$148,050.00	0.00	\$0.00	2,794.18	\$1,445,125.00	0.00	2,794.18
FSA Interest SD	***	0.00	\$0.00	0.00	\$0.00	0.00	\$0.00	0.00	\$0.00	151.00	151.00
Lacreek		0.00	\$0.00	0.00	\$0.00	9,379.75	\$768,491.00	80.00	\$35,933.00	7,395.58	16,855.33
Lake Andes		0.00	\$0.00	0.00	\$0.00	617.64	\$92,322.00	0.00	\$0.00	5,021.79	5,639.43

Table 1. National Migratory Bird Refuges

		FIS	CAL YEAR MBC	F ACQUISIT	TION		CUMULATIV	E TOTALS A	T END OF FISCA	L YEAR	
		Pure	chased	Easemer	it or Lease	Purc	MB(hased		nt or Lease	All Other	Total
State and Unit		Acres	Cost	Acres	Cost	Acres	Cost	Acres	Cost	Acres	Acres
South Dakota (Continued)		- 10100									
Sand Lake		0.00	\$0.00	0.00	\$0.00	3,917.39	\$90,622.00	0.00	\$0.00	17,902.80	21,820.19
Waubay		0.00	\$0.00	0.00	\$0.00	683.77	\$23,838.00	90.53	\$0.00	3,965.92	4,740.22
State Total	6	0.00	\$0.00	531.47	\$148,050.00	14,598.55	\$975,273.00	2,964.71	\$1,481,058.00	34,811.29	52,374.55
Tennessee											
Chickasaw		278.00	\$479,680.00	0.00	\$0.00	15,634.98	\$18,276,568.72	0.00	\$0.00	16,268.85	31,903.83
Cross Creeks		0.00	\$0.00	0.00	\$0.00	87.64	\$26,200.00	0.00	\$0.00	8,773.85	8,861.49
FSA Interest TN	***	0.00	\$0.00	0.00	\$0.00	0.00	\$0.00	0.00	\$0.00	685.40	685.40
Hatchie		0.00	\$0.00	0.00	\$0.00	11,220.73	\$1,862,329.25	0.00	\$0.00	335.37	11,556.10
Lake Isom		0.00	\$0.00	0.00	\$0.00	344.65	\$27,290.72	0.00	\$0.00	1,513.73	1,858.38
Lower Hatchie		575.80	\$1,727,449.00	0.00	\$0.00	8,889.46	\$12,854,392.00	0.00	\$0.00	4,874.92	13,764.38
Reelfoot	(22)*	0.00	\$0.00	0.00	\$0.00	496.53	\$109,531.78	0.00	\$0.00	7,914.17	8,410.70
Tennessee State Total	6	0.00	\$0.00 \$2,207,129.00	0.00	\$0.00	430.45	\$72,151.10 \$33,228,463.57	0.00 0.00	\$0.00 \$0.00	50,929.01	51,359.46
	D	853.80	\$2,207,129.00	0.00	\$0.00	37,104.44	\$33,228,403.57	0.00	\$0.00	91,295.30	128,399.74
Texas		0.00	ቀ ስ ስስ	0.00	ሰ ባ በባ	20 067 70	¢12.452.064.20	62.00	ድ ስ ስስ	A 200 10	24 200 07
Anahuac Aransas		0.00	\$0.00 \$0.00	0.00	\$0.00 \$0.00	29,967.70 49,235.68	\$12,452,064.20 \$1,833,531.80	63.09 0.00	\$0.00 \$0.00	4,369.18	34,399.97 114,657.05
Big Boggy		0.00	\$0.00	0.00	\$0.00	49,235.68	\$1,833,531.80	258.23	\$58,112.00	65,421.37 154.53	4,526.17
Brazoria		0.00	\$0.00	0.00	\$0.00	42,641.23	\$13,822,482.26	0.00	\$0.00	1,772.65	44,413.88
Buffalo Lake		0.00	\$0.00	0.00	\$0.00	0.00	\$0.00	0.00	\$0.00	7,664.16	7,664.16
FSA Interest TX	***	0.00	\$0.00	0.00	\$0.00	0.00	\$0.00	0.00	\$0.00	2,776.21	2,776.21
Hagerman		0.00	\$0.00	0.00	\$0.00	0.00	\$0.00	0.00	\$0.00	11,319.84	11,319.84
Laguna Atascosa		0.00	\$0.00	0.00	\$0.00	77,309.93	\$12,475,079.19	0.00	\$0.00	12,477.49	89,787.42
Little Sandy		0.00	\$0.00	0.00	\$0.00	0.00	\$0.00	3,802.00	\$0.00	0.00	3,802.00
Lower Rio Grande Valley		0.00	\$0.00	0.00	\$0.00	0.00	\$0.00	0.00	\$0.00	92,062.81	92,062.81
Mcfaddin		0.00	\$0.00	0.00	\$0.00	51,112.55	\$10,956,489.20	7,748.88	\$1,394,170.00	0.00	58,861.43
Moody		0.00	\$0.00	0.00	\$0.00	0.00	\$0.00	3,516.87	\$0.00	0.00	3,516.87
Muleshoe		0.00	\$0.00	0.00	\$0.00	2,154.80	\$25,740.00	0.00	\$0.00	4,294.30	6,449.10
San Bernard		4,897.31	\$5,895,318.10	0.00	\$0.00	42,730.11	\$28,617,515.07	2.32	\$1.00	14,965.35	57,697.78
Santa Ana		0.00	\$0.00	0.00	\$0.00	1,980.50	\$23,766.00	0.00	\$0.00	107.00	2,087.50 8,952.02
Texas Point Trinity River		0.00	\$0.00 \$0.00	0.00	\$0.00 \$0.00	8,952.02 15,122.93	\$1,719,000.00 \$12,327,402.99	0.00	\$0.00 \$0.00	0.00 9,868.10	8,952.02 24,991.03
State Total	16	4,897.31	\$5,895,318.10	0.00	\$0.00	325,320.86	\$96,627,664.90	15,391.39	\$1,452,283.00	227,252.99	567,965.24
Utah		1,007.01	40,000,010.10	0.00	ψοισσ	020,020.00	\$55,627,65 H.55	10,001.00	ψ1, 10L,L00.00	LL7 JLOL.00	007,000.21
Bear River		1,465.21	\$3,690,000.00	0.00	\$0.00	27,676.83	\$8,095,049.47	45.76	\$740.00	48,617.12	76,339.71
Fish Springs		0.00	\$0.00	0.00	\$0.00	3,774.82	\$93,325.00	0.00	\$73.00	14,217.42	17,992.24
FSA Interest UT	***	0.00	\$0.00	0.00	\$0.00	0.00	\$0.00	0.00	\$0.00	442.52	442.52
Ouray		0.00	\$0.00	-2,073.75	\$1,800.00	5,014.98	\$461,084.25	1,770.93	\$476,983.15	3,116.90	9,902.81
State Total	3	1,465.21	\$3,690,000.00	-2,073.75	\$1,800.00	36,466.63	\$8,649,458.72	1,816.69	\$477,796.15	66,393.96	104,677.28
Vermont											
FSA Interest VT	***	0.00	\$0.00	0.00	\$0.00	0.00	\$0.00	0.00	\$0.00	71.00	71.00
Missisquoi		0.00	\$0.00	0.00	\$0.00	6,324.65	\$582,134.27	0.00	\$0.00	905.04	7,229.69
Silvio O. Conte	(43)	0.00	\$0.00	0.00	\$0.00	17,189.21	\$4,337,574.00	0.00	\$0.00	9,618.25	26,807.46
State Total	2	0.00	\$0.00	0.00	\$0.00	23,513.86	\$4,919,708.27	0.00	\$0.00	10,594.29	34,108.15
Virginia											
Back Bay		0.00	\$0.00	0.00	\$0.00	7,482.09	\$5,160,662.00	0.00	\$0.00	1,693.62	9,175.71
Chincoteague	(23)	0.00	\$0.00	0.00	\$0.00	9,513.02	\$635,403.91	0.00	\$0.00	4,101.66	13,614.68
Eastern Shore Of Virginia		0.00	\$0.00	0.00	\$0.00	522.50	\$1,844,370.00	0.00	\$0.00	920.03	1,442.53
Fisherman Island FSA Interest VA	***	0.00	\$0.00	0.00	\$0.00	825.00	\$1,600,000.00	0.00	\$0.00 \$0.00	1,071.30	1,896.30
Great Dismal Swamp	(24)*	0.00	\$0.00 \$0.00	0.00	\$0.00 \$0.00	0.00 3,128.95	\$0.00 \$4,233,762.98	0.00	\$0.00	133.70 82,196.69	133.70 85,325.64
Mackay Island	(24)*	0.00	\$0.00	0.00	\$0.00	874.40	\$26,855.75	0.00	\$0.00	3.60	878.00
Martin	(23)*	0.00	\$0.00	0.00	\$0.00	0.00	\$0.00	0.00	\$0.00	145.62	145.62
Nansemond	,	0.00	\$0.00	0.00	\$0.00	0.00	\$0.00	0.00	\$0.00	422.99	422.99
Occoquan Bay		0.00	\$0.00	0.00	\$0.00	0.00	\$0.00	0.00	\$0.00	642.07	642.07
Plum Tree Island		0.00	\$0.00	0.00	\$0.00	0.00	\$0.00	0.00	\$0.00	3,501.68	3,501.68
Presquile		0.00	\$0.00	0.00	\$0.00	0.00	\$0.00	0.00	\$0.00	1,328.92	1,328.92
Rappahannock River Valley		0.00	\$0.00	0.00	\$0.00	1,287.30	\$2,270,200.00	123.40	\$585,001.00	7,307.72	8,718.42
Wallops Island		0.00	\$0.00	0.00	\$0.00	0.00	\$0.00	0.00	\$0.00	373.00	373.00
State Total	10	0.00	\$0.00	0.00	\$0.00	23,633.26	\$15,771,254.64	123.40	\$585,001.00	103,842.60	127,599.26

Table 1. National Migratory Bird Refuges

		FIS	CAL YEAR MBC	F ACQUISI	TION		CUMULATIV	E TOTALS A	T END OF FISCA	L YEAR	
		Pur	chased	Facomo	nt or Lease		MB			A II O4h	T-4-1
		· ui	Cilasca	Luscillo	iit or Ecase	Purc	hased	Easeme	nt or Lease	All Other	Total
State and Unit		Acres	Cost	Acres	Cost	Acres	Cost	Acres	Cost	Acres	Acres
Washington											
Columbia		0.00	\$0.00	0.00	\$0.00	11,361.77	\$426,346.04	0.00	\$0.00	17,345.69	28,707.46
Conboy Lake		0.00	\$0.00	0.00	\$0.00	5,964.96	\$2,289,100.00	718.29	\$400,000.00	388.45	7,071.70
FSA Interest WA	***	0.00	\$0.00	0.00	\$0.00	0.00	\$0.00	0.00	\$0.00	1,471.75	1,471.75
Little Pend Oreille		0.00	\$0.00	0.00	\$0.00	4,216.65	\$27,414.00	0.00	\$0.00	38,376.92	42,593.57
Mcnary		0.00	\$0.00	0.00	\$0.00	185.16	\$865.00	0.00	\$0.00	14,479.38	14,664.54
Nisqually		0.00	\$0.00	0.00	\$0.00	2,494.24	\$3,861,990.17	0.55	\$3,000.00	2,031.61	4,526.40
Pierce		0.00	\$0.00	0.00	\$0.00	0.00	\$0.00	0.00	\$0.00	329.38	329.38
Ridgefield		0.00	\$0.00	0.00	\$0.00	4,670.16	\$4,033,600.00	1.74	\$21.00	556.20	5,228.10
Saddle Mountain		0.00	\$0.00	0.00	\$0.00	0.00	\$0.00	0.00	\$0.00	161,485.93	161,485.93
San Juan Islands		0.00	\$0.00	0.00	\$0.00	0.00	\$0.00	0.00	\$0.00	448.50	448.50
Steigerwald Lake		0.00	\$0.00	0.00	\$0.00	50.00	\$500,000.00	0.00	\$0.00	996.02	1,046.02
Toppenish		0.00	\$0.00	0.00	\$0.00	1,762.80	\$599,137.00	1.29	\$0.00	214.75	1,978.84
Turnbull		0.00	\$0.00	0.00	\$0.00	13,909.32	\$507,411.38	0.00	\$0.00	4,775.66	18,684.98
Umatilla	(4)*	0.00	\$0.00	0.00	\$0.00	0.00	\$0.00	0.00	\$0.00	14,875.83	14,875.83
Willapa		0.00	\$0.00	0.00	\$0.00	8,616.42	\$5,122,010.74	0.12	\$0.00	7,819.09	16,435.63
State Total	13	0.00	\$0.00	0.00	\$0.00	53,231.48	\$17,367,874.33	721.99	\$403,021.00	265,595.16	319,548.63
West Virginia											
Canaan Valley		48.65	\$492,000.00	0.00	\$0.00	683.79	\$2,296,884.98	0.00	\$0.00	15,876.16	16,559.95
FSA Interest WV	***	0.00	\$0.00	0.00	\$0.00	0.00	\$0.00	0.00	\$0.00	8.37	8.37
State Total	1	48.65	\$492,000.00	0.00	\$0.00	683.79	\$2,296,884.98	0.00	\$0.00	15,884.53	16,568.32
Wisconsin											
FSA Interest WI	***	0.00	\$0.00	0.00	\$0.00	0.00	\$0.00	0.00	\$0.00	6,126.70	6,126.70
Horicon		0.00	\$0.00	0.00	\$0.00	21,098.37	\$555,238.34	29.00	\$356.00	286.59	21,413.96
Necedah		0.00	\$0.00	0.00	\$0.00	244.92	\$3,194.26	0.00	\$0.00	43,470.94	43,715.86
Trempealeau		0.00	\$0.00	0.00	\$0.00	593.89	\$0.00	0.00	\$0.00	5,606.34	6,200.23
State Total	3	0.00	\$0.00	0.00	\$0.00	21,937.18	\$558,432.60	29.00	\$356.00	55,490.57	77,456.75
Wyoming											
Bamforth		0.00	\$0.00	0.00	\$0.00	964.80	\$6,368.00	0.00	\$0.00	201.23	1,166.03
Cokeville Meadows		0.00	\$0.00	0.00	\$0.00	4,738.89	\$2,101,412.61	320.00	\$36,037.42	4,200.43	9,259.32
FSA Interest WY	***	0.00	\$0.00	0.00	\$0.00	0.00	\$0.00	0.00	\$0.00	3,287.75	3,287.75
Hutton Lake		0.00	\$0.00	0.00	\$0.00	1,815.49	\$7,944.00	0.00	\$0.00	152.85	1,968.34
Pathfinder		0.00	\$0.00	0.00	\$0.00	0.00	\$0.00	0.00	\$0.00	16,806.90	16,806.90
Seedskadee		0.00	\$0.00	0.00	\$0.00	0.00	\$0.00	0.00	\$0.00	27,232.72	27,232.72
State Total	5	0.00	\$0.00	0.00	\$0.00	7,519.18	\$2,115,724.61	320.00	\$36,037.42	51,881.88	59,721.06
Grand Total	371	13,969.30	\$20,541,909.10	-494.98	\$2,500,350.10	2,373,033.06	\$584,053,743.22	134,410.81	\$92,234,043.66	7,729,894.78	10,237,338.65

(1)	Als	so in	Georgia	(16)	Als	o in	Virginia	(36)	A1	lso in	New Hampshire
(2)	"	"	California	(17)	"	"	New Mexico	(37)	"	"	Maine
(3)	"	"	Arizona	(18)	"	"	Illinois, Iowa and Wisconsin	(38)	"	"	West Virginia and Pennsylvania
(4)	"	"	Oregon	(19)	"	"	Iowa	(39)	"	"	New York
(5)	"	"	Alabama	(20)	"	"	South Dakota	(40)	"	"	New Jersey
(6)	"	"	Florida	(21)	"	"	Idaho	(41)	"	"	New Hampshire and Vermont
(7)	"	"	South Carolina	(22)	"	"	Kentucky	(42)	"	"	Massachusetts and Vermont
(8)	"	"	Missouri	(23)	"	"	Maryland	(43)	"	"	Massachusetts and New Hampshire
(9)	"	"	Iowa, Minnesota and Wisconsin	(24)	"	"	North Carolina				
(10)	"	"	Nebraska	(25)	"	"	Illinois, Iowa and Minnesota	* -			Counted in another state
(11)	"	"	Illinois	(26)	"	"	Washington	** -			Denotes interests transferred by the FSA
(12)	"	"	Texas	(27)	"	"	Mississippi	FSA	-		Farm Service Agency (Formerly Farmers Home
(13)	"	"	Illinois, Minnesota and Wisconsin	(28)	"	"	Louisiana				Administration, Department of Agriculture)*
(14)	"	"	Tennessee	(34)	"	"	West Virginia and Kentucky				
(15)	"	"	Nevada	(35)	"	"	Pennsylvania and Kentucky				

Wetland Management Districts Map

Wetland Management Districts are comprised of counties in which the Service has acquired or is leasing any wetland or pothole area and is managing them as a Waterfowl Production Area (WPA). The different colors denote the different Districts.

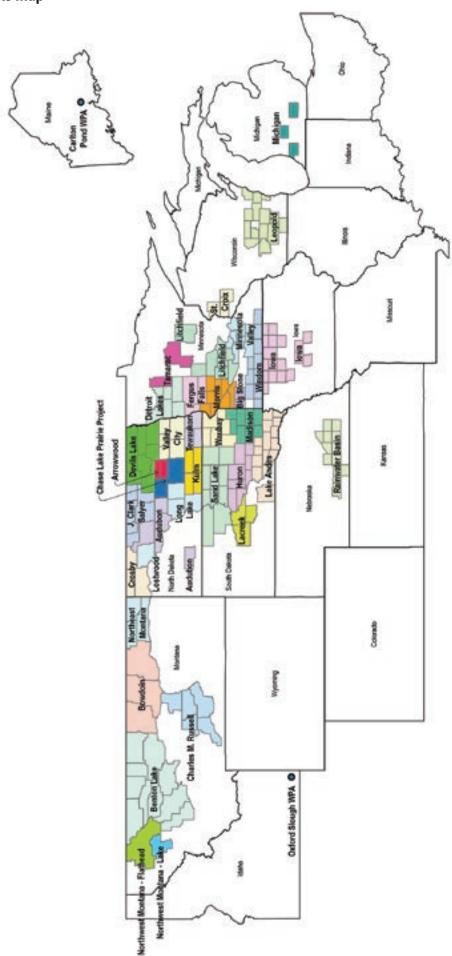


Table 2. Waterfowl Production Areas

			CAL YEAR MBC				CUMULATIV		T END OF FISCA	L YEAR	
		Pur	chased	Easeme	nt or Lease	Puro	hased		nt or Lease	All Other	Total
State and Unit		Acres	Cost	Acres	Cost	Acres	Cost	Acres	Cost	Acres	Acres
Idaho											
Oxford Slough WPA		0.00	\$0.00	0.00	\$0.00	1,878.41	\$530,000.00	0.00	\$0.00	0.00	1,878.41
WPA Total:	1	0.00	\$0.00	0.00	\$0.00	1,878.41	\$530,000.00	0.00	\$0.00	0.00	1,878.41
State Total	1	0.00	\$0.00	0.00	\$0.00	1,878.41	\$530,000.00	0.00	\$0.00	0.00	1,878.41
lowa											
Iowa WMD											
Boone		0.00	\$0.00	0.00	\$0.00	391.33	\$599,600.00	0.00	\$0.00	0.00	391.33
Buena Vista		0.00	\$0.00	0.00	\$0.00	69.09	\$169,000.00	0.00	\$0.00	0.00	69.09
Cerro Gordo		0.00	\$0.00	0.00	\$0.00	2,720.25	\$3,284,677.82	5.70	\$10,200.00	0.00	2,725.95
Clay		0.00	\$0.00	0.00	\$0.00	920.53	\$1,346,106.85	0.00	\$0.00	0.00	920.53
Dickinson		118.87	\$598,710.00	0.00	\$0.00	5,637.48	\$10,006,966.00	84.00	\$37,725.00	635.34	6,356.82
Emmet		119.51	\$854,900.00	0.00	\$0.00	1,974.80	\$3,272,475.00	16.00	\$40,000.00	249.99	2,240.79
Greene		0.00	\$0.00	0.00	\$0.00	1,133.43	\$3,305,500.00	0.00	\$0.00	0.00	1,133.43
Guthrie		0.00	\$0.00	0.00	\$0.00	302.53	\$609,740.00	0.00	\$0.00	0.00	302.53
Hancock		0.00	\$0.00	0.00	\$0.00	802.70	\$545,480.26	7.00	\$2,250.00	27.80	837.50
Kossuth		0.00	\$0.00	0.00	\$0.00	3,519.86	\$7,995,046.98	23.00	\$28,775.00	26.87	3,569.73
Osceola		0.00	\$0.00	0.00	\$0.00	0.00	\$0.00	37.00	\$17,250.00	4.00	41.00
Palo Alto		0.00	\$0.00	0.00	\$0.00	731.81	\$1,180,592.65	176.00	\$222,850.00	58.00	965.81
Pocahontas		0.00	\$0.00	0.00	\$0.00	654.16	\$1,716,400.00	0.00	\$0.00	0.00	654.16
Polk		0.00	\$0.00	0.00	\$0.00	110.00	\$241,500.00	0.00	\$0.00	0.00	110.00
Sac		0.00	\$0.00	0.00	\$0.00	930.45	\$2,493,280.00	0.00	\$0.00	3.97	934.42
Winnebago		0.00	\$0.00	0.00	\$0.00	1,016.95	\$1,138,300.31	105.00	\$54,025.00	0.00	1,121.95
Worth		0.00	\$0.00	0.00	\$0.00	1,491.84	\$1,088,329.87	18.00	\$9,250.00	6.66	1,516.50
		0.00	\$0.00	0.00	\$0.00	1,696.65		0.00	\$9,250.00	0.00	
Wright	10						\$2,615,725.00				1,696.65
WMD Total: State Total	<i>18</i> 18	238.38 238.38	\$1,453,610.00	0.00	\$0.00 \$0.00	24,103.86	\$41,608,720.74	471.70 471.70	\$422,325.00	1,012.63	25,588.19 25,588.19
	10	230.30	\$1,453,610.00	0.00	\$0.00	24,103.86	\$41,608,720.74	4/1./0	\$422,325.00	1,012.63	23,300.19
Maine Carlton Band WBA		0.00	60 00	0.00	60.00	1.000.21	¢10 277 00	0.00	¢0.00	0.00	1.000.01
Carlton Pond WPA		0.00	\$0.00	0.00	\$0.00	1,068.21	\$18,277.08	0.00	\$0.00	0.00	1,068.21
WPA Total: State Total	1 1	0.00 0.00	\$0.00 \$0.00	0.00	\$0.00 \$0.00	1,068.21 1,068.21	\$18,277.08 \$18,277.08	0.00 0.00	\$0.00 \$0.00	0.00 0.00	1,068.21 1,068.21
		0.00	\$0.00	0.00	\$0.00	1,000.21	\$10,277.00	0.00	\$0.00	0.00	1,000.21
Michigan											
Michigan WMD		0.00	60.00	0.00	60.00	110.00	\$ EE0 000 00	0.00	60.00	271 20	201.20
Barry		0.00	\$0.00	0.00	\$0.00	110.00	\$550,000.00	0.00	\$0.00	271.30	381.30
Jackson		0.00	\$0.00	0.00	\$0.00	160.00	\$170,000.00	0.00	\$0.00	500.21	660.21
Van Buren		0.00	\$0.00	0.00	\$0.00	77.08	\$43,600.00	0.00	\$0.00	317.32	394.40
WMD Total:	3	0.00	\$0.00	0.00	\$0.00	347.08	\$763,600.00	0.00	\$0.00	1,088.83	1,435.91
State Total	3	0.00	\$0.00	0.00	\$0.00	347.08	\$763,600.00	0.00	\$0.00	1,088.83	1,435.91
Minnesota			****		***		****		** **		
Marshall WPA		510.00	\$400,400.00	0.00	\$0.00	510.00	\$400,400.00	0.00	\$0.00	0.00	510.00
WPA Total:	50	510.00	\$400,400.00	0.00	\$0.00	510.00	\$400,400.00	0.00	\$0.00	0.00	510.00
Big Stone WMD											
Lincoln		160.00	\$372,000.00	0.00	\$0.00	1,254.01	\$1,218,200.00	1,781.13	\$1,272,346.04	159.95	3,195.09
Lyon		0.00	\$0.00	0.00	\$0.00	1,791.22	\$2,042,220.00	391.20	\$238,105.00	0.00	2,182.42
WMD Total:	2	160.00	\$372,000.00	0.00	\$0.00	3,045.23	\$3,260,420.00	2,172.33	\$1,510,451.04	159.95	5,377.51
Detroit Lakes WMD											
Becker		0.00	\$0.00	0.00	\$0.00	13,213.33	\$5,379,470.56	2,866.93	\$1,375,560.00	47.33	16,127.59
Clay		0.00	\$0.00	28.11	\$30,600.00	10,726.36	\$3,520,045.18	3,624.41	\$937,872.15	953.52	15,304.29
		0.00	\$0.00	0.00	\$0.00	6,087.33	\$1,183,558.90	5,168.54	\$419,361.00	1,131.00	12,386.87
Mahnomen			\$0.00	0.00	\$0.00	1,120.00	\$400,000.00	0.00	\$0.00	4.00	1,124.00
Mahnomen Norman		0.00	\$0.00					2 102 42	\$584,636.34	284.04	15,528.38
		-0.89	\$0.00	78.02	\$55,400.00	13,051.92	\$2,959,552.86	2,192.42	Ψ304,000.04		
Norman	5				\$55,400.00 \$86,000.00	13,051.92 44,198.94	\$2,959,552.86 \$13,442,627.50	13,852.30	\$3,317,429.49	2,419.89	60,471.13
Norman Polk	5	-0.89	\$0.00	78.02		-					60,471.13
Norman Polk <i>WMD Total</i> :	5	-0.89	\$0.00	78.02		-					60,471.13 16,654.17
Norman Polk WMD Total: Fergus Falls WMD	5	-0.89 -0.89	\$0.00 \$0.00	78.02 106.13	\$86,000.00	44,198.94	\$13,442,627.50	13,852.30	\$3,317,429.49	2,419.89	
Norman Polk WMD Total: Fergus Falls WMD Douglas	5	-0.89 -0.89 305.37 0.00	\$0.00 \$0.00 \$610,700.00 \$0.00	78.02 106.13 -79.43 0.00	\$86,000.00 \$4,300.00 \$0.00	9,913.86 10,498.09	\$13,442,627.50 \$3,486,143.20 \$3,992,838.12	13,852.30 6,102.36 3,861.39	\$3,317,429.49 \$983,105.98 \$1,425,904.00	2,419.89 637.95 174.46	16,654.17 14,533.94
Norman Polk WMD Total: Fergus Falls WMD Douglas Grant Otter Tail	5	-0.89 -0.89 305.37	\$0.00 \$0.00 \$610,700.00 \$0.00 \$1,183,200.00	78.02 106.13 -79.43 0.00 4.00	\$86,000.00 \$4,300.00 \$0.00 \$65,850.00	9,913.86 10,498.09 22,706.51	\$13,442,627.50 \$3,486,143.20 \$3,992,838.12 \$10,510,252.26	13,852.30 6,102.36 3,861.39 16,086.77	\$3,317,429.49 \$983,105.98 \$1,425,904.00 \$5,250,362.25	2,419.89 637.95 174.46 991.23	16,654.17 14,533.94 39,784.51
Norman Polk WMD Total: Fergus Falls WMD Douglas Grant Otter Tail Wilkin		-0.89 -0.89 305.37 0.00 622.65 -0.46	\$0.00 \$0.00 \$610,700.00 \$0.00 \$1,183,200.00 \$0.00	78.02 106.13 -79.43 0.00 4.00 0.00	\$86,000.00 \$4,300.00 \$0.00 \$65,850.00	9,913.86 10,498.09 22,706.51 2,432.80	\$13,442,627.50 \$3,486,143.20 \$3,992,838.12 \$10,510,252.26 \$900,064.35	6,102.36 3,861.39 16,086.77 309.00	\$3,317,429.49 \$983,105.98 \$1,425,904.00 \$5,250,362.25 \$93,750.00	2,419.89 637.95 174.46 991.23 95.10	16,654.17 14,533.94 39,784.51 2,836.90
Norman Polk WMD Total: Fergus Falls WMD Douglas Grant Otter Tail	5	-0.89 -0.89 305.37 0.00 622.65	\$0.00 \$0.00 \$610,700.00 \$0.00 \$1,183,200.00	78.02 106.13 -79.43 0.00 4.00	\$86,000.00 \$4,300.00 \$0.00 \$65,850.00	9,913.86 10,498.09 22,706.51	\$13,442,627.50 \$3,486,143.20 \$3,992,838.12 \$10,510,252.26	13,852.30 6,102.36 3,861.39 16,086.77	\$3,317,429.49 \$983,105.98 \$1,425,904.00 \$5,250,362.25	2,419.89 637.95 174.46 991.23	16,654.17 14,533.94 39,784.51

Table 2. Waterfowl Production Areas

		FIS	CAL YEAR MBC	F ACQUIS	ITION		CUMULATIV	L YEAR			
		Puro	chased	Easeme	nt or Lease	Dura	MB		nt or Loop	All Other	Total
State and Unit	-	Acres	Cost	Acres	Cost	Acres	hased Cost	Acres	nt or Lease Cost	Acres	Acres
		ACIGS	CUST	Acies	COST	Acies	COST	ACIES	COST		
Minnesota (Continued)											
Litchfield WMD		16.89	ØE1 27E 00	12.00	\$4 E00 00	12 001 67	¢¢ E¢¢ E02 02	4 70C 70	¢1 102 026 00	200 50	10 077 00
Kandiyohi		0.00	\$51,375.00 \$0.00	-12.00 81.94	\$4,500.00 \$207,700.00	13,901.67 1,720.79	\$6,566,593.93	4,706.73 1,078.46	\$1,102,826.80	269.58 0.00	18,877.98 2,799.25
McLeod Meeker		0.00	\$0.00	0.00	\$0.00	4,866.29	\$3,646,793.00 \$4,157,389.10	2,579.64	\$1,192,344.90 \$1,344,142.00	0.00	7,446.54
Renville		0.00	\$0.00	0.00	\$0.00	1,658.03	\$2,211,040.00	0.00	\$0.00	165.67	1,823.70
Stearns		0.00	\$0.00	0.00	\$0.00	9.173.36	\$3,023,333.87	1,602.81	\$734.660.70	220.70	10,996.87
Todd		0.00	\$0.00	0.00	\$0.00	802.85	\$385,672.20	42.58	\$17,480.00	0.00	845.43
Wright		0.00	\$0.00	0.00	\$0.00	3,070.12	\$6,276,520.90	437.50	\$223,575.00	124.30	3,631.92
WMD Total:	8	16.89	\$51,375.00	69.94	\$212,200.00	35,262.97	\$26,295,343.00	10,447.72	\$4,615,029.40	822.86	46,533.55
Minnesota Valley WMD	U	10.03	\$31,373.00	03.34	\$212,200.00	33,202.37	\$20,293,343.00	10,447.72	φ4,013,023.40	022.00	40,333.33
Blue Earth		0.00	\$0.00	0.00	\$0.00	1,182.77	\$1,657,250.00	735.61	\$1,156,550.00	138.37	2,056.75
Carver		0.00	\$0.00	0.00	\$0.00	0.00	\$0.00	47.57	\$68,976.50	219.00	266.57
Dakota		0.00	\$0.00	0.00	\$0.00	73.90	\$201,747.00	0.00	\$0.00	11.05	84.95
Lesueur		0.00	\$0.00	0.00	\$0.00	356.11	\$525,754.50	242.15	\$222,878.50	85.88	684.14
Rice		0.00	\$0.00	0.00	\$0.00	315.60	\$438,999.35	580.79	\$1,020,141.25	127.50	1,023.89
Scott		0.00	\$0.00	0.00	\$0.00	40.00	\$109,200.00	164.21	\$248,001.00	82.91	287.12
Sibley		0.00	\$0.00	0.00	\$0.00	793.52	\$1,007,681.32	253.25	\$173,190.00	112.36	1,159.13
Steele		0.00	\$0.00	0.00	\$0.00	650.11	\$833,744.00	0.00	\$0.00	16.59	666.70
Waseca		0.00	\$0.00	0.00	\$0.00	248.78	\$408.000.00	0.00	\$0.00	0.00	248.78
WMD Total:	9	0.00	\$0.00	0.00	\$0.00	3.660.79	\$5,182,376.17	2,023.58	\$2,889,737.25	793.66	6,478.03
Morris WMD	3	0.00	ψυ.υυ	0.00	ψ0.00	0,000.73	ψ3,102,070.17	2,020.00	Ψ2,003,707.23	730.00	0,470.00
Big Stone		0.00	\$0.00	470.83	\$725,425.00	11,534.74	\$2,340,945.83	10,320.97	\$4,041,256.16	206.97	22,062.68
Chippewa		0.00	\$0.00	0.00	\$0.00	244.10	\$127,050.00	115.10	\$105,525.00	0.00	359.20
Lac Qui Parle		0.00	\$0.00	83.87	\$81,000.00	3,808.79	\$1,002,339.73	2,020.06	\$995,191.00	308.76	6,137.61
Pope		0.00	\$0.00	165.69	\$166,400.00	13,120.49	\$3,066,945.07	11,445.93	\$3,483,786.70	302.13	24,868.55
Stevens		0.00	\$0.00	8.37	\$16,125.00	9,552.66	\$3,463,001.64	1,242.87	\$386,515.00	139.72	10,935.25
Swift		0.00	\$0.00	40.00	\$46,800.00	7,635.58	\$1,860,080.17	2,167.67	\$987,819.40	224.00	10,027.25
Traverse		0.00	\$0.00	0.00	\$0.00	4,105.55	\$1,469,588.63	1,443.61	\$307,665.00	0.00	5,549.16
Yellow Medicine		0.00	\$0.00	0.00	\$0.00	1,082.68	\$879,683.30	1,113.77	\$822,302.40	332.00	2,528.45
WMD Total:	8	0.00	\$0.00	768.76	\$1,035,750.00	51,084.59	\$14,209,634.37	29,869.98	\$11,130,060.66	1,513.58	82,468.15
Tamarac WMD			,,,,,,,,,,,,,,,,,,,,,,,,,,,,,,,,,,,,,,,		,,,,,,,,,,,,,,,,,,,,,,,,,,,,,,,,,,,,,,,		, , ,	,,,,,,,,,,,,,,,,,,,,,,,,,,,,,,,,,,,,,,,		,, , , , , ,	
Cass		0.00	\$0.00	0.00	\$0.00	0.00	\$0.00	43.00	\$6,000.00	0.00	43.00
Clearwater		0.00	\$0.00	15.50	\$9,600.00	0.00	\$0.00	879.50	\$138,675.00	304.00	1,183.50
WMD Total:	2	0.00	\$0.00	15.50	\$9,600.00	0.00	\$0.00	922.50	\$144,675.00	304.00	1,226.50
Windom WMD			70.00		40,000		71.01		V 1 1/01 010		.,
Cottonwood		0.00	\$0.00	0.00	\$0.00	3,137.96	\$1,681,553.85	233.12	\$132,625.00	354.00	3,725.08
Faribault		0.00	\$0.00	0.00	\$0.00	830.06	\$800,991.80	129.37	\$110,775.00	0.00	959.43
Freeborn		0.00	\$0.00	0.00	\$0.00	1,808.27	\$2,373,017.25	147.99	\$161,650.00	290.61	2,246.87
Jackson		0.00	\$0.00	4.93	\$16,100.00	4,694.97	\$4,497,146.28	428.02	\$658,825.00	0.07	5,123.06
Martin		0.00	\$0.00	0.00	\$0.00	333.89	\$645,369.60	271.65	\$287,184.39	43.00	648.54
Mower		0.00	\$0.00	0.00	\$0.00	0.00	\$0.00	0.00	\$0.00	137.94	137.94
Murray		0.00	\$0.00	107.18	\$246,850.00	2,221.94	\$2,691,477.00	139.04	\$304,725.00	0.00	2,360.98
Nobles		121.75	\$517,400.00	0.00	\$0.00	643.40	\$1,098,202.00	26.00	\$15,600.00	0.00	669.40
Redwood		0.00	\$0.00	62.02	\$48,875.00	0.00	\$0.00	62.02	\$48,875.00	0.00	62.02
Rock		0.00	\$0.00	0.00	\$0.00	0.00	\$0.00	104.79	\$233,950.00	0.00	104.79
Watonwan		0.00	\$0.00	0.00	\$0.00	56.65	\$31,157.50	168.42	\$112,209.80	0.00	225.07
WMD Total:	9	121.75	\$517,400.00	174.13	\$311,825.00	13,727.14	\$13,818,915.28	1,710.42	\$2,066,419.19	825.62	16,263.18
State Total	50	1,735.31	\$3,135,075.00	1,059.03	\$1,725,525.00	197,040.92	\$95,499,014.25	87,358.35	\$33,426,924.26	8,738.30	293,137.57
Montana											
Benton Lake WMD											
Cascade		0.00	\$0.00	0.00	\$0.00	727.46	\$299,606.00	78.00	\$15,550.00	193.50	998.96
Chouteau		0.00	\$0.00	0.00	\$1,042.80	2,136.13	\$538,543.00	661.00	\$29,714.23	280.00	3,077.13
Glacier		0.00	\$0.00	0.00	\$0.00	94.20	\$17,898.00	10,146.83	\$953,495.00	96.50	10,337.53
Hill		0.00	\$0.00	0.00	\$1,332.00	0.00	\$0.00	918.00	\$91,269.00	378.93	1,296.93
Lewis and Clark		0.00	\$0.00	0.00	\$0.00	0.00	\$0.00	3,317.07	\$1,071,782.00	2,810.88	6,127.95
Liberty		0.00	\$0.00	0.00	\$0.00	0.00	\$0.00	428.00	\$14,100.00	0.00	428.00
Pondera		0.00	\$0.00	0.00	\$0.00	640.00	\$93,000.00	8,715.01	\$1,990,000.00	94.96	9,449.97
		279.21	\$1,319,000.00	0.00	\$0.00	1,886.81	\$2,130,084.00	23,203.06	\$6,650,635.00	4,807.60	29,897.47

Table 2. Waterfowl Production Areas

	-	FIS	CAL YEAR MB	CF ACQUIS	TION				T END OF FISCA	L YEAR	
		Puro	chased	Easeme	nt or Lease	Purc	MB hased		nt or Lease	All Other	Total
State and Unit	ŀ	Acres	Cost	Acres	Cost	Acres	Cost	Acres	Cost	Acres	Acres
Montana (Continued)											
Benton Lake WMD											
Teton	*	0.00	\$0.00	0.00	\$0.00	1,486.05	\$376,253.00	5,413.13	\$241,818.00	921.64	7,820.82
Toole		0.00	\$0.00	0.00	\$0.00	4,610.48	\$1,003,964.00	12,161.09	\$916,245.00	5.28	16,776.85
WMD Total:	10	279.21	\$1.319.000.00	0.00	\$2,374.80	11,581.13	\$4,459,348.00	65,041.19	\$11,974,608.23	9,589.29	86,211.61
Bowdoin WMD		270.21	<i>41,616,666.00</i>	0.00	<i>\$2,67.1166</i>	11/001110	\$ 1,100,0 10.00	00,011110	\$11/67 1/666.Z6	0,000.20	00,211101
Blaine		0.00	\$0.00	0.00	\$0.00	2,435.26	\$167,340.00	7,783.93	\$896,395.00	11,783.00	22.002.19
Phillips	*	480.43	\$240,200.00	16,265.58	\$2,387,095.20	7,497.78	\$1,717,063.00	52,716.35	\$5,558,866.38	12,371.71	72.585.84
Valley		0.00	\$0.00	0.00	\$0.00	0.00	\$0.00	201.00	\$28,160.00	0.00	201.00
WMD Total:	3	480.43	\$240,200.00	16,265.58	\$2,387,095.20	9,933.04	\$1,884,403.00	60,701.28	\$6,483,421.38	24,154.71	94,789.03
Charles M. Russell WMD		100110	<i>\$2.10,200.00</i>	70,200.00	<i>\$2,001,000.</i> 20	0,000.01	¢1,001,100.00	00/101120	\$0,100,121100	21,101111	0 1,7 00.00
Golden Valley		0.00	\$0.00	0.00	\$268.60	760.27	\$76,427.00	160.00	\$7,127.15	0.00	920.27
Musselshell		0.00	\$0.00	0.00	\$864.20	532.45	\$163,001.00	160.00	\$13,547.20	0.00	692.45
Petroleum		0.00	\$0.00	0.00	\$0.00	40.00	\$23,800.00	0.00	\$0.00	0.00	40.00
Stillwater		0.00	\$0.00	0.00	\$0.00	1,828.10	\$207,625.00	0.00	\$0.00	0.38	1,828.48
Yellowstone		0.00	\$0.00	0.00	\$0.00	486.42	\$55,600.00	0.00	\$0.00	0.00	486.42
WMD Total:	5	0.00	\$0.00	0.00	\$1,132.80	3,647.24	\$526,453.00	320.00	\$20,674.35	0.38	3,967.62
NE Montana WMD		0.00	ψυ.υυ	0.00	ψ1,102.00	0,017.21	ψ020,100.00	020.00	\$20,07 1.00	0.00	0,007.02
Daniels Daniels		0.00	\$0.00	0.00	\$0.00	1,080.58	\$97,669.00	472.65	\$41,125.00	546.52	2,099.75
Roosevelt		0.00	\$0.00	0.00	\$0.00	179.20	\$14,000.00	7,402.42	\$392,500.00	0.00	7,581.62
Sheridan		0.00	\$0.00	0.00	\$0.00	9,328.01	\$950,442.23	10,030.20	\$699.025.00	2,677.13	22,035.34
WMD Total:	3	0.00	\$0.00	0.00	\$0.00	10,587.79	\$1,062,111.23	17,905.27	\$1,132,650.00	3,223.65	31,716.71
NW Montana - Flathead WMD	J	0.00	Ψ0.00	0.00	\$0.00	10,307.73	ψ1,002,111.23	17,303.27	\$1,132,030.00	0,220.00	31,710.71
Flathead		0.00	\$0.00	0.00	\$0.00	4,410.31	\$2,246,518.00	0.00	\$0.00	807.92	5,218.23
WMD Total:	1	0.00	\$0.00	0.00	\$0.00	4,410.31	\$2,246,518.00	0.00	\$0.00	807.92	5,218.23
NW Montana - Lake WMD		0.00	Ψ0.00	0.00	\$0.00	4,410.51	Ψ2,240,310.00	0.00	Ψ0.00	007.32	3,210.20
Lake	*	0.00	\$0.00	0.00	\$0.00	1,480.86	\$1,460,555.00	4,131.61	\$3,103,430.00	1,949.14	7,561.61
WMD Total:	1	0.00	\$0.00	0.00	\$0.00	1,480.86	\$1,460,555.00	4,131.61	\$3,103,430.00	1,949.14	7,561.61
State Total	23	759.64	\$1,559,200.00	16,265.58	\$2,390,602.80	41,640.37	\$11,639,388.23	148,099.35	\$22,714,783.96	39,725.09	229,464.81
Nebraska		700.0	41,000,	10,200.00	+ 2,000,002.00	11,010.07	411/000/000.20	110,000.00	4	55/220.00	
Rainwater Basin WMD											
Adams		0.00	\$0.00	0.00	\$0.00	160.00	\$110,000.00	0.00	\$11,316.89	234.56	394.56
Clay		0.00	\$0.00	0.00	\$0.00	4.216.27	\$1,622,444.00	0.80	\$0.00	2,913.78	7,130.85
Fillmore		0.00	\$0.00	0.00	\$0.00	2,937.60	\$1,142,453.00	6.60	\$24.00	638.90	3,583.10
Franklin		0.00	\$0.00	0.00	\$0.00	1,625.96	\$402.698.00	0.00	\$0.00	319.24	1,945.20
Gosper		0.00	\$0.00	0.00	\$0.00	1,451.50	\$233,923.00	0.00	\$0.00	0.00	1,451.50
Hall	*	0.00	\$0.00	0.00	\$0.00	328.77	\$433,000.00	0.00	\$0.00	320.70	649.47
Hamilton	*	0.00	\$0.00	0.00	\$0.00	400.00	\$407,450.00	0.00	\$5,899.02	785.17	1,185.17
Kearney	*	0.00	\$0.00	0.00	\$0.00	2,874.43	\$657,681.00	0.00	\$0.00	253.98	3,128.41
Phelps		0.00	\$0.00	0.00	\$0.00	4,195.14	\$3,052,111.00	0.00	\$0.00	626.39	4,821.53
Polk FSA	**	0.00	\$0.00	0.00	\$0.00	0.00	\$0.00	0.00	\$0.00	140.78	140.78
Saline FSA	**	0.00				0.00		0.00	\$0.00	104.35	104.35
DOUBLE FOR			SHIDH	[][]	ድበ በብ	በ በበ	ደበ በብ				107.00
			\$0.00 \$0.00	0.00	\$0.00 \$0.00	0.00 278 67	\$0.00 \$101 746 45				620 02
Seward	*	0.00	\$0.00	0.00	\$0.00	278.67	\$101,746.45	0.00	\$0.00	342.31	620.98
Seward York		0.00	\$0.00 \$0.00	0.00	\$0.00 \$0.00	278.67 679.20	\$101,746.45 \$194,429.00	0.00 0.00	\$0.00 \$0.00	342.31 372.86	1,052.06
Seward York WMD Total:	11	0.00 0.00 <i>0.00</i>	\$0.00 \$0.00 <i>\$0.00</i>	0.00 0.00 <i>0.00</i>	\$0.00 \$0.00 <i>\$0.00</i>	278.67 679.20 19,147.54	\$101,746.45 \$194,429.00 \$8,357,935.45	0.00 0.00 7.40	\$0.00 \$0.00 <i>\$17,239.91</i>	342.31 372.86 7,053.02	1,052.06 <i>26,207.96</i>
Seward York WMD Total: State Total		0.00	\$0.00 \$0.00	0.00	\$0.00 \$0.00	278.67 679.20	\$101,746.45 \$194,429.00	0.00 0.00	\$0.00 \$0.00	342.31 372.86	1,052.06
Seward York WMD Total: State Total North Dakota	11	0.00 0.00 <i>0.00</i>	\$0.00 \$0.00 <i>\$0.00</i>	0.00 0.00 <i>0.00</i>	\$0.00 \$0.00 <i>\$0.00</i>	278.67 679.20 19,147.54	\$101,746.45 \$194,429.00 \$8,357,935.45	0.00 0.00 7.40	\$0.00 \$0.00 <i>\$17,239.91</i>	342.31 372.86 7,053.02	1,052.06 <i>26,207.96</i>
Seward York WMD Total: State Total North Dakota Arrowwood WMD	11	0.00 0.00 0.00 0.00	\$0.00 \$0.00 <i>\$0.00</i> \$0.00	0.00 0.00 0.00 0.00	\$0.00 \$0.00 \$0.00 \$0.00	278.67 679.20 19,147.54 19,147.54	\$101,746.45 \$194,429.00 \$8,357,935.45 \$8,357,935.45	0.00 0.00 7.40 7.40	\$0.00 \$0.00 \$17,239.91 \$17,239.91	342.31 372.86 7,053.02 7,053.02	1,052.06 26,207.96 26,207.96
Seward York WMD Total: State Total North Dakota Arrowwood WMD Eddy	11 11	0.00 0.00 0.00 0.00	\$0.00 \$0.00 \$0.00 \$0.00	0.00 0.00 0.00 0.00	\$0.00 \$0.00 \$0.00 \$0.00 \$0.00	278.67 679.20 19,147.54 19,147.54	\$101,746.45 \$194,429.00 \$8,357,935.45 \$8,357,935.45 \$498,001.00	0.00 0.00 <i>7.40</i> 7.40 11,810.63	\$0.00 \$0.00 \$17,239.91 \$17,239.91 \$314,995.00	342.31 372.86 7,053.02 7,053.02 446.34	1,052.06 26,207.96 26,207.96
Seward York WMD Total: State Total North Dakota Arrowwood WMD Eddy Foster	11 11 *	0.00 0.00 0.00 0.00 0.00	\$0.00 \$0.00 \$0.00 \$0.00 \$0.00	0.00 0.00 0.00 0.00 0.00	\$0.00 \$0.00 \$0.00 \$0.00 \$0.00	278.67 679.20 19,147.54 19,147.54 4,627.21 1,487.07	\$101,746.45 \$194,429.00 \$8,357,935.45 \$8,357,935.45 \$498,001.00 \$96,568.00	0.00 0.00 7.40 7.40 11,810.63 6,946.00	\$0.00 \$0.00 \$17,239.91 \$17,239.91 \$314,995.00 \$239,015.00	342.31 372.86 7,053.02 7,053.02 446.34 0.00	1,052.06 26,207.96 26,207.96 16,884.18 8,433.07
Seward York WMD Total: State Total North Dakota Arrowwood WMD Eddy Foster WMD Total:	11 11	0.00 0.00 0.00 0.00	\$0.00 \$0.00 \$0.00 \$0.00	0.00 0.00 0.00 0.00	\$0.00 \$0.00 \$0.00 \$0.00 \$0.00	278.67 679.20 19,147.54 19,147.54	\$101,746.45 \$194,429.00 \$8,357,935.45 \$8,357,935.45 \$498,001.00	0.00 0.00 <i>7.40</i> 7.40 11,810.63	\$0.00 \$0.00 \$17,239.91 \$17,239.91 \$314,995.00	342.31 372.86 7,053.02 7,053.02 446.34	1,052.06 26,207.96 26,207.96 16,884.18 8,433.07
Seward York WMD Total: State Total North Dakota Arrowwood WMD Eddy Foster WMD Total: Audubon WMD	11 11 *	0.00 0.00 0.00 0.00 0.00	\$0.00 \$0.00 \$0.00 \$0.00 \$0.00 \$0.00	0.00 0.00 0.00 0.00 0.00 0.00 0.00	\$0.00 \$0.00 \$0.00 \$0.00 \$0.00 \$0.00 \$0.00	278.67 679.20 19,147.54 19,147.54 4,627.21 1,487.07 6,114.28	\$101,746.45 \$194,429.00 \$8,357,935.45 \$8,357,935.45 \$498,001.00 \$96,568.00 \$594,569.00	0.00 7.40 7.40 11,810.63 6,946.00 18,756.63	\$0.00 \$0.00 \$17,239.91 \$17,239.91 \$314,995.00 \$239,015.00 \$554,010.00	342.31 372.86 7,053.02 7,053.02 446.34 0.00 446.34	1,052.06 26,207.96 26,207.96 16,884.18 8,433.07 25,317.25
Seward York WMD Total: State Total North Dakota Arrowwood WMD Eddy Foster WMD Total: Audubon WMD Hettinger	11 11 *	0.00 0.00 0.00 0.00 0.00 0.00 0.00	\$0.00 \$0.00 \$0.00 \$0.00 \$0.00 \$0.00 \$0.00	0.00 0.00 0.00 0.00 0.00 0.00 0.00	\$0.00 \$0.00 \$0.00 \$0.00 \$0.00 \$0.00 \$0.00 \$0.00	278.67 679.20 19,147.54 19,147.54 4,627.21 1,487.07 6,114.28	\$101,746.45 \$194,429.00 \$8,357,935.45 \$8,357,935.45 \$498,001.00 \$96,568.00 \$594,569.00	0.00 7.40 7.40 11,810.63 6,946.00 18,756.63	\$0.00 \$0.00 \$17,239.91 \$17,239.91 \$314,995.00 \$239,015.00 \$554,010.00	342.31 372.86 7,053.02 7,053.02 446.34 0.00 446.34 1,202.60	1,052.06 26,207.96 26,207.96 16,884.18 8,433.07 25,317.25
Seward York WMD Total: State Total North Dakota Arrowwood WMD Eddy Foster WMD Total: Audubon WMD Hettinger McLean	11 11 *	0.00 0.00 0.00 0.00 0.00 0.00 0.00 0.0	\$0.00 \$0.00 \$0.00 \$0.00 \$0.00 \$0.00 \$0.00 \$0.00	0.00 0.00 0.00 0.00 0.00 0.00 0.00 0.0	\$0.00 \$0.00 \$0.00 \$0.00 \$0.00 \$0.00 \$0.00 \$0.00 \$75,675.00	278.67 679.20 19,147.54 19,147.54 4,627.21 1,487.07 6,114.28 0.00 4,219.10	\$101,746.45 \$194,429.00 \$8,357,935.45 \$8,357,935.45 \$498,001.00 \$96,568.00 \$594,569.00 \$0.00 \$536,234.00	0.00 7.40 7.40 11,810.63 6,946.00 18,756.63 0.00 23,297.00	\$0.00 \$0.00 \$17,239.91 \$17,239.91 \$314,995.00 \$239,015.00 \$554,010.00 \$1,648,665.00	342.31 372.86 7,053.02 7,053.02 446.34 0.00 446.34 1,202.60 23,128.43	1,052.06 26,207.96 26,207.96 16,884.18 8,433.07 25,317.25 1,202.60 50,644.53
Seward York WMD Total: State Total North Dakota Arrowwood WMD Eddy Foster WMD Total: Audubon WMD Hettinger McLean Mercer	11 11 *	0.00 0.00 0.00 0.00 0.00 0.00 0.00 0.0	\$0.00 \$0.00 \$0.00 \$0.00 \$0.00 \$0.00 \$0.00 \$0.00 \$0.00	0.00 0.00 0.00 0.00 0.00 0.00 0.00 226.00 0.00	\$0.00 \$0.00 \$0.00 \$0.00 \$0.00 \$0.00 \$0.00 \$75,675.00 \$0.00	278.67 679.20 19,147.54 19,147.54 4,627.21 1,487.07 6,114.28 0.00 4,219.10 0.00	\$101,746.45 \$194,429.00 \$8,357,935.45 \$8,357,935.45 \$498,001.00 \$96,568.00 \$594,569.00 \$536,234.00 \$0.00	0.00 7.40 7.40 11,810.63 6,946.00 18,756.63 0.00 23,297.00	\$0.00 \$0.00 \$17,239.91 \$17,239.91 \$314,995.00 \$239,015.00 \$554,010.00 \$1,648,665.00 \$0.00	342.31 372.86 7,053.02 7,053.02 446.34 0.00 446.34 1,202.60 23,128.43 942.00	1,052.06 26,207.96 26,207.96 16,884.18 8,433.07 25,317.25 1,202.60 50,644.53 942.00
Seward York WMD Total: State Total North Dakota Arrowwood WMD Eddy Foster WMD Total: Audubon WMD Hettinger McLean	11 11 *	0.00 0.00 0.00 0.00 0.00 0.00 0.00 0.0	\$0.00 \$0.00 \$0.00 \$0.00 \$0.00 \$0.00 \$0.00 \$0.00	0.00 0.00 0.00 0.00 0.00 0.00 0.00 0.0	\$0.00 \$0.00 \$0.00 \$0.00 \$0.00 \$0.00 \$0.00 \$0.00 \$75,675.00	278.67 679.20 19,147.54 19,147.54 4,627.21 1,487.07 6,114.28 0.00 4,219.10	\$101,746.45 \$194,429.00 \$8,357,935.45 \$8,357,935.45 \$498,001.00 \$96,568.00 \$594,569.00 \$0.00 \$536,234.00	0.00 7.40 7.40 11,810.63 6,946.00 18,756.63 0.00 23,297.00	\$0.00 \$0.00 \$17,239.91 \$17,239.91 \$314,995.00 \$239,015.00 \$554,010.00 \$1,648,665.00	342.31 372.86 7,053.02 7,053.02 446.34 0.00 446.34 1,202.60 23,128.43	1,052.06 26,207.96 26,207.96 16,884.18 8,433.07 25,317.25 1,202.60 50,644.53

Table 2. Waterfowl Production Areas

		FIS	CAL YEAR MBO	CF ACQUIS	TION				T END OF FISCA	L YEAR	
		Purc	hased	Easeme	nt or Lease	Dura	:hased		nt or Lease	All Other	Total
State and Unit	F	Acres	Cost	Acres	Cost	Acres	Cost	Acres	Cost	Acres	Acres
North Dakota (Continued)											
Chase Lake Prairie Project	WMD										
Stutsman	*	0.00	\$0.00	1,272.00	\$1,041,238.00	23,403.35	\$1,308,016.00	46,989.99	\$2,715,978.00	37,314.23	107,707.57
Wells	*	0.00	\$0.00	48.00	\$17,425.00	7,471.61	\$1,153,059.00	13,843.00	\$755,627.00	6,507.34	27,821.95
WMD Total:	2	0.00	\$0.00	1,320.00	\$1,058,663.00	30,874.96	\$2,461,075.00	60,832.99	\$3,471,605.00	43,821.57	135,529.52
Crosby WMD											
Burke		0.00	\$0.00	58.00	\$11,475.00	3,545.96	\$180,068.00	26,862.00	\$733,055.00	20,161.14	50,569.10
Divide		0.00	\$0.00	374.00	\$68,650.00	9,444.62	\$474,790.00	35,779.09	\$811,110.00	11,217.66	56,441.37
Williams	*	0.00	\$0.00	18.00	\$2,450.00	4,163.17	\$278,057.00	8,542.00	\$258,075.00	1,844.86	14,550.03
WMD Total:	3	0.00	\$0.00	450.00	\$82,575.00	17,153.75	\$932,915.00	71,183.09	\$1,802,240.00	33,223.66	121,560.50
Devils Lake WMD											
Benson	*	0.00	\$0.00	232.00	\$155,000.00	7,296.77	\$607,908.00	36,098.81	\$1,236,655.00	8,925.55	52,321.13
Cavalier	*	0.00	\$0.00	0.00	\$0.00	10,129.12	\$1,354,471.00	13,920.00	\$403,040.00	1,272.71	25,321.83
Grand Forks	*	0.00	\$0.00	0.00	\$0.00	6,774.43	\$1,594,422.05	1,118.00	\$46,485.00	641.26	8,533.69
Nelson	*	0.00	\$0.00	0.00	\$0.00	3,203.23	\$174,341.00	37,856.70	\$1,336,445.00	2,845.12	43,905.05
Pembina	*	0.00	\$0.00	0.00	\$0.00	2,258.56	\$218,677.00	139.00	\$1,900.00	293.90	2,691.46
Ramsey	*	0.00	\$0.00 \$0.00	0.00 285.00	\$0.00 \$107,350.00	8,183.04 3,837.02	\$1,144,252.00 \$494,146.00	29,524.00 24,646.40	\$1,041,285.00 \$616,340.00	2,059.39 6,672.35	39,766.43 35,155.77
Towner Walsh	*	0.00	\$0.00	65.00	\$107,350.00	1,393.19	\$494,146.00	8,320.00	\$171,500.00	1,234.63	10,947.82
WMD Total:	8	0.00	\$0.00 \$0.00	582.00	\$315,050.00	43,075.36	\$5,686,345.05	151,622.91	\$4,853,650.00	23,944.91	218,643.18
J. Clark Salyer WMD	U	0.00	ψ0.00	302.00	ψ515,030.00	40,070.00	ψ3,000,043.03	131,022.31	ψ+,033,030.00	20,044.01	210,040.10
Bottineau Bottineau	*	0.00	\$0.00	0.00	\$0.00	2,334.06	\$200,763.00	30,368.69	\$1,758,930.00	1,305.00	34,007.75
Mchenry	*	0.00	\$0.00	75.00	\$41,850.00	4,888.80	\$374,404.50	32,029.00	\$1,350,095.00	34,226.59	71,144.39
Pierce	*	0.00	\$0.00	0.00	\$0.00	8,403.66	\$936,855.00	37,684.00	\$1,518,060.00	12,815.08	58,902.74
Renville		0.00	\$0.00	61.00	\$48,475.00	311.09	\$23,523.00	17,028.00	\$1,890,140.00	54.60	17,393.69
Rolette		0.00	\$0.00	137.00	\$77,125.00	5,685.92	\$759,347.00	20,804.01	\$690,820.00	722.96	27,212.89
WMD Total:	5	0.00	\$0.00	273.00	\$167,450.00	21,623.53	\$2,294,892.50	137,913.70	\$7,208,045.00	49,124.23	208,661.46
Kulm WMD											
Dickey	*	0.00	\$0.00	1,671.00	\$2,074,625.00	9,735.40	\$1,150,816.00	30,696.80	\$3,925,700.00	18,500.18	58,932.38
La Moure	*	0.00	\$0.00	1,492.00	\$2,705,825.00	4,799.96	\$505,095.00	16,208.25	\$3,925,999.00	2,629.31	23,637.52
Logan	*	0.00	\$0.00	244.00	\$76,850.00	11,226.24	\$1,006,598.00	39,609.50	\$1,338,186.00	23,515.36	74,351.10
Mcintosh	*	0.00	\$0.00	414.00	\$94,300.00	17,373.48	\$1,368,865.00	31,235.00	\$984,285.00	14,359.12	62,967.60
WMD Total:	4	0.00	\$0.00	3,821.00	\$4,951,600.00	43,135.08	\$4,031,374.00	117,749.55	\$10,174,170.00	59,003.97	219,888.60
Long Lake WMD											
Burleigh	*	0.00	\$0.00	20.00	\$4,075.00	9,451.44	\$1,899,164.00	27,762.10	\$923,450.00	37,892.17	75,105.71
Emmons	*	0.00	\$0.00	0.00	\$0.00	3,135.29	\$174,321.75	12,593.00	\$479,450.00	3,992.72	19,721.01
Kidder		0.00	\$0.00	0.00	\$0.00	5,547.52	\$438,439.00	65,066.02	\$1,109,380.00	46,656.79	117,270.33
WMD Total:	3	0.00	\$0.00	20.00	\$4,075.00	18,134.25	\$2,511,924.75	105,421.12	\$2,512,280.00	88,541.68	212,097.05
Lostwood WMD	*	0.00	¢ 0.00	92.00	¢EC 27E 00	0.005.10	\$040 GG1 00	21 001 00	¢1 049 121 00	27 721 20	70 607 20
Mountrail WMD Total:	1	0.00	\$0.00 \$0.00	83.00 <i>83.00</i>	\$56,275.00 \$56,275.00	9,905.10 <i>9,905.10</i>	\$940,661.00 \$940,661.00	31,981.00 31,981.00	\$1,048,131.00 \$1,048,131.00	37,721.28 <i>37,721.28</i>	79,607.38 79,607.38
Tewaukon WMD	,	0.00	φυ.υυ	03.00	φυυ,270.00	a,aua.10	φυ+υ,υυ1.00	31,301.00	φ1,0 4 0,131.00	31,121.20	10,001.30
Ransom		0.00	\$0.00	0.00	\$0.00	4,315.02	\$617,357.00	20,831.08	\$1,716,475.00	3,959.58	29,105.68
Richland		348.55	\$690,129.00	0.00	\$0.00	6,420.80	\$1,676,181.00	2,261.80	\$427,620.00	4,886.32	13,568.92
Sargent	*	0.00	\$0.00	-0.80	\$0.00	3,537.46	\$305,439.00	14,591.60	\$1,002,610.00	10,022.25	28,151.31
WMD Total:	3	348.55	\$690,129.00	-0.80	\$0.00	14,273.28	\$2,598,977.00	37,684.48	\$3,146,705.00	18,868.15	70,825.91
Valley City WMD											
Barnes	*	0.00	\$0.00	57.00	\$59,400.00	6,661.68	\$958,087.00	20,093.00	\$2,304,085.00	2,347.51	29,102.19
Cass		0.00	\$0.00	0.00	\$0.00	3,439.89	\$628,344.00	1,709.00	\$133,825.00	50.90	5,199.79
Griggs		0.00	\$0.00	169.00	\$120,875.00	3,069.46	\$373,990.00	16,846.00	\$657,705.00	259.25	20,174.71
Steele		0.00	\$0.00	0.00	\$0.00	3,249.25	\$538,345.00	4,045.00	\$274,320.00	359.30	7,653.55
Traill		0.00	\$0.00	0.00	\$0.00	719.36	\$75,109.00	233.00	\$4,830.00	1.00	953.36
WMD Total:	5	0.00	\$0.00	226.00	\$180,275.00	17,139.64	\$2,573,875.00	42,926.00	\$3,374,765.00	3,017.96	63,083.60
State Total	41	348.55	\$690,129.00	7,323.20	\$7,029,538.00	239,178.43	\$26,120,480.30	872,600.42	\$43,132,500.00	428,503.46	1,540,282.31
South Dakota											
Huron WMD							A		***		
Beadle	*	0.00	\$0.00	1,145.60	\$514,850.00	7,419.36	\$1,855,212.69	46,807.55	\$8,909,490.00	1,892.59	56,119.50
Buffalo	*	0.00	\$0.00	0.00	\$0.00	0.00	\$0.00	2,631.06	\$478,453.00	6,393.23	9,024.29
Hand	*	0.00	\$0.00	4,741.97	\$2,756,950.00	3,670.56	\$580,260.35	69,043.87	\$11,844,374.00	5,953.88	78,668.31

Table 2. Waterfowl Production Areas

		FISC	CAL YEAR MBO	F ACQUIS	TION				T END OF FISCA	L YEAR	
		Purc	hased	Easeme	nt or Lease	Duro	MB hased		nt or Loopo	All Other	Total
State and Unit	-	Acres	Cost	Acres	Cost	Acres	cnased Cost	Easeme Acres	nt or Lease Cost	Acres	Acres
South Dakota (Continued)		Acics	0031	Acics	0031	Acics	OUST	Acics	0031		
Huron WMD											
Hughes		0.00	\$0.00	0.00	\$0.00	455.99	\$82,800.00	3,260.89	\$444,875.00	4.20	3,721.08
Hyde	*	0.00	\$0.00	2,455.35	\$944,275.00	0.00	\$0.00	34,584.69	\$4,054,660.00	13,219.29	47,803.98
Jerauld	*	0.00	\$0.00	91.11	\$73,350.00	1,430.40	\$217,041.00	25,530.83	\$3,227,390.00	894.70	27,855.93
Sanborn	*	0.00	\$0.00	317.22	\$250,775.00	93.00	\$5,250.00	43,366.01	\$7,588,020.00	568.20	44,027.21
Sully	*	0.00	\$0.00	0.00	\$0.00	266.48	\$9,993.00	4,072.73	\$626,590.00	1,983.48	6,322.69
WMD Total:	8	0.00	\$0.00	8,751.25	\$4,540,200.00	13,335.79	\$2,750,557.04	229,297.63	\$37,173,852.00	30,909.57	273,542.99
Lacreek WMD											
Haakon FSA	**	0.00	\$0.00	0.00	\$0.00	0.00	\$0.00	0.00	\$0.00	1,806.10	1,806.10
Jones FSA	××	0.00	\$0.00	0.00	\$0.00	0.00	\$0.00	0.00	\$0.00	221.97	221.97
Stanley FSA	**	0.00	\$0.00	0.00	\$0.00	0.00	\$0.00	0.00	\$0.00	1,430.30	1,430.30
WMD Total:	0	0.00	\$0.00	0.00	\$0.00	0.00	\$0.00	0.00	\$0.00	3,458.37	3,458.37
Lake Andes WMD											
Aurora	*	0.00	\$0.00	911.96	\$504,325.00	4,876.08	\$798,316.00	41,686.01	\$8,184,795.00	909.42	47,471.51
Bon Homme	*	0.00	\$0.00	0.00	\$0.00	1,174.17	\$323,624.90	403.00	\$217,130.00	323.54	1,900.71
Brule		0.00	\$0.00	496.00	\$348,975.00	1,074.13	\$89,404.00	21,928.74	\$3,821,980.00	1,599.37	24,602.24
Charles Mix	*	0.00	\$0.00	0.00	\$0.00	4,110.82	\$1,162,147.00	8,988.41	\$1,819,935.00	1,396.31	14,495.54
Clay	*	0.00	\$0.00	0.00	\$0.00	40.00	\$8,000.00	7.00	\$200.00	52.50	99.50
Davison	*	0.00	\$0.00	0.00	\$0.00	229.92	\$24,540.00	778.67	\$415,465.00	175.10	1,183.69
Douglas	*	0.00	\$0.00	0.00	\$0.00	3,852.05	\$647,691.00	4,093.28	\$521,450.00	619.27	8,564.60
Hanson	*	0.00	\$0.00	324.80	\$366,250.00	1,075.60	\$281,853.00	3,726.81	\$1,245,030.00	132.80	4,935.21
Hutchinson	*	0.00	\$0.00	0.00	\$0.00	789.51	\$227,646.25	1,057.00	\$151,075.00	172.50	2,019.01
Lincoln		0.00	\$0.00	0.00	\$0.00	177.22	\$39,925.00	300.50	\$112,645.00	0.00	477.72
Tripp FSA	**	0.00	\$0.00	0.00	\$0.00	0.00	\$0.00	0.00	\$0.00	5.90	5.90
Turner	*	0.00	\$0.00	0.00	\$0.00	991.73	\$727,444.90	353.00	\$106,090.00	126.90	1,471.63
Union		0.00	\$0.00	0.00	\$0.00	96.02	\$22,331.00	0.00	\$0.00	0.00	96.02
Yankton		0.00	\$0.00	0.00	\$0.00	294.63	\$128,562.00	123.00	\$5,375.00	365.60	783.23
WMD Total:	13	0.00	\$0.00	1,732.76	\$1,219,550.00	18,781.88	\$4,481,485.05	83,445.42	\$16,601,170.00	5,879.21	108,106.51
Madison WMD											
Brookings	*	0.00	\$0.00	0.00	\$0.00	6,159.47	\$1,650,276.70	7,976.05	\$2,188,866.00	4,303.31	18,438.83
Deuel	*	0.00	\$0.00	128.00	\$74,875.00	3,228.87	\$492,022.00	28,829.29	\$4,094,075.00	8,005.21	40,063.37
Hamlin	*	0.00	\$0.00	0.00	\$0.00	3,375.89	\$943,938.00	6,242.74	\$1,130,630.00	323.90	9,942.53
Kingsbury	*	0.00	\$0.00	52.00	\$19,750.00	5,256.36	\$1,258,255.50	25,621.20	\$4,060,103.00	5,217.19	36,094.75
Lake	*	0.00	\$0.00	0.00	\$0.00	5,672.95	\$1,296,457.75	6,657.32	\$1,953,635.00	917.12	13,247.39
McCook	*	0.00	\$0.00	107.00	\$202,475.00	3,362.96	\$680,845.60	7,018.31	\$1,582,120.00	835.37	11,216.64
Miner	*	0.00	\$0.00	1,541.13		1,545.87	\$153,695.00	28,359.28	\$8,840,665.00	1,299.80	31,204.95
Minnehaha	*	0.00	\$0.00	0.00	\$0.00	4,606.03	\$1,342,286.00	1,720.44	\$387,620.00	27.60	6,354.07
Moody		0.00	\$0.00	0.00	\$0.00	2,903.78	\$927,478.85	1,959.02	\$645,930.00	828.37	5,691.17
WMD Total:	9	0.00	\$0.00	1,828.13	\$1,425,375.00	36,112.18	\$8,745,255.40	114,383.65	\$24,883,644.00	21,757.87	172,253.70
Sand Lake WMD		41.10	040,000,00	014 50	#000 0E0 00	4 100 10	#00F F00 00	E0 0E4 00	A7 715 700 00	1.000.70	FO 174 70
Brown		41.19	\$46,300.00	614.58	\$393,050.00	4,136.12	\$865,523.80	52,354.86	\$7,715,700.00	1,683.72	58,174.70
Campbell	**	0.00	\$0.00	38.00	\$18,625.00	1,919.71	\$185,541.00	26,366.51	\$2,408,230.00	2,495.74	30,781.96
Corson FSA	**	0.00	\$0.00	0.00	\$0.00	0.00	\$0.00	0.00	\$0.00	1,105.90	1,105.90
Dewey FSA	*	0.00	\$0.00	0.00	\$0.00	0.00	\$0.00	0.00	\$0.00	2,361.80	2,361.80
Edmunds	*	0.00	\$0.00	1,518.16	\$1,075,750.00	9,037.86	\$1,767,201.00	134,056.39	\$15,350,935.00	2,839.88	145,934.13
Faulk	*	160.00 -398.38	\$232,000.00	1,513.03	\$1,001,700.00	2,726.88 18,856.28	\$712,995.00	139,505.96	\$12,412,790.00	3,721.36	145,954.20
Mcpherson	*		\$0.00	2,288.23	\$599,525.00 \$945,675.00		\$3,375,636.80	149,023.23	\$9,688,415.00	14,597.35	182,476.86
Potter Spink	*	0.00	\$0.00	1,351.34		652.63	\$71,179.00	27,723.94	\$2,976,355.00	531.50	28,908.07 33,144.54
Spink Walworth	*	-13.00 -254.00	\$0.00 \$0.00	464.93 1,175.25	\$338,250.00 \$335,025.00	2,220.86 1,270.54	\$399,130.00 \$191,800.00	29,615.48 22,592.69	\$4,649,250.00 \$2,229,115.00	1,308.20 853.30	24,716.53
WMD Total:	8	-254.00 -464.19				-					
	ŏ	-404.13	\$278,300.00	8,963.52	\$4,707,600.00	40,820.88	\$7,569,006.60	581,239.06	\$57,430,790.00	31,498.75	653,558.69
Waubay WMD Clark	*	-1,106.03	\$0.00	805.46	\$404,775.00	/ 767 OF	\$814,503.90	46,960.74	\$3,514,225.00	2,238.43	53,966.22
Codington	*	-1,106.03	\$0.00	0.00	\$404,775.00	4,767.05 4,515.08	\$814,503.90	11,117.17	\$3,514,225.00	1,946.81	17,579.06
		-120.00	\$0.00	0.00	\$0.00	6,461.27	\$847,107.00	45,269.19	\$3,345,045.00	2,217.91	53,948.37
Day		0.00	\$0.00	666.53	\$433,825.00	5,362.99	\$1,005,000.00	24,711.72	\$4,127,185.00	437.85	30,512.56
Grant							ar 0000 000 00		.n+ .t / .t 00 UU		

Table 2. Waterfowl Production Areas

		FISCAL YEAR MBCF ACQUISITION				CUMULATIVE TOTALS AT END OF FISCAL YEAR						
		D	hased	F	ent or Lease		ME	BCF				
		Purc	naseu	caseme	ent or Lease	Purc	chased	Easeme	ent or Lease	All Other	Total	
State and Unit		Acres	Cost	Acres	Cost	Acres	Cost	Acres	Cost	Acres	Acres	
South Dakota (Continued)												
Waubay WMD												
Roberts	*	-399.60	\$0.00	423.95	\$211,175.00	4,751.13	\$823,410.80	52,113.12	\$3,987,650.00	2,885.27	59,749.52	
WMD Total:	6	-2,411.41	\$0.00	2,220.94	\$1,183,000.00	35,744.48	\$6,296,788.40	238,991.85	\$20,747,576.00	11,448.22	286,184.55	
State Total 4	4	-2,875.60	\$278,300.00	23,496.60	\$13,075,725.00	144,795.21	\$29,843,092.49	1,247,357.61	\$156,837,032.00	104,951.99	1,497,104.81	
Wisconsin												
Leopold WMD												
Adams		0.00	\$0.00	0.00	\$0.00	344.00	\$172,500.00	0.00	\$0.00	0.00	344.00	
Columbia		82.10	\$332,000.00	0.00	\$0.00	3,745.43	\$5,354,951.45	0.00	\$0.00	97.85	3,843.28	
Dane		0.00	\$0.00	0.00	\$0.00	1,671.36	\$2,979,875.65	0.00	\$0.00	117.21	1,788.57	
Dodge		0.00	\$0.00	0.00	\$0.00	698.98	\$1,079,141.16	0.43	\$1,000.00	154.81	854.22	
Fond Du Lac		0.00	\$0.00	0.00	\$0.00	881.06	\$1,699,888.00	0.00	\$0.00	373.84	1,254.90	
Jefferson		0.00	\$0.00	0.00	\$0.00	249.79	\$241,239.00	0.00	\$0.00	62.00	311.79	
Manitowoc		0.00	\$0.00	0.00	\$0.00	256.13	\$186,000.00	0.00	\$0.00	75.00	331.13	
Marquette		0.00	\$0.00	0.00	\$0.00	259.97	\$119,480.00	0.00	\$0.00	0.00	259.97	
Ozaukee		0.00	\$0.00	0.00	\$0.00	709.30	\$1,591,413.40	0.00	\$0.00	0.00	709.30	
Rock		0.00	\$0.00	0.00	\$0.00	349.32	\$302,358.71	0.00	\$0.00	100.00	449.32	
Sauk		2.71	\$55,000.00	0.00	\$0.00	26.87	\$191,000.00	0.00	\$0.00	210.88	237.75	
Sheboygan		13.11	\$42,000.00	0.00	\$0.00	499.03	\$1,364,636.94	0.00	\$0.00	311.99	811.02	
Waushara		0.00	\$0.00	0.00	\$0.00	232.30	\$243,000.00	0.00	\$6,000.00	0.00	232.30	
Winnebago		0.00	\$0.00	0.00	\$0.00	1,870.13	\$1,348,651.00	0.00	\$0.00	249.24	2,119.37	
WMD Total:	4	97.92	\$429,000.00	0.00	\$0.00	11,793.67	\$16,874,135.31	0.43	\$7,000.00	1,752.82	13,546.92	
St. Croix WMD												
Dunn		195.00	\$363,000.00	0.00	\$0.00	726.45	\$1,043,700.00	0.00	\$0.00	150.80	877.25	
Polk		90.00	\$458,000.00	0.00	\$0.00	935.09	\$875,424.00	0.00	\$0.00	221.98	1,157.07	
St. Croix		188.80	\$584,000.00	0.00	\$0.00	5,708.55	\$8,793,039.56	0.64	\$1,500.00	432.41	6,141.60	
WMD Total:	3	473.80	\$1,405,000.00	0.00	\$0.00	7,370.09	\$10,712,163.56	0.64	\$1,500.00	805.19	8,175.92	
State Total 1	7	571.72	\$1,834,000.00	0.00	\$0.00	19,163.76	\$27,586,298.87	1.07	\$8,500.00	2,558.01	21,722.84	
Grand Total 20	19	778.00	\$8,950,314.00	48,144.41	\$24,221,390.80	688,363.79	\$241,966,807.41	2,355,895.90	\$256,559,305.13	593,631.33	3,637,891.02	

 $^{^{\}ast}$ $\,\,$ These counties include interests transferred by the FSA.

 $FSA - Farm \ Service \ Agency \ (Formerly \ Farmers \ Home \ Administration, Department \ of \ Agriculture)$

Negative numbers in the $Fiscal\ Year\ MBCF\ Acquisition\$ acreage totals reflect acres disposed through land-for-land exchanges, where the Service exchanged previously acquired WPA lands for other lands to consolidate land holdings, improve land management efficiency, and eliminate confusion for the visiting public.

^{**} Denotes interests transferred by the FSA.

North American Wetlands Conservation Fund (NAWCF)

Summary of MBCC Approvals for Fiscal Year 2012 The Migratory Bird Conservation Commission approved 61 standard wetland conservation project proposals for funding in Fiscal Year 2012 under the North American Wetlands Conservation Act. A total of \$67,656,984 from the North American Wetlands Conservation Fund, together with \$153,446,733 in partner funds, are supporting 44 projects in the United States, 8 in Canada, and 9 in Mexico. The following tables provide summary and detailed project information.

Fiscal Year 2012

Standard projects Approved by the Migratory Bird Conservation Commission and Active Under the North American Wetlands Conservation Act

	No. of		Partner	Acres
Country	Projects	ActFunds	Funds	Affected
U.S.	44	\$42,441,063	\$114,474,438	184,299
Canada	8	\$22,343,782	\$29,966,464	150,541
Mexico	9	\$2,872,139	\$9,005,831	58,098
Totals	61	\$67,656,984	\$153,446,733	392,938
II C Small Grants	ЛЛ	\$2 Q38 N15	\$10 560 560	10 6/13

In addition, the Commission approved 44 United States small grant proposals, totaling \$2,938,015 from the Fund, supported by \$10,560,560 in total partner funds, affecting 10,643 acres.



Table 3. U.S. Wetlands Conservation Standard Grants Proposals

Project Name	State Province	NAWCA Grant	Non-Fed Match	Non-Fed Non-Match	Federal Funds	Total Partners	$Total \ Cost$	$Total \ Acres$
ACE BASIN EDISTO RIVER CORRIDOR PHASE VI	SC	\$1.000.000	\$7.876.344	\$0	\$31,644	\$7,907,988	\$8,907,988	2,803
ALBEMARLE / CHOWAN WETLANDS CONSERVATION INITIATIVE -	NC,VA	\$999,649	\$2,077,305	\$0	\$500,000	\$2.577.305	\$3,576,954	3,271
ARK - LA - MISS WETLANDS CONSERVATION IV	AR,LA	\$1,000,000	\$2,300,743	\$0	\$0	\$2,300,743	\$3.300.743	4,292
BAGADUCE RIVER WATERSHED PROJECT	ME	\$1,000,000	\$2,118,800	\$0	\$0	\$2,118,800	\$3,118,800	1,189
BUTTE & COLUSA BASINS WETLANDS III PROJECT	CA	\$1,000,000	\$3,602,177	\$89,089	\$2,696,392	\$6,387,658	\$7,387,658	2,299
CALIFORNIA DELTA & YOLO BASINS HABITAT PROJECT, PHASE I	CA	\$1,000,000	\$2,013,793	\$0	\$1,100,000	\$3,113,793	\$4,113,793	3,787
CARTERET COUNTY, NC COASTAL INITIATIVE PHASE II	NC	\$775,000	\$1,618,400	\$0	\$637,500	\$2,255,900	\$3,030,900	747
CEDAR - WAPSI VALLEY WETLANDS II	IA	\$1.000.000	\$2,946,379	\$0	\$0	\$2,946,379	\$3,946,379	2,363
CENTENNIAL VALLEY RESTORATION & PROTECTION PROJECT III	MT	\$1,000,000	\$2,142,664	\$0	\$978,000	\$3,120,664	\$4,120,664	6,215
CENTRAL PLATTE RIVER PARTNERSHIP	NE	\$1,000,000	\$2,004,545	\$0	\$25,000	\$2,029,545	\$3,029,545	6,146
CHANNELED SCABLANDS FOCUS AREA, PHASE 3	WA	\$1,000,000	\$4,095,328	\$0	\$1,315,334	\$5,410,662	\$6,410,662	2,061
CHASE LAKE AREA WETLAND PROJECT X	ND	\$1,000,000	\$1,055,845	\$0	\$125,550	\$1,181,395	\$2,181,395	9,626
GLACIATED WETLANDS AND PRAIRIES OF ND AND MN - II	MN,ND	\$1,000,000	\$1,069,025	\$0	\$9,850	\$1,078,875	\$2,078,875	6,971
HEADS OF THE ESTUARIES PARTNERSHIP,	ivii t,ito	ψ1,000,000	ψ1,000,020	•	ψ0,000	ψ1,070,070	Ψ2,010,010	0,071
MAINE: HABITAT PROTECTION: PHASE II	ME	\$1,000,000	\$2,026,250	\$0	\$20,000	\$2,046,250	\$3,046,250	1,217
IMPERIAL VALLEY WETLANDS PROJECT, PHASE II	CA	\$1,000,000	\$2,001,955	\$0	\$9,631	\$2,011,586	\$3,011,586	1,983
INDIAN RIVER LAGOON COASTAL WETLANDS - PHASE I	FL	\$1,000,000	\$2,501,500	\$0	\$0	\$2,501,500	\$3,501,500	159
JAMES RIVER LOWLANDS / MISSOURI COTEAU PROJECT - PHASE IV	SD	\$1,000,000	\$1,028,000	\$0	\$154,400	\$1,182,400	\$2,182,400	5,493
KENNEBEC RIVER ESTUARY: PHASE IV	ME	\$995,000	\$5,020,300	\$0	\$3,000	\$5,023,300	\$6,018,300	758
LAKE COUNTY CLOSED BASIN PROJECT - PHASE 4	OR	\$1,000,000	\$1,123,520	\$0	\$16,000	\$1,139,520	\$2,139,520	4,291
LIVE OAK BAYOU MARSH	TX	\$1,000,000	\$1,747,000	\$0	\$50,000	\$1,797,000	\$2,797,000	3,591
MID - VALLEY WETLAND HABITAT PROJECT, PHASE II	CA	\$1,000,000	\$1,605,843	\$0	\$0	\$1,605,843	\$2,605,843	6,323
MINGO BASIN PARTNERSHIP II	MO	\$1,000,000	\$3,776,465	\$0	\$224,000	\$4,000,465	\$5,000,465	3,541
MINGO BASIN PARTNERSHIP PHASE III	MO	\$1,000,000	\$4,452,174	\$0	\$1,458,467	\$5,910,641	\$6,910,641	4,208
MISSOURI COTEAU HABITAT CONSERVATION PROJECT - X	ND	\$1,000,000	\$1,005,764	\$0	\$58,425	\$1,064,189	\$2,064,189	6,543
MONTANA HI-LINE PRAIRIE WETLAND PROJECT III	MT	\$1,000,000	\$1,530,561	\$0	\$359,125	\$1,889,686	\$2,889,686	19,976
NORTH DAKOTA DRIFT PRAIRIE PROJECT - III	ND	\$1,000,000	\$1,259,298	\$0	\$1,264,036	\$2,523,334	\$3,523,334	22,297
NORTH SACRAMENTO VALLEY WETLAND HABITAT PROJECT, PHASE V	CA CA	\$1,000,000	\$1,744,403	\$0	\$0	\$1,744,403	\$2,744,403	5,892
NORTHEASTERN OHIO WETLANDS PROJECT	ОН	\$1,000,000	\$2,698,119	\$0	\$50,000	\$2,748,119	\$3,748,119	1,909
NORTHERN TULARE / SAN JOAQUIN BASINS IV	CA	\$1,000,000	\$2,245,207	\$0	\$0	\$2,245,207	\$3,245,207	5,217
PRAIRIES WITHOUT BORDERS PHASE III	MN,ND,SD	\$1,000,000	\$1,001,290	\$0	\$0	\$1,001,290	\$2,001,290	3,217
RAINWATER BASIN PHASE VI	NE	\$419,541	\$462,290	\$117,000	\$16,044	\$595,334	\$1,014,875	2,050
SAGINAW BAY TO LAKE ERIE COASTAL HABITAT PROJECT PHASE III	MI	\$1,000,000	\$2,252,412	\$0	\$163,800	\$2,416,212	\$3,416,212	1,921
SANTEE DELTA & WINYAH BAY WETLANDS PROTECTION PROJECT	SC	\$1,000,000	\$2,102,600	\$0	\$0	\$2,102,600	\$3,102,600	3,730
SKAGIT LOWLANDS CONSERVATION COLLABORATIVE	WA	\$1,000,000	\$2,090,187	\$17,000	\$0	\$2,107,187	\$3,107,187	797
SONORAN WETLANDS RESTORATION III	AZ,CA	\$1,000,000	\$2,008,603	\$0	\$58,390	\$2,066,993	\$3,066,993	1,318
SOUTH CAROLINA LOWCOUNTRY WETLANDS INITIATIVE II	SC	\$1,000,000	\$5,580,822	\$0	\$521,000	\$6,101,822	\$7,101,822	5,095
SOUTHEASTERN NORTH CAROLINA WETLANDS INITIATIVE II	NC	\$1,000,000	\$3,257,815	\$0	\$0	\$3,257,815	\$4,257,815	772
SOUTHERN TIP ECOLOGICAL PARTNERSHIP IV	VA	\$254,961	\$751,000	\$10,000	\$16,464	\$777,464	\$1,032,425	461
THEODORE ROOSEVELT NWR COMPLEX WETLANDS REST & ENH III	MS	\$1,000,000	\$2,336,054	\$0	\$30,464	\$2,366,518	\$3,366,518	1,403
TONY DEAN"S ACRES	SD	\$1,000,000	\$1,179,175	\$0	\$0	\$1,179,175	\$2,179,175	1,561
TULARE BASIN WETLANDS RESTORATION II	CA	\$1,000,000	\$2,247,028	\$0	\$1,600	\$2,248,628	\$3,248,628	2,798
WESTERN MICHIGAN COASTAL HABITAT PROJECT	MI	\$1,000,000	\$2,475,030	\$198,500	\$40,000	\$2,713,530	\$3,713,530	2,087
WETLANDS REST & ENH OF PRIVATE & PUBLIC LANDS, TEXAS GULF COAST IX	TX	\$996,912	\$1,496,720	\$0	\$180,000	\$1,676,720	\$2,673,632	8,621
WHITE LAKE WETLANDS ENHANCEMENT PROJECT	LA	\$1,000,000	\$2,000,000	\$0	\$0	\$2,000,000	\$3,000,000	3,300
Number of Projects: 44		\$42,441,063	\$101,928,733	\$431,589	\$12,114,116	\$114,474,438	\$156,915,501	184,299

Table 4. U.S. Wetlands Conservation Small Grant Proposals

MAZINE MINISTANDE MANAGEMENT PROJECT 1 STATES 150,20		State vince	NAWCA Grant	Non-Fed Match	Non-Fed Non-Match	Federal Funds	Total Partners	$Total \\ Cost$	$Total \\ Acres$
Bell ECDAR SYMAMP CT S2000 S5000 S5000 S1000 S5000 S1000 S10000 S100000 S10000 S10000 S10000 S10000 S10000 S10000 S100000 S10000 S100000 S10000 S10000 S10000 S10000 S10000 S10000 S100000		TX	\$75,000	\$155,252	\$0	\$0	\$155,252	\$230,252	748
BICHAEL BOTTOMS TERGERO WETLANDS ACCOUNTYON 17	BEAR RIVER MIGRATORY BIRD REFUGE WETLAND ENHANCEMENT PROJECT	ΓUT	\$75,000	\$220,879	\$0	\$13,200	\$234,079	\$309,079	187
SIGNOP LOMA PALOMA VETLAND	BELL CEDAR SWAMP	CT	\$20,000	\$65,000	\$0	\$1,000	\$66,000	\$86,000	73
BLEACK CROWN MARRISH RESTORATION AND PROTECTION PROJECT II. \$75,000 \$116,073 \$586,077 \$0 \$700,000 \$778,000 \$10 BUFFALO CREEK WILL DAM MARRISH RESTORATION PROJECT PA \$75,000 \$372,000 \$20 \$30 \$30 \$30,000 \$30 \$30,000 \$30 BUFFALO CREEK WILL DAM MARRISH RESTORATION PROJECT PA \$75,000 \$372,000 \$322,300 \$30 \$30,000 \$30 \$300,000 \$30 \$300,000 \$40 BUFFALO LEAKS PRIVATE ARRISH SCENOVATION IN THE NAVS FL. \$82,200 \$200,007 \$30 \$30 \$300,000 \$30 \$300,000 \$30 BUFFALO LEAKS PRIVATE LANGUS WILL AND RESTORATION MM \$85,000 \$317,000 \$30 \$30 \$300,000 \$30 \$300,000 \$30 BUFFALO LEAKS PRIVATE LANGUS WILL AND RESTORATION MM \$85,000 \$317,000 \$30 \$300,000 \$30 \$300,000 \$30 BUFFALO LEAKS PRIVATE LANGUS WILL AND RESTORATION MM \$85,000 \$317,000 \$30 \$300,000 \$30 \$300,000 \$30 BUFFALO LEAKS PRIVATE LANGUS WILL AND RESTORATION MM \$57,000 \$320,000 \$30 \$300,000 \$30 \$300,000 \$30 \$300,000 \$30 BUFFALO LEAKS PRIVATE LANGUS WILL AND RESTORATION MM \$57,000 \$320,000 \$30 \$300,000 \$30	BICKNELL BOTTOMS TERCERO WETLANDS ACQUISITION	UT	\$75,000	\$335,500	\$0	\$0	\$335,500	\$410,500	651
BUFFALO CREEK WILDLIFE MANAGEMENT AREA, MANGOLD ADDITION 14	BISHOP LOMA PALOMA WETLAND	TX	\$74,695	\$158,688	\$0	\$0	\$158,688	\$233,383	25
CLEAR LAKE	BLACK CROWN MARSH RESTORATION AND PROTECTION PROJECT	IL	\$75,000	\$116,673	\$586,327	\$0	\$703,000	\$778,000	81
CLEAR LAKE 18	BUFFALO CREEK WILDLIFE MANAGEMENT AREA, MANGOLD ADDITION	IA	\$75,000	\$125,000	\$0	\$0	\$125,000	\$200,000	40
CRITICAL BIRD MAGITAR RESTORATION IN THE NAMES FILE STOCK STOC	CHESTNUT GROVE NATURAL AREA ECOLOGICAL RESTORATION PROJECT	PA	\$75,000	\$372,350	\$152,000	\$0	\$524,350	\$599,350	93
CETHER INDIANA HIVER LANGES WETLANDE STORATION 11	CLEAR LAKE	OR	\$75,000	\$250,000	\$600,000	\$0	\$850,000	\$925,000	42
FERRIUS PALLS WETLAND AND GRASSLAND RESTDRATION		FL	\$68,250	\$200,647	\$0	\$0	\$200,647	\$268,897	40
FRANKLIN BIG PROTECTION PROJECT OH \$75,000 \$282,760 \$30 \$30 \$282,780 \$51 \$58 \$61	DETROIT LAKES PRIVATE LANDS WETLAND RESTORATIONS	MN	\$55,000	\$175,000	\$0	\$0	\$175,000	\$230,000	122
GLACIAL HABITIAT RESTORATION AREA WETLAND RESTORATION PROJECT WI \$75,000 \$81,856 \$30 \$90 \$91 \$824,899 \$224,999 \$245	FERGUS FALLS WETLAND AND GRASSLAND RESTORATION	MN	\$50,000	\$170,000	\$0	\$0	\$170,000	\$220,000	382
CACIAL RIDGE INVERSETIANTO RESTORATIONS MN \$75,000 \$249,499 \$30 \$30 \$529,499 \$324,4	FRANKLIN BOG PROTECTION PROJECT	ОН	\$75,000	\$262,760	\$0	\$0	\$262,760	\$337,760	58
GREEN BAY WEST SHORE PRESERVE ACQUISITION	GLACIAL HABITAT RESTORATION AREA WETLAND RESTORATION PROJECT	WI	\$75,000	\$81,856	\$0	\$0	\$81,856	\$156,856	214
GULF COAST MOTITLED DUCK CONSERVATION PLAN- PHASE V	GLACIAL RIDGE NWR WETLAND RESTORATIONS	MN	\$75,000	\$249,499	\$0	\$0	\$249,499	\$324,499	245
HABITAT RESTORATION AT HADLEY VALLEY PRESERVE III. \$75,000 \$10,000 \$0 \$0 \$0 \$104,000 \$179,000 \$157 LOWA PRAIRIE POTHOLE UPLAND HABITAT ENHANCEMENT II IA \$75,000 \$75,000 \$22,000 \$41,39 \$0 \$76,000 \$151,000 \$140 KIOWA CREEK NATURAL AREA - WETLAND PRASE II CO \$75,000 \$75,000 \$22,000 \$41,39 \$0 \$26,139 \$101,139 \$7 LAKESHORE MARSHES WETLAND RESTORATION NY \$75,000 \$76,000 \$30 \$800 \$5,708 \$83,000 \$1510,000 \$10 MANAGEMENT OF LA PROVIDENCIA AND CABO ROJO LAGOONS PROJECT PR \$82,000 \$97,600 \$0 \$0 \$0 \$100,000 \$150,000 \$10 MANAGEMENT OF LA PROVIDENCIA AND CABO ROJO LAGOONS PROJECT PR \$82,000 \$97,600 \$0 \$0 \$0 \$100,000 \$190,000 \$10 MANAGEMENT OF LA PROVIDENCIA AND CABO ROJO LAGOONS PROJECT PR \$82,000 \$97,600 \$0 \$0 \$0 \$0 \$100,000 \$190,000 \$10 MANAGEMENT OF LA PROVIDENCIA AND CABO ROJO LAGOONS PROJECT PR \$82,000 \$97,600 \$0 \$0 \$0 \$0 \$100,000 \$190,000 \$10 MANAGEMENT OF LA PROVIDENCIA AND CABO ROJO LAGOONS PROJECT PR \$82,000 \$97,600 \$0 \$0 \$0 \$0 \$0 \$100,000 \$190,000 \$10 MANAGEMENT OF LA PROVIDENCIA AND CABO ROJO LAGOONS PROJECT PR \$82,000 \$97,600 \$0 \$0 \$0 \$0 \$0 \$0 \$100,000 \$190,000 \$10 MANAGEMENT OF LA PROVIDENCIA AND CABO ROJO LAGOONS PROJECT CA \$75,000 \$30,000 \$70,000 \$0 \$0 \$0 \$00,000 \$91,000 \$10 MCCARN CREEK NY \$75,000 \$75,000 \$88,250 \$440,000 \$0 \$0 \$00,000 \$91,000 \$10 MCCARN CREEK NY \$75,000 \$75,000 \$88,250 \$440,000 \$0 \$0 \$0 \$0 \$0 \$0 \$0 \$0 \$0 \$0 \$0 \$0	GREEN BAY WEST SHORE PRESERVE ACQUISITION	WI	\$48,960	\$70,040	\$0	\$0	\$70,040	\$119,000	34
IOWA PRAIRIE POTHOLE UPLAND HABITAT ENHANCEMENT II	GULF COAST MOTTLED DUCK CONSERVATION PLAN - PHASE V	TX	\$27,500	\$49,500	\$0	\$0	\$49,500	\$77,000	300
KIOWA CREEK NATURAL AREA - WETLAND PHASE II CO \$75,000 \$22,000 \$41,39 \$0 \$28,139 \$101,139 7 LAKESHORE MARSHES WETLAND RESTORATION NY \$75,000 \$765,000 \$800 \$55,768 \$83,008 \$158,008 \$9 LUMMI ISLAND WETLAND PRESERVATION PROJECT WA \$50,000 \$106,000 \$0 \$0 \$0 \$106,000 \$156,000 \$10 MANAGEMENT OF LA PROVIDENCIA AND CABO RUJO LAGOONS PROJECT PR \$82,000 \$87,600 \$0 \$0 \$20,000 \$409,500 \$10 MANAGEMENT OF LA PROVIDENCIA AND CABO RUJO LAGOONS PROJECT PR \$82,000 \$87,000 \$0 \$0 \$20,000 \$409,500 \$10 MARCARI ADDITION TO THE HALLIE MARSH WILDLIFE AREA WI \$75,000 \$120,000 \$0 \$0 \$120,000 \$419,500 \$10 MACCARI REFERRONT MA \$75,000 \$75,000 \$20,000 \$0 \$0 \$400,000 \$419,500 \$10 MACCARI REFERRONT MA \$75,000 \$75,000 \$70,000 \$0 \$400,000 \$419,500 \$10 MACCARI REFERRONT CA \$75,000 \$830,000 \$70,000 \$0 \$400,000 \$417,500 \$10 MACCARI RESTORATION PROJECT CA \$75,000 \$85,250 \$480 \$864,025 \$449,725 \$224,725 \$247 MEADOW VALLEY FLOWAGE WETLAND ENHANCEANIEL SLOUGH RESTORATION PROJECT OH \$75,000 \$175,000 \$0 \$0 \$10,000 \$175,000 \$150,000 \$10 MEDINA MARSH PROTECTION PROJECT OH \$75,000 \$175,000 \$10,000 \$0 \$10,000 \$1	HABITAT RESTORATION AT HADLEY VALLEY PRESERVE	IL	\$75,000	\$104,000	\$0	\$0	\$104,000	\$179,000	157
LAKESHORE MARSHES WETLAND RESTORATION	IOWA PRAIRIE POTHOLE UPLAND HABITAT ENHANCEMENT II	IA	\$75,000	\$75,000	\$0	\$0	\$75,000	\$150,000	1,440
LUMMI ISLAND WETLAND PRESERVATION PROJECT WA \$50,000 \$106,000 \$0 \$0 \$10,000 \$156,000 \$10 MANAGEMENT OF LA PROVIDENCIA AND CABO ROJO LAGOONS PROJECT PR \$62,000 \$37,000 \$0 \$250,000 \$347,000 \$409,600 479 MARQUART ADDITION TO THE HALLIE MARSH WILDLIFE AREA WI \$75,000 \$120,000 \$0 \$0 \$0 \$10,000 \$150,000 \$10 \$409,600 106 MATTAPOISETT RIVERFRONT MA \$75,000 \$300,000 \$70,000 \$0 \$400,000 \$475,000 108 MATTAPOISETT RIVERFRONT MA \$75,000 \$300,000 \$70,000 \$0 \$400,000 \$475,000 109 MATTAPOISETT RIVERFRONT MA \$75,000 \$370,000 \$0 \$30 \$100,000 \$475,000 \$100,000 \$475,000 \$100	KIOWA CREEK NATURAL AREA - WETLAND PHASE II	CO	\$75,000	\$22,000	\$4,139	\$0	\$26,139	\$101,139	7
MANAGEMENT OF LA PROVIDENCIA AND CABO ROJO LAGOONS PROJECT PR \$62,000 \$37,600 \$30 \$226,000 \$347,600 \$447,600 \$100 \$	LAKESHORE MARSHES WETLAND RESTORATION	NY	\$75,000	\$76,500	\$800	\$5,708	\$83,008	\$158,008	59
MARQUART ADDITION TO THE HALLIE MARSH WILDLIFE AREA WI \$75,000 \$120,000 \$0 \$0 \$120,000 \$150,000 \$10 \$185,000 \$10 \$10 \$10 \$10 \$10 \$10 \$10 \$10 \$10	LUMMI ISLAND WETLAND PRESERVATION PROJECT	WA	\$50,000	\$106,000	\$0	\$0	\$106,000	\$156,000	10
MATTAPOISETT RIVERFRONT MA \$75,000 \$330,000 \$70,000 \$0 \$400,000 \$475,000 108	MANAGEMENT OF LA PROVIDENCIA AND CABO ROJO LAGOONS PROJECT	PR	\$62,000	\$97,600	\$0	\$250,000	\$347,600	\$409,600	479
MATTAPOISETT RIVERFRONT MA \$75,000 \$330,000 \$70,000 \$0 \$400,000 \$475,000 \$108 MCCARN CREEK NY \$70,040 \$77,259 \$0 \$0 \$0 \$77,259 \$147,239 \$179 MCDANIEL SLOUGH RESTORATION PROJECT CA \$75,000 \$85,250 \$450 \$364,025 \$449,725 \$524,725 \$247 MEADOW VALLEY FLOWAGE WETLAND FOUNDAMENT PROJECT PHASE III WI \$75,000 \$75,000 \$50 \$50 \$575,000 \$50 \$510,000 \$50 MEDINA MARSH PROTECTION PROJECT OH \$75,000 \$1,189,000 \$0 \$0 \$1,189,000 \$1,264,000 91 MINGO SWAMP - COLE TRACT ACQUISITION TN \$75,000 \$125,000 \$0 \$0 \$125,000 \$200,000 \$4 MINNESOTA LAKE WATERFOWL COMPLEX ADDITION MN \$75,000 \$225,000 \$0 \$0 \$225,000 \$30 \$225,000 \$30 \$30 \$225,000 \$30 \$	MARQUART ADDITION TO THE HALLIE MARSH WILDLIFE AREA	WI	\$75,000	\$120,000	\$0	\$0	\$120,000	\$195,000	106
MCDANIEL SLOUGH RESTORATION PROJECT CA \$75,000 \$85,250 \$450 \$364,025 \$449,725 \$524,725 \$247	MATTAPOISETT RIVERFRONT	MA	\$75,000	\$330,000	\$70,000	\$0	\$400,000	\$475,000	108
MEADOW VALLEY FLOWAGE WETLAND ENHANCEMENT PROJECT - PHASE III WI \$75,000 \$75,000 \$0 \$0 \$150,000 \$350 MEDINA MARSH PROTECTION PROJECT OH \$75,000 \$1,189,000 \$0 \$0 \$1,189,000 \$1,264,000 \$1 MINGO SWAMP - COLE TRACT ACQUISITION TN \$75,000 \$125,000 \$0 \$0 \$125,000 \$200,000 \$8 MINNESOTA LAKE WATERFOWL COMPLEX ADDITION MN \$75,000 \$225,000 \$0 \$0 \$225,000 \$300,000 78 NORTHERN EMPIRE PRAIRIE WETLANDS INITIATIVE WI \$75,000 \$87,821 \$0 \$0 \$87,821 \$162,821 757 OAK HILL CONSERVATION EASEMENT MD \$15,000 \$15,000 \$0 \$3,000 \$18,000 \$33,000 \$210,000 PATOKA RIVER NWR WETLANDS CONSERVATION IN \$42,416 \$42,416 \$0 \$159,595 \$202,011 \$244,427 \$18 REST & BUH OF WATERBIRD NESTING HABITAT ON ME \$75,000 \$135,500 \$0 \$428,780 \$564,280 \$88,900	MCCARN CREEK	NY				\$0			
ENHANCEMENT PROJECT - PHASE III WI \$75,000 \$75,000 \$0 \$0 \$0 \$1,189,000 \$150,000 \$190 MEDINA MARSH PROTECTION PROJECT 0H \$75,000 \$1,189,000 \$1,189,000 \$0 \$0 \$1,189,000 \$1,264,000 91 MINGO SWAMP - COLLE TRACT ACQUISITION TN \$75,000 \$125,000 \$0 \$0 \$125,000 \$20,000 \$84 MINNESOTA LAKE WATERFOWL COMPLEX ADDITION MN \$75,000 \$225,000 \$0 \$0 \$0 \$225,000 \$30,000 78 MINNESOTA LAKE WATERFOWL COMPLEX ADDITION MN \$75,000 \$225,000 \$0 \$0 \$0 \$225,000 \$30,000 78 MINNESOTA LAKE WATERFOWL COMPLEX ADDITION MN \$75,000 \$87,821 \$0 \$0 \$0 \$87,821 \$162,821 757 OAK HILL CONSERVATION EASEMENT MD \$15,000 \$15,000 \$0 \$3,000 \$18,000 \$33,000 \$33,000 \$250 PATOKA RIVER NWR WETLANDS CONSERVATION IN \$42,416 \$42,416 \$0 \$159,595 \$202,011 \$244,427 \$218 MINNE COAST ISLANDS II \$64,400 \$150,000 \$135,500 \$0 \$428,780 \$564,280 \$639,280 \$34 MINNE COAST ISLANDS II \$64,400 \$150,	MCDANIEL SLOUGH RESTORATION PROJECT	CA	\$75,000	\$85,250	\$450	\$364,025	\$449,725	\$524,725	247
MINISO SWAMP - COLE TRACT ACQUISITION TN \$75,000 \$125,000 \$0 \$0 \$155,000 \$200,000 84 MININESOTA LAKE WATERFOWL COMPLEX ADDITION MN \$75,000 \$225,000 \$0 \$0 \$0 \$225,000 \$300,000 78 NORTHERN EMPIRE PRAIRIE WETLANDS INITIATIVE WI \$75,000 \$87,821 \$0 \$0 \$87,821 \$162,821 757 OAK HILL CONSERVATION EASEMENT MD \$15,000 \$15,000 \$0 \$3,000 \$18,000 \$33,000 250 PATOKA RIVER NWR WETLANDS CONSERVATION IN \$42,416 \$42,416 \$0 \$159,595 \$202,011 \$244,427 218 REST & ENH OF WATERBIRD NESTING HABITAT ON MAINE COAST ISLANDS II ME \$75,000 \$135,500 \$0 \$428,780 \$564,280 \$639,280 34 RESTORATION AND ENHANCEMENT OF PLUM HILL MANAGED WETLANDS COMPLEX \$C \$29,154 \$30,154 \$0 \$9,500 \$39,500 \$39,654 \$68,808 280 SAMISH RIVER RIPARIAN AND WETLAND PROTECTION, PHASE III WA \$75,000 \$88,000 \$0 \$0 \$0 \$88,000 \$163,000 15 SUCKER BROOK WEST PROJECT ME \$75,000 \$210,194 \$0 \$0 \$0 \$210,194 \$285,194 329 UPPER ST. LAWRENCE RIVER/THOUSAND ISLAND IBA - II NY \$75,000 \$244,337 \$0 \$0 \$244,337 \$319,337 145 WAITE RANCH TIDAL WETLANDS RESTORATION PROJECT OR \$75,000 \$150,000 \$0 \$150,000 \$295,000 \$277,089 682 WETLANDS REST. AND ENH. ALONG THE RIO GRANDE, LOS CORRALITOS RANCH TX \$75,000 \$369,000 \$0 \$36,000 \$120,000 \$177,089 682 WETLANDS REST. AND ENH. ALONG THE RIO GRANDE, LOS CORRALITOS RANCH TX \$75,000 \$369,973 \$200,000 \$0 \$559,973 \$634,973 358		WI	\$75,000	\$75,000	\$0	\$0	\$75,000	\$150,000	350
MINNESOTA LAKE WATERFOWL COMPLEX ADDITION MN \$75,000 \$225,000 \$0 \$0 \$0 \$225,000 \$300,000 78	MEDINA MARSH PROTECTION PROJECT	ОН	\$75,000	\$1,189,000	\$0	\$0	\$1,189,000	\$1,264,000	91
NORTHERN EMPIRE PRAIRIE WETLANDS INITIATIVE WI \$75,000 \$87,821 \$0 \$0 \$87,821 \$162,821 757 0.00	MINGO SWAMP - COLE TRACT ACQUISITION	TN	\$75,000	\$125,000	\$0	\$0	\$125,000	\$200,000	84
OAK HILL CONSERVATION EASEMENT MD \$15,000 \$15,000 \$0 \$3,000 \$18,000 \$33,000 250 PATOKA RIVER NWR WETLANDS CONSERVATION IN \$42,416 \$42,416 \$0 \$159,595 \$202,011 \$244,427 218 REST & ENH OF WATERBIRD NESTING HABITAT ON MAINE COAST ISLANDS II ME \$75,000 \$135,500 \$0 \$428,780 \$664,280 \$639,280 34 RESTORATION AND ENHANCEMENT OF PLUM HILL MANAGED WETLANDS COMPLEX SC \$29,154 \$30,154 \$0 \$9,500 \$39,654 \$68,808 280 SAMISH RIVER RIPARIAN AND WETLAND PROTECTION, PHASE III WA \$75,000 \$88,000 \$0 \$0 \$88,000 \$163,000 \$15 SUCKER BROOK WEST PROJECT ME \$75,000 \$210,194 \$0 \$0 \$210,194 \$285,194 329 UPPER ST. LAWRENCE RIVER/THOUSAND ISLAND IBA - II NY \$75,000 \$244,337 \$0 \$0 \$244,337 \$319,337 145 WAITE RANCH TIDAL WETLANDS RESTORATION PROJECT OR \$75,000 \$150,000 \$35,	MINNESOTA LAKE WATERFOWL COMPLEX ADDITION	MN	\$75,000	\$225,000	\$0	\$0	\$225,000	\$300,000	78
PATOKA RIVER NWR WETLANDS CONSERVATION IN \$42,416 \$42,416 \$0 \$159,595 \$202,011 \$244,427 218 REST & ENH OF WATERBIRD NESTING HABITAT ON MAINE COAST ISLANDS II ME \$75,000 \$135,500 \$0 \$428,780 \$564,280 \$639,280 34 RESTORATION AND ENHANCEMENT OF PLUM HILL MANAGED WETLANDS COMPLEX \$C \$29,154 \$30,154 \$0 \$9,500 \$39,654 \$68,808 280 SAMISH RIVER RIPARIAN AND WETLAND PROTECTION, PHASE III WA \$75,000 \$88,000 \$0 \$0 \$88,000 \$163,000 15 SUCKER BROOK WEST PROJECT ME \$75,000 \$210,194 \$0 \$0 \$0 \$210,194 \$285,194 329 UPPER ST. LAWRENCE RIVER/THOUSAND ISLAND IBA - II NY \$75,000 \$244,337 \$0 \$0 \$0 \$244,337 \$319,337 145 WAITE RANCH TIDAL WETLANDS RESTORATION PROJECT OR \$75,000 \$150,000 \$35,000 \$30,000 \$215,000 \$290,000 217 WEST CENTRAL MN GRASSLANDS II MN \$75,000 \$120,000 \$0 \$175,300 \$295,300 \$370,300 527 WETLAND ENHANCEMENT AND WATER CONSERVATION AT QUIVIRA NWR KS \$75,000 \$80,000 \$0 \$22,089 \$102,089 \$177,089 682 WETLANDS REST. AND ENH. ALONG THE RIO GRANDE, LOS CORRALITOS RANCH TX \$75,000 \$359,973 \$200,000 \$0 \$559,973 \$634,973 358	NORTHERN EMPIRE PRAIRIE WETLANDS INITIATIVE	WI	\$75,000	\$87,821	\$0	\$0	\$87,821	\$162,821	757
REST & ENH OF WATERBIRD NESTING HABITAT ON MAINE COAST ISLANDS II ME \$75,000 \$135,500 \$0 \$428,780 \$564,280 \$639,280 34 RESTORATION AND ENHANCEMENT OF PLUM HILL MANAGED WETLANDS COMPLEX SC \$29,154 \$30,154 \$0 \$9,500 \$39,654 \$68,808 280 SAMISH RIVER RIPARIAN AND WETLAND PROTECTION, PHASE III WA \$75,000 \$88,000 \$0 \$0 \$88,000 \$163,000 15 SUCKER BROOK WEST PROJECT ME \$75,000 \$210,194 \$0 \$0 \$0 \$210,194 \$285,194 329 UPPER ST. LAWRENCE RIVER/THOUSAND ISLAND IBA - II NY \$75,000 \$244,337 \$0 \$0 \$0 \$244,337 \$319,337 145 WAITE RANCH TIDAL WETLANDS RESTORATION PROJECT OR \$75,000 \$150,000 \$35,000 \$30,000 \$215,000 \$290,000 217 WEST CENTRAL MIN GRASSLANDS II MIN \$75,000 \$120,000 \$0 \$175,300 \$295,300 \$370,300 527 WETLAND ENHANCEMENT AND WATER CONSERVATION AT QUIVIRA NWR KS \$75,000 \$80,000 \$0 \$35,000 \$120,000 \$120,000 \$0 \$177,089 682 WETLANDS REST. AND ENH. ALONG THE RIO GRANDE, LOS CORRALITOS RANCH TX \$75,000 \$85,000 \$0 \$35,000 \$120,000	OAK HILL CONSERVATION EASEMENT	MD	\$15,000	\$15,000	\$0	\$3,000	\$18,000	\$33,000	250
MAINE COAST ISLANDS II ME \$75,000 \$135,500 \$0 \$428,780 \$564,280 \$639,280 34 RESTORATION AND ENHANCEMENT OF PLUM HILL SC \$29,154 \$30,154 \$0 \$9,500 \$39,654 \$68,808 280 SAMISH RIVER RIPARIAN AND WETLAND PROTECTION, PHASE III WA \$75,000 \$88,000 \$0 \$0 \$88,000 \$163,000 15 SUCKER BROOK WEST PROJECT ME \$75,000 \$210,194 \$0 \$0 \$210,194 \$2285,194 329 UPPER ST. LAWRENCE RIVER/THOUSAND ISLAND IBA - II NY \$75,000 \$244,337 \$0 \$0 \$244,337 \$319,337 145 WAITE RANCH TIDAL WETLANDS RESTORATION PROJECT OR \$75,000 \$150,000 \$35,000 \$30,000 \$215,000 \$290,000 217 WEST CENTRAL MN GRASSLANDS II MN \$75,000 \$80,000 \$0 \$175,300 \$295,300 \$370,300 527 WETLANDS REST. AND ENH. ALONG THE RIO GRANDE, LOS CORRALITOS RANCH TX \$75,000 \$85,000 \$0 \$35,000	PATOKA RIVER NWR WETLANDS CONSERVATION	IN	\$42,416	\$42,416	\$0	\$159,595	\$202,011	\$244,427	218
MANAGED WETLANDS COMPLEX SC \$29,154 \$30,154 \$0 \$9,500 \$39,654 \$68,808 280 SAMISH RIVER RIPARIAN AND WETLAND PROTECTION, PHASE III WA \$75,000 \$88,000 \$0 \$0 \$88,000 \$163,000 15 SUCKER BROOK WEST PROJECT ME \$75,000 \$210,194 \$0 \$0 \$210,194 \$285,194 329 UPPER ST. LAWRENCE RIVER/THOUSAND ISLAND IBA - II NY \$75,000 \$244,337 \$0 \$0 \$244,337 \$319,337 145 WAITE RANCH TIDAL WETLANDS RESTORATION PROJECT OR \$75,000 \$150,000 \$35,000 \$30,000 \$215,000 \$290,000 217 WEST CENTRAL MN GRASSLANDS II MN \$75,000 \$120,000 \$0 \$175,300 \$295,300 \$370,300 527 WETLANDE SREST. AND ENH. ALONG THE RIO GRANDE, LOS CORRALITOS RANCH TX \$75,000 \$85,000 \$0 \$35,000 \$120,000 \$195,000 \$195,000 \$102,000 \$195,000 \$102,000 \$195,000 \$102,000 \$102,000 \$102,000		ME	\$75,000	\$135,500	\$0	\$428,780	\$564,280	\$639,280	34
SUCKER BROOK WEST PROJECT ME \$75,000 \$210,194 \$0 \$0 \$210,194 \$285,194 329 UPPER ST. LAWRENCE RIVER/THOUSAND ISLAND IBA - II NY \$75,000 \$244,337 \$0 \$0 \$244,337 \$319,337 145 WAITE RANCH TIDAL WETLANDS RESTORATION PROJECT OR \$75,000 \$150,000 \$35,000 \$30,000 \$215,000 \$290,000 217 WEST CENTRAL MN GRASSLANDS II MN \$75,000 \$120,000 \$0 \$175,300 \$295,300 \$370,300 527 WETLAND ENHANCEMENT AND WATER CONSERVATION AT QUIVIRA NWR KS \$75,000 \$80,000 \$0 \$22,089 \$102,089 \$177,089 682 WETLANDS REST. AND ENH. ALONG THE RIO GRANDE, LOS CORRALITOS RANCH TX \$75,000 \$85,000 \$0 \$35,000 \$120,000 \$195,000 102 WINDOM AREA WETLANDS MN \$75,000 \$359,973 \$200,000 \$0 \$559,973 \$634,973 358		sc	\$29,154	\$30,154	\$0	\$9,500	\$39,654	\$68,808	280
UPPER ST. LAWRENCE RIVER/THOUSAND ISLAND IBA - II NY \$75,000 \$244,337 \$0 \$0 \$244,337 \$319,337 145 WAITE RANCH TIDAL WETLANDS RESTORATION PROJECT OR \$75,000 \$150,000 \$35,000 \$30,000 \$215,000 \$290,000 217 WEST CENTRAL MN GRASSLANDS II MN \$75,000 \$120,000 \$0 \$175,300 \$295,300 \$370,300 527 WETLAND ENHANCEMENT AND WATER CONSERVATION AT QUIVIRA NWR KS \$75,000 \$80,000 \$0 \$22,089 \$102,089 \$177,089 682 WETLANDS REST. AND ENH. ALONG THE RIO GRANDE, LOS CORRALITOS RANCH TX \$75,000 \$85,000 \$0 \$35,000 \$120,000 \$195,000 102 WINDOM AREA WETLANDS MN \$75,000 \$359,973 \$200,000 \$0 \$559,973 \$634,973 358	SAMISH RIVER RIPARIAN AND WETLAND PROTECTION, PHASE III	WA	\$75,000	\$88,000	\$0	\$0	\$88,000	\$163,000	15
WAITE RANCH TIDAL WETLANDS RESTORATION PROJECT OR \$75,000 \$150,000 \$35,000 \$30,000 \$215,000 \$290,000 217 WEST CENTRAL MN GRASSLANDS II MN \$75,000 \$120,000 \$0 \$175,300 \$295,300 \$370,300 527 WETLAND ENHANCEMENT AND WATER CONSERVATION AT QUIVIRA NWR KS \$75,000 \$80,000 \$0 \$22,089 \$102,089 \$177,089 682 WETLANDS REST. AND ENH. ALONG THE RIO GRANDE, LOS CORRALITOS RANCH TX \$75,000 \$85,000 \$0 \$35,000 \$120,000 \$195,000 102 WINDOM AREA WETLANDS MN \$75,000 \$359,973 \$200,000 \$0 \$559,973 \$634,973 358	SUCKER BROOK WEST PROJECT	ME	\$75,000	\$210,194	\$0	\$0	\$210,194	\$285,194	329
WEST CENTRAL MN GRASSLANDS II MN \$75,000 \$120,000 \$0 \$175,300 \$295,300 \$370,300 527 WETLAND ENHANCEMENT AND WATER CONSERVATION AT QUIVIRA NWR KS \$75,000 \$80,000 \$0 \$22,089 \$102,089 \$177,089 682 WETLANDS REST. AND ENH. ALONG THE RIO GRANDE, LOS CORRALITOS RANCH TX \$75,000 \$85,000 \$0 \$35,000 \$120,000 \$195,000 102 WINDOM AREA WETLANDS MN \$75,000 \$359,973 \$200,000 \$0 \$559,973 \$634,973 358	UPPER ST. LAWRENCE RIVER/THOUSAND ISLAND IBA - II	NY	\$75,000	\$244,337	\$0	\$0	\$244,337	\$319,337	145
WETLAND ENHANCEMENT AND WATER CONSERVATION AT QUIVIRA NWR KS \$75,000 \$80,000 \$0 \$22,089 \$102,089 \$177,089 682 WETLANDS REST. AND ENH. ALONG THE RIO GRANDE, LOS CORRALITOS RANCH TX \$75,000 \$85,000 \$0 \$35,000 \$120,000 \$195,000 102 WINDOM AREA WETLANDS MN \$75,000 \$359,973 \$200,000 \$0 \$559,973 \$634,973 358	WAITE RANCH TIDAL WETLANDS RESTORATION PROJECT	OR	\$75,000	\$150,000	\$35,000	\$30,000	\$215,000	\$290,000	217
WETLANDS REST. AND ENH. ALONG THE RIO GRANDE, LOS CORRALITOS RANCH TX \$75,000 \$85,000 \$0 \$35,000 \$120,000 \$195,000 102 WINDOM AREA WETLANDS MN \$75,000 \$359,973 \$200,000 \$0 \$559,973 \$634,973 358	WEST CENTRAL MN GRASSLANDS II	MN	\$75,000	\$120,000	\$0	\$175,300	\$295,300	\$370,300	527
LOS CORRALITOS RANCH TX \$75,000 \$85,000 \$0 \$35,000 \$120,000 \$195,000 102 WINDOM AREA WETLANDS MN \$75,000 \$359,973 \$200,000 \$0 \$559,973 \$634,973 358	WETLAND ENHANCEMENT AND WATER CONSERVATION AT QUIVIRA NWR	KS	\$75,000	\$80,000	\$0	\$22,089	\$102,089	\$177,089	682
		TX	\$75,000	\$85,000	\$0	\$35,000	\$120,000	\$195,000	102
Number of Projects: 44 \$2,938,015 \$7,414,647 \$1,648,716 \$1,497,197 \$10,560,560 \$13,498,575 10,643	WINDOM AREA WETLANDS	MN	\$75,000	\$359,973	\$200,000	\$0	\$559,973	\$634,973	358
	Number of Projects: 44		\$2,938,015	\$7,414,647	\$1,648,716	\$1,497,197	\$10,560,560	\$13,498,575	10,643

Table 5. Canadia	n Wetlands	Conservation	Proposals
------------------	------------	--------------	------------------

Project Name	$State \\ Province$	NAWCA Grant	Non-Fed Match	Non-Fed Non-Match	Federal Funds	Total Partners	$Total \\ Cost$	$\begin{array}{c} Total \\ Acres \end{array}$
British Columbia Pacific Coast and Canadian Intermountain Conservation Program	AB,BC	\$1,859,650	\$1,859,650	\$200,000	\$0	\$2,059,650	\$3,919,300	7,711
DUC / EHJV Wetlands Conservation	NB,NF,NS,ON,PE,QC	\$3,214,377	\$3,214,377	\$660,912	\$0	\$3,875,289	\$7,089,666	4,005
NCC Atlantic: Protecting Wetland and Upland Habitat Eastern Habitat JV	NB,NF,NS,PE	\$218,438	\$218,438	\$290,781	\$0	\$509,219	\$727,657	800
NCC British Columbia: CIJV and PCJV Wetland Associated Migratory Bird Habitat	ВС	\$375,350	\$375,350	\$888,121	\$0	\$1,263,471	\$1,638,821	919
NCC Quebec: Protecting Wetland and Upland Habitat EHJV	QC	\$366,685	\$366,685	\$756,180	\$0	\$1,122,865	\$1,489,550	926
PHJV Canadian Prairie Parkland and Western Boreal Habitat Program	AB,BC,MB,NT,SK,YT	\$15,123,782	\$15,123,782	\$3,663,688	\$0	\$18,787,470	\$33,911,252	126,100
Potholes Plus Program	MB	\$560,500	\$560,500	\$420,000	\$0	\$980,500	\$1,541,000	6,080
Prairie Canada Wetlands and Uplands	AB,MB,SK	\$625,000	\$625,000	\$743,000	\$0	\$1,368,000	\$1,993,000	4,000
Number of Projects: 8		\$22,343,782	\$22,343,782	\$7,622,682	\$0	\$29,966,464	\$52,310,246	150,541

Table 6. Mexican Wetlands Conservation Proposals

Project Name	$State \\ Province$	$\begin{array}{c} NAWCA\\ Grant \end{array}$	$Non ext{-}Fed \ Match$	Non-Fed Non-Match	Federal Funds	$Total \\ Partners$	$_{Cost}^{Total}$	$Total \\ Acres$
ACQUISITION OF CRITICAL HABITAT FOR WATERFOWL AND SHOREBIRDS, SANTA MARIA BAY II	SIN	\$522,582	\$1,461,965	\$0	\$0	\$1,461,965	\$1,984,547	2,275
IMPLEMENTATION OF THE NATIONAL STRATEGY FOR THE CONSERVATION OF SHOREBIRDS II	CHIS	\$232,711	\$397,124	\$0	\$0	\$397,124	\$629,835	0
LEGAL CONS MECHANISMS AND HABITAT RESTORATION FOR MARISMAS NACIONALES PHASE 2	NAY,SIN	\$500,000	\$932,000	\$0	\$0	\$932,000	\$1,432,000	20,510
NETWORK OF RESERVES FOR AQUATIC BIRDS OF NW CHIHUAHUA PHASE III	, CHIH	\$104,467	\$155,040	\$0	\$0	\$155,040	\$259,507	24,700
RECOVERY OF AREA II OF RIA CELESTUN BIOSPHERE RESERVE PHASE III	CAM	\$287,552	\$322,095	\$0	\$0	\$322,095	\$609,647	1,871
REGIONAL STRATEGY FOR WETLAND RESTORATION FOR WATERFOWL, NORTHERN PLATEAU	CHIH,DGO,ZAC	\$466,293	\$4,319,529	\$0	\$0	\$4,319,529	\$4,785,822	1,772
SAN QUINTIN BAY: PROTECTION AND SUSTAINABLE USE OF WINTERING HABITAT	BCN	\$202,560	\$255,687	\$0	\$0	\$255,687	\$458,247	2,891
WETLANDS OF THE CENTRAL PLATEAU II JAL,N	S,D.F.,GTO,HGO, MEX,MICH, MOR, IE,QRO,SLP,TLAX	\$381,121	\$986,474	\$0	\$0	\$986,474	\$1,367,595	689
WETLAND HYDROLOGY REHABILITATION IN CUATRO CIENEGAS	COAH	\$174,853	\$175,917	\$0	\$0	\$175,917	\$350,770	3,390
Number of Projects: 9		\$2,872,139	\$9,005,831	\$0	\$0	\$9,005,831	\$11,877,970	58,098

Membership of the Migratory Bird Conservation Commission

	of the Interior ¹ of Agric	of Agriculture ²	Secretary of Commerce ³	Secretary of Transportation ⁴	Administrator of EPA ⁵	Members on Part of the Senate	rt of the Senate	Members on Part of the House		the Commission
1020 Boy I Wilbur		Arthur M Hydo	1	-		Harry B Hawas	Dotor Morbook	Sam D McBoundle	Ernost B Ackormon	Budolph Dioffonbach
		иі. пупе	nobert F. Lamont			папу р. памех	reter Norbeck	Salli D. Micheyllolus	Ernest n. Ackerman	nudoipii Diellelibacii
1930										
1931										
1932									August H. Anderson	
1933 Harold L. Ickes		Henry A. Wallace	Daniel C. Roper			Key Pittman			Roy O. Woodruff	
1934									Chester C. Bolton	
1935										
1936										
1937							Charles L. McNary		James Wolfenden	
1938										
1939			Harry L. Hopkins							
1940								John J. Cochran		
1941	Claude R.	Claude R. Wickard	Jessie H. Jones			George L. Radcliffe				
1942										
1943										
1944							Vacant		Walter E. Brehm	
1945	Clinton P.	Clinton P. Anderson	Henry A. Wallace				C. Wayland Brooks			
1946 Julius A. Krug	Krug									
1947			W. Averell Harriman			A. Willis Robertson		Frank M. Karsten		
1948	Charles F	Charles F. Brannon	Charles W. Sawyer							Arthur A. Riemer
1949							Raymond E. Baldwin			
1950 Oscar L. Chapman	napman						Vacant			
1951							John W. Bricker			
1952									August H. Anderson	
1953 Douglas McKay		Ezra Taft Benson	Sinclair Weeks							
1954										
1955										
1956 Fred A. Seaton	eaton					Thomas C.				
1957						Hennings, Jr.				Albert J. Rissman
1958									Leon H. Gavin	
1959			Lewis L. Strauss				Roman L. Hruska			
1960			Frederick H. Meuller							
1961 Stewart L. Udall		Orville L. Freeman	Luther H. Hodges			Lee Metcalf				
1962										
1963										
1964									George A. Gooding	
1965			John T. Connor						Silvio 0. Conte	F.G.Spoden Jr.
1966										
1967		A	Alexander B.Trowbridge							
1968				Alan S. Boyd						
1969 Walter J. Hickel		Clifford M. Hardin		John A. Volpe			Henry L. Bellman	John D. Dingell		

1970					Joseph D. Tydings			
1971	Rogers C.B. Morton				Lee Metcalf			Walter R. McAllester
1972		Earl L. Butz						
1973			Claude S. Brinegar					
1974								
1975	Stanley Hathaway		William T. Coleman		Quentin N. Burdick			
1976	Thomas S. Kleppe							
1977	Cecil D. Andrus	Bob Bergland	Brook Adams		Floyd K. Haskell			
1978								
1979			Neil Golldschmidt		David H. Pryor			
1980								
1981	James G. Watt	James R. Block	Drew Lewis		Thad Cochran	ıran		
1982								
1983			Elizabeth H. Dole					
1984	William P. Clark							
1985	Donald Hodel							
1986		Richard Lyng						William F. Hartwig
1987								
1988			James Burnley IV					
1989	Manuel Lujan Jr.	Clayton Yeutter	Samuel K. Skinner					
1990				William K. Reilly				
1991		Edward R. Madigan				Richa	Richard T. Schulze	
1992								Geoffrey L. Haskett
1993	Bruce Babbitt	Mike Espy		Carol M. Browner		Cu	Curt Weldon	
		Daniel R. Glickman						Jeffery M. Donahoe
					John B. Breaux			
2000								
	Gale Norton	Ann M. Veneman		Christine Todd-				
2002				Whitman				
				Michael O. Leavitt				A. Eric Alvarez
2004								
2005		Mike Johanns		Stephen L. Johnson	Blanche L. Lincoln			
2006	Dirk Kempthorne							
2007						Wayn	Wayne T. Gilchrest	
2008		Edward Schafer						
5009 5009	Kenneth L. Salazar	Thomas J. Vilsack		Lisa P. Jackson		Rober	Robert J. Wittman	
2010								
2011					Mark Pryor			

U.S. Department of the Interior U.S. Fish and Wildlife Service Division of Realty realty.fws.gov June 2013



