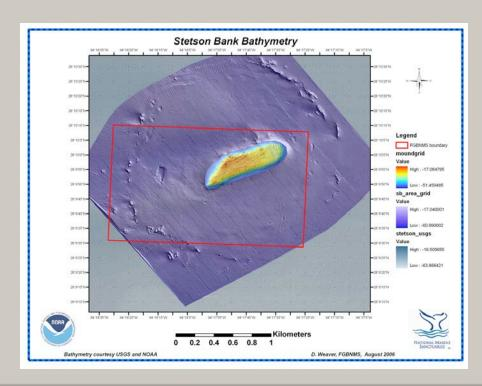


Flower Garden Banks National Marine Sanctuary:

Boundary Expansion Workshop

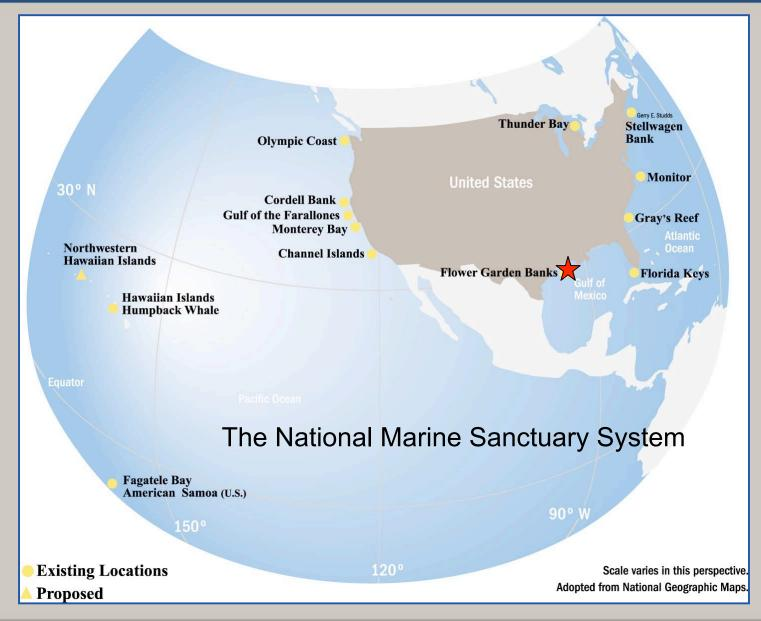
G. P. Schmahl
Sanctuary Superintendent

July 19, 2007











The National Marine Sanctuaries

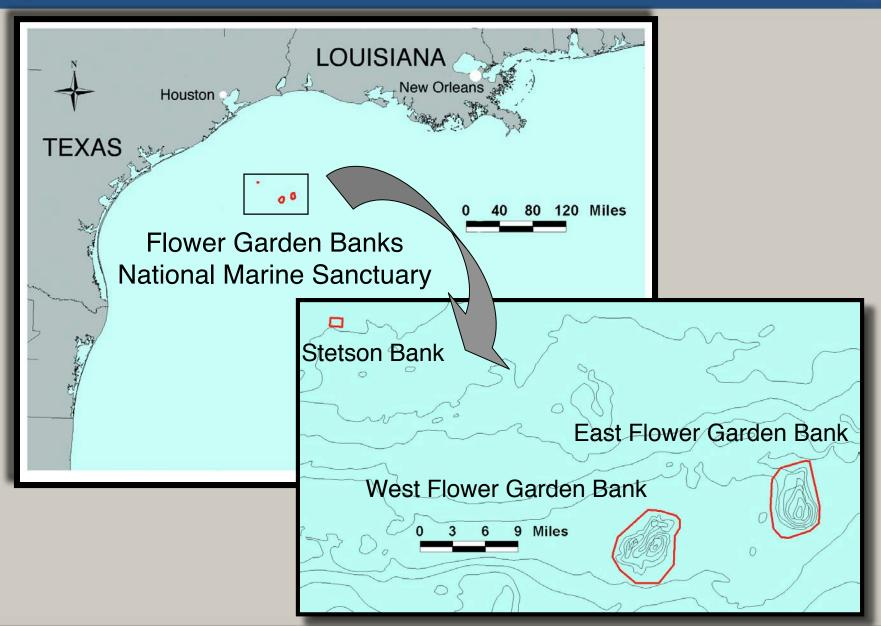


- > Long-term conservation and protection of sanctuary resources.
- Raising public awareness and understanding of the marine environment through education and outreach.
- Improving management through research, monitoring and characterization.
- Helping coastal economies by keeping sanctuary resources healthy.
- Facilitating uses that are compatible with the primary function of resource protection.



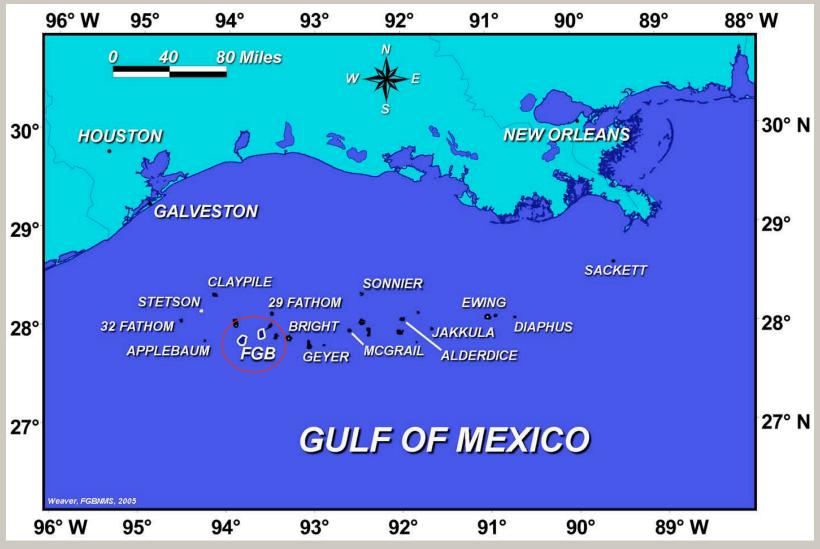








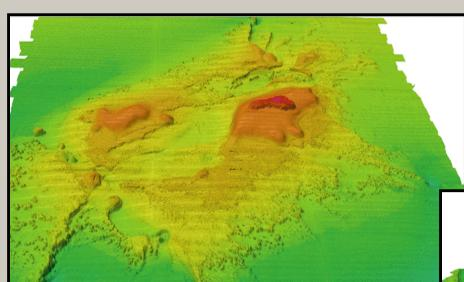




Reefs and Banks in the Northwestern Gulf of Mexico





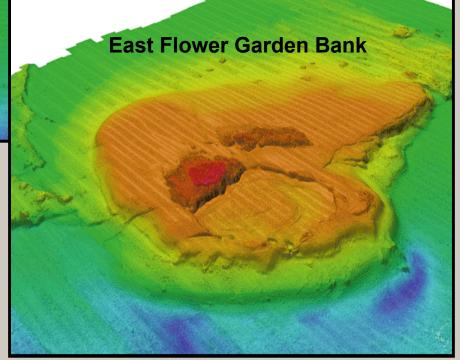


Flower Garden Banks National Marine Sanctuary

Multibeam Bathymetry USGS, 1997



West Flower Garden Bank







Regulated Activities

- Anchoring all anchoring prohibited
 - Mooring buoys provided
 - Vessels over 100' cannot moor on buoys
- Discharges prohibited, with some exceptions
- Taking coral or invertebrates prohibited
- Fishing only hook and line fishing allowed
 - Spearfishing is prohibited
 - Possession of unauthorized gear prohibited
 - Vessels with unauthorized gear (shrimpboats, longliners)
 cannot stop or moor within the sanctuary







Management Plans: Our Blueprints For Action

- Establish management priorities and performance measures for all site programs
- Five-year time frame
- Community-based public process



Installing mooring buoy anchors at the Flower Garden Banks NMS





Sanctuary Advisory Council

- Recreational Diving
- Dive Operators
- Oil and Gas Industry
- Recreational Fishing
- Commercial Fishing
- Education
- Research
- Conservation




AGENCY (NON-VOTING)

- NOAA Fisheries
- Minerals Management Service
- U.S. Coast Guard





"State of the Sanctuary" Report



Sanctuary status, Existing conditions, Goals & Objectives, Management programs, Emerging issues, Process description

Available from: http://flowergarden.noaa.gov






PRIORITY ISSUES (Sanctuary Advisory Council - 8/06)

- ENFORCEMENT
- FISHING IMPACTS
- POLLUTANT DISCHARGE
 INCREASING VISITOR USE
 - Oil and Gas, Vessels
- WILDLIFE IMPACTS
 - (Physical contact)

- REGIONAL WATER QUALITY
- INVASIVE SPECIES
- CORAL DISEASE
- HABITAT CONNECTIVITY









FGBNMS Management Plan Review 2006 Public "Scoping" Meetings

- October 17th Webster, TX
- October 19th Corpus Christi, TX
- October 24th New Orleans, LA





Scoping Period Ended: November 10, 2006





Public Scoping Comments Comment Frequency

| Comment Topic | Number of Comments |
|--|--------------------|
| Fishing | 51 |
| Ban | 46 |
| Allow | 5 |
| Spearfishing | 42 |
| Ban | 40 |
| Allow | 2 |
| Pollution | 2 |
| Oil & Gas Structures and Exploration | 3 |
| Keep | 2 |
| Remove | 1 |
| Sound/Light Sound/Light | 3 |
| Global Warming | 1 |
| Limit Diving | 4 |
| Administration (Regulation, Funding, and | 13 |
| Management Styles) | |
| Public Outreach/Education | 21 |
| Publicity | 10 |
| Education | 11 |
| Endangered Species | 5 |
| Boundary | 39 |
| Expand | 39 |
| Do Not Expand | 0 |
| Invasive Species | 7 |
| Anchoring (Disallow/Add Mooring Buoys) | 16 |
| Research | 11 |
| Enforcement Concerns | 10 |

There were comments submitted from 82 individuals, organizations, and agencies.



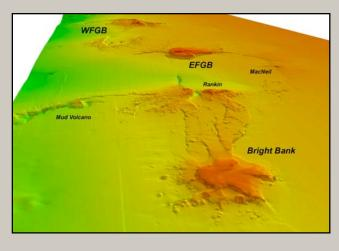


Flower Garden Banks NMS - Priority Issues

- Fishing impacts
- Boundary expansion
- Visitor use impacts

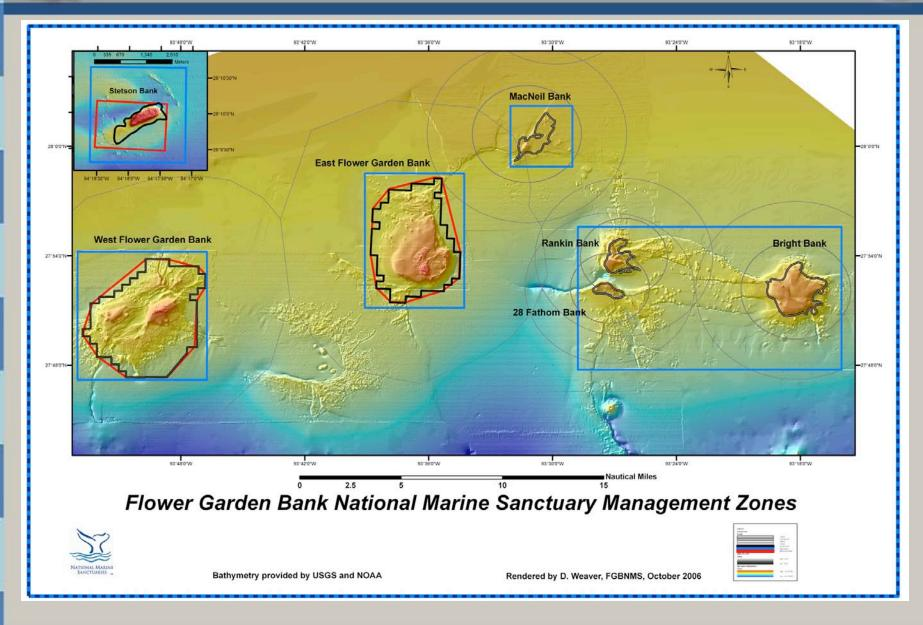


- Enforcement
- Education and outreach



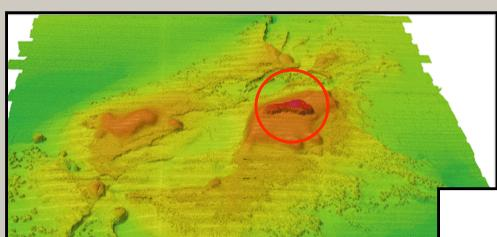












West Flower Garden Bank

Flower Garden Banks
National Marine Sanctuary

Coral Reef Areas < 100'

