




# **USGS INKY WSC**

June 3, 2015



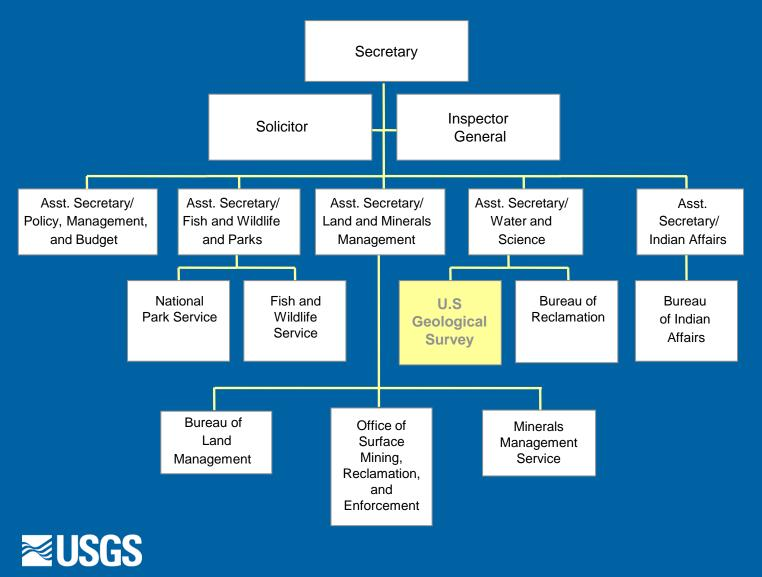
U.S. Department of the Interior U.S. Geological Survey


### U.S. Geological Survey (not your normal Federal Agency)

- Science arm of the Department of the Interior
- Nation's largest water, earth, and biological science and civilian mapping agency
- Approximately 8,600 employees @ 400 locations
- 4 Major Scientific Areas
  - Geology
  - Biology
  - Geography
  - Water
- Non-regulatory



### **U.S.** Department of the Interior





#### **Mission Areas - USGS**

- Climate & Land Use Change
- Ecosystems
- Energy and Minerals, and Environmental Health
- Natural Hazards
- Water
- Core Science Systems









## Indiana-Kentucky Water Science Center











### **USGS** in Indiana and Kentucky

- The USGS Indiana and Kentucky WSCs work together closely, under one Director, within a "Merged Center" model. The Indiana-Kentucky WSC is organized with a Deputy Director in each State office who reports to the Director.
- The combined staff of INKY is approximately 100 employees, which is composed of hydrologists, research hydrologists, hydrologic technicians, biologists, geospatial specialists, management, administration, and information technology support personnel.
- The USGS Indiana-Kentucky WSC allows the two WSCs to more effectively share resources and staffing to address problems common to both States, while still maintaining a strong focus on issues specific to each State individually.

