ESTABLISHING AN OFFSHORE MUSSEL FARM IN FEDERAL WATERS IN THE GULF OF MAINE

Ted Maney, Mark Fregeau, Bill Lee, Jim Blake, David Alves, Scott Lindell

Northeastern Massachusetts Aquaculture Center (NEMAC)
Cat Cove Marine Laboratory
Department of Biology,
Salem State University

Salem, MA 01970.







Project Goals

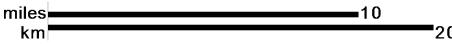
- Permit and Establish a 33 acre (1.44 million sq ft.) commercial scale submerged blue mussel (*Mytilus edulis*) farm in federal waters 8.5 miles off Cape Ann, Massachusetts
- The full-scale farm will consist of 60 300 ft submerged longlines in a 3 by 20 array.
- Initial Permit Application submitted to ACOE pursuant to Sec 10 Rivers and Harbors Act (33 USC Sections 401)

Proposed NEMAC Offshore Mussel Farm Site

Figure 1. Proposed NEMAC Offshore Mussel Farm Site









Permitting Process

- Federal and State Interagency Consultations
 - To Determine if Environmental Impact Statement is Required
- Conference Call/Consultations
 - NOAA NMFS, Aquaculture
 - EPA
 - Navy
 - MA DMF, DPH, CZM (Federal Consistency)

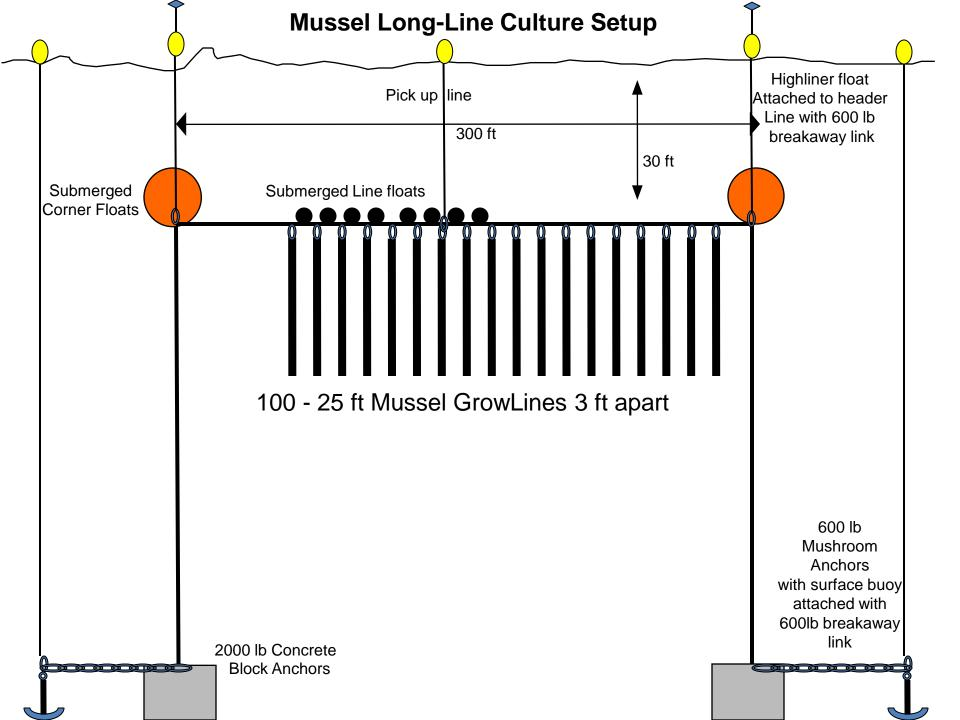
- Detailed site description
- Detailed description of gear deployed
- Impacts to current fishing activities
- Endangered species protection
- Invasives monitoring and prevention
- Site decommissioning plan

Site Description

- Bottom profile
 - Video/photo survey
 - Grab sampling
 - Faunal/Sediment analysis
- Physical oceanographic data
 - Bottom current profile

Gear Description

- Bottom anchors
- Longline floatation
- Placement in water column
- # & length of mussel lines
- Surface floats



Impacts To Current Fisheries

- Demonstrate minimal impact to established fisheries
- Vessel Trip Reports
 - Request From NOAA/NMFS
 Analysis and Program Support
 Division
 - Vessel activity within 5nm radius of site coordinates
 - 2 nm radius
- Consult area fishing community

Endangered Species Protection

- Longline under tension
- 600 lb break away links
- Longline submerged at least
 25 ft (surface feeding)
- Bottom clearance at least 60 ft (bottom feeding)
- Mussel grow lines less than 26 ft (8M)
- Report observations
- Frequent site visits
- No reported entanglements in other NE mussel farms

Invasives Monitoring and Prevention

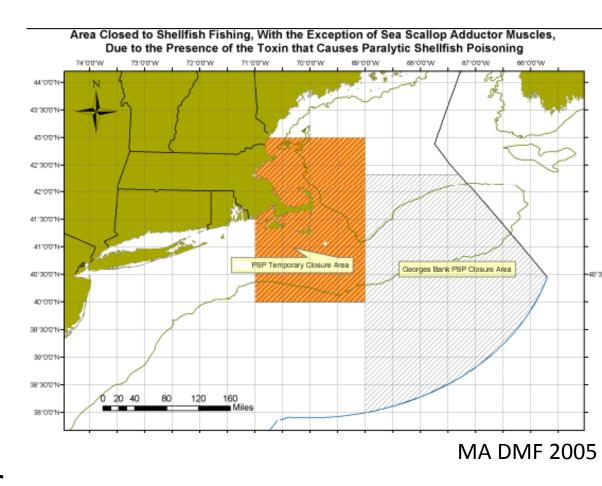
- Monitoring program
- Seed/harvest transfers to and from site
 - De-clumping and sorting
 - Air exposure
 - Freshwater soaks and sprays

Site Decommissioning Plan

- Removal of all longlines and anchors
- Notify ACOE

Federal Temporary PSP Closures

- Closed since 2005
 - Recent opening of Georges Banks to Atlantic surfclams and Ocean Quohog Fishery
 - Requires on-board and dockside PSP toxin testing
 - FDA/NSSP, MA DPH regulations
- Looking into similar options for permitting



Other Issues

- Exempted Fishing Permit (EFP) issued by the National Marine Fisheries Service (NMFS)
 - harvesting from Federal waters that are not routinely monitored for PSP
- State Permits
 - Aquaculture
 - Seed collection in state waters
 - Shellfish
 - Landing in state waters
 - Shellfish Dealer
- Business Plan

Acknowledgements

- NOAA Office of Aquaculture provided grant to establish farm
- Captain Bill Lee, FV Ocean Reporter
- Jim Blake, FV After Five
- Dave Alves, Northeast Region Aquaculture Coordinator, NOAA NMFS
- Scott Lindell, Director, Scientific Aquaculture Program, Marine Biological Laboratory





