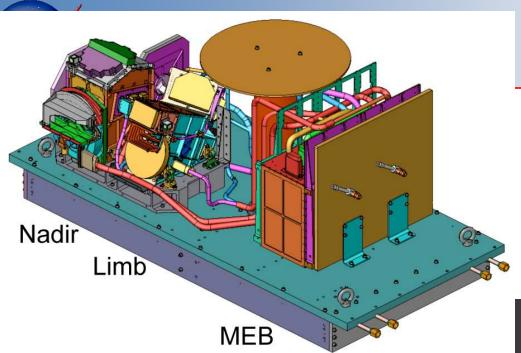




OMPS EV SDR Status Summary

Fred Wu, OMPS SDR Team
NOAA/NESDIS/STAR
January 17, 2013



OMPS Instrument

Ozone Mapper Profiler Suite

Global and daily monitoring of three dimensional distribution of ozone and other constituents

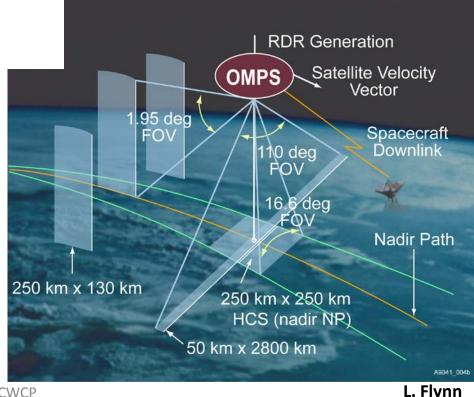
Nadir Mapper

Grating spectrometer, 2-D CCD 110 deg. cross track, 300 to 380 nm spectral, 1.1nm FWHM bandpass

Nadir Profiler

Grating spectrometer, 2-D CCD Nadir view, 250 km cross track, 270 to 310 nm spectral, 1.1 nm FWHM bandpass

Limb Profiler





OMPS Products



IDPS produces 18 types of Data Record from OMPS nadir instruments:

- 9 RDRs
- 6 SDRs
 - 2 Calibration SDR
 - 2 Calibration SDR GEO
 - 2 Earth View (Science) SDR focus of the review
- 2 EDRs and 1 IP



Milestones



- 2011-10-28: Launch
- 2012-01-27: Door open, 1st image
- 2012-03-12: Beta status for EV SDR (45 days after door open)
- Provisional:
 - Planned for March 2013 (15 months after launch)
 - Reviewed in November 23-24, 2012
 - To be approved in January 2013.



Instrument Performance – NM



Requirement	Specification/Prediction Value	On-Orbit Performance
Non-linearity	< 2% full well	< 0.46%
Non-linearity Knowledge	< 0.5%	~0.1%
On-orbit Wavelength Calibration	< 0.01 nm	average ~0.01 nm RMS
Stray Light NM	≤ 2	average ~± 2%
Out-of-Band + Out-of-Field Response		
Intra-Orbit Wavelength Stability	<0.02 nm	< 0.013 nm
SNR	>1000	> 1000 from SV and EV
Inter-Orbital Thermal Wavelength Shift	<0.02 nm	<0.013 nm
CCD Read Noise	<60 -e RMS	< 25 –e RMS
Detector Gain	>46	~42
Absolute Irradiance Calibration Accuracy	< 7%	5%
Absolute Radiance Calibration Accuracy	< 8%	< 5%



Instrument Performance – NP



Requirement	Specification/Prediction Value	On-Orbit Performance
Non-linearity	< 2% full well	< 0.46%
Non-linearity Knowledge	< 0.5%	~0.1%
On-orbit Wavelength Calibration	< 0.01 nm	
Stray Light NM	≤ 2	average ~± 2%
Out-of-Band + Out-of-Field Response		
Intra-Orbit Wavelength Stability	<0.02 nm	< 0.013 nm
SNR	>1000	> 1000 from SV and EV
Inter-Orbital Thermal Wavelength Shift	<0.02 nm	<0.013 nm
CCD Read Noise	<60 -e RMS	< 25 –e RMS
Detector Gain	>43	~45
Absolute Irradiance Calibration Accuracy	< 7%	1~10% , average: ~7%
Absolute Radiance Calibration Accuracy	< 8%	< 5%



Version Track and Baseline

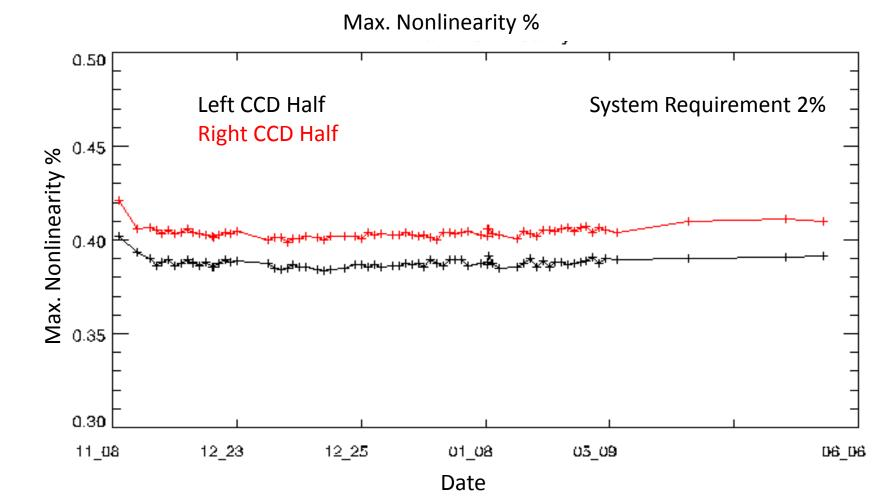


- Software version follows IDPS Build number (currently Mx6.3).
- One code change was implemented successfully without impact on data
 - Mx6.3, Aug 2012, severe CAL and EV SDR.
- Two calibration updates were implemented successfully with the expected impacts on data
 - Day 1 solar, May 2012
 - Wavelength scale, June 2012
- Operational status is tracked at the Satellite Operation Center (SOC, http://ozoneaq.gsfc.nasa.gov/omps).



On-orbit Linearity Performance





Measurement GMT changed 3 times: Nov. 08 – Mar. 09; May 29 – June 06; July 4-current OMPS linearity is exceptionally stable

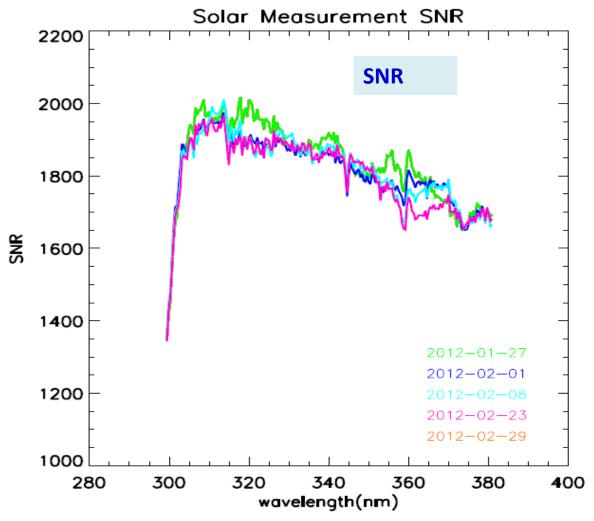
NCWCP

C. Pan



OMPS SNR Verification



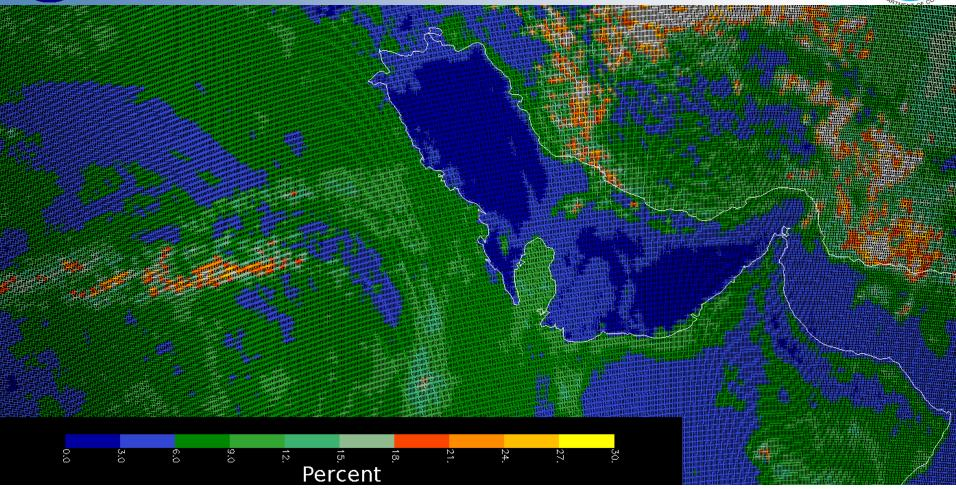


Solar measurement SNR meets the system requirement of 1000



OMPS Geolocation



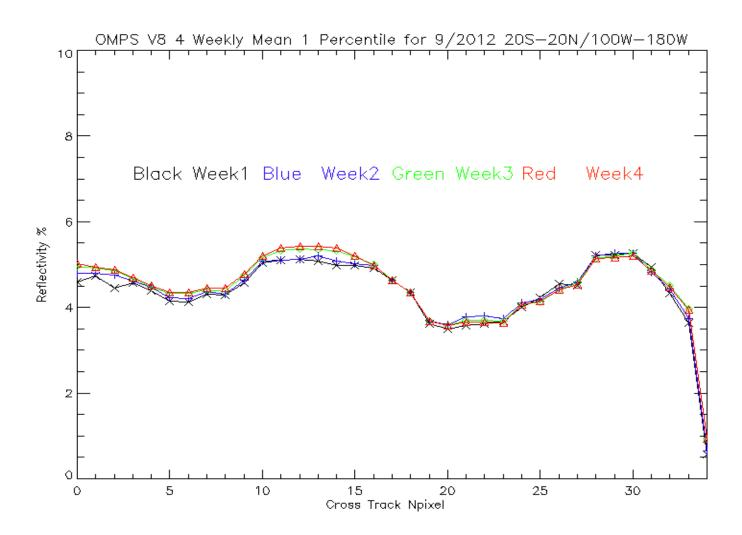


This image shows the effective reflectivity for the 380-nm Channel for part of an orbit of small Field-of-View (5 KM X 10 KM at Nadir) made by the OMPS Nadir Mapper in a special diagnostic mode. The Qatar peninsula sticking into the Persian Gulf in the middle of the picture lies along the nadir view of the orbital track and gives a preliminary assurance of the geolocation at better the 5 KM.



OMPS Products are stable









- 1. NP Dark
- 2. Weekly update of dark
- 3. Day-1 spectral solar irradiance
- 4. Wavelength
- 5. SAA
- 6. NM stray light
- 7. NP stray light
- 8. Large amount of fill values
- 9. Smear
- 10. NM geo-location





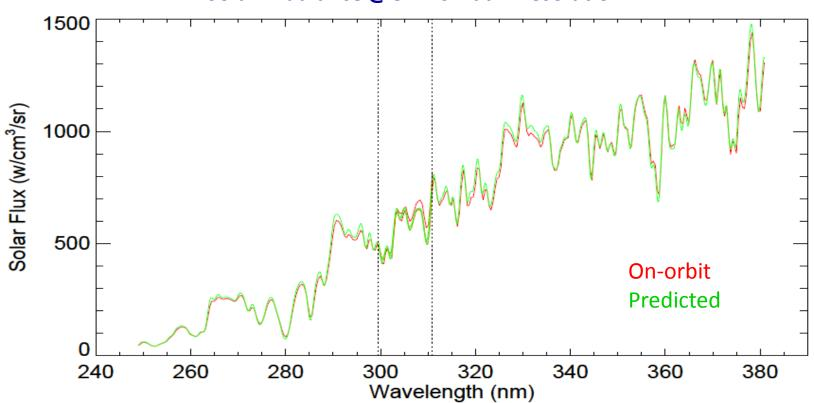
- 1. NP Dark
- 2. Weekly update of dark
- 3. Day-1 spectral solar irradiance
- 4. Wavelength
- 5. SAA
- 6. NM stray light
- 7. NP stray light
- 8. Large amount of fill values
- 9. Smear
- 10. NM geo-location



Day-1 spectral solar irradiance



Solar Irradiance @OMPS Nadir Resolution



Observed solar irradiance is within ~2% of predicted synthetic solar spectra. Will be finalized before Validated.





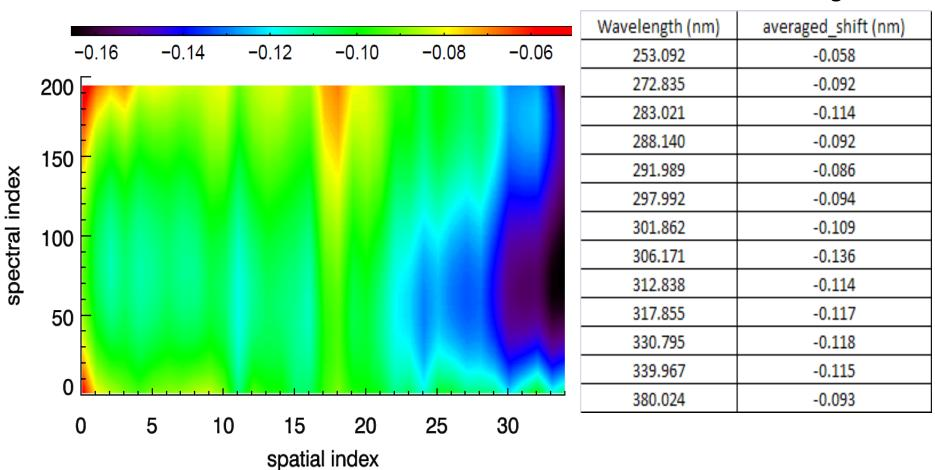
- 1. NP Dark
- 2. Weekly update of dark
- 3. Day-1 spectral solar irradiance
- 4. Wavelength
- 5. SAA
- 6. NM stray light
- 7. NP stray light
- 8. Large amount of fill values
- 9. Smear
- 10. NM geo-location



Wavelength Shifts from Ground to Orbit



Ozone Channel Wavelength Shift



Wavelength changed less than 0.16 nm from ground to orbit. Slightly larger than pre-launch prediction. Being monitored.

17 January 2013



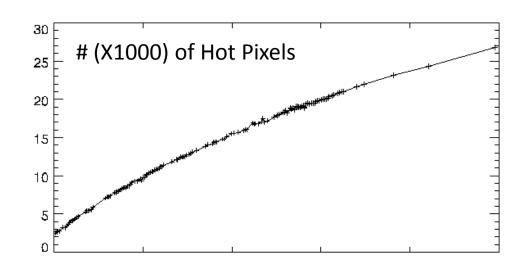


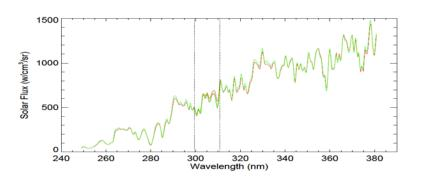
- 1. NP Dark
- 2. Weekly update of dark
- 3. Day-1 spectral solar irradiance
- 4. Wavelength
- 5. SAA
- 6. NM stray light
- 7. NP stray light
- 8. Large amount of fill values
- 9. Smear
- 10. NM geo-location

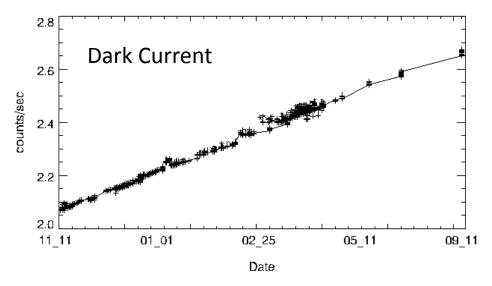


On-orbit Dark Current Performance







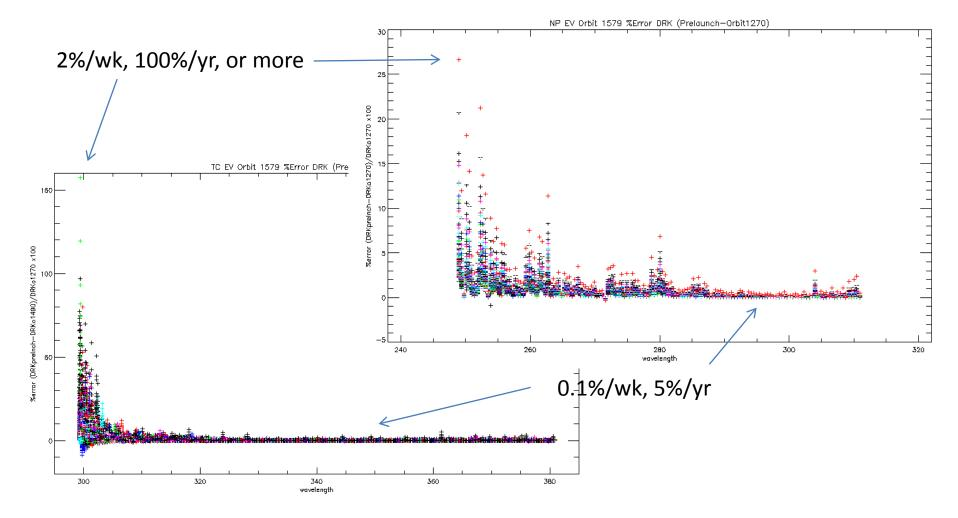


- 0.01 cnt/sec per week, or 0.5 cnt/sec per year, relative to baseline of ~2 cnt/sec
- Radiance error is small in general.
- Can be large in extreme cases, but most of those are not used



On-orbit Dark Current Performance










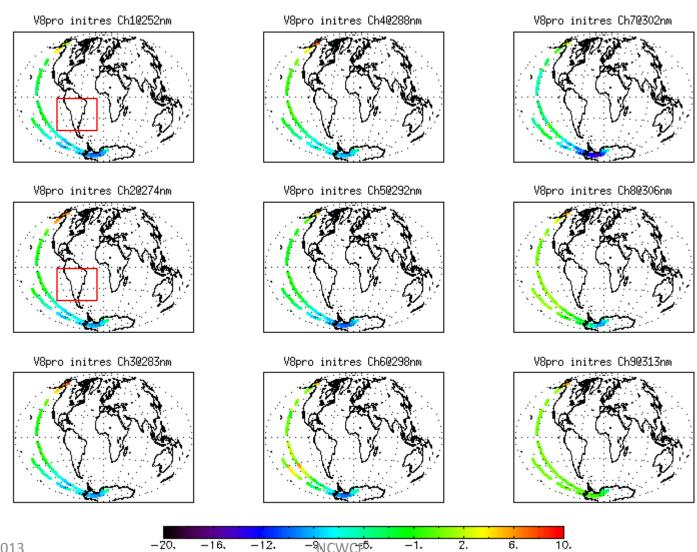
- 1. NP Dark
- 2. Weekly update of dark
- 3. Day-1 spectral solar irradiance
- 4. Wavelength
- 5. SAA
- 6. NM stray light
- 7. NP stray light
- 8. Large amount of fill values
- 9. Smear
- 10. NM geo-location



South Atlantic Anomaly (SAA) Impact



OMPS NP V8PRO initres on :2012/01/26

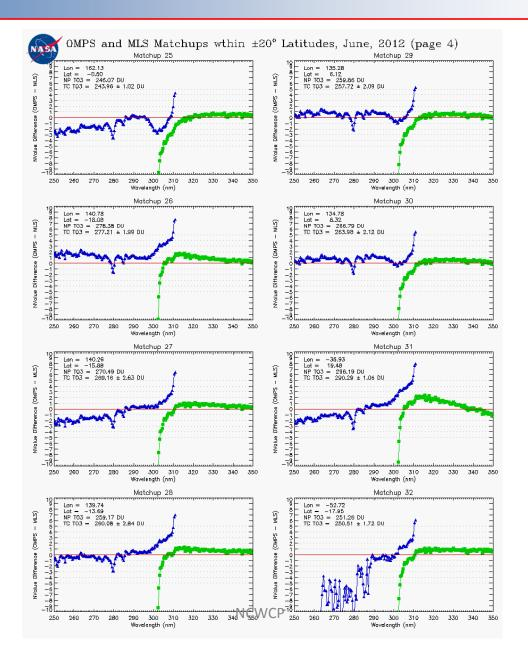






South Atlantic Anomaly (SAA) Impact







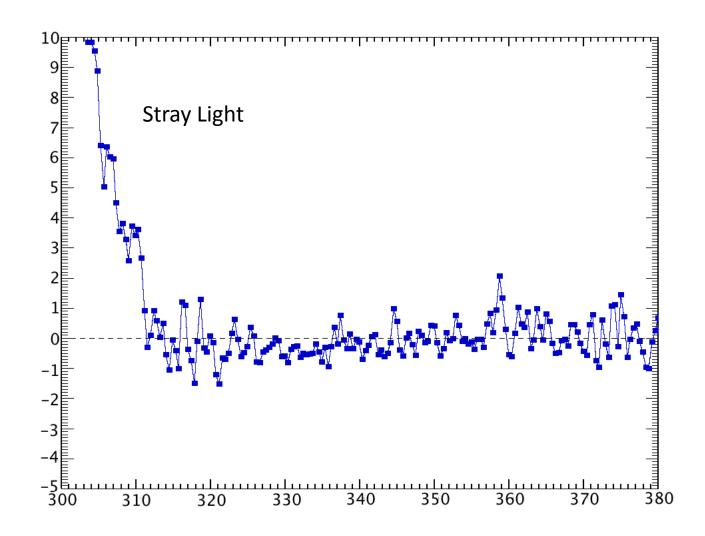


- 1. NP Dark
- 2. Weekly update of dark
- 3. Day-1 spectral solar irradiance
- 4. Wavelength
- 5. SAA
- 6. NM stray light
- 7. NP stray light
- 8. Large amount of fill values
- 9. Smear
- 10. NM geo-location



Example of Stray Light









- 1. NP Dark
- 2. Weekly update of dark
- 3. Day-1 spectral solar irradiance
- 4. Wavelength
- 5. SAA
- 6. NM stray light
- 7. NP stray light
- 8. Large amount of fill values
- 9. Smear
- 10. NM geo-location



Summary



- 1. NP Dark
- 2. Weekly update of dark
- 3. Day-1 spectral solar irradiance
- 4. Wavelength
- 5. SAA
- 6. NM stray light
- 7. NP stray light
- 8. Large amount of fill values
- 9. Smear
- 10. NM geo-location

Current Focus – Long Term – Non-Issue