# Selected Appendixes: 2010

Summary Population and Housing Characteristics

## 2010 Census of Population and Housing

Issued May 2012 CPH-1-A

U.S. Department of Commerce Economics and Statistics Administration U.S. CENSUS BUREAU *census.gov* 




## Selected Appendixes: 2010

Summary Population and Housing Characteristics

Issued May 2012

CPH-1-A





U.S. Department of Commerce John E. Bryson, Secretary

> Rebecca M. Blank, Deputy Secretary

Economics and Statistics Administration Vacant, Under Secretary for Economic Affairs

> U.S. CENSUS BUREAU Robert M. Groves, Director

#### SUGGESTED CITATION

U.S. Census Bureau, 2010 Census of Population and Housing, *Summary Population and Housing Characteristics*, CPH-1-A, Selected Appendixes U.S. Government Printing Office, Washington, DC, 2012



#### Economics and Statistics Administration

**Vacant**, Under Secretary for Economic Affairs



#### **U.S. CENSUS BUREAU**

**Robert M. Groves**, Director

**Thomas L. Mesenbourg**, Deputy Director and Chief Operating Officer

**Nancy A. Potok**, Associate Director for Demographic Programs

**Enrique J. Lamas**, Chief, Population Division

## CONTENTS

Ho	w to Use This Census Report	I-1
Ap	pendixes	
А	Geographic Terms and Concepts	A-1
В	Definitions of Subject Characteristics	B-1
С	Data Collection and Processing Procedures	C-1
D	Questionnaire	D-1
Е	Maps	*
F	Operational Overview and Accuracy of the Data	F-1
G	Residence Rule and Residence Situations for the	
	2010 Census of the United States	G-1

H Acknowledgments ..... H-1

\*Maps may be found in the *Summary Population and Housing Characteristics*, CPH-1 statistical reports, on the Internet at <www.census.gov/prod/cen2010/index.html>.

## How to Use This Census Report

The appendixes contained in this volume supplement the 2010 Census *Summary Population and Housing Characteristics*, CPH-1 series reports for the United States, states, the District of Columbia, and Puerto Rico. This series is similar to the Census 2000 PHC-1 series.

Appendixes A through D, and F through H, described below, are in this report. Appendix E is found in the separate statistical reports of the CPH-1, *Summary Population and Housing Characteristics*, on the Internet at <www.census.gov/prod/cen2010/index.html>.

**Appendix A, Geographic Terms and Concepts.** Provides definitions of the types of geographic areas and related information used in census products.

**Appendix B, Definitions of Subject Characteristics.** Contains definitions for the subject-matter terms used in census products, including explanations of derived measures, limitations of the data, and comparability with previous censuses. The subjects are listed alphabetically. Population characteristics are defined first, followed by the definitions of the housing subjects.

**Appendix C, Data Collection and Processing Procedures.** Explains the 2010 Census mission and scope and provides thumbnail descriptions of 2010 Census operations.

**Appendix D, Questionnaire.** Presents a facsimile of the 2010 Census questionnaire used to collect the data in this report.

**Appendix F, Operational Overview and Accuracy of the Data.** Provides information on 2010 Census operations, including group quarters enumeration, confidentiality of the data, imputation of housing unit status and population counts, sources of errors in the data, and data editing.

**Appendix G, Residence Rule and Residence Situations for the 2010 Census of the United States.** Contains a description of the residence rule and residence situations used by Census Bureau staff to guide decisions on where people should be counted in the 2010 Census. This document is the basis for residence-related sections of questionnaires, collection instruments, field materials, and training materials.

**Appendix H, Acknowledgments.** Lists many of the U.S. Census Bureau staff who participated in report preparation.

The following appendix is found in the volumes with the statistical tables:

**Appendix E, Maps.** Contains maps depicting the geographic areas shown in the *Summary Population and Housing Characteristics* statistical reports.

Any changes to or explanatory information about the reports in this series that occur after they have been published are available at <<a href="https://www.census.gov/prod/cen2010/notes/errata.pdf">www.census.gov/prod/cen2010/notes/errata.pdf</a>>.

## Appendix A. Geographic Terms and Concepts

Alaska Native Regional Corporation (ANRC) (see American Indian, Alaska Native, and Native Hawaiian Area)	A-5
Alaska Native Village (ANV) (see American Indian, Alaska Native, and Native Hawaiian Area)	A-5
Alaska Native Village Statistical Area (ANVSA) (see American Indian, Alaska Native, and Native Hawaiian Area)	A-8
American Indian, Alaska Native, and Native Hawaiian Area	A-5
American Indian Off-Reservation Trust Land (see American Indian, Alaska Native, and Native Hawaiian Area)	A-7
American Indian Reservation (see American Indian, Alaska Native, and Native Hawaiian Area)	A-6
American Indian Tribal Subdivision (see American Indian, Alaska Native, and Native Hawaiian Area)	A-6
American National Standards Institute (ANSI) Codes (see Codes for Geographic Entities)	A-13
American Samoa (see Island Areas of the United States)	A-20
Area Measurement	A-9
Barrio (see Puerto Rico)	A-22
Barrio-Pueblo (see Puerto Rico)	A-22
Block	A-10
Block Group (BG)	A-10
Borough (see County or Statistically Equivalent Entity; see County Subdivision; see Place)	A-16
Boundary Changes	A-11
Census Area (see County or Statistically Equivalent Entity)	A-16
Census Block (see Block)	A-10
Census Bureau Codes (see Codes for Geographic Entities)	A-14
Census County Division (CCD) (see County Subdivision)	A-18
Census Designated Place (CDP) (see Place)	A-21
Census Division (see also Census Region)	A-12
Census Region (see also Census Division)	A-12
Census Subarea (see County Subdivision)	A-18
Census Tract	A-12
Central Place (see Urban and Rural)	A-25
City (see Place)	A-21
City and Borough (see County or Statistically Equivalent Entity; see Place)	A-16
Codes for Geographic Entities	A-13
Combined New England City and Town Area (see Core Based Statistical Area)	A-15
Combined Statistical Area (CSA) (see Core Based Statistical Area)	A-15
Commonwealth of the Northern Mariana Islands (see Island Areas of the United States)	A-20
Comparability (see Boundary Changes)	A-11
Comunidad (see Puerto Rico)	A-22
Congressional District (CD)	A-14
Consolidated City	A-14
Core Based Statistical Area	A-15
County or Statistically Equivalent Entity	A-16
County Subdivision	A-17

Density (see Population and Housing Unit Density)	A-22
District (see County or Statistically Equivalent Entity)	A-16
Division (see Census Division)	A-12
Extended Place (see Urban and Rural)	A-25
FIPS Class Codes (see Geographic Area Attributes)	A-18
FIPS Codes (see Codes for Geographic Entities)	A-13
Functional Status (see Geographic Area Attributes)	A-19
Geographic Area Attributes	A-18
Geographic Hierarchy (see Introduction—Geographic Presentation of Data)	A-4
Geographic Names Information System (GNIS)	A-20
Geographic Names Information System Identifier (GNIS ID) (see Codes for Geographic Entities)	A-20
Geographic Presentation (see Introduction—Geographic Presentation of Data)	A-4
Guam (see Island Areas of the United States)	A-20
Hawaiian Home Land (HHL) (see American Indian, Alaska Native, and Native Hawaiian Area)	A-7
Hierarchical Presentation (see Introduction—Geographic Presentation of Data)	A-4
Incorporated Place (see Place; see County Subdivision)	A-21
Independent City (see County or Statistically Equivalent Entity; see Place)	A-16
Independent Place (see County Subdivision; see Place)	A-17
Internal Point (see Geographic Area Attributes)	A-19
Introduction—Geographic Presentation of Data	A-3
Inventory Presentation (see Introduction—Geographic Presentation of Data)	A-4
Island (see County or Statistically Equivalent Entity)	A-16
Island Areas of the United States	A-20
Joint-Use Areas (see American Indian Area, Alaska Native Area, and Hawaiian Home Land)	A-7
Land Area (see Area Measurement)	A-9
Legal/Statistical Area Description (LSAD) (see Geographic Area Attributes)	A-19
MAF/TIGER (Master Address File/Topologically Integrated Geographic Encoding and Referencing) Database	A-20
Metropolitan Division (see Core Based Statistical Area)	A-15
Metropolitan Statistical Area (see Core Based Statistical Area)	A-15
Micropolitan Statistical Area (see Core Based Statistical Area)	A-15
Minor Civil Division (MCD) (see County Subdivision)	A-17
Municipality (see County or Statistically Equivalent Entity; see Place)	A-16
Municipio (see Puerto Rico; see County or Statistically Equivalent Entity)	A-22
Names of Geographic Entities (see Geographic Area Attributes)	A-19
National Standard Feature Identifier (see Codes for Geographic Entities; see Geographic Names Information System [GNIS ID])	A-13
New England City and Town Area (NECTA) (see Core Based Statistical Area).	A-16
New England City and Town Area Division (see Core Based Statistical Area)	A-16
Northern Mariana Islands (see Island Areas of the United States)	A-20
Off-Reservation Trust Land (see American Indian, Alaska Native, and Native Hawaiian Area)	A-7
Oklahoma Tribal Statistical Area (OTSA) (see American Indian, Alaska Native, and Native Hawaiian Area)	A-8
Oklahoma Tribal Statistical Area (OTSA) Joint-Use Area (see American Indian, Alaska Native, and Native Hawaiian Area)	A-8
Outlying Areas (see Island Areas of the United States)	A-20
Parish (see County or Statistically Equivalent Entity)	A-16

Place	A-21
Place Within Consolidated City (see Place)	A-21
Population and Housing Unit Density	A-22
Principal City (see Core Based Statistical Area)	A-16
Public Use Microdata Area.	A-22
Puerto Rico	A-22
Region (see Census Region)	A-12
Rural (see Urban and Rural)	A-25
School District (Elementary, Secondary, and Unified)	A-23
State or Statistically Equivalent Entity	A-23
State Designated American Indian Statistical Area (SDAISA) (see American Indian, Alaska Native, and Native Hawaiian Area)	A-5
State Designated Tribal Statistical Area (SDTSA) (see American Indian, Alaska Native,	
and Native Hawaiian Area)	A-8
State Legislative District (Upper and Lower Chambers)	A-23
Subbarrio (see Puerto Rico)	A-22
Subminor Civil Division	A-13
Town (see County Subdivision; see Place)	A-17
Township (see County Subdivision)	A-17
Tract (see Census Tract)	A-12
Tribal Block Group (see Block Group)	A-24
Tribal Census Tract (see Census Tract)	A-24
Tribal Designated Statistical Area (TDSA) (see American Indian, Alaska Native, and Native Hawaiian Area)	A-9
Trust Land (see American Indian, Alaska Native, and Native Hawaiian Area)	A-5
United States	A-25
U.S. Minor Outlying Islands (see Island Areas of the United States)	A-20
U.S. Virgin Islands (see Island Areas of the United States)	A-20
Unorganized Territory (see County Subdivision)	A-18
Urban (see Urban and Rural)	A-25
Urban and Rural	A-25
Urban Cluster (UC) (see Urban and Rural)	A-25
Urban Growth Area (UGA)	A-26
Urbanized Area (UA) (see Urban and Rural)	A-25
Village (see Place)	A-21
Voting District	A-26
Water Area (see Area Measurement)	A-9
ZIP Code (see ZIP Code Tabulation Area)	A-26
ZIP Code Tabulation Area (ZCTA)	A-26
Zona Urbana (see Puerto Rico)	A-22

## INTRODUCTION

This document provides definitions of geographic terms and concepts as well as a description of the different methods used to present information for geographic entities in U.S. Census Bureau data products. This document contains definitions for all geographic area terms and concepts recognized by the Census Bureau and that may appear in any Census Bureau product presenting demographic and housing data (geographic terms and concepts unique to the economic census and other specialized surveys and censuses are not included in this document). **The inclusion of a particular term or concept in this** 

#### document does not imply that data for that geographic entity or attribute appear in each data

**product.** For instance, data for tribal census tracts and tribal block groups will appear only in products providing data according to the American Indian Nation-based geographic hierarchy (see Figure A-2). As another example, because urban areas are defined on the basis of decennial census population counts, data for urban areas do not appear in initial decennial census data products. In addition, the description of both the hierarchical and inventory approaches to presenting data for geographic entities does not imply that both formats are used in each data product.

#### **GEOGRAPHIC PRESENTATION OF DATA**

In Census Bureau data products, geographic entities usually are presented in a hierarchical arrangement or as an inventory listing.

#### **Hierarchical Presentation**

A hierarchical geographic presentation shows the geographic entities in a superior/subordinate structure. This structure is derived from the legal, administrative, or areal relationships of the entities. The hierarchical structure is depicted in report tables by means of indentation. For computer-readable media, the hierarchy is shown in the descriptive name applied to a summary level, with the hierarchy in order separated by hyphens. An example of hierarchical presentation is the census geographic hierarchy consisting of census block, within block group, within census tract, within place, within county subdivision, within county, within state. Graphically, this is shown as:

State County County subdivision Place (or part) Census tract (or part) Block group (or part) Block

Figure A-1, which is a diagram of the geographic hierarchy, presents this information as a series of nesting relationships. For example, a line joining the lower-level entity place and the higher-level entity state means that a place cannot cross a state boundary; a line linking census tract and county means that a census tract cannot cross a county line; and so forth. There is no implied hierarchy between different line tracks; for example, census tract nests within county, but it may cross a county subdivision boundary even though county subdivision also nests within county.

#### **Inventory Presentation**

An inventory presentation of geographic entities is one in which all entities of the same type are shown in alphabetical, code, or geographic sequence, without reference to their hierarchical relationships. Generally, an inventory presentation shows totals for entities that may be split in a hierarchical presentation, such as place, census tract, or block group. An example of a series of inventory presentations is state, followed by all the places in that state. Graphically, this is shown as:

State

County A County B County C Place X Place Y Place Z

#### **Nation-Based Hierarchies**

Exceptions to the standard hierarchical presentation occur for entities that do not necessarily nest within states, most notably American Indian, Alaska Native, and Native Hawaiian areas and core based statistical areas.

#### American Indian, Alaska Native, and Native Hawaiian Area (AIANNHA) Hierarchy

Because federally recognized American Indian areas can cross state lines, a separate American Indian, Alaska Native, and Native Hawaiian area (AIANNHA) hierarchy exists for these areas. For instance, the following American Indian entities can cross state lines: federally recognized American Indian reservations and/or off-reservation trust lands, tribal subdivisions, tribal designated statistical areas, tribal census tracts, and tribal block groups. National summary data for American Indian reservations or statistical areas may be presented as an alphabetical listing of names followed by the state portions of each area. Also, a tribal census tract or tribal block group may be located in more than one state or county. Data for tribal census tracts and tribal block groups are presented only in Census Bureau products utilizing the AIANNHA hierarchy and are not present in products utilizing the standard census geographic hierarchy.

The diagram in Figure A-2 shows geographic relationships among geographic entities in the AIANNHA hierarchy. It does not show the geographic levels county, county subdivision, and place, among others, because AIANNHAs do not necessarily nest within them.

## **DEFINITIONS OF GEOGRAPHIC ENTITIES, TERMS, AND CONCEPTS**

The definitions below are for geographic entities and concepts that the Census Bureau includes in its standard data products. Not all entities, terms, and concepts are shown in any one data product.

#### AMERICAN INDIAN, ALASKA NATIVE, AND NATIVE HAWAIIAN AREA

There are both legal and statistical American Indian, Alaska Native, and Native Hawaiian areas (AIANNHAs) for which the Census Bureau provides data. The legal entities consist of federally recognized American Indian reservations and off-reservation trust land areas, the tribal subdivisions that can divide these entities, state-recognized American Indian reservations, Alaska Native regional corporations, and Hawaiian home lands. The statistical entities are Alaska Native village statistical areas, Oklahoma tribal statistical areas, tribal designated statistical areas, and state designated tribal statistical areas. Statistical tribal subdivisions can exist within Oklahoma tribal statistical areas. In all cases, these areas are mutually exclusive in that no AIANNHA can overlap another tribal entity, except for tribal subdivisions, which by definition subdivide some American Indian entities, and Alaska Native village statistical areas, which exist within Alaska Native regional corporations. In cases where more than one tribe claims jurisdiction over an area, the Census Bureau creates a joint-use area as a separate entity to define this area of dual claims. The following provides more detail about each of the various AIANNHAs.

#### **Legal Entities**

Alaska Native regional corporations (ANRCs) were created pursuant to the Alaska Native Claims Settlement Act (ANCSA) (Pub. L. 92-203, 85 Stat. 688 [1971]; 43 U.S.C. 1602 et seq. [2000]), enacted in 1971 as a "Regional Corporation" and organized under the laws of the state of Alaska to conduct both the for-profit and non-profit affairs of Alaska Natives within a defined region of Alaska. For the Census Bureau, ANRCs are considered legal geographic entities. Twelve ANRCs cover the entire state of Alaska except for the area within the Annette Island Reserve (a federally recognized American Indian reservation under the governmental authority of the Metlakatla Indian Community). A thirteenth ANRC represents Alaska Natives who do not live in Alaska and do not identify with any of the twelve corporations. The Census Bureau does not provide data for this thirteenth ANRC because it has no defined geographic extent and thus, it does not appear in the TIGER/Line<sup>®</sup> shapefiles. The Census Bureau offers representatives of the 12 nonprofit ANRCs in Alaska the opportunity to review and update the ANRC boundaries before each decennial census. Each ANRC is assigned a five-digit numeric Federal Information Processing Series (FIPS) code and an eightdigit National Standard (ANSI) code.

*American Indian reservations—Federal (federal AIRs)* are areas that have been set aside by the United States for the use of tribes, the exterior boundaries of which are more particularly defined in the final tribal treaties, agreements, executive orders, federal statutes, secretarial orders, or judicial determinations. The Bureau of Indian Affairs maintains a list of all federally recognized tribal governments and makes final determination of the inventory of federal AIRs. The Census Bureau recognizes federal reservations (and associated off-reservation trust lands) as territory over which American Indian tribes have primary governmental authority. American Indian reservations can be legally described as colonies, communities, Indian colonies, Indian communities, Indian rancherias, Indian reservations, Indian villages, pueblos, rancherias, ranches, reservations, reserves, settlements, or villages. The Census Bureau contacts representatives of American Indian tribal governments to identify the boundaries for federal reservations through its annual Boundary and Annexation Survey. Federal reservations may cross state and all other area boundaries.

Each federal AIR is assigned a four-digit census code ranging from 0001 through 4799 in alphabetical order of AIR names nationwide. This nation-based census code is the primary unique identifier for the AIR. Each federal AIR also is assigned a five-digit Federal Information Processing Series (FIPS) code and an eight-digit National Standard (ANSI) code. Because FIPS codes are assigned in alphabetical sequence within each state, the FIPS code will be different in each state for reservations that include territory in more than one state.

*American Indian reservations—State (state AIRs)* are reservations established by some state governments for tribes recognized by the state. A governor-appointed state liaison provides the names and boundaries for state-recognized American Indian reservations to the Census Bureau. State reservations must be defined within a single state but may cross county and other types of boundaries. Each state AIR is assigned a four-digit census code ranging from 9000 through 9499. Each state AIR also is assigned a five-digit Federal Information Processing Series (FIPS) code and an eight-digit National Standard (ANSI) code. To further identify and differentiate state-recognized American Indian areas from those that are federally recognized, the text "(state)" is appended to the AIR name.

*American Indian tribal subdivisions*, described as additions, administrative areas, areas, chapters, county districts, communities, districts, or segments, are legal administrative subdivisions of federally recognized American Indian reservations and off-reservation trust lands or are statistical subdivisions of Oklahoma tribal statistical areas (OTSAs). These entities are internal units of self-government or administration that serve social, cultural, and/or economic purposes for the American Indians on the reservations, off-reservation trust lands, or OTSAs. The Census Bureau obtains the boundary and name information for tribal subdivisions from tribal governments. Each American Indian tribal subdivision is assigned a three-digit census code that is alphabetically in order and unique within each American Indian area, a five-digit Federal Information Processing Series (FIPS) code assigned alphabetically within state, and an eight-digit National Standard (ANSI) code. Because FIPS codes are assigned in alphabetical sequence within each state, the FIPS code will be different in each state for tribal subdivisions that include territory in more than one state. All the summary levels that include tribal subdivisions in the presentation hierarchy will only have records for the 24 American Indian areas and two OTSAs that actually have tribal subdivisions. The list of areas and four-digit census codes is:

- Code American Indian area
- 0335 Bois Forte Reservation, MN
- 0605 Cheyenne River Reservation and Off-Reservation Trust Land, SD
- 0855 Crow Creek Reservation, SD
- 0990 Eastern Cherokee Reservation, NC
- 1110 Flathead Reservation, MT
- 1150 Fort Belknap Reservation and Off-Reservation Trust Land, MT
- 1160 Fort Berthold Reservation, ND
- 1250 Fort Peck Indian Reservation and Off-Reservation Trust Land, MT
- 1310 Gila River Indian Reservation, AZ
- 1505 Hopi Reservation and Off-Reservation Trust Land, AZ
- 1830 Lac Vieux Desert Reservation, MI
- 1860 Lake Traverse Reservation and Off-Reservation Trust Land, ND-SD
- 2175 Menominee Reservation, WI
- 2430 Navajo Nation Reservation and Off-Reservation Trust Land, AZ-NM-UT
- 2490 Northern Cheyenne Indian Reservation and Off-Reservation Trust Land, MT
- 2810 Pine Ridge Reservation, SD-NE
- 3100 Red Lake Reservation, MN
- 3235 Rosebud Indian Reservation and Off-Reservation Trust Land, SD
- 3340 Salt River Reservation, AZ
- 3680 Shakopee Mdewakanton Sioux Community, MN
- 3935 Spirit Lake Reservation, ND
- 3970 Standing Rock Reservation, SD-ND
- 4200 Tohono O'odham Nation Reservation and Off-Reservation Trust Land, AZ
- 4290 Tulalip Reservation and Off-Reservation Trust Land, WA
- 5550 Cherokee OTSA, OK
- 5590 Choctaw OTSA, OK

*Hawaiian home lands (HHLs)* are areas held in trust for Native Hawaiians by the state of Hawaii, pursuant to the Hawaiian Homes Commission Act of 1920, as amended. The Census Bureau obtains the names and boundaries for HHLs from state officials. The names of the home lands are based on the traditional ahupua'a names of the Crown and government lands of the Kingdom of Hawaii from which the lands were designated or from the local name for an area. Being lands held in trust, HHLs are treated as equivalent to off-reservation trust land areas with the American Indian Trust Land/Hawaiian Home Land Indicator coded as "T." Each HHL is assigned a national four-digit census code ranging from 5000 through 5499 based on the alphabetical sequence of each HHL name, a five-digit Federal Information Processing Series (FIPS) code in alphabetical order within the state of Hawaii, and an eight-digit National Standard (ANSI) code.

Joint-use areas, as applied to any American Indian area by the Census Bureau, means an area that is administered jointly and/or claimed by two or more American Indian tribes. The Census Bureau designates legal joint-use areas as unique geographic entities equivalent to a reservation for the purpose of presenting statistical data. Each is assigned a national four-digit census code ranging from 4800 through 4999 based on the alphabetical sequence of each joint-use area name, a five-digit Federal Information Processing Series (FIPS) code in alphabetical order within state, and an eight-digit National Standard (ANSI) code. No joint-use areas exist in multiple states.

*Off-reservation trust lands* are areas for which the United States holds title in trust for the benefit of a tribe (tribal trust land) or for an individual American Indian (individual trust land). Trust lands can be alienated or encumbered only by the owner with the approval of the Secretary of the Interior or his/her authorized representative. Trust lands may be located on or off a reservation; however, the Census Bureau tabulates data only for off-reservation trust lands with the off-reservation trust lands always associated with a specific federally recognized reservation and/or tribal government. As for federally recognized reservations, the Census Bureau obtains the boundaries of off-reservation trust lands from American Indian

tribal governments through its annual Boundary and Annexation Survey. The Census Bureau recognizes and tabulates data for reservations and off-reservation trust lands because American Indian tribes have primary governmental authority over these lands. The Census Bureau does not identify fee land (or land in fee simple status) or restricted fee lands as specific geographic areas.

Off-reservation trust lands are assigned a four-digit census code, a five-digit Federal Information Processing Series (FIPS) code, and an eight-digit National Standard (ANSI) code that is the same as that for the reservation with which they are associated. Trust lands associated with tribes that do not have a reservation are assigned unique codes. The census code is assigned by tribal name within the range 0001 through 4799, interspersed alphabetically among the reservation names. Because FIPS codes are assigned in alphabetical sequence within each state, the FIPS code will be different in each state for off-reservation trust lands that include territory in more than one state. In decennial census data tabulations, the American Indian Trust Land/Hawaiian Home Land Indicator uniquely identifies off-reservation trust lands, as well as reservation or statistical area only portions, Hawaiian home lands, and records that consist of the combination of reservation and off-reservation trust land territory.

#### **Statistical Entities**

Alaska Native village statistical areas (ANVSAs) represent the more densely settled portion of Alaska Native villages (ANVs). The ANVs constitute associations, bands, clans, communities, groups, tribes, or villages recognized pursuant to the Alaska Native Claims Settlement Act of 1971 (Public Law 92-203). Because ANVs do not have boundaries that are easy to locate, the Census Bureau does not delimit ANVs. Instead, the Census Bureau presents statistical data for ANVSAs that represent the settled portion of ANVs. In addition, each ANVSA should include only an area where Alaska Natives, especially members of the defining ANV, represent a substantial proportion of the population during at least one season of the year. ANVSAs are delineated or reviewed by officials of the ANV or, if no ANV official chose to participate in the delineation process, officials of the Alaska Native Regional Corporation (ANRC) in which the ANV is located. An ANVSA may not overlap the boundary of another ANVSA or an American Indian reservation. Each ANVSA is alphabetically assigned a national four-digit census code ranging from 6000 through 7999, an alphabetically assigned state-based five-digit Federal Information Processing Series (FIPS) code, and an eight-digit National Standard (ANSI) code.

*Oklahoma tribal statistical areas (OTSAs)* are statistical entities identified and delineated by the Census Bureau in consultation with federally recognized American Indian tribes that had a former reservation in Oklahoma. The boundary of an OTSA will be that of the former reservation in Oklahoma, except where modified by agreements with neighboring tribes for statistical data presentation purposes. Each OTSA is alphabetically assigned a national four-digit census code ranging from 5500 through 5899, an alphabetically assigned state-based five-digit Federal Information Processing Series (FIPS) code, and an eight-digit National Standard (ANSI) code. Tribal subdivisions are allowed within OTSAs and exist for the 2010 Census in the Cherokee and Choctaw OTSAs.

*Oklahoma tribal statistical area (OTSA) Joint-Use Areas*, as applied to OTSAs by the Census Bureau, means an area that is administered jointly and/or claimed by two or more American Indian tribes that have a delineated OTSA. The Census Bureau designates statistical joint-use areas as unique geographic entities for the purpose of presenting statistical data. Only Oklahoma tribal statistical areas have statistical jointuse areas. Each Oklahoma tribal joint-use area is alphabetically assigned a national four-digit census code ranging from 5900 through 5999, an alphabetically assigned state-based five-digit Federal Information Processing Series (FIPS) code, and an eight-digit National Standard (ANSI) code.

State designated tribal statistical areas (SDTSAs—referred to as State Designated American Indian Statistical Areas for Census 2000) are statistical entities for state-recognized American Indian tribes that do not have a state-recognized land base (reservation). SDTSAs are identified and delineated for the Census Bureau by a state liaison identified by the governor's office in each state. SDTSAs generally encompass a compact and contiguous area that contains a concentration of people who identify with a

state-recognized American Indian tribe and in which there is structured or organized tribal activity. An SDTSA may not be located in more than one state and it may not include area within any other American Indian, Alaska Native, or Native Hawaiian area. Each SDTSA is alphabetically assigned a four-digit census code ranging from 9500 through 9998, an alphabetically assigned state-based five-digit Federal Information Processing Series (FIPS) code, and an eight-digit National Standard (ANSI) code.

*Tribal designated statistical areas (TDSAs)* are statistical entities identified and delineated for the Census Bureau by federally recognized American Indian tribes that do not currently have a federally recognized land base (reservation or off-reservation trust land). A TDSA generally encompasses a compact and contiguous area that contains a concentration of individuals who identify with a federally recognized American Indian tribe and in which there is structured or organized tribal activity. A TDSA may be located in more than one state (although none do for 2010), but it may not include area within any other American Indian, Alaska Native, or Native Hawaiian area. Each TDSA is alphabetically assigned a four-digit census code ranging from 8000 through 8999, an alphabetically assigned state-based five-digit Federal Information Processing Series (FIPS) code, and an eight-digit National Standard (ANSI) code.

American Indian, Alaska Native, and Native Hawaiian Area (AIANNHA) Codes—AIANNHAs are represented in Census Bureau products using a national four-character numeric census code field and a single alphabetic character American Indian trust land/Hawaiian home land indicator field. The census codes are assigned in alphabetical order in assigned ranges by AIANNHA type nationwide, except that joint-use areas appear at the end of the code range. Off-reservation trust lands are assigned the same code as the reservation with which they are associated. Trust lands associated with tribes that do not have a reservation are assigned codes based on tribal name. Federal Information Processing Series (FIPS) codes for all AIANNHAs range from 00001 through 89999, without differentiation among the many types of areas.

The type of AIANNHA can be identified either by the census code or by the FIPS class code. The range of census codes allocated to each AIANNHA and the valid FIPS class code(s) associated with each are as follows:

AIANNHA type	Census code range	Valid FIPS class code(s)*
	coue range	
Federal American Indian reservation (AIR)/off-reservation		
trust land	0001 to 4799	D1, D2, D3, D5, D8
Joint-use federal AIR	4800 to 4999	D0
Hawaiian home land	5000 to 5499	F1
Oklahoma tribal statistical area (OTSA)	5500 to 5899	D6
Joint-use OTSA	5900 to 5999	D0
Alaska Native village statistical area (ANVSA)	6000 to 7999	E1
Tribal designated statistical area (TDSA)	8000 to 8999	D6
State AIR	9000 to 9499	D4
State designated tribal statistical area (SDTSA)	9500 to 9998	D9
AIANNHA type	American Indian, Alaska Native, Native Hawaiian area indicator	
Hawaiian home land	. T	
American Indian reservation including associated off-reservation trust land	М	
American Indian reservation or statistical entity only	R	
Off-reservation trust land only		Т

\* Refer to the Data Dictionary for specific value descriptions.

#### AREA MEASUREMENT

Area measurement data provide the size, in square units (metric and nonmetric) of geographic entities for which the Census Bureau tabulates and disseminates data. Area is calculated from the specific boundary

recorded for each entity in the Census Bureau's geographic database (see "MAF/TIGER Database"). The Census Bureau provides area measurement data for both land area and water area. The water area figures include inland, coastal, Great Lakes, and territorial sea water. Inland water consists of any lake, reservoir, pond, or similar body of water that is recorded in the Census Bureau's geographic database. It also includes any river, creek, canal, stream, or similar feature that is recorded in that database as a two-dimensional feature (rather than as a single line). The portions of the oceans and related large embayments (such as Chesapeake Bay and Puget Sound), the Gulf of Mexico, and the Caribbean Sea that belong to the United States and its territories are classified as coastal and territorial waters; the Great Lakes are treated as a separate water entity. Rivers and bays that empty into these bodies of water are treated as inland water from the point beyond which they are narrower than 1 nautical mile across. Identification of land and inland, coastal, territorial, and Great Lakes waters is for data presentation purposes only and does not necessarily reflect their legal definitions.

Land and water area measurements may disagree with the information displayed on Census Bureau maps and in the MAF/TIGER database because, for area measurement purposes, hydrologic features identified as intermittent water, glacier, or swamp are reported as land area. The water area measurement reported for some geographic entities includes water that is not included in any lower-level geographic entity. Therefore, because water is contained only in a higher-level geographic entity, summing the water measurements for all the component lower-level geographic entities will not yield the water area of that higher-level entity. This occurs, for example, where water is associated with a county but is not within the legal boundary of any county subdivision. The accuracy of any area measurement data is limited by the accuracy inherent in 1) the location and shape of the various boundary information in the MAF/TIGER database, 2) the identification, and classification of water bodies coupled with the location and shapes of the shorelines of water bodies in that database, and 3) rounding affecting the last digit in all operations that compute and/or sum the area measurements.

## BLOCK

**Blocks (Census Blocks)** are statistical areas bounded by visible features, such as streets, roads, streams, and railroad tracks, and by nonvisible boundaries, such as selected property lines and city, township, school district, and county limits and short line-of-sight extensions of streets and roads. Generally, census blocks are small in area; for example, a block in a city bounded on all sides by streets. Census blocks in suburban and rural areas may be large, irregular, and bounded by a variety of features, such as roads, streams, and transmission lines. In remote areas, census blocks may encompass hundreds of square miles. Census blocks cover the entire territory of the United States, Puerto Rico, and the Island Areas. Census blocks nest within all other tabulated census geographic entities and are the basis for all tabulated data.

**Census Block Numbers**—Census blocks are numbered uniquely with a four-digit census block number from 0000 to 9999 within census tract, which nest within state and county. The first digit of the census block number identifies the block group. Block numbers beginning with a zero (in Block Group 0) are only associated with water-only areas.

## **BLOCK GROUP**

**Block Groups (BGs)** are statistical divisions of census tracts, are generally defined to contain between 600 and 3,000 people, and are used to present data and control block numbering. A block group consists of clusters of blocks within the same census tract that have the same first digit of their four-digit census block number. For example, blocks 3001, 3002, 3003, . . ., 3999 in census tract 1210.02 belong to BG 3 in that census tract. Most BGs were delineated by local participants in the Census Bureau's Participant Statistical Areas Program. The Census Bureau delineated BGs only where a local or tribal government declined to participate, and a regional organization or State Data Center was not available to participate.

A BG usually covers a contiguous area. Each census tract contains at least one BG, and BGs are uniquely numbered within the census tract. Within the standard census geographic hierarchy, BGs never cross state, county, or census tract boundaries but may cross the boundaries of any other geographic entity. Tribal

census tracts and tribal BGs are separate and unique geographic areas defined within federally recognized American Indian reservations and can cross state and county boundaries (see "Tribal Census Tract" and "Tribal Block Group"). The tribal census tracts and tribal block groups may be completely different from the census tracts and block groups defined by state and county.

**Block Group Codes**—BGs have a valid code range of 0 through 9. BGs beginning with a zero only contain water area and are generally in coastal and Great Lakes water and territorial seas, but also in larger inland water bodies. For the 2010 Census, a block group 0 for the water portion can be delineated in any census tract and not just those census tracts also defined to only include water area. This is a change from Census 2000, when block groups coded 0 only existed in census tracts with a code of 0. To differentiate between county-based block groups and tribal block groups, the codes for tribal block groups use an alphabetic character (see "Tribal Block Group").

## **BOUNDARY CHANGES**

Many of the legal and statistical entities for which the Census Bureau tabulates decennial census data have had boundary changes between Census 2000 and the 2010 Census; that is, between January 1, 2000, and January 1, 2010. Boundary changes to legal entities result from:

- 1. Annexations to or detachments from legally established governmental units.
- 2. Mergers or consolidations of two or more governmental units.
- 3. Establishment of new governmental units.
- 4. Disincorporations or disorganizations of existing governmental units.
- 5. Changes in treaties or executive orders and governmental action placing additional lands in trust.
- 6. Decisions by federal, state, and local courts.
- 7. Redistricting for congressional districts and state legislative districts.
- 8. Ancillary changes to legal or statistical areas as a result of annexations and detachments; for example, reduction of territory for a census designated place as the result of an annexation by an adjacent incorporated place.
- 9. Changes to correct errors or more accurately place boundaries relative to visible features.
- 10. Changes to statistical areas as the result of concept or criteria changes.

All legal boundaries used for the 2010 Census are those reported to the Census Bureau to be in effect as of January 1, 2010. The statistical area boundaries also reflect a January 1, 2010, date for delineation. The legal boundaries are collected through various surveys and programs: the Boundary and Annexation Survey, Redistricting Data Program, and the School District Review Program. There is a Geographic Change User Note Indicator in data files that identifies entities for which there have been changes to boundaries or data attributes (for example, legal/statistical area description or code) between the two censuses.

Statistical entity boundaries generally are reviewed by local, state, or tribal governments and can have changes to adjust boundaries to visible features to better define the geographic area each encompasses or to account for shifts and changes in the population distribution within an area. Where statistical areas have a relationship to legal area boundaries, complementary updates occur; for example, removing territory from a census designated place if annexed to an incorporated place or contracting a tribal designated statistical area is added to an American Indian reservation.

The historical counts shown for states, counties, county subdivisions, places, American Indian, Alaska Native, and Native Hawaiian areas, and other areas are not updated for boundary changes and thus, reflect the population and housing units in each entity as delineated at the time of each decennial census.

## **CENSUS DIVISION**

**Census Divisions** are groupings of states and the District of Columbia that are subdivisions of the four census regions (see "Census Region"). There are nine census divisions, and each is identified by a single-digit census code. Puerto Rico and the Island Areas are not part of any census region or census division. For a list of all census regions, census divisions, and their constituent states, see Figure A-3.

#### **CENSUS REGION**

**Census Regions** are groupings of states and the District of Columbia that subdivide the United States for the presentation of census data. There are four census regions—Northeast, Midwest, South, and West. Each of the four census regions is divided into two or more census divisions (see "Census Division"). Each census region is identified by a single-digit census code. Puerto Rico and the Island Areas are not part of any census region or census division. For a list of all census regions, census divisions, and their constituent states, see Figure A-3.

#### **CENSUS TRACT**

**Census Tracts** are small, relatively permanent statistical subdivisions of a county or equivalent entity that are updated by local participants prior to each decennial census as part of the Census Bureau's Participant Statistical Areas Program. The Census Bureau delineates census tracts in situations where no local participant existed or where state, local, or tribal governments declined to participate. The primary purpose of census tracts is to provide a stable set of geographic units for the presentation of statistical data.

Census tracts generally have a population size between 1,200 and 8,000 people, with an optimum size of 4,000 people. A census tract usually covers a contiguous area; however, the spatial size of census tracts varies widely depending on the density of settlement. Census tract boundaries are delineated with the intention of being maintained over a long time so that statistical comparisons can be made from census to census. Census tracts occasionally are split due to population growth or merged as a result of substantial population decline.

Census tract boundaries generally follow visible and identifiable features. They may follow nonvisible legal boundaries, such as minor civil division (MCD) or incorporated place boundaries in some states and situations, to allow for census-tract-to-governmental-unit relationships where the governmental boundaries tend to remain unchanged between censuses. State and county boundaries always are census tract boundaries in the standard census geographic hierarchy. Tribal census tracts are a unique geographic entity defined within federally recognized American Indian reservations and off-reservation trust lands and can cross state and county boundaries. Tribal census tracts may be completely different from the census tracts and block groups defined by state and county (see "Tribal Census Tract").

**Census Tract Codes and Numbers**—Census tracts are identified by an up to four-digit integer number and may have an optional two-digit suffix; for example 1457.02 or 23. The census tract codes consist of six digits with an implied decimal between the fourth and fifth digit corresponding to the basic census tract number but with leading zeroes and trailing zeroes for census tracts without a suffix. The tract number examples above would have codes of 145702 and 002300, respectively.

Some ranges of census tract numbers in the 2010 Census are used to identify distinctive types of census tracts. The code range in the 9400s is used for those census tracts with a majority of population, housing, or land area associated with an American Indian area and matches the numbering used in Census 2000. The code range in the 9800s is new for 2010 and is used to specifically identify special land-use census tracts; that is, census tracts defined to encompass a large area with little or no residential population with special characteristics, such as large parks or employment areas. The range of census tracts in the 9900s represents census tracts delineated specifically to cover large bodies of water. This is different from Census 2000 when water-only census tracts were assigned codes of all zeroes (000000); 000000 is no longer used as a census tract code for the 2010 Census.

The Census Bureau uses suffixes to help identify census tract changes for comparison purposes. Census tract suffixes may range from .01 to .98. As part of local review of existing census tracts before each census, some census tracts may have grown enough in population size to qualify as more than one census tract. When a census tract is split, the split parts usually retain the basic number but receive different suffixes. For example, if census tract 14 is split, the new tract numbers would be 14.01 and 14.02. In a few counties, local participants request major changes to, and renumbering of, the census tracts; however, this is generally discouraged. Changes to individual census tract boundaries usually do not result in census tract numbering changes.

**Tribal Census Tracts in American Indian Areas**—The Census Bureau introduced the concept of tribal census tracts for the first time for Census 2000. Tribal census tracts for that census consisted of the standard county-based census tracts tabulated within American Indian areas, thus allowing for the tracts to ignore state and county boundaries for tabulation. The Census Bureau assigned the 9400 range of numbers to identify specific tribal census tracts; however, not all tribal census tracts used this numbering scheme. For the 2010 Census, tribal census tracts no longer are tied to or numbered in the same way as the county-based census tracts (see "Tribal Census Tract").

## **CODES FOR GEOGRAPHIC ENTITIES**

The Census Bureau and other federal agencies assign codes to geographic entities to facilitate the organization, presentation, and exchange of statistical data and other information. Geographic entity codes allow for the unambiguous identification of individual entities, generally within a specific, higher-level geographic entity (for example, county codes are assigned uniquely within each state). For geographic entities that have names (such as states, counties, places, county subdivisions, urban areas, and metropolitan and micropolitan statistical areas), codes generally are assigned alphabetically based on name.

Census Bureau data products contain several types of geographic entity codes: Federal Information Processing Series (FIPS), American National Standards Institute (ANSI), and Census Bureau codes.

*Federal Information Processing Series (FIPS)*—These are codes formerly known as Federal Information Processing Standards codes, until the National Institute of Standards and Technology (NIST) announced its decision in 2005 to remove geographic entity codes from its oversight. The Census Bureau continues to maintain and issue codes for geographic entities covered under FIPS oversight, albeit with a revised meaning for the FIPS acronym. Geographic entities covered under FIPS include states, counties, congressional districts, core based statistical areas, places, county subdivisions, subminor civil divisions, consolidated cities, and all types of American Indian, Alaska Native, and Native Hawaiian areas. FIPS codes are assigned alphabetically according to the name of the geographic entity and may change to maintain alphabetic sort when new entities are created or names change. FIPS codes for specific geographic entity types are usually unique within the next highest level of geographic entity with which a nesting relationship exists. For example, FIPS state, congressional district, and core based statistical area codes are unique within nation; FIPS county, place, county subdivision, and subminor civil division codes are unique within state. The codes for American Indian, Alaska Native, and Native Hawaiian areas also are unique within state; those areas in multiple states will have different codes for each state.

*American National Standards Institute (ANSI)*—With the removal of geographic entities from Federal Information Processing Standards oversight, the Census Bureau and other federal agencies have sought American National Standards Institute (ANSI) oversight authority for geographic entity codes. These codes are referred to as "National Standard" codes in some Census Bureau products. Geographic entities covered under ANSI include states, counties, congressional districts, core based statistical areas and related statistical areas, places, county subdivisions, consolidated cities, subminor civil divisions, and all types of American Indian, Alaska Native, and Native Hawaiian areas—Alaska Native regional corporations, Alaska Native village statistical areas, American Indian reservation and off-reservation trust lands, American Indian tribal subdivisions, Hawaiian home lands, Oklahoma tribal statistical areas, state designated tribal statistical areas, and tribal designated statistical areas.

Relationship between FIPS and ANSI codes—Geographic entities for which NIST formerly provided Federal Information Processing Standards oversight will continue to be referred to as FIPS (Federal Information Processing Series) codes in some Census Bureau data products, despite the Census Bureau having sought ANSI oversight authority. These geographic entities include states, counties, congressional districts, and core based statistical areas and related statistical areas. The Census Bureau continues to maintain and issue codes for these entities following the same structure and without change to existing codes, except when necessary to maintain alphabetic sorting based on names of entities. The Census Bureau also continues to maintain and issue five-digit FIPS codes (formerly FIPS 55) for places, county subdivisions, consolidated cities, subminor civil divisions, Alaska Native Regional Corporations, and all types of American Indian, Alaska Native, and Native Hawaiian areas but is not seeking ANSI oversight authority for these entity codes. The U.S. Geological Survey has ANSI oversight authority for its Geographic Names Information System identifier (GNIS ID), which has been adopted as a National Standard (NS) code for states, counties, places, county subdivisions, subminor civil divisions, consolidated cities, Alaska Native Regional Corporations, and all types of American Indian, Alaska Native, and Native Hawaiian areas. The Census Bureau will include the GNIS ID for these entities in its data products, portrayed as an eight-digit character numeric code and identified as "ANSI." NS codes (GNIS IDs) will not sort geographic entities in alphabetical order based on name or title, as is the case with FIPS codes.

*Census Bureau codes*—The Census Bureau assigns and issues codes for a number of geographic entities for which FIPS or ANSI codes are not available, and sometimes in addition to FIPS and ANSI codes. Geographic entities for which census codes are assigned and issued in Census Bureau data products include regions, divisions, census tracts, block groups, census blocks, urban areas, and all types of American Indian, Alaska Native, and Native Hawaiian areas. Some codes—voting district, state legislative district, and school district—use standards established by the states—or for school districts, the U.S. Department of Education.

#### **CONGRESSIONAL DISTRICT**

**Congressional Districts** are the 435 areas from which people are elected to the U.S. House of Representatives. After the apportionment of congressional seats among the states based on decennial census population counts, each state with multiple seats is responsible for establishing congressional districts for the purpose of electing representatives. Each congressional district is to be as equal in population to all other congressional districts in a state as practicable. For the District of Columbia, Puerto Rico, and each Island Area, a separate code is used to identify the entire areas of these state-equivalent entities as having a single nonvoting delegate.

**Congressional District Codes**—Congressional districts are identified by a two-character numeric Federal Information Processing Series (FIPS) code numbered uniquely within state. The District of Columbia, Puerto Rico, and the Island Areas have code 98 assigned identifying their nonvoting delegate status with respect to representation in Congress:

01 to 53-Congressional district codes

- 00-At large (single district for state)
- 98—Nonvoting delegate

## **CONSOLIDATED CITY**

**Consolidated City**—A consolidated government is a unit of local government for which the functions of an incorporated place and its county or minor civil division (MCD) have merged. This action results in both the primary incorporated place and the county or MCD continuing to exist as legal entities, even though the county or MCD performs few or no governmental functions and has few or no elected officials. Where this occurs—and where one or more other incorporated places in the county or MCD continue to function as separate governments, even though they have been included in the consolidated government— the primary incorporated place is referred to as a consolidated city. The Census Bureau classifies the

separately incorporated places within the consolidated city as place entities and creates a separate place (balance) record for the portion of the consolidated city not within any other place.

**Consolidated City (Balance) Portions** refer to the areas of a consolidated city not included in another separately incorporated place. For example, Butte-Silver Bow, MT, is a consolidated city (former Butte city and Silver Bow County) that includes the separately incorporated municipality of Walkerville city. The area of the consolidated city that is not in Walkerville city is assigned to Butte-Silver Bow (balance). The name always includes the "(balance)" identifier (see "Place").

## CORE BASED STATISTICAL AREAS AND RELATED STATISTICAL AREAS

**Core Based Statistical Areas (CBSAs)** consist of the county or counties or equivalent entities associated with at least one core (urbanized area or urban cluster) of at least 10,000 population, plus adjacent counties having a high degree of social and economic integration with the core as measured through commuting ties with the counties associated with the core. The general concept of a CBSA is that of a core area containing a substantial population nucleus, together with adjacent communities having a high degree of economic and social integration with that core. The term "core based statistical area" became effective in 2003 and refers collectively to metropolitan statistical areas and micropolitan statistical areas. The U.S. Office of Management and Budget (OMB) defines CBSAs to provide a nationally consistent set of geographic entities for the United States and Puerto Rico for use in tabulating and presenting statistical data. Current CBSAs are based on application of the 2000 standards (published in the *Federal Register* of December 27, 2000) with Census 2000 data. The first set of areas defined based on the 2000 standards were announced on June 6, 2003; subsequent updates have been made to the universe of CBSAs and related statistical areas. No CBSAs are defined in the Island Areas. Statistical areas related to CBSAs include metropolitan divisions, combined Statistical areas (CSAs), New England city and town areas (NECTAs), NECTA divisions, and combined NECTAs.

**Combined New England City and Town Areas (Combined NECTAs)** consist of two or more adjacent New England city and town areas (NECTAs) that have substantial employment interchange. The NECTAs that combine to create a combined NECTA retain separate identities within the larger combined NECTA. Because combined NECTAs represent groupings of NECTAs, they should not be ranked or compared with individual NECTAs.

**Combined Statistical Areas (CSAs)** consist of two or more adjacent CBSAs that have substantial employment interchange. The CBSAs that combine to create a CSA retain separate identities within the larger CSA. Because CSAs represent groupings of metropolitan and/or micropolitan statistical areas, they should not be ranked or compared with individual metropolitan and micropolitan statistical areas.

**Metropolitan Divisions** are smaller groupings of counties or equivalent entities defined within a metropolitan statistical area containing a single core with a population of at least 2.5 million. Not all metropolitan statistical areas with urbanized areas of this size will contain metropolitan divisions. A metropolitan division consists of one or more main/secondary counties that represent an employment center or centers, plus adjacent counties associated with the main/secondary county or counties through commuting ties. Because metropolitan divisions represent subdivisions of larger metropolitan statistical areas, it is not appropriate to rank or compare metropolitan divisions with metropolitan and micropolitan statistical areas. It would be appropriate to rank and compare metropolitan divisions.

**Metropolitan Statistical Areas** are CBSAs associated with at least one urbanized area that has a population of at least 50,000. The metropolitan statistical area comprises the central county or counties or equivalent entities containing the core, plus adjacent outlying counties having a high degree of social and economic integration with the central county or counties as measured through commuting.

**Micropolitan Statistical Areas** are CBSAs associated with at least one urban cluster that has a population of at least 10,000 but less than 50,000. The micropolitan statistical area comprises the central county or counties or equivalent entities containing the core, plus adjacent outlying counties having a

high degree of social and economic integration with the central county or counties as measured through commuting.

**New England City and Town Areas (NECTAs)** are an alternative set of geographic entities, similar in concept to the county-based CBSAs defined nationwide, that OMB defines in New England based on county subdivisions—usually cities and towns. NECTAs are defined using the same criteria as county-based CBSAs, and, similar to CBSAs, NECTAs are categorized as metropolitan or micropolitan.

**New England City and Town Area (NECTA) Divisions** are smaller groupings of cities and towns defined within a NECTA containing a single core with a population of at least 2.5 million. A NECTA division consists of a main city or town that represents an employment center, plus adjacent cities and towns associated with the main city or town through commuting ties. Each NECTA division must contain a total population of 100,000 or more. Because NECTA divisions represent subdivisions of larger NECTAs, it is not appropriate to rank or compare NECTA divisions with NECTAs. It would be appropriate to rank and compare NECTA divisions.

**Principal Cities** of a CBSA (or NECTA) include the largest incorporated place with a population of at least 10,000 in the CBSA, or if no incorporated place of at least 10,000 population is present in the CBSA, the largest incorporated place or census designated place (CDP) in the CBSA. Principal cities also include any additional incorporated place or CDP with a population of at least 250,000 or in which 100,000 or more persons work; any additional incorporated place or CDP with a population of at least 50,000 and in which the number of jobs meets or exceeds the number of employed residents; and any additional incorporated place and in which the number of the largest place and in which the number of jobs meets or exceeds the number of employed residents. Note that there are some places designated as principal cities of NECTAs that are not principal cities of a CBSA.

**Core Based Statistical Area Codes**—Metropolitan statistical areas, micropolitan statistical areas, NECTAs, metropolitan divisions, and NECTA divisions are identified using a five-digit numeric code that is assigned alphabetically based on title and is unique within the nation. The combined statistical area and combined NECTAs are identified using a three-digit numeric code, also assigned alphabetically based on title and ranges are:

CBSA entity	Length	Range*
Metropolitan statistical area	Five digits	10000–49999
Micropolitan statistical area	Five digits	10000–49999
Metropolitan division	Fi∨e digits	10004–49994
New England city and town area (NECTA)	Fi∨e digits	70000–79999
NECTA division	Fi∨e digits	70004–79994
Combined statistical area	Three digits	100-599
Combined NECTA	Three digits	700–799

\* Metropolitan divisions and NECTA divisions are distinguished from metropolitan and micropolitan statistical areas and NECTAs by codes that end in "4." Metropolitan and micropolitan statistical areas and NECTAs cannot end in "4."

## COUNTY OR STATISTICALLY EQUIVALENT ENTITY

The primary legal divisions of most states are termed counties. In Louisiana, these divisions are known as parishes. In Alaska, which has no counties, the equivalent entities are the organized boroughs, city and boroughs, municipalities, and census areas; the latter of which are delineated cooperatively for statistical purposes by the state of Alaska and the Census Bureau. In four states (Maryland, Missouri, Nevada, and Virginia), there are one or more incorporated places that are independent of any county organization and thus constitute primary divisions of their states. These incorporated places are known as independent cities and are treated as equivalent entities for purposes of data presentation. The District of Columbia and Guam have no primary divisions, and each area is considered an equivalent entity for purposes of

data presentation. All of the counties in Connecticut and Rhode Island and nine counties in Massachusetts were dissolved as functioning governmental entities; however, the Census Bureau continues to present data for these historical entities in order to provide comparable geographic units at the county level of the geographic hierarchy for these states and represents them as nonfunctioning legal entities in data products. The Census Bureau treats the following entities as equivalents of counties for purposes of data presentation: municipios in Puerto Rico, districts and islands in American Samoa, municipalities in the Commonwealth of the Northern Mariana Islands, and islands in the U.S. Virgin Islands. Each county or statistically equivalent entity is assigned a three-character numeric Federal Information Processing Series (FIPS) code based on alphabetical sequence that is unique within state and an eight-digit National Standard feature identifier.

## **COUNTY SUBDIVISION**

**County Subdivisions** are the primary divisions of counties and equivalent entities. They include census county divisions, census subareas, minor civil divisions, and unorganized territories and can be classified as either legal or statistical. Each county subdivision is assigned a five-character numeric Federal Information Processing Series (FIPS) code based on alphabetical sequence within state and an eight-digit National Standard feature identifier.

#### **Legal Entities**

*Minor civil divisions (MCDs)* are the primary governmental or administrative divisions of a county in many states (parishes in Louisiana) and the county equivalents in Puerto Rico and the Island Areas. MCDs in the United States, Puerto Rico, and the Island Areas represent many different kinds of legal entities with a wide variety of governmental and/or administrative functions. MCDs include areas variously designated as barrios, barrios-pueblo, boroughs, charter townships, commissioner districts, election districts, election precincts, gores, grants, locations, magisterial districts, parish governing authority districts, plantations, purchases, reservations, supervisor's districts, towns, and townships. The Census Bureau recognizes MCDs in 29 states, Puerto Rico, and the Island Areas. The District of Columbia has no primary divisions and is considered equivalent to an MCD for statistical purposes. (It is also considered a state equivalent and a county equivalent.) The 29\* states in which MCDs are recognized are:

Arkansas	Michigan	Ohio
Connecticut	Minnesota	Pennsylvania
Illinois	Mississippi	Rhode Island
Indiana	Missouri	South Dakota
lowa	Nebraska	Tennessee
Kansas	New Hampshire	Vermont
Louisiana	New Jersey	Virginia
Maine	New York	West Virginia
Maryland	North Carolina	Wisconsin
Massachusetts	North Dakota	

\* Tennessee, a state with statistical census county divisions (CCDs) in 2000, reverted to MCDs in 2008.

In some states, all or some incorporated places are not part of any MCD; these places are termed independent places. Independent places also serve as primary legal subdivisions and have a Federal Information Processing Series (FIPS) county subdivision code and National Standard (ANSI) code that is the same as the FIPS and ANSI place code. In nine states—Maine, Massachusetts, New Hampshire, New Jersey, North Dakota, Pennsylvania, Rhode Island, South Dakota, and Wisconsin—all incorporated places are independent places. In other states, incorporated places are part of, or dependent within, the MCDs in which they are located, or the pattern is mixed—some incorporated places are independent of MCDs and others are included within one or more MCDs.

The MCDs in 12 states (Connecticut, Maine, Massachusetts, Michigan, Minnesota, New Hampshire, New Jersey, New York, Pennsylvania, Rhode Island, Vermont, and Wisconsin) also serve as general-purpose

local governments that can perform the same governmental functions as incorporated places. The Census Bureau presents data for these MCDs in all data products for which place data are provided.

In New York and Maine, American Indian reservations (AIRs) generally exist outside the jurisdiction of any town (MCD) and thus also serve as the equivalent of MCDs for purposes of data presentation.

In states with MCDs, the Census Bureau assigns a default FIPS county subdivision code of 00000 and ANSI code of eight zeroes in some coastal, territorial sea, and Great Lakes water where county subdivisions do not legally extend into the Great Lakes or out to the 3-mile limit.

#### **Statistical Entities**

*Census county divisions (CCDs)* are areas delineated by the Census Bureau in cooperation with state, tribal, and local officials for statistical purposes. CCDs have no legal function and are not governmental units. CCD boundaries usually follow visible features and usually coincide with census tract boundaries. The name of each CCD is based on a place, county, or well-known local name that identifies its location. CCDs exist where:

- 1. There are no legally established MCDs.
- 2. The legally established MCDs do not have governmental or administrative purposes.
- 3. The boundaries of the MCDs change frequently.
- 4. The MCDs are not generally known to the public.

CCDs exist within the following 20\* states:

Alabama	Hawaii	Oregon
Arizona	Idaho	South Carolina
California	Kentucky	Texas
Colorado	Montana	Utah
Delaware	Nevada	Washington
Florida	New Mexico	Wyoming
Georgia	Oklahoma	

\* Tennessee, a CCD state in 2000, reverted to a MCD state in 2008.

*Census subareas* are statistical subdivisions of boroughs, city and boroughs, municipalities, and census areas, all of which are statistical equivalent entities for counties in Alaska. The state of Alaska and the Census Bureau cooperatively delineate the census subareas to serve as the statistical equivalents of MCDs.

*Unorganized territories (UTs)* are defined by the Census Bureau in nine MCD states where portions of counties or equivalent entities are not included in any legally established MCD or incorporated place. The Census Bureau recognizes such separate pieces of territory as one or more separate county subdivisions for census purposes. It assigns each unorganized territory a descriptive name, followed by the designation "UT" and a county subdivision FIPS and ANSI code. The following states have unorganized territories:

Arkansas	Maine	North Carolina
Indiana	Minnesota	North Dakota
lowa	New York	South Dakota

#### **GEOGRAPHIC AREA ATTRIBUTES**

The Census Bureau collects and maintains information describing selected attributes and characteristics of geographic areas. These attributes are Federal Information Processing Series (FIPS) class code, functional status, legal/statistical area description, internal point, and name of geographic entities.

*FIPS class codes* describe the general characteristics of a geographic area related to its legal or statistical status, governmental status, and in some cases relationship to other geographic entities. Class codes

exist for counties; county subdivisions; subminor civil divisions; places; consolidated cities; Alaska Native Regional Corporations; American Indian, Alaska Native, and Native Hawaiian areas; and American Indian tribal subdivisions.

*Functional status* describes whether a geographic entity is a functioning governmental unit, has an inactive government, is an administrative area without a functioning government, or is a statistical area identified and defined solely for tabulation and presentation of statistical data. Functional status codes are:

- A Active government providing primary general-purpose functions.
- B Active government that is partially consolidated with another government but with separate officials providing primary general-purpose functions.
- C Active government consolidated with another government with a single set of officials.
- E Active government providing special-purpose functions.
- F Fictitious entity created to fill the Census Bureau's geographic hierarchy.
- G Active government that is subordinate to another unit of government and thus, not considered a functioning government.
- I Inactive governmental unit that has the power to provide primary special-purpose functions.
- N Nonfunctioning legal entity.
- S Statistical entity.

*Internal point*—The Census Bureau calculates an internal point (latitude and longitude coordinates) for each geographic entity. For many geographic entities, the internal point is at or near the geographic center of the entity. For some irregularly shaped entities (such as those shaped like a crescent), the calculated geographic center may be located outside the boundaries of the entity. In such instances, the internal point is identified as a point inside the entity boundaries nearest to the calculated geographic center and, if possible, within a land polygon.

*Legal/statistical area description (LSAD)*—The LSAD describes the particular typology for each geographic entity; that is, whether the entity is a borough, city, county, town, or township, among others. For legal entities, the LSAD reflects the term that appears in legal documentation pertaining to the entity, such as a treaty, charter, legislation, resolution, or ordinance. For statistical entities, the LSAD is the term assigned by the Census Bureau or other agency defining the entity. The LSAD code is a two-character field that corresponds to a description of the legal or statistical type of entity and identifies whether the LSAD term should be capitalized and should precede or follow the name of the geographic entity. Note that the same LSAD code is assigned to entities at different levels of the geographic hierarchy when they share the same LSAD. For example, the Census Bureau assigns the same LSAD code ("21") to boroughs in New York and Connecticut, although they are county subdivisions in the former and incorporated places in the latter.

*Name*—Each geographic entity included in Census Bureau products has a name. For most geographic entities, the name is derived from the official legally recognized name, is assigned by local officials participating in Census Bureau statistical area programs, or is based on component entities and determined according to specified criteria. For legal entities, the name appearing in Census Bureau products may be the more commonly used name rather than the name as it appears in legal documents. For example, "Virginia" instead of "the Commonwealth of Virginia"; "Baltimore" instead of "City of Baltimore." In some instances, the name for an entity in Census Bureau products will reflect the official name as well as a more commonly used name listed parenthetically; i.e., San Buenaventura (Ventura), CA, or Bath (Berkeley Springs), WV. For some types of geographic entities, the name reflected in Census Bureau products may be the geographic entity code assigned by local officials. For example, a census tract's name is the actual number assigned by local officials, such as 1.01, whereas the census tract code would reflect a full four-digit base code and two-digit suffix (for example, for the preceding tract named 1.01, 000101).

## **GEOGRAPHIC NAMES INFORMATION SYSTEM**

The Geographic Names Information System (GNIS) is the federal standard for geographic nomenclature. The U.S. Geological Survey (USGS) developed the GNIS for the U.S. Board on Geographic Names as the official repository of domestic geographic names data; the official vehicle for geographic names use by all departments of the federal government; and the source for applying geographic names to federal electronic and printed products. The GNIS contains information about physical and cultural geographic features of all types in the United States and its territories, current and historical, but not including roads and highways. The database holds the federally recognized name of each feature and defines the feature location by state, county, USGS topographic map, and geographic coordinates. Other attributes include names or spellings other than the official name, feature designations, feature classification, historical and descriptive information, and, for some categories, the geometric boundaries.

## **GEOGRAPHIC NAMES INFORMATION SYSTEM IDENTIFIER**

The Geographic Names Information System Identifier (GNIS ID) is a variable length, permanent, numeric identifier of up to ten digits in length that identifies each entity uniquely within the nation. The GNIS is the new American National Standards Institute (ANSI) national standard code for several entity types. Because each entity's GNIS ID is permanent, it will not change if the entity changes its name or if creation of a new entity changes the alphabetic sort. (Federal Information Processing Series codes are assigned based on the alphabetic sort.) The GNIS IDs are assigned sequentially and stored in a right-justified, variable-length, numeric field without leading zeroes. The GNIS now contains more than 2.6 million sequential records, thus no GNIS ID currently exceeds seven digits. The Census Bureau portrays the GNIS ID in its data products as a fixed-width eight-character field with leading zeroes.

## **ISLAND AREAS OF THE UNITED STATES**

The Island Areas of the United States are American Samoa, Guam, the Commonwealth of the Northern Mariana Islands (Northern Mariana Islands), and the U.S. Virgin Islands.

The Census Bureau treats the Island Areas as entities that are statistically equivalent to states for data presentation purposes; data for the Island Areas, however, are presented separately from data for the United States and Puerto Rico. Geographic definitions specific to the Island Areas are shown in the appropriate publications and documentation that accompany the data products for the Island Areas. Sometimes the Island Areas are referred to as "Island Territories" or "Insular Areas." For the 1990 and previous censuses, the U.S. Census Bureau referred to the entities as "Outlying Areas."

Separate from the Island Areas is the term "U.S. Minor Outlying Islands." The U.S. Minor Outlying Islands refers to certain small islands under U.S. jurisdiction in the Caribbean and Pacific: Baker Island, Howland Island, Jarvis Island, Johnston Atoll, Kingman Reef, Midway Islands, Navassa Island, Palmyra Atoll, and Wake Island. These areas usually are not part of standard data products.

## **MAF/TIGER DATABASE**

MAF/TIGER is an acronym for the Master Address File/Topologically Integrated Geographic Encoding and Referencing system or database. It is a digital (computer-readable) geographic database that automates the mapping and related geographic activities required to support the Census Bureau's census and survey programs. The Census Bureau developed the TIGER® system to automate the geographic support processes needed to meet the major geographic needs of the 1990 census: producing cartographic products to support data collection and map presentations, providing geographic structure for tabulation and dissemination of the collected statistical data, assigning residential and employer addresses to the correct geographic location and relating those locations to the geographic entities used for data tabulation, and so forth. During the 1990s, the Census Bureau developed an independent Master Address File (MAF) to support field operations and allocation of housing units for tabulations. After Census 2000, both the

address-based MAF and geographic TIGER® databases merged to form MAF/TIGER. The content of the MAF/TIGER database is undergoing continuous updates and is made available to the public through a variety of TIGER/Line® shapefiles.

## PLACE

**Incorporated Places** are those reported to the Census Bureau as legally in existence as of January 1, 2010, as reported in the latest Boundary and Annexation Survey (BAS), under the laws of their respective states. An incorporated place is established to provide governmental functions for a concentration of people as opposed to a minor civil division, which generally is created to provide services or administer an area without regard, necessarily, to population. Places always are within a single state or equivalent entity, but may extend across county and county subdivision boundaries. An incorporated place usually is a city, town, village, or borough, but can have other legal descriptions. For Census Bureau data tabulation and presentation purposes, incorporated places exclude:

- Boroughs in Alaska (treated as statistical equivalents of counties)
- Towns in the New England states, New York, and Wisconsin (treated as MCDs)
- Boroughs in New York (treated as MCDs)

**Census Designated Places (CDPs)** are the statistical counterparts of incorporated places, and are delineated to provide data for settled concentrations of population that are identifiable by name but are not legally incorporated under the laws of the state in which they are located. The boundaries usually are defined in cooperation with local or tribal officials and generally updated prior to each decennial census. These boundaries, which usually coincide with visible features or the boundary of an adjacent incorporated place or another legal entity boundary, have no legal status, nor do these places have officials elected to serve traditional municipal functions. CDP boundaries may change from one decennial census to the next with changes in the settlement pattern; a CDP with the same name as in an earlier census does not necessarily have the same boundary. CDPs must be contained within a single state and may not extend into an incorporated place. There are no population size requirements for CDPs.

Hawaii is the only state that has no incorporated places recognized by the Census Bureau. All places shown in decennial census data products for Hawaii are CDPs. By agreement with the state of Hawaii, the Census Bureau does not show data separately for the city of Honolulu, which is coextensive with Honolulu County. In Puerto Rico, which also does not have incorporated places, the Census Bureau recognizes only CDPs and refers to them as comunidades or zonas urbanas. Guam also has only CDPs.

**Place Codes** are of two types. The five-digit Federal Information Processing Series (FIPS) place code is assigned based on alphabetical sequence within a state. If place names are duplicated within a state and they represent distinctly different areas, a separate code is assigned to each place name alphabetically by the primary county in which each place is located, or if both places are in the same county, they are assigned alphabetically by their legal descriptions (for example, "city" before "village"). Places also are assigned an eight-digit National Standard (ANSI) code.

**Dependent and Independent Places** refers to the relationship of places to the county subdivisions. Depending on the state, incorporated places are either dependent within, or independent of, county subdivisions, or there is a mixture of dependent and independent places in the state and in a county. Dependent places are part of the county subdivision; the county subdivision code of the place is the same as that of the underlying county subdivision(s) but is different from the place code. Independent places are not part of any minor civil division (MCD) and serve as primary county subdivisions. The independent place FIPS code usually is the same as that used for the MCD for the place. The only exception is if the place is independent of the MCDs in a state (lowa, Louisiana, Maryland, Nebraska, North Carolina, and Virginia) in which the FIPS MCD codes are in the 90000 range. Then, the FIPS MCD and FIPS place codes will differ. CDPs always are dependent within county subdivisions and all places are dependent within statistical county subdivisions.

**Consolidated City (Balance) Portions** refer to the areas of a consolidated city not included in another separately incorporated place. For example, Butte-Silver Bow, MT, is a consolidated city (former Butte city and Silver Bow County) that includes the separately incorporated municipality of Walkerville city. The area of the consolidated city that is not in Walkerville city is assigned to Butte-Silver Bow (balance). The name of the area of a consolidated city not specifically within a separately incorporated place always includes the "(balance)" identifier. Balance portions of consolidated cities are included with other places in Census Bureau products.

## **POPULATION AND HOUSING UNIT DENSITY**

Population and housing unit density are computed by dividing the total population or number of housing units within a geographic entity by the land area of that entity measured in square miles or in square kilometers. Density is expressed as "population per square mile (kilometer)" or "housing units per square mile (kilometer)."

## PUBLIC USE MICRODATA AREAS

**Public Use Microdata Areas (PUMAs)** are geographic areas for which the Census Bureau provides selected extracts of raw data from a small sample of census records that are screened to protect confidentiality. These extracts are referred to as public use microdata sample (PUMS) files.

For the 2010 Census, each state, the District of Columbia, Puerto Rico, and some Island Area participants delineated PUMAs for use in presenting PUMS data based on a 5 percent sample of decennial census or American Community Survey data. These areas are required to contain at least 100,000 people. This is different from Census 2000 when two types of PUMAs were defined: a 5 percent PUMA as for 2010 and an additional super-PUMA designed to provide a 1 percent sample. The PUMAs are identified by a five-digit census code unique within state.

## **PUERTO RICO**

The Census Bureau treats the Commonwealth of Puerto Rico as the statistical equivalent of a state for data presentation purposes.

#### Municipio

The primary legal divisions of Puerto Rico are termed "municipios." For data presentation purposes, the Census Bureau treats a municipio as the equivalent of a county in the United States.

#### Barrio, Barrio-Pueblo, and Subbarrio

The Census Bureau recognizes barrios and barrios-pueblo as the primary legal divisions of municipios. These entities are similar to the minor civil divisions (MCDs) used for reporting data in 29 states of the United States. Subbarrios in 23 municipios are the primary legal subdivisions of the barrios-pueblo and some barrios. The Census Bureau presents the same types of statistical data for these subminor civil divisions (sub-MCDs) as it does for the barrios and barrios-pueblo. (There is no geographic entity in the United States equivalent to the subbarrio.)

#### Zona Urbana and Comunidad

There are no incorporated places in Puerto Rico; instead, the Census Bureau provides data for two types of census designated places (CDPs): zonas urbanas, representing the governmental center of each municipio, and comunidades, representing other settlements. There are no minimum population size requirements for zonas urbanas and comunidades.

Some types of geographic entities do not apply in Puerto Rico. For instance, Puerto Rico is not in any census region or census division (see also "Congressional District").

## SCHOOL DISTRICTS (ELEMENTARY, SECONDARY, AND UNIFIED)

**School Districts** are geographic entities within which state, county, local officials, the Bureau of Indian Affairs, or the U.S. Department of Defense provide public educational services for the area's residents. The Census Bureau obtains the boundaries, names, local education agency codes, and school district levels for school districts from state and local school officials for the primary purpose of providing the U.S. Department of Education with estimates of the number of children "at risk" within each school district, county, and state. This information serves as the basis for the Department of Education to determine the annual allocation of Title I funding to states and school districts.

The Census Bureau tabulates data for three types of school districts: elementary, secondary, and unified. Each school district is assigned a five-digit code that is unique within state. School district codes are the local education agency number assigned by the Department of Education and are not necessarily in alphabetical order by school district name.

The elementary school districts provide education to the lower grade/age levels and the secondary school districts provide education to the upper grade/age levels. Unified school districts provide education to children of all school ages in their service areas. In general, where there is a unified school district, no elementary or secondary school district exists; and where there is an elementary school district, the secondary school district may or may not exist.

The Census Bureau's representation of school districts in various data products is based both on the grade range that a school district operates and also the grade range for which the school district is financially responsible. For example, a school district is defined as an elementary school district if its operational grade range is less than the full kindergarten through 12 or prekindergarten through 12 grade range (for example, K–6 or pre-K–8). These elementary school districts do not provide direct educational services for grades 7–12, 9–12, or similar ranges. Some elementary school districts are financially responsible for the education of all school-aged children within their service areas and rely on other school districts. In these situations, in order to allocate all school-aged children to these school districts, the secondary school district code field is blank. For elementary school districts where the operational grade range and financially responsible grade range are the same, the secondary school district code field will contain a secondary school district code. There are no situations where an elementary school district does not exist and a secondary school district exists in Census Bureau records.

## STATE OR STATISTICALLY EQUIVALENT ENTITY

**States and Equivalent Entities** are the primary governmental divisions of the United States. In addition to the 50 states, the Census Bureau treats the District of Columbia, Puerto Rico, American Samoa, the Commonwealth of the Northern Mariana Islands, Guam, and the U.S. Virgin Islands as the statistical equivalents of states for the purpose of data presentation.

## STATE LEGISLATIVE DISTRICTS (UPPER AND LOWER CHAMBERS)

**State Legislative Districts (SLDs)** are the areas from which members are elected to state legislatures. The Census Bureau first reported data for SLDs as part of the 2000 Public Law (P.L.) 94-171 Redistricting Data File.

**Current SLDs (2010 Election Cycle)**—States participating in Phase 1 of the 2010 Census Redistricting Data Program voluntarily provided the Census Bureau with the 2006 election cycle boundaries, codes, and, in some cases, names for their SLDs. All 50 states, plus the District of Columbia and Puerto Rico, participated in Phase 1, State Legislative District Project (SLDP) of the 2010 Census Redistricting Data Program. States subsequently provided legal changes to those plans through the Redistricting Data Office and/or corrections as part of Phase 2 of the 2010 Census Redistricting Data Program, as needed.

The SLDs embody the upper (senate—SLDU) and lower (house—SLDL) chambers of the state legislature. Nebraska has a unicameral legislature and the District of Columbia has a single council, both of which the Census Bureau treats as upper-chamber legislative areas for the purpose of data presentation. A unique three-character census code, identified by state participants, is assigned to each SLD within a state. In Connecticut, Hawaii, Illinois, Louisiana, Maine, Massachusetts, New Jersey, Ohio, and Puerto Rico, state officials did not define the SLDs to cover all of the state or state equivalent area (usually bodies of water). In these areas with no SLDs defined, the code "ZZZ" has been assigned, which is treated within state as a single SLD for purposes of data presentation. Maryland also has areas with no SLDs defined; in Maryland, these areas are coded with an initial "Z" by county or equivalent and treated as a unique SLD by county or equivalent. In Nebraska and the District of Columbia, the Census Bureau assigned the code 999 to represent a single SLDL where legally none exist.

**SLD Names**—The Census Bureau first reported names for SLDs as part of Phase 1 of the 2010 Census Redistricting Data Program. The SLD names with their translated legal/statistical area description are associated only with the current SLDs. Not all states provided names for their SLDs, therefore the code (or number) also serves as the name.

## **TRIBAL BLOCK GROUP**

The 2010 tribal block group concept and criteria are completely different from those used in 2000. For the Census 2000, tribal block groups were the standard state-county-census tract-block group areas retabulated under an American Indian area hierarchy; that is, American Indian area-tribal census tract-tribal block group. Tribal block groups only were applicable to legal federally recognized American Indian reservation and off-reservation trust land areas. Tribal block groups were defined to provide statistically significant sample data for small areas within American Indian areas, particularly those American Indian areas that crossed state or county boundaries where these boundaries were not meaningful for statistical purposes. The 2000 tribal block groups used the block group numbers and comprised all blocks beginning with a single number.

The 2010 tribal block groups are defined independently of the standard county-based block group delineation. For federally recognized American Indian tribes with reservations or off-reservation trust land and a population less than 1,200, a single tribal block group is defined. Tribal participants in qualifying areas with a population greater than 1,200 could define additional block groups within their reservation and/or off-reservation trust land without regard to the standard block group configuration.

Tribal block groups will contain blocks beginning with the same number as the standard county-based block group and could contain seemingly duplicate block numbers. To better identify and differentiate tribal block groups from county-based block groups, tribal block groups use the letter range A through K (except "I," which could be confused with a number "1") to identify and code the tribal block group. Tribal block groups nest within tribal census tract.

## **TRIBAL CENSUS TRACT**

The 2010 tribal census tract concept and criteria are completely different from those used in 2000. Tribal census tracts (also known as tribal tracts) in 2000 were the standard state-county-census tract areas retabulated under an American Indian area hierarchy; that is, American Indian area-tribal census tract. Federally recognized tribes with a reservation or off-reservation trust land delineated tribal census tracts working with local census tract participants to produce a single census tract plan. Tribal census tracts were designed to be permanent statistical divisions of American Indian areas for the presentation of comparable data between censuses, particularly for those American Indian areas that crossed state or county boundaries where these boundaries were not meaningful for statistical purposes.

For 2010, tribal census tracts are defined independently of the standard county-based tract delineation. For federally recognized American Indian tribes with reservations or off-reservation trust land and a population less than 2,400, a single tribal census tract is defined. Qualifying areas with a population greater than 2,400 could define additional tribal census tracts within their area.

In 2000, the tract number range of 9400 through 9499 was reserved for tribal census tracts and was required for those tribal census tracts that crossed state or county boundaries. Not all tribal census tracts in 2000, however, used this range. For 2010, tribal census tract codes will be six characters long with a leading "T" alphabetic character followed by five numeric codes having an implied decimal between the fourth and fifth character; for example, T01000, which translates as tribal census tract 10. Tribal block groups will nest within tribal census tract. Since individual blocks are defined within the standard state-county-census tract hierarchy, a tribal census tract can contain seemingly duplicate block numbers, thus tribal census tracts cannot be used to uniquely identify census blocks.

## **UNITED STATES**

The United States consists of the 50 states and the District of Columbia.

#### **URBAN AND RURAL**

For the 2010 Census, the Census Bureau classified as urban all territory, population, and housing units located within urbanized areas (UAs) and urban clusters (UCs), both defined using the same criteria. The Census Bureau delineates UA and UC boundaries that represent densely developed territory, encompassing residential, commercial, and other nonresidential urban land uses. In general, this territory consists of areas of high population density and urban land use resulting in a representation of the "urban footprint." Rural consists of all territory, population, and housing units located outside UAs and UCs.

For the 2010 Census, the urban and rural classification was applied to the 50 states, the District of Columbia, Puerto Rico, American Samoa, Guam, the Commonwealth of the Northern Mariana Islands, and the U.S. Virgin Islands.

**Urbanized Areas (UAs)**—An urbanized area consists of densely developed territory that contains 50,000 or more people. The Census Bureau delineates UAs to provide a better separation of urban and rural territory, population, and housing in the vicinity of large places.

**Urban Clusters (UCs)**—An urban cluster consists of densely developed territory that has at least 2,500 people but fewer than 50,000 people. The Census Bureau first introduced the UC concept for Census 2000 to provide a more consistent and accurate measure of urban population, housing, and territory throughout the United States, Puerto Rico, and the Island Areas.

**Urban Area Titles and Codes**—The title of each UA and UC may contain up to three incorporated place or census designated place (CDP) names and will include the two-letter U.S. Postal Service abbreviation for each state or statistically equivalent entity into which the UA or UC extends. However, if the UA or UC does not contain an incorporated place or CDP, the urban area title will include the single name of a minor civil division or populated place recognized by the U.S. Geological Survey's Geographic Names Information System.

Each UC and UA is assigned a five-digit numeric census code based on a national alphabetical sequence of all urban area names. A separate flag is included in data tabulation files to differentiate between UAs and UCs. In printed reports, this differentiation is included in the name.

**Central Place**—The 2010 Census urban areas will no longer include one or more designated central places. In preceding censuses, the central place included all incorporated or census designated places included in the urban area title, plus additional incorporated areas that met a population size criterion. The concept of central place for urban areas no longer is being applied.

**Relationship to Other Geographic Entities**—Geographic entities, such as metropolitan areas, counties, minor civil divisions, places, and census tracts, often contain both urban and rural territory, population, and housing units.

#### **URBAN GROWTH AREAS**

**Urban Growth Areas (UGAs)** are legally defined entities in Oregon and Washington that the Census Bureau includes in the MAF/TIGER database in agreement with the states. UGAs, which are defined around incorporated places, are used to regulate urban growth. UGA boundaries, which need not follow visible features, are delineated cooperatively by state and local officials and then confirmed in state law. UGAs are a pilot project first defined only in Oregon for Census 2000. Each UGA is identified by a five-digit numeric census code, usually the same as the five-digit Federal Information Processing Series (FIPS) code associated with the incorporated place for which the UGA is named.

## **VOTING DISTRICTS**

**Voting Districts (VTDs)** refer to the generic name for geographic entities, such as precincts, wards, and election districts, established by state governments for the purpose of conducting elections. States voluntarily participating in Phase 2 of the 2010 Census Redistricting Data Program provided the Census Bureau with boundaries, codes, and names for their VTDs. Each VTD is identified by a one-to-six-character alphanumeric census code that is unique within county. The code "ZZZZZZ" identifies a portion of counties (usually bodies of water) for which no VTDs were identified. For the 2010 Census, only Rhode Island did not participate in Phase 2 (the Voting District/Block Boundary Suggestion Project) of the 2010 Census Redistricting Data Program. Kentucky chose not to provide VTDs as part of their participation in Phase 2, and the states of Montana and Oregon provided VTDs for some counties. Therefore, for 2010 Census data products, no VTDs exist in select counties in Montana and Oregon or for the states of Rhode Island and Kentucky in their entirety. Participating states often submitted VTDs conforming to the feature network in the MAF/TIGER database rather than the complete legal boundary of the VTD. If requested by the participating state, the Census Bureau identified the VTDs that represent an actual voting district with an "A" in the voting district indicator field. Where a participating state indicated that the VTD has been modified to follow existing features, the VTD is a pseudo-VTD, and the voting district indicator contains "P."

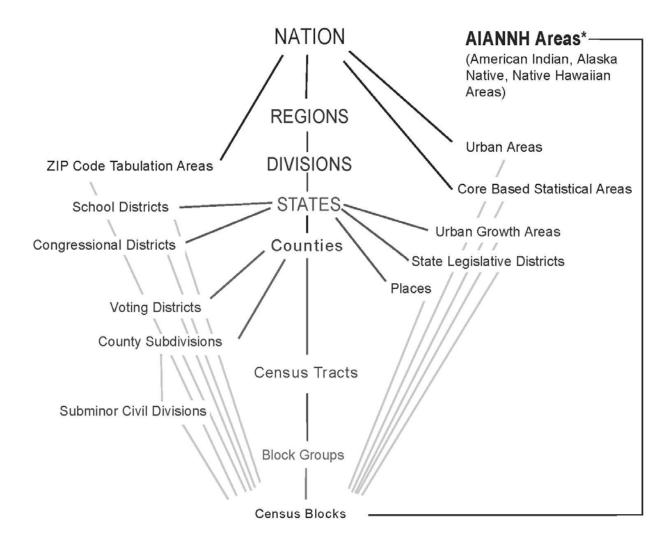
## **ZIP CODE TABULATION AREAS**

**ZIP Code Tabulation Areas (ZCTAs)** are approximate area representations of U.S. Postal Service (USPS) five-digit ZIP Code service areas that the Census Bureau creates using whole blocks to present statistical data from censuses and surveys. The Census Bureau defines ZCTAs by allocating each block that contains addresses to a single ZCTA, usually to the ZCTA that reflects the most frequently occurring ZIP Code for the addresses within that tabulation block. Blocks that do not contain addresses but are completely surrounded by a single ZCTA (enclaves) are assigned to the surrounding ZCTA; those surrounded by multiple ZCTAs will be added to a single ZCTA based on limited buffering performed between multiple ZCTAs. The Census Bureau identifies five-digit ZCTAs using a five-character numeric code that represents the most frequently occurring USPS ZIP Code within that ZCTA, and this code may contain leading zeros.

There are significant changes to the 2010 ZCTA delineation from that used in 2000. Coverage was extended to include the Island Areas for 2010 so that the United States, Puerto Rico, and the Island Areas have ZCTAs. Unlike 2000, when areas that could not be assigned to a ZCTA were given a generic code ending in "XX" (land area) or "HH" (water area), for 2010 there is no universal coverage by ZCTAs, and only legitimate five-digit areas are defined. The 2010 ZCTAs will better represent the actual Zip Code service areas because the Census Bureau initiated a process before creation of 2010 blocks to add block boundaries that split polygons with large numbers of addresses using different Zip Codes.

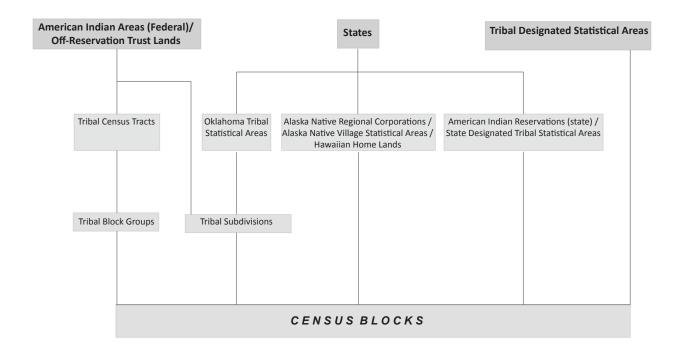
Data users should not use ZCTAs to identify the official USPS ZIP Code for mail delivery. The USPS makes periodic changes to ZIP Codes to support more efficient mail delivery. The ZCTAs process used primarily residential addresses and was biased towards Zip Codes used for city-style mail delivery, thus there may be Zip Codes that are primarily nonresidential or boxes only that may not have a corresponding ZCTA.

Figure A-1. Standard Hierarchy of Census Geographic Entities



<sup>\*</sup> Refer to the "Hierarchy of American Indian, Alaska Native, and Native Hawaiian Areas"

## Figure A-2. Hierarchy of American Indian, Alaska Native, and Native Hawaiian Areas



## Figure A-3. Census Regions, Census Divisions, and Their Constituent States

#### **Northeast Region**

*New England Division:* Maine, New Hampshire, Vermont, Massachusetts, Rhode Island, Connecticut

*Middle Atlantic Division:* New York, New Jersey, Pennsylvania

#### **Midwest Region**

East North Central Division: Ohio, Indiana, Illinois, Michigan, Wisconsin

West North Central Division: Minnesota, Iowa, Missouri, North Dakota, South Dakota, Nebraska, Kansas

#### **South Region**

South Atlantic Division: Delaware, Maryland, District of Columbia, Virginia, West Virginia, North Carolina, South Carolina, Georgia, Florida

East South Central Division: Kentucky, Tennessee, Alabama, Mississippi

West South Central Division: Arkansas, Louisiana, Oklahoma, Texas

#### **West Region**

*Mountain Division:* Montana, Idaho, Wyoming, Colorado, New Mexico, Arizona, Utah, Nevada

Pacific Division: Washington, Oregon, California, Alaska, Hawaii

# Appendix B. Definitions of Subject Characteristics

# CONTENTS

Introduction	B-1
Population Characteristics	B-1
Age	B-1
Alaska Native Tribe	B-3
American Indian Tribe	B-3
Foster Children	B-3
Hispanic or Latino Origin	B-3
Household Type and Relationship	B-4
Institutionalized Population	B-7
Noninstitutionalized Population	B-7
Race	B-7
Sex	B-13
Stepson or Stepdaughter	B-13
Type of Institution	B-13
Living Quarters	B-13
Group Quarters	B-14
Housing Units	B-19
Housing Characteristics	B-21
Household Size	B-21
Tenure	B-21
Vacancy Status	B-22
Derived Measures	B-23
Area Measurement and Density	B-23
Average	B-23
Interpolation	B-23
Mean	B-24
Median	B-24
Percentage	B-24
Rate	B-24

## INTRODUCTION

The 2010 Census data products provide, except where specifically noted, counts of the resident population of the United States. The U.S. resident population includes everyone whose usual place of residence was in the 50 states and the District of Columbia at the time of the 2010 Census.

In the design of summary file tables, the Census Bureau strives for consistency in terminology and cell label structure to facilitate processing, review, and usability. Data users see the same patterns repeated in various cross-tabulated tables. Unfortunately, at times, the use of a pattern creates illogical results, such as the display of data for the population 65 years and over in juvenile correctional facilities.

## **POPULATION CHARACTERISTICS**

#### Age

The data on age were derived from answers to a two-part question (i.e., age and date of birth). The age classification for a person in census tabulations is the age of the person in completed years as of April 1, 2010, the census reference date. Both age and date of birth responses are used in combination to

determine the most accurate age for the person as of the census reference date. Inconsistently reported and missing values are assigned or allocated based on the values of other variables for that person, from other people in the household or from people in other households (i.e., hot-deck imputation).

Age data are tabulated in age groupings and single years of age. Data on age also are used to classify other characteristics in census tabulations.

**Median Age**—This measure divides the age distribution into two equal parts: one-half of the cases falling below the median value and one-half above the value. Median age is computed on the basis of a single-year-of-age distribution using a linear interpolation method.

**Limitation of the data**—There is some tendency for respondents to provide their age as of the date they completed the census questionnaire or interview, not their age as of the census reference date. The two-part question and editing procedures have attempted to minimize the effect of this reporting problem on tabulations. Additionally, the current census age question displays the census reference date prominently, and interviewer training emphasizes the importance of collecting age as of the reference date.

Respondents sometimes round a person's age up if they were close to having a birthday. For most single years of age, the misstatements are largely offsetting. The problem is most pronounced at age 0. Also, there may have been more rounding up to age 1 to avoid reporting age as 0 years. (Age in completed months was not collected for infants under age 1.) Editing procedures correct this problem.

There is some respondent resistance to reporting the ages of babies in completed years (i.e., 0 years old when the baby is under 1 year old). Instead, babies' ages are sometimes reported in months. The two-part question along with enhanced editing and data capture procedures correct much of this problem before the age data are finalized in tabulations. Additionally, the current census age question includes an instruction for babies' ages to be answered as "0" years old when they are under 1 year old.

Age heaping is a common age misreporting error. Age heaping is the tendency for people to overreport ages (or years of birth) that end in certain digits (commonly digits "0" or "5") and underreport ages or years of birth ending in other digits. The two-part question helps minimize the effect of age heaping on the final tabulations.

Age data for centenarians have a history of data quality challenges. The counts in the 1970 and 1980 Censuses for people 100 years and over were substantially overstated. Editing and data collection methods have been enhanced in order to meet the data quality challenges for this population.

It also has been documented that the population aged 69 in the 1970 Census and the population aged 79 in the 1980 Census were overstated. The population aged 89 in 1990 and the population aged 99 in 2000 did not have an overstated count. (For more information on the design of the age question, see the "Comparability" section below.)

**Comparability**—Age data have been collected in every census. However, there have been some differences in the way they have been collected and processed over time. In the 2010 Census (as in Census 2000), each individual provided both an age and an exact date of birth. The 1990 Census collected age and year of birth. Prior censuses had collected month and quarter of birth in addition to age and year of birth. The 1990 Census change was made so that coded information could be obtained for both age and year of birth.

In each census since 1940, the age of a person was assigned when it was not reported. In censuses before 1940, with the exception of 1880, people of unknown age were shown as a separate category. Since 1960, assignment of unknown age has been performed by a general procedure described as "imputation." The specific procedures for imputing age have been different in each census. (For more information on imputation, see "2010 Census: Operational Overview and Accuracy of the Data.")

#### Alaska Native Tribe

See "Race."

#### American Indian Tribe

See "Race."

#### Foster Children

See "Other Nonrelatives in Household Type and Relationship."

#### **Hispanic or Latino Origin**

The data on the Hispanic or Latino population were derived from answers to a question that was asked of all people. The terms "Hispanic," "Latino," and "Spanish" are used interchangeably. Some respondents identify with all three terms, while others may identify with only one of these three specific terms. People who identify with the terms "Hispanic," "Latino," or "Spanish" are those who classify themselves in one of the specific Hispanic, Latino, or Spanish categories listed on the questionnaire ("Mexican," "Puerto Rican," or "Cuban") as well as those who indicate that they are "another Hispanic, Latino, or Spanish origin." People who do not identify with one of the specific origins listed on the questionnaire but indicate that they are "another Hispanic, Latino, or Spanish origin" are those whose origins are from Spain, the Spanish-speaking countries of Central or South America, or the Dominican Republic. Up to two write-in responses to the "another Hispanic, Latino, or Spanish origin" category are coded.

Origin can be viewed as the heritage, nationality group, lineage, or country of birth of the person or the person's parents or ancestors before their arrival in the United States. People who identify their origin as Hispanic, Latino, or Spanish may be any race.

Some tabulations are shown by the origin of the householder. In all cases where the origin of households, families, or occupied housing units is classified as Hispanic, Latino, or Spanish, the origin of the householder is used. (See the discussion of householder under "Household Type and Relationship.")

If an individual did not provide a Hispanic origin response, his or her origin was allocated using specific rules of precedence of household relationship. For example, if origin was missing for a natural-born child in the household, then either the origin of the householder, another natural-born child, or spouse of the householder was allocated.

If Hispanic origin was not reported for anyone in the household and origin could not be obtained from a response to the race question, then their origin was assigned based on their prior census record (either from Census 2000 or the American Community Survey), if available. If not, then the Hispanic origin of a householder in a previously processed household with the same race was allocated. (For more information on allocation, see "2010 Census: Operational Overview and Accuracy of the Data.") As in Census 2000, surnames (Spanish and non-Spanish) were used to assist in allocating an origin or race.

**Comparability**—There are four changes to the Hispanic origin question for the 2010 Census. First, the wording of the question differs from that in 2000. In 2000, the question asked if the person was "Spanish/Hispanic/Latino." In 2010, the question asks if the person is "of Hispanic, Latino, or Spanish origin." Second, in 2000, the question provided an instruction, "Mark 🗵 the '**No'** box if **not** Spanish/Hispanic/Latino." The 2010 Census question provided no specific instruction for non-Hispanics. Third, in 2010, the "Yes, another Hispanic, Latino, or Spanish origin" category provided examples of six Hispanic origin groups (Argentinean, Colombian, Dominican, Nicaraguan, Salvadoran, Spaniard, and so on) and instructed respondents to "print origin." In 2000, no Hispanic origin examples were given. Finally, the fourth change was the addition of a new instruction in the 2010 Census that was not used in Census 2000. The instruction is stated as follows: "NOTE: Please answer BOTH Question 8 about Hispanic origin and Question 9 about race. For this census, Hispanic origins are not races."

There were two changes to the Hispanic origin question for Census 2000. First, the sequence of the race and Hispanic origin questions for Census 2000 differs from that in 1990; in 1990, the race question preceded the Hispanic origin question. Testing prior to Census 2000 indicated that response to the Hispanic origin question could be improved by placing it before the race question without affecting the response to the race question. Second, there was an instruction preceding the Hispanic origin questions. This instruction was added to give emphasis to the distinct concepts of the Hispanic origin and race questions, and emphasized the need for both pieces of information.

Furthermore, there was a change in the processing of the Hispanic origin and race responses. In the 1990 census, respondents provided Hispanic origin responses in the race question and race responses in the Hispanic origin question. In 1990, the Hispanic origin question and the race question had separate edits; therefore, although information may have been present on the questionnaire, it was not fully utilized due to the discrete nature of the edits. However, for Census 2000, there was a joint race and Hispanic origin edit that utilized Hispanic origin and race information regardless of the location.

#### Household Type and Relationship

#### Household

A household includes all the people who occupy a housing unit. (People not living in households are classified as living in group quarters.) A housing unit is a house, an apartment, a mobile home, a group of rooms, or a single room that is occupied (or if vacant, is intended for occupancy) as separate living quarters. Separate living quarters are those in which the occupants live separately from any other people in the building and which have direct access from the outside of the building or through a common hall. The occupants may be a single family, one person living alone, two or more families living together, or any other group of related or unrelated people who share living arrangements. In the 2010 Census data products, the count of households or householders equals the count of occupied housing units.

**Average Household Size**—Average household size is a measure obtained by dividing the number of people in households by the number of households. In cases where people in households are cross-classified by race or Hispanic origin, people in the household are classified by the race or Hispanic origin of the householder rather than the race or Hispanic origin of each individual. Average household size is rounded to the nearest hundredth.

#### **Relationship to Householder**

**Householder**—The data on relationship to householder were derived from answers to Question 2, which was asked of all people in housing units. One person in each household is designated as the householder. In most cases, this is the person, or one of the people, in whose name the home is owned, being bought, or rented and who is listed on line one of the questionnaire. If there is no such person in the household, any adult household member 15 years old and over could be designated as the householder.

Households are classified by type according to the sex of the householder and the presence of relatives. Two types of householders are distinguished: a family householder and a nonfamily householder. A family householder is a householder living with one or more individuals related to him or her by birth, marriage, or adoption. The householder and all people in the household related to him or her are family members. A nonfamily householder is a householder living alone or with nonrelatives only.

**Spouse**—The "spouse" category includes a person identified as the husband or wife of the householder and who is of the opposite sex. For most of the tables, unless otherwise specified, it does not include same-sex spouses even if a marriage was performed in a state issuing marriage certificates for same-sex couples.

**Child**—The "child" category includes a son or daughter by birth, a stepchild, or adopted child of the householder, regardless of the child's age or marital status. The category excludes sons-in-law, daughters-in-law, and foster children.

Biological Son or Daughter—The son or daughter of the householder by birth.

**Adopted Son or Daughter**—The son or daughter of the householder by legal adoption. If a stepson, stepdaughter, or foster child has been legally adopted by the householder, the child is then classified as an adopted child.

**Stepson or Stepdaughter**—The son or daughter of the householder through marriage but not by birth, excluding sons-in-law and daughters-in-law. If a stepson or stepdaughter of the householder has been legally adopted by the householder, the child is then classified as an adopted child.

**Own Children**—A child under 18 years who is a son or daughter by birth, a stepchild, or an adopted child of the householder is included in the "own children" category.

**Related Children**—Any child under 18 years old who is related to the householder by birth, marriage, or adoption is included in the "related children" category. Children, by definition, exclude persons under 18 years who maintain households or are spouses or unmarried partners of householders.

**Other Relatives**—In tabulations, the category "other relatives" includes any household member related to the householder by birth, marriage, or adoption but not included specifically in another relationship category. In certain detailed tabulations, the following categories may be shown:

Grandchild—The grandson or granddaughter of the householder.

**Brother/Sister**—The brother or sister of the householder, including stepbrothers, stepsisters, and brothers and sisters by adoption. Brothers-in-law and sisters-in-law are included in the "Other Relative" category on the questionnaire.

**Parent**—The father or mother of the householder, including a stepparent or adoptive parent. Fathers-in-law and mothers-in-law are included in the "Parent-in-law" category on the questionnaire.

Parent-in-Law-The mother-in-law or father-in-law of the householder.

Son-in-law or Daughter-in-Law—The spouse of the child of the householder.

**Other Relatives**—Anyone not listed in a reported category above who is related to the householder by birth, marriage, or adoption (brother-in-law, grandparent, nephew, aunt, cousin, and so forth).

**Nonrelatives**—This category includes any household member not related to the householder by birth, marriage, or adoption. The following categories may be presented in more detailed tabulations:

**Roomer or Boarder**—A roomer or boarder is a person who lives in a room in the household of the householder. Some sort of cash or noncash payment (e.g., chores) is usually made for their living accommodations.

**Housemate or Roommate**—A housemate or roommate is a person aged 15 years and over who is not related to the householder and who shares living quarters primarily in order to share expenses.

**Unmarried Partner**—An unmarried partner is a person aged 15 years and over who is not related to the householder, who shares living quarters, and who has a close personal relationship with the householder. Responses of "same-sex spouse" are edited into this category.

**Other Nonrelatives**—Anyone who is not related by birth, marriage, or adoption to the householder and who is not described by the categories given above. Unrelated foster children or unrelated foster adults are included in this category, "Other Nonrelatives." A foster child who has been adopted by the householder is classified as an adopted child.

When relationship is not reported for an individual, it is allocated according to the responses for age and sex for that person while maintaining consistency with responses for other individuals in the household. (For more information on allocation, see "2010 Census: Operational Overview and Accuracy of the Data.")

#### Families

**Family Type**—A family consists of a householder and one or more other people living in the same household who are related to the householder by birth, marriage, or adoption. All people in a household who are related to the householder are regarded as members of his or her family. A family household may contain people not related to the householder, but those people are not included as part of the householder's family in tabulations. Thus, the number of family households is equal to the number of families, but family households may include more members than do families. A household can contain only one family for purposes of tabulations. Not all households contain families since a household may be comprised of a group of unrelated people or of one person living alone—these are called "nonfamily households." Same-sex unmarried partner households are included in the "family households" category only if there is at least one additional person related to the householder by birth or adoption.

Families are classified by type as either a "husband-wife family" or "other family" according to the sex of the householder and the presence of relatives. The data on family type are based on answers to questions on sex and relationship.

**Husband-Wife Family**—A family in which the householder and his or her spouse of the opposite sex are enumerated as members of the same household.

#### **Other Family:**

- *Male householder, no wife present*—A family with a male householder and no wife of householder present.
- *Female householder, no husband present*—A family with a female householder and no husband of householder present.

**Average Family Size**—Average family size is a measure obtained by dividing the number of people in families by the total number of families (or family householders). In cases where the measures "people in family" or "people per family" are cross-tabulated by race or Hispanic origin, the race or Hispanic origin refers to the householder rather than the race or Hispanic origin of each individual. Nonrelatives of the householder living in family households are not counted as part of the family. They are included in the count of average household size. Average family size is rounded to the nearest hundredth.

#### **Multigenerational Household**

A multigenerational household is one that contains three or more parent-child generations; for example, the householder, child of householder (either biological, stepchild, or adopted child), and grandchildren of householder. A householder with a parent or parent-in-law of the householder and a child of the householder may also be a multigenerational household.

#### **Unmarried-Partner Household**

An unmarried-partner household is a household other than a "husband-wife household" that includes a householder and an unmarried partner. An "unmarried partner" can be of the same sex or of the opposite sex as the householder. An "unmarried partner" in an "unmarried-partner household" is an adult who is unrelated to the householder but shares living quarters and has a close personal relationship with the householder. An unmarried-partner household also may be a family household or a nonfamily household, depending on the presence or absence of another person in the household who is related to the householder. There may be only one unmarried partner per household, and an unmarried partner may not be included in a husband-wife household, as the householder cannot have both a spouse and an unmarried partner. Same-sex married-couple households are edited into this category. **Comparability**—The 2000 relationship category "Natural-born son/daughter" has been replaced by "Biological son or daughter" for 2010. The category "Foster child" was dropped due to space limitations on the 2010 questionnaire. Foster children in 2010 are included in the category "Other nonrelatives." They cannot be tabulated separately. The term "married-couple" family in tabulations has been replaced by "husband-wife" family. In all standard 2010 tabulations, the term "spouse" refers to only a person who is married to and living with the householder and is of the opposite sex. Data for unmarried partners are comparable to data presented in 2000. Data on same-sex couple households will be presented for the first time in a special product.

#### **Institutionalized Population**

See "Group Quarters."

#### **Noninstitutionalized Population**

See "Group Quarters."

#### Race

The data on race were derived from answers to the question on race that was asked of all people. The U.S. Census Bureau collects race data in accordance with guidelines provided by the U.S. Office of Management and Budget (OMB), and these data are based on self-identification. The racial categories included in the census questionnaire generally reflect a social definition of race recognized in this country and not an attempt to define race biologically, anthropologically, or genetically. In addition, it is recognized that the categories of the race item include racial and national origin or sociocultural groups. People may choose to report more than one race to indicate their racial mixture, such as "American Indian" and "White." People who identify their origin as Hispanic, Latino, or Spanish may be any race.

The racial classifications used by the Census Bureau adhere to the October 30, 1997, *Federal Register* notice entitled, "Revisions to the Standards for the Classification of Federal Data on Race and Ethnicity" issued by OMB. These standards govern the categories used to collect and present federal data on race and ethnicity. OMB requires five minimum categories (White, Black or African American, American Indian or Alaska Native, Asian, and Native Hawaiian or Other Pacific Islander) for race. The race categories are described below with a sixth category, "Some Other Race," added with OMB approval. In addition to the five race groups, OMB also states that respondents should be offered the option of selecting one or more races.

If an individual did not provide a race response, the race or races of the householder or other household members were imputed using specific rules of precedence of household relationship. For example, if race was missing for a natural-born child in the household, then either the race or races of the householder, another natural-born child, or spouse of the householder were allocated.

If race was not reported for anyone in the household, then their race was imputed based on their prior census record (either from Census 2000 or the American Community Survey), if available. If not, then the race or races of a householder in a previously processed household were allocated.

Definitions from OMB guide the Census Bureau in classifying written responses to the race question:

**White**—A person having origins in any of the original peoples of Europe, the Middle East, or North Africa. It includes people who indicate their race as "White" or report entries such as Irish, German, Italian, Lebanese, Arab, Moroccan, or Caucasian.

**Black or African American**—A person having origins in any of the Black racial groups of Africa. It includes people who indicate their race as "Black, African Am., or Negro" or report entries such as African American, Kenyan, Nigerian, or Haitian.

**American Indian or Alaska Native**—A person having origins in any of the original peoples of North and South America (including Central America) and who maintains tribal affiliation or community attachment. This category includes people who indicate their race as "American Indian or Alaska Native" or report entries such as Navajo, Blackfeet, Inupiat, Yup'ik, or Central American Indian groups or South American Indian groups.

Respondents who identified themselves as "American Indian or Alaska Native" were asked to report their enrolled or principal tribe. Therefore, tribal data in tabulations reflect the written entries reported on the questionnaires. Some of the entries (for example, Metlakatla Indian Community and Umatilla) represent reservations or a confederation of tribes on a reservation. The information on tribe is based on self-identification and, therefore, does not reflect any designation of federally or state-recognized tribe. The information for the 2010 Census was derived from the American Indian and Alaska Native Tribal Classification List for Census 2000 and updated from 2002 to 2009 based on the annual *Federal Register* notice entitled "Indian Entities Recognized and Eligible to Receive Services From the United States Bureau of Indian Affairs," Department of the Interior, Bureau of Indian Affairs, issued by OMB, and through consultation with American Indian and Alaska Native communities and leaders.

The American Indian categories shown in Summary Files 1 and 2 represent tribal groupings, which refer to the combining of individual American Indian tribes, such as Fort Sill Apache, Mescalero Apache, and San Carlos Apache, into the general Apache tribal grouping.

The Alaska Native categories shown in Summary Files 1 and 2 represent tribal groupings, which refer to the combining of individual Alaska Native tribes, such as King Salmon Tribe, Native Village of Kanatak, and Sun'aq Tribe of Kodiak, into the general Aleut tribal grouping.

**Asian**—A person having origins in any of the original peoples of the Far East, Southeast Asia, or the Indian subcontinent, including, for example, Cambodia, China, India, Japan, Korea, Malaysia, Pakistan, the Philippine Islands, Thailand, and Vietnam. It includes people who indicate their race as "Asian Indian," "Chinese," "Filipino," "Korean," "Japanese," "Vietnamese," and "Other Asian" or provide other detailed Asian responses.

Asian Indian—Includes people who indicate their race as "Asian Indian" or report entries such as India or East Indian.

Bangladeshi—Includes people who provide a response such as Bangladeshi or Bangladesh.

Bhutanese—Includes people who provide a response such as Bhutanese or Bhutan.

Burmese-Includes people who provide a response such as Burmese or Burma.

Cambodian-Includes people who provide a response such as Cambodian or Cambodia.

*Chinese*—Includes people who indicate their race as "Chinese" or report entries such as China or Chinese American. In some census tabulations, written entries of Taiwanese are included with Chinese, while in others they are shown separately.

*Filipino*—Includes people who indicate their race as "Filipino" or report entries such as Philippines or Filipino American.

*Hmong*—Includes people who provide a response such as Hmong or Mong.

Indonesian—Includes people who provide a response such as Indonesian or Indonesia.

*Japanese*—Includes people who indicate their race as "Japanese" or report entries such as Japan or Japanese American.

*Korean*—Includes people who indicate their race as "Korean" or report entries such as Korea or Korean American.

Laotian—Includes people who provide a response such as Laotian or Laos.

*Malaysian*—Includes people who provide a response such as Malaysian or Malaysia.

*Nepalese*—Includes people who provide a response such as Nepalese or Nepal.

Pakistani—Includes people who provide a response such as Pakistani or Pakistan.

Sri Lankan—Includes people who provide a response such as Sri Lankan or Sri Lanka.

Taiwanese—Includes people who provide a response such as Taiwanese or Taiwan.

*Thai*—Includes people who provide a response such as Thai or Thailand.

*Vietnamese*—Includes people who indicate their race as "Vietnamese" or report entries such as Vietnam or Vietnamese American.

*Other Asian, specified*—Includes people who provide a response of another Asian group, such as Iwo Jiman, Maldivian, Mongolian, Okinawan, or Singaporean.

*Other Asian, not specified*—Includes respondents who checked the Other Asian response category on the census questionnaire and did not write in a specific group or wrote in a generic term such as "Asian" or "Asiatic."

**Native Hawaiian or Other Pacific Islander**—A person having origins in any of the original peoples of Hawaii, Guam, Samoa, or other Pacific Islands. It includes people who indicate their race as "Native Hawaiian," "Guamanian or Chamorro," "Samoan," and "Other Pacific Islander" or provide other detailed Pacific Islander responses.

*Native Hawaiian*—Includes people who indicate their race as "Native Hawaiian" or report entries such as Part Hawaiian or Hawaiian.

*Samoan*—Includes people who indicate their race as "Samoan" or report entries such as American Samoan or Western Samoan.

Tongan—Includes people who provide a response such as Tongan or Tonga.

*Other Polynesian*—Includes people who provide a response of another Polynesian group, such as Tahitian, Tokelauan, or wrote in a generic term such as "Polynesian."

*Guamanian or Chamorro*—Includes people who indicate their race as "Guamanian or Chamorro" or report entries such as Chamorro or Guam.

Marshallese--Includes people who provide a response such as Marshallese or Marshall Islands.

*Other Micronesian*—Includes people who provide a response of another Micronesian group, such as Carolinian, Chuukese, I-Kiribati, Kosraean, Mariana Islander, Palauan, Pohnpeian, Saipanese, Yapese, or wrote in a generic term such as "Micronesian."

*Fijian*—Includes people who provide a response such as Fijian or Fiji.

*Other Melanesian*—Includes people who provide a response of another Melanesian group, such as Guinean, Hebrides Islander, Solomon Islander, or wrote in a generic term such as "Melanesian."

*Other Pacific Islander, not specified*—Includes respondents who checked the Other Pacific Islander response category on the census questionnaire and did not write in a specific group or wrote in a generic term such as "Pacific Islander."

**Some Other Race**—Includes all other responses not included in the "White," "Black or African American," "American Indian or Alaska Native," "Asian," and "Native Hawaiian or Other Pacific Islander" race categories described above. Respondents reporting entries such as multiracial, mixed, interracial, or a Hispanic,

Latino, or Spanish group (for example, Mexican, Puerto Rican, Cuban, or Spanish) in response to the race question are included in this category.

**Two or More Races**—People may choose to provide two or more races either by checking two or more race response check boxes, by providing multiple responses, or by some combination of check boxes and other responses. The race response categories shown on the questionnaire are collapsed into the five minimum race groups identified by OMB and the Census Bureau's "Some Other Race" category. For data product purposes, "Two or More Races" refers to combinations of two or more of the following race categories:

- 1. White
- 2. Black or African American
- 3. American Indian or Alaska Native
- 4. Asian
- 5. Native Hawaiian or Other Pacific Islander
- 6. Some Other Race

There are 57 possible combinations (see Figure B-1) involving the race categories shown above. Thus, according to this approach, a response of "White" and "Asian" was tallied as Two or More Races, while a response of "Japanese" and "Chinese" was not because "Japanese" and "Chinese" are both Asian responses.

#### Figure B-1.

#### **Two or More Races (57 Possible Specified Combinations)**

- 1. White; Black or African American
- 2. White; American Indian and Alaska Native
- 3. White; Asian
- 4. White; Native Hawaiian and Other Pacific Islander
- 5. White; Some Other Race
- 6. Black or African American; American Indian and Alaska Native
- 7. Black or African American; Asian
- 8. Black or African American; Native Hawaiian and Other Pacific Islander
- 9. Black or African American; Some Other Race
- 10. American Indian and Alaska Native; Asian
- 11. American Indian and Alaska Native; Native Hawaiian and Other Pacific Islander
- 12. American Indian and Alaska Native; Some Other Race
- 13. Asian; Native Hawaiian and Other Pacific Islander
- 14. Asian; Some Other Race
- 15. Native Hawaiian and Other Pacific Islander; Some Other Race
- 16. White; Black or African American; American Indian and Alaska Native
- 17. White; Black or African American; Asian
- 18. White; Black or African American; Native Hawaiian and Other Pacific Islander
- 19. White; Black or African American; Some Other Race
- 20. White; American Indian and Alaska Native; Asian
- 21. White; American Indian and Alaska Native; Native Hawaiian and Other Pacific Islander

#### Figure B-1.

#### Two or More Races (57 Possible Specified Combinations)—Con.

- 22. White; American Indian and Alaska Native; Some Other Race
- 23. White; Asian; Native Hawaiian and Other Pacific Islander
- 24. White; Asian; Some Other Race
- 25. White; Native Hawaiian and Other Pacific Islander; Some Other Race
- 26. Black or African American; American Indian and Alaska Native; Asian
- 27. Black or African American; American Indian and Alaska Native; Native Hawaiian and Other Pacific Islander
- 28. Black or African American; American Indian and Alaska Native; Some Other Race
- 29. Black or African American; Asian; Native Hawaiian and Other Pacific Islander
- 30. Black or African American; Asian; Some Other Race
- 31. Black or African American; Native Hawaiian and Other Pacific Islander; Some Other Race
- 32. American Indian and Alaska Native; Asian; Native Hawaiian and Other Pacific Islander
- 33. American Indian and Alaska Native; Asian; Some Other Race
- 34. American Indian and Alaska Native; Native Hawaiian and Other Pacific Islander; Some Other Race
- 35. Asian; Native Hawaiian and Other Pacific Islander; Some Other Race
- 36. White; Black or African American; American Indian and Alaska Native; Asian
- 37. White; Black or African American; American Indian and Alaska Native; Native Hawaiian and Other Pacific Islander
- 38. White; Black or African American; American Indian and Alaska Native; Some Other Race
- 39. White; Black or African American; Asian; Native Hawaiian and Other Pacific Islander
- 40. White; Black or African American; Asian; Some Other Race
- 41. White; Black or African American; Native Hawaiian and Other Pacific Islander; Some Other Race
- 42. White; American Indian and Alaska Native; Asian; Native Hawaiian and Other Pacific Islander
- 43. White; American Indian and Alaska Native; Asian; Some Other Race
- 44. White; American Indian and Alaska Native; Native Hawaiian and Other Pacific Islander; Some Other Race
- 45. White; Asian; Native Hawaiian and Other Pacific Islander; Some Other Race
- 46. Black or African American; American Indian and Alaska Native; Asian; Native Hawaiian and Other Pacific Islander
- 47. Black or African American; American Indian and Alaska Native; Asian; Some Other Race
- 48. Black or African American; American Indian and Alaska Native; Native Hawaiian and Other Pacific Islander; Some Other Race
- 49. Black or African American; Asian; Native Hawaiian and Other Pacific Islander; Some Other Race
- 50. American Indian and Alaska Native; Asian; Native Hawaiian and Other Pacific Islander; Some Other Race
- 51. White; Black or African American; American Indian and Alaska Native; Asian; Native Hawaiian and Other Pacific Islander
- 52. White; Black or African American; American Indian and Alaska Native; Asian; Some Other Race
- 53. White; Black or African American; American Indian and Alaska Native; Native Hawaiian and Other Pacific Islander; Some Other Race

#### Figure B-1.

#### Two or More Races (57 Possible Specified Combinations)—Con.

- 54. White; Black or African American; Asian; Native Hawaiian and Other Pacific Islander; Some Other Race
- 55. White; American Indian and Alaska Native; Asian; Native Hawaiian and Other Pacific Islander; Some Other Race
- 56. Black or African American; American Indian and Alaska Native; Asian; Native Hawaiian and Other Pacific Islander; Some Other Race
- 57. White; Black or African American; American Indian and Alaska Native; Asian; Native Hawaiian and Other Pacific Islander; Some Other Race

#### **Race Concepts**

Given the many possible ways of displaying data on race, data products will provide varying levels of detail. There are several additional concepts used to display race information for the six major race categories (White; Black or African American; American Indian or Alaska Native; Asian; Native Hawaiian or Other Pacific Islander; and Some Other Race) and the various details within these groups.

The concept "race *alone*" includes people who reported a single entry (e.g., Korean) and no other race, as well as people who reported two or more entries within the same major race group (e.g., Asian). For example, respondents who reported Korean and Vietnamese are part of the larger "Asian alone" race group.

The concept "race *alone or in combination*" includes people who reported a single race alone (e.g., Asian) and people who reported that race in combination with one or more of the other major race groups (e.g., White, Black or African American, American Indian and Alaska Native, Native Hawaiian and Other Pacific Islander, and Some Other Race). The concept "race *alone or in combination*" concept, therefore, represents the maximum number of people who reported as that race group, either alone or in combination with one or more additional race(s). The sum of the six individual race "alone-or-in-combination" categories may add to more than the total population because people who reported more than one race were tallied in each race category.

The concept "race *alone or in any combination*" applies only to detailed race groups, such as American Indian and Alaska Native tribes, detailed Asian groups, and detailed Pacific Islander groups. For example, Korean alone or in any combination includes people who reported a single response (e.g., Korean), people who reported Korean and another Asian group (e.g., Korean and Vietnamese), and people who reported Korean in combination with one or more other non-Asian race groups (e.g., White, Black or African American, American Indian and Alaska Native, Native Hawaiian and Other Pacific Islander, or Some Other Race).

**Coding of Write-In Entries**—The 2010 Census included an automated review, computer edit, and coding operation on a 100 percent basis for the write-in responses to the race question, similar to that used in Census 2000. There were two types of coding operations: 1) automated coding where a write-in response was automatically coded if it matched a write-in response already contained in a database known as the "master file" and 2) expert coding, which took place when a write-in response did not match an entry already on the master file and was sent to expert coders familiar with the subject matter. During the coding process, subject-matter specialists reviewed and coded written entries from the response areas on the race question: American Indian or Alaska Native, Other Asian, Other Pacific Islander, and Some Other Race. Up to 30 text characters were collected from each race write-in area, and up to two responses were coded and tabulated from each separate race write-in area.

**Comparability**—There are three changes to the race question for the 2010 Census. First, the note to respondents was changed to read, "Please answer BOTH Question 8 about Hispanic origin and Question 9 about race. For this census, Hispanic origins are not races." Second, the wording of the race question was changed from "What is this person's race? Mark 🗵 one or more races to indicate what this person considers

himself/herself to be" to "What is Person 1's race? Mark 🗵 one or more boxes." Third, examples were added to the "Other Asian" response categories (Hmong, Laotian, Thai, Pakistani, Cambodian, and so on) and the "Other Pacific Islander" response categories (Fijian, Tongan, and so on).

The treatment of ethnic or national origin write-in responses to the race question also was different. For Census 2000, data on single ancestry by race from the 1990 census were used to help make decisions about how to code ethnic or national origin responses into one or more race categories. Essentially, if 90 percent or more of people who reported a single, specific ancestry reported in a specific race category in 1990 (e.g., more than 90 percent of people indicating Haitian ancestry reported as Black in the question on race), then that race was used as the Census 2000 response. This 90 percent rule was not applied to write-in responses of American Indian and Alaska Native tribes, Asian groups, or Pacific Islander groups because the question on race was designed explicitly to obtain these types of responses. For example, a write-in response of "Haitian and Moroccan" was coded as "Black" and "Some Other Race." "Moroccan" was coded as "Some Other Race" because less than 90 percent of people indicating Moroccan ancestry reported in one specific race category in the question on race.

For the 2010 Census, ethnic or national origin write-in responses to the race question were coded into one or more of the five OMB race categories, according to the 1997 OMB definitions of race. For example, a 2010 Census write-in response of "Haitian and Moroccan" was coded as "Black" and "White" following OMB's definitions. If it was not possible to determine which OMB race category the ethnic group or national origin should be coded into, it was included in the "Some Other Race" category.

For more information about comparability to data collected in previous censuses, see Census 2000 Summary File 1 Technical Documentation prepared by the U.S. Census Bureau, 2001, at <www.census.gov /cen2000/doc/sf1.pdf>.

#### Sex

Individuals were asked to mark either "male" or "female" to indicate their sex. For most cases in which sex was not reported, the appropriate entry was determined from the person's given (i.e., first) name and household relationship. Otherwise, sex was allocated according to the relationship to the householder and the age of the person. (For more information on allocation, see "2010 Census: Operational Overview and Accuracy of the Data.")

**Sex Ratio**—The sex ratio represents the balance between the male and female populations. Ratios above 100 indicate a larger male population, and ratios below 100 indicate a larger female population. This measure is derived by dividing the total number of males by the total number of females and then multiplying by 100. It is rounded to the nearest tenth.

*Comparability*—A question on the sex of individuals has been asked of the total population in every census.

#### **Stepson or Stepdaughter**

See "Household Type and Relationship."

#### **Type of Institution**

See "Group Quarters."

#### LIVING QUARTERS

All living quarters are classified as either housing units or group quarters. Living quarters are usually found in structures that are intended for residential use, but they also may be found in structures intended for nonresidential use. Any place where someone lives is considered to be a living quarters, such as an apartment, dormitory, shelter for people experiencing homelessness, barracks, or nursing facility. Even tents, old railroad cars, and boats are considered to be living quarters if someone claims them as his or

her residence. Note that structures that do not meet the definition of a living quarters at the time of listing may meet the definition at the time of enumeration. Some types of structures, such as those cited in items 1 and 2 below, are included in address canvassing operations as place holders, with the final decision on their living quarters status made during enumeration. Other types of structures, such as those cited in items 3 and 4 below, are not included in the address canvassing operation.

The following examples are not considered living quarters:

- 1. Structures, such as houses and apartments, that resemble living quarters but are being used entirely for nonresidential purposes, such as a store or an office, or used for the storage of business supplies or inventory, machinery, or agricultural products, are not enumerated.
- Single units as well as units in multiunit residential structures under construction in which no one is living or staying are not considered living quarters until construction has reached the point where all exterior windows and doors are installed and final usable floors are in place. Units that do not meet these criteria are not enumerated.
- 3. Structures in which no one is living or staying that are open to the elements—that is, the roof, walls, windows, and/or doors no longer protect the interior from the elements—are not enumerated. Also, vacant structures with a posted sign indicating that they are condemned or they are to be demolished are not enumerated.
- 4. Boats, recreational vehicles (RVs), tents, caves, and similar types of shelter that no one is using as a usual residence are **not** considered living quarters and are not enumerated.

#### **Group Quarters**

Group quarters are places where people live or stay in a group living arrangement, which are owned or managed by an entity or organization providing housing and/or services for the residents. This is not a typical household-type living arrangement. These services may include custodial or medical care as well as other types of assistance, and residency is commonly restricted to those receiving these services. People living in group quarters are usually not related to each other.

Group quarters include such places as college residence halls, residential treatment centers, skilled-nursing facilities, group homes, military barracks, correctional facilities, and workers' dormitories.

#### **Institutional Group Quarters**

Institutional group quarters (group quarters type codes 101–106, 201–203, 301, 401–405) are facilities that house those who are primarily ineligible, unable, or unlikely to participate in the labor force while residents.

**Correctional Facilities for Adults (codes 101–106)**—Correctional facilities for adults include the following types:

*Federal detention centers (code 101)*—Federal detention centers are stand alone, generally multi-level, federally operated correctional facilities that provide "short-term" confinement or custody of adults pending adjudication or sentencing. These facilities may hold pretrial detainees, holdovers, sentenced offenders, and Immigration and Customs Enforcement (ICE) inmates, formerly called Immigration and Naturalization Service (INS) inmates. These facilities include Metropolitan Correctional Centers (MCCs), Metropolitan Detention Centers (MDCs), Federal Detention Centers (FDCs), Bureau of Indian Affairs Detention Centers, ICE Service Processing Centers, and ICE Contract Detention Facilities.

*Federal (code 102) and state (code 103) prisons*—Federal and state prisons are adult correctional facilities where people convicted of crimes serve their sentences. Common names include prison, penitentiary, correctional institution, federal or state correctional facility, and conservation camp. The prisons are classified by two types of control: 1) "federal" (operated by or for the Bureau of Prisons of

the U.S. Department of Justice) and 2) "state." Residents who are forensic patients or criminally insane are classified on the basis of where they resided at the time of enumeration. Patients in hospitals (units, wings, or floors) operated by or for federal or state correctional authorities are counted in the prison population. Other forensic patients will be enumerated in psychiatric hospital units and floors for long-term non-acute patients. This category may include privately operated correctional facilities.

Local jails and other municipal confinement facilities (code 104)—Local jails and other municipal confinement facilities are correctional facilities operated by or for counties, cities, and American Indian and Alaska Native tribal governments. These facilities hold adults detained pending adjudication and/ or people committed after adjudication. This category also includes work farms and camps used to hold people awaiting trial or serving time on relatively short sentences. Residents who are forensic patients or criminally insane are classified on the basis of where they resided at the time of enumeration. Patients in hospitals (units, wings, or floors) operated by or for local correctional authorities are counted in the jail population. Other forensic patients will be enumerated in psychiatric hospital units and floors for long-term non-acute care patients. This category may include privately operated correctional facilities.

*Correctional residential facilities (code 105)*—Correctional residential facilities are community-based facilities operated for correctional purposes. The facility residents may be allowed extensive contact with the community, such as for employment or attending school, but are obligated to occupy the premises at night. Examples of correctional residential facilities are halfway houses, restitution centers, and prerelease, work release, and study centers.

*Military disciplinary barracks and jails (code 106)*—Military disciplinary barracks and jails are correctional facilities managed by the military to hold those awaiting trial or convicted of crimes.

#### Juvenile Facilities (codes 201–203)—Juvenile facilities include the following:

*Group homes for juveniles (non-correctional) (code 201)*—Group homes for juveniles include communitybased group living arrangements for youth in residential settings that are able to accommodate three or more clients of a service provider. The group home provides room and board and services, including behavioral, psychological, or social programs. Generally, clients are not related to the caregiver or to each other. Examples of non-correctional group homes for juveniles are maternity homes for unwed mothers, orphanages, and homes for abused and neglected children in need of services. Group homes for juveniles do not include residential treatment centers for juveniles or group homes operated by or for correctional authorities.

*Residential treatment centers for juveniles (non-correctional) (code 202)*—Residential treatment centers for juveniles include facilities that provide services primarily to youth on-site in a highly structured live-in environment for the treatment of drug/alcohol abuse, mental illness, and emotional/behavioral disorders. These facilities are staffed 24 hours a day. The focus of a residential treatment center is on the treatment program. Residential treatment centers for juveniles do not include facilities operated by or for correctional authorities.

*Correctional facilities intended for juveniles (code 203)*—Correctional facilities intended for juveniles include specialized facilities that provide strict confinement for their residents and detain juveniles awaiting adjudication, commitment or placement, and/or those being held for diagnosis or classification. Also included are correctional facilities where residents are permitted contact with the community for purposes such as attending school or holding a job. Examples of correctional facilities intended for juveniles are residential training schools and farms, reception and diagnostic centers, group homes operated by or for correctional authorities, detention centers, and boot camps for juvenile delinquents.

**Nursing Facilities/Skilled-Nursing Facilities (code 301)**—Nursing facilities/Skilled-nursing facilities include facilities licensed to provide medical care with 7-day, 24-hour coverage for people requiring

long-term non-acute care. People in these facilities require nursing care, regardless of age. Either of these types of facilities may be referred to as nursing homes.

**Other Institutional Facilities (codes 401–405)**—Other institutional facilities include the following:

*Mental (psychiatric) hospitals and psychiatric units in other hospitals (code 401)*—Mental (psychiatric) hospitals and psychiatric units in other hospitals include psychiatric hospitals, units and floors for long-term non-acute care patients. The primary function of the hospital, unit, or floor is to provide diagnostic and treatment services for long-term non-acute patients who have psychiatric-related illness. All patients are enumerated in this category.

Hospitals with patients who have no usual home elsewhere (code 402)—Hospitals with patients who have no usual home elsewhere include hospitals that have any patients who have no exit or disposition plan, or who are known as "boarder patients" or "boarder babies." All hospitals are eligible for inclusion in this category except psychiatric hospitals, units, wings, or floors operated by federal, state, or local correctional authorities. Patients in hospitals operated by these correctional authorities will be counted in the prison or jail population. Psychiatric units and hospice units in hospitals are also excluded. Only patients with no usual home elsewhere are enumerated in this category.

*In-patient hospice facilities (both free-standing and units in hospitals) (code 403)*—In-patient hospice facilities (both free-standing and units in hospitals) include facilities that provide palliative, comfort, and supportive care for terminally ill patients and their families. Only patients with no usual home elsewhere are tabulated in this category.

*Military treatment facilities with assigned patients (code 404)*—Military treatment facilities with assigned patients include military hospitals and medical centers with active duty patients assigned to the facility. Only these patients are enumerated in this category.

*Residential schools for people with disabilities (code 405)*—Residential schools for people with disabilities include schools that provide the teaching of skills for daily living, education programs, and care for students with disabilities in a live-in environment. Examples of residential schools for people with disabilities are residential schools for the physically or developmentally disabled.

#### **Noninstitutional Group Quarters**

Noninstitutional group quarters (group quarters type codes 501, 601, 602, 701, 702, 704, 706, 801, 802, 900, 901, 903, 904) are facilities that house those who are primarily eligible, able, or likely to participate in the labor force while residents.

**College/University Student Housing (code 501)**—College/University student housing includes residence halls and dormitories, which house college and university students in a group living arrangement. These facilities are owned, leased, or managed either by a college, university, or seminary, or by a private entity or organization. Fraternity and sorority housing recognized by the college or university are included as college student housing. However, students attending the U.S. Naval Academy, U.S. Military Academy (West Point), U.S. Coast Guard Academy, and U.S. Air Force Academy are counted in military group quarters.

**Military Quarters (codes 601 and 602)**—Military quarters (code 601) are facilities that include military personnel living in barracks (including "open" barrack transient quarters) and dormitories and military ships (code 602). Patients assigned to Military Treatment Facilities and people being held in military disciplinary barracks and jails are not enumerated in this category. Patients in Military Treatment Facilities with no usual home elsewhere are not enumerated in this category.

Other Noninstitutional Facilities (codes 701, 702, 704, 706, 801, 802, 900, 901, 903, and 904)—Other noninstitutional facilities include the following:

*Emergency and transitional shelters (with sleeping facilities) for people experiencing homelessness (code 701)*—Emergency and transitional shelters (with sleeping facilities) for people experiencing homelessness are facilities where people experiencing homelessness stay overnight. These include:

- 1. Shelters that operate on a first-come, first-serve basis where people must leave in the morning and have no guaranteed bed for the next night.
- 2. Shelters where people know that they have a bed for a specified period of time (even if they leave the building every day).
- 3. Shelters that provide temporary shelter during extremely cold weather (such as churches). This category does not include shelters that operate only in the event of a natural disaster.

Examples are emergency and transitional shelters; missions; hotels and motels used to shelter people experiencing homelessness; shelters for children who are runaways, neglected, or experiencing homelessness; and similar places known to have people experiencing homelessness.

Soup kitchens, regularly scheduled mobile food vans, and targeted non-sheltered outdoor locations (codes 702, 704, and 706)—This category includes soup kitchens that offer meals organized as food service lines or bag or box lunches for people experiencing homelessness; street locations where mobile food vans regularly stop to provide food to people experiencing homelessness; and targeted non-sheltered outdoor locations where people experiencing homelessness live without paying to stay. This also would include persons staying in pre-identified car, recreational vehicle (RV), and tent encampments. Targeted non-sheltered outdoor locations must have a specific location description; for example, "the Brooklyn Bridge at the corner of Bristol Drive," "the 700 block of Taylor Street behind the old warehouse," or the address of the parking lot being utilized.

*Group homes intended for adults (code 801)*—Group homes intended for adults are community-based group living arrangements in residential settings that are able to accommodate three or more clients of a service provider. The group home provides room and board and services, including behavioral, psychological, or social programs. Generally, clients are not related to the caregiver or to each other. Group homes do not include residential treatment centers or facilities operated by or for correctional authorities.

*Residential treatment centers for adults (code 802)*—Residential treatment centers for adults provide treatment on-site in a highly structured live-in environment for the treatment of drug/alcohol abuse, mental illness, and emotional/behavioral disorders. They are staffed 24 hours a day. The focus of a residential treatment center is on the treatment program. Residential treatment centers do not include facilities operated by or for correctional authorities.

*Maritime/Merchant vessels (code 900)*—Maritime/merchant vessels include U.S. owned and operated flag vessels used for commercial or noncombatant government-related purposes at U.S. ports, on the sea, or on the Great Lakes.

*Workers' group living quarters and Job Corps centers (code 901)*—Workers' group living quarters and Job Corps centers include facilities such as dormitories, bunkhouses, and similar types of group living arrangements for agricultural and non-agricultural workers. This category also includes facilities that provide a full-time, year-round residential program offering a vocational training and employment program that helps young people 16 to 24 years old learn a trade, earn a high school diploma or GED, and get help finding a job. Examples are group living quarters at migratory farm-worker camps, construction workers' camps, Job Corps centers, and vocational training facilities.

*Living quarters for victims of natural disasters (code 903)*—Living quarters for victims of natural disasters are temporary group living arrangements established as a result of natural disasters.

*Religious group quarters and domestic violence shelters (code 904)*—Religious group quarters are living quarters owned or operated by religious organizations that are intended to house their members in

a group living situation. This category includes such places as convents, monasteries, and abbeys. Living quarters for students living or staying in seminaries are classified as college student housing, not religious group quarters. Domestic violence shelters are community-based homes, shelters, or crisis centers that provide housing for people who have sought shelter from household violence and who may have been physically abused.

**Comparability**—Due to the consolidation of group quarters types and general streamlining of the definitions, several changes have been implemented in the 2010 Census group quarters definitions and type codes that are reflected in 2010 Census data products.

As in Census 2000, group quarters are either institutional group quarters or noninstitutional group quarters.

*Institutional group quarters* are facilities that house those who are primarily ineligible, unable, or unlikely to participate in the labor force while residents. This definition has been simplified since the 1990 and 2000 Censuses (both used the same definition, which focused on institutions providing formally authorized, supervised care or custody) to focus on labor force participation.

The phrase "institutionalized persons" in the 1990 Census data was changed to "institutionalized population" in Census 2000 and continues in the 2010 Census.

*Correctional facilities for adults*—In the 2010 Census data products, the Census 2000 term "other type of correctional institutions" is categorized as "correctional residential facilities."

Juvenile facilities—Those group quarters categorized as "homes for abused, dependent, and neglected children" (public, private, or ownership unknown) in the Census 2000 data products are categorized as "group homes for juveniles (non-correctional)" in the 2010 Census data products. Those categorized in "training schools" (public, private, and ownership unknown), "detention centers, reception or diagnostic centers," and "type of juvenile institution unknown" in Census 2000 data products are categorized in the 2010 Census data products as "correctional facilities intended for juveniles" (i.e., training schools and farms, reception and diagnostic centers, detention centers, boot camps and group homes operated by or for correctional authorities).

*Nursing facilities/skilled-nursing facilities*—In the 2010 Census data products, all nursing homes are categorized as "nursing facilities/skilled-nursing facilities."

*Other institutional facilities*—Those group quarters categorized as "schools, hospitals, or wards for the physically handicapped" in Census 2000 data products are categorized as "residential schools for people with disabilities" in the 2010 Census data products. "Military hospitals or wards for chronically ill" are classified as "military treatment facilities with assigned patients" in the 2010 Census data products. Also, what were called "military hospitals with patients who have no usual home elsewhere" in Census 2000 data products are categorized as "hospitals with patients who have no usual home elsewhere" in 2010 Census data products. "Hospices or homes for the chronically ill or other hospitals or wards for chronically ill" are categorized in the 2010 Census data products as "in-patient hospice facilities." "Hospitals and wards for drug/alcohol abuse" and "mentally ill (psychiatric) hospitals or wards" are categorized in the 2010 Census data products as "mental (psychiatric) hospitals and psychiatric units in other hospitals."

The phrase "staff residents" was used for staff living in institutions in both the 1990 and 2000 Censuses. In Census 2000, staff living in institutions included those living in "agricultural workers' dormitories," "other workers' dormitories," "Job Corps and vocational training facilities," "dormitories for nurses and interns in military hospitals," and "dormitories for nurses and interns in general hospitals." In the 2010 Census, all these groups are categorized as "workers' group living quarters and Job Corps centers."

*Noninstitutional group quarters*—In the 1990 Census, the Census Bureau used the phrase "other persons in group quarters" for people living in noninstitutionalized group quarters. In 2000, this group was referred to for the first time as the "noninstitutionalized population." In 2010, this population continues

to be referred to as the noninstitutionalized population. Noninstitutional group quarters are facilities that house those who are primarily eligible, able, or likely to participate in the labor force while a resident.

As of Census 2000, the Census Bureau dropped the rule of classifying ten or more unrelated people living together as living in noninstitutional group quarters. This rule was used in the 1990 and 1980 Censuses. In the 1970 Census, the criteria was six or more unrelated people.

*College/University student housing*—In the 2010 Census, residence halls and dormitories, which house college and university students in a group living arrangement, may be owned, leased, or managed either by a college, university, or seminary or by a private entity or organization. In Census 2000, these types of facilities had to be owned by the college or university.

*Military quarters*—In 1960 data products, people in military barracks were shown only for men. Starting in 1970 and to the present, data are available for both men and women in military barracks. What were classified as "transient quarters for temporary residents (military or civilian)" in Census 2000 data products no longer include the civilian population, and the military residents are tabulated in "military quarters" in 2010 Census data products.

*Other noninstitutional facilities*—In the 2010 Census, "workers group living quarters and Job Corps centers" are comprised of the following Census 2000 group quarters types: "agriculture workers' dormitories," "other workers' dormitories," "Job Corps and vocational training facilities," and "dormitories for nurses and interns in hospitals (general and military)." As in Census 2000 and also in 1990, workers' dormitories were classified as group quarters regardless of the number of people sharing the dormitory. In 1980, ten or more unrelated people had to share the dorm for it to be classified as a group quarters.

In the 2010 Census, "emergency and transitional shelters (with sleep facilities) for people experiencing homelessness" includes the Census 2000 categories "emergency and transitional shelters" and "shelters for children who are runaways, neglected, or without conventional housing."

In the 2010 Census, "religious group quarters" are combined with "shelters for abused women (or shelters against domestic violence)" to make the category "religious group quarters and domestic violence shelters."

In the 2010 Census data products, the category "group homes intended for adults (non-correctional)" consists of the following group quarters types (as listed in Census 2000): "homes for the mentally ill," "homes for the mentally retarded," "homes for the physically handicapped," "residential care facilities providing protective oversight," and "other group homes." "Homes or halfway houses for drug/alcohol abuse" are categorized as "residential treatment centers for adults (non-correctional)."

The following group quarters types that were included in Census 2000 are no longer classified as group quarters in the 2010 Census: "military hotels/campgrounds," "transient locations," and "other household living situations '-dangerous encampments."

Like in Census 2000, rooming and boarding houses are classified as housing units in the 2010 Census. In the 1990 Census, these were considered group quarters.

#### **Housing Units**

A housing unit is a living quarters in which the occupant or occupants live separately from any other individuals in the building and have direct access to their living quarters from outside the building or through a common hall. Housing units are usually houses, apartments, mobile homes, groups of rooms, or single rooms that are occupied as separate living quarters. They are residences for single individuals, groups of individuals, or families who live together. A single individual or a group living in a housing unit is defined to be a household. Additional details about housing for the elderly population and group homes are provided in the section "Housing for the Older Population."

For vacant housing units, the criteria of separateness and direct access are applied to the intended occupants whenever possible. Nontraditional living quarters such as boats, RVs, and tents are considered to be housing units **only** if someone is living in them and they are either the occupant's usual residence or the occupant has no usual residence elsewhere. These nontraditional living arrangements are not considered to be housing units if they are vacant.

Housing units are classified as being either occupied or vacant.

**Occupied Housing Unit**—A housing unit is classified as occupied if it is the usual place of residence of the individual or group of individuals living in it on Census Day, or if the occupants are only temporarily absent, such as away on vacation, in the hospital for a short stay, or on a business trip, and will be returning.

The occupants may be an individual, a single family, two or more families living together, or any other group of related or unrelated individuals who share living arrangements.

Occupied rooms or suites of rooms in hotels, motels, and similar places are classified as housing units only when occupied by permanent residents; that is, occupied by individuals who consider the hotel their usual place of residence or who have no usual place of residence elsewhere. However, when rooms in hotels and motels are used to provide shelter for people experiencing homelessness, they are not housing units. Rooms used in this way are considered group quarters.

**Vacant Housing Unit**—A housing unit is classified as vacant if no one is living in it on Census Day, unless its occupant or occupants are only temporarily absent—such as away on vacation, in the hospital for a short stay, or on a business trip—and will be returning.

Housing units temporarily occupied at the time of enumeration entirely by individuals who have a usual residence elsewhere are classified as vacant. When housing units are vacant, the criteria of separateness and direct access are applied to the intended occupants whenever possible. If that information cannot be obtained, the criteria are applied to the previous occupants.

Boats, RVs, tents, caves, and similar shelter that no one is using as a usual residence are **not** considered living quarters and therefore are not enumerated at all.

**Housing for the Older Population**—Housing specifically for the older population has become more and more prevalent and is being identified by many different names. Living quarters in these facilities, unless they meet the definition of skilled nursing facilities, are housing units, with each resident's living quarters considered a separate housing unit if it meets the housing unit definition of direct access. These residential facilities may be referred to as senior apartments, active adult communities, congregate care, continuing care retirement communities, independent living, board and care, or assisted living. People may have to meet certain criteria to be able to live in these facilities, but once accepted as residents they have unrestricted access to and from their units to the outside.

Housing units and group quarters may coexist under the same entity or organization and in some situations, actually share the same structure. An assisted living facility complex may have a skilled nursing floor or wing that meets the definition of a nursing facility and is, therefore, a group quarters, while the rest of the living quarters in the facility are considered to be housing units. Congregate care facilities and continuing care retirement communities often consist of several different types of living quarters, with varying services and levels of care. Some of the living quarters in these facilities and communities are considered to be group quarters, depending on which definition they meet.

**Comparability**—The first Census of Housing in 1940 established the "dwelling unit" concept. Although the term became "housing unit" and the definition was modified slightly in succeeding censuses, the housing unit definition remained essentially comparable between 1940 and 1990. Since 1990, two changes were made to the housing unit definition.

The first change eliminated the concept of "eating separately." The elimination of the eating criterion is more in keeping with the United Nations' definition of a housing unit that stresses the entire concept of separateness rather than the specific "eating" element. Although the "eating separately" criterion previously was included in the definition of a housing unit, the data needed to distinguish whether the occupants ate separately from any other people in the building were not collected. (Questions that asked households about their eating arrangements have not been included in the census since 1970.) Therefore, the current definition better reflects the information that is used in the determination of a housing unit.

The second change for Census 2000 and the 2010 Census eliminated the "number of nonrelatives" criterion; that is, "9 or more people unrelated to the householder" which caused a conversion of housing units to group quarters. This change was prompted by the following considerations: 1) there were relatively few such conversions made as a result of this rule in 1990; 2) household relationship and housing data were lost by converting these units to group quarters; and 3) there was no empirical support for establishing a particular number of nonrelatives as a threshold for these conversions.

In 1960, 1970, and 1980, vacant rooms in hotels, motels, and other similar places where 75 percent or more of the accommodations were occupied by permanent residents were counted as part of the housing inventory. However, an evaluation of the data collection procedures prior to the 1990 Census indicated that the concept of permanency was a difficult and confusing procedure for enumerators to apply correctly. Consequently, in the 1990 Census, vacant rooms in hotels, motels, and similar places were not counted as housing units. In Census 2000 and the 2010 Census, we continued the procedure adopted in 1990.

## HOUSING CHARACTERISTICS

#### **Household Size**

This question is based on the count of people in occupied housing units. All people occupying the housing unit are counted, including the householder, occupants related to the householder, and lodgers, roomers, boarders, and so forth.

**Average Household Size of Occupied Unit**—The average household size of an occupied unit is a measure obtained by dividing the number of people living in occupied housing units by the total number of occupied housing units. This measure is rounded to the nearest hundredth.

**Average Household Size of Owner-Occupied Unit**—The average household size of an owner-occupied unit is a measure obtained by dividing the number of people living in owner-occupied housing units by the total number of owner-occupied housing units. This measure is rounded to the nearest hundredth.

**Average Household Size of Renter-Occupied Unit**—The average household size of a renter-occupied unit is a measure obtained by dividing the number of people living in renter-occupied housing units by the total number of renter-occupied housing units. This measure is rounded to the nearest hundredth.

#### Tenure

Tenure was asked at all occupied housing units. All occupied housing units are classified as either owneroccupied or renter-occupied.

**Owner-Occupied**—A housing unit is owner-occupied if the owner or co-owner lives in the unit even if it is mortgaged or not fully paid for. The owner or co-owner must live in the unit and usually is Person 1 on the questionnaire. The unit is "Owned by you or someone in this household with a mortgage or loan" if it is being purchased with a mortgage or some other debt arrangement, such as a deed of trust, trust deed, contract to purchase, land contract, or purchase agreement. The unit is also considered owned with a mortgage if it is built on leased land and there is a mortgage on the unit.

A housing unit is "Owned by you or someone in this household free and clear (without a mortgage or loan)" if there is no mortgage or other similar debt on the house, apartment, or mobile home, including

units built on leased land if the unit is owned outright without a mortgage. Although most tables show total owner-occupied counts, selected tables separately identify the two owner categories.

**Renter-Occupied**—All occupied housing units which are not owner-occupied, whether they are rented or occupied without payment of rent, are classified as renter-occupied. "Rented" includes units in continuing care, sometimes called life care arrangements. These arrangements usually involve a contract between one or more individuals and a service provider guaranteeing the individual shelter, usually an apartment, and services, such as meals or transportation to shopping or recreation. The "no rent paid" category includes units provided free by friends or relatives or in exchange for services, such as a resident manager, caretaker, minister, or tenant farmer. Housing units on military bases are also classified in the "No rent paid" category.

**Comparability**—Data on tenure have been collected since 1890. In 1990, the response categories were expanded to allow the respondent to report whether the unit was owned with a mortgage or loan, or free and clear (without a mortgage). The distinction between units owned with a mortgage and units owned free and clear was added in 1990 to improve the count of owner-occupied units. Research after the 1980 Census indicated some respondents did not consider their units owned if they had a mortgage. In Census 2000, we continued with the same tenure categories used in the 1990 Census. In 2010, the instruction "Include home equity loans" was added following the response category "Owned by you or someone in this household with a mortgage or loan?" Additional changes included revising the wording of two response categories from "Rented for cash rent?" to "Rented?" and "Occupied without payment of cash rent?" to "Occupied without payment of rent?"

#### Vacancy Status

The data on vacancy status were obtained from Enumerator Questionnaire item C. Vacancy status and other characteristics of vacant units were determined by census enumerators obtaining information from landlords, owners, neighbors, rental agents, and others. Vacant units are subdivided according to their housing market classification as follows:

**For Rent**—These are vacant units offered "for rent" and vacant units offered either "for rent" or "for sale."

**Rented, Not Occupied**—These are vacant units rented but not yet occupied, including units where money has been paid or agreed upon, but the renter has not yet moved in.

**For Sale Only**—These are vacant units being offered "for sale only," including units in cooperatives and condominium projects if the individual units are offered "for sale only." If units are offered either "for rent" or "for sale," they are included in the "for rent" classification.

**Sold, Not Occupied**—These are vacant units sold but not yet occupied, including units that have been sold recently, but the new owner has not yet moved in.

**For Seasonal, Recreational, or Occasional Use**—These are vacant units used or intended for use only in certain seasons or for weekends or other occasional use throughout the year. Seasonal units include those used for summer or winter sports or recreation, such as beach cottages and hunting cabins. Seasonal units also may include quarters for such workers as herders and loggers. Interval ownership units, sometimes called shared-ownership or time-sharing condominiums, also are included here.

**For Migrant Workers**—These include vacant units intended for occupancy by migratory workers employed in farm work during the crop season. (Work in a cannery, freezer plant, or food-processing plant is not farm work.)

**Other Vacant**—If a vacant unit does not fall into any of the categories specified above, it is classified as "Other vacant." For example, this category includes units held for occupancy by a caretaker or janitor and units held for personal reasons of the owner.

**Homeowner Vacancy Rate**—The homeowner vacancy rate is the proportion of the homeowner inventory that is vacant "for sale." It is computed by dividing the number of vacant units "for sale only" by the sum of the owner-occupied units, vacant units that are "for sale only," and vacant units that have been sold but not yet occupied, and then multiplying by 100. This measure is rounded to the nearest tenth.

**Rental Vacancy Rate**—The rental vacancy rate is the proportion of the rental inventory that is vacant "for rent." It is computed by dividing the number of vacant units "for rent" by the sum of the renter-occupied units, vacant units that are "for rent," and vacant units that have been rented but not yet occupied, and then multiplying by 100. This measure is rounded to the nearest tenth.

**Available Housing Vacancy Rate**—The available housing vacancy rate is the proportion of the housing inventory that is vacant-for-sale only and vacant-for-rent. It is computed by dividing the sum of vacant-for-sale-only housing units and vacant-for-rent housing units, by the sum of occupied units, vacant-for-sale-only housing units, vacant-sold-not-occupied housing units, vacant-for-rent housing units, vacant-for-rent housing units, vacant-for-rent housing units, vacant-for-sale-only housing units, and then multiplying by 100. This measure is rounded to the nearest tenth.

**Comparability**—Data on vacancy status have been collected since 1940. Since 1990, we have used the category "For seasonal, recreational, or occasional use." In earlier censuses, separate categories were used to collect data on these types of vacant units. Also, in 1970 and 1980, housing characteristics generally were presented only for year-round units. Beginning in 1990 and continuing into Census 2000, housing characteristics are shown for all housing units. Census 2000 used a single vacancy status category for units that were either "Rented or sold, not occupied." In 2010, we used two separate categories "Rented, not occupied" and "Sold, not occupied." This change provided consistency with the American Community Survey and the Housing Vacancy Survey. These revised categories were incorporated in the calculations of the homeowner vacancy, rental vacancy, and the available housing vacancy rates.

#### **DERIVED MEASURES**

Census data products include various derived measures, such as medians, means, and percentages, as well as certain rates and ratios. Derived measures that round to less than 0.1 are not shown but indicated as zero.

#### Area Measurement and Density

The 2010 Census summary file geographic header record provides the size, in square meters, of geographic entities for which the U.S. Census Bureau tabulates and disseminates data. Land area is shown in Field Name AREALAND (starting position 199) and water area in Field Name AREAWATR (starting position 213). To convert square meters to square kilometers, divide by 1,000,000; to convert square kilometers to square miles, divide by 2,589988; to convert square meters to square miles, divide by 2,589,988.

Population density (average number of people per square mile) is calculated by dividing the number of people in a specified geographic area by its land area in square miles.

Housing unit density (average number of housing units per square mile) is calculated by dividing the number of housing units in a specified geographic area by its land area in square miles.

#### Average

See "Mean."

#### Interpolation

Interpolation is frequently used to calculate medians or quartiles and to approximate standard errors from tables based on interval data. Different kinds of interpolation may be used to estimate the value of a function between two known values, depending on the form of the distribution. The most common distributional assumption is that the data are linear, resulting in linear interpolation.

#### Mean

This measure represents an arithmetic average of a set of values. It is derived by dividing the sum (or aggregate) of a group of numerical items by the total number of items in that group. For example, average family size is obtained by dividing the number of people in families by the total number of families (or family householders). (Additional information on means and aggregates is included in the separate explanations of many of the population and housing subjects.)

#### Median

This measure represents the middle value (if n is odd) or the average of the two middle values (if n is even) in an ordered list of n data values. The median divides the total frequency distribution into two equal parts: one-half of the cases falling below the median and one-half above the median. Each median is calculated using a standard distribution. The standard distribution for the calculation of median age is:

## Age [116] Under 1 year 1 year 2 years 3 years 4 years 5 years . . . 112 years 113 years 114 years 115 years and over

(For more information, see "Interpolation.")

Jam values will be assigned whenever the median falls in an open-ended interval. For example, if the median age value fell in the open-ended category 115 years and over, the value displayed would be 115+. The presentation of jam values will vary between products and types of media.

For data products displayed in American FactFinder, publications, or in display table format, medians that fall in the upper-most category of an open-ended distribution will be shown with a plus symbol (+) appended, and medians that fall in the lowest category of an open-ended distribution will be shown with a minus symbol (–) appended. For other data products and data files that are downloaded by users (i.e., FTP files), plus and minus signs will not be appended.

## Percentage

This measure is calculated by taking the number of items in a group possessing a characteristic of interest and dividing by the total number of items in that group, and then multiplying by 100.

#### Rate

This is a measure of occurrences in a given period of time divided by the possible number of occurrences during that period. For example, the homeowner vacancy rate is calculated by dividing the number of vacant units "for sale only" by the sum of owner-occupied units, vacant units that are "for sale only," and vacant units that have been sold but not yet occupied, and then multiplying by 100. Rates are sometimes presented as percentages.

# Appendix C. Data Collection and Processing Procedures

## CONTENTS

2010	Census Mission and Scope	C-1
Six O	perational Planning Categories	C-2
1.	Provide Support	C-2
2.	Establish Where to Count	C-3
3.	Collect and Integrate Respondent Information	C-4
4.	Provide Census Results	C-5
5.	Measure Census Coverage	C-5
6.	Analyze and Research the Census	C-6
Thum	nbnail Descriptions of 2010 Census Operations	C-7
Timel	line of 2010 Census Operations	C-9
Lists	of States' Services by Each Regional Office	C-10

## **2010 CENSUS MISSION AND SCOPE**

Beginning with the Congressional Act of March 6, 1902, the U.S. Census Bureau was legally established as the "official" data collector for the United States of America. The Census Bureau routinely conducts multiple national, large-scale household surveys and censuses to provide the Administration; Congress; state, local, and tribal planners; the business community; trade associations; academicians; and other data users with a vast array of essential information. Most notable is the every 10-year (decennial) census of population and housing.

This section provides an overview of operations and systems in the 2010 Census of Population and Housing. To assist in understanding terms in the descriptions of many operations or to learn more about the 2010 Census, please refer to <www.2010census.gov> or the official 2010 Census glossary of acronyms, where detailed definitions of terms and acronyms can be found at <www.census.gov/dmd /www/glossary.html>. Thumbnail descriptions are found in this section as well as the operational timeline for the operations and the contact information for the 12 regional offices.

The mission, upon which we define the requirements and build the systems, is "the 2010 Census will conduct a census of population and housing, and disseminate the data to the President, the States, and to the American people." The scope of the 2010 Census is as follows:

- The 2010 Census shall cover the 50 states, the District of Columbia, Puerto Rico, the U.S. Virgin Islands, the Commonwealth of the Northern Mariana Islands, Guam, the Pacific Island Area of American Samoa, and Federally Affiliated Americans overseas.
- The Census Day for the 2010 Census shall be April 1, 2010; have a boundary reference date of January 1, 2010; and deliver apportionment counts to the President by December 31, 2010, and redistricting counts to the states by April 1, 2011.
- The 2010 Census concludes upon delivery of all products and the subsequent headquarters closeout activities ending September 30, 2013.

The focus of this section is the 2010 Census. It does not include descriptions of the American Community Survey or the Master Address File/Topographically Integrated Geographic Encoding and Referencing (MAF/TIGER®) database Enhancement Program. It should also be noted that from a strategy and

operational perspective, Puerto Rico is treated the same as the 50 States and the District of Columbia, with the exception of language (Spanish) and minor program modifications.

## SIX OPERATIONAL PLANNING CATEGORIES

The forty-four 2010 Census operations and operation groups are categorized into 1 of the 6 categories based on the similarity of their missions. High-level descriptions of the operational planning categories are:

- 1. **Provide Support**—This category is concerned with supporting operations of the 2010 Census through the organization and operation of the census business processes that make the census mission possible. Activities include operational support, planning and management support, as well as infrastructure support and system design, development, and testing.
- 2. **Establish Where to Count**—This category is concerned with gathering and compiling the needed inputs to ensure the completeness of the geographic and address data that make up the framework for the census, as well as establishing the respondent data collection universe for the census itself. These activities provide the basis for the work done to collect respondent information.
- 3. **Collect and Integrate Respondent Information**—This category is concerned with the actual collection of census respondent information as derived through processing completed census forms delivered by the U.S. Postal Service or gathered through field enumeration activities.
- 4. **Provide Census Results**—This category is concerned with the refinement of collected census response data and dissemination of census results. Response data collected from census forms processing and field enumeration are refined and edited to produce an accurate count with complete data characteristics. These counts with characteristic data are then summarized, which removes personally identifiable information. A wide array of census products are then produced and disseminated.
- 5. **Measure Census Coverage**—This category includes coverage measurement operations that are separate from and independent of the census operations. They are designed to provide estimates of net coverage error and omissions and erroneous enumerations for persons in housing units and for the housing units themselves. These activities provide the needed inputs, which allow census coverage to be measured.
- 6. **Analyze and Research the Census**—This category includes 2010 Census assessments, evaluations, and experiments. Assessments are used to document final volumes and rates for individual operations or processes, using data from production files and activities; quality control files and activities; and information collected from debriefings and lessons learned. Evaluations analyze the outcomes of pre-specified census operations, such as the effectiveness of integrated communications. Experiments are studies that occur during the census to learn about new or different methodologies which inform the 2020 Census design.

#### 1. Provide Support

The Provide Support operational planning category includes the operations that sustain the 2010 Census through activities that allow the data collection operations to run smoothly and efficiently. These activities include planning and management support, security, public communications, language translation, materials support, infrastructure support, and management of system design, development, and deployment.

1. **2010 Census Management Operations**—Responsible for the planning and implementation of all 2010 Census operations.

- 2. **Content and Forms Design Operation**—Responsible for the design and content of questionnaires and other materials in order to generate high and consistent response rates across all 2010 Census operations.
- 3. **Security, Privacy, and Confidentiality Operations**—Ensures that all 2010 Census operations adhere to the appropriate security, privacy, and confidentiality policies and regulations.
- 4. **Field Infrastructure Support Operations**—Supports all 2010 Census field data collection operations through staffing, office space and computing infrastructure deployment and support, and supply and material distribution.
- 5. **Language Services Operations**—Supports the language needs of the 2010 Census operations by translating materials to the over 40 languages targeted for 2010 Census.
- 6. **Integrated Communications Services Operation**—Responsible for educating, creating awareness and motivating persons to participate by responding to the 2010 Census.

#### 2. Establish Where to Count

The Establish Where to Count operational planning category includes the operations that perform activities to gather and compile the geographic and address data that make up the framework for the 2010 Census. This includes activities that create and manage the respondent data collection universes for the census data collection operations.

- 7. **Geographic Updating and Delineation Operation**—Determines, delineates, and updates the geographic area boundaries for data collection.
- 8. Administrative Records Updating Operation—Uses administrative records sources from the U.S. Postal Service (USPS), local governments, and independent organizations to ensure the address list is as complete as possible.
- 9. Local Update of Census Addresses (LUCA) Operation—Provides the opportunity for tribal, state, and local governments to review and comment on the Census Bureau's address list to ensure an accurate and complete enumeration of their communities.
- 10. **New Construction Operation**—Provides the opportunity for tribal and local governments to report newly constructed living quarters in the enumeration areas where the Census Bureau delivers questionnaires using the USPS.
- 11. Address Canvassing Field Operation—Collects updated living quarters addresses, geographic features, and spatial information, including the verified LUCA updates.
- 12. **Group Quarters Validation Field Operation**—Classifies "Other Living Quarters" as a group quarters or non-group quarters, then assigns a group quarters type code which will be utilized by other operations.
- 13. **Update/Leave Operation**—For geographic areas where mail delivery problems are anticipated, Update/Leave field operations hand deliver questionnaires to housing units and update address lists and maps if inconsistencies are found.
- 14. **Field Verification Field Operation**—Verifies the existence of respondent-provided housing unit addresses that have not been confirmed by a Census Bureau employee and also verifies potential duplicate housing units identified in Response Processing.
- 15. **Non-ID Processing Operation**—Associates census identification numbers with completed respondent-generated questionnaires that do not have a preassigned census identification number but have a respondent-provided address.

- 16. Geographic Data Processing Production (GDP) Operation—Maintains the MAF/TIGER® system, which is the repository for spatial and address data, and provides spatial and address products for 2010 Census operations.
- 17. **Universe Control and Management Production Operation**—Creates and manages the respondent data collection universes for census data collection operations using a database of GDP-provided census addresses and related information.

#### 3. Collect and Integrate Respondent Information

The Collect and Integrate Respondent Information operational planning category includes the operations that collect census respondent information through processing completed census forms delivered by the USPS or gathered through field enumeration activities.

- 18. Forms Printing and Distribution Operation—Prints all public-use forms and other materials to support the 2010 Census, including the 2010 Census questionnaire mailed to housing units on March 15, 2010.
- 19. **Update Enumerate Operation**—Updates the address list and enumerates the housing units in certain designated geographic areas with special enumeration needs. This group includes the Remote Update Enumeration and Remote Alaska operations.
- 20. **Enumeration at Transitory Locations Field Operation**—Enumerates individuals that do not have a usual home elsewhere (UHE) at housing units at transitory locations.
- 21. **Be Counted/Questionnaire Assistance Center Operation**—Provides community outreach in hard to enumerate (HTE) areas to assist persons in completing their census questionnaire.
- 22. Invalid Return Detection Operation-Detects potentially fraudulent returns.
- 23. **Nonreponse Operation**—Enumerates all housing units that did not respond to the mailed out census questionnaire.
- 24. **Coverage Follow-Up Operation**—A telephone operation that resolves erroneous enumerations and omissions detected from other enumeration operations.
- 25. **Group Quarters Operation**—Establishes contacts and enumerates individuals at Group Quarters locations. This operation group includes both Group Quarters Advance Visit and Group Quarters Enumeration (which itself includes Service-Based Enumeration, Military Group Enumeration, and Domestic Military/Maritime Vessels Enumeration operations).
- 26. **Island Areas Enumeration Operation**—Lists all residential and other living quarters and enumerates these units in American Samoa, the Commonwealth of the Northern Mariana Islands, Guam, and the U.S. Virgin Islands.
- 27. **Federally Affiliated Americans Overseas Count Operation**—Obtains counts of U.S. military and federal civilian employees stationed overseas and their dependents living with them that can be allocated to a home state for the purposes of reapportioning seats in the U.S. House of Representatives.
- 28. **Telephone Questionnaire Assistance and Fulfillment Operation**—Provides assistance over the phone to 2010 Census callers.
- 29. **Data Capture and Integration (DCI) Operation**—Provides a means to capture both questionnaire data and geographic data from data collection operations and integrates them into a common set of formats for further processing.

#### 4. Provide Census Results

The Provide Census Results operational planning category is concerned with the refinement of the collected census response data and dissemination of census results. Response data collected from census forms processing and field enumeration are refined and edited to produce an accurate count with complete data characteristics. These counts with characteristic data are then summarized, which removes personally identifiable information. A wide array of census products are then produced and disseminated.

- 30. **Geographic Boundary and Districting Operation**—Determines and updates the geographic area boundaries for districting and tabulation.
- 31. **Response Processing Production Operation**—Processes integrated response data provided by the DCI operation to unduplicate responses, ensure that complete information is collected, conduct statistical methods, and format data files used to produce census results.
- 32. **Count Review Operation**—Designed to enhance the accuracy of the census and provides the Federal-State Cooperative Program for Population Estimates (FSCPE) with the opportunity to review and provide feedback on count tabulations prior to the release of Public Law 94-171 data.
- 33. **Data Products and Dissemination Production (DPD) Operation**—Tabulates and disseminates 2010 Census products, including apportionment counts and Public Law 94-171 redistricting data. The DPD produces many data products, including state and national summary files, tabulated informational files, and data comparison tables. The DPD is responsible for printed and electronic informational products that include population and housing unit tabulations, geographical maps, and a number of data products that specifically pertain to the island areas.

The Data Access and Dissemination System (DADS) program is the primary provider of dissemination services via the Internet through the American FactFinder (AFF) system. This system was redesigned and enhanced for the 2010 Census and for dissemination of other Census Bureau data products. The DADS program is also the provider of tabulation services for the decennial census. Tabulation services refer to the activities related to aggregating data collected on individual responses to a survey or census into summarized statistical data suitable for public release. Dissemination services refer to the activities related to the internal staging and release of approved statistics for posting on the Internet. These services include the provision of interim results or output so that other areas of the Census Bureau can process and release data in different media and formats, (e.g. CD-ROM, DVD, File Transfer Protocol [FTP], Adobe Acrobat Portable Document Format [PDF] for printed publications).

34. **Archiving Operation**—Provides 2010 Census records to the National Archives and Records Administration (NARA).

#### 5. Measure Census Coverage

The Measure Census Coverage operational planning category includes coverage measurement operations that are separate from and independent of the census operations. They are designed to provide estimates of net coverage error and omissions and erroneous enumerations for persons in housing units and for the housing units themselves. These activities provide the needed inputs that allow census coverage to be measured. This planning category consists of the Census Coverage Measurement (CCM) program and the Demographic Analysis operation.

The focus of the CCM program is to measure the coverage error in the 2010 Census with the goal of improving future census operations. CCM produces estimates of net coverage error and estimates of the coverage error components for both housing units and persons living in housing units. Components of coverage error include omissions and erroneous enumerations (including duplicates). Measuring the coverage error of persons in group quarters and of group quarters facilities is not within the scope of the

CCM program. The CCM is a sample survey and, as is typical, is conducted separately and independently of the census operations to ensure that the coverage error estimates are unbiased.

- 35. **CCM Sample Design Operation**—Designs and implements the sample to support the estimation of coverage errors in the 2010 Census for the United States and Puerto Rico, excluding remote Alaska.
- 36. **CCM Independent Listing Field Operation**—Creates the list of CCM addresses by canvassing the selected sample block cluster areas using a paper instrument called the CCM Independent Listing Book (ILB).
- 37. **CCM Initial Housing Unit Matching and Follow-Up Operation**—Determines the reasons for differences between the housing unit addresses in the CCM sample and the initial census address list using automated computer matching, clerical matching, and in-person follow-up techniques.
- 38. **CCM Person Interview Field Operation**—Collects person and housing unit information for selected housing units in each sample block cluster by performing in-person interviews using a computer-assisted data collection instrument.
- 39. **CCM Person Matching and Follow-Up Operation**—Determines the reasons for the differences between the persons in the CCM sample and the persons in the 2010 Census using automated computer matching, clerical matching, telephone and in-person follow-up techniques.
- 40. **CCM Final Housing Unit Matching and Follow-Up Operation**—Determines the reasons for the differences between the housing unit addresses in the CCM sample and the final 2010 Census address list using automated computer matching, clerical matching, and in-person follow-up techniques.
- 41. **CCM Estimation Operation**—Produces estimates of net coverage error and the components of coverage error for housing units and persons living in housing units in the United States and Puerto Rico, excluding remote Alaska.
- 42. **Demographic Analysis Operation**—Produces independent assessments of census coverage using population and housing unit benchmarks in support of the 2010 Census and the evaluation of 2010 Census results.

#### 6. Analyze and Research the Census

The Analyze and Research the Census operational planning category includes 2010 Census assessments, evaluations, and experiments. Assessments are used to document final volumes and rates for individual operations or processes, using data from production files and activities; quality control files and activities; and information collected from debriefings and lessons learned. Evaluations analyze the outcomes of prespecified census operations, such as the effectiveness of integrated communications. Experiments are studies that occur during the census to learn about new or different methodologies, which inform the 2020 Census design.

- 43. **Evaluations, Experiments, and Assessments Operation**—Includes all of the analyses of the design and operations of the 2010 Census, as well as experimental design changes that could inform the 2020 Census. Evaluations and assessments are performed and experiments are conducted to analyze the 2010 Census and to inform early research in the 2020 Census test cycle.
- 44. **Count Question Resolution Operation**—Conducts an administrative review to handle external challenges to official 2010 Census counts of housing units and group quarters and their associated population.

#### **THUMBNAIL DESCRIPTIONS OF 2010 CENSUS OPERATIONS**

- Address Canvassing—A field operation where census workers systematically canvass all census blocks looking for living quarters and updating the address and map information on a hand-held computer.
- **Be Counted Program**—A program designed for persons who believe they were not counted in the 2010 Census. The Census Bureau will place unaddressed census questionnaires at selected public sites so that individuals that did not receive one in the mail can complete the census.
- **Census Coverage Follow-Up**—A census operation designed to ensure that no person is left out or counted in more than one place in the census and to clarify responses previously collected to improve the accuracy of the census.
- **Census Coverage Measurement (CCM) Final Housing Unit Follow-Up**—A coverage measurement field operation designed to gather additional information to determine reasons for differences between the Independent Listing operation and census records.
- **Census Coverage Measurement (CCM) Independent Listing Operation**—A coverage measurement field operation to construct a list of all housing units, independent of the census, contained within select CCM block clusters.
- **Census Coverage Measurement (CCM) Initial Housing Unit Follow-Up**—A coverage measurement field operation designed to gather information to determine reasons for differences between the Independent Listing operation results and the preliminary census address file.
- **Census Coverage Measurement (CCM) Person Follow-Up**—A coverage measurement field operation designed to collect additional information about persons or households to determine reasons for differences between the CCM Person Interview and the census enumeration.
- **Census Coverage Measurement (CCM) Person Interview**—A coverage measurement field operation designed to collect information about the current resident(s) of each sample housing unit and certain persons who had moved out of the sample address between Census Day and the time of the CCM Person Interview.
- **Enumeration at Transitory Locations**—A census operation where census workers conduct a personal interview with individuals who do not have a usual home elsewhere.
- **Field Verification**—A census operation where census workers verify the existence of units that had been geocoded to a census block but did not match an address in the Master Address File.
- **Group Quarters Advance Visit**—A census operation designed to inform the group quarters contact person of the upcoming enumeration.
- **Group Quarters Enumeration**—A census operation designed to count people living or staying in places such as college residence halls, skilled-nursing facilities, group homes, military barracks, and correctional facilities.
- **Group Quarters Validation**—A census operation designed to determine the correct classification of addresses identified as "other living quarters" during the address canvassing operation.
- **Mailout/Mailback**—A census operation where most households in the United States will be mailed a census questionnaire by the U.S. Postal Service. Household respondents will be asked to fill out the questionnaires and mail them back to data capture centers.

- **Military Group Quarters Enumeration**—A part of the Group Quarters Enumeration operation conducted on military bases and carried out in coordination with the military base point of contact to count military personnel.
- **Military/Maritime Vessel Enumeration**—A part of the Group Quarters operation conducted to enumerate persons on U.S. owned and operated flagged military and maritime vessels.
- **Nonresponse Follow-Up**—A census operation where census workers visit housing units that did not return a completed questionnaire by mail to conduct a personal interview to obtain the required information.
- **Nonresponse Follow-Up Reinterview**—A quality check operation designed to ensure that the production enumerator followed field procedures and to identify enumerators who intentionally or unintentionally produced data errors so that work can be redone.
- **Questionnaire Assistance Center**—A center established by a local census office to assist people with completing their questionnaires. The centers were established in community centers, large apartment buildings, childcare and educational centers, and so forth. The centers are staffed by volunteers and Census Bureau employees; also called walk-in questionnaire assistance centers.
- **Remote Alaska**—A method of data collection used to enumerate the most sparsely settled, isolated parts of Alaska—areas accessible only by small plane, boat, snowmobile, 4-wheel-drive vehicle, dog sled, or a combination of these.
- **Remote Update/Enumerate**—A method of data collection conducted with a "team enumeration" method in sparsely inhabited areas of Maine and Alaska, where all enumeration is completed in just one visit.
- **Service-Based Enumeration**—A group quarters operation designed to enumerate persons receiving services at shelters, soup kitchens, regularly scheduled mobile food vans, and those staying at preidentified nonsheltered outdoor locations.
- **Telephone Questionnaire Assistance**—A customer service operation assisting respondents who call in to inquire about census activities going on in their neighborhood or who want to obtain clarification to questions on the census questionnaire or who request to fill out the form through an interview over the phone.
- **Update/Enumerate**—A method of data collection conducted only in communities determined by local census officials where continually low response rates have been established from previous censuses or ongoing survey efforts, and mailing or hand-delivering forms is not cost beneficial. Enumeration is done by census takers who personally interview each household to collect information and update census address lists and maps at the same time.
- **Update/Leave**—A census operation where census workers update paper versions of census address lists and maps and leave questionnaires at housing units in mainly rural areas without street names and/or house numbers. Household respondents are expected to fill out the questionnaires and mail them to data capture centers.
- **Vacant Delete Check**—A census operation where census workers visit addresses that workers recorded in Nonresponse Follow-Up as either vacant or not a housing unit on Census Day, April 1.

# **TIMELINE OF 2010 CENSUS OPERATIONS**

Operation	Conducted
Address Canvassing	April 6, 2009–July 19, 2009
CCM Independent Listing Operation	August 28, 2009–December 5, 2009
Group Quarters Validation	September 28, 2009–October 23, 2009
Remote Alaska	January 22, 2010–May 5, 2010
Group Quarters Advance Visit	February 1, 2010–March 19, 2010
Telephone Questionnaire Assistance	February 25, 2010–July 30, 2010
Questionnaire Assistance Centers	February 26, 2010–April 19, 2010
Update/Leave	March 1, 2010–April 2, 2010
CCM Initial Housing Unit Follow-Up	March 4, 2010–April 23, 2010
Mailout/Mailback	March 15, 2010–September 30, 2010
Be Counted Program	March 19, 2010–April 19, 2010
Update/Enumerate	March 22, 2010–May 29, 2010
Enumeration at Transitory Locations	March 22, 2010–April 16, 2010
Remote Update Enumerate	March 22, 2010–May 29, 2010
Service-Based Enumeration	March 29, 2010–March 31, 2010
Military Group Quarters Enumeration	March 30, 2010–May 14, 2010
Group Quarters Enumeration	April 1, 2010–May 14, 2010
Military/Maritime Vessel Enumeration	April 1, 2010–May 14, 2010
Second Questionnaire Mailing in	
Mailout/Mailback Areas (either targeted or blanket delivery)	April 1, 2010–April 10, 2010
Coverage Follow-Up	April 26, 2010–August 13, 2010
Nonresponse Follow-Up	May 1, 2010–July 10, 2010
Nonresponse Follow-Up Reinterview	May 7, 2010–July 17, 2010
Vacant Delete Check	July 24, 2010–August 25, 2010
Field Verification	August 6, 2010–September 3, 2010
CCM Person Interview	August 14, 2010–October 2, 2010
CCM Person Follow-Up	January 28, 2011–March 19, 2011
CCM Final Housing Unit Follow-Up	May 5, 2011–June 15, 2011

LIST OF STATES' SERVICE	S BY EACH REGIONAL OFFICE
-------------------------	---------------------------

Atlanta	Alabama, Florida, Georgia	
Boston	Connecticut, Massachusetts, New Hampshire, New York (all counties except those covered by the New York regional office listed below), Rhode Island, Maine, Puerto Rico, Vermont,	
Charlotte	Kentucky, North Carolina, South Carolina, Tennessee, Virginia	
Chicago	Illinois, Indiana, Wisconsin	
Dallas	Louisiana, Mississippi, Texas	
Denver	Arizona, Colorado, Montana, Nebraska, Nevada, New Mexico, North Dakota, South Dakota, Utah, Wyoming	
Detroit	Michigan, Ohio, West Virginia	
Kansas City	Arkansas, Iowa, Kansas, Minnesota, Missouri, Oklahoma	
Los Angeles	Hawaii, Southern California (counties of Fresno, Imperial, Inyo, Kern, Kings, Los Angeles, Madera, Mariposa, Merced, Monterey, Orange, Riverside, San Benito, San Bernardino, San Diego, San Luis Obispo, Santa Barbara, Tulare, and Ventura)	
New York	<b>New Jersey</b> (counties of Bergen, Essex, Hudson, Middlesex, Morris, Passaic, Somerset, Sussex, Union, and Warren), <b>New York</b> (counties of Bronx, Kings, Nassau, New York, Queens, Richmond, Rockland, Suffolk, and Westchester)	
Philadelphia	<b>Delaware, District of Columbia, Maryland, New Jersey</b> (all counties except those covered by the New York regional office listed above), <b>Pennsylvania</b>	
Seattle	Alaska, Idaho, Northern California (all counties except those covered by the Los Angeles regional office listed above), <b>Oregon, Washington</b>	

<www.census.gov/regions>

# Appendix D. Questionnaire

Census This is the official form	U.S. DEPARTMENT OF COMMERCE Economics and Statistics Administration for all the people at this address.
	your answers are protected by law.
	5. Please provide information for each person living here. Start with a
Use a blue or black pen.	person living here who owns or rents this house, apartment, or mobile
Start here	home. If the owner or renter lives somewhere else, start with any adult living here. This will be Person 1.
	What is Person 1's name? Print name below.
The Census must count every person living in the United States on April 1, 2010.	Last Name
Before you answer Question 1, count the people living in this house, apartment, or mobile home using our guidelines.	First Name MI
Count all people, including babies, who live and sleep here most of the time.	6. What is Person 1's sex? Mark X ONE box.
The Census Bureau also conducts counts in institutions and other places, so:	7. What is Person 1's age and what is Person 1's date of birth? Please report babies as age 0 when the child is less than 1 year old.
Do not count anyone living away either at college or in the Armed Forces.	Print numbers in boxes. Age on April 1, 2010 Month Day Year of birth
Do not count anyone in a nursing home, jail, prison, detention facility, etc., on April 1, 2010.	NOTE: Disco answer POTH Question & short Historic evision and
Leave these people off your form, even if they will return to live here after they leave college, the nursing home, the	NOTE: Please answer BOTH Question 8 about Hispanic origin and Question 9 about race. For this census, Hispanic origins are not races.
military, jail, etc. Otherwise, they may be counted twice.	8. Is Person 1 of Hispanic, Latino, or Spanish origin?
The Census must also include people without a permanent place to stay, so:	Yes, Mexican, Mexican Am., Chicano
<ul> <li>If someone who has no permanent place to stay is staying here on April 1, 2010, count that person. Otherwise, he or she may be missed in the census.</li> </ul>	<ul> <li>Yes, Puerto Rican</li> <li>Yes, Cuban</li> <li>Yes, another Hispanic, Latino, or Spanish origin — Print origin, for example,</li> </ul>
1. How many people were living or staying in this house, apartment, or mobile home on April 1, 2010?	Argentinean, Colombian, Dominican, Nicaraguan, Salvadoran, Spaniard, and so on. 굳
Number of people =	9. What is Person 1's race? Mark X one or more boxes.
2. Were there any additional people staying here	□ White
April 1, 2010 that you <u>did not include</u> in Question 1? Mark X all that apply.	<ul> <li>Black, African Am., or Negro</li> <li>American Indian or Alaska Native — Print name of enrolled or principal tribe. Z</li> </ul>
Children, such as newborn babies or foster children	
<ul> <li>Relatives, such as adult children, cousins, or in-laws</li> <li>Nonrelatives, such as roommates or live-in baby sitters</li> </ul>	Asian Indian Japanese Native Hawaiian
People staying here temporarily	Chinese Korean Guamanian or Chamorro
No additional people	Filipino Vietnamese Samoan
<b>3.</b> Is this house, apartment, or mobile home — Mark X ONE box.	Other Asian — Print race, for example, Hmong, Laotian, Thai, Delivitie Ocess
Owned by you or someone in this household with a mortgage or loan? Include home equity loans.	Pakistani, Cambodian, and so on. $\overrightarrow{k}$ and so on. $\overrightarrow{k}$
Owned by you or someone in this household free and clear (without a mortgage or loan)?	Some other race — Print race. <i></i> ∠
<ul> <li>Rented?</li> <li>Occupied without payment of rent?</li> </ul>	
4. What is your telephone number? We may call if we	
don't understand an answer.	<ul> <li>10. Does Person 1 sometimes live or stay somewhere else?</li> <li>□ No □ Yes - Mark X all that apply.</li> </ul>
Area Code + Number	In college housing
OMB No. 0607-0919-C: Approval Expires 12/31/2011.	☐ In the military ☐ In jail or prison ☐ At a seasonal ☐ In a nursing home
Form D-1 (12:5-2008)	or second residence Derived For another reason
	→ If more people were counted in Question 1, continue with Person 2.

1.	Print name of Person 2	1.	Print name of Person 3
	Last Name		Last Name
	First Name MI		First Name MI
2.	How is this person related to Person 1? Mark X ONE box.	2.	How is this person related to Person 1? Mark X ONE box.
	Husband or wife       Parent-in-law         Biological son or daughter       Son-in-law or daughter-in-law         Adopted son or daughter       Other relative         Stepson or stepdaughter       Roomer or boarder         Brother or sister       Housemate or roommate		Husband or wife       Parent-in-law         Biological son or daughter       Son-in-law or daughter-in-law         Adopted son or daughter       Other relative         Stepson or stepdaughter       Roomer or boarder         Brother or sister       Housemate or roommate
	□ Father or mother □ Unmarried partner		Father or mother
	Grandchild Other nonrelative		Grandchild Other nonrelative
3.	What is this person's sex? Mark X ONE box.	3.	What is this person's sex? Mark X ONE box.
	Male Female		Male Female
4.	What is this person's age and what is this person's date of birth?         Please report babies as age 0 when the child is less than 1 year old.         Print numbers in boxes.         Age on April 1, 2010       Month         Day       Year of birth	4.	What is this person's age and what is this person's date of birth?         Please report babies as age 0 when the child is less than 1 year old.         Print numbers in boxes.         Age on April 1, 2010       Month         Day       Year of birth
-	NOTE: Please answer BOTH Question 5 about Hispanic origin and	→	NOTE: Please answer BOTH Question 5 about Hispanic origin and
_	Question 6 about race. For this census, Hispanic origins are not races.		Question 6 about race. For this census, Hispanic origins are not races.
5.	Is this person of Hispanic, Latino, or Spanish origin?	5.	Is this person of Hispanic, Latino, or Spanish origin?
	<ul> <li>No, not of Hispanic, Latino, or Spanish origin</li> <li>Yes, Mexican, Mexican Am., Chicano</li> </ul>		<ul> <li>No, not of Hispanic, Latino, or Spanish origin</li> <li>Yes, Mexican, Mexican Am., Chicano</li> </ul>
	Ves, Puerto Rican		Yes, Puerto Rican
	Yes, Cuban		Yes, Cuban
	Yes, another Hispanic, Latino, or Spanish origin — Print origin, for example, Argentinean, Colombian, Dominican, Nicaraguan, Salvadoran, Spaniard, and so on.		□ Yes, another Hispanic, Latino, or Spanish origin — Print origin, for example, Argentinean, Colombian, Dominican, Nicaraguan, Salvadoran, Spaniard, and so on. ₹
6.	What is this person's race? Mark X one or more boxes.	6.	What is this person's race? Mark X one or more boxes.
	White		White
	Black, African Am., or Negro		Black, African Am., or Negro
	American Indian or Alaska Native — Print name of enrolled or principal tribe.		American Indian or Alaska Native — Print name of enrolled or principal tribe.
	Asian Indian Japanese Native Hawaiian		Asian Indian Japanese Native Hawaiian
	Chinese Korean Guamanian or Chamorro		Chinese Korean Guamanian or Chamorro
	🗌 Filipino 🗌 Vietnamese 🗌 Samoan		Filipino Vietnamese Samoan
	□ Other Asian — Print race, for example, Hmong, Laotian, Thai, Pakistani, Cambodian, and so on.       □ Other Pacific Islander — Print race, for example, Fijian, Tongan, and so on.		□ Other Asian — Print race, for example, Hmong, Laotian, Thai, Pakistani, Cambodian, and so on. ₹
	□ Some other race — Print race. <i>¥</i>		Some other race — Print race. $$
7	Does this person sometimes live or stay somewhere else?	7	Does this person sometimes live or stay somewhere else?
	$\square$ No $\square$ Yes — Mark X all that apply.		$\square$ No $\square$ Yes — Mark X all that apply.
	In college housing     For child custody		In college housing     For child custody
	□ In the military □ In jail or prison		□ In the military □ In jail or prison
	At a seasonal In a nursing home		At a seasonal In a nursing home
	or second residence  For another reason		or second residence 🗌 For another reason
→	If more people were counted in Question 1 on the front page, continue with Person 3.	→	If more people were counted in Question 1 on the front page, continue with Person 4.

Last Name Last N
First Name First Na
<ul> <li>2. How is this person related to Person 1? Mark [] ONE box.</li> <li>Bubbala or wile</li></ul>
<ul> <li>2. How is this person related to Person 1? Mark [] ONE box.</li> <li>Bubbala or wile</li></ul>
Husband or wile Husband or wile Parent-in-law Biological son or daughter Control autor or boarder Biological son or stapdaughter Biological son or daughter Control or bister Horner relative Biological son or daughter Biother or sister Horner relative Biother or sister Horner relative Control or daughter Control daughter
Please report babies as age 0 when the child is less than 1 year old.       Pint numbers in boxes.         Age on April 1, 2010       Month       Day       Year of birth         Image: State of this person of Mispanic, Latino, or Spanish origin and Question 6 about race. For this census, Hispanic origins are not races.       Age on April 1, 2010       Month       Day       Year of birth         Image: State of Mispanic, Latino, or Spanish origin       Image: State of Mispanic, Latino, or Spanish origin and Question 6 about race. For this census, Hispanic origins are not races.       Is this person of Hispanic, Latino, or Spanish origin       NOTE: Please answer BOTH Question 5 about Hispanic origin and Question 6 about race. For this census, Hispanic origin and Question 6 about race. For this census, Hispanic origin and State of Print print origin, for example, Agentinean, Colombian, Dominican, Nicaraguan, Sahadoran, Spaniad, and so on. Z         Image: State of Mispanic, Latino, or Spanish origin       Print number of enoled or principal tribe. Z         Image: State of Mispanic, Latino, or Spanish origin       Print number of enoled or principal tribe. Z         Image: State of Mispanic, Latino, or Spanish origin       Print number of enoled or principal tribe. Z         Image: Mispanic State of Mispanic, Latino, or Spanish origin       Print number of enoled or principal tribe. Z         Image: Mispanic State of Mispanic State of Mispanic Addrean, Spaniard, and so on. Z       Image: Mispanic State of Print race, Image: Mispanic Addrean, Spaniard, and so on. Z         Image: Mispanic Mispanic Mispanic Addrea
<ul> <li>→ NOTE: Please answer BOTH Question 5 about Hispanic origin and Question 6 about race. For this census, Hispanic origins are not races.</li> <li>5. Is this person of Hispanic, Latino, or Spanish origin</li> <li>Yes, Mexican, Mexican Am., Chicano</li> <li>Yes, Puerto Rican</li> <li>Yes, Another Hispanic, Latino, or Spanish origin — Print origin for example, Argentinean, Colombian, Dominican, Nearaguan, Sahadoran, Spaniard, and so on. <i>Z</i></li> <li>6. What is this person's race? Mark <i>X</i> one or more boxes.</li> <li>White</li> <li>Black, African Am., or Negro</li> <li>American Indian or Alaska Native — Print name of enroled or principal tible. <i>X</i></li> <li>Other Asian — Print race, for example, Figin, Torgan, Pakistani, Cambodian, and so on. <i>Z</i></li> <li>Some other race — Print race. <i>X</i></li> <li>Some other race — Print race. <i>X</i></li> </ul>
Ouestion 6 about race. For this census, Hispanic origins are not races.         5. Is this person of Hispanic, Latino, or Spanish origin         No, not of Hispanic, Latino, or Spanish origin         Yes, Nexican, Mexican Am., Chicano         Yes, Puerto Rican         Yes, Cuban         Yes, Cuban         Ves, another Hispanic, Latino, or Spanish origin — Print origin, for example, Argentinean, Colombian, Dominican, Nicaraguan, Salvadoran, Spaniard, and so on. r         6. What is this person's race? Mark [x] one or more boxes.         White         Black, African Am., or Negro         American Indian or Alaska Native — Print name of enrolled or principal tribe. r         Asian Indian       Japanese         Other Asian — Print race, for example, Fijan, Tongan, Pakistani, Cambodian, and so on. r       American Indian or Alaska Native — Print race, for example, Fijan, Tongan, Pakistani, Cambodian, and so on. r         Some other race — Print race.       Some other race — Print race.
Ouestion 6 about race. For this census, Hispanic origins are not races.         5. Is this person of Hispanic, Latino, or Spanish origin         No, not of Hispanic, Latino, or Spanish origin         Yes, Wexican, Mexican Am., Chicano         Yes, Puerto Rican         Yes, Cuban         Yes, Cuban         Yes, another Hispanic, Latino, or Spanish origin — Print origin, for example, Argentinean, Colombian, Dominican, Nicaraguan, Salvadoran, Spaniard, and so on. r         6. What is this person's race? Mark [x] one or more boxes.         White         Black, African Am., or Negro         American Indian or Alaska Native — Print name of enrolled or principal tribe. r         Asian Indian       Japanese         Other Asian — Print race, for example, Fijan, Tongan, Pakistani, Cambodian, and so on. r       Anaerican Indian or Alaska Native — Print race, for example, Fijan, Tongan, and so on. r         Some other race — Print race. r       Other Pacific Islander — Print race, for example, Fijan, Tongan, and so on. r
<ul> <li>Yes, Mexican, Mexican Am., Chicano</li> <li>Yes, Puerto Rican</li> <li>Yes, Cuban</li> <li>Yes, another Hispanic, Latino, or Spanish origin — Print origin, for example, Argentinean, Colombian, Dominican, Nicaraguan, Salvadoran, Spaniard, and so on. <i>q</i></li> <li>6. What is this person's race? Mark <i>k</i> one or more boxes.</li> <li>White</li> <li>Black, African Am., or Negro</li> <li>American Indian or Alaska Native — Print name of enrolled or principal tribe. <i>q</i></li> <li>Asian Indian Japanese</li> <li>Other Pacific Islander — Print race, for example, High, London, Thai, Pakistani, Cambodian, and so on. <i>q</i></li> <li>Some other race — Print race. <i>q</i></li> <li>Some other race — Print race. <i>q</i></li> <li>Some other race — Print race. <i>q</i></li> </ul>
<ul> <li>Yes, Puerto Rican</li> <li>Yes, Cuban</li> <li>Yes, another Hispanic, Latino, or Spanish origin — Print origin, for example, Argentinean, Colombian, Dominican, Nicaraguan, Salvadoran, Spaniard, and so on. <i>Z</i></li> <li>6. What is this person's race? Mark <i>Z</i> one or more boxes.</li> <li>White</li> <li>Black, African Am., or Negro</li> <li>American Indian or Alaska Native — Print name of enrolled or principal tribe. <i>Z</i></li> <li>Asian Indian</li> <li>Japanese</li> <li>Native Hawaiian</li> <li>Chinese</li> <li>Korean</li> <li>Other Pacific Islander — Print race, for example, Filian, Tongan, and so on. <i>Z</i></li> <li>Some other race — Print race. <i>Z</i></li> <li>Some other race — Print race. <i>Z</i></li> <li>Some other race — Print race. <i>Z</i></li> </ul>
Yes, Cuban       Yes, Cuban         Yes, another Hispanic, Latino, or Spanish origin — Print origin, for example, Agentinean, Colombian, Dominican, Nicaraguan, Salvadoran, Spaniard, and so on. ₹         6. What is this person's race? Mark I one or more boxes.         White         Black, African Am., or Negro         American Indian or Alaska Native — Print name of enrolled or principal tribe. ₹         Asian Indian       Japanese         Other Asian — Print race, for example, Fijan, Tongan, Pakistani, Cambodian, and so on. ₹         Some other race — Print race. ₹
<ul> <li>Yes, another Hispanic, Latino, or Spanish origin — Print origin, for example, Argentinean, Colombian, Dominican, Nicaraguan, Salvadoran, Spaniard, and so on. <i>Z</i></li> <li>6. What is this person's race? Mark <i>Z</i> one or more boxes.</li> <li>White</li> <li>Black, African Am., or Negro</li> <li>American Indian or Alaska Native — Print name of enrolled or principal tribe. <i>Z</i></li> <li>Asian Indian</li> <li>Japanese</li> <li>Native Hawaiian</li> <li>Chinese</li> <li>Korean</li> <li>Gluamanian or Chamorro</li> <li>Filipino</li> <li>Vietnamese</li> <li>Other Pacific Islander — Print race, for example, Fijian, Tongan, and so on. <i>Z</i></li> <li>Some other race — Print race. <i>Z</i></li> <li>Some other race — Print race. <i>Z</i></li> </ul>
Argentinean, Colombian, Dominican, Nicaraguan, Salvadoran, Spaniard, and so on. r       Argentinean, Colombian, Dominican, Nicaraguan, Salvadoran, Spaniard, and so on. r         6. What is this person's race? Mark is one or more boxes.       Image: Colombian or Negro         Image: Chinese       Mark is this person's race? Mark is one or more boxes.         Image: Chinese       Native Antive — Print name of enrolled or principal tribe. r         Image: Chinese       Native Hawaiian
White       Black, African Arm., or Negro         American Indian or Alaska Native — Print name of enrolled or principal tribe. ▼         American Indian or Alaska Native — Print name of enrolled or principal tribe. ▼         Asian Indian       Japanese         Asian Indian       Japanese         Chinese       Korean         Guamanian or Chamorro       Samoan         Other Pacific Islander — Print race, for example, Hmong, Laotian, Thai, Pakistani, Cambodian, and so on. ▼       Other Pacific Islander — Print race, for example, Fijian, Tongan, and so on. ▼         Some other race — Print race.       ▼
White       Black, African Arm., or Negro         American Indian or Alaska Native — Print name of enrolled or principal tribe. ▼         American Indian or Alaska Native — Print name of enrolled or principal tribe. ▼         Asian Indian       Japanese         Asian Indian       Japanese         Chinese       Korean         Guamanian or Chamorro       Samoan         Other Pacific Islander — Print race, for example, Hmong, Laotian, Thai, Pakistani, Cambodian, and so on. ▼       Other Pacific Islander — Print race, for example, Fijian, Tongan, and so on. ▼         Some other race — Print race.       ▼
Black, African Am., or Negro         Black, African Am., or Negro         American Indian or Alaska Native — Print name of enrolled or principal tribe. <i>▼</i> Asian Indian       Japanese         Asian Indian       Japanese         Chinese       Korean         Guamanian or Chamorro       Filipino         Vietnamese       Samoan         Other Asian — Print race, for       Other Pacific Islander — Print race, for example, Fijian, Tongan, and so on. <i>▼</i> Asistani, Cambodian, and so on. <i>▼</i> Other race — Print race. <i>▼</i>
American Indian or Alaska Native — Print name of enrolled or principal tribe. ▼         American Indian or Alaska Native — Print name of enrolled or principal tribe. ▼         American Indian or Alaska Native — Print name of enrolled or principal tribe. ▼         American Indian or Alaska Native — Print name of enrolled or principal tribe. ▼         Asian Indian       Japanese         Asian Indian       Japanese         Chinese       Korean         Guamanian or Chamorro       Samoan         Other Pacific Islander — Print race, for example, Fijian, Tongan, and so on. ▼       Other Pacific Islander — Print race, for example, Fijian, Tongan, and so on. ▼         Some other race — Print race.       ▼
Asian Indian       Japanese       Native Hawaiian         Chinese       Korean       Guamanian or Chamorro         Filipino       Vietnamese       Samoan         Other Asian — Print race, for example, Hmong, Laotian, Thai, Pakistani, Cambodian, and so on. ₹       Other Pacific Islander — Print race, for example, Fijian, Tongan, and so on. ₹       Other Pacific Islander — Print race, for example, Fijian, Tongan, and so on. ₹         Some other race — Print race.       ₹
Chinese       Korean       Guamanian or Chamorro         Filipino       Vietnamese       Samoan         Other Asian — Print race, for       Other Pacific Islander — Print race, for       Samoan         Other Asian — Print race, for       Other Pacific Islander — Print race, for       Samoan         Pakistani, Cambodian, and so on. <i>x</i> Other Pacific Islander — Print race, for example, Fijian, Tongan, and so on. <i>x</i> Other Pacific Islander — Print race, for example, Fijian, Tongan, and so on. <i>x</i> Some other race — Print race. <i>x</i>
Chinese       Korean       Guamanian or Chamorro         Filipino       Vietnamese       Samoan         Other Asian — Print race, for       Other Pacific Islander — Print race, for       Samoan         Other Asian — Print race, for       Other Pacific Islander — Print race, for       Samoan         Pakistani, Cambodian, and so on. <i>x</i> Other Pacific Islander — Print race, for example, Fijian, Tongan, and so on. <i>x</i> Other Pacific Islander — Print race, for example, Fijian, Tongan, and so on. <i>x</i> Some other race — Print race. <i>x</i>
<ul> <li>Filipino</li> <li>Vietnamese</li> <li>Samoan</li> <li>Other Asian — Print race, for example, Hmong, Laotian, Thai, Pakistani, Cambodian, and so on. <i>x</i></li> <li>Some other race — Print race. <i>x</i></li> <li>Some other race — Print race. <i>x</i></li> <li>Some other race — Print race. <i>x</i></li> </ul>
Other Asian — Print race, for example, Hmong, Laotian, Thai, Pakistani, Cambodian, and so on. <i>x</i> Other Pacific Islander — Print race, for example, Fijian, Tongan, and so on. <i>x</i> Other Asian — Print race, for example, Fijian, Tongan, and so on. <i>x</i> Other Pacific Islander — Print race, for example, Fijian, Tongan, and so on. <i>x</i> Other Pacific Islander — Print race, for example, Fijian, Tongan, and so on. <i>x</i> Image: Comparison of the pacific Islander — Print race, for example, Fijian, Tongan, and so on. <i>x</i> Image: Comparison of the pacific Islander — Print race, for example, Fijian, Tongan, and so on. <i>x</i> Image: Comparison of the pacific Islander — Print race, for example, Fijian, Tongan, and so on. <i>x</i> Image: Comparison of the pacific Islander — Print race, for example, Fijian, Tongan, and so on. <i>x</i> Image: Comparison of the pacific Islander — Print race, for example, Fijian, Tongan, and so on. <i>x</i> Image: Comparison of the pacific Islander — Print race, for example, Fijian, Tongan, and so on. <i>x</i> Image: Comparison of the pacific Islander — Print race, for example, Fijian, Tongan, and so on. <i>x</i> Image: Comparison of the pacific Islander — Print race, for example, Fijian, Tongan, and so on. <i>x</i> Image: Comparison of the pacific Islander — Print race, for example, Fijian, Tongan, and so on. <i>x</i> Image: Comparison of the pacific Islander — Print race, for example, Fijian, Tongan, and so on. <i>x</i> Image: Comparison of the pacific Islander — Print race, for example, Fijian, Tongan, and so on. <i>x</i> Image: Comparison of the pacific Islander — Print race, for example, Fijian, Tongan, and so on. <i>x</i> Image: Comparison of the pacific Islander — Print race, for example, Fijian, Tongan, and so
example, Hmong, Laotian, Thai, Pakistani, Cambodian, and so on. <i>x</i> Some other race — Print race. <i>x</i>
7. Does this person sometimes live or stay somewhere else? 7. Does this person sometimes live or stay somewhere else?
No ☐ Yes — Mark X all that apply. No ☐ Yes — Mark X all that apply.
In college housing     For child custody     In college housing     For child custody
In the military In jail or prison In the military In jail or prison
At a seasonal In a nursing home At a seasonal In a nursing home
or second residence For another reason or second residence For another reason
If more people were counted in Question 1 on the front page, If more people were counted in Question 1 on the front page,

<ul> <li>Husband or wife</li> <li>Biological son or daughter</li> <li>Son-in-law or daughter</li> <li>Stepson or stepdaughter</li> <li>Roomer or boarder</li> <li>Bother or sister</li> <li>Housemate or roommate</li> <li>Grandchild</li> <li>Other nonrelative</li> <li>What is this person's sex? Mark I ONE box.</li> <li>Male</li> <li>Female</li> <li>What is this person's sex? Mark I ONE box.</li> <li>Male</li> <li>Female</li> <li>What is this person's age and what is this person's date of birth?</li> <li>Please report babies as age 0 when the child is less than 1 year old. Print numbers in boxes. Age on April 1, 2010</li> <li>Month Day Year of birth</li> <li>Please answer BOTH Question 5 about Hispanic origins are not races.</li> <li>Is this person of Hispanic, Latino, or Spanish origin?</li> <li>No, not of Hispanic, Latino, or Spanish origin — Print origin, for example, Agentinean, Colombian, Dominican, Nicaraguan, Salvadoran, Spaniard, and so on. Z</li> <li>White</li> <li>Black, African Arm., or Negro</li> <li>American Indian or Alaska Native — Print name of enrolled or principal tribe. Z</li> <li>White</li> <li>Black, African Arm., or Negro</li> <li>American Indian or Alaska Native — Print name of enrolled or principal tribe. Z</li> <li>Guestian — Print race, for example, Himorg, Ladian, Thai, Pakistani, Cambodian, and so on. Z</li> </ul>	1.	Print name of Person 6
2. How is this person related to Person 1? Mark I ONE box.   □ Husband or wife □ Parent-in-law   □ Biological son or daughter □ Other relative   □ Stepson or stepdaughter □ Roomer or boarder   □ Brother or sister □ Unmarried partner   □ Grandchild □ Other neilative   3. What is this person's sex? Mark I ONE box.   Male □ Female   4. What is this person's sex? Mark I ONE box.   Male □ Female   4. What is this person's sex? Mark I ONE box.   Age on April 1, 2010 Month   Day Year of birth?   Please report babies as age 0 when the child is less than 1 year old.   Print numbers in boxes.   Age on April 1, 2010   Month Day   Year of birth?   Please report babies as age 0 when the child is less than 1 year old.   Print numbers in boxes.   Age on April 1, 2010   Month   Day   Yea, Souther Hispanic, Latino, or Spanish origin   Yes, Ouban   Yes, Quban   Yes, Cuban   Yes, Cuban   Yes, Cuban   Yes, Cuban   Yes, Guban   Yes, Guban   Yes, Cuban   Y		Last Name
<ul> <li>Biological son or daughter    Children in the initial control of the relative    Children in the initial control of the</li></ul>		First Name MI
<ul> <li>Biological son or daughter <ul> <li>Adopted son or daughter</li> <li>Other relative</li> <li>Stepson or stepdaughter</li> <li>Roomer or boarder</li> <li>Brother or sister</li> <li>Housemate or roommate</li> <li>Other nonrelative</li> </ul> </li> <li>3. What is this person's sex? Mark ✗ ONE box. <ul> <li>Male</li> <li>Female</li> </ul> </li> <li>4. What is this person's age and what is this person's date of birth? <ul> <li>Please report babies as age 0 when the child is less than 1 year old. <ul> <li>Print numbers in boxes.</li> <li>Age on April 1, 2010</li> <li>Month Day Year of birth</li> </ul> </li> <li> <ul> <li>Please report babies as age 0 when the child is less than 1 year old. <ul> <li>Print numbers in boxes.</li> <li>Age on April 1, 2010</li> <li>Month Day Year of birth</li> </ul> </li> <li> Please report babies as age 0 when the child is less than 1 year old. <ul> <li>Print numbers in boxes.</li> <li>Age on April 1, 2010</li> <li>Month Day Year of birth</li> </ul> </li> <li> Please report babies can any or Spanish origin and Cuestion 6 about race. For this census, Hispanic origins are not races. </li> <li> Is this person of Hispanic, Latino, or Spanish origin — Print origin, for example, Argentmean, Colontian, Dominican, Nicaraguan, Salvadoran, Spaniard, and so on. <i>q</i> </li> <li> 6. What is this person's race? Mark 🗴 one or more boxes. <ul> <li>White</li> <li>Black, African Am., or Negro</li> <li>American Indian or Alaska Native — Print name of enrolled or principal tibe. <i>q</i></li> <li>White</li> <li>Black, African Am., or Negro</li> <li>American Indian or Alaska Native — Print name of enrolled or principal tibe. <i>q</i></li> <li>Other Asian — Print race, for example, Fijan, Tongan, and so on. <i>q</i></li> <li>Some other race — Print race. <i>q</i></li> <li>In college housing — For child custody</li> <li>In college housing — For child custody</li> <li>In a nursing home or second residence — For another reason</li> <li>If more than stee ore endercontinue.</li> </ul> </li> </ul></li></ul></li></ul>	2.	How is this person related to Person 1? Mark X ONE box.
<ul> <li>3. What is this person's sex? Mark ▼ ONE box.</li> <li>Male Female</li> <li>4. What is this person's age and what is this person's date of birth? Please report bables as age 0 when the child is less than 1 year old. Print numbers in boxes. Age on April 1, 2010 Month Day Year of birth</li> <li>→ NOTE: Please answer BOTH Question 5 about Hispanic origin and Question 6 about race. For this census, Hispanic origins are not races.</li> <li>5. Is this person of Hispanic, Latino, or Spanish origin</li> <li>Yes, Mexican, Mexican Am., Chicano</li> <li>Yes, Puerto Rican</li> <li>Yes, Cuban</li> <li>Yes, cuban</li> <li>Yes, another Hispanic, Latino, or Spanish origin — Print origin, for example, Argeninean. Colonbian. Dominican. Nicaraguan. Salvadoran. Spaniard, and so on. ▼</li> <li>6. What is this person's race? Mark ▼ one or more boxes.</li> <li>White</li> <li>Black, African Am., or Negro</li> <li>American Indian or Alaska Native — Print name of enrolled or principal tribe. ▼</li> <li>Asian Indian Japanese Samoan</li> <li>Other Asian — Print race, for example, Hinong, Labian. Thai.</li> <li>Pakistani, Cambodian, and so on. ▼</li> <li>Some other race — Print race.</li> <li>T. Does this person sometimes live or stay somewhere else?</li> <li>No Yes — Mark ▼ all that apply.</li> <li>In college housing □ for child custody □ in the military □ in jail or prison At a seasonal or second residence □ For another reason</li> <li>✓ More than six people were counted in Outsin 1 on 1</li> </ul>		<ul> <li>Biological son or daughter</li> <li>Adopted son or daughter</li> <li>Stepson or stepdaughter</li> <li>Brother or sister</li> <li>Father or mother</li> <li>Stepson or stepdaughter</li> <li>Conter relative</li> <li>Roomer or boarder</li> <li>Housemate or roommate</li> <li>Unmarried partner</li> </ul>
<ul> <li>4. What is this person's age and what is this person's date of birth? Please report babies as age 0 when the child is less than 1 year old. Print numbers in boxes. Age on April 1, 2010 Month Day Year of birth </li> <li> Age on April 1, 2010 Month Day Year of birth Question 6 about race. For this census, Hispanic origins are not races. 5. Is this person of Hispanic, Latino, or Spanish origin? No, not of Hispanic, Latino, or Spanish origin Yes, Nexican, Mexican Am., Chicano Yes, Puerto Rican Yes, Quban Yes, Puerto Rican Yes, another Hispanic, Latino, or Spanish origin — Print origin, for example, Argentinean, Colombian, Dominican, Nicaraguan, Salvadoran, Spaniard, and so on. Z 6. What is this person's race? Mark Z one or more boxes. White Black, African Arm., or Negro American Indian or Alaska Native — Print name of enrolled or principal tribe. Z White Black, African Arm., or Negro American Indian or Alaska Native — Print name of enrolled or principal tribe. Z White Samoan Other Asian — Print race, for example, Hinong, Laotian, Thai, race, for example, Filian, Tongan, and so on. Z Asison other race — Print race. Z 7. Does this person sometimes live or stay somewhere else? No Yes — Mark Z all that apply. In college housing In the military In a nursing home or second residence For another reason Y fmore than six people were counted in Outerston 1 on the front page, turn the page and continue.</li></ul>	3.	What is this person's sex? Mark X ONE box.
Please report babies as age 0 when the child is less than 1 year old.         Print numbers in boxes.         Age on April 1, 2010       Month       Day       Year of birth         Image: Strategy St	_	
Question 6 about race. For this census, Hispanic origins are not races.         5. Is this person of Hispanic, Latino, or Spanish origin         Yes, No, not of Hispanic, Latino, or Spanish origin         Yes, Question (Mexican Am., Chicano)         Yes, Puerto Rican         Yes, another Hispanic, Latino, or Spanish origin — Print origin, for example, Argentinean, Colombian, Dominican, Nicaraguan, Salvadoran, Spaniard, and so on. ₹         6. What is this person's race? Mark 🗶 one or more boxes.         White         Black, African Am., or Negro         American Indian or Alaska Native — Print name of enrolled or principal tribe. ₹         Asian Indian       Japanese         Filipino       Vietnamesee         Other Asian — Print race, for       Samoan         Other Asian — Print race, for       and so on. ₹         Pakistani, Cambodian, and so on. ₹       and so on. ₹         Topes this person sometimes live or stay somewhere else?         No       Yes — Mark 🗙 all that apply.         In college housing       For child custody         In the military       In jail or prison         At a seasonal       In a nursing home or second residence         For another reason       For another reason	4.	Please report babies as age 0 when the child is less than 1 year old. Print numbers in boxes.
Question 6 about race. For this census, Hispanic origins are not races.         5. Is this person of Hispanic, Latino, or Spanish origin         Yes, No, not of Hispanic, Latino, or Spanish origin         Yes, Mexican, Mexican Am., Chicano         Yes, Queto Rican         Yes, another Hispanic, Latino, or Spanish origin — Print origin, for example, Argentinean, Colombian, Dominican, Nicaraguan, Salvadoran, Spaniard, and so on. ₹         6. What is this person's race? Mark 🗶 one or more boxes.         White         Black, African Am., or Negro         American Indian or Alaska Native — Print name of enrolled or principal tribe. ₹         Asian Indian       Japanese         Rilpion       Vietnamesee         Samoan       Other Asian — Print race, for         Other Asian — Print race, for       and so on. ₹         Pakistani, Cambodian, and so on. ₹       and so on. ₹         No       Yes — Mark 🗙 all that apply.         In college housing       For child custody         In the military       In jail or prison         At a seasonal       In a nursing home or second residence		NOTE Place ensure POTU Question 5 short Ultranic exists and
<ul> <li>No, not of Hispanic, Latino, or Spanish origin</li> <li>Yes, Mexican, Mexican Am., Chicano</li> <li>Yes, Puerto Rican</li> <li>Yes, Cuban</li> <li>Yes, Cuban</li> <li>Yes, another Hispanic, Latino, or Spanish origin — Print origin, for example, Argentinean, Colombian, Dominican, Nicaraguan, Salvadoran, Spaniard, and so on.  6. What is this person's race? Mark  one or more boxes. <ul> <li>White</li> <li>Black, African Am., or Negro</li> <li>American Indian or Alaska Native — Print name of enrolled or principal tribe.</li> <li>Asian Indian   Japanese   Native Hawaiian</li> <li>Chinese   Korean   Guamanian or Chamorro</li> <li>Filipino   Vietnamese   Samoan</li> <li>Other Asian — Print race, for example, Himong, Laotian, Thai, Pakistani, Cambodian, and so on.  7. Does this person sometimes live or stay somewhere else? <ul> <li>No   Yes — Mark  all that apply.</li> <li>In college housing   For child custody</li> <li>In the military   In jail or prison</li> <li>At a seasonal</li> <li>In a nursing home or second residence   For another reason</li> </ul></li></ul></li></ul>		Question 6 about race. For this census, Hispanic origins are not races.
Yes, Mexican, Mexican Am., Chicano Yes, Puerto Rican Yes, Cuban Yes, Cuban Yes, another Hispanic, Latino, or Spanish origin — Print origin, for example, Argentinean, Colombian, Dominican, Nicaraguan, Salvadoran, Spaniard, and so on.  6. What is this person's race? Mark ✗ one or more boxes. White Black, African Am., or Negro American Indian or Alaska Native — Print name of enrolled or principal tribe.  ✓ ✓ ✓ ✓ ✓ ✓ ✓ ✓ ✓ ✓ ✓ ✓	5.	Is this person of Hispanic, Latino, or Spanish origin?
<ul> <li>White</li> <li>Black, African Am., or Negro</li> <li>American Indian or Alaska Native — Print name of enrolled or principal tribe. <i>▼</i></li> <li>Asian Indian</li> <li>Japanese</li> <li>Native Hawaiian</li> <li>Chinese</li> <li>Korean</li> <li>Guamanian or Chamorro</li> <li>Filipino</li> <li>Vietnamese</li> <li>Samoan</li> <li>Other Asian — Print race, for example, Hrmong, Laotian, Thai, Pakistani, Cambodian, and so on. <i>▼</i></li> <li>Some other race — Print race. <i>▼</i></li> <li>Some other race — Print race. <i>▼</i></li> <li>In college housing</li> <li>In college housing</li> <li>In the military</li> <li>In a nursing home or second residence</li> <li>For another reason</li> </ul>		<ul> <li>Yes, Cuban</li> <li>Yes, another Hispanic, Latino, or Spanish origin — Print origin, for example,</li> </ul>
<ul> <li>White</li> <li>Black, African Am., or Negro</li> <li>American Indian or Alaska Native — Print name of enrolled or principal tribe. <i>▼</i></li> <li>Asian Indian</li> <li>Japanese</li> <li>Native Hawaiian</li> <li>Chinese</li> <li>Korean</li> <li>Guamanian or Chamorro</li> <li>Filipino</li> <li>Vietnamese</li> <li>Samoan</li> <li>Other Asian — Print race, for example, Himong, Laotian, Thai, Pakistani, Cambodian, and so on. <i>▼</i></li> <li>Some other race — Print race. <i>▼</i></li> <li>No</li> <li>Yes — Mark <i>X</i> all that apply.</li> <li>In college housing</li> <li>In the military</li> <li>In the military</li> <li>In a nursing home or second residence</li> <li>For another reason</li> </ul>		
<ul> <li>White</li> <li>Black, African Am., or Negro</li> <li>American Indian or Alaska Native — Print name of enrolled or principal tribe. <i>▼</i></li> <li>Asian Indian</li> <li>Japanese</li> <li>Native Hawaiian</li> <li>Chinese</li> <li>Korean</li> <li>Guamanian or Chamorro</li> <li>Filipino</li> <li>Vietnamese</li> <li>Samoan</li> <li>Other Asian — Print race, for example, Hrmong, Laotian, Thai, Pakistani, Cambodian, and so on. <i>▼</i></li> <li>Some other race — Print race. <i>▼</i></li> <li>Some other race — Print race. <i>▼</i></li> <li>In college housing</li> <li>In college housing</li> <li>In the military</li> <li>In a nursing home or second residence</li> <li>For another reason</li> </ul>		
<ul> <li>Chinese  Korean  Guamanian or Chamorro</li> <li>Filipino  Vietnamese  Samoan</li> <li>Other Asian — Print race, for example, Hrmong, Laotian, Thai, Pakistani, Cambodian, and so on. </li> <li>Some other race — Print race. </li> <li>Some other race — Print race. </li> <li>Some other race — Print race. </li> <li>In college housing  For child custody</li> <li>In the military  In jail or prison</li> <li>At a seasonal or second residence For another reason</li> <li>If more than six people were counted in Question 1 on the front page, turn the page and continue.</li> </ul>		White Black, African Am., or Negro
<ul> <li>Chinese Korean Guamanian or Chamorro</li> <li>Filipino Vietnamese Samoan</li> <li>Other Asian — Print race, for example, Hmong, Laotian, Thai, Pakistani, Cambodian, and so on. </li> <li>Some other race — Print race. </li> <li>Some other race — Print race. </li> <li>Some other race — Print race. </li> <li>In college housing In the military For another reason</li> <li>If more than six people were counted in Question 1 on the front page, turn the page and continue.</li> </ul>		
<ul> <li>7. Does this person sometimes live or stay somewhere else?</li> <li>No Yes - Mark X all that apply.</li> <li>In college housing For child custody</li> <li>In the military In jail or prison</li> <li>At a seasonal In a nursing home or second residence For another reason</li> <li>✓ If more than six people were counted in Question 1 on the front page, turn the page and continue.</li> </ul>		Chinese       Korean       Guamanian or Chamorro         Filipino       Vietnamese       Samoan         Other Asian — Print race, for example, Hmong, Laotian, Thai,       Other Pacific Islander — Print race, for example, Fijian, Tongan,
<ul> <li>7. Does this person sometimes live or stay somewhere else?</li> <li>No Yes - Mark X all that apply.</li> <li>In college housing For child custody</li> <li>In the military In jail or prison</li> <li>At a seasonal In a nursing home or second residence For another reason</li> <li>✓ If more than six people were counted in Question 1 on the front page, turn the page and continue.</li> </ul>		
<ul> <li>No</li> <li>Yes — Mark ✗ all that apply.</li> <li>In college housing</li> <li>For child custody</li> <li>In the military</li> <li>In jail or prison</li> <li>At a seasonal</li> <li>In a nursing home or second residence</li> <li>For another reason</li> <li>If more than six people were counted in Question 1 on the front page, turn the page and continue.</li> </ul>		□ Some other race — Print race. <i>▼</i>
<ul> <li>No</li> <li>Yes — Mark ✗ all that apply.</li> <li>In college housing</li> <li>For child custody</li> <li>In the military</li> <li>In jail or prison</li> <li>At a seasonal</li> <li>In a nursing home or second residence</li> <li>For another reason</li> <li>If more than six people were counted in Question 1 on the front page, turn the page and continue.</li> </ul>		
<ul> <li>No</li> <li>Yes — Mark ✗ all that apply.</li> <li>In college housing</li> <li>For child custody</li> <li>In the military</li> <li>In jail or prison</li> <li>At a seasonal</li> <li>In a nursing home or second residence</li> <li>For another reason</li> <li>If more than six people were counted in Question 1 on the front page, turn the page and continue.</li> </ul>	-	
<ul> <li>In the military</li> <li>In jail or prison</li> <li>At a seasonal or second residence</li> <li>For another reason</li> <li>If more than six people were counted in Question 1 on the front page, turn the page and continue.</li> </ul>	1.	
the front page, turn the page and continue.		<ul> <li>In the military</li> <li>In jail or prison</li> <li>At a seasonal or second residence</li> <li>For another reason</li> </ul>
	<b>→</b>	the front page, turn the page and continue.

111102

→ If more people live here, turn the page and continue.

Sex       Age on April 1, 2010       Date of Birth       Related to Person 1'         Male       Female       No         Person 8       Last Name       First Name       MI         Sex       Age on April 1, 2010       Date of Birth       Related to Person 1'         Male       Month       Day       Year       Yes         Person 9       Last Name       First Name       MI         Sex       Age on April 1, 2010       Date of Birth       Related to Person 1'         Male       Sex       Age on April 1, 2010       Date of Birth       Related to Person 1'         Male       Month       Day       Year       Yes         Person 9       Last Name       First Name       MI         Sex       Age on April 1, 2010       Date of Birth       Related to Person 1'         Male       Month       Day       Year       Yes         Person 10       Last Name       First Name       MI         Male       Month       Day       Year       Yes         Person 11       Last Name       First Name       MI         Sex       Age on April 1, 2010       Date of Birth       Related to Person 1'         Male       Male       No	Person 7	Last Name		First Nam	ie		мі
Male Month Day Year Yes   Person 8 Last Name First Name Mi   Sex Age on April 1, 2010 Date of Birth Related to Person 17   Male Month Day Year Yes   Person 9 Last Name First Name Mi   Sex Age on April 1, 2010 Date of Birth Related to Person 17   Male Month Day Year Yes   Person 10 Last Name First Name Mi   Sex Age on April 1, 2010 Date of Birth Related to Person 17   Male Month Day Year Yes   Person 10 Last Name First Name Mi   Sex Age on April 1, 2010 Date of Birth Related to Person 17   Male Month Day Year Yes   Person 11 Last Name First Name Mi   Sex Age on April 1, 2010 Date of Birth Related to Person 17   Male Month Day Year Yes   Person 11 Last Name Mi Month   Sex Age on April 1, 2010 Date of Birth Related to Person 17   Male Month Day Year Yes							
Male       Female       No         Person 8       Last Name       First Name       MI         Sex       Age on April 1, 2010       Date of Birth       Related to Person 11         Male       Month       Day Year       Yes         Person 9       Last Name       First Name       MI         Sex       Age on April 1, 2010       Date of Birth       Related to Person 11         Sex       Age on April 1, 2010       Date of Birth       Related to Person 11         Male       Month       Day Year       Yes         Female       Month       Day Year       Yes         Sex       Age on April 1, 2010       Date of Birth       Related to Person 11         Sex       Age on April 1, 2010       Date of Birth       Related to Person 11         Male       Month       Day Year       Yes         Person 11       Last Name       First Name       MI         Male       Month       Day Year       Yes         Person 12       Last Name       First Name       MI         Sex       Age on April 1, 2010       Date of Birth       Related to Person 12         Male       Female       No       No       No         Sex       A	Sex	Age on April 1, 2010	Date of	Birth		Related to F	Person 1?
Person 8       Last Name       First Name       Mi         Sex       Age on April 1, 2010       Date of Birth       Related to Person 1'         Male       Month       Day       Year       Yes         Person 9       Last Name       First Name       Mi         Sex       Age on April 1, 2010       Date of Birth       Related to Person 1'         Male       Month       Day       Year       Yes         Person 10       Last Name       First Name       Mi         Sex       Age on April 1, 2010       Date of Birth       Related to Person 1'         Sex       Age on April 1, 2010       Date of Birth       Related to Person 1'         Sex       Age on April 1, 2010       Date of Birth       Related to Person 1'         Male       Month       Day       Year       Yes         Person 11       Last Name       First Name       Mi         Sex       Age on April 1, 2010       Date of Birth       Related to Person 1'         Male       Female       Month       Day       Year       Yes         Sex       Age on April 1, 2010       Date of Birth       Related to Person 1'         Male       Male       First Name       Mi	Male		Month	Day	Year	🗆 Yes	
Last Name       Pirst Name       Mi         Sex       Age on April 1, 2010       Date of Birth       Related to Person 1'         Male       Month       Day       Year       Yes         Person 9       Last Name       First Name       Mi         Sex       Age on April 1, 2010       Date of Birth       Related to Person 1'         Male       Month       Day       Year       Yes         Person 10       Last Name       First Name       Mi         Sex       Age on April 1, 2010       Date of Birth       Related to Person 1'         Male       Month       Day       Year       Yes         Person 10       Last Name       First Name       Mi         Male       Month       Day       Year       Yes         Person 11       Last Name       First Name       Mi         Sex       Age on April 1, 2010       Date of Birth       Related to Person 1'         Male       Month       Day       Year       Yes         Person 11       Last Name       First Name       Mi         Male       Month       Day       Year       Yes         Person 12       Last Name       First Name       Mi      <	Female					🗆 No	
Male Month Day Year Yes   Person 9 Last Name First Name Mi   Male Month Day Year Yes   Person 10 Last Name First Name Mi   Male Month Day Year Yes   Person 10 Last Name First Name Mi   Male Month Day Year Yes   Person 11 Last Name First Name Mi   Male Month Day Year Yes   Person 11 Last Name First Name Mi   Male Month Day Year Yes   Person 11 Last Name First Name Mi   Male Month Day Year Yes   Person 12 Last Name First Name Mi   Male Male First Name Mi   Male Month Day Year Yes	Person 8	Last Name		First Nam	Ie		мі
Male Month Day Year Yes   Person 9 Last Name First Name MI   Sex Age on April 1, 2010 Date of Birth Related to Person 1'   Male Month Day Year Yes   Person 10 Last Name First Name MI   Sex Age on April 1, 2010 Date of Birth Related to Person 1'   Male Month Day Year Yes   Person 10 Last Name First Name MI   Sex Age on April 1, 2010 Date of Birth Related to Person 1'   Male Month Day Year Yes   Person 11 Last Name First Name MI   Male Month Day Year Yes   Person 12 Last Name First Name MI   Male First Name MI   Male Month Day Year   Person 12 Last Name First Name MI   Male Month Day Year Yes   Male Month Day Year Yes							
Nate Female   Female   Person 9   Last Name   Male   Female   Male   Person 10   Last Name   Person 10   Last Name   First Name   Male   Person 11   Last Name   First Name   Male   Person 11   Last Name   Person 12   Last Name   First Name   Male   Person 12   Male   Male   Male   Male   Male   Male   Person 12   Last Name   First Name   Male   Month   Date of Birth   Month   Date of Birth   Related to Person 12   Last Name   Month   Date of Birth   Month   Male	Sex	Age on April 1, 2010	Date of	Birth		Related to P	erson 1?
Person 9       Last Name       First Name       MI         Sex       Age on April 1, 2010       Date of Birth       Related to Person 11         Male       Month       Day       Year       Yes         Female       Month       Day       Year       No         Person 10       Last Name       First Name       MI         Sex       Age on April 1, 2010       Date of Birth       Related to Person 11         Male       Month       Day       Year       Yes         Person 11       Last Name       Mi       Month       Day       Year       Yes         Person 11       Last Name       First Name       MI       Month       Day       Year       Yes         Person 11       Last Name       First Name       MI       MI       Month       Day       Year       Yes         Person 12       Last Name       First Name       MI       MI       MI       MI       MI         Sex       Age on April 1, 2010       Date of Birth       Related to Person 11       No       No         Person 12       Last Name       First Name       MI       MI       MI       MI         Sex       Age on April 1, 2010       Date of	Male		Month	Day	Year	Yes	
Last Name First Name     Sex Age on April 1, 2010     Person 10   Last Name     Female     Date of Birth     Person 10   Last Name     First Name     Male   Male   Female     Male     Male   Female     Male   Person 11   Last Name   Male   Female     First Name     Mi   Male   Person 11   Last Name   Male   Female     First Name   Male   Female     Person 11   Last Name   Male   Female     First Name   Male   Person 12   Last Name   First Name   Male   Person 12   Last Name   Male   Male   Male   Male   Male   Male   First Name   Mi   Male   Person 12   Last Name   First Name   Mi   Male   Male   Male   Male   Male   Male   Male   Male   Person 12   Last Name   Mi   Male <tr< td=""><td>Female</td><td></td><td></td><td></td><td></td><td>🗆 No</td><td></td></tr<>	Female					🗆 No	
Male Month Day Year Yes   Person 10 Last Name First Name Mi   Sex Age on April 1, 2010 Date of Birth Related to Person 1'   Male Month Day Year Yes   Person 11 Last Name First Name Mi   Sex Age on April 1, 2010 Date of Birth Related to Person 1'   Male Month Day Year Yes   Person 11 Last Name First Name Mi   Sex Age on April 1, 2010 Date of Birth Related to Person 1'   Male Month Day Year Yes   Person 12 Last Name First Name Mi   Sex Age on April 1, 2010 Date of Birth Related to Person 1'   Male Month Day Year Yes	Person 9	Last Name		First Nam	ie		МІ
Male Month Day Year Yes   Person 10 Last Name First Name Mi   Sex Age on April 1, 2010 Date of Birth Related to Person 1'   Male Month Day Year Yes   Person 11 Last Name First Name Mi   Sex Age on April 1, 2010 Date of Birth Related to Person 1'   Male Month Day Year Yes   Person 11 Last Name First Name Mi   Sex Age on April 1, 2010 Date of Birth Related to Person 1'   Male Month Day Year Yes   Person 12 Last Name First Name Mi   Sex Age on April 1, 2010 Date of Birth Related to Person 1'   Male Month Day Year Yes							
Female   Female   Person 10   Last Name   First Name   Male   Female   First Name Mi Person 11 Last Name First Name Mi Male First Name First Name Mi Person 11 Last Name First Name Mi Sex Age on April 1, 2010 Date of Birth Male First Name Mi Sex Age on April 1, 2010 Date of Birth Person 12 Last Name First Name Mi Sex Age on April 1, 2010 Date of Birth Male First Name Mi Sex Age on April 1, 2010 Date of Birth Person 12 Last Name First Name Mi Sex Age on April 1, 2010 Date of Birth Related to Person 12 Male First Name Mi Sex Age on April 1, 2010 Date of Birth Related to Person 12 Kage on April 1, 2010 Date of Birth Person 12 Last Name First Name Mi Sex Age on April 1, 2010 Date of Birth Para Yes Mi Sex Age on April 1, 2010 Date of Birth Para Yes Mi Sex Male Yes	Sex	Age on April 1, 2010	Date of	Birth		Related to F	erson 1?
Person 10       Last Name       First Name       MI         Sex       Age on April 1, 2010       Date of Birth       Related to Person 1'         Male       Month       Day       Year       Yes         Person 11       Last Name       First Name       MI         Sex       Age on April 1, 2010       Date of Birth       Related to Person 1'         Male       Month       Day       Year       Yes         Person 11       Last Name       First Name       MI         Male       Month       Day       Year       Yes         Person 12       Last Name       First Name       MI         Sex       Age on April 1, 2010       Date of Birth       Related to Person 1'         Male       Month       Day       Year       Yes         Person 12       Last Name       First Name       MI         Male       Month       Day       Year       Yes	Male		Month	Day	Year	Yes	
Sex Age on April 1, 2010 Date of Birth Related to Person 1'   Male Month Day Year Yes   Person 11 Last Name First Name MI   Sex Age on April 1, 2010 Date of Birth Related to Person 1'   Male Month Day Year Yes   Person 12 Last Name First Name MI   Sex Age on April 1, 2010 Date of Birth Related to Person 1'   Male Month Day Year Yes   Person 12 Last Name First Name MI   Male Month Day Year Yes   Male Month Day Year Yes	Female					🗆 No	
Male Month Day Year Yes   Person 11 Last Name First Name MI   Sex Age on April 1, 2010 Date of Birth Related to Person 1'   Male Month Day Year   Female No	Person 10	Last Name		First Nam	e		мі
Male Month Day Year Yes   Person 11 Last Name First Name Mi   Cerson 11 Last Name First Name Mi   Sex Age on April 1, 2010 Date of Birth Related to Person 1'   Male Month Day Year   Female Month Day Year							
Female No     Person 11 Last Name     Person 11   Last Name     First Name     Male   Female     Person 12   Last Name   First Name     First Name     Mil     Person 12   Last Name   First Name     Mil   Sex   Age on April 1, 2010   Date of Birth   Mil   Person 12   Last Name   First Name   Mil   Male   Male     Month   Date of Birth   Related to Person 12   Last Name   Mil   Male     Person 12     Last Name     Mil     Person 12     Last Name     Person 12     Last Name     Person 12     Last Name     Person 12     Person 12     Person 12     Person 12     Person 12     Person 12 <td>Sex</td> <td>Age on April 1, 2010</td> <td>Date of</td> <td>Birth</td> <td></td> <td>Related to F</td> <td>erson 1?</td>	Sex	Age on April 1, 2010	Date of	Birth		Related to F	erson 1?
Person 11     Last Name     First Name     MI       Sex     Age on April 1, 2010     Date of Birth     Related to Person 12       Male     Month     Day     Year       Person 12     Last Name     First Name     MI       Sex     Age on April 1, 2010     Date of Birth     Related to Person 12       Male     Mi     Mi     Mi       Sex     Age on April 1, 2010     Date of Birth     Related to Person 12       Male     Mi     Mi     Mi     Mi	Male		Month	Day	Year	Yes	
Cast Name First Name     Sex Age on April 1, 2010     Male     Male     Person 12     Last Name     First Name     Mil     Sex     Age on April 1, 2010     Date of Birth     Male     Male     Male     Male     Male     Male     Person 12     Last Name     Mil     Male     Male     Male     Person 12     Last Name     Mil     Person 12     Last Name     Mil     Pate of Birth     Related to Person 12     Pate of Birth	Female					🗆 No	
Male     Month     Day     Year     Yes       Female     Image: Second 12     Last Name     First Name     No       Person 12     Last Name     First Name     MI       Second 2     Age on April 1, 2010     Date of Birth     Related to Person 12       Male     Month     Day     Year     Yes	Person 11	Last Name		First Nam	ie		МІ
Male     Month     Day     Year     Yes       Female     Image: Sex Age on April 1, 2010     Date of Birth Month     Related to Person 12       Male     Month     Day     Year     Yes							
Male     Yes       Female     No       Person 12     Last Name     First Name     Mi       Sex     Age on April 1, 2010     Date of Birth     Related to Person 12       Male     Month     Day     Year     Yes	Sex	Age on April 1, 2010	Date of	Birth		Related to F	erson 1?
Person 12     Last Name     First Name     MI       Sex     Age on April 1, 2010     Date of Birth     Related to Person 12       Male     Month     Day     Year	Male		Month	Day	Year	Yes	
Case Name     Prist Name     Mit       Sex     Age on April 1, 2010     Date of Birth     Related to Person 1?       Male     Month     Day     Year     Yes	Female					🗆 No	
Male Month Day Year Yes	Person 12	Last Name		First Nam	e		МІ
Male Month Day Year Yes							
	Sex	Age on April 1, 2010	Date of	Birth		Related to P	erson 1?
Female No	Male		Month	Day	Year	Yes	
						🗆 No	
	Female					FOR OFFICI	AL USE (
Thank you for completing your official JIC1 JIC2	Female	you for com	pletir	ng yo	ur official		

#### If your enclosed postage-paid envelope is missing, please mail your completed form to: U.S. Census Bureau National Processing Center 1201 East 10th Street Jeffersonville, IN 47132

If you need help completing this form, *call 1-866-872-6868 between 8:00 a.m. and 9:00 p.m.*, 7 days a week. The telephone call is free.

**TDD** — Telephone display device for the hearing impaired. Call 1-866-783-2010 between 8:00 a.m. and 9:00 p.m., 7 days a week. The telephone call is free.

**¿NECESITA AYUDA?** Si usted necesita ayuda para completar este cuestionario, llame al 1-866-928-2010 entre las 8:00 a.m. y 9:00 p.m., 7 días a la semana. La llamada telefónica es gratis.

The U.S. Census Bureau estimates that, for the average household, this form will take about 10 minutes to complete, including the time for reviewing the instructions and answers. Send comments regarding this burden estimate or any other aspect of this burden to: Paperwork Reduction Project 0607-0919-C, U.S. Census Bureau, AMSD-3K138, 4600 Silver Hill Road, Washington, DC 20233. You may e-mail comments to <Paperwork@census.gov>; use "Paperwork Project 0607-0919-C" as the subject.

Respondents are not required to respond to any information collection unless it displays a valid approval number from the Office of Management and Budget.



# Appendix E. Maps

See the separate Summary Population and Housing Characteristics reports.

## Appendix F. Operational Overview and Accuracy of the Data

## CONTENTS

Master Address File Development	F-1
Local Update of Census Addresses	F-2
Address Canvassing	F-2
Group Quarters	F-2
Update/Leave	F-3
Nonresponse Follow-Up	F-3
Other Address and Geocoding Operations	F-3
Vacant/Delete Check	F-4
Field Verification	F-4
Remote Areas	F-5
Group Quarters Enumeration	F-5
Service-Based Enumeration and Enumeration at Transitory Locations	F-5
Confidentiality of the Data	F-6
Title 13 U.S. Code	F-6
Disclosure Avoidance	F-6
Data Swapping	F-6
Nonsampling Error	F-6
Types of Nonsampling Error	F-7
Reduction of Nonsampling Error	F-7
Resolving Multiple Responses	F-8
Data Editing	F-8
Count Imputation	F-9
General Imputation Rules	F-9

## MASTER ADDRESS FILE DEVELOPMENT

As in Census 2000, the base for the address list for the 2010 Census was the address list from the previous census. Various updates were made to the address list during the intervening decade. The primary source of new addresses after Census 2000 was the Delivery Sequence File (DSF) from the U.S. Postal Service (USPS). The U.S. Census Bureau acquired this file of all mailing addresses in the United States and updated the Master Address File (MAF) twice a year (March and October) until February 2010. Addresses must be associated with a block to be included in the census. The process of associating these addresses with a block is called geocoding. For the Census Bureau, the file where geographic information is contained is the Topologically Integrated Geographic Encoding and Referencing System (TIGER®). During this decade, the MAF and TIGER® have been integrated into the MAF/TIGER® database (MTdb).

For the processing of the DSF records, city-style addresses (containing a house number and street name) of residential units were applied to the MAF in those blocks that, in general terms, had been found to have a majority of city-style addresses in order that duplication would not result from the addition of these addresses. Another file from the USPS, the Locatable Address Conversion System (LACS), contained linkages for addresses that had been changed. Use of this file by the Census Bureau allowed for old and new addresses to be linked in the MTdb. This was especially desirable for linking the non-city-style addresses that had been converted to city-style addresses.

Various field operations, such as census tests and the update of rural area addresses for the American Community Survey, led to localized updates or updates in specific types of areas. In particular, updating addresses with post office box type addresses in the rural area was meant to balance the updating of the MTdb with city-style addresses from the DSF.

### Local Update of Census Addresses

The first large-scale update of addresses for the decennial census was the Local Update of Census Addresses (LUCA) program. In this program, governmental units (GUs) were allowed to participate in updating the address list in three different ways. One option allowed for review of the Census Bureau's address list, while the other options allowed only for the GUs to submit a list of addresses to the Census Bureau. Under any of these options, new addresses submitted by the GUs were included on the subsequent address list. These addresses could be for housing units (HUs) or for group quarters (GQs). The submitted addresses were then included in the universe for validation in the next major address list development operation, Address Canvassing, which occurred between April and July 2009.

### Address Canvassing

Address Canvassing was conducted in all areas of the United States and Puerto Rico except in the areas that were designated for Remote Alaska or Remote Update Enumerate in the census. Address Canvassing was a dependent check of the list of addresses, as well as of the maps. The Address Canvassing operation was performed using automation, which allowed for the integration of address and map updates, as well as the imposition of rules on what constitutes a minimum allowable address and the collection of particular geographic fields. The allowable actions on the addresses in Address Canvassing were validate, nonresidential, delete, duplicate, address correction, and an action for designating possible GQs. Adds to the list were also allowed. All deletes and duplicates were validated during the next phase of the operation, called delete verification. The results from Address Canvassing were incorporated into the MTdb. One of the first uses of these results was for creating feedback to the GUs participating in LUCA. The results from processing the Address Canvassing updates were also used for the creation of the initial census address list starting in July 2009, the initial Universe Control and Management (UC&M) file. Printing of the questionnaires used this address list.

### **Group Quarters**

The results of Address Canvassing also contributed to the universe for the next operation, which was Group Quarters Validation (GQV). The procedures for creating the address list of GQs were significantly different for the 2010 Census as opposed to previous censuses. In order to reduce duplication and geographic data errors, the address lists of HUs and GQs were integrated in the MTdb. The list of potential GQs going into GQV was the accumulation of GQ addresses from Census 2000, GQ addresses acquired from various sources, and addresses listed as Other Living Quarters (potential GQs) in Address Canvassing. Cases designated as GQs through other sources were intended to be sent to GQV regardless of the Address Canvassing status. However, it was discovered during processing of the LUCA updates that GUs often listed apartment buildings or commercial units as GQs. The schedule for completing GQV, in October 2009, was one of the riskiest in the census. For these units to remain on the list of units to be checked in GQV put timely completion of the operation at risk, and thus, the entire census schedule. Therefore, from the LUCA updates making their way to GQV, only the units with facility names that included special key names known to be associated with group quarters were designated for follow-up in GQV unless they were also designated as possible GQs in Address Canvassing. The addresses in GQV could receive an action of GQ along with the type of GQ, HU, nonresidential, vacant, transient (meaning the location was connected to a geographic area that should be enumerated in the Enumeration at Transitory Locations operation), delete, or duplicate.

The results from GQV were processed in November 2009. Updates were made to the initial UC&M, resulting in the enumeration UC&M, or the full census universe. Units that were marked as housing units

in GQV were designated as adds to the initial UC&M universe. Other adds to this universe resulted from DSF updates that had occurred between the creation of the Address List for Address Canvassing and the creation of the enumeration UC&M. There were three DSFs contributing new adds to this UC&M file. A supplemental printing of addressed questionnaires resulted from this updated file. These questionnaires were either added to the mail stream at the point that questionnaires were delivered by the USPS or sent to the Local Census Offices in those areas where the added addresses occurred in Update/Leave areas.

### **Update/Leave**

Update/Leave (U/L) is an operation in which questionnaires are hand-delivered due to potential problems with postal delivery of addresses. The presence of staff in the field for this delivery allows the simultaneous updating of the address lists and maps. Addresses on the address list in U/L areas received the actions of verify, correction, nonresidential, delete, or duplicate. Maps could also receive updates. The operation occurred between March 1 and April 2, 2010. There were approximately 12 million housing units in stateside U/L areas, and Puerto Rico (about 1.6 million addresses) was entirely U/L. There was no check on the deletes and duplicates designated in this operation because the operation was performed on paper and there was a timing issue with processing. The status of nonresponding units that were in the enumeration universe was checked in the later Nonresponse Follow-Up operation.

### **Nonresponse Follow-Up**

Nonresponse Follow-Up (NRFU) is the operation in which nonresponding households from both mailout/ mailback and U/L areas are followed up and enumerated, if possible. Other options within NRFU are to mark the unit vacant (either a regular vacant or seasonal), delete, or duplicate. It is also possible to add units and perform the enumeration on them. The maps also may be updated. The status of regular vacants and deletes is checked in the subsequent operation, the Vacant/Delete Check.

### **Other Address and Geocoding Operations**

No additional updates were made to the enumeration universe in the UC&M before the start of NRFU. However, there were still operations and processes adding addresses to the MTdb, or in some cases, adding geographic data that allowed the addresses to be included in the census. These were: 1) LUCA Appeals; 2) New Construction; 3) HU Address Review; 4) Count Review; 5) Spring 2010 DSF; 6) newly geocoded addresses; 7) addresses resulting from a follow-up of INFO-COMMs (standardized forms used to document problems, issues, and unusual situations or to ask questions about procedures and other workrelated matters by field staff) submitted during Address Canvassing; and 8) U/L added addresses.

LUCA Appeals was a process where a GU that participated in LUCA submitted challenges to the outputs from Address Canvassing. The challenged addresses were reviewed, and those that were approved were accepted back onto the census list.

New Construction was an effort similar to LUCA in which the participating GU submitted addresses that represented newly constructed and livable housing.

The HU Address Review was a headquarters review of addresses coming from a variety of sources. In general, these were people who reported situations, such as large apartment buildings missing from the census universe, where the report made it to headquarters personnel. Staff in the Geography Division researched these address submissions to determine if they were truly missing from the census address list and, if so, why. When it was found that addresses should be included on the census address list and did not duplicate other addresses already on the census address list, they were submitted for processing in the same format as files from the New Construction and Count Review programs.

Count Review was another effort undertaken with governmental representatives with an eye toward identifying housing that was missing from the list.

The Spring 2010 DSF contained mailable addresses as of February 2010. Residential addresses appearing on this list that were not already included in the MTdb were assumed to represent mostly newly constructed units. For the next source of addresses on this update, there were a few million addresses residing on the MTdb that had not yet been geocoded. It was assumed that these addresses would be added in Address Canvassing if they truly existed.

However, when Address Canvassing was completed and only about half of the addresses had been added in the operation, and at the same time there were some concerns about the coverage of the list, the Census Bureau undertook an independent effort in early 2010 to find geocodes for these units after first checking that the addresses were not represented on the list in another form.

The next addition of addresses resulted from Address Canvassing INFO-COMMs. The design of the automated instrument did not allow for units to be added during the Quality Control (QC) phase of the operation if the assignment had passed QC. Nevertheless, in some areas QC staff found large numbers of missing addresses that were not picked up within the QC sample. They filled out an INFO-COMM to apprise the local office staff of the situation. In early 2010, there was an effort to identify which of these cases were really missing units and where they should be added to the list. An input file that mimicked the inputs of the other operations adding addresses was created for these units to be added to the census list in this process, as well.

The final source of new addresses listed here was U/L adds. These are units that did not appear on the list used for U/L but that were identified as valid in the field. Questionnaires were delivered to these units, and updates were made to the MTdb based on the results of this operation. However, the processing of U/L actions could not be completed in time to update the NRFU universe without automation. Thus, in order to perform enumeration on U/L adds for households that did not return the form, the units needed to be included in the subsequent updated universe.

### Vacant/Delete Check

These addresses just described made it into the enumeration universe for the first time for the Vacant/ Delete Check (VDC). Not all of these addresses required a visit for enumeration during the VDC. In particular, if a householder at an address added during U/L mailed in the form in time, no additional visit was required. In addition, an operation dubbed the Late Add Mailing resulted in many of these addresses being mailed forms earlier than enumeration would have occurred. In particular, the LUCA Appeals addresses, the addresses from the most recent DSF that were geocoded to a block, and the addresses that were newly geocoded during the geocoding research were placed on a file for which guestionnaires were printed and mailed. A unique processing ID was printed on each of these questionnaires, which enabled the questionnaires to be linked up to the census ID that was used when the units were added to the VDC universe. This also allowed for the information about receipt of a questionnaire to be passed back to the universe file and removed from the universe of follow-up cases. Therefore, the final list of units requiring follow-up and potential enumeration in VDC were the regular vacants and deletes as designated in NRFU and the new units added from the seven sources listed above for which no questionnaire was received by the time of universe creation. The universe of addresses printed within the address registers were all units that appeared in the enumeration universe plus the units added from the seven sources listed. One category of new address that did not appear on the VDC listing pages, due to timing, were the units that were added during NRFU.

## **Field Verification**

There was one final check of particular addresses in the field. This operation is called Field Verification, and it was performed in the 2010 Census much as it was in Census 2000. Only specific addresses within the entire universe of addresses were acted on during this status check. Units designated for follow-up in this operation received a status of valid (or verify), delete, or duplicate. The addresses in the universe for this check in the 2010 Census included two categories of cases. The first was a check of new addresses that resulted from Be Counted forms or calls to the Telephone Questionnaire Assistance line that did not

have a related census ID. These addresses needed to be verified in the field before they were added to the census. They must be associated with a particular block before they could be sent for field work. The second category of cases was units that potentially needed to be removed from the universe based on the identification of duplicated persons in those units. Person duplication occurs for many reasons, one of which is duplication of housing units on the address list. Units linked by person matching that are within a close geographic area have been found in testing to be highly associated with housing-level problems. However, there are other situations that can lead to such person duplication that are not housing unit duplication, so these units identified as potential duplicates needed to be field checked before they could be safely removed from the census address list. For those units that were designated as duplicates, an indicator of which unit on the list that unit duplicated was collected.

### **Remote Areas**

The descriptions above cover the vast majority of housing units in the United States and in all of Puerto Rico. However, there are some particularly remote or problematic areas that were designated for other types of enumeration. The first of these to start was Remote Alaska. In this operation, enumeration was scheduled to occur in fishing and hunting villages before the ice broke and the villagers scattered from their winter homes. Other areas in Alaska that were remote but where the population is stationary were designated for Remote Update/Enumerate. The methodology is the same for these two operations. The incoming address list was based on what was there during Census 2000. Updates were made to the address list and maps, and the households were enumerated at the same time. An area of Maine was also designated for Remote Update/Enumerate.

Some areas of the country (covering about 1.5 million addresses) were designated for Update/Enumerate. In these areas, Address Canvassing was completed, but it was felt that enumeration by Mailout/Mailback or U/L would have been problematic. These areas could be seasonal housing, federally designated tribal areas, or areas with particularly low predicted response rates based on various demographic factors. In Update/Enumerate, as in Remote Update/Enumerate and Remote Alaska, updates were made to the address list and maps at the same time that enumeration was completed. In general, this is the last operation that occurs in these areas, although it is possible for units in the Field Verification universe to be in these areas.

### **GROUP QUARTERS ENUMERATION**

A list of nonstandard housing, such as college dormitories and group homes, was tracked in the MTdb in conjunction with the housing unit list. The list of these GQs was compiled from various sources, including the Census 2000 list of GQs, LUCA participants, the Federal-State Cooperative for Population Estimates, and Address Canvassing. The GQV of these addresses occurred in October 2009, as described above. The units that remained GQs after this check were included in Group Quarters Advance Visit (GQAV), and then Group Quarters Enumeration (GQE). In GQE, individual census questionnaires—meaning individual questionnaires for each person—were distributed at the GQs and collected by the field staff. A count of persons associated with a particular GQ resulted from this operation.

### SERVICE-BASED ENUMERATION AND ENUMERATION AT TRANSITORY LOCATIONS

Service-Based Enumeration (SBE) was designed to account for the enumeration of persons without a usual residence that use service facilities (i.e., shelters, soup kitchens, and mobile food vans). In the 2010 Census, 3 days (March 29–31) were designated for these enumeration activities. Different types of facilities were designated for different days. Only persons using the service facility on the interview day were enumerated at that location. It was possible for people to be counted in more than one location due to use of different facilities on subsequent days. There is an unduplication of SBE persons for the purpose of minimizing this duplication.

People experiencing homelessness could also complete a Be Counted form and check the box indicating this status. To the extent that such persons could be associated with a state and county based on the information provided on the form, they will be counted at a Group Quarters within that state and county.

Certain areas were designated for Enumeration at Transitory Locations (ETL). These included RV parks and marinas where people were living as of Census Day if people living in these locations had no other permanent place to stay. The locations where ETL took place were designated in GQAV. When people were enumerated in ETL, the particular location was considered a housing unit.

## **CONFIDENTIALITY OF THE DATA**

The Census Bureau has modified some data in this data release to protect confidentiality. Title 13 U.S. Code, Section 9, prohibits the Census Bureau from publishing results in which an individual's data can be identified.

The Census Bureau's internal Disclosure Review Board monitors the disclosure review process and sets the confidentiality rules for all data releases. A checklist approach is used to ensure that all potential risks are considered and addressed. A list of possible concerns is created and the Disclosure Review Board makes sure that the appropriate steps are taken to assure the confidentiality of the data.

## Title 13 U.S. Code

Title 13 of the U.S. Code authorizes the Census Bureau to conduct surveys and censuses and mandates that any information obtained from private individuals and establishments remains confidential. Section 9 of Title 13 prohibits the Census Bureau from releasing "any publication whereby the data furnished by any particular establishment or individual under this title can be identified." Section 214 of Title 13, as modified by the Federal Sentencing Reform Act, imposes a fine of not more than \$250,000 and/or imprisonment of not more than 5 years for publication or communication in violation of Section 9.

### **Disclosure Avoidance**

Disclosure avoidance is the process of disguising data to protect confidentiality. A disclosure of data occurs when someone can use published statistical information to identify an individual who provided information under a pledge of confidentiality. Using disclosure avoidance, the Census Bureau modifies or removes all of the characteristics that put confidential information at risk for disclosure. Although it may appear that a table shows information about a specific individual, the Census Bureau has taken steps (such as data swapping) to disguise the original data while making sure the results are useful.

## Data Swapping

Data swapping is a method of disclosure avoidance designed to protect confidentiality in tables of frequency data (the number or percentage of the population with certain characteristics). Data swapping is done by editing the source data or exchanging records for a sample of cases. A sample of households is selected and matched on a set of selected key variables with households in neighboring geographic areas (geographic areas with a small population) that have similar characteristics (same number of adults, same number of children, etc.). Because the swap often occurs within a geographic area with a small population, there is no effect on the marginal totals for the geographic area with a small population or for totals that include data from multiple geographic areas with small populations. Because of data swapping, users should not assume that tables with cells having a value of one or two reveal information about specific individuals.

## NONSAMPLING ERROR

In any large-scale statistical operation, such as the 2010 Census, human- and computer-related errors occur. These errors are commonly referred to as nonsampling errors. Such errors include not enumerating every household or every person in the population, not obtaining all required information from the respondents, obtaining incorrect or inconsistent information, and recording information incorrectly. In

addition, errors can occur during the field review of the enumerators' work, during clerical handling of the census questionnaires, or during the electronic processing of the questionnaires.

While it is impossible to completely eliminate nonsampling error from an operation as large and complex as the decennial census, the Census Bureau attempts to control the sources of such error during the collection and processing operations. Described below are the primary sources of nonsampling error and the programs instituted to control this error in the 2010 Census. The success of these programs, however, was contingent upon how well the instructions actually were carried out during the census.

### **Types of Nonsampling Error**

#### Nonresponse

Nonresponse to particular questions on the census questionnaire or the failure to obtain any information for a housing unit allows for the introduction of bias into the data because the characteristics of the nonrespondents have not been observed and may differ from those reported by respondents. As a result, any imputation procedure using respondent data may not completely reflect these differences either at the elemental level (individual person or housing unit) or on the average. Some protection against the introduction of large biases is afforded by minimizing nonresponse. Characteristics for the nonresponses were imputed by using reported data for a person or housing unit with similar characteristics.

### Respondent and Enumerator Error

The person answering the mail questionnaire for a household or responding to the questions posed by an enumerator could serve as a source of error, although the question wording was extensively tested in several experimental studies prior to the census. The mail respondent may overlook or misunderstand a question or answer a question in a way that cannot be interpreted correctly by the data capture system. The enumerator may also misinterpret or otherwise incorrectly record information given by a respondent or may fail to collect some of the information for a person or household. To control problems such as these with the field enumeration, the work of enumerators was monitored carefully. Field staff were prepared for their tasks by using standardized training packages that included hands-on experience in using census materials. A sample of the households interviewed by each enumerator were reinterviewed to control for the possibility of fabricated data being submitted by enumerators.

### Processing Error

The many phases involved in processing the census data represent potential sources for the introduction of nonsampling error. The processing of the census questionnaires completed by enumerators included field review by the crew leader, check-in, and transmittal of completed questionnaires. No field reviews were done on the mail return questionnaires for this census.

Error may also be introduced by the misinterpretation of data by the data capture system or the failure to capture all the information that the respondents or enumerators provided on the forms. Write-in entries go through coding operations, which may also be a source of processing error in the data. Many of the various field, coding, and computer operations undergo a number of quality control checks to help ensure their accurate application.

### **Reduction of Nonsampling Error**

To reduce various types of nonsampling errors, a number of techniques were implemented during the planning, development of the mailing address list, data collection, and data processing activities. Quality assurance methods were used throughout the data collection and processing phases of the census to improve the quality of the data. A reinterview program was implemented to minimize the errors in the data collection phase for enumerator-filled questionnaires.

Several coverage improvement programs were implemented during the development of the census address list and census enumeration and processing to minimize undercoverage of the population and housing units. These programs were developed based on experience from previous decennial censuses and results from the 2010 Census testing cycle.

- Be Counted questionnaires, unaddressed forms requesting all questionnaire items plus a few additional items, were available in public locations for people who believed they were not otherwise counted.
- An introductory letter was sent to all mailout/mailback addresses and many addresses in update/leave areas prior to the mailing of the census form. A reminder postcard was also sent to these addresses.
- A replacement questionnaire was sent to nonresponding addresses in selected areas.
- Bilingual English/Spanish questionnaires were sent to all addresses in selected areas.
- Forms in Spanish, Chinese (simplified), Korean, Russian, and Vietnamese were mailed to those who requested them and Language Assistance Guides were available in 59 languages.
- A well-publicized toll-free phone number was available to answer questions about the forms, and responses could be taken over the phone.
- Under the LUCA program, local officials had the opportunity to address specific concerns about the accuracy and completeness of the address list.
- A Coverage Followup (CFU) telephone interview operation was implemented with the express purpose
  of improving within household coverage. Cases were telephoned when there was a discrepancy
  between the number in the count of persons box and the number of persons with data. A householdlevel undercoverage question was added to the questionnaire, and person-level overcoverage questions
  were also added. Certain categories of households checking these boxes were also selected for CFU
  for roster clarification. In addition, large households, or those with more than six household members,
  were selected for inclusion in CFU for the purpose of collecting full demographic data for persons
  beyond the first six.

### **Resolving Multiple Responses**

With multiple ways for people to initiate or complete their enumeration, as well as the field follow-up operations, it was very likely that some households would be enumerated more than once. A special computer process was implemented to control the extent of this type of nonsampling error by resolving situations where more than one form was received from an address. The process consisted of several steps. Addresses that had more than one viable return were analyzed. Household data from one form were chosen as the household data to use in subsequent census processing. There are situations in which persons can then be added to the household roster if they are not already represented there. These are the cases in which a Be Counted form for a partial household was submitted for the same address, and when an enumeration operation discovers a person who should be counted at a different address (a Usual Home Elsewhere) from the address being enumerated.

### DATA EDITING

The objective of the processing operation was to produce a set of data that describes the population as accurately and clearly as possible. As with Census 2000, information on 2010 Census questionnaires generally was not edited for consistency, completeness, and acceptability during field data collection nor during data capture operations. Enumerator-filled questionnaires were reviewed by census crew leaders and local office clerks for adherence to specified procedures. No clerical review of mail return questionnaires was done to ensure that the information on the form could be data captured, nor were households contacted to collect data that were missing from census returns as in previous censuses.

Most census questionnaires received by mail from respondents as well as those filled by enumerators were processed through a new contractor-built image scanning system that used optical mark and character recognition to convert the responses into computer files. The optical character recognition, or OCR, process used several pattern and context checks to estimate accuracy thresholds for each write-in field. The system also used edits on interpreted write-in responses to decide whether the field values read by the machine interpretation were acceptable. If the value read had a lower than acceptable accuracy threshold or was outside of the edit range, the image of the item was displayed to a keyer, who then entered the response.

To control the creation of possibly erroneous persons from questionnaires completed incorrectly or containing stray marks, an edit on the number of persons indicated on each mail return and enumerator-filled questionnaire was implemented as part of the data capture system. In addition, a new edit identified questionnaires with information written outside of the response boxes. Detection of either of these conditions by the edits subsystem resulted in the review of the questionnaire image at a workstation by an operator who ensured that the person data were captured fully and correctly.

At Census Bureau headquarters, the data records were subjected to a computer edit that identified households exhibiting a possible coverage problem and those with more than six household members. Attempts were made to contact these households on the telephone to correct the count inconsistency and to collect the census data for those people for whom there was no room on the questionnaire.

### **Count Imputation**

Once census processing is completed, each address included in the census data collection has to be classified as a nonexistent unit, a vacant unit, or an occupied housing unit. Records that are classified as an occupied unit also need a reported number of residents. This information is necessary to have a complete count of the population and housing units in the United States as of Census Day. Because of the complexity of census operations, there are records that do not have such information by the end of the follow-up activities and data processing. To fill in this missing information, the Census Bureau conducted count imputation, which assigns a unit status and household size to records without such information. This process also included assigning household size to occupied units without household size information. Count imputation processing did not include group quarters.

In count imputation, all the records in the enumeration universe were partitioned within a designated geographical area into small groups based on certain characteristics. For each small group, a probability distribution of unit status and size from the records that had this information was created. Then, the distribution was used to impute for the missing data status and/or household size.

### **General Imputation Rules**

The final automated edit and imputation processes determined the final values of questionnaire data items for records with missing or invalid values in collected data. Imputations, which were needed most often when an entry for a given item was missing, included three general procedures known as assignments, allocations, and substitution. Assignments and allocations were imputations of characteristic items on an item-by-item basis, whereas the substitution process imputed data for up to six persons in a household at one time. Each of these procedures ensured the completeness and consistency of the data by providing acceptable codes for missing or unacceptable entries.

The first step in the edit process was to assign acceptable codes in place of unacceptable entries or blanks when acceptable data were found for that same person. When one characteristic item reported for a person was inconsistent with other information provided for that same person, acceptable codes or values that were consistent with one item of reported information were assigned. The edit procedures also assigned race or Hispanic origin from a matched person record in Census 2000 or in the American Community Survey (2000–2009) when these fields were missing. These assignment steps strove to ensure consistency across characteristic data.

The next step in the edit process, known as allocation, was to impute responses for missing person or housing-unit characteristic data. The general procedure for changing unacceptable entries through allocation was to derive an entry for a person (or housing unit) that was consistent with entries for another person (or housing unit) with similar characteristics. Allocation rates for census items were made available with the published census data.

Another way corrections are made during the edit and imputation process was through substitution; that is, the replication of a full set of characteristics for people in a household. When there was an indication that a household was occupied by a specified number of people but the questionnaire record contained no information for the people within the household or the occupants were not listed on the questionnaire, a previously accepted household of the same size was selected as a substitute. The full set of characteristics of the substitute was duplicated. Counts of substituted persons and the occupied housing units containing substituted persons were made available with the published census data.

## Appendix G. Residence Rule and Residence Situations for the 2010 Census of the United States

## CONTENTS

Where You Are Counted Is Important	G-1
The Concept of Usual Residence	G-1
The Residence Rule	G-2
People Away From Their Usual Residence on Census Day	G-2
Visitors on Census Day	G-2
People Who Live in More Than One Place	G-2
People Without a Usual Residence	G-3
Students	G-3
Movers on Census Day	G-3
People Who Are Born or Die on Census Day	G-3
Nonrelatives of the Householder	G-4
U.S. Military Personnel	G-4
Merchant Marine Personnel on U.S. Flag Maritime/Merchant Vessels	G-4
Foreign Citizens in the United States	G-4
U.S. Citizens and Their Dependents Living Outside the United States	G-5
People in Correctional Facilities for Adults	G-5
People in Group Homes and Residential Treatment Centers for Adults	G-5
People in Health Care Facilities	G-5
People in Juvenile Facilities	G-6
People in Residential School-Related Facilities	G-6
People in Shelters	G-6
People in Transitory Locations	G-6
People in Religious-Related Residential Facilities	G-6
People in Workers' Residential Facilities	G-6

## WHERE YOU ARE COUNTED IS IMPORTANT

For the 2010 Census, the U.S. Census Bureau is committed to counting every person. Just as important, however, is the Census Bureau's commitment to counting every person in the correct place. The fundamental reason the decennial census is conducted is to fulfill the constitutional requirement (Article I, Section 2) to apportion the seats in the U.S. House of Representatives among the states. Thus, for a fair and equitable apportionment, it is crucial that people are counted in the right place during the 2010 Census.

## THE CONCEPT OF USUAL RESIDENCE

Planners of the first U.S. decennial census in 1790 established the concept of "usual residence" as the main principle in determining where people were to be counted. This concept has been followed in all subsequent censuses and is the guiding principle for the 2010 Census. Usual residence is defined as the place where a person lives and sleeps most of the time. This place is not necessarily the same as the person's voting residence or legal residence.

Determining usual residence is easy for most people. Given our nation's wide diversity in types of living arrangements, however, the usual residence for some people is not as apparent. A few examples are people experiencing homelessness, snowbirds, children in shared custody arrangements, college students, live-in employees, military personnel, and people who live in workers' dormitories.

Applying the usual residence concept to real living situations means that people will not always be counted at the place where they happen to be staying on Thursday, April 1, 2010 (Census Day). For example, people who are away from their usual residence while on vacation or on a business trip on Census Day should be counted at their usual residence. People who live at more than one residence during the week, month, or year should be counted at the place where they live most of the time. People without a usual residence, however, should be counted where they are staying on Census Day.

## THE RESIDENCE RULE

The residence rule is used to determine where people should be counted in the United States during the 2010 Census. The rule says:

Count people at their usual residence, which is the place where they live and sleep most of the time.

People in certain types of facilities or shelters (i.e., places where groups of people live together) on Census Day should be counted at the facility or shelter.

People who do not have a usual residence, or cannot determine a usual residence, should be counted where they are on Census Day.

This residence rule also is used to determine where people are counted in the 2010 Census of Puerto Rico.

The following sections describe how the residence rule applies for people in various living situations.

## PEOPLE AWAY FROM THEIR USUAL RESIDENCE ON CENSUS DAY

People away from their usual residence on Thursday, April 1, 2010 (Census Day), such as on a vacation or a business trip, visiting, traveling outside the United States, or working elsewhere without a usual residence there (for example, as a truck driver or traveling salesperson)—Counted at the residence where they live and sleep most of the time.

## VISITORS ON CENSUS DAY

*Visitors on Thursday, April 1, 2010 (Census Day) who will return to their usual residence*—Counted at the residence where they live and sleep most of the time.

*Citizens of foreign countries who are visiting the United States on Thursday, April 1, 2010 (Census Day), such as on a vacation or a business trip*—Not counted in the census.

## **PEOPLE WHO LIVE IN MORE THAN ONE PLACE**

People living away most of the time while working, such as people who live at a residence close to where they work and return regularly to another residence—Counted at the residence where they live and sleep most of the time. If there is no residence where they live and sleep most of the time, they are counted where they live and sleep more than anywhere else. If time is equally divided, or if usual residence cannot be determined, they are counted at the residence where they are staying on Thursday, April 1, 2010 (Census Day).

People who live at two or more residences (during the week, month, or year), such as people who travel seasonally between residences (for example, snowbirds)—Counted at the residence where they live and sleep most of the time. If there is no residence where they live and sleep most of the time, they are counted where they live and sleep more than anywhere else. If time is equally divided, or if usual residence cannot be determined, they are counted at the residence where they are staying on Thursday, April 1, 2010 (Census Day).

*Children in shared custody or other arrangements who live at more than one residence*—Counted at the residence where they live and sleep most of the time. If time is equally divided, they are counted at the residence where they are staying on Thursday, April 1, 2010 (Census Day).

### **PEOPLE WITHOUT A USUAL RESIDENCE**

*People who cannot determine a usual residence*—Counted where they are staying on Thursday, April 1, 2010 (Census Day).

*People at soup kitchens and regularly scheduled mobile food vans*—Counted at the residence where they live and sleep most of the time. If they do not have a place they live and sleep most of the time, they are counted at the soup kitchen or mobile food van location where they are on Thursday, April 1, 2010 (Census Day).

*People at targeted non-sheltered outdoor locations*—Counted at the outdoor location where people experiencing homelessness stay without paying.

### **STUDENTS**

Boarding school students living away from their parental home while attending boarding school below the college level, including Bureau of Indian Affairs boarding schools—Counted at their parental home rather than at the boarding school.

*College students living at their parental home while attending college*—Counted at their parental home.

*College students living away from their parental home while attending college in the United States (living either on-campus or off-campus)*—Counted at the on-campus or off-campus residence where they live and sleep most of the time.

College students living away from their parental home while attending college in the United States (living either on-campus or off-campus) but staying at their parental home while on break or vacation—Counted at the on-campus or off-campus residence where they live and sleep most of the time.

*U.S. college students living outside the United States while attending college outside the United States*—Not counted in the census.

*Foreign students living in the United States while attending college in the United States (living either on-campus or off-campus)*—Counted at the on-campus or off-campus residence where they live and sleep most of the time.

### **MOVERS ON CENSUS DAY**

*People who move into a residence on Thursday, April 1, 2010 (Census Day) who have not been listed on a questionnaire for any residence*—Counted at the residence they move into on Census Day.

People who move out of a residence on Thursday, April 1, 2010 (Census Day) and have not moved into a new residence on Thursday, April 1, 2010 (Census Day) and who have not been listed on a questionnaire for any residence—Counted at the residence from which they moved.

People who move out of a residence or move into a residence on Thursday, April 1, 2010 (Census Day) who have already been listed on a questionnaire for any residence—If they have already been listed on one questionnaire, do not list them on any other questionnaire.

### PEOPLE WHO ARE BORN OR DIE ON CENSUS DAY

Babies born on or before 11:59:59 p.m. on Thursday, April 1, 2010 (Census Day)—Counted at the residence where they will live and sleep most of the time, even if they are still in the hospital on April 1, 2010 (Census Day).

*Babies born after 11:59:59 p.m. on Thursday, April 1, 2010 (Census Day)*—Not counted in the census.

People who die before Thursday, April 1, 2010 (Census Day)—Not counted in the census.

*People who die on Thursday, April 1, 2010 (Census Day)*—Counted in the census if they are alive at any time on April 1, 2010.

### NONRELATIVES OF THE HOUSEHOLDER

Roomers or boarders-Counted at the residence where they live and sleep most of the time.

Housemates or roommates—Counted at the residence where they live and sleep most of the time.

Unmarried partners—Counted at the residence where they live and sleep most of the time.

Foster children or foster adults—Counted at the residence where they live and sleep most of the time.

*Live-in employees, such as caregivers or domestic workers*—Counted at the residence where they live and sleep most of the time.

### **U.S. MILITARY PERSONNEL**

U.S. military personnel living in military barracks in the United States—Counted at the military barracks.

*U.S. military personnel living in the United States (living either on base or off base) but not in barracks*—Counted at the residence where they live and sleep most of the time.

*U.S. military personnel on U.S. military vessels with a U.S. homeport*—Counted at the onshore U.S. residence where they live and sleep most of the time. If they have no onshore U.S. residence, they are counted at their vessel's homeport.

People in military disciplinary barracks and jails in the United States-Counted at the facility.

People in military treatment facilities with assigned active duty patients in the United States—Counted at the facility if they are assigned there.

U.S. military personnel living on or off a military installation outside the United States, including dependents living with them—Counted as part of the U.S. overseas population. They should not be included on any U.S. census questionnaire.

*U.S. military personnel on U.S. military vessels with a homeport outside the United States*—Counted as part of the U.S. overseas population. They should not be included on any U.S. census questionnaire.

## MERCHANT MARINE PERSONNEL ON U.S. FLAG MARITIME/MERCHANT VESSELS

*Crews of U.S. flag maritime/merchant vessels docked in a U.S. port or sailing from one U.S. port to another U.S. port on Thursday, April 1, 2010 (Census Day)*—Counted at the onshore U.S. residence where they live and sleep most of the time. If they have no onshore U.S. residence, they are counted at their vessel. If the vessel is docked in a U.S. port, crewmembers with no onshore U.S. residence are counted at the port. If the vessel is sailing from one U.S. port to another U.S. port, crewmembers with no onshore U.S. residence are counted at the port. If the vessel is sailing from one U.S. port to another U.S. port, crewmembers with no onshore U.S. residence are counted at the port of departure.

*Crews of U.S. flag maritime/merchant vessels engaged in U.S. inland waterway transportation on Thursday, April 1, 2010 (Census Day)*—Counted at the onshore residence where they live and sleep most of the time.

Crews of U.S. flag maritime/merchant vessels docked in a foreign port, sailing from one foreign port to another foreign port, sailing from a U.S. port to a foreign port, or sailing from a foreign port to a U.S. port on Thursday, April 1, 2010 (Census Day)—Not counted in the census.

## FOREIGN CITIZENS IN THE UNITED STATES

*Citizens of foreign countries living in the United States*—Counted at the U.S. residence where they live and sleep most of the time.

*Citizens of foreign countries living in the United States who are members of the diplomatic community*— Counted at the embassy, consulate, United Nations' facility, or other residences where diplomats live.

*Citizens of foreign countries visiting the United States, such as on a vacation or business trip*—Not counted in the census.

### **U.S. CITIZENS AND THEIR DEPENDENTS LIVING OUTSIDE THE UNITED STATES**

U.S. citizens living outside the United States who are employed as civilians by the U.S. government, including dependents living with them—Counted as part of the U.S. overseas population. They should not be included on any U.S. census questionnaire.

*U.S. citizens living outside the United States who are not employed by the U.S. government, including dependents living with them*—Not counted in the census.

U.S. military personnel living on or off a military installation outside the United States, including dependents living with them—Counted as part of the U.S. overseas population. They should not be included on any U.S. census questionnaire.

*U.S. military personnel on U.S. military vessels with a homeport outside the United States*—Counted as part of the U.S. overseas population. They should not be included on any U.S. census questionnaire.

### **PEOPLE IN CORRECTIONAL FACILITIES FOR ADULTS**

People in correctional residential facilities on Thursday, April 1, 2010 (Census Day)—Counted at the facility.

People in federal detention centers on Thursday, April 1, 2010 (Census Day)—Counted at the facility.

People in federal and state prisons on Thursday, April 1, 2010 (Census Day)—Counted at the facility.

*People in local jails and other municipal confinement facilities on Thursday, April 1, 2010 (Census Day)*—Counted at the facility.

### **PEOPLE IN GROUP HOMES AND RESIDENTIAL TREATMENT CENTERS FOR ADULTS**

People in group homes intended for adults (non-correctional)—Counted at the facility.

*People in residential treatment centers for adults (non-correctional)*—Counted at the residence where they live and sleep most of the time. If they do not have a residence where they live and sleep most of the time, they are counted at the facility.

### **PEOPLE IN HEALTH CARE FACILITIES**

Patients in general or Veterans Affairs hospitals (except psychiatric units) on Thursday, April 1, 2010 (Census Day), including newborn babies still in the hospital on Census Day—Counted at the residence where they live and sleep most of the time. Newborn babies should be counted at the residence where they will live and sleep most of the time.

People in hospitals on Thursday, April 1, 2010 (Census Day) who have no usual home elsewhere—Counted at the facility.

*People staying in in-patient hospice facilities on Thursday, April 1, 2010 (Census Day)*—Counted at the residence where they live and sleep most of the time. If they do not have a residence where they live and sleep most of the time, they are counted at the facility.

*People in mental (psychiatric) hospitals and psychiatric units for long-term non-acute care in other hospitals on Thursday, April 1, 2010 (Census Day)*—Counted at the facility.

*People in nursing facilities/skilled nursing facilities on Thursday, April 1, 2010 (Census Day)*—Counted at the facility.

### **PEOPLE IN JUVENILE FACILITIES**

People in correctional facilities intended for juveniles on Thursday, April 1, 2010 (Census Day)—Counted at the facility.

People in group homes for juveniles (non-correctional) on Thursday, April 1, 2010 (Census Day)—Counted at the facility.

*People in residential treatment centers for juveniles (non-correctional) on Thursday, April 1, 2010 (Census Day)*—Counted at the facility.

### **PEOPLE IN RESIDENTIAL SCHOOL-RELATED FACILITIES**

*People in college/university student housing*—Counted at the college/university student housing.

Boarding school students living away from their parental home while attending boarding school below the college level, including Bureau of Indian Affairs boarding schools—Counted at their parental home rather than at the boarding school.

People in residential schools for people with disabilities on Thursday, April 1, 2010 (Census Day)—Counted at the school.

### **PEOPLE IN SHELTERS**

People in emergency and transitional shelters (with sleeping facilities) on Thursday, April 1, 2010 (Census Day) for people experiencing homelessness—Counted at the shelter.

*People in living quarters for victims of natural disasters*—Counted at the residence where they live and sleep most of the time. If they do not have a residence where they live and sleep most of the time, they are counted at the facility.

People in domestic violence shelters on Thursday, April 1, 2010 (Census Day)—Counted at the shelter.

## **PEOPLE IN TRANSITORY LOCATIONS**

People at transitory locations, such as recreational vehicle (RV) parks, campgrounds, hotels and motels (including those on military sites), hostels, marinas, racetracks, circuses, or carnivals—Counted at the residence where they live and sleep most of the time. If there is no residence where they live and sleep most of the time, they are counted where they live and sleep more than anywhere else. If time is equally divided, or if usual residence cannot be determined, they are counted at the place where they are staying on Thursday, April 1, 2010 (Census Day).

### **PEOPLE IN RELIGIOUS-RELATED RESIDENTIAL FACILITIES**

*People in religious group quarters, such as convents and monasteries*—Counted at the residence where they live and sleep most of the time. If they do not have a residence where they live and sleep most of the time, they are counted at the facility.

### **PEOPLE IN WORKERS' RESIDENTIAL FACILITIES**

*People in workers' group living quarters and Job Corps Centers*—Counted at the residence where they live and sleep most of the time. If they do not have a residence where they live and sleep most of the time, they are counted at the facility.

## Appendix H. Acknowledgments

The Administrative and Customer Services Division, **Francis Grailand Hall**, Division Chief; **Claudette E. Bennett**, Assistant Division Chief for Product Development and Publications Services; **Corey Beasley**, Section Chief for Graphic Design; **Janet Sweeney**, Section Chief for Editorial Services. Other Contributors: **Christine E. Geter, Elzie Golden**, **Steven McIntyre**, **Amanda J. Perry**, **Vikki Porter**, **Daphanie M. Smallwood.** 

The Data Access and Dissemination Systems Office, Jeffrey D. Sisson, Program Manager; Marian E. Brady, Implementation Manager; Deidre C. Hicks, Business Manager. Team Leads: Rosalie A. Britt, Margaret G. Baker, Robert D. Chestnut, Richard C. Hulkenberg II. Other Contributors: Amy M. Bishton, Brandi R. Brehon, John K. Butler Jr., Brenda Compton, Jack F. Davis, Raymond W. Davis, Kimberly M. DePhillip, Janis A. Ennis, Sharon M. Gross, Sharon K. Fortuna, Beverly B. Fransen, Jean M. Haynes, Jeremy Melissari, Jaclina J. Mommsen, Mike A. Pasztor, Patricia Thompson, Daniel Wellwood, Berlyn A. Wheeler.

The Geography Division, **Timothy Trainor**, Division Chief; **Atri Kalluri**, Assistant Division Chief for Spatial Data Systems and Database Management; **Michael Ratcliffe**, Assistant Division Chief for Geocartographic Products and Criteria. Primary contributors: **Elise Alkire**, **Angela Andrade**, **Dierdre Attardi**, **Constance Beard**, **Michael DeGennaro**, **Amy Fischer**, **Michael Fournier**, **Jennifer Holland**, **Noelle Joll**, **Stephen Jones**, **Ryan Kenma**, **Douglas Lockhart**, **Joe Marinucci**, **Suzanne McArdle**, **Andrew McIntire**, **Sara Mishler**, **Amanda Moritz**, **Jessica Namie**, **Linda Orsini**, **Vince Osier**, **Nick Padfield**, **Timothy Puzycki**, **Ricardo Ruiz**, **Matthew Schell**, **Meghan Smith**, **Stephanie Spahlinger**, **Jay Spurlin**, **William Thompson**, **Scott Wilcox**. Other Contributors: **Shonin Anacker**, **April Avnayim**, **Yvonne Bahn**, **Paul Donlin**, **Kevin Hawley**, **Cheryl Hayes**, **Colleen Joyce**, **Alan Longshore**, **Joan Meiller**, **Kimberly Newkirk**, **Priscilla O'Donnell**, **Radhika Pullangari**, **Lourdes Ramirez**, **David Tarr**, **Laura Waggoner**, **Gregory Yapundich**.

The Population Division, Enrique J. Lamas, Division Chief; James Fitzsimmons, Assistant Division Chief for Geographic Studies and Information Resources; Karen Humes, Assistant Division Chief for Special Population Statistics; Louisa F. Miller, Assistant Division Chief for Census Programs. Branch Chiefs and Special Assistants: Bashiruddin Ahmed, Joshua Comenetz, Frank B. Hobbs, Nicholas Jones, Marie Pees, Marc Perry, Roberto R. Ramirez, David W. Sheppard, Amy Symens Smith, Janice A. Valdisera. Other Contributors: Nora Albert, Maryam Asi, Daniel Beaulieu, Angela Brittingham Buchanan, Kristin D. Burnett, Paul R. Campbell, Linda Chase, Darryl Cohen, Craig S. Cruse, Warren F. Davis, Sharon Ennis, Denise Flanagan-Doyle, Thomas Fischetti, John T. Fitzwater, Delma T. Frankel, Justyna Goworowska, Geoffrey W. Hatchard, Brad Hepler, Lindsay Hixson, Elizabeth Hoeffel, Charles Holmberg, Lindsay Howden, Colleen T. Hughes, Jonathan Jackson, Marcella Jones-Puthoff, Kay T. Jung, Susan M. Keehan, Myoung Ouk Kim, Brian Kincel, Ashley T. Landreth, Robert M. Leddy Jr., Paul J. Mackun, Rachel Marks, Leanna Mellott, Julie Meyer, Tina Norris, Sherry Pollock, Sonya Rastogi, Merarys Rios, Hasan Shahid, Linda M. Showalter, Rita Stephan, Julie A. VanEerden, Paula Vines, Carrie Werner, Steven G. Wilson, Janet L. Wysocki.

The Social, Economic, and Housing Statistics Division, **David S. Johnson**, Division Chief; **Arthur R. Cresce Jr.**, Assistant Division Chief for Housing Characteristics; **Robert A. Kominski**, Assistant Division Chief for Social Characteristics; Branch Chiefs: **Rose Kreider**, **Martin O'Connell**, **Jeanne Woodward**. Other Contributors: **William S. Chapin**, **Reita Glenn Hackett**, **Kristy Krivickas**, **Daphne A. Lofquist**, **Terry Lugaila**, **Christopher R. Mazur**, **Mary Schwartz**, **Ellen Wilson**.