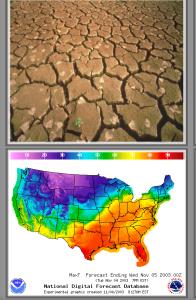
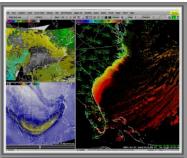

NOAA National Weather Service Building a Weather-Ready Nation

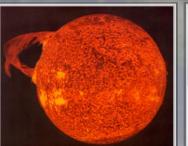




















National Weather Service Overview February 12, 2016





NWS Vision/Mission

VISION



Build a Weather-Ready Nation where Society is prepared for and responds to Weather-Dependent Events

MISSION



Provide weather, water, and climate data, forecasts and warnings for the protection of life and property and the enhancement of the national economy.

Increase in Extreme Events

"Average" Year and Trends in the U.S.







26,000 Severe Thunderstorms



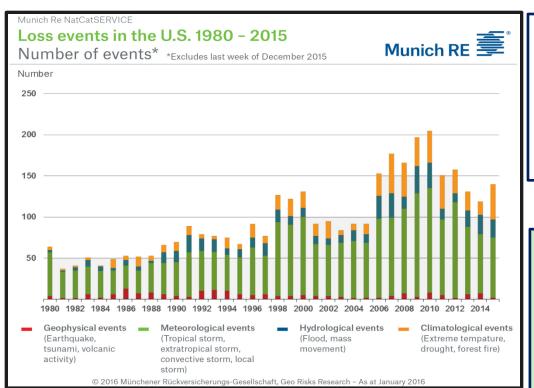
6 Atlantic Basin Hurricanes



1,300 Tornadoes



5,000 Floods



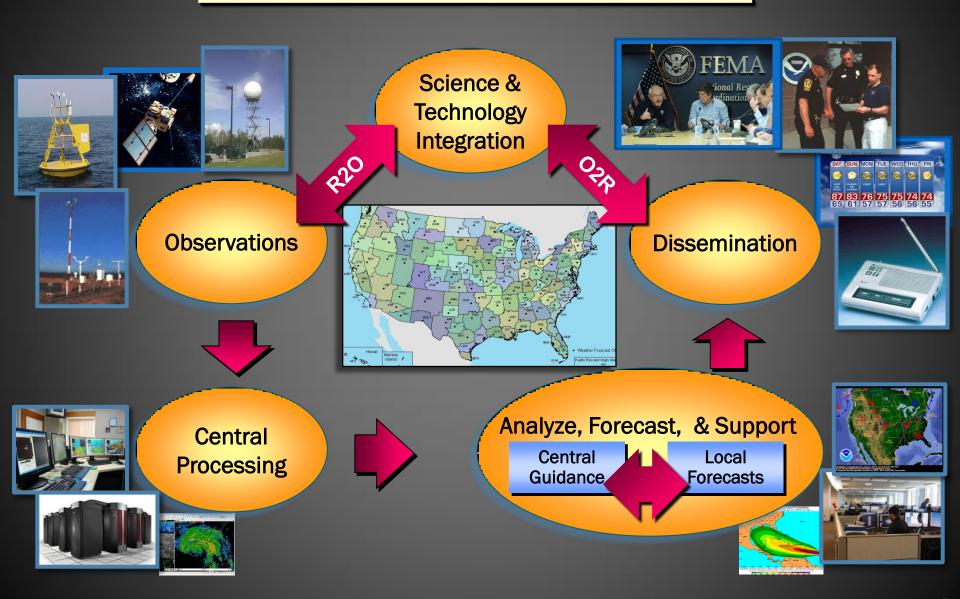
- Increasing population
- Increasing vulnerability
- More infrastructure at risk
- Signs of climate change
- Improved forecasts of extreme events 4-8 days in advance
- Need to take these forecasts to the next level for effective decision support



Is the U.S. Weather-Ready?



The Forecast Process



National Weather Service Overview

The average person only sees the tip of the iceberg

TV INTERNET CELL PHONE RADIO NWR PRIVATE WEATHER COMPANIES

NATIONAL CENTERS FOR ENVIRONMENTAL PREDICTION

Weather Forecast Offices Local Forecasts & Warnings

MODEL SIMULATIONS/SPACE WEATHER
CLIMATE & SEASONAL OUTLOOKS
AVIATION & MARINE FORECASTS
STORM & TORNADO PREDICTION
HURRICANE TRACKS

WEATHER SERVICE

NATIONAL

River Forecast Centers

River Forecasts,
Hydropower, Flood
warnings
Irrigation, River Navigation

Observations

Radar Network, Satellites, Weather Balloons, Ground-level observations at airports, Aircraft, Lightning Network, Data Buoys, Stream Gauge Network, 11,000 Volunteer daily-data collectors, Thousands of Volunteer storm spotters



Today's Weather Forecast

Everything you read, see or hear about weather, climate and ocean forecasts is based on numerical prediction models

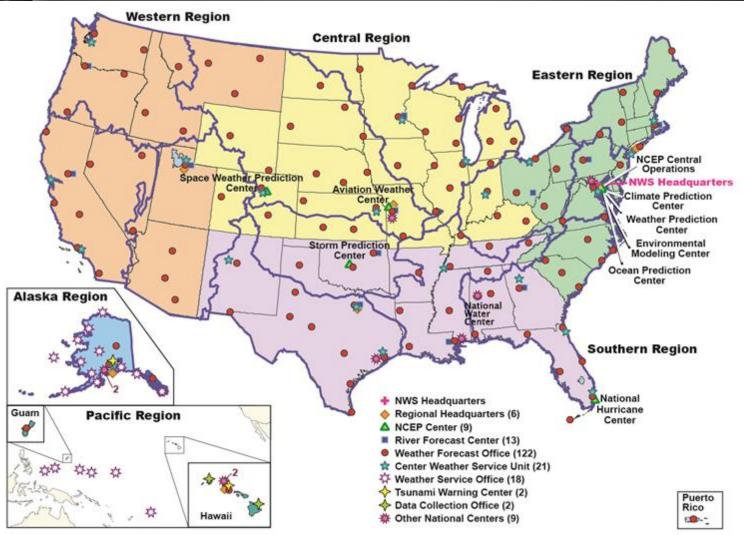
Four Essential Components of the Prediction Enterprise

- Global Observations
 - ~ 2 billion/day
 - 99.9% remotely sensed, mostly from satellites
- Data Assimilation& Modeling/Science
 - Computing: Primary/Backup each @ 2.8PF runs with 99.9% reliability
 - Earth System model coupled
- Supercomputers
- Forecaster Skill



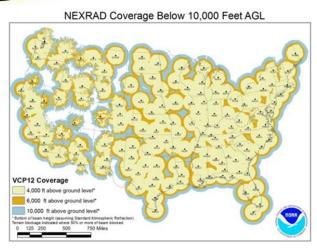


NWS Operations Community Based Services

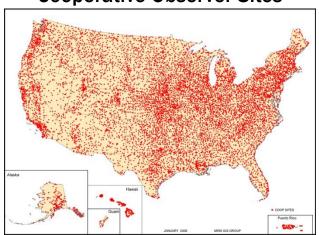


NWS Across the Nation

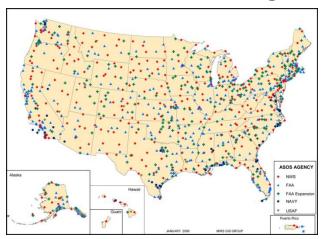
Doppler Radars



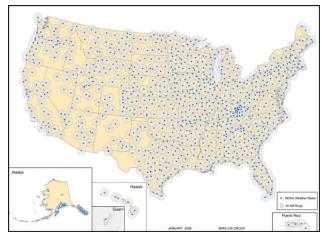
Cooperative Observer Sites



Automated Surface Observing Sites



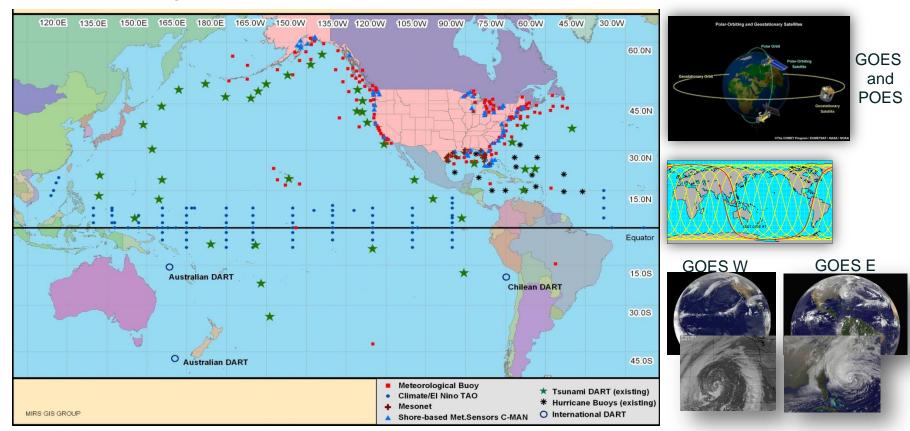
NOAA Weather Radio Transmitters





Observations

Buoy Networks and NESDIS Satellites



NWS Overview Weather Forecast Offices (WFOs)

- Issue all Local Forecasts and Warnings
- Build and Maintain Relationships
 With Local and State Governments
- Provide Expert Advice to Emergency Managers and other Decision Makers
- Fathania Andrews (Compared Name of St.)

 Grand Faths

 Grand Grand Grand

 Grand Faths

 Grand Grand

 Grand Gran
- Solicit Customer Feedback on Products and Services
- Conduct Community Awareness and Education Programs
- Train Volunteer Observers and Storm Spotters



NWS Overview River Forecast Centers (RFCs)

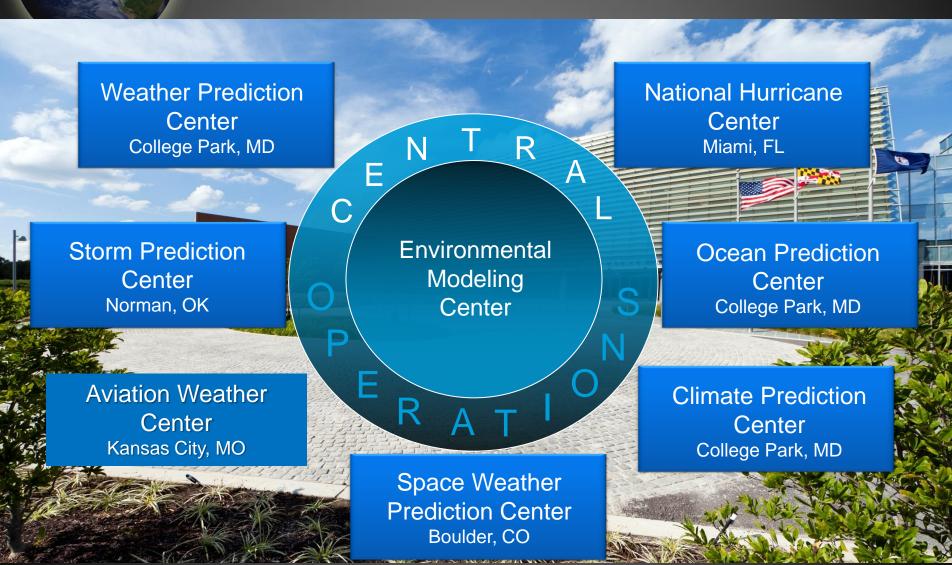
- Issue river, reservoir and flood forecasts based on computer models
- Provide forecast guidance to Weather Forecast Offices (WFOs)

Work with water managers and other Federal Agencies





NWS Overview National Centers



National Water Center Initial Operating Capability: May 26, 2015





VISION: Scientific excellence and innovation driving water prediction to support decisions for a water resilient nation.

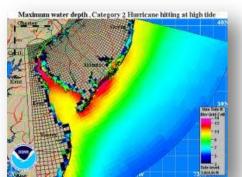
BENEFITS:

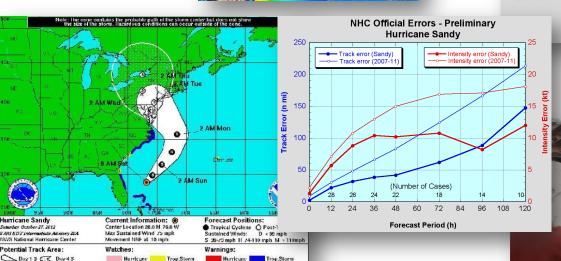
- State-of-the science modeling for global to street level predictions (from 6,000 forecast locations to 2.7 million stream reaches)
- Operations Center to establish common operating picture within NOAA and among water agencies;
 decision support for floods to droughts (flood mapping to street level)
- Proving ground to accelerate research to operations; partnerships with research communities (e.g. CHUASI, National Flash Flood Interoperability Experiment)
- Data integration and service backup


Warnings and Forecasts From the Sun to the Sea

Delivering life-saving weather forecasts and warnings

Improved Hurricane forecasts







Impact-based tornado warnings

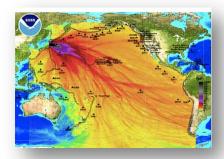






Warnings and Forecasts From the Sun to the Sea

2011 Japan Tsunami: California Impacts

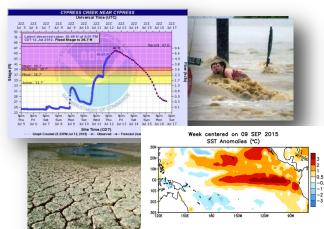




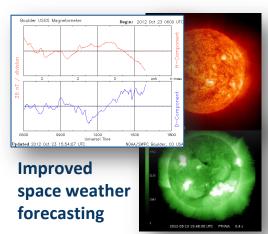
Winter Storm Forecasts

- -Lead time of 2-3 days
- -Close coordination with EMs
- -Public prepared and aware











NWS Strategic Outcome: Weather-Ready Nation

NWS Strategic Goals

- Improve <u>Weather</u> Impact-Based Decision Support Services
- Improve <u>Water</u> Forecasting Services
- Enhance <u>Climate</u> Services and adapt to climate-related risks
- Improve sector-relevant information in support of <u>economic productivity</u>
- Enable environmental forecast services supporting healthy communities and ecosystems
- Sustain a highly skilled, professional workforce equipped with training, tools, and infrastructure to meet mission

Interdisciplinary

1. Water Quality, 2. Food 3. Health



Prediction is what makes NOAA/NWS unique and indispensable!



NWS Strategic Outcome: A Weather-Ready Nation

Becoming a Weather-Ready Nation is about building community resiliency in the face of increasing vulnerability to extreme weather, water and climate events

"Ready, Responsive, Resilient"

REQUIRES NWS TO:

- Fully integrate our field structure to produce:
 - Better forecasts and warnings
- Provide Impact-based Decision Support Services (IDSS)
- Deliver through multiple and <u>reliable</u> dissemination pathways
- Work with partners to gain needed response; includes embedding NWS in Emergency Operations Centers and incorporating Social Sciences

Consistent products and services WRN Ambassadors Actionable environmental intelligence

Involves entire US Weather, Water and Climate Enterprise WORKING TOGETHER to achieve far-reaching national preparedness for weather events





Extending Decision-Support Services



FEMA Prepositions recovery assets



State & local Emergency Managers prepare local communities



State & local authorities harden priority assets & respond to event



Providing impact based decision-support services must account for "shifting risk preferences" and related options.

Information Delivery → Success Midwest Tornado Outbreak

November 17, 2013

- 4th Largest November Tornado Outbreak: ~71 tornadoes, 8 fatalities
- Coordination calls with FEMA and state emergency managers 3 days in advance
- Successful dissemination Washington, IL

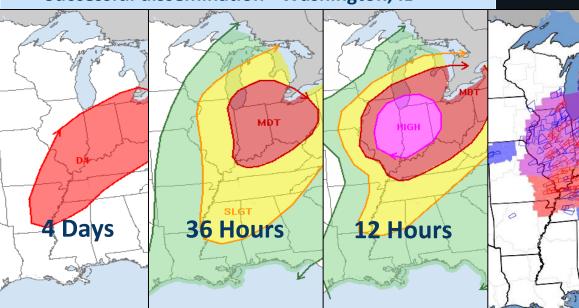


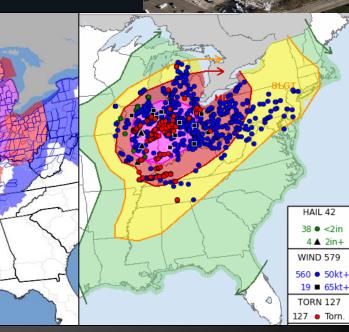
Extreme alerts

03/04/2013 Mon

Wireless Emergency Alerts (WEA)

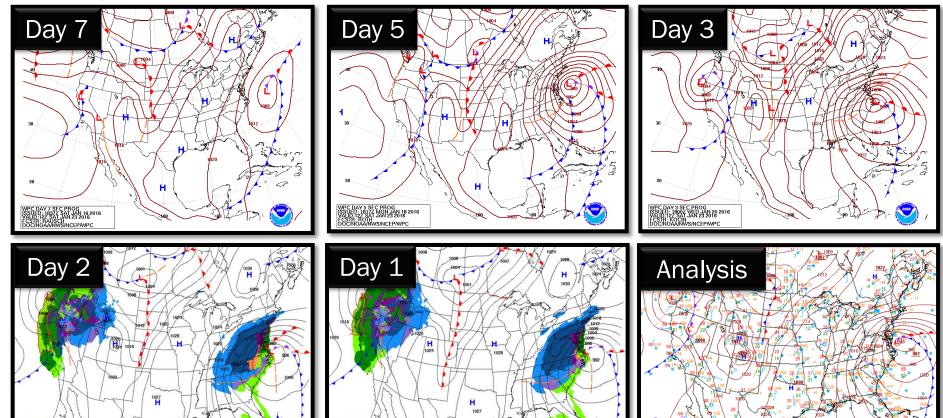
Tornado Warning in this area til 10:45 AM CST.
Take shelter now. Check local media. -NWS







Forecasting the Storm Days in Advance Jan. 2016 Blizzard/Coastal Storm

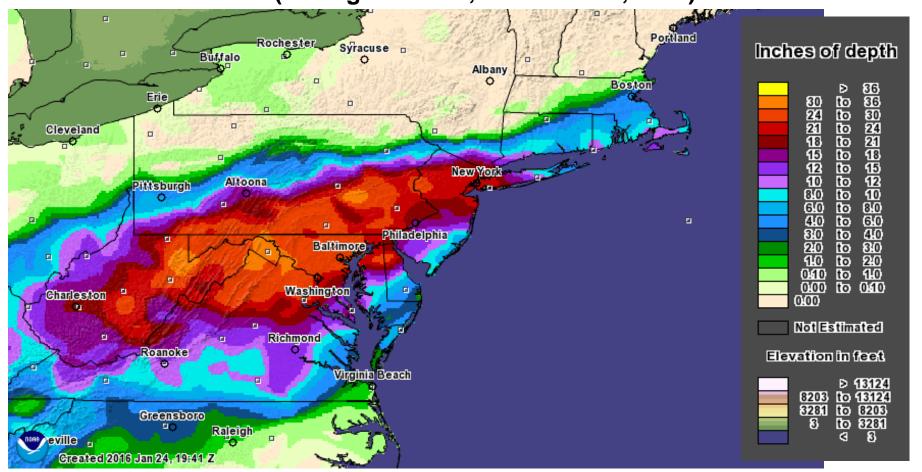




Forecasting the Storm Days in Advance Jan. 2016 Blizzard/Coastal Storm

48-hour observed snowfall

(ending 7am EST, Sun. Jan. 24, 2016)





Evolving the NWS: Striving for a Weather-Ready Nation



Framework for Change

- 2012 National Academies of Science (NAS) Reports
 - NAS highlighted the need for continuous change in the NWS and the need to evaluate our function and structure
- 2013 National Academy for Public Administration (NAPA) Report
 - NAPA's extensive stakeholder research revealed widespread consensus that NWS needs to change in order to meet society's rapidly changing demands for impact-based weather information.
 - NAPA also found no stakeholder consensus for what to change, how to change, or how fast to change.
 - NAPA recommended NWS establish a transparent process to govern significant change, including extensive stakeholder engagement, to build stakeholder trust, participation, and support in guiding change.



Way Forward - Next Steps

- Continue Operations and Workforce Analysis
- Energize stakeholder engagement to embrace Weather-Ready Nation goals and enhance the secondary value chain
- Expand capacity for testing and demonstration to support change

Operations & Workforce Analysis (OWA)

- NWS conducting an agency-wide operations and workforce analysis, including extensive engagement with stakeholders, to identify gaps in capacity and build recommendations for improved service delivery approaches and staffing models.
- There has been no change in baseline staffing since the early 90s, despite NWS' significant shift in services and technology (NAPA finding)
- Analysis to be completed in FY 2016, followed by testing and demonstration with implementation to begin in FY 2018

Key Milestones to Evolve the NWS and Build a Weather Ready Nation

FY 14 Included:

- ✓ Submit NWS Budget Restructuring
- ✓ National Water Center Staffing Initiated
- NWS HQ
 Reorganization
 requested
- Dissemination systems assessment and consolidation initiated
- WRN Ambassador Initiative launched
- ✓ Establish a Transformational Change Framework

FY14

FY 15 Includes:

- New budget structure implemented
- NWS HQ reorganization underway
- Develop Transformational Change process and governance
- ✓ Operations & Workforce Analysis underway
- ✓ National Water Center Initial Operating Capability
- AWIPS II Deployment complete
- NEXRAD SLEP underway
- ✓ Initiate Strategic Office Relocations
- ✓ Initiate facilities assessment

FY15

FY 17 Includes:

- Test & evaluate recommendations from Operations & Workforce Analysis
- Continue National Water Center baseline staffing
- Expand geographic domain and breadth of water information
- Sustain/enhance integrated dissemination systems
- Complete facilities assessment

FY18 -23+



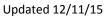
FY16

FY 16 Includes:

- Operations & Workforce Analysis complete w/recommendations
- ✓ Supercomputing capacity increased
- New integrated dissemination system operational
- Communications upgrade to field offices complete
- · Implement National Blend of Models v1.0
- Conduct Operational Test & Evaluation of Impact-Based Decision Support Catalog
- Implement Experimental NWC Centralized Water Forecast Modeling System v1.0
- Develop weeks 3-4 experimental temperature and precipitation outlook products
- Prototype coupled ocean-atmosphere-ice model

FY 18 and Beyond Includes:

- Implement Operations
 Workforce Analysis
 recommendations
- Fully Integrated Field
 Structure delivering
 consistent products and
 services
- FACETS and Warn-on-Forecast
- National Water Center baseline staffing complete
- Complete NEXRAD and ASOS SLEP





Saving Lives Through Partnerships



PARTNERS



END USERS







www. weather.gov

