# 2006 Annual Report

Migratory Bird Conservation Commission



# Report of the Migratory Bird Conservation Commission for Fiscal Year 2006

### **Table of Contents**

The Migratory Bird Conservation Commission (MBCC)
The Migratory Bird Conservation Fund (MBCF)
MBCC Approvals During Fiscal Year 2006
Summary of FY 2006 MBCF Land Acquisitions
National Wildlife Refuge Boundary Approvals for FY 2006 5
National Wildlife Refuge New Area Boundary Approval
National Wildlife Refuge Boundary Addition Approvals
MBCC Membership
Map Showing National Migratory Bird Refuge Areas
Map Showing Wetland Management Districts and Waterfowl Production Areas By County
National Migratory Bird Areas and Waterfowl Production Areas Tables One and Two Notes
Table One - National Migratory Bird Areas
Table Two - Waterfowl Production Areas by State and County
North American Wetlands Conservation Fund MBCC Approvals for FY 2006
Table Three - U.S. Wetlands Conservation Standard and Small Grant Proposals         Approved by the MBCC for FY 2006       53
Table Four - Canadian Wetlands Conservation Proposals Approved by the MBCC for FY 2006
Table Five - Mexican Wetlands Conservation Proposals Approved by the MBCC for FY 2006
Events

# The Migratory Bird Conservation Commission

Section 2 of the Migratory Bird Conservation Act of February 18, 1929 (Act), as amended, established the Migratory Bird Conservation Commission.

Section 2. A Commission to be known as the Migratory Bird Conservation Commission, consisting of the Secretary of the Interior, as Chairman; the Administrator of the Environmental Protection Agency; the Secretary of Agriculture; two Members of the Senate, to be selected by the President of the Senate; and two Members of the House of Representatives, to be selected by the Speaker, is created and authorized to consider and pass upon any area of land, water, or land and water that may be recommended by the Secretary of the Interior for purchase or rental under this Act, and to fix the price or prices at which such area may be purchased or rented; and no purchase or rental shall

be made of any such area until it has been duly approved for purchase or rental by said Commission. Any Member of the House of Representatives who is a member of the Commission, if reelected to the succeeding Congress, may serve on the Commission notwithstanding the expiration of a Congress. Any vacancy on the Commission shall be filled in the same manner as the original appointment. The ranking officer of the branch or department of a State to which is committed the administration of its game laws, or his authorized representative, shall be a member ex officio of said Commission for the purpose of considering and voting on all questions relating to the acquisition, under said sections, of areas in his State. For purposes of said sections, the purchase or rental of any area of land, water, or land and water includes the purchase or rental of any interest in any such area of land, water, or land and water.

### Membership

Hon. Dirk Kempthorne
Secretary of the Interior, Chairman

Hon. Mike Johanns Secretary of Agriculture

Hon. Stephen L. Johnson
Administrator, Environmental
Protection Agency

Hon. Thad Cochran Senator from Mississippi

Hon. Blanche L. Lincoln Senator from Arkansas

Hon. John D. Dingell Representative from Michigan

Hon. Curt Weldon
Representative from Pennsylvania

A. Eric Alvarez, Secretary to the Commission Telephone: (703) 358-1716

# The Migratory Bird Conservation Fund

The Migratory Bird Conservation Fund provides the Department of the Interior with monies to acquire migratory bird habitat. There are three major sources of money for the Fund. The most wellknown source is the revenue received from the sale of Migratory Bird Hunting and Conservation Stamps, commonly known as Duck Stamps, as provided for under the Migratory Bird Hunting and Conservation Stamp Act of March 18, 1934, as amended. The other two major sources include appropriations, as authorized by the Wetlands Loan Act of October 4, 1961, as amended, and import duties collected on arms and ammunition, as authorized by the Emergency Wetlands Resources Act of 1986.

Two land acquisition programs are financed from the Migratory Bird Conservation Fund. The first program purchases major migratory bird areas under the authority of the Migratory Bird Conservation Act, as amended. Lands and interests in land acquired through this program are considered and approved by the Migratory Bird Conservation Commission. The second

program acquires small natural wetland and pothole areas, and interests therein, designated as Waterfowl Production Areas. These wetlands and associated uplands are located mainly in the Prairie Pothole Region of the upper Midwest. They are acquired under the authority of the Migratory Bird Hunting and Conservation Stamp Act, as amended, and do not require approval from the Commission.

During Fiscal Year 2006, the Department of the Interior obligated a total of \$9,360,975 for the acquisition of land and interests in land totaling 14,759 acres in major migratory bird conservation areas. The Department also obligated \$17,634,863 for projects in Waterfowl Production Areas totaling 36,703 acres.

A total of \$38,937,217 was available for obligation from the Migratory Bird Conservation Fund during FY 2006. Obligations for all Migratory Bird Conservation Fund land acquisition functions during the fiscal year totaled \$38,255,979.

# MBCC Approvals During Fiscal Year 2006

In Fiscal Year 2006, the Migratory Bird Conservation Commission approved the 35,756-acre acquisition boundary of Glacial Ridge National Wildlife Refuge in Polk County, Minnesota. The Commission also approved boundary additions, totaling 179,216 acres, at eleven previously-approved refuges, and the purchase price of 7,131 acres, at twenty previously-approved refuges.

### Area Approval - New Area

State	Area	New Area  Acres
Minnesota	Glacial Ridge NWR	35,756
Total		35,756

### **Area Approvals - Boundary Additions**

State	Area	$Addition \ Acres$
Arkansas	White River NWR	172,924
Maine	Sunkhaze Meadows NWR	184
Maryland	Blackwater NWR	295
Massachusetts	Silvio O. Conte NFWR	2,000
Michigan	Detroit River IWR	63
New Hampshire	Lake Umbagog NWR	392
Oregon	William L. Finley NWR	36
Texas	San Bernard NWR	2,132
Texas	Trinity River NWR	470
Vermont	Missisquoi NWR	10
Vermont	Silvio O. Conte NFWR	120
Virginia	Eastern Shore of Virginia NWR	590
Total		179,216

### **Price Approvals**

State	Area	Price Approval Acres
Arkansas	Overflow NWR	382
Arkansas	White River NWR	226
California	Grasslands WMA	326
California	North Central Valley WMA	1,174
Maine	Sunkhaze Meadows NWR	219
Maryland	Blackwater NWR	295
Massachusetts	Silvio O. Conte NFWR	107
Michigan	Detroit River IWR	63
Minnesota	Glacial Ridge NWR	402
New Hampshire	Lake Umbagog NWR	392
New Jersey	Cape May NWR	31
New Jersey	Edwin B. Forsythe NWR	118
New Jersey	Wallkill NWR	35
New York	Montezuma NWR	476
North Carolina	Cedar Island NWR	14
Oregon	William L. Finley NWR	36
Texas	San Bernard NWR	2,132
Texas	Trinity River NWR	470
Vermont	Missisquoi NWR	10
Vermont	Silvio O. Conte NFWR	76
Virginia	Eastern Shore of Virginia NWR	147
Total		7,131
Grand Total		222,103

# **Summary of Fiscal Year 2006 MBCF Land Acquisitions**

# $Land\ Contracted\ for\ Purchase\ or\ Lease$

### **National Wildlife Refuges: Purchase**

State	Area	Acres
Arkansas	Cache River	1,806
Arkansas	White River	226
California	Grasslands WMA (easements)	324
California	North Central Valley WMA (easements)	372
New Hampshire	Lake Umbagog	409
New Jersey	Cape May	11
New Jersey	Edwin B. Forsythe	117
New Jersey	Wallkill River	1
North Carolina	Cedar Island	14
Oregon	William L. Finley	36
Texas	San Bernard	1,806
Texas	Trinity River	470
Vermont	Missisquoi	10
Virginia	Eastern Shore of Virginia	147
Total		5,749

### National Wildlife Refuges: Lease

State	Area	Acres
Louisiana	Lacassine	653
Louisiana	Upper Ouachita	3,235
Mississippi	Dahomey	260
Mississippi	Panther Swamp	640
Mississippi	St. Catherine Creek	502
Montana	Lost Trail	240
Utah	Ouray	2,692
Wyoming	Cokeville Meadows	788
Total		9,010

#### **Waterfowl Production Areas**

State	$Type\ of\ Acquisition$	Acres
Iowa	Fee	703
Michigan	Fee	160
Minnesota	Fee	1,305
Minnesota	Easement	2,535
Montana	Easement	2,964
Montana	Lease	1,400
North Dakota	Fee	343
North Dakota	Easement	5,236
South Dakota	Fee	23
South Dakota	Easement	21,867
Wisconsin	Fee	169
Total		36,705

### Grand Total 51,464

# National Wildlife Refuge Boundary Approvals for Fiscal Year 2006

#### **Glacial Ridge National Wildlife Refuge**

Polk County, Minnesota

### White River National Wildlife Refuge

Arkansas, Desha, Monroe, and Phillips Counties, Arkansas

#### Sunkhaze Meadows National Wildlife Refuge

Penobscot County, Maine

#### **Blackwater National Wildlife Refuge**

Dorchester County, Maryland

### Silvio O. Conte National Fish and Wildlife Refuge, Mill River Division

Hampshire County, Massachusetts

#### **Detroit River International Wildlife Refuge**

Wayne and Monroe Counties, Michigan

### **Lake Umbagog National Wildlife Refuge**

Coos County, New Hampshire

### William L. Finley National Wildlife Refuge

Linn County, Oregon

#### **San Bernard National Wildlife Refuge**

Brazoria and Fort Bend Counties, Texas

### **Trinity River National Wildlife Refuge**

Liberty County, Texas

#### Missisquoi National Wildlife Refuge

Franklin County, Vermont

### Silvio O. Conte National Fish and Wildlife Refuge, Nulhegan Basin Division

Essex County, Vermont

### **Eastern Shore of Virginia National Wildlife Refuge**

Northampton County, Virginia

# National Wildlife Refuge New Area Boundary Approval

### Glacial Ridge National Wildlife Refuge Polk County, Minnesota

Glacial Ridge National Wildlife Refuge (NWR) was authorized on October 12. 2004, under the legal authorities of the Migratory Bird Conservation Act, February 18, 1929, and the Emergency Wetland Resources Act of 1986. Glacial Ridge NWR is located along the glacial ridge of historic Lake Agassiz, approximately 10 miles east of Crookston, Minnesota, and sits in the upper reaches of more than 10 sub-watershed basins that flow into the Sandhill and Red Lake River watersheds. The refuge is within the prairie pothole region, an area known for its historically high waterfowl production. There are 35,756 acres within the approved acquisition boundary, 2,309 of which were donated by The Nature Conservancy (TNC).

The landscape of Glacial Ridge NWR was carved by wind and water over 12,000 years ago, as water levels in glacial Lake Agassiz fluctuated. The variety of prairie grasslands and wetlands that

formed provided for a very diverse and continentally important biological community. A high percentage of the original, pre-settlement wetlands of this area have been drained over the last century, and surface mining activities still pose a strong threat to the less than one percent of native tallgrass prairie habitat remaining in Minnesota. Glacial Ridge NWR is the center point for the restoration of this fragile ecosystem. The Service and its partners' efforts are directed to restoring the landscape that includes more than 12,000 acres of shallow and deepwater wetlands, wet prairie, and natural stream watercourses. The restored tallgrass prairie would provide breeding habitat for several waterfowl species including the northern pintail, blue-winged teal, canvasback, mallard, and redhead, and will benefit more than 20 species of grassland songbirds that are declining nationally.

There are 56 ownerships within the refuge, with a wide range of acreages (10 - 20,000 + acres). Tract 12 is located in the historically treeless area of the tallgrass

prairie. The property was farmed for many years; however, it is currently not being cultivated and contains a mixture of grasses and forbs. Minnesota DNR property lies on its northern border and TNC property lies on its western and southeastern border. The tract contains four restored wetlands, and several existing wetlands that provide excellent migratory bird habitat.

Tract 14 is located on an old beach ridge on the southern boundary of the refuge. The tract consists of several restored wetlands, and former cropland that has been seeded to native grasses. Minnesota DNR property lies on its southern border and TNC property lies on its western border. The tract supports nesting habitat for the northern pintail, and shorebirds including marbled godwits, Upland sandpipers, and Wilson's phalaropes.

The Commission approved the 35,456-acre refuge boundary, and gave price approval for 402 acres, in two ownerships, on September 13, 2006.

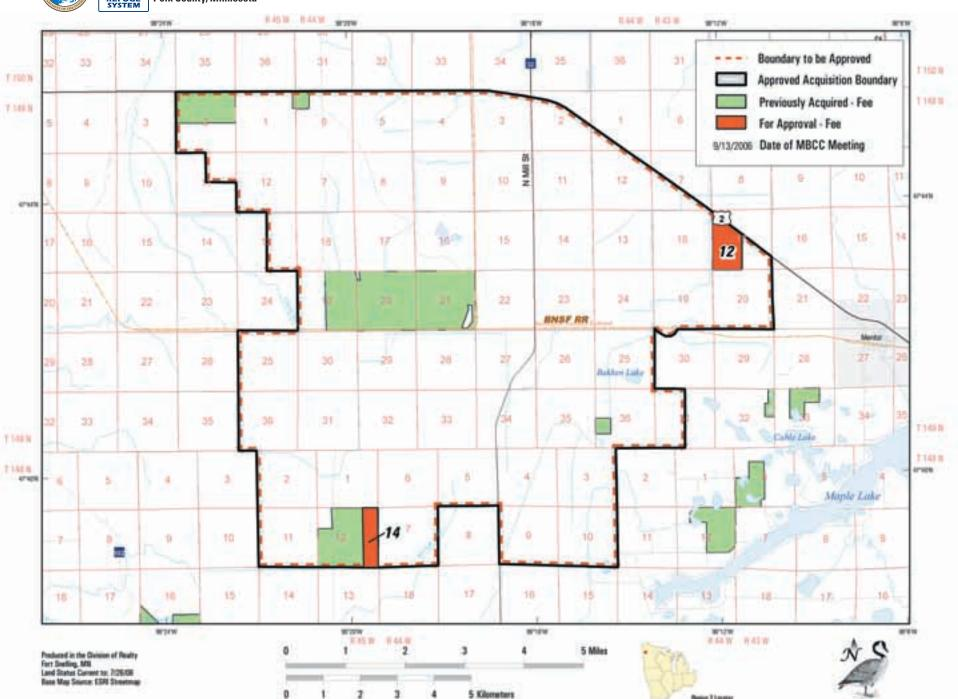




### U.S. Fish & Wildlife Service

### **Glacial Ridge National Wildlife Refuge**

Polk County, Minnesota



# National Wildlife Refuge Boundary Addition Approvals

# White River National Wildlife Refuge Desha, Monroe, and Phillips Counties,

Desha, Monroe, and Phillips Counties Arkansas

White River National Wildlife Refuge was authorized by Executive Order 7173 on September 4, 1935, as a refuge "to effectuate further the purposes of the Migratory Bird Conservation Act (45 Stat. 1222) ... as a refuge and breeding ground for migratory birds and other wildlife." Land was acquired under various emergency relief programs, and the "Arkansas-Idaho Land Exchange Act of 1992" resulted in the transfer of 40,749 acres of primarily bottomland hardwood wetlands to the refuge. The exchange, along with other land acquisitions, joined the north end of the White River NWR to the south end of Cache River NWR. To date 141,196 acres have been acquired, which includes 10,559 acres purchased with Migratory Bird Conservation Commission approval and funds.

White River NWR lies in the floodplain of the White River near where it meets the Mississippi River, and is one of the largest remaining bottomland hardwood forests in the Mississippi River Valley. One of the primary purposes of the refuge is to preserve and protect habitat for wintering migratory waterfowl and other migratory birds. The area is designated as one of the six original flagship areas for the North American Waterfowl Management Plan, and has also been recognized as a Wetland of International Importance under the Ramsar Convention, and as a Globally Important Bird Area by the American Bird Conservancy. The White River and Cache River basins of Arkansas are considered the #1 wintering areas for mallards in North America; however, large concentrations of other waterfowl species such as the wood duck, gadwall, and green-winged teal winter on the White River NWR. The refuge provides critical breeding, migration,

and wintering habitat for waterfowl and neo-tropical migratory birds, and a major north-south corridor in the Mississippi Valley.

The 172,924-acre boundary approval has expanded the Service's ability to offer outdoor recreation opportunities, including waterfowl hunting, fishing, and wildlife observation, an important public use, particularly with the sighting of the ivory-billed woodpecker, thought to be extinct. Both of the tracts approved for acquisition provide wintering and nesting habitat for waterfowl, including mallards and wood ducks.

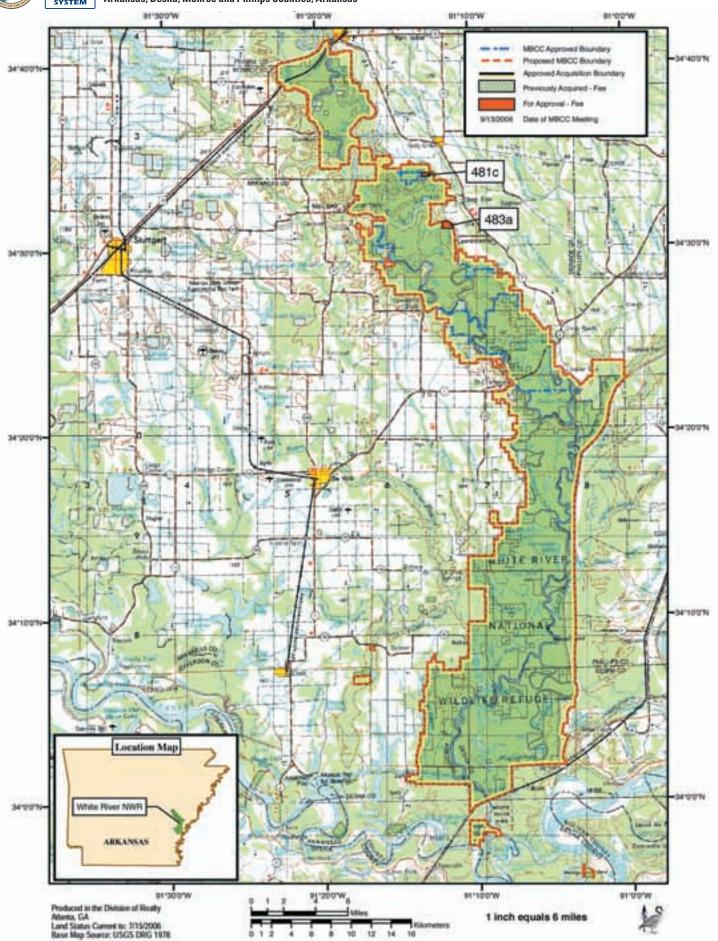
The Commission approved the 172,924-acre refuge boundary, and gave price approval for 226 acres, in two ownerships, on September 13, 2006. This aligned the Migratory Bird Conservation Commission's approved boundary with the Service's existing refuge boundary.





### White River National Wildlife Refuge

Arkansas, Desha, Monroe and Phillips Counties, Arkansas



### Sunkhaze Meadows National Wildlife Refuge

Penobscot County, Maine

Sunkhaze Meadows National Wildlife Refuge was established in 1988, with the acquisition of 9,300 acres from The Nature Conservancy. Subsequent Service-approved expansions have increased the boundary to 11,784 acres. Sunkhaze Meadows NWR is located near Bangor, Maine, about five miles north of the University of Maine at Orono. The refuge straddles Sunkhaze Stream, which enters the Penobscot River just north of Old Town. The Commission approved Sunkhaze Meadows NWR as a new refuge on September 10, 2003, and gave price approval for the acquisition of 951 acres.

This refuge protects and provides the necessary breeding habitat, food, cover,

and travel corridors in the Atlantic Flyway for the American black duck and ring-necked duck. the area is regionally ranked high in the North American Waterfowl Management Plan, and is listed as a high priority in the Northeast Atlantic Coast area because of its importance to the American black duck. Sunkhaze Meadows NWR also protects and provides important habitat for neo-tropical migrants and the American woodcock. Over 145 species of birds have been recorded on the refuge, including all of Maine's 23 species of warblers. The habitat is a wetland complex consisting of wet meadows, shrub thickets, wooded swamps, and open riverine habitat, along with plant communities associated with peat lands such as shrub heath, wooded cedar, and spruce bogs. Residential and commercial development is steadily increasing at the edge of the refuge.

The tract approved for acquisition consists of 219 acres, with 9,000 feet of frontage on Sunkhaze Stream and Dudley Brook, with accompanying wetlands. It runs through the refuge in a secluded, remote area, and was historically used for timber harvesting. The acquisition of this parcel will enhance adjacent refuge lands by greatly increasing continuity of waterfowl habitat at a crucial location. It is ideally suited for recreational purposes with its extensive stream frontage, and is one of the last tracts to be acquired for the refuge. The Service plans to manage this tract for the benefit of the American black duck, ring-necked duck, neo-tropical migrant songbirds, and the American woodcock.

The Commission approved the 184-acre refuge boundary addition and gave price approval for a 219-acre tract on September 13, 2006.

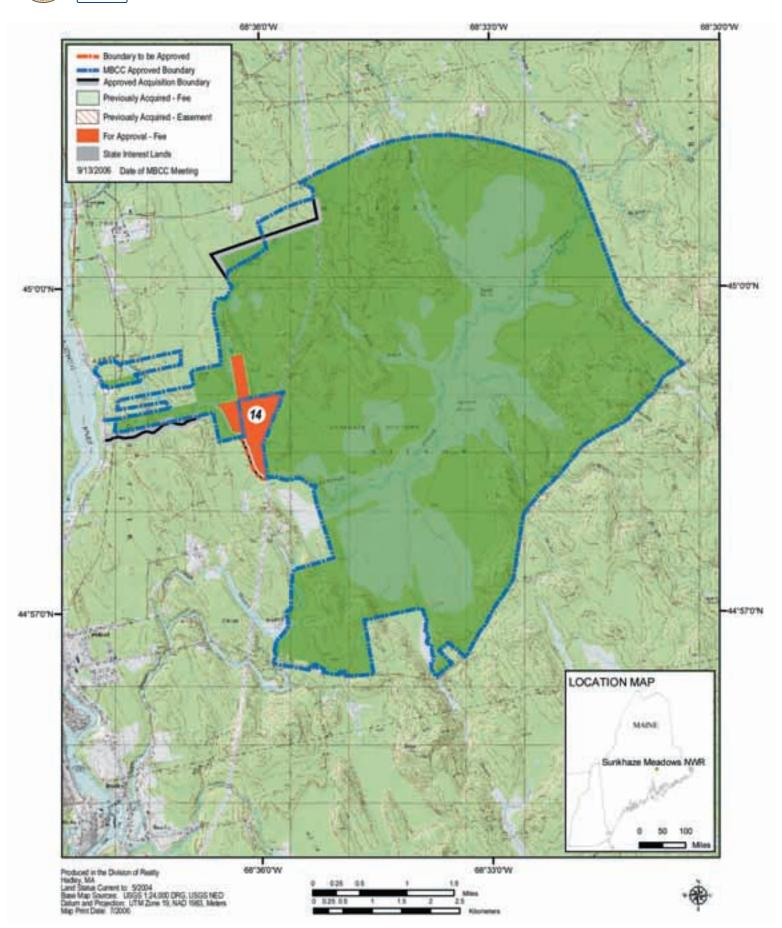




### **Sunhaze Meadows National Wildlife Refuge**

**Penobscot County, Maine** 

U.S. Fish & Wildlife Service



# Blackwater National Wildlife Refuge Dorchester County, Maryland

Blackwater National Wildlife Refuge was authorized in 1932 as a waterfowl sanctuary. Before it was designated as a refuge, the marshland along the middle Blackwater River was managed as a fur farm. The refuge and its adjacent marshes and waters are one of the Chesapeake Bay's most important and productive estuarine assets. They support a wide diversity of aquatic and emergent plant communities, which provide optimum habitat for large concentrations of waterfowl. Blackwater NWR is part of the Chesapeake Marshlands NWR Complex, which includes Blackwater NWR, Martin NWR, and Susquehanna NWR. The Director approved the Land Protection Plan, as part of the

Comprehensive Conservation Plan, for the Complex on July 19, 2006, including authorization to add 15,545 acres to Blackwater NWR. The acquisition boundary at Blackwater NWR is now 43,796 acres.

Areas in and around Blackwater NWR are undergoing tremendous land use changes. Timber harvesting for saw timber and pulp production, and land clearing for agricultural purposes, are seriously reducing available habitat and degrading water quality. The tracts approved for acquisition are approximately 295 acres of forested wetlands that protect critical waterfowl habitat. They are located in the southwest area of Blackwater NWR, close to the headwaters of Coles Creek, where the water regime is mostly fresh. These tracts

have an abundance of oaks, including a diversity of red and white oak species. The woodlands remain flooded throughout the winter, making soft and hard mast available for wintering waterfowl species, principally for the mallard, American black duck, and wood duck. Numerous species of other migratory birds, including the bald eagle, songbirds, and webless water birds, also utilize this area for nesting, roosting, and foraging. The Service plans to manage these tracts to promote and enhance waterfowl habitat, particularly for American black ducks, wood ducks, and other high priority migratory birds.

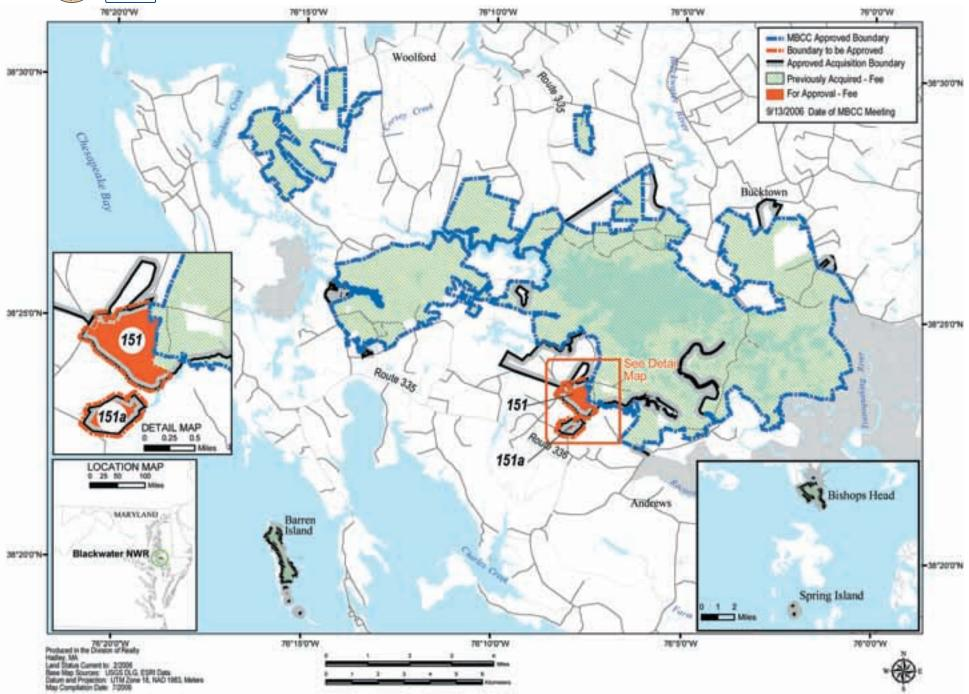
The Commission approved the 295-acre refuge boundary addition and gave price approval for these tracts on September 13, 2006.



### **Blackwater National Wildlife Refuge**

**Dorchester County, Maryland** 

**U.S. Fish & Wildlife Service** 



## Silvio O. Conte National Fish and Wildlife Refuge, Mill River Division

Hampshire County, Massachusetts

Legislation creating the Silvio O. Conte National Fish and Wildlife Refuge (NFWR) was signed by President Bush in 1991. The late Congressman Silvio O. Conte had introduced legislation to authorize a national fish and wildlife refuge within the Connecticut River watershed, and it was renamed the Silvio O. Conte National Fish and Wildlife Refuge Act. When the final Environmental Impact Statement (EIS) for Silvio O. Conte NFWR was completed, the Service's Regional Director signed a Record of Decision on December 13, 1995, authorizing a 91,500-acre complex within the 7.2 million-acre Connecticut River watershed. The Service identified sixty-five Special Focus Areas (SFAs) important for resource protection in Connecticut, Massachusetts, New Hampshire, and Vermont. The refuge was officially established on October 3, 1997, with the acquisition of the 3.8-acre Third Island, located in the Connecticut River in Deerfield, Massachusetts.

The Silvio O. Conte NFWR was established to protect, conserve, and enhance habitats and populations of native wildlife species, and to provide nesting habitat for waterfowl species, including the American black duck, wood duck, common and hooded merganser, blue- and green-winged teal, and Canada goose. Conservation and protection of the American black duck are specifically identified in the Silvio O. Conte National Fish and Wildlife Refuge Act. The refuge also provides nesting habitat for other migratory birds, including the American woodcock. The EIS identifies SFA number 24 as the Mt. Tom/Mill River/ Holyoke Range focus area, containing 8,200 acres. Breeding surveys have found 75 species of birds in the SFA, and high use by migrating warblers, including blackburnian, black-throated blue, blue-winged, northern parula, and vellow-rumped warblers. The 2,000-acre Mill River Division is a portion of the 8,200-acre SFA, and is located on the westerly bank of the Connecticut River, at the confluence of the Mill River in Northampton, Massachusetts. Upon completion of the refuge's Comprehensive Conservation Plan, which has just begun, the 2,000-acre boundary may be modified to include areas to the north.

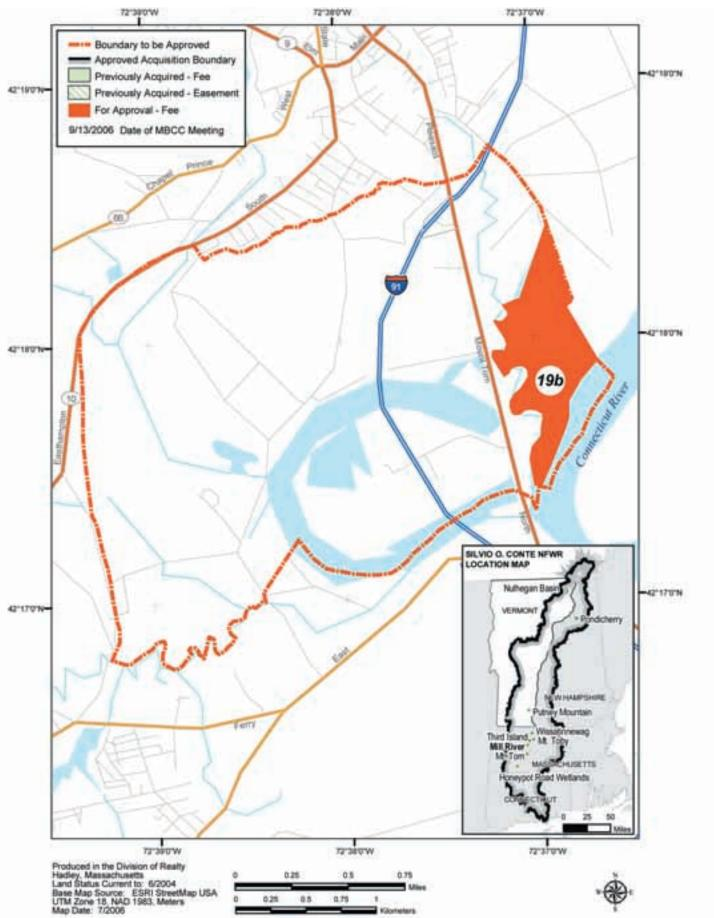
Tract 19b is within an area known as "the meadows," and consists of a mix of wooded wetlands, river shoreline, fields with early successional habitat, and two ponds. It abuts Mill River on the west, and the ponds connect to the main stem of the Connecticut River through a narrow channel. The property is on the river side of the Northampton dike. so it occasionally floods. Sheet water flooding on agricultural fields, when it occurs, creates ideal habitat for migrating waterfowl. The property provides ideal feeding, resting, and nesting habitat for the American black duck, common and hooded merganser, blue- and greenwinged teal, and the American woodcock. The Service plans to manage Tract 19b with an emphasis on promoting and enhancing habitat for nesting waterfowl, wading birds, and other high priority migratory birds, including warblers and the American woodcock.

The Commission approved the 2,000-acre refuge boundary addition, in fee and easement, and gave price approval for a 107-acre tract on September 13, 2006.





# Silvio O. Conte National Fish and Wildlife Refuge — Mill River Division Hampshire County, Masssachusetts



# **Detroit River International Wildlife Refuge**Wayne and Monroe Counties, Michigan

Detroit River International Wildlife Refuge (IWR) was authorized on December 21, 2001, by Public Law 107-91, the Detroit River International Wildlife Refuge Establishment Act, and expanded on May 19, 2003, by Public Law 108-23, the Ottawa National Wildlife Refuge Complex Expansion and Detroit River International Wildlife Refuge Expansion Act. It is the first international refuge in North America, and habitat for 29 species of waterfowl, 65 kinds of fish, and 300 species of migratory birds is conserved, protected, and restored on more than 5,000 acres along the lower Detroit River in Michigan and Canada.

The Commission approved the Detroit River IWR as a new refuge on June 25, 2003. The refuge includes islands, coastal wetlands, marshes, shoals and riverfront lands along 44 miles of the lower Detroit River and western Lake Erie from Zug Island south to the Michigan/Ohio border. The refuge also includes Mud Island, Calf Island, and Grassy Island, lands formerly managed by the Service as Wyandotte National Wildlife Refuge. The 394-acre Wyandotte NWR was re-designated as part of the refuge.

Three million ducks (including canvasbacks, redheads, American black ducks, mallards, scaup, ring-necked ducks, mergansers, and buffleheads), geese, swans, and coots migrate annually through the Great Lakes region. Within the refuge boundary, over 300 species of birds have been documented in the Detroit-Windsor area, of which about 150 species breed in the immediate vicinity. This corridor has been recognized in the North American Waterfowl Management Plan as part of one of the Areas of Continental Significance

to North American Ducks, Geese, and Swans. Some 300,000 diving ducks stop in the Lower Detroit River on their fall migration from Canada to the east and south each year to rest and feed in beds of water celery.

Tract 18 lies six miles northeast of Monroe, Michigan, along the southern shore of Swan Creek, and is close to the cities of Detroit (30 miles north) and Toledo (20 miles south) in Monroe County, Michigan. The topography of the land is nearly level; it lies in the 100 year flood plain. Tract 18 is an important property in the waterfowl migration corridor, and is important for its role as a migratory and nesting area for shorebirds, land birds, and raptors.

The Commission approved the 63-acre refuge boundary addition and gave price approval for this tract on September 13, 2006.

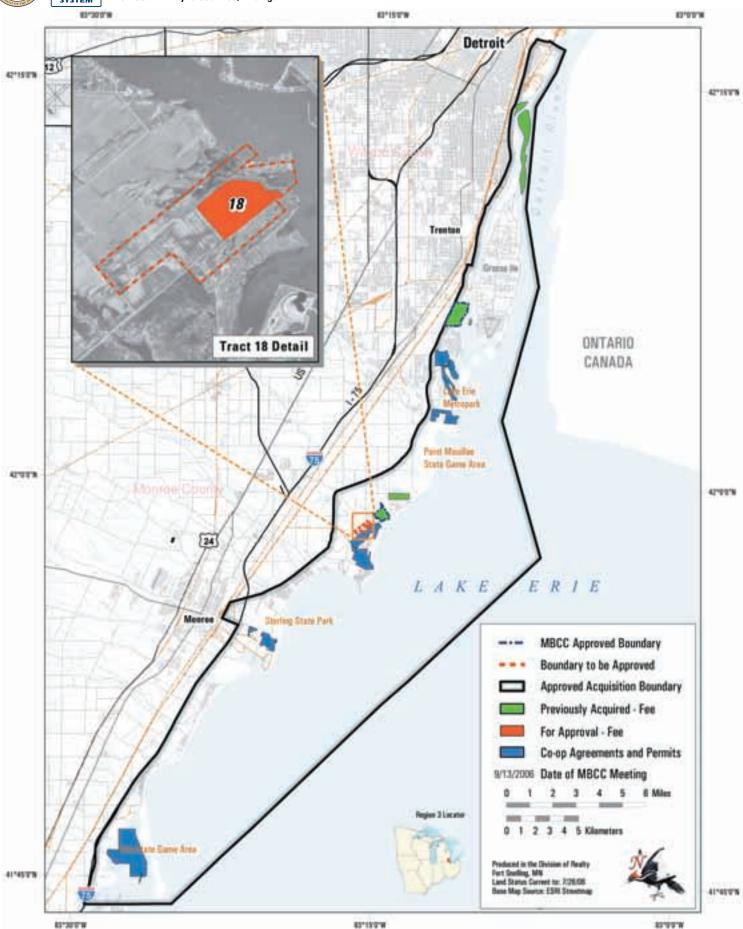




### **Detroit River International Wildlife Refuge**

Monroe and Wayne Counties, Michigan

U.S. Fish & Wildlife Service



### Lake Umbagog National Wildlife Refuge Coos County, New Hampshire; Oxford County, Maine

The Lake Umbagog National Wildlife Refuge project area includes diverse and extensive palustrine, lacustrine, and riverine wetland complexes recognized as some of the finest wildlife habitat in New Hampshire and Maine. "Umbagog," pronounced "Um-BAY-gog," is a Native American word which means clear water. The habitat and abundant wildlife found around Lake Umbagog have long been recognized as special and important by Anasagunticook Native Americans, who hunted, trapped, and traded around the lake and its rivers, and to European settlers, who brought farming and logging to the area. The glacial geology, northern climate, and the meandering and seasonally flooding Magalloway and Androscoggin Rivers have created a unique and richly diverse environment.

Located on the northern part of the New Hampshire/Maine border, about 1/3 of the project area includes wetland

habitat in Maine. Both states are setting aside additional lands to complement the protection of the Lake Umbagog watershed, and they have both listed Lake Umbagog as a priority site for acquisition under the Atlantic Coast Joint Venture of the North American Waterfowl Management Plan. The Emergency Wetlands Resources Act of 1986 also identified Lake Umbagog for protection. A portion of the project area has already been designated as the Floating Bog National Natural Landmark by the National Park Service.

The refuge consists of a large amount of forested wetlands important to waterfowl species, including the American black duck, whose populations are declining, and cavity nesting species such as the wood duck, common goldeneye, and hooded merganser. Wildlife values include waterfowl production and migration habitat, and the first bald eagle nest in New Hampshire since 1949 is located in the project area. Lake Umbagog is the most productive breeding site for the common loon in New Hampshire, and is recognized as one of the most important

breeding areas in the northeastern United States for its high nesting success.

Tract 20 is located on the northwestern boundary of the refuge in the Magalloway River drainage. It has dispersed wetlands and mixed forest lands with a high conifer content, and provides excellent nesting habitat for the American black duck, hooded merganser, and common goldeneve. in addition, the property provides excellent habitat for the American woodcock, blackburnian warbler, and Cape May warbler. The Service plans to actively manage the property to enhance the values to migratory birds, including waterfowl, songbirds, and the American woodcock. In particular, the Service plans to re-water ditches that were drained by the previous owner, a timber company, and focus on manipulating the new growth from the selective cuts to help benefit migratory birds.

The Commission approved the 392-acre refuge boundary addition and gave price approval for this tract on September 13, 2006.

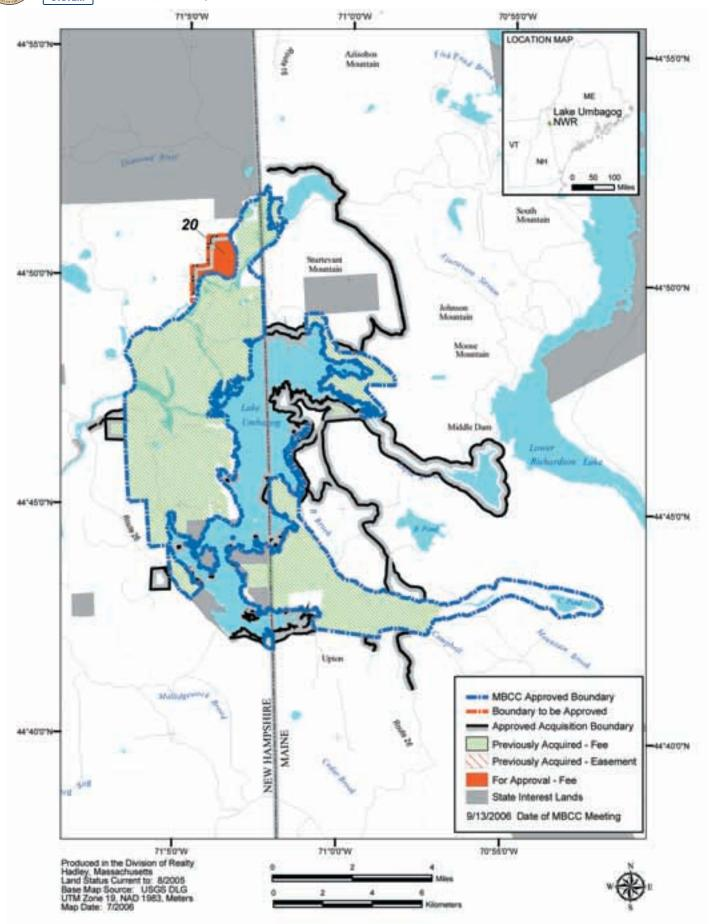




### Lake Umbagog National Wildlife Refuge

Coos County, New Hampshire and Oxford County, Maine

U.S. Fish & Wildlife Service



# William L. Finley National Wildlife Refuge Benton County, Oregon

William L. Finley National Wildlife Refuge was approved by the Migratory Bird Conservation Commission on February 19, 1963, to provide wintering habitat for the dusky Canada goose and other waterfowl species in order to reduce crop damage on private lands. All of the land in the original boundary has been acquired. The Commission approved adding a new unit to the refuge, the Snag Boat Bend Unit, at its June 20, 2000, meeting. The Snag Boat Bend Unit includes 341 acres of land adjacent to the Willamette River in Linn County. The Service recently approved the addition of 42 acres to this Unit.

The refuge is located within the Pacific Flyway, and is a part of the Western Oregon Refuge Complex, located in the Willamette Valley of Western Oregon. The primary management goal of the Complex is to provide wintering habitat for the dusky Canada goose. Wintering waterfowl flocks start migrating north in March, and shorebirds migrate through in April. Thousands of geese, ducks, and swans graze on the refuge fields during the winter. During the summer months, waterfowl, including mallards, hooded mergansers, and wood ducks nest on the refuge.

The tract approved for acquisition was utilized for agricultural and recreational

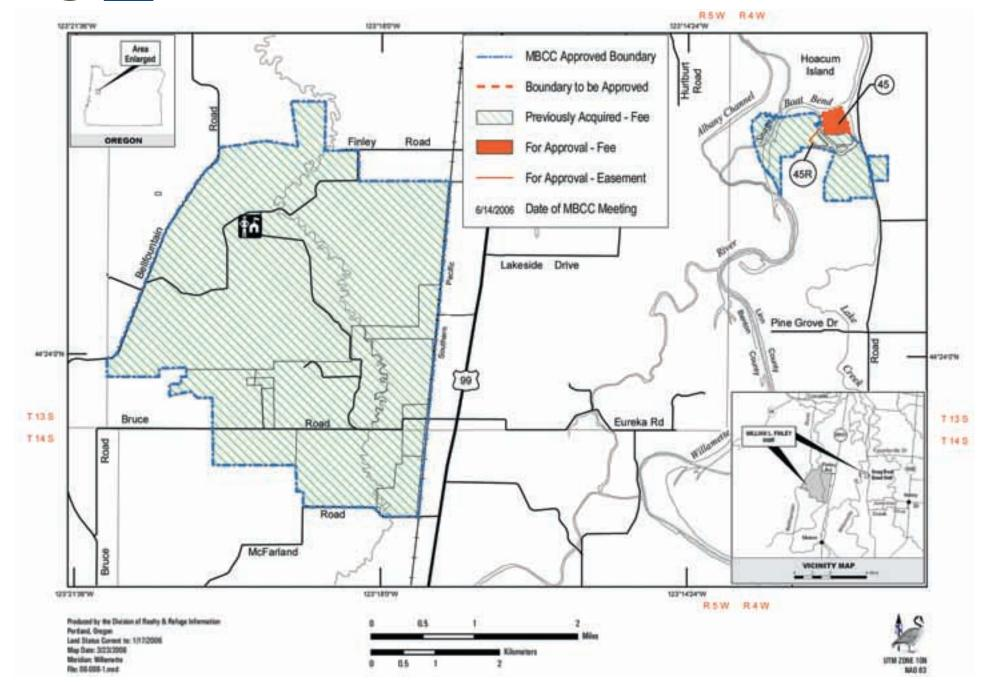
purposes, and a portion of it had previously been converted to wetlands as mitigation for a State Department of Transportation project. Improvements consist of two wells which will be used in the management of the refuge. This boundary expansion and price approval includes 36 of the 42 acres recently added to the Snag Boat Bend Unit. The remaining six acres may only be acquired if title issues concerning State ownership are resolved.

The Commission approved the 36-acre refuge boundary addition and gave price approval for this tract on June 14, 2006.



### William L. Finley National Wildlife Refuge

Benton and Lin n Counties, Oregon



### San Bernard National Wildlife Refuge Brazoria and Fort Bend Counties, Texas

San Bernard National Wildlife Refuge was approved by the Migratory Bird Conservation Commission on February 27, 1968. To date, 39,590 acres have been acquired. In 1997, the Service approved the Austin's Woods Conservation Plan, authorizing the acquisition of up to 28,000 acres of satellite units to be added to the San Bernard NWR. To date, 11,917 acres have been acquired for the Austin's Woods Unit, by transfer from the Federal Deposit Insurance Corporation; by donations from various entities; with mitigation funds; with North American Wetlands Conservation Act grant funds;

and with Migratory Bird Conservation Act funds.

The Austin's Woods Unit is part of a productive and valuable wetland complex providing wintering, migration, and resident habitat for waterfowl, wading birds, neo-tropical migratory birds, and other wetland-dependent wildlife species. Thousands of waterfowl winter in the area. Mottled duck, a species of concern, use the area, as well as the green-winged teal, gadwall, and the black-bellied whistling-duck.

The tracts approved for acquisition have been used primarily for recreational photography and other wildlifedependent recreation. The Service plans to administer them as part of the Austin's Woods Unit of the existing refuge. Management of the area will be directed toward habitat conservation and enhancement for waterfowl, wading birds, and other wildlife that depend on the gulf coastal zone. The tracts lie within the Mid-Coast Initiative of the Gulf Coast Joint Venture of the North American Waterfowl Management Plan, and support the objectives of the North American Waterfowl Management Plan.

The Commission approved the 2,132-acre refuge boundary addition and gave price approval for these tracts on March 8, 2006.

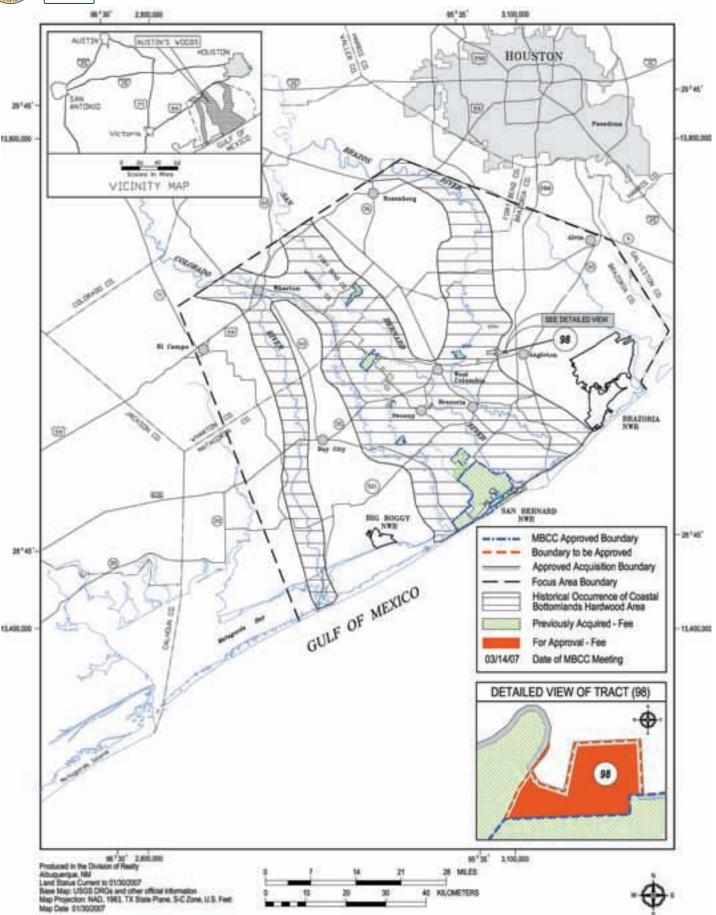




### San Bernard National Wildlife Refuge - Austin's Woods Unit

Brazoria, Fort Bend, Matagorda and Wharton Counties, Texas

U.S. Fish & Wildlife Service



# Trinity River National Wildlife Refuge Liberty County, Texas

Trinity River National Wildlife Refuge was established on January 3, 1994, with the purchase of 4,400 acres of bottomland hardwood and associated wetland habitats in Liberty County, Texas. These lands were purchased with Land and Water Conservation Fund dollars. The Commission approved the initial 20,110-acre refuge boundary on June 14, 1994. Upon approval of the Lower Trinity River Floodplain Habitat Stewardship Program on March 4, 1999, the refuge boundary was expanded to 79,600 acres.

The Trinity River NWR protects remnant bottomland hardwood and associated wetland habitats for migrating, wintering, and breeding waterfowl. The refuge has been identified as a priority project for the East Texas Bottomland Hardwood Initiative, a component of the Lower Mississippi Valley Joint Venture, and the North American Waterfowl Management Plan. It represents one of the few remaining high quality areas for waterfowl species in East Texas, and provides essential foraging and/ or roosting habitat for the wood duck, mallard, gadwall, American wigeon, blue- and green-winged teal, lesser scaup, and mottled duck. mature cavity trees dispersed throughout the area provide important nesting habitat for wood ducks and the black-bellied whistling-ducks, and numerous colonial water bird rookeries are found in swamps throughout the project area.

Tract 61a lies within the 100-year floodplain of the Trinity River, and consists of 104 acres. The land has 800

feet of frontage on the north side of Trinity River, and one fork of the Gillen Bayou cuts through the west end of the property. Tract 62 lies within the 100-year floodplain of Trinity River and consists of 366 acres. It is an unimproved property used for recreation. McMurtry Bayou crosses the central portion of the property, and Lake Bayou crosses near the western property line. The Service plans to manage both tracts as important waterfowl habitat within the Trinity River floodplain, and the acquisitions will assist in meeting the established habitat protection goals for the East Texas Bottomland Hardwood Initiative.

The Commission approved the 470-acre refuge boundary addition and gave price approval for these tracts on September 13, 2006.

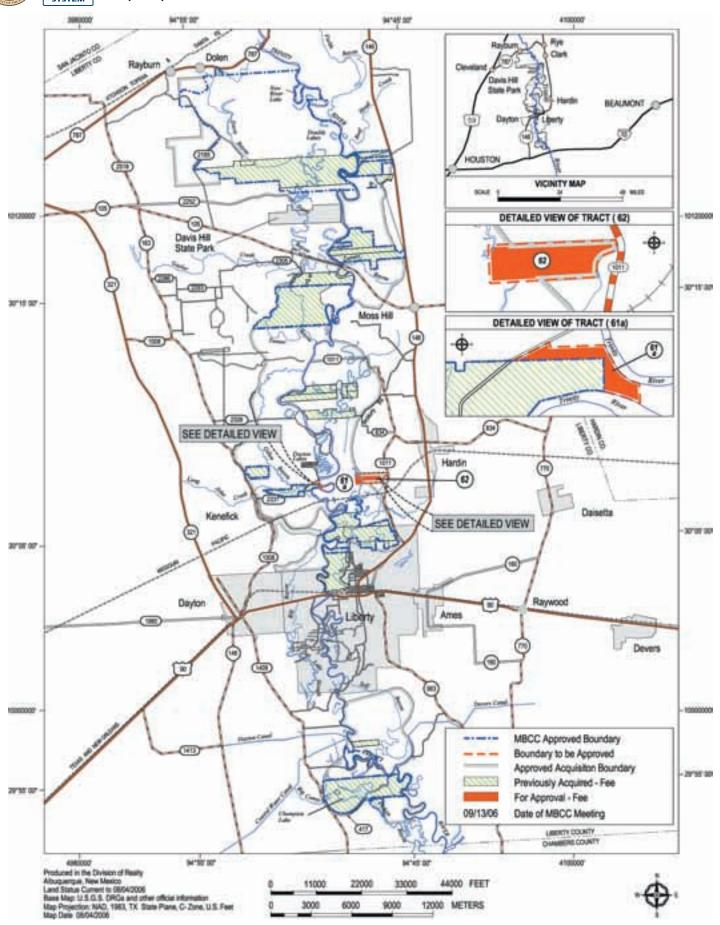




### **Trinity River National Wildlife Refuge**

**Liberty County, Texas** 

U.S. Fish & Wildlife Service



### Missisquoi National Wildlife Refuge

Franklin County, Vermont

Missisquoi National Wildlife Refuge was established on February 4, 1943, with the purchase of 1,582 acres. At present, the refuge totals 6,560 acres, and is located in the vicinity of Swanton and Highgate, Vermont. The refuge includes most of the Missisquoi River delta where it enters Lake Champlain, and is composed mainly of woodland swamp, hayfields, brushy/shrubby early succession fields, and forests. The floodplain and marshes of the delta provide a major resting and feeding area for migratory waterfowl.

Through the years, the refuge has maintained and enhanced critical migration and nesting habitat for migratory waterfowl species. Over 15,000 snow geese use the refuge during the fall migration. Nesting species include the wood duck, mallard, American black duck, common goldeneye, and hooded merganser. Total waterfowl production usually exceeds 1,000 young, and is enhanced by an actively managed nest box program as well as maintenance of managed impoundments that provide excellent brood-rearing cover.

The previous landowners allowed the Service to flood the tract approved for acquisition, greatly enhancing the management of the adjacent refuge marsh; however, the current landowner did not allow the Service to flood the parcel. Consequently, this decreased water retention on refuge lands. By acquiring the tract, the Service's management capability will be greatly improved because the tract and adjacent refuge lands can be flooded as needed.

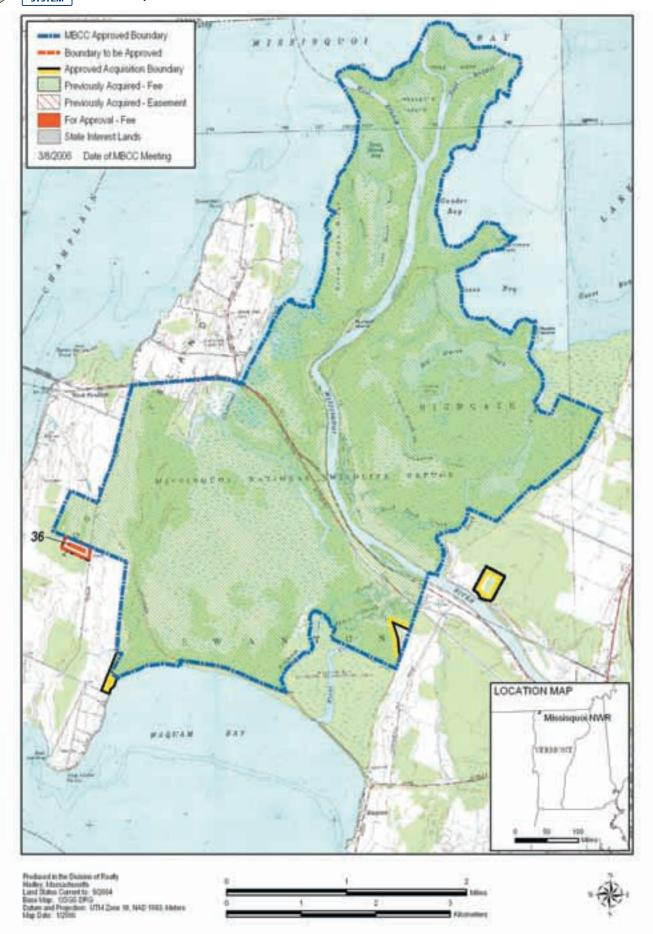
The Commission approved the 10-acre refuge boundary addition and gave price approval for this tract on March 8, 2006.





### Missisquoi National Wildlife Refuge

Franklin County, Vermont



## Silvio O. Conte National Fish and Wildlife Refuge

Nulhegan Basin Division Essex County, Vermont

Legislation creating the Silvio O. Conte National Fish and Wildlife Refuge (NFWR) was signed by President Bush in 1991. The late Congressman Silvio O. Conte had introduced legislation to authorize a national fish and wildlife refuge within the Connecticut River watershed, and it was renamed the Silvio O. Conte National Fish and Wildlife Refuge Act. When the final Environmental Impact Statement (EIS) for Silvio O. Conte NFWR was completed, the Service's Regional Director signed a Record of Decision on December 13, 1995, authorizing a 91,500-acre complex within the 7.2 million-acre Connecticut River watershed. The Service identified sixty-five Special Focus Areas (SFAs) important for resource protection in Connecticut, Massachusetts, New Hampshire, and Vermont. The refuge was officially established on October 3, 1997, with the acquisition of the 3.8-acre Third Island, located in the Connecticut River in Deerfield, Massachusetts. The Nulhegan Basin Division was approved

by the Commission on June 23, 1999, and consists of approximately 26,912 acres, and is part of a 200,000-acre conservation partnership comprised of the State of Vermont, TNC, The Conservation Fund, and Essex Timber Company.

The Silvio O. Conte NFWR was established to protect, conserve, and enhance habitats and populations of native wildlife species, and to provide nesting habitat for the American black duck, wood duck, common and hooded merganser, blue- and green-winged teal, and Canada goose. Conservation and protection of the American black duck are specifically identified in the Silvio O. Conte National Fish and Wildlife Refuge Act. The refuge also provides nesting habitat for other migratory bird species, including the American woodcock. The EIS identifies SFA number 45 as the Nulhegan Basin focus area containing 71,900 acres. The 26,912-acre Nulhegan Basin Division is a portion of the 71,900-acre SFA, and consists of bogs, freshwater wetlands, and surrounding spruce fir and mixed hardwood forest. It provides nesting habitat for species including the American black duck, ring-necked duck, wood duck, hooded

merganser, and common loon. It also provides extensive contiguous forest for breeding migrant land birds. The North American Waterfowl Management Plan and Lower Great Lakes/St. Lawrence Joint Venture Plan identified key American black duck breeding habitat in this area of northern Vermont.

Tract 107 has long frontage along the south bank of the Nulhegan River, a small, slow-moving, and meandering river. The property consists of extensive marshland and a red pine plantation, and has been managed for wildlife values and commercial timber. The Service plans to manage the property with an emphasis on promoting and enhancing waterfowl values for the American black duck and other wetland-dependent migratory birds, and acquisition of the tract will protect the frontage along the main stem of the Nulhegan River and provide breeding habitat for black ducks.

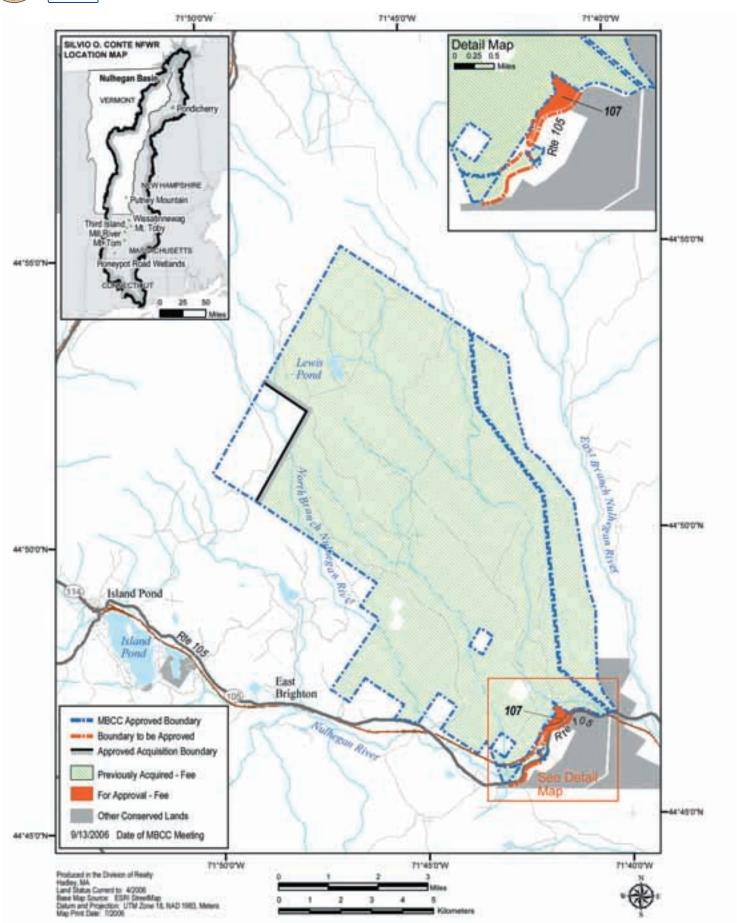
The Commission approved the 120-acre refuge boundary addition and gave price approval for a 76-acre tract on September 13, 2006.





### 

**Essex County, Vermont** 



### Eastern Shore of Virginia National Wildlife Refuge

Northampton County, Virginia

Eastern Shore of Virginia National Wildlife Refuge was established by the transfer of 174 acres from the Air Force to the Service on August 27, 1984. The refuge lies within the New England/ Mid-Atlantic Coast Bird Conservation Region (BCR 30) and the Mid-Atlantic Coastal Plain Physiographic Area (Area 44). In 1979, the United Nations Educational, Scientific and Cultural Organization designated the Virginia Coast as a Biosphere Reserve. Lands added with assistance from TNC included 369 acres in 1986, and the 108-acre Skidmore Island in 1987. In 2001, the Service added a 260-acre tract with funding approved by the Migratory Bird Conservation Commission. This addition was augmented by 116 marsh acres, in a transaction facilitated by TNC.

Because of its unique geographic location at the Southern Tip of the Delmarva Peninsula, the Eastern Shore

of Virginia NWR provides a critical link for waterfowl in the Atlantic Flyway. It provides critical migratory stopover habitat for five high-priority and six priority duck species, as designated by the North American Waterfowl Management Plan. These species are the northern pintail, American black duck, mallard, lesser scaup, greater scaup, Atlantic brant, wood duck, redhead, canvasback, ring-necked duck, and American wigeon.

To meet the goals established in the refuge's 2004 Comprehensive Conservation Plan (CCP), particularly the goal of permanent protection and stewardship of habitat by public agencies, several conservation interests organized to establish the Southern Tip Cooperative Conservation Initiative. The 147-acre tract approved for acquisition, which was identified as a priority in the CCP, is comprised of wetlands, the bulk of which are declining wetland types. The acquisition of this key tract will augment the Commonwealth of Viginia's oceanside holdings at this location.

The Commission also gave boundary addition approval for a 380-acre tract between the subject property and the refuge, and TNC currently holds a first right of refusal on the property. Also included in the boundary addition approval were 63 acres of upland and freshwater wetlands that were contemporaneously conveyed by TNC to the Service, using \$1,000,000 from a North American Wetlands Conservation Act grant and \$230,630 of Land and Water Conservation Funds. These properties will contribute significantly to the block of public lands at the Southern Tip (which also includes the 1,896 acre Fisherman's Island NWR) that will provide a total of 4,535 acres of contiguous critical stopover, resting, and feeding opportunities for migratory birds en route between their breeding and wintering habitats.

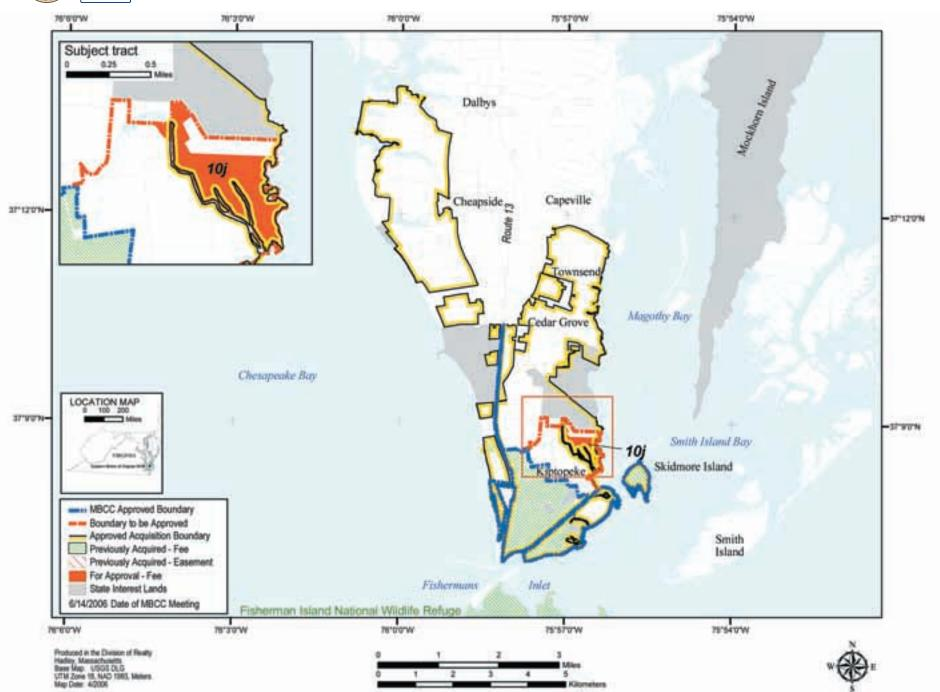
The Commission approved the 590-acre refuge boundary addition and gave price approval for a 147-acre tract on June 14, 2006.





### **Eastern Shore of Virginia National Wildlife Refuge**

Northampton County, Virginia



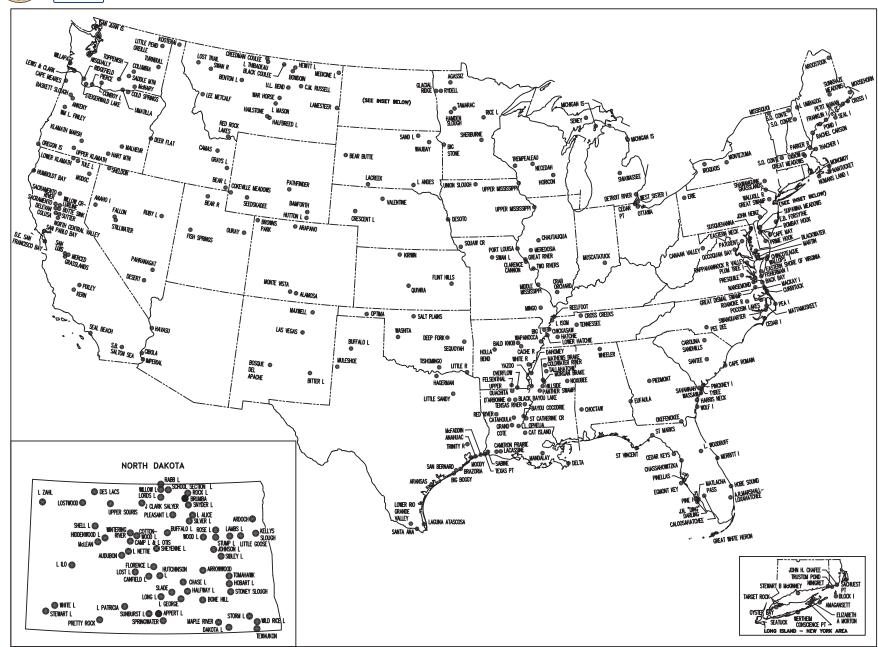
### **Membership of the National Migratory Bird Commission**

Secretary of the Interior <sup>1</sup>	Secretary of Agriculture <sup>2</sup>	Secretary of Commerce <sup>3</sup>	Secretary of Transportation <sup>4</sup>	Administrator of Environmental Protection Agency <sup>5</sup>	Members on Part of the Senate		Members on Part of the House		Secretary to the Commission
Roy L.Wilbur	Arthur M. Hyde	Robert P. Lamont		7.90110)	Harry B. Hawes	Peter Norbeck	Sam D. McReynolds	Ernest R. Ackerman	Rudolph Dieffenba
"	"	"			"	"	"	"	"
" Harold L. Ickes	Henry A. Wallace	Daniel C Pener			Voy Pittman	"	"	August H. Anderson Roy O. Woodruff Chester C. Bolton	"
natulu L. Ickes	neilly A. vvaliace	Daniel C. Roper			Key Pittman	"	"	Chester C. Bolton	"
"	"	"			"	"	"	"	"
,,	"	"			"	Charles L. McNary	,,	James Wolfenden	"
"	"	"			"	" " " " " " " " " " " " " " " " " " "	"	James vyonenden	"
"	"	Harry L. Hopkins			"	"	"	"	"
"	Claude R. Wickard	Jessie H. Jones			George L. Radcliffe	"	John J. Cochran "	"	"
"	"	"			"	"	"	"	"
"	"	"			"	" Vacant	"	Walter E. Brehm	"
"	Clinton P. Anderson	Henry A. Wallace			"	C. Wayland Brooks	"	vvaitei L. Dieiiii	"
Julius A. Krug	"	. "			A 14/11: D 1	, ,,		"	"
"	Charles F. Brannon	W. Averell Harriman Charles W. Sawyer			A. Willis Robertson	 #	Frank M. Karsten	"	Arthur A. Rieme
"	"	"			"	Raymond E. Baldwin	"	"	Artiful A. Hichici
Oscar L. Chapman	"	"			"	Vacant	"	"	"
"	"	n .			"	John W. Bricker	"	August H. Anderson	"
Douglas McKay	Ezra Taft Benson	Sinclair Weeks			"	"	"		"
"	"	"			"	"	"	"	"
Fred A. Seaton	"	"			"Thomas C. Hennings, Jr.	" "	"	"	"
"	"	"			, , , , , , , , , , , , , , , , , , , ,	"	"	"	Albert J. Rissma
"	"	Lewis L. Strauss			"	Roman L. Hruska	"	Leon H. Gavin	"
"	"	Frederick H. Meuller			"	"	"	"	"
Stewart L. Udall	Orville L. Freeman	Luther H. Hodges			Lee Metcalf	"	"	"	"
"	"	"			"	"	"	"	"
"	"	"			"	"	"	George A. Gooding	
"	"	John T. Connor			"	"	"	Silvio O. Conte	F.G.Spoden Jr.
"	"	Alexander B. Trowbridge			"	"	"	"	"
" " " " " " " " " " " " " " " " " " "	01:00 I NA II II:	•	Alan S. Boyd		"	"	"	"	"
Walter J. Hickel	Clifford M. Hardin		John A. Volpe		Joseph D. Tydings	Henry L. Bellman	John D. Dingell	"	"
Roger C.B. Morton			"		Lee Metcalf	"	"	"	Walter R. McAlles
"	Earl L <sub>.</sub> . Butz		Claude S. Brinegar		"	"	"	"	"
"	"		,, -			"	"	n .	"
Stanley Hathaway	"		William T. Coleman		Quentin N. Burdick	"	"	"	"
Thomas S. Kleppe Cecil D. Andrus	Bob Bergland		Brook Adams		Floyd K. Haskell	"	"	"	"
"			"		"	"		"	"
"	"		Neil Golldschmidt		David H. Pryor	"	"	"	"
James G. Watt	James R. Block		Drew Lewis		"	Thad Cochran	"	"	"
"	"		"		"	"	"	"	"
William P. Clark	"		Elizabeth H. Dole		n	"	"	n	n
Donald Hodel			"		"	"	"	"	
"	Richard Lyng		"		"	"	"	"	William F. Hartwi
"	"		James Burnley IV		"	"	"	"	"
Manuel Lujan Jr.	Clayton Yeutter		Samuel K. Skinner	MEII: IZ D - III -	"	"	"	"	"
"	Edward R. Madigan			William K. Reilly	"	"	"	Richard T. Schulze	"
	"			"	"	"	"	••	Geoffrey L. Haske
Bruce Babbitt	Mike Espy			Carol M. Browner	"	"	"	Curt Weldon	"
"	Daniel R. Glickman			"	"	"	"	"	Jeffrey M. Donah
"	"			"	John B. Breaux	"	"	"	, ,,
"	"			"	"	"	"	"	"
"	"			"	"	"	"	"	"
Gala Nortan	Ann M. Veneman			Christina Todd Mhitman	"	"	"	"	"
Gale Norton	Allii ivi. velleilläli			Christine Todd-Whitman	"	n .	"	"	"
"	"			Michael 0. Leavitt	"	"	"	"	A. Eric Alvarez
"	Mike Johanns			Stephen L. Johnson	Blanche L. Lincoln	"	"	"	"
Dirk Kempthorne	IVIING JUITATITIS			Otophon E. Odiliadii	Dianono L. Lincolli	"	"	"	"





### **National Migratory Bird Refuge Areas**



# FISHEWILDLIFE SERVICE

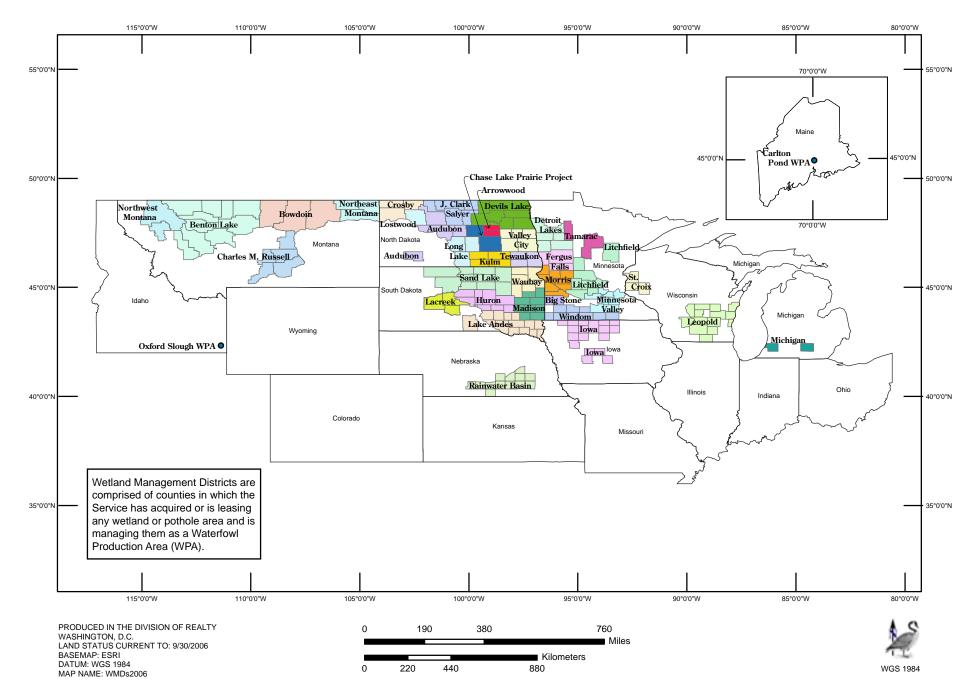
# DEPARTMENT OF THE INTERIOR U.S. Flah and Wildfills Service NATIONAL WILDLIFE REFUGE SYSTEM

### U.S. Fish & Wildlife Service

### **Wetland Management Districts of the National Wildlife Refuge System**

Idaho, Iowa, Maine, Michigan, Minnestoa, Montana, Nebraska, North Dakota, South Dakota, Wisconsin

Waterfowl Production Area Counties



## National Migratory Bird Areas and Waterfowl Production Areas

#### **Tables One and Two Notes**

The information contained in this report includes those acquisitions and dispositions of land and interests therein that are purchased with Migratory Bird Conservation Fund monies or acquired under the authority of the Migratory Bird Conservation Act. It also includes other migratory bird areas such as those that are transferred to the Fish and Wildlife Service under the authority of Public Law 80-537 to carry out a migratory bird management program (these will appear on Table One).

In an ongoing effort to improve data quality, the figures in Tables One and Two may show minor changes from previous annual reports. Lands in which the Service previously acquired a less-thanfee interest (leases and easements) may be purchased in fee during the year, and the number of easement or lease acres will show a decrease and the number of purchased acres will show an increase. The acreage appearing in the Approvals and Summary of Land Acquisitions sections of this report will not appear in Tables One or Two until after the tracts are acquired and the funds are actually expended. Also, a newly approved refuge will not appear on Table One until a tract is acquired.

For information on all lands and interests under U.S. Fish and Wildlife Service control, refer to the *Annual Report of Lands Under Control of the U.S. Fish and Wildlife Service*. This report can be obtained from the U.S. Fish and Wildlife Service Division of Realty at http://realty. fws.gov, or by calling (703) 358-1713.

		FI	ISCAL YEAR MBC	F ACQUISITION	I		CUMULATIVE	TOTALS AT E	ND OF FISCAL YE	AR	
		PURCH/	ASED	EASEMENT	OR LEASE -		MBCF	=		ALL OTHER	TOTAL
STATE AND UNIT			.025	2,102,112,111	0.1.227.02	PURCHA	ASED	EASEMEN <sup>-</sup>	T OR LEASE	ACRES	ACRES
		ACRES	COST	ACRES	COST	ACRES	COST	ACRES	COST		
ALABAMA CHOCTAW		0.00	0.00	0.00	0.00	0.00	0.00	0.00	0.00	4 248 00	4,218.00
EUFAULA	(1)	0.00	0.00	0.00	0.00	0.00	0.00	0.00	0.00	4,218.00	
	(1)									7,953.19	7,953.19
FSA INTEREST AL		0.00	0.00	0.00	0.00	0.00	0.00	0.00	0.00	742.69	742.69
WHEELER TOTAL	3	0.00	0.00	0.00	0.00	50.70 50.70	0.00	0.00	0.00	34,379.96 47,293.84	34,430.66 47,344.54
ARIZONA											
CIBOLA	(2)	0.00	0.00	0.00	0.00	0.00	0.00	0.00	0.00	8,606.04	8,606.04
HAVASU	(2)	0.00	0.00	0.00	0.00	0.00	0.00	0.00	0.00	30,279.82	30,279.82
IMPERIAL TOTAL	(2)	0.00	0.00	0.00	0.00	0.00	0.00	0.00	0.00	17,809.76 56,695.62	17,809.70
ARKANSAS	3	0.00	0.00	0.00	0.00	0.00	0.00	0.00	0.00	50,055.02	56,695.62
BALD KNOB	ļ	0.00	0.00	0.00	0.00	4,536.00	3,002,000.00	0.00	0.00	10,273.95	14,809.9
BIG LAKE		0.00	0.00	0.00	0.00	562.91	31,854.69	0.25	3.00	10,472.94	11,036.10
CACHE RIVER		360.00	486,000.00	0.00	0.00	46,134.63	41,208,026.92	0.00	0.00	17,714.94	63,849.5
FELSENTHAL		0.00	0.00	0.00	0.00	0.00	0.00	0.00	0.00	64,902.14	64,902.1
FSA INTEREST AR	** *	0.00	0.00	0.00	0.00	0.00	0.00	0.00	0.00	3,458.67	3,458.6
HOLLA BEND		0.00	0.00	0.00	0.00	690.45	409,403.00	0.00	5,175.00	5,608.58	6,299.0
OVERFLOW		0.00	0.00	0.00	0.00	13,042.89	10,407,020.50	0.00	0.00	0.00	13,042.89
WAPANOCCA		0.00	0.00	0.00	0.00	5,484.17	1,351,416.00	0.00	0.00	0.00	5,484.17
WHITE RIVER		0.00	0.00	0.00	0.00	10,145.63	5,254,645.37	413.22	22.00	148,190.97	158,749.82
TOTAL	8	360.00	486,000.00	0.00	0.00	80,596.68	61,664,366.48	413.47	5,200.00	260,622.19	341,632.34
<b>CALIFORNIA</b> BUTTE SINK		0.00	0.00	0.00	0.00	514.98	1,650,700.00	10,310.64	12,816,903.00	217.88	11,043.50
CIBOLA	(3) *	0.00	0.00	0.00	0.00	0.00	0.00	0.00	0.00	4,246.52	4,246.5
COLUSA	(0)	0.00	0.00	0.00	0.00	2,384.74	107,313.30	0.00	0.00	1,655.24	4,039.9
DELEVAN		0.00	0.00	0.00	0.00	5,796.54	2,345,739.00	0.00	175,000.00		5,796.5
DON EDWARDS SAN FRAN.		0.00	0.00	0.00	0.00	0.00	0.00	0.00	0.00	0.00	29,972.8
BAY		0.00	0.00	0.00	0.00	0.00	0.00	0.00	0.00	29,972.89	29,912.00
FSA INTEREST CA	** *	0.00	0.00	0.00	0.00	0.00	0.00	0.00	0.00	205.71	205.7
GRASSLANDS		0.00	0.00	0.00	0.00	6,442.28	9,158,896.00	70,147.47	33,599,691.00	12,098.97	88,688.72
HAVASU	(3) *	0.00	0.00	0.00	0.00	0.00	0.00	0.00	0.00	7,235.34	7,235.3
HUMBOLDT BAY		0.00	0.00	0.00	0.00	2,717.60	5,254,410.00	0.00	0.00	657.81	3,375.4
IMPERIAL	(3) *	0.00	0.00	0.00	0.00	0.00	0.00	0.00	0.00	7,958.19	7,958.19
KERN		0.00	0.00	0.00	0.00	10,543.86	579,912.00	0.00	0.00	705.31	11,249.1
LOWER KLAMATH	(4)	0.00	0.00	0.00	0.00	4,530.53	3,390,123.00	0.00	0.00	39,764.02	44,294.5
MERCED		0.00	0.00	0.00	0.00	3,803.82	2,180,000.00	0.00	0.00	1.76	3,805.58
MODOC		0.00	0.00	0.00	0.00	5,359.58	1,077,634.19	0.00	0.00	1,661.65	7,021.23
NORTH CENTRAL VALLEY		0.00	0.00	145.10	188,525.00	586.63	1,565,531.00	7,861.22	11,846,028.00	7,239.72	15,687.5
PIXLEY		0.00	0.00	0.00	0.00	0.00	0.00	0.00	0.00	6,970.16	6,970.1
SACRAMENTO		0.00	0.00	0.00	0.00	10,775.61	150,498.00	0.00	0.00	43.39	10,819.0
SACRAMENTO RIVER		0.00	0.00	0.00	0.00	126.40	145,000.00	0.00	0.00	10,689.82	10,816.2
SAN JOAQUIN RIVER		0.00	0.00	0.00	0.00	1,239.18	7,030,819.00	0.00	0.00	8,855.44	10,094.6
SAN LUIS		0.00	0.00	0.00	0.00	7,422.41	2,171,055.00	703.00	2,284,000.00	14,768.00	22,893.4
SAN PABLO BAY		0.00	0.00	0.00	0.00	248.00	243,400.00	0.00	0.00	12,941.72	13,189.72
SEAL BEACH		0.00	0.00	0.00	0.00	0.00	0.00	0.00	0.00	910.71	910.7
SONNY BONO SALTON SEA		0.00	0.00	0.00	0.00	9,342.14	294,461.80	637.00	1,089.27		37,658.8
		0.00	0.00	0.00	0.00	2,590.16		0.00		27,679.73	
SUTTER TULE LAKE		0.00	0.00	0.00	0.00	2,590.16	291,281.80	0.00	3,850.00	0.00 39,116.58	2,590.10 39,116.50
		()()()	0.001								

		F	ISCAL YEAR MBO	CF ACQUISITION	N		CUMULATIV	E TOTALS AT E	ND OF FISCAL YE	AR	
		PURCH	ASED	EASEMENT	OR LEASE		MBC	F		ALL OTHER	TOTAL
STATE AND UNIT		1 01(01)	NOLD	L/ (OLIVILITY)	OT LEAGE	PURCH	ASED	EASEMEN	T OR LEASE	ACRES	ACRES
		ACRES	COST	ACRES	COST	ACRES	COST	ACRES	COST		
CALIFORNIA TOTAL	22	0.00	0.00	145.10	188,525.00	74,424.46	37,636,774.09	95,225.83	67,556,494.27	235,596.56	405,246.85
COLORADO	22	0.00	0.00	145.10	100,323.00	7 4,424.40	31,030,774.03	35,225.05	07,550,454.27	250,550.50	403,240.6
ALAMOSA		0.00	0.00	0.00	0.00	10,904.78	2,377,463.16	0.00	24,035.90	1,121.59	12,026.3
ARAPAHO		0.00	0.00	0.00	0.00	17,771.88	4,798,286.00	0.00	35,358.66	5,499.52	23,271.40
BROWNS PARK		0.00	0.00	0.00	0.00	5,275.63	614,976.00	1,305.42	68,118.76	6,874.25	13,455.30
FSA INTEREST CO	** *	0.00	0.00	0.00	0.00	0.00	0.00	0.00	0.00	1,206.64	1,206.6
MONTE VISTA		0.00	0.00	0.00	0.00	13,950.66	2,241,750.00	0.00	0.00	883.33	14,833.99
TOTAL	4	0.00	0.00	0.00	0.00	47,902.95	10,032,475.16	1,305.42	127,513.32	15,585.33	64,793.70
CONNECTICUT STEWART B. MCKINNEY		0.00	0.00	0.00	0.00	361.24	2,263,560.00	0.00	0.00	570.90	932.14
TOTAL	1	0.00	0.00	0.00	0.00	361.24	2,263,560.00	0.00	0.00	570.90	932.14
DELAW ARE BOMBAY HOOK		0.00	0.00	0.00	0.00	15,278.48	1,621,014.44	0.00	1.00	779.28	16,057.76
FSA INTEREST DE	** *	0.00	0.00	0.00	0.00	0.00	0.00	0.00	0.00	2.60	2.60
PRIME HOOK		0.00	0.00	0.00	0.00	8,276.67	3.620.268.16	79.19	5,346.20	1,757.25	10,113.1
TOTAL	2	0.00	0.00	0.00	0.00	23,555.15	5,241,282.60	79.19	5,347.20	2,539.13	26,173.47
FLORIDA		0.00	0.00	0.00	0.00	0.540.77	440 544 07	0.00	0.00		440.050.77
ARTHUR R. MARSHALL		0.00	0.00	0.00	0.00	2,549.77	118,511.97	0.00	0.00	141,404.00	143,953.77
CALOOSAHATCHEE		0.00	0.00	0.00	0.00	0.00	0.00	0.00	0.00	40.00	40.00
CEDAR KEYS		0.00	0.00	0.00	0.00	0.00	0.00	0.00	0.00	891.15	891.15
CHASSAHOWITZKA		0.00	0.00	0.00	0.00	22,556.82	267,529.26	0.00	0.00	8,286.09	30,842.9
EGMONT KEY		0.00	0.00	0.00	0.00	0.00	0.00	0.00	0.00	328.30	328.3
FSA INTEREST FL	** *	0.00	0.00	0.00	0.00	0.00	0.00	0.00	0.00	3,057.15	3,057.15
GREAT WHITE HERON		0.00	0.00	0.00	0.00	1,326.54	906,195.00	0.00	0.00	116,356.59	117,683.13
HOBE SOUND		0.00	0.00	0.00	0.00	0.00	0.00	0.00	0.00	1,034.98	1,034.98
J. N. DING DARLING		0.00	0.00	0.00	0.00	541.98	372,370.00	0.00	0.00	5,864.81	6,406.79
LAKE WOODRUFF		0.00	0.00	0.00	0.00	18,413.39	1,340,310.75	0.00	0.00	3,145.63	21,559.02
MATLACHA PASS		0.00	0.00	0.00	0.00	0.00	0.00	0.00	0.00	538.25	538.25
MERRITT ISLAND		0.00	0.00	0.00	0.00	0.00	0.00	0.00	0.00	139,189.40	139,189.40
OKEFENOKEE	(1)	0.00	0.00	0.00	0.00	0.00	0.00	0.00	0.00	3,724.48	3,724.48
PINE ISLAND		0.00	0.00	0.00	0.00	0.00	0.00	0.00	0.00	602.24	602.24
PINELLAS		0.00	0.00	0.00	0.00	0.00	0.00	0.00	0.00	394.35	394.3
ST. MARKS		0.00	0.00	0.00	0.00	30,985.17	102,311.61	0.00	0.00	38,211.58	69,196.75
ST. VINCENT		0.00	0.00	0.00	0.00	12,358.20	2,035,000.00	0.00	0.00	131.73	12,489.93
TOTAL	16	0.00	0.00	0.00	0.00	88,731.87	5,142,228.59	0.00	0.00	463,200.73	551,932.60
GEORGIA EUFAULA	(5) *	0.00	0.00	0.00	0.00	0.00	0.00	0.00	0.00	3,231.00	3,231.00
FSA INTEREST GA	** *	0.00	0.00	0.00	0.00	0.00	0.00	0.00	0.00	4,940.33	4,940.33
HARRIS NECK		0.00	0.00	0.00	0.00	0.00	0.00	0.00	0.00	2,823.92	2,823.92
OKEFENOKEE	(6) *	0.00	0.00	0.00	0.00	345,208.94	867,318.12	0.00	0.00		398,183.90
PIEDMONT	(0)	0.00	0.00	0.00	0.00	473.97	44,000.00	0.00	0.00	52,974.96	34,966.98
	(7)						· ·			34,493.01	
SAVANNAH	(7)	0.00	0.00	0.00	0.00	8,027.84	1,705,352.40	0.00	0.00	6,135.64	14,163.48
WASSAW		0.00	0.00	0.00	0.00	0.00	0.00	0.00	0.00	10,053.30	10,053.30
WOLF ISLAND TOTAL	5	0.00	0.00	0.00	0.00	4,587.82 358,298.57	120,813.52 2,737,484.04	0.00	0.00	538.00 115,190.16	5,125.82 473,488.73
IDAHO			0.00	0.00	3.30	,	,	5.30	5.30	2, 231.3	
BEAR LAKE		0.00	0.00	0.00	0.00	626.57	212,279.30	0.00	1.00	17,459.01	18,085.58
CAMAS		0.00	1.00	0.00	0.00	10,439.87	202,701.84	0.00	0.00	138.47	10,578.3
DEER FLAT	(4)	0.00	0.00	0.00	0.00	242.89	26,415.50	0.00	0.00	10,304.68	10,547.5
FSA INTEREST ID	** *	0.00	0.00	0.00	0.00	0.00	0.00	0.00	0.00	1,110.60	1,110.6
GRAYS LAKE		0.00	0.00	0.00	0.00	4,069.78	1,843,000.00	32.49	4,518.30	16,022.81	20,125.0

		F	ISCAL YEAR MBC	F ACQUISITION			CUMULATIVE	TOTALS AT E	ND OF FISCAL YE	AR	
		PURCHA	ASED.	EASEMENT	OPIEASE		MBCF	=		ALL OTHER	TOTAL
STATE AND UNIT		PURCHA	49ED	EASEMENT	OR LEASE -	PURCHA	ASED	EASEMEN	T OR LEASE	ACRES	ACRES
		ACRES	COST	ACRES	COST	ACRES	COST	ACRES	COST		
IDAHO											
KOOTENAI	5	0.00	0.00	0.00	0.00	2,774.15 18,153.26	708,100.00	0.00 32.49	0.00 4,519.30	0.14 45,035.71	2,774.29
TOTAL ILLINOIS	3	0.00	1.00	0.00	0.00	10, 133.20	2,992,490.04	32.49	4,319.30	45,055.71	63,221.46
CHAUTAUQUA		0.00	0.00	0.00	0.00	44.54	2,525.38	34.99	0.00	6,401.03	6,480.56
CRAB ORCHARD		0.00	0.00	0.00	0.00	0.00	0.00	0.00	0.00	43,909.42	43,909.42
FSA INTEREST IL	** *	0.00	0.00	0.00	0.00	0.00	0.00	0.00	0.00	335.40	335.40
GREAT RIVER	(8)	0.00	0.00	0.00	0.00	1,559.87	353,202.72	0.00	0.00	5,550.76	7,110.63
MEREDOSIA		0.00	0.00	0.00	0.00	0.00	0.00	0.00	0.00	3,400.80	3,400.80
MIDDLE MISSISSIPPI RIVER	(8)	0.00	0.00	0.00	0.00	0.00	0.00	0.00	0.00	3,141.50	3,141.50
PORT LOUISA	(19)	0.00	0.00	0.00	0.00	0.00	0.00	0.00	0.00	1,470.89	1,470.89
TWO RIVERS	(8)	0.00	0.00	0.00	0.00	796.17	346.943.75	0.00	0.00	,	8,033.20
TOTAL	7	0.00	0.00	0.00	0.00	2,400.58	702,671.85	34.99	0.00	7,237.03 71,446.83	73,882.40
INDIANA											<u> </u>
FSA INTEREST IN	** *	0.00	0.00	0.00	0.00	0.00	0.00	0.00	0.00	219.03	219.03
MUSCATATUCK	1	0.00	0.00	0.00	0.00	7,713.53 7,713.53	3,582,837.72	0.00	0.00	88.69 307.72	7,802.22
TOTAL IOW A	!	0.00	0.00	0.00	0.00	7,713.53	3,582,837.72	0.00	0.00	307.72	8,021.25
DESOTO	(10)	0.00	0.00	0.00	0.00	3,444.79	639,117.53	0.00	0.00	57.98	3,502.77
PORT LOUISA	(11) *	0.00	0.00	0.00	0.00	47.50	16,000.00	0.00	0.00	22,575.88	22,623.38
UNION SLOUGH		0.00	0.00	0.00	0.00	2,845.24	210,406.69	70.70	608.00	0.00	2,915.94
TOTAL	2	0.00	0.00	0.00	0.00	6,337.53	865,524.22	70.70	608.00	22,633.86	29,042.09
KANSAS FLINT HILLS		0.00	0.00	0.00	0.00	0.00	0.00	0.00	0.00	40,400,00	18,463.36
	** *	i			i	i	i	į		18,463.36	•
FSA INTEREST KS		0.00	0.00	0.00	0.00	0.00	0.00	0.00	0.00	116.50	116.50
KIRWIN		0.00	0.00	0.00	0.00	0.00	0.00	0.00	0.00	10,778.00	10,778.00
QUIVIRA TOTAL	3	0.00	0.00	0.00	0.00	21,820.10 21,820.10	2,059,238.00	0.00	0.00	199.20 29,557.06	22,019.30 51,377.16
KENTUCKY	-	0.00	0.00	0.00	0.00	21,020110	2,000,200.00	0.00	0.00	20,007.00	31,377.10
REELFOOT	(14)	0.00	0.00	0.00	0.00	2,039.64	418,450.15	0.00	0.00	0.00	2,039.64
TOTAL LOUISIANA	1	0.00	0.00	0.00	0.00	2,039.64	418,450.15	0.00	0.00	0.00	2,039.64
BAYOU COCODRIE		0.00	0.00	0.00	0.00	3,363.60	2,016,578.00	0.00	0.00	9,804.91	13,168.51
BLACK BAYOU LAKE		88.60	150,000.00	0.00	0.00	88.60	150,000.00	0.00	0.00	4,433.71	4,522.31
CAMERON PRAIRIE		0.00	0.00	0.00	0.00	9,621.30	5,090,650.00	0.00	0.00	14,926.73	24,548.03
CAT ISLAND		160.00	321,000.00	0.00	0.00	792.00	821,000.00	0.00	0.00	8,832.91	9,624.91
CATAHOULA		0.00	0.00	0.00	0.00	14,789.86	2,130,082.25	0.00	0.00	10,119.75	24,909.61
D'ARBONNE		0.00	0.00	0.00	0.00	0.00	0.00	0.00	0.00	17,419.63	17,419.63
DELTA		0.00	0.00	0.00	0.00	34,462.73	233,324.17	0.00	0.00		48,799.10
FSA INTEREST LA	** *						·			14,336.37	
		0.00	0.00	0.00	0.00	0.00	0.00	0.00	0.00	11,310.34	11,310.34
GRAND COTE		0.00	0.00	0.00	0.00	0.00	479,173.00	0.00	0.00	6,077.00	6,077.00
LACASSINE		0.00	0.00	0.00	12,800.00	9,886.29	999,156.43	652.51	211,900.00	23,839.97	34,378.77
LAKE OPHELIA		0.00	0.00	0.00	0.00	3,064.90	1,451,930.00	0.00	0.00	14,496.56	17,561.46
MANDALAY		0.00	0.00	0.00	0.00	0.00	0.00	0.00	0.00	4,619.00	4,619.00
RED RIVER		0.00	0.00	0.00	0.00	1,697.43	1,240,000.00	0.00	0.00	7,126.56	8,823.99
SABINE		0.00	0.00	0.00	0.00	566.66	14,000.51	0.00	0.00	125,223.42	125,790.08
TENSAS RIVER		1,080.22	865,000.00	0.00	0.00	1,260.75	1,014,991.00	0.00	0.00	69,933.02	71,193.77
UPPER OUACHITA		0.00	0.00	0.00	64,335.00	42,183.58	21,132,902.00	3,234.61	976,105.00	647.30	46,065.49
TOTAL	15	1,328.82	1,336,000.00	0.00	77,135.00	121,777.70	36,773,787.36	3,887.12	1,188,005.00	343,147.18	468,812.00
MAINE AROOSTOOK		0.00	0.00	0.00	0.00	0.00	0.00	0.00	0.00	5,252.25	5,252.25
CROSS ISLAND	Ì	0.00	0.00	0.00	0.00	0.00	0.00	0.00	0.00	1,703.10	1,703.10
FRANKLIN ISLAND		0.00	0.00	0.00	0.00	0.00	0.00	0.00	0.00	11.94	11.94

STATE AND UNIT		BUBOU									
MAINE		PURCH	ASED	FASEMENT	Γ OR LEASE		MBCI	=		ALL OTHER	TOTAL
		TOROTE	AOLD	LAGEMEN	ON LEAGE	PURCH	ASED	EASEMEN <sup>3</sup>	T OR LEASE	ACRES	ACRES
		ACRES	COST	ACRES	COST	ACRES	COST	ACRES	COST		
	** *	0.00	0.00	0.00	0.00	0.00	0.00	0.00	0.00	200.00	622.08
FSA INTEREST ME	ł	0.00	0.00	0.00		0.00	i		0.00	622.08	
LAKE UMBAGOG	(36) *	0.00	0.00	0.00	0.00	2,585.87	962,119.70	0.00	0.00	3,059.38	5,645.25
MOOSEHORN		0.00	0.00	0.00	0.00	19,782.52	2,051,582.19	0.00	0.00	9,092.14	28,874.66
PETIT MANAN		0.00	0.00	0.00	0.00	1,472.30	350,000.00	0.00	0.00	4,401.30	5,873.60
POND ISLAND		0.00	0.00	0.00	0.00	0.00	0.00	0.00	0.00	10.00	10.00
RACHEL CARSON		0.00	0.00	0.00	0.00	2,869.68	1,539,346.75	3.60	3,100.01	2,452.12	5,325.40
SEAL ISLAND		0.00	0.00	0.00	0.00	0.00	0.00	0.00	0.00	65.00	65.00
SUNKHAZE MEADOWS TOTAL	9	0.00	0.00	0.00	0.00	951.00 27,661.37	141,000.00 5,044,048.64	0.00 3.60	0.00 3,100.01	10,265.71 36,935.02	11,216.71 64,599.99
MARYLAND	•		0.00	0.00			5,5 1 1,5 1515 1		5,700.01		0-1,000.00
BLACKWATER	ļ	0.00	0.00	0.00	0.00	19,455.97	10,300,840.86	0.00	0.00	6,229.53	25,685.50
CHINCOTEAGUE	(16) *	0.00	0.00	0.00	0.00	417.81	13,780.42	0.00	0.00	0.00	417.81
EASTERN NECK		0.00	0.00	0.00	0.00	2,286.27	1,606,145.09	0.00	0.00	0.00	2,286.27
FSA INTEREST MD	** *	0.00	0.00	0.00	0.00	0.00	0.00	0.00	0.00	67.94	67.94
MARTIN	(16)	0.00	0.00	0.00	0.00	1,853.57	61,027.00	0.00	0.00	2,569.86	4,423.43
PATUXENT		0.00	0.00	0.00	0.00	431.93	7,667.57	0.00	0.00	12,409.27	12,841.20
SUSQUEHANNA		0.00	0.00	0.00	0.00	0.00	0.00	0.00	0.00	3.79	3.79
TOTAL	5	0.00	0.00	0.00	0.00	24,445.55	11,989,460.94	0.00	0.00	21,280.39	45,725.94
MASSACHUSETTS ASSABET RIVER		0.00	0.00	0.00	0.00	0.00	0.00	0.00	0.00	2,229.20	2,229.20
GREAT MEADOWS		0.00	0.00	0.00	0.00	2,911.04	2,209,918.90	0.00	0.00	938.77	3,849.81
MONOMOY		0.00	0.00	0.00	0.00	7,435.46	18,339.00	0.00	0.00	168.54	7,604.00
NANTUCKET		0.00	0.00	0.00	0.00	0.00	0.00	0.00	0.00	24.00	24.00
NOMANS LAND ISLAND		0.00	0.00	0.00	0.00	0.00	0.00	0.00	0.00	628.00	628.00
OXBOW		0.00	0.00	0.00	0.00	0.00	0.00	0.00	0.00	1,677.02	1,677.02
PARKER RIVER		0.00	0.00	0.00	0.00	4,617.79	107,740.84	0.00	0.00	34.72	4,652.51
SILVIO O. CONTE	(42) *	0.00	0.00	0.00	0.00	0.00	0.00	0.00	0.00	238.43	238.43
THACHER ISLAND		0.00	0.00	0.00	0.00	0.00	0.00	0.00	0.00	22.00	22.00
TOTAL	8	0.00	0.00	0.00	0.00	14,964.29	2,335,998.74	0.00	0.00	5,960.68	20,924.97
MICHIGAN DETROIT RIVER		0.00	0.00	0.00	0.00	252.03	1,600,000.00	0.00	0.00	3,958.93	4,210.96
FSA INTEREST MI	** *	0.00	0.00	0.00	0.00	0.00	0.00	0.00	0.00	94.00	94.00
MICHIGAN ISLANDS		0.00	0.00	0.00	0.00	0.00	0.00	0.00	0.00	597.39	597.39
SENEY		0.00	0.00	0.00	0.00	44,201.80	127,726.66	0.00	0.00	51,043.01	95,244.81
SHIAWASSEE		0.00	0.00	0.00	0.00	8,376.46	1,401,015.67	0.00	0.00	986.29	9,362.75
TOTAL	4	0.00	0.00	0.00	0.00	52,830.29	3,128,742.33	0.00	0.00	56,679.62	109,509.91
MINNESOTA AGASSIZ		0.00	0.00	0.00	0.00	700.11	40,226.04	0.00	0.00	60.800.82	61,500.93
BIG STONE	İ	0.00	0.00	0.00	0.00	0.00	0.00	0.00	0.00	11,585.42	11,585.42
FSA INTEREST MN	** *	0.00	0.00	0.00	0.00	0.00	0.00	0.00	0.00	3,326.80	3,326.80
GLACIAL RIDGE		0.00	0.00	0.00	0.00	0.00	0.00	0.00	0.00	2,360.02	2,360.02
HAMDEN SLOUGH		0.00	0.00	0.00	0.00	3,073.10	1,832,872.00	0.00	0.00	136.75	3,209.85
RICE LAKE		0.00	0.00	0.00	0.00	6,435.60	197,329.77	0.00	0.00	10,036.68	16,472.28
RYDELL		0.00	0.00	0.00	0.00	0.00	0.00	0.00	0.00	2,070.00	2,070.00
SHERBURNE		0.00	0.00	0.00	0.00	29,556.90	3,273,341.05	0.00	0.00	120.94	29,677.84
TAMARAC		0.00	0.00	0.00	0.00	35,151.38	612,159.93	0.00	0.00	40.00	35,191.38
TOTAL	8	0.00	0.00	0.00	0.00	74,917.09	5,955,928.79	0.00	0.00	90,477.43	165,394.52
MISSISSIPPI COLDWATER RIVER		0.00	0.00	0.00	0.00	2,374.10	1,430,450.00	0.00	0.00	94.26	2,468.36
DAHOMEY	Ì	0.00	0.00	0.00	2,600.00	0.00	0.00	260.00	7,800.00	8,906.80	9,166.80

		ļ	FISCAL YEAR MBO	CF ACQUISITIO	N		CUMULATIVI	E TOTALS AT E	END OF FISCAL YE	AR	
		PURCH	IASED	FASEMEN <sup>3</sup>	T OR LEASE		MBCI	=		ALL OTHER	TOTAL
STATE AND UNIT		TOROI	IAOLD	LAOLWLIN	I OK LLAGE	PURCH	ASED	EASEMEN	T OR LEASE	ACRES	ACRES
		ACRES	COST	ACRES	COST	ACRES	COST	ACRES	COST		
MISSISSIPPI FSA INTEREST MS	** *	0.00	0.00	0.00	0.00	0.00	0.00	0.00	0.00	40,000.74	18,698.71
HILLSIDE		0.00	0.00	0.00	0.00	3,644.02	2,877,600.00	0.00		18,698.71	19,051.39
						,	, ,			15,407.37	•
MATHEWS BRAKE		0.00	0.00	0.00	0.00	2,406.07	1,691,446.00	0.00		8.64	2,414.71
MORGAN BRAKE		0.00	0.00	0.00	0.00	7,241.28	4,517,482.20	0.00		131.83	7,373.11
NOXUBEE		0.00	0.00	0.00	0.00	1,427.14	145,414.05	0.00		45,725.15	47,152.29
PANTHER SWAMP		0.00	0.00	0.00	16,032.00	27,556.19	14,990,723.00	640.00	140,742.00	7,765.06	35,961.25
ST. CATHERINE CREEK		0.00	0.00	0.00	12,552.50	24,429.29	12,925,167.00	502.10	52,238.52	0.00	24,931.39
TALLAHATCHIE		0.00	0.00	0.00	0.00	2,324.14	1,361,000.00	0.00	0.00	470.00	2,794.14
YAZOO	40	0.00	0.00	0.00	0.00	12,940.43	2,692,503.78	0.00	0.00	2.21	12,942.64
MISSOURI	10	0.00	0.00	0.00	31,184.50	84,342.66	42,631,786.03	1,402.10	200,780.52	97,210.03	182,954.79
CLARENCE CANNON	ļ	0.00	0.00	0.00	0.00	3,736.04	1,163,649.25	0.00		13.94	3,749.98
FSA INTEREST MO	** *	0.00	0.00	0.00	0.00	0.00	0.00	0.00		1,784.68	1,784.68
GREAT RIVER	(11) *	0.00	0.00	0.00	0.00	1,119.78	460,000.00	0.00	0.00	988.65	2,108.43
MIDDLE MISSISSIPPI RIVER	(11) *	0.00	0.00	0.00	0.00	0.00	0.00	0.00	0.00	1,704.17	1,704.17
MINGO		0.00	0.00	0.00	0.00	21,535.95	298,615.82	11.86	27.00	113.24	21,661.05
SQUAW CREEK		0.00	0.00	0.00	0.00	801.32	38,275.46	1.00	0.00	6,612.57	7,414.89
SWAN LAKE		0.00	0.00	0.00	0.00	5,379.32	355,193.19	0.00	0.00	6,113.65	11,492.97
TWO RIVERS	(11) *	0.00	0.00	0.00	0.00	0.00	0.00	0.00		232.00	232.00
TOTAL	4	0.00	0.00	0.00	0.00	32,572.41	2,315,733.72	12.86	27.00	17,562.90	50,148.17
MONTANA BENTON LAKE		0.00	0.00	0.00	0.00	147.64	5,315.00	68.69	8,763.00	12,243.11	12,459.44
BLACK COULEE		0.00	0.00	0.00	0.00	0.00	0.00	0.00	0.00	1,308.88	1,308.88
BOWDOIN		0.00	0.00	0.00	0.00	0.00	0.00	0.00	0.00	15,551.97	15,551.97
CHARLES M. RUSSELL		0.00	0.00	0.00	0.00	0.00	0.00	0.00	0.00	915,264.22	915,264.22
CREEDMAN COULEE		0.00	0.00	0.00	0.00	0.00	0.00	0.00	0.00	2,728.00	2,728.00
FSA INTEREST MT	** *	0.00	0.00	0.00	0.00	0.00	0.00	0.00	0.00	1,750.62	1,750.62
HAILSTONE		0.00	0.00	0.00	0.00	0.00	0.00	0.00	0.00	920.00	920.00
HALFBREED LAKE		0.00	0.00	0.00	0.00	3,279.02	291,000.00	1,039.22	24,378.20	0.00	4,318.24
HEWITT LAKE		0.00	0.00	0.00	0.00	0.00	0.00	0.00	·	1,360.92	1,360.92
LAKE MASON		0.00	0.00	0.00	0.00	4,100.45	0.00	0.00		12,714.07	16,814.52
LAKE THIBADEAU		0.00	0.00	0.00	0.00	0.00	0.00	0.00		3,868.48	3,868.48
LAMESTEER		0.00	0.00	0.00	0.00	0.00	0.00	0.00		800.00	800.00
LEE METCALF		0.00	0.00	0.00	0.00	2,696.29	799,680.00	0.00			2,792.52
							·			96.23	
LOST TRAIL		0.00	0.00	0.00	174.16	4,693.20	1,728,205.00	1,029.04	·	3,112.00	8,834.24
MEDICINE LAKE		0.00	0.00	0.00	0.00	2,513.26	25,460.00	0.00		29,020.45	31,533.71
RED ROCK LAKES		0.00	0.00	0.00	0.00	1,024.75	70,109.00	0.00		64,785.50	65,810.25
SWAN RIVER		0.00	0.00	0.00	0.00	1,568.81	901,645.00	0.00		0.00	1,568.81
UL BEND		0.00	0.00	0.00	0.00	9,688.19	577,280.00	0.00		46,361.37	56,049.56
WAR HORSE TOTAL	18	0.00	0.00	0.00	0.00 174.16	0.00 29,711.61	0.00 4,398,694.00	0.00 2,136.95		3,392.87 1,115,278.69	3,392.87 1,147,127.25
NEBRASKA CRESCENT LAKE	.5	0.00	0.00	0.00	0.00	3,160.00	31,048.00	31.49	·		45,995.35
DESOTO	(10) *	0.00	0.00	0.00	0.00	3,660.32	591,507.20	0.00		42,803.86	45,995.35
FSA INTEREST NE	(19) *						·			663.88	
		0.00	0.00	0.00	0.00	0.00	0.00	0.00		2,328.92	2,328.92
VALENTINE TOTAL	2	0.00	0.00	0.00	0.00	5,078.34 11,898.66	62,747.00 685,302.20	0.00 31.49		68,019.75 113,816.41	73,098.09 125,746.56
NEVADA			3.30	5.30		<u> </u>			,		- / 5.00
ANAHO ISLAND		0.00	0.00	0.00	0.00	0.00	0.00	0.00	0.00	247.73	247.73

		F	FISCAL YEAR MBC	F ACQUISITION	١		CUMULATIV	E TOTALS AT E	END OF FISCAL YE	AR	
		PURCH	ASED	EASEMENT	OR LEASE		MBC	F		ALL OTHER	TOTAL
STATE AND UNIT		1 01(01)	AOLD	LACLWEIT	ON LEAGE	PURCH	ASED	EASEMEN	T OR LEASE	ACRES	ACRES
		ACRES	COST	ACRES	COST	ACRES	COST	ACRES	COST		
NEVADA		0.00	0.00	0.00	0.00	202.00	5,000,00	0.00	050.00		4.045.004.0
DESERT		0.00	0.00	0.00	0.00	320.00	5,600.00	0.00		1,615,001.39	1,615,321.3
FALLON		0.00	0.00	0.00	0.00	0.00	0.00	0.00	0.00	17,901.94	17,901.9
PAHRANAGAT		0.00	0.00	0.00	0.00	3,915.60	500,000.00	0.75	0.00	1,466.39	5,382.7
RUBY LAKE		0.00	0.00	0.00	0.00	29,945.73	208,437.25	0.00	0.00	9,340.37	39,286.1
SHELDON	(4)	0.00	0.00	0.00	0.00	23,143.67	2,002.00	0.00	0.00	549,732.48	572,876.1
STILLWATER		0.00	0.00	0.00	0.00	0.00	0.00	0.00	0.00	87,305.78	87,305.7
TOTAL	7	0.00	0.00	0.00	0.00	57,325.00	716,039.25	0.75	250.00	2,280,996.08	2,338,321.8
NEW HAMPSHIRE LAKE UMBAGOG	(37)	0.00	0.00	0.00	0.00	5,357.59	2,128,275.00	0.00	0.00	7,815.90	13,173.4
SILVIO O. CONTE	(43) *	0.00	0.00	0.00	0.00	975.53	540,220.00	0.00	0.00	4,360.80	5,336.3
TOTAL	1	0.00	0.00	0.00	0.00	6,333.12	2,668,495.00	0.00	0.00	12,176.70	18,509.8
NEW JERSEY CAPE MAY		11.00	11,000.00	0.00	0.00	4,499.33	4,980,520.00	0.00	0.00	6,649.17	11,148.5
EDWIN B. FORSYTHE		69.16	123,000.00	0.00	0.00	39,521.30	16,681,290.97	0.00	1,300.00	6,968.20	46,489.5
GREAT SWAMP		0.00	0.00	0.00	0.00	2,808.67	3,577,691.05	27.02	1,800,000.00	4,821.76	7,657.4
SUPAWNA MEADOWS		0.00	0.00	0.00	0.00	2,526.83	968,744.00	0.00	0.00	488.92	3,015.7
WALLKILL RIVER	(39) *	0.00	0.00	0.00	0.00	1,304.73	2,745,912.50	0.00	0.00	3,654.40	4,959.1
TOTAL	4	80.16	134,000.00	0.00	0.00	50,660.86	28,954,158.52	27.02	1,801,300.00	22,582.45	73,270.3
NEW MEXICO BITTER LAKE		0.00	0.00	0.00	0.00	10,753.66	52,304.00	0.00	0.00	13,854.98	24,608.6
BOSQUE DEL APACHE		0.00	0.00	0.00	0.00	56,850.31	125,311.00	0.00		340.79	57,191.1
LAS VEGAS		0.00	0.00	0.00	0.00	8,672.08	2,121,150.00	0.00	0.00	0.00	8,672.0
MAXWELL		0.00	0.00	0.00	0.00	2,791.69	423,370.79	0.00	0.00	906.90	3,698.5
TOTAL	4	0.00	0.00	0.00	0.00	79,067.74	2,722,135.79	0.00		15,102.67	94,170.4
NEW YORK AMAGANSETT		0.00	0.00	0.00	0.00	0.00	0.00	0.00	0.00	35.84	35.8
CONSCIENCE POINT		0.00	0.00	0.00	0.00	0.00	0.00	0.00		60.40	60.4
ELIZABETH A. MORTON		0.00	0.00	0.00	0.00	0.00	0.00	0.00	0.00	187.19	187.1
FSA INTEREST NY	** *	0.00	0.00	0.00	0.00	0.00	0.00	0.00			2,714.1
										2,714.10	
IROQUOIS		0.00	0.00	0.00	0.00	10,757.81	1,279,615.46	0.00	0.00	70.25	10,828.0
MONTEZUMA		0.00	0.00	0.00	0.00	7,510.72	2,014,906.56	0.00	0.00	1,051.90	8,562.6
OYSTER BAY		0.00	0.00	0.00	0.00	0.00	0.00	0.00	0.00	3,204.08	3,204.0
SEATUCK		0.00	0.00	0.00	0.00	0.00	0.00	0.00	0.00	209.23	209.2
SHAWANGUNK GRASSLANDS		0.00	0.00	0.00	0.00	0.00	0.00	0.00	0.00	566.53	566.5
TARGET ROCK		0.00	0.00	0.00	0.00	0.00	0.00	0.00	0.00	80.09	80.0
WALLKILL RIVER	(40)	0.00	0.00	0.00	0.00	0.00	0.00	0.00	0.00	147.09	147.0
WERTHEIM		0.00	0.00	0.00	0.00	188.70	193,217.80	0.00		2,382.88	2,571.5
TOTAL	11	0.00	0.00	0.00	0.00	18,457.23	3,487,739.82	0.00	0.00	10,709.58	29,166.8
NORTH CAROLINA CEDAR ISLAND		0.00	0.00	0.00	0.00	12,484.77	347,171.21	0.00	0.00	1,997.55	14,482.3
CURRITUCK		0.00	0.00	0.00	0.00	3,763.79	8,689,434.00	225.76	120,000.00	4,324.09	8,313.6
FSA INTEREST NC	** *	0.00	0.00	0.00	0.00	0.00	0.00	0.00	0.00	6,621.05	6,621.0
GREAT DISMAL SWAMP	(16)	0.00	0.00	0.00	0.00	1,297.90	1,112,180.00	0.00	0.00	24,811.80	26,109.7
MACKAY ISLAND	(16)	0.00	0.00	0.00	0.00	6,348.15	953,306.95	0.00	0.00	998.08	7,346.2
MATTAMUSKEET	, ,	0.00	0.00	0.00	0.00	252.04	1,285.35	0.00		49,928.14	50,180.1
PEA ISLAND		0.00	0.00	0.00	0.00	5,787.97	40,401.86	0.00	0.00	46.23	5,834.2
PEE DEE		0.00	0.00	0.00	0.00	8,438.94	2,561,851.76	0.00		0.00	8,438.9
POCOSIN LAKES		0.00	0.00	0.00	0.00	12,350.35	1,682,157.99	0.00			110,106.6
										97,756.29	
ROANOKE RIVER		0.00	0.00	0.00	0.00	16,192.43	8,338,258.00	0.00		4,870.00	21,062.4
SWANQUARTER TOTAL	10	0.00	0.00	0.00	0.00	15,492.76 82,409.10	60,920.93 23,786,968.05	0.00 225.76	0.00 120,000.00	918.33 192,271.56	16,411.0 274,906.4

	1	FISCAL YEAR MB	CF ACQUISITIO	N		CUMULATIV	E TOTALS AT E	END OF FISCAL YE	AR	
	PURCH	HASED	EASEMEN <sup>-</sup>	T OR LEASE		MBC	F		ALL OTHER	TOTAL
STATE AND UNIT					PURCH			IT OR LEASE	ACRES	ACRES
NORTH DAKOTA	ACRES	COST	ACRES	COST	ACRES	COST	ACRES	COST		
APPERT LAKE	0.00	0.00	0.00	0.00	0.00	0.00	0.00	0.00	907.75	907.75
ARDOCH	0.00	0.00	0.00	0.00	288.13	2,739.00	0.00	0.00	2,408.00	2,696.13
ARROWWOOD	0.00	0.00	0.00	0.00	2,097.51	46,906.58	0.00	0.00	13,845.35	15,942.86
AUDUBON	0.00	0.00	0.00	0.00	0.00	0.00	0.00	0.00	14,739.19	14,739.19
BONE HILL	0.00	0.00	0.00	0.00	0.00	0.00	0.00	0.00	640.00	640.00
BRUMBA	0.00	0.00	0.00	0.00	0.00	0.00	0.00	0.00	1,977.48	1,977.48
BUFFALO LAKE	0.00	0.00	0.00	0.00	0.00	0.00	0.00	0.00	1,563.72	1,563.72
CAMP LAKE	0.00	0.00	0.00	0.00	0.00	0.00	0.00	0.00	584.70	584.70
CANFIELD LAKE	0.00	0.00	0.00	0.00	3.10	100.00	0.00	0.00	310.13	313.23
CHASE LAKE	0.00	0.00	0.00	0.00	4,449.47	25,611.00	0.00	0.00	0.00	4,449.47
COTTONWOOD LAKE	0.00	0.00	0.00	0.00	0.00	0.00	0.00	0.00	1,013.47	1,013.47
DAKOTA LAKE	0.00	0.00	0.00	0.00	0.00	0.00	0.00	0.00	2,799.78	2,799.78
DES LACS	0.00	0.00	0.00	0.00	631.63	6,893.60	2.70	0.00	18,912.81	19,547.14
FLORENCE LAKE	0.00	0.00	0.00	0.00	1,468.40	31,485.00	0.00	0.00	419.80	1,888.20
FSA INTEREST ND **	* 0.00	0.00	0.00	0.00	0.00	0.00	0.00		6,936.40	6,936.40
HALF-WAY LAKE	0.00	0.00	0.00	0.00	0.00	0.00	160.00	0.00	0.00	160.00
HIDDENWOOD	0.00	0.00	0.00	0.00	0.00	0.00	568.35	0.00	0.00	568.35
HOBART LAKE	0.00	0.00	0.00	0.00	236.49	5,165.00	0.00		1,840.61	2,077.10
HUTCHINSON LAKE	0.00	0.00	0.00	0.00	0.00	0.00	0.00		478.90	478.90
J. CLARK SALYER	1.29	1.00	0.00	0.00	21,649.95	306,353.60	50.52		37,675.93	59,376.40
JOHNSON LAKE	0.00	0.00	0.00	0.00	0.00	0.00	0.00		2,007.91	2,007.91
KELLYS SLOUGH	0.00	0.00	0.00	0.00	0.00	0.00	0.00		1,269.50	1,269.50
LAKE ALICE	0.00	0.00	0.00	0.00	8,027.86	2,067,184.00	8.00		,	12,095.54
LAKE GEORGE	0.00	0.00	0.00	0.00	0.00	0.00	0.00		4,059.68	3,118.81
LAKE ILO	0.00	0.00	0.00	0.00	3,178.30	78,582.98	0.00		3,118.81	4,033.12
LAKE NETTIE	0.00	0.00	0.00	0.00		,	0.00		854.82	
	0.00	0.00		0.00	2,420.60	148,245.00			634.30	3,054.90
LAKE OTIS			0.00		0.00	0.00	0.00		320.00	320.00
LAKE PATRICIA	0.00	0.00	0.00	0.00	0.00	0.00	0.00		800.23	800.23
LAKE ZAHL	0.00	0.00	0.00	0.00	3,178.98	53,275.00	0.00		644.21	3,823.19
LAMBS LAKE	0.00	0.00	0.00	0.00	0.00	0.00	0.00		1,206.67	1,206.67
LITTLE GOOSE	0.00	0.00	0.00	0.00	0.00	0.00	0.00		288.41	288.41
LONG LAKE	0.00	0.00	0.00	0.00	12,578.82	77,180.00	217.35		9,702.33	22,498.50
LORDS LAKE	0.00	0.00	0.00	0.00	0.00	0.00	0.00		1,915.29	1,915.29
LOST LAKE	0.00	0.00	0.00	0.00	0.00	0.00	0.00		960.21	960.21
LOSTWOOD	0.00	0.00	0.00	0.00	3,148.01	24,553.00	0.00		23,755.98	26,903.99
MAPLE RIVER	0.00	0.00	0.00	0.00	0.00	0.00	0.00		712.00	712.00
MCLEAN	0.00	0.00	0.00	0.00	344.00	12,516.00	0.00		416.00	760.00
PLEASANT LAKE	0.00	0.00	0.00	0.00	0.00	0.00	0.00		897.80	897.80
PRETTY ROCK	0.00	0.00	0.00	0.00	0.00	0.00	0.00		800.00	800.00
RABB LAKE	0.00	0.00	0.00	0.00	0.00	0.00	0.00		260.80	260.80
ROCK LAKE	0.00	0.00	0.00	0.00	0.00	0.00	0.00	0.00	5,505.96	5,505.96
ROSE LAKE	0.00	0.00	0.00	0.00	0.00	0.00	0.00	0.00	836.30	836.30
SCHOOL SECTION LAKE	0.00	0.00	0.00	0.00	0.00	0.00	0.00	0.00	297.30	297.30
SHELL LAKE	0.00	0.00	0.00	0.00	710.20	17,902.00	0.00	0.00	1,124.90	1,835.10
SHEYENNE LAKE	0.00	0.00	0.00	0.00	0.00	0.00	0.00	0.00	797.30	797.30
SIBLEY LAKE	0.00	0.00	0.00	0.00	0.00	0.00	0.00	0.00	1,077.40	1,077.40

		F	FISCAL YEAR MBO	CF ACQUISITION	١		CUMULATIV	E TOTALS AT E	END OF FISCAL YE	AR	
		PURCH	IASED	EASEMENT	ORIFASE		MBC	F		ALL OTHER	TOTAL
STATE AND UNIT		TORON	AOLD	LAGLIVILITI	ON LEAGE	PURCH	ASED	EASEMEN	T OR LEASE	ACRES	ACRES
		ACRES	COST	ACRES	COST	ACRES	COST	ACRES	COST		
NORTH DAKOTA SILVER LAKE		0.00	0.00	0.00	0.00	0.00	0.00	0.00	0.00	3,347.64	3,347.64
SLADE		0.00	0.00	0.00	0.00	0.00	0.00	0.00	0.00	3,000.20	3,000.20
SNYDER LAKE		0.00	0.00	0.00	0.00	0.00	0.00	0.00	0.00	1,550.18	1,550.18
SPRINGWATER		0.00	0.00	0.00	0.00	0.00	0.00	0.00	0.00	640.00	640.00
STEWART LAKE		0.00	0.00	0.00	0.00	0.00	0.00	0.00	0.00	2,230.40	2,230.40
STONEY SLOUGH		0.00	0.00	0.00	0.00	0.00	0.00	0.00	0.00	880.00	880.00
STORM LAKE		0.00	0.00	0.00	0.00	0.00	0.00	0.00	0.00	685.90	685.90
STUMP LAKE		0.00	0.00	0.00	0.00	0.00	0.00	0.00	0.00	27.39	27.39
SUNBURST LAKE		0.00	0.00	0.00	0.00	0.00	0.00	0.00	0.00	327.51	327.51
TEWAUKON		0.00	0.00	0.00	0.00	6,510.23	460,122.00	0.00	0.00	1,853.39	8,363.62
TOMAHAWK		0.00	0.00	0.00	0.00	0.00	0.00	0.00	0.00	440.00	440.00
UPPER SOURIS		0.00	0.00	0.00	0.00	2,900.81	41,220.00	0.00	0.00	29,401.44	32,302.25
WHITE LAKE		0.00	0.00	0.00	0.00	1,040.00	28,800.00	0.00	0.00	0.00	1,040.00
WILD RICE LAKE		0.00	0.00	0.00	0.00	0.00	0.00	0.00	0.00	778.80	778.80
WILLOW LAKE		0.00	0.00	0.00	0.00	0.00	0.00	0.00	0.00	2,620.38	2,620.38
WINTERING RIVER		0.00	0.00	0.00	0.00	0.00	0.00	0.00	0.00	239.26	239.26
WOOD LAKE		0.00	0.00	0.00	0.00	0.00	0.00	0.00	0.00	280.00	280.00
TOTAL	62	1.29	1.00	0.00	0.00	74,862.49	3,434,833.76	1,006.92	10.00	219,620.62	295,490.03
OHIO CEDAR POINT		0.00	0.00	0.00	0.00	0.00	0.00	0.00	0.00	2,449.77	2,449.77
OTTAWA		0.00	0.00	0.00	0.00	5,244.67	2,733,693.55	590.80	2.00	715.77	6,551.24
WEST SISTER ISLAND		0.00	0.00	0.00	0.00	0.00	0.00	0.00	0.00	80.13	80.13
TOTAL	3	0.00	0.00	0.00	0.00	5,244.67	2,733,693.55	590.80	2.00	3,245.67	9,081.14
<b>OKLAHOMA</b> DEEP FORK		0.00	0.00	0.00	0.00	1,571.50	421,000.00	0.00	0.00	7,420.87	8,992.37
LITTLE RIVER		0.00	0.00	0.00	0.00	12,262.16	9,881,540.94	0.00	0.00	1,397.88	13,660.04
OPTIMA		0.00	0.00	0.00	0.00	0.00	0.00	0.00	0.00	4,332.81	4,332.81
SALT PLAINS		0.00	0.00	0.00	0.00	1,117.39	50,837.00	0.00	0.00	30,939.73	32,057.12
SEQUOYAH		0.00	0.00	0.00	0.00	0.00	0.00	0.00	0.00	20,800.00	20,800.00
TISHOMINGO		0.00	0.00	0.00	0.00	0.00	0.00	0.00	0.00	16,464.18	16,464.18
WASHITA		0.00	0.00	0.00	0.00	0.00	0.00	0.00	1.00	8,075.37	8,075.37
TOTAL OREGON	7	0.00	0.00	0.00	0.00	14,951.05	10,353,377.94	0.00	1.00	89,430.84	104,381.89
ANKENY		0.00	0.00	0.00	0.00	2,796.33	893,600.00	0.00	0.00	0.00	2,796.33
BASKETT SLOUGH		0.00	0.00	0.00	0.00	2,492.33	941,985.00	0.00	0.00	0.00	2,492.33
CAPE MEARES		0.00	0.00	0.00	0.00	0.00	0.00	0.00	0.00	138.51	138.51
COLD SPRINGS		0.00	0.00	0.00	0.00	386.88	2,760.00	0.00	0.00	2,729.95	3,116.83
DEER FLAT (2	1) *	0.00	0.00	0.00	0.00	0.00	0.00	0.00	0.00	187.94	187.94
FSA INTEREST OR	** *	0.00	0.00	0.00	0.00	0.00	0.00	0.00	0.00	607.05	607.05
HART MOUNTAIN		0.00	0.00	0.00	0.00	54,837.26	216,114.58	0.00	0.00	215,086.32	269,923.58
KLAMATH MARSH		0.00	0.00	0.00	0.00	18,288.86	2,070,694.00	0.00	0.00	22,596.12	40,884.98
LEWIS AND CLARK		0.00	0.00	0.00	0.00	2,850.63	469,250.00	0.00	0.00	9,316.22	12,166.85
LOWER KLAMATH (2	2) *	0.00	0.00	0.00	0.00	0.00	0.00	0.00	0.00	6,618.13	6,618.13
MALHEUR		0.00	0.00	0.00	0.00	47,953.58	2,461,939.35	0.00	0.00	139,173.36	187,126.94
OREGON ISLANDS		0.00	0.00	0.00	0.00	0.00	0.00	0.00	0.00	1,079.61	1,079.61
SHELDON (15	5) *	0.00	0.00	0.00	0.00	627.48	4,079.00	0.00	0.00	0.00	627.48
UMATILLA (26	6)	0.00	0.00	0.00	0.00	0.00	0.00	0.00	0.00	8,907.37	8,907.37
UPPER KLAMATH		0.00	0.00	0.00	0.00	4,146.10	123,476.00	0.00	0.00	10,820.06	14,966.16

		F	ISCAL YEAR MBC	F ACQUISITION	١		CUMULATIV	TOTALS AT E	ND OF FISCAL YE	AR	
		PURCH.	ASED	EASEMENT	ODIEVSE		MBCI	=		ALL OTHER	TOTAL
STATE AND UNIT		PURCH	HOED	EASEMENT	OR LEASE	PURCH	ASED	EASEMEN	T OR LEASE	ACRES	ACRES
		ACRES	COST	ACRES	COST	ACRES	COST	ACRES	COST		
OREGON		0.00	0.00	0.00	0.00	E 00E 00	2 400 000 00	7.45	0.00	2.22	E 070 44
WILLIAM L. FINLEY TOTAL	12	0.00	0.00	0.00	0.00	5,665.96 140,045.41	2,480,800.00 9,664,697.93	7.15 7.15	0.00	0.00 417,260.64	5,673.11 557,313.20
PENNSYLVANIA						·					,
ERIE		0.00	0.00	0.00	0.00	7,962.81	911,480.12	0.00	0.00	837.42	8,800.23
JOHN HEINZ	2	0.00	0.00	0.00	0.00	80.33 8,043.14	20,966.00 932,446.12	0.00	0.00	912.84 1,750.26	993.17
TOTAL  RHODE ISLAND	2	0.00	0.00	0.00	0.00	0,040.14	932,440.12	0.00	0.00	1,730.20	9,793.40
BLOCK ISLAND		0.00	0.00	0.00	0.00	0.00	0.00	0.00	0.00	132.72	132.72
JOHN H. CHAFEE		0.00	0.00	0.00	0.00	0.00	0.00	0.00	0.00	435.97	435.97
NINIGRET		0.00	0.00	0.00	0.00	0.00	0.00	0.00	0.00	867.94	867.94
SACHUEST POINT		0.00	0.00	0.00	0.00	0.00	0.00	0.00	0.00	241.90	241.90
TRUSTOM POND		0.00	0.00	0.00	0.00	0.00	0.00	0.00	0.00	777.30	777.30
TOTAL	5	0.00	0.00	0.00	0.00	0.00	0.00	0.00	0.00	2,455.83	2,455.83
SOUTH CAROLINA CAPE ROMAIN		0.00	0.00	0.00	0.00	22,237.29	17,218.18	0.00	0.00	44,049.89	66,287.18
CAROLINA SANDHILLS		0.00	0.00	0.00	0.00	580.20	38,352.75	0.00	0.00	44,928.05	45,508.25
FSA INTEREST SC	** *	0.00	0.00	0.00	0.00	0.00	0.00	0.00	0.00	1,430.04	1,430.04
PINCKNEY ISLAND		0.00	0.00	0.00	0.00	0.00	0.00	0.00	0.00	4,052.70	4,052.70
SANTEE		0.00	0.00	0.00	0.00	4,322.43	549,953.57	0.00	0.00	8,160.85	12,483.28
SAVANNAH	(1) *	0.00	0.00	0.00	0.00	7,991.40	1,554,443.30	0.00	0.00	7,019.97	15,011.37
TYBEE		0.00	0.00	0.00	0.00	0.00	0.00	0.00	0.00	100.00	100.00
TOTAL	5	0.00	0.00	0.00	0.00	35,131.32	2,159,967.80	0.00	0.00	109,741.50	144,872.82
SOUTH DAKOTA BEAR BUTTE		0.00	0.00	0.00	0.00	0.00	0.00	0.00	0.00	374.20	374.20
FSA INTEREST SD	** *	0.00	0.00	0.00	0.00	0.00	0.00	0.00	0.00	151.20	151.20
LACREEK		0.00	0.00	0.00	0.00	9,379.75	788,491.00	80.00	15,933.00	7,395.58	16,855.33
LAKE ANDES		0.00	0.00	0.00	0.00	617.64	92,322.00	0.00	0.00	5,021.79	5,639.43
SAND LAKE		0.00	0.00	0.00	0.00	3,917.39	90,622.00	0.00	0.00	17,902.80	21,820.19
WAUBAY		0.00	0.00	0.00	0.00	683.77	23,838.00	90.53	0.00	3,965.92	4,740.22
TOTAL	5	0.00	0.00	0.00	0.00	14,598.55	995,273.00	170.53	15,933.00	34,811.49	49,580.57
TENNESSEE CHICKASAW		0.00	0.00	0.00	0.00	15,356.98	17,796,888.72	0.00	0.00	10.231.28	25,588.26
CROSS CREEKS	Ì	0.00	0.00	0.00	0.00	87.64	26,200.00	0.00	0.00	8,773.85	8,861.49
FSA INTEREST TN	** *	0.00	0.00	0.00	0.00	0.00	0.00	0.00	0.00	685.39	685.39
HATCHIE		0.00	0.00	0.00	0.00	11,220.73	1,862,329.25	0.00	0.00	335.37	11,556.10
LAKE ISOM		0.00	0.00	0.00	0.00	344.65	27,290.72	0.00	0.00	1,501.31	1,845.96
LOWER HATCHIE		0.00	0.00	0.00	0.00	8,492.48	11,163,126.00	0.00	0.00	3,335.82	11,828.30
REELFOOT	(22) *	0.00	0.00	0.00	0.00	496.53	109,531.78	0.00	0.00	7,914.21	8,410.74
TENNESSEE	(22)	0.00	0.00	0.00	0.00	430.45	72,151.10	0.00	0.00	50,929.01	51,359.46
TOTAL	6	0.00	0.00	0.00	0.00	36,429.46	31,057,517.57	0.00	0.00	83,706.24	120,135.70
TEXAS ANAHUAC		0.00	0.00	0.00	0.00	29,967.70	12,452,064.20	63.09	0.00	4,308.75	34,339.54
ARANSAS		0.00	0.00	0.00	0.00	49,235.68	1,833,531.80	0.00	0.00	65,176.40	114,412.08
BIG BOGGY		0.00	0.00	0.00	0.00	4,113.41	2,374,594.19	258.23	58,112.00	,	4,526.17
BRAZORIA		0.00	0.00	0.00	0.00	42,641.23	13,822,482.26	0.00	0.00	154.53	44,413.88
BUFFALO LAKE		0.00	0.00	0.00	0.00	0.00	0.00	0.00	0.00	1,772.65	7,664.16
FSA INTEREST TX	** *	0.00	0.00	0.00	0.00	0.00	0.00	0.00	0.00	7,664.16	1,878.13
										1,878.13	
HAGERMAN		0.00	0.00	0.00	0.00	0.00	0.00	0.00	0.00	11,319.84	11,319.84
LAGUNA ATASCOSA		0.00	0.00	0.00	0.00	77,311.68	12,475,079.19	0.00	0.00	9,528.59	86,840.27
LITTLE SANDY	,	0.00	0.00	0.00	0.00	0.00	0.00	3,802.00	0.00	0.00	3,802.00
LOWER RIO GRANDE VALLEY	,	0.00	0.00	0.00	0.00	0.00	0.00	0.00	0.00	89,354.54	89,354.54

		F	ISCAL YEAR MBC	F ACQUISITION			CUMULATIVE	TOTALS AT E	ND OF FISCAL YE	AR	
		PURCH	ASED	EASEMENT	OR LEASE		MBCF	=		ALL OTHER	TOTAL
STATE AND UNIT		1 01(01)	NOED .	L/ OLIVILITY	OK ELFIOL	PURCH	ASED	EASEMEN	T OR LEASE	ACRES	ACRES
		ACRES	COST	ACRES	COST	ACRES	COST	ACRES	COST		
TEXAS MCFADDIN		0.00	0.00	0.00	0.00	51,112.55	10,956,489.20	7,748.88	1,394,170.00	0.00	58,861.4
MOODY	Ì	0.00	0.00	0.00	0.00	0.00	0.00	3,516.87	0.00	0.00	3,516.8
MULESHOE		0.00	0.00	0.00	0.00	2,154.80	25,740.00	0.00	0.00	3,654.30	5,809.1
SAN BERNARD		2,830.34	3,417,000.00	2.32	1.00	33,592.42	14,880,833.96	2.32	1.00	8,137.30	41,732.0
SANTA ANA		0.00	0.00	0.00	0.00	1,980.50	23.766.00	0.00	0.00	107.00	2,087.5
TEXAS POINT		0.00	0.00	0.00	0.00	8,952.02	1,719,000.00	0.00	0.00	0.00	8.952.0
TRINITY RIVER		2,161.97	1,733,405.74	0.00	0.00	12,099.16	7,967,853.00	0.00	0.00	8,762.70	20,861.8
TOTAL	16	4,992.31	5,150,405.74	2.32	1.00	313,161.15	78,531,433.80	15,391.39	1,452,283.00	211,818.89	540,371.4
<b>UTAH</b> BEAR RIVER		0.00	0.00	0.00	0.00	25,829.01	3,579,119.47	46.64	740.00	47,923.17	73,798.82
FISH SPRINGS	Ì	0.00	0.00	0.00	0.00	3,774.82	93,325.00	0.00	73.00	14,217.42	17,992.2
FSA INTEREST UT	** *	0.00	0.00	0.00	0.00	0.00	0.00	0.00	0.00	280.84	280.8
OURAY		0.00	0.00	0.00	12,750.00	5,014.98	487,084.25	3,844.68	351,153.15	3,278.58	12,138.2
TOTAL	3	0.00	0.00	0.00	12,750.00	34,618.81	4,159,528.72	3,891.32	351,966.15	65,700.01	104,210.1
<b>VERMONT</b> FSA INTEREST VT	** *	0.00	0.00	0.00	0.00	0.00	0.00	0.00	0.00	71.00	71.0
MISSISQUOI		10.10	41,000.00	0.00	0.00	6,165.24	332,134.27	0.00	0.00	405.34	6,570.5
SILVIO O. CONTE	(41)	0.00	0.00	0.00	0.00	17,112.31	4,278,574.00	0.00	0.00	9,461.80	26,574.1
TOTAL	2	10.10	41,000.00	0.00	0.00	23,277.55	4,610,708.27	0.00	0.00	9,938.14	33,215.6
<b>VIRGINIA</b> BACK BAY		0.00	0.00	0.00	0.00	7,482.42	5,160,662.00	0.00	0.00	1,552.59	9,035.0
CHINCOTEAGUE	(23)	0.00	0.00	0.00	0.00	9,513.02	635,403.91	0.00	0.00	4,101.66	13,614.6
EASTERN SHORE OF VIRGIN	IIA	0.00	0.00	0.00	0.00	375.80	1,058,000.00	0.00	0.00	777.47	1,153.2
FISHERMAN ISLAND		0.00	0.00	0.00	0.00	825.00	1,600,000.00	0.00	0.00	1,071.30	1,896.3
FSA INTEREST VA	** *	0.00	0.00	0.00	0.00	0.00	0.00	0.00	0.00	133.70	133.7
GREAT DISMAL SWAMP	(24) *	0.00	0.00	0.00	0.00	2,896.42	2,824,762.98	0.00	0.00	82,196.69	85,093.1
MACKAY ISLAND	(24) *	0.00	0.00	0.00	0.00	874.40	26,855.75	0.00	0.00	0.00	874.4
MARTIN	(23) *	0.00	0.00	0.00	0.00	0.00	0.00	0.00	0.00	145.62	145.6
NANSEMOND		0.00	0.00	0.00	0.00	0.00	0.00	0.00	0.00	422.99	422.9
OCCOQUAN BAY		0.00	0.00	0.00	0.00	0.00	0.00	0.00	0.00	642.07	642.0
PLUM TREE ISLAND		0.00	0.00	0.00	0.00	0.00	0.00	0.00	0.00	3,501.68	3,501.6
PRESQUILE		0.00	0.00	0.00	0.00	0.00	0.00	0.00	0.00	1,328.92	1,328.9
RAPPAHANNOCK RIVER VALLEY		0.00	0.00	0.00	0.00	1,109.30	1,539,200.00	116.80	585,000.00	6,497.38	7,723.4
WALLOPS ISLAND		0.00	0.00	0.00	0.00	0.00	0.00	0.00	0.00	3,373.00	3,373.00
TOTAL	10	0.00	0.00	0.00	0.00	23,076.36	12,844,884.64	116.80	585,000.00	105,745.07	128,938.23
<b>W ASHINGTON</b> COLUMBIA		0.00	0.00	0.00	0.00	11,361.77	426,346.04	0.00	0.00	18,234.50	29,596.2
CONBOY LAKE	ĺ	0.00	0.00	0.00	0.00	5,964.96	2,289,100.00	718.29	400,000.00	386.45	7,069.7
FSA INTEREST WA	** *	0.00	0.00	0.00	0.00	0.00	0.00	0.00	0.00	965.92	965.9
LITTLE PEND OREILLE		0.00	0.00	0.00	0.00	4,216.65	27,414.00	0.00	0.00	38,376.92	42,593.5
MCNARY		0.00	0.00	0.00	0.00	185.16	865.00	0.00	0.00	15,320.23	15,505.3
NISQUALLY		-0.32	1.00	0.00	0.00	2,494.24	3,861,991.17	0.55	3,000.00	1,775.34	4,270.1
PIERCE		0.00	0.00	0.00	0.00	0.00	0.00	0.00	0.00	329.38	329.3
RIDGEFIELD		0.00	0.00	0.00	0.00	4,670.16	4,033,600.00	1.74	21.00	545.80	5,217.7
SADDLE MOUNTAIN		0.00	0.00	0.00	0.00	0.00	0.00	0.00	0.00	161,485.93	161,485.9
SAN JUAN ISLANDS		0.00	0.00	0.00	0.00	0.00	0.00	0.00	0.00	448.53	448.5
STEIGERWALD LAKE		0.00	0.00	0.00	0.00	50.00	500,000.00	0.00	0.00	996.02	1,046.0
TOPPENISH		0.00	0.00	0.00	0.00	1,762.80	599,137.00	1.29	0.00	214.75	1,978.8
TURNBULL		0.00	0.00	0.00	0.00	13,909.32	507,411.38	0.00	0.00	4,025.38	17,934.7

#### ANNUAL REPORT OF THE MIGRATORY BIRD CONSERVATION COMMISSION MIGRATORY BIRD CONSERVATION FUND ACQUISITIONS TABLE ONE

#### NATIONAL MIGRATORY BIRD AREAS IN THE CONTERMINOUS UNITED STATES

		F	FISCAL YEAR MBO	CF ACQUISITION	N		CUMULATIVE	TOTALS AT E	END OF FISCAL YE	AR	
		PURCH	ASED	EASEMEN1	OR LEASE		МВС	=		ALL OTHER	TOTAL
STATE AND UNIT						PURCH	ASED	EASEMEN	T OR LEASE	ACRES	ACRES
		ACRES	COST	ACRES	COST	ACRES	COST	ACRES	COST		
W ASHINGTON UMATILLA	(4) *	0.00	0.00	0.00	0.00	0.00	0.00	0.00	0.00	14,875.83	14,875.83
WILLAPA	j	0.00	0.00	0.00	0.00	8,616.42	5,122,010.74	0.12	0.00	7,818.89	16,435.43
TOTAL	13	-0.32	1.00	0.00	0.00	53,231.48	17,367,875.33	721.99	403,021.00	265,799.87	319,753.34
W EST VIRGINIA CANAAN VALLEY		0.00	0.00	0.00	0.00	629.11	1,804,885.00	0.00	0.00	15,272.13	15,901.24
FSA INTEREST WV	** *	0.00	0.00	0.00	0.00	0.00	0.00	0.00	0.00	8.37	8.37
TOTAL	1	0.00	0.00	0.00	0.00	629.11	1,804,885.00	0.00	0.00	15,280.50	15,909.61
W ISCONSIN FSA INTEREST WI	** *	0.00	0.00	0.00	0.00	0.00	0.00	0.00	0.00	920.00	920.00
HORICON		0.00	0.00	0.00	0.00	21,098.37	555,238.34	29.00	356.00	286.59	21,413.96
NECEDAH		0.00	0.00	0.00	0.00	244.92	3,194.26	0.00	0.00	43,450.94	43,695.86
TREMPEALEAU		0.00	0.00	0.00	0.00	0.00	0.00	0.00	0.00	6,198.83	6,198.83
TOTAL	3	0.00	0.00	0.00	0.00	21,343.29	558,432.60	29.00	356.00	50,856.36	72,228.65
W YOMING BAMFORTH		0.00	0.00	0.00	0.00	964.80	6,368.00	0.00	0.00	201.23	1,166.03
COKEVILLE MEADOWS		0.00	0.00	0.00	3,978.51	4,738.89	2,101,412.61	320.00	19,802.04	4,200.43	9,259.32
FSA INTEREST WY	** *	0.00	0.00	0.00	0.00	0.00	0.00	0.00	0.00	3,287.75	3,287.75
HUTTON LAKE		0.00	0.00	0.00	0.00	1,815.49	7,945.00	0.00	0.00	152.85	1,968.34
PATHFINDER		0.00	0.00	0.00	0.00	0.00	0.00	0.00	0.00	16,806.90	16,806.90
SEEDSKADEE		0.00	0.00	0.00	0.00	0.00	0.00	0.00	0.00	27,230.22	27,230.22
TOTAL	5	0.00	0.00	0.00	3,978.51	7,519.18	2,115,725.61	320.00	19,802.04	51,879.38	59,718.56
GRAND TOTAL	363	6,772.36	7,147,408.74	147.42	313,748.17	2,307,923.96	496,259,690.36	127,135.64	73,880,916.63	7,537,504.34	9,972,563.94

- (1) Also in GEORGIA
- " CALIFORNIA " ARIZONA
- (4) " " OREGON
  " ALABAMA
- (5) " (6) " (7) "
- " FLORIDA
  " SOUTH CAROLINA
- (8) " (9) " " MISSOURI
- " IOWA, MINNESOTA AND WISCONSIN
- (10) " " NEBRASKA
- " ILLINOIS " TEXAS
- (11) (12) " (13) "
- " ILLINOIS, MINNESOTA AND WISCONSIN
- (14) " " TENNESSEE
- " NEVADA
- (14) (15) " (16) "
- " NEVADA
  " VIRGINIA
  " NEW MEXICO
  " ILLINOIS, IOWA AND WISCONSIN (17) " (18) "
- (19) "
- (20) " " SOUTH DAKOTA
- (21) " " IDAHO
- (22) " " KENTUCKY
- (23) "
- (24) " (25) "
- " MARYLAND
  " MORTH CAROLINA
  " ILLINOIS, IOWA AND MINNESOTA
- (26) " " WASHINGTON
- " MISSISSIPPI (27) "
- (28) " " LOUISIANA
- " WEST VIRGINIA AND KENTUCKY
  " PENNSYLVANIA AND KENTUCKY
  " NEW HAMPSHIRE (34) "
- (35) " (36) "
- (37) " " MAINE (38) "

(40) "

- " IWEST VIRGINIA AND PENNSYLVANIA (39) " " NEW YORK
- " NEW JERSEY
  " MASSACHUSETTS AND NEW HAMPSHIRE (41) " (42) " " VERMONT AND NEW HAMPSHIRE
- COUNTED IN ANOTHER STATE
- DENOTES INTERESTS TRANSFERRED BY THE FSA
- FSA FARM SERVICE AGENCY (FORMERLY FARMERS HOME ADMINISTRATION, DEPARTMENT OF AGRICULTURE)

		FISCAL YEAR M	BCF ACQUISIT	TION		CUMULATIVE	TOTALS AT E	ND OF FISCAL YE	AR	
	DLIDC	HASED	EASEMENT	OPIEASE		MBC	CF.		ALL OTHER	TOTAL
STATE AND UNIT	PURC	HASED	EASEMENT	OR LEASE -	PURCH	ASED	EASEMENT	OR LEASE	ACRES	ACRES
	ACRES	COST	ACRES	COST	ACRES	COST	ACRES	COST		
IDAHO	0.00	0.00	0.00	0.00				0.00	0.00	4.070.4
OXFORD SLOUGH TOTAL	0.00 1 0.00	0.00	0.00	0.00	1,878.41 1,878.41	530,000.00 530,000.00	0.00	0.00	0.00	1,878.4 <sup>-</sup> 1,878.4 <sup>-</sup>
IOW A	0.00	0.00	0.00	0.00	204.00	500.000.00		0.00	0.00	004.0
BOONE BUENA VISTA	0.00	0.00	0.00	0.00	391.33	599,600.00	0.00	0.00	0.00	391.3 69.0
CERRO GORDO	0.00	0.00	0.00	0.00	69.09	169,000.00	0.00	10,200.00	0.00	2,725.9
CLAY	0.00	0.00	0.00	0.00	2,720.25	3,284,677.82	5.70	0.00	0.00	2,723.9
DICKINSON	198.59	521,500.00	0.00	0.00	867.93	1,146,206.85 6,392,256.00	0.00	37,725.00	635.34	5,599.7
EMMET	78.00	274,500.00	0.00	0.00	4,866.41		98.00	40,000.00	249.99	1,869.8
GREENE	0.00	0.00	0.00	0.00	1,603.85 669.05	2,297,575.00	16.00	0.00	0.00	669.0
GUTHRIE	117.00					1,260,700.00	0.00	0.00		302.5
		315,900.00	0.00	0.00	302.53	609,740.00	0.00		0.00	
HANCOCK	0.00	0.00	0.00	0.00	802.70	545,480.26	7.00	2,250.00	0.00	809.7
KOSSUTH	245.43	843,000.00	0.00	0.00	3,114.86	6,569,396.98	23.00	28,775.00	0.00	3,137.8
OSCEOLA	0.00	0.00	0.00	0.00	0.00	0.00	37.00	17,250.00	4.00	41.0
PALO ALTO	0.00	0.00	0.00	0.00	674.36	961,092.65	224.00	222,850.00	58.00	956.3
POCAHONTAS	160.00	569,000.00	0.00	0.00	654.16	1,716,400.00	0.00	0.00	0.00	654.1
POLK	0.00	0.00	0.00	0.00	110.00	241,500.00	0.00	0.00	0.00	110.0
SAC	80.00	240,000.00	0.00	0.00	629.42	1,209,580.00	0.00	0.00	0.00	629.4
WINNEBAGO	0.00	0.00	0.00	0.00	1,023.15	1,138,300.31	105.00	54,025.00	0.00	1,128.1
WORTH	0.00	0.00	0.00	0.00	1,491.84	1,088,329.87	18.00	9,250.00	0.00	1,509.8
WRIGHT 18	149.00 3 1,028.02	357,700.00 3,121,600.00	0.00	0.00	1,696.65 21,687.58	2,615,725.00 31,845,560.74	0.00 533.70	0.00 422,325.00	0.00 947.33	1,696.6 23,168.6
MAINE	1,020.02	3,121,000.00	0.00	0.00	21,001.00	01,010,000.71	000.110	:22,020:00	0 11 100	25,100.0
CARLTON POND	0.00	0.00	0.00	0.00	1,068.21	18,276.08	0.00	0.00	0.00	1,068.2
	1 0.00	0.00	0.00	0.00	1,068.21	18,276.08	0.00	0.00	0.00	1,068.2
MICHIGAN JACKSON	0.00	0.00	0.00	0.00	160.00	170,000.00	0.00	0.00	138.41	298.4
VAN BUREN	0.00	0.00	0.00	0.00	77.08	43,600.00	0.00	0.00	0.00	77.0
TOTAL 2	2 0.00	0.00	0.00	0.00	237.08	213,600.00	0.00	0.00	138.41	375.4
MINNESOTA	0.00	0.00	0.00	0.00	60.96	38 000 00	0.00	0.00	0.00	69.8
AITKIN	0.00	0.00	0.00	0.00	69.86	28,000.00	0.00	0.00	0.00	
BECKER	0.00	0.00	424.08	665,350.00	12,854.81	4,517,570.56	2,531.33	1,252,710.10	53.22	15,439.3
BIG STONE	0.00	0.00	0.00	0.00	11,502.69	2,294,645.83	8,298.13	1,665,906.16	206.27	20,007.0
BLUE EARTH	0.00	0.00	375.91	656,700.00	1,176.44	1,633,250.00	454.61	798,275.00	58.48	1,689.5
CARVER	0.00	0.00	0.00	0.00	0.00	0.00	47.57	68,976.50	219.00	266.5
CASS	0.00	0.00	0.00	0.00	0.00	0.00	0.00	0.00	43.00	43.0
CHIPPEWA	0.00	0.00	46.40	64,400.00	244.10	127,050.00	115.10	105,525.00	0.00	359.2
CLAY	0.00	0.00	0.00	0.00	10,535.40	3,095,045.18	3,477.27	816,497.15	17.22	14,029.8
CLEARWATER	0.00	0.00	0.00	0.00	0.00	0.00	864.00	129,075.00	0.00	864.0
COTTONWOOD	0.00	0.00	0.00	0.00	3,096.46	1,625,453.85	192.85	107,375.00	0.00	3,289.3
DAKOTA	0.00	0.00	0.00	0.00	73.90	201,747.00	0.00	0.00	0.05	73.9
DOUGLAS	351.90	823,728.00	0.00	0.00	9,476.97	2,587,243.20	6,177.79	978,805.98	498.62	16,153.3
FARIBAULT	0.00	0.00	0.00	0.00	830.06	800,991.80	129.37	110,775.00	0.00	959.4
FREEBORN	63.83	180,650.00	0.00	0.00	1,695.82	2,014,017.25	143.26	145,625.00	133.61	1,972.6
GRANT	167.04	300,000.00	0.00	0.00	10,052.81	2,909,508.12	3,641.80	1,329,879.00	174.52	13,869.1
JACKSON	313.91	758,000.00	0.00	0.00	4,483.47	3,593,810.28	383.09	547,400.00	0.00	4,866.5
KANDIYOHI	4.04	7,500.00	44.00	49,800.00	13,793.60	6,137,318.93	4,308.83	612,251.80	1.68	18,104.1
LAC QUI PARLE	0.00	0.00	0.00	0.00	3,808.79	1,002,339.73	1,775.17	738,516.00	278.63	5,862.5
LESUEUR	5.20	87,000.00	0.00	0.00	356.11	525,754.50	209.15	126,728.50	62.88	628.1
LINCOLN	0.00	0.00	0.00	0.00	1,014.01	747,200.00	1,080.82	598,796.04	0.00	2,094.8
LYON	0.00	0.00	0.00	0.00	1,542.02	1,269,720.00	333.80	163,330.00	13.54	1,889.3
MAHNOMEN	0.00	0.00	0.00	0.00	6,087.33	1,183,558.90	4,784.73	166,836.00	0.00	10,872.0
MARTIN	263.00	600,000.00	0.00	0.00	333.89	645,369.60	271.65	287,184.39	0.00	605.5
MCLEOD	0.00	0.00	0.00	0.00	1,224.85	1,737,793.00	797.27	527,744.90	0.00	2,022.1
MEEKER	0.00	0.00	130.26	149,450.00	4,866.29	4,157,389.10	2,441.37	1,126,217.00	0.00	7,307.6

		ı	FISCAL YEAR M	IBCF ACQUISIT	TION		CUMULATIVE	E TOTALS AT E	END OF FISCAL YE	EAR	
		PURCI	HASED	EASEMENT	ODIEVSE		МВО		ALL OTHER	TOTAL	
STATE AND UNIT		PURCI	HASED	EASEMENT	OR LEASE	PURCH	ASED	EASEMENT	Γ OR LEASE	ACRES	ACRES
		ACRES	COST	ACRES	COST	ACRES	COST	ACRES	COST		
MINNESOTA											
MURRAY		63.89	89,500.00	0.00	0.00	2,221.94	2,691,477.00	21.00	44,300.00	0.00	2,242.94
NOBLES		0.00	0.00	0.00	0.00	442.94	580,802.00	26.00	15,600.00	78.71	547.65
NORMAN		0.00	0.00	0.00	0.00	1,120.00	400,000.00	0.00	0.00	0.00	1,120.00
OTTER TAIL		60.80	89,500.00	563.05	449,350.00	20,821.60	6,968,552.26	14,728.75	3,553,355.25	145.87	35,696.22
POLK		0.00	0.00	76.00	22,351.00	12,972.81	2,872,752.86	1,819.80	286,276.00	0.00	14,792.61
POPE		0.00	0.00	87.07	71,250.00	12,875.79	2,473,445.07	9,372.43	1,347,811.70	88.32	22,336.54
RENVILLE		0.00	0.00	0.00	0.00	1,453.03	1,840,340.00	0.00	0.00	0.00	1,453.03
RICE		0.00	0.00	5.25	20,450.00	315.60	438,999.35	580.79	1,020,141.25	105.50	1,001.89
ROCK		0.00	0.00	0.00	0.00	0.00	0.00	11.00	9,350.00	0.00	11.00
SCOTT		0.00	0.00	0.00	0.00	40.00	109,200.00	164.21	248,001.00	0.00	204.2
SIBLEY		0.00	0.00	0.00	0.00	793.52	1,007,681.32	253.25	173,190.00	112.36	1,159.13
STEARNS		0.00	0.00	0.00	0.00	9,133.36	2,926,533.87	1,542.71	670,636.70	233.00	10,909.07
STEELE		0.00	0.00	0.00	0.00	630.11	653,244.00	0.00	0.00	16.59	646.70
STEVENS		0.00	0.00	0.00	0.00	9,515.66	3,463,001.64	1,220.30	348,965.00	72.22	10,808.18
SWIFT		0.00	0.00	0.00	0.00	7,601.12	1,804,930.17	1,986.47	773,769.40	0.00	9,587.59
TODD		0.00	0.00	26.58	9,800.00	802.85	385,672.20	42.58	17,480.00	0.00	845.43
TRAVERSE		0.00	0.00	0.00	0.00	4,105.55	1,469,588.63	1,443.61	307,665.00	0.00	5,549.16
WASECA		0.00	0.00	0.00	0.00	248.78	408,000.00	0.00	0.00	0.00	248.78
WATONWAN		0.00	0.00	0.00	0.00	56.65	31,157.50	168.42	112,209.80	0.00	225.07
WILKIN		0.00	0.00	0.00	0.00	2,433.26	900,064.35	309.00	93,750.00	0.00	2,742.26
WRIGHT		0.00	0.00	0.00	0.00	2,791.57	4,333,820.90	437.50	223,575.00	0.00	3,229.07
YELLOW MEDICINE TOTAL	47	0.00 1,293.61	0.00 2,935,878.00	19.60 1,798.20	20,200.00 2,179,101.00	959.58 190,455.40	703,683.30 79,297,723.25	254.69 76,841.47	118,227.40 21,768,733.02	0.00 2,613.29	1,214.27 269,910.16
MONTANA		,	2,000,070.00	1,1 00.20	, ,, , , ,	,	-, -, -	-,-	,,	, , , , ,	200,010110
BLAINE		0.00	0.00	320.00	29,170.00	2,435.26	167,340.00	3,292.20	269,520.00	7,432.00	13,159.46
CASCADE		0.00	0.00	0.00	0.00	727.46	299,606.00	78.00	15,550.00	193.50	998.96
CHOUTEAU		0.00	0.00	0.00	901.71	2,136.13	538,543.00	501.00	24,166.27	280.00	2,917.13
DANIELS		0.00	0.00	0.00	0.00	1,080.58	97,669.00	472.65	41,125.00	546.52	2,099.75
FLATHEAD		0.00	0.00	0.00	0.00	4,410.31	2,246,518.00	0.00	0.00	807.92	5,218.23
GLACIER		0.00	0.00	0.00	0.00	94.20	17,898.00	10,146.83	953,495.00	96.50	10,337.53
GOLDEN VALLEY		0.00	0.00	0.00	211.48	760.27	76,427.00	160.00	5,727.37	0.00	920.27
HILL		0.00	0.00	0.00	1,110.00	0.00	0.00	918.00	83,943.00	378.93	1,296.93
LAKE	*	0.00	0.00	0.00	0.00	1,480.86	1,460,555.00	4,134.05	3,103,430.00	1,949.14	7,564.05
LEWIS AND CLARK		0.00	0.00	0.00	0.00	0.00	0.00	3,179.07	1,004,503.00	2,810.88	5,989.9
LIBERTY		0.00	0.00	0.00	0.00	0.00	0.00	428.00	14,100.00	0.00	428.00
MUSSELSHELL		0.00	0.00	0.00	720.00	532.45	163,001.00	160.00	8,795.00	0.00	692.4
PETROLEUM		0.00	0.00	0.00	0.00	40.00	23,800.00	0.00	0.00	0.00	40.00
PHILLIPS	*	0.00	0.00	2,642.65	248,416.26	6,877.83	1,371,863.00	27,062.12	1,884,588.74	3,402.24	37,342.19
PONDERA		0.00	0.00	0.00	0.00	640.00	93,000.00	8,487.01	1,760,000.00	0.00	9,127.0
POWELL		0.00	0.00	0.00	0.00	1,527.60	683,084.00	23,203.06	6,650,635.00	4,092.33	28,822.99
ROOSEVELT		0.00	0.00	0.00	0.00	179.20	14,000.00	7,402.42	392,500.00	0.00	7,581.62
SHERIDAN		0.00	0.00	0.00	50.00	9,328.01	950,442.23	9,703.70	679,305.00	2,562.13	21,593.84
STILLWATER		0.00	0.00	0.00	0.00	1,828.10	207,625.00	0.00	0.00	0.38	1,828.48
TETON	*	0.00	0.00	0.00	0.00	1,486.05	376,253.00	5,374.73	223,097.00	921.64	7,782.42
TOOLE		0.00	0.00	0.00	0.00	4,610.48	1,003,964.00	12,161.09	916,245.00	5.28	16,776.85
VALLEY		0.00	0.00	0.00	0.00	0.00	0.00	201.00	28,160.00	0.00	201.00
YELLOWSTONE		0.00	0.00	0.00	0.00	486.42	55,600.00	0.00	0.00	0.00	486.42
TOTAL	23	0.00	0.00	2,962.65	280,579.45	40,661.21	9,847,188.23	117,064.93	18,058,885.38	25,479.39	183,205.5
NEBRASKA ADAMS		0.00	0.00	0.00	0.00	160.00	110,000.00	0.00	11,316.89	234.56	394.50
CLAY		0.00	0.00	0.00	0.00	4,216.27	1,622,444.00	0.00	0.00	2,148.31	6,364.5
FILLMORE		0.00	0.00	0.00	0.00	2,937.60	1,142,453.00	6.60	24.00	400.00	3,344.20
FRANKLIN		0.00	0.00	0.00	0.00	1,625.96	402,698.00	0.00	0.00	157.36	1,783.3

		F	FISCAL YEAR M	IBCF ACQUISI	TION		CUMULATIV	E TOTALS AT	END OF FISCAL YE	EAR	
		DUDCI	IACED	FACEMENT	T OR LEASE		MB	ALL OTHER	TOTAL		
STATE AND UNIT		PURC	HASED	EASEMEN	I OR LEASE	PURCH	ASED	EASEMEN <sup>1</sup>	T OR LEASE	ALL OTHER ACRES	TOTAL ACRES
		ACRES	COST	ACRES	COST	ACRES	COST	ACRES	COST		
NEBRASKA											
GOSPER		0.00	0.00	0.00	0.00	1,451.50	233,923.00	0.00	0.00	0.00	1,451.50
HALL	*	0.00	0.00	0.00	0.00	328.77	433,000.00	0.00	0.00	320.70	649.47
HAMILTON	*	0.00	0.00	0.00	0.00	400.00	407,450.00	0.00	5,899.02	792.50	1,192.50
KEARNEY	*	0.00	0.00	0.00	0.00	2,874.43	657,681.00	0.00	0.00	175.50	3,049.93
PHELPS		0.00	0.00	0.00	0.00	4,195.14	3,052,111.00	0.00	0.00	400.00	4,595.14
POLK FSA	** *	0.00	0.00	0.00	0.00	0.00	0.00	0.00	0.00	140.78	140.78
SALINE FSA	** *	0.00	0.00	0.00	0.00	0.00	0.00	0.00	0.00	104.35	104.35
SEWARD		0.00	0.00	0.00	0.00	283.38	101,746.45	0.00	0.00	187.76	471.14
YORK TOTAL	* 11	0.00	0.00	0.00	0.00	679.20 19,152.25	194,429.00 8,357,935.45	0.00 6.60	0.00 17,239.91	281.92 5,343.74	961.12 24,502.59
NORTH DAKOTA	- ''	0.00	0.00	0.00	0.00	19,132.23	6,337,933.43	0.00	17,239.91	5,343.74	24,502.59
BARNES	*	0.00	0.00	517.00	213,300.00	6,661.68	958,087.00	18,678.00	1,368,335.00	2,066.00	27,405.68
BENSON	*	0.00	0.00	-7.71	0.00	7,296.77	607,908.00	35,539.29	987,856.00	7,496.12	50,332.18
BOTTINEAU	*	0.00	0.00	0.00	0.00	2,334.06	200,763.00	29,250.69	1,371,905.00	1,305.00	32,889.75
BURKE		0.00	0.00	220.00	23,075.00	3,544.19	180,068.00	26,653.00	687,580.00	18,493.54	48,690.73
BURLEIGH	*	0.00	0.00	139.00	16,275.00	9,451.44	1,899,164.00	26,529.00	664,650.00	25,635.76	61,616.20
CASS		0.00	0.00	0.00	0.00	3,439.89	628,344.00	1,709.00	133,825.00	50.90	5,199.79
CAVALIER	*	0.00	0.00	0.00	0.00	10,129.12	1,354,471.00	13,532.00	250,540.00	1,101.71	24,762.83
DICKEY	*	0.00	0.00	529.00	141,425.00	9,735.40	1,150,816.00	28,373.80	1,556,250.00	14,327.46	52,436.66
DIVIDE		0.00	0.00	115.00	16,475.00	9,444.62	474,790.00	35,012.09	691,135.00	2,814.69	47,271.40
EDDY	*	0.00	0.00	0.00	0.00	4,627.21	498,001.00	11,810.63	314,995.00	446.34	16,884.18
EMMONS	*	0.00	0.00	0.00	0.00	3,135.29	174,321.75	11,492.00	262,750.00	788.60	15,415.89
FOSTER		0.00	0.00	0.00	0.00	1,487.07	96,568.00	6,828.00	200,465.00	0.00	8,315.07
GRAND FORKS		263.38	120,000.00	0.00	0.00	6,553.43	1,396,422.05	1,118.00	46,485.00	641.26	8,312.69
GRIGGS		0.00	0.00	0.00	0.00	3,069.46	373,990.00	16,677.00	536,830.00	259.25	20,005.71
HETTINGER		0.00	0.00	0.00	0.00	0.00	0.00	0.00	0.00	1,202.60	1,202.60
KIDDER	*	0.00	0.00	55.00	8,900.00	5,547.52	438,439.00	65,066.00	1,109,380.00	25,969.05	96,582.57
LA MOURE	*	0.00	0.00	315.00	161,450.00	4,799.96	505,095.00	14,247.40	995,850.00	1,590.19	20,637.55
LOGAN	*	0.00	0.00	1,239.00	305,350.00	11,226.24	1,006,598.00	38,654.60	1,111,511.00	14,521.39	64,402.23
MCHENRY	*	0.00	0.00	59.00	12,150.00	4,888.80	374,404.50	30,958.00	1,117,595.00	22,898.86	58,745.66
MCINTOSH	*	0.00	0.00	446.00	61,135.00	17,373.48	1,368,865.00	30,499.00	823,310.00	4,465.50	52,337.98
MCLEAN		0.00	0.00	85.00	11,575.00	4,068.29	420,234.00	22,542.00	1,444,315.00	17,586.05	44,196.34
MOUNTRAIL	*	0.00	0.00	81.00	8,650.00	9,905.10	940,661.00	31,424.00	935,930.00	30,304.30	71,633.40
NELSON	*	0.00	0.00	0.00	0.00	3,203.23	174,341.00	37,856.70	1,336,445.00	803.91	41,863.84
PEMBINA	*	0.00	0.00	0.00	0.00	2,258.56	218,677.00	139.00	1,900.00	293.90	2,691.46
PIERCE	*	0.00	0.00	123.00	30,100.00	8,396.26	922,055.00	36,425.00	1,204,435.00	9,727.85	54,549.11
RAMSEY	*	0.00	0.00	0.00	0.00	8,183.04	1,144,252.00	28,730.00	821,835.00	1,679.49	38,592.53
RANSOM		0.00	0.00	22.00	9,050.00	4,315.02	617,357.00	20,296.60	1,487,475.00	3,534.88	28,146.50
RENVILLE		0.00	0.00	329.00	97,175.00	311.09	23,523.00	16,733.00	1,750,465.00	32.60	17,076.69
RICHLAND		80.00	48,000.00	0.00	0.00	6,072.25	986,052.00	2,173.80	391,345.00	4,886.32	13,132.37
ROLETTE		0.00	0.00	0.00	0.00	5,694.03	759,347.00	19,893.01	429,420.00	722.96	26,310.00
SARGENT	*	0.00	0.00	0.00	0.00	3,537.46	305,439.00	14,350.00	887,236.00	7,410.79	25,298.25
SHERIDAN	*	0.00	0.00	207.00	26,675.00	7,661.50	468,427.00	31,634.59	1,130,645.00	18,348.02	57,644.11
STEELE		0.00	0.00	0.00	0.00	3,249.25	538,345.00	4,045.00	274,320.00	359.30	7,653.55
STUTSMAN	*	0.00	0.00	540.00	52,025.00	23,401.84	1,308,016.00	42,475.99	1,031,390.00	20,971.18	86,849.01
TOWNER	*	0.00	0.00	0.00	0.00	3,837.02	494,146.00	24,220.00	484,715.00	4,738.31	32,795.33
TRAILL		0.00	0.00	0.00	0.00	719.25	75,109.00	233.00	4,831.00	1.00	953.25
WALSH	*	0.00	0.00	0.00	0.00	1,393.19	98,128.00	8,255.00	118,800.00	1,234.63	10,882.82
WARD		0.00	0.00	0.00	0.00	5,868.60	489,211.00	38,909.61	1,416,814.00	9,154.28	53,932.49
WELLS	*	0.00	0.00	159.00	38,025.00	7,471.61	1,153,059.00	13,580.00	678,152.00	3,473.62	24,525.23
WILLIAMS	*	0.00	0.00	56.00	6,925.00	4,163.17	278,057.00	8,354.00	221,025.00	606.00	13,123.17
TOTAL	40	343.38	168,000.00	5,228.29	1,239,735.00	238,455.39	25,101,551.30	844,897.80	30,282,740.00	281,943.61	1,365,296.80

		F	ISCAL YEAR M	BCF ACQUISIT	ΓΙΟΝ		CUMULATIVE	ETOTALS AT I	END OF FISCAL YE	AR	
		PURCH	IACED	EACEMENT	OR LEASE		МВО	CF		ALL OTHER	TOTAL ACRES
STATE AND UNIT		PURCE	IASED	EASEMENT	OR LEASE	PURCH	ASED	EASEMEN <sup>-</sup>	Γ OR LEASE	ACRES	
		ACRES	COST	ACRES	COST	ACRES	COST	ACRES	COST		
SOUTH DAKOTA											
AURORA	*	0.00	0.00	1,619.53	889,475.00	4,716.08	622,316.00	35,561.15	4,952,420.00	497.83	40,775.06
BEADLE	*	0.00	0.00	0.00	0.00	7,256.45	1,651,212.69	42,539.59	6,455,570.00	1,955.59	51,751.63
BON HOMME	*	0.00	0.00	0.00	0.00	1,174.17	323,624.90	159.00	4,305.00	93.73	1,426.90
BROOKINGS	*	0.00	0.00	194.48	218,800.00	6,051.85	1,430,276.70	7,474.05	1,859,466.00	1,331.01	14,856.91
BROWN		0.00	0.00	354.88	143,700.00	4,094.93	819,223.80	50,727.78	6,816,250.00	1,444.49	56,267.20
BRULE		0.00	0.00	804.00	504,300.00	1,074.13	89,404.00	18,786.26	1,918,530.00	839.43	20,699.82
BUFFALO		0.00	0.00	0.00	0.00	0.00	0.00	1,343.61	48,000.00	916.52	2,260.13
CAMPBELL		0.00	0.00	0.00	0.00	1,919.71	185,541.00	22,342.15	1,572,780.00	395.00	24,656.86
CHARLES MIX	*	0.00	0.00	224.00	138,050.00	4,110.82	1,162,147.00	7,838.76	1,164,285.00	1,396.31	13,345.89
CLARK	*	0.00	0.00	9.00	2,800.00	5,873.11	814,503.90	45,776.86	2,972,475.00	1,186.43	52,836.40
CLAY	*	0.00	0.00	0.00	0.00	40.00	8,000.00	7.00	200.00	52.50	99.50
CODINGTON	*	0.00	0.00	0.00	0.00	5,089.31	882,837.70	10,728.65	767,515.00	1,566.65	17,384.61
CORSON FSA	** *	0.00	0.00	0.00	0.00	0.00	0.00	0.00	0.00	1,105.90	1,105.90
DAVISON	*	0.00	0.00	0.00	0.00	229.92	24,540.00	179.00	14,365.00	175.10	584.02
DAY		0.00	0.00	62.33	18,200.00	6,332.63	457,107.00	44,831.81	3,126,020.00	1,653.75	52,818.19
DEUEL	*	22.50	22,500.00	1,092.21	235,500.00	3,208.87	481,522.00	25,312.34	2,485,550.00	1,958.89	30,480.10
DEWEY FSA	** *	0.00	0.00	0.00	0.00	0.00	0.00	0.00	0.00	2,361.80	2,361.80
DOUGLAS	*	0.00	0.00	168.00	96,300.00	3,852.05	647,691.00	3,812.96	396,825.00	713.17	8,378.18
EDMUNDS	*	0.00	0.00	2,476.40	778,100.00	8,965.76	1,717,201.00	121,566.99	9,445,710.00	1,827.80	132,360.55
FAULK	*	0.00	0.00	1,462.01	477,950.00	2,566.88	480,995.00	131,998.59	8,972,276.00	1,718.40	136,283.87
GRANT		0.00	0.00	1,024.00	382,000.00	5,362.99	1,005,000.00	20,760.42	2,042,860.00	10.00	26,133.41
HAAKON FSA	** *	0.00	0.00	0.00	0.00	0.00	0.00	0.00	0.00	1,806.10	1,806.10
HAMLIN	*	0.00	0.00	0.00	0.00	3,375.89	943,938.00	6,020.24	1,006,305.00	323.90	9,720.03
HAND	*	0.00	0.00	4,592.29	1,674,624.00	3,671.31	580,260.35	57,318.29	6,178,549.00	5,452.88	66,442.48
HANSON	*	0.00	0.00	0.00	0.00	1,075.60	281,853.00	2,680.48	136,130.00	132.80	3,888.88
HUGHES		0.00	0.00	94.00	13,925.00	455.99	82,800.00	3,260.89	444,875.00	4.20	3,721.08
HUTCHINSON	*	0.00	0.00	0.00	0.00	789.51	227.646.25	1,057.00	151,075.00	172.50	2,019.01
HYDE	*	0.00	0.00	1,483.16	342,050.00	0.00	0.00	31,432.34	2,877,535.00	10,724.66	42.157.00
JERAULD	*	0.00	0.00	702.34	235,825.00	1,430.40	217,041.00	23,735.05	2,537,916.00	893.60	26.059.05
JONES FSA	** *	0.00	0.00	0.00	0.00	0.00	0.00	0.00	0.00	232.00	232.00
KINGSBURY	*	0.00	0.00	572.19	527,700.00	5,256.36	1,258,255.50	25,032.69	3,633,078.00	2,751.87	33,040.92
LAKE	*	0.00	0.00	0.00	0.00	5,667.07	1,281,607.75	6,544.32	1,786,535.00	911.24	13,122.63
LINCOLN		0.00	0.00	0.00	0.00	177.22	39,925.00	300.50	112,645.00	0.00	477.72
MARSHALL	*	0.00	0.00	278.02	65,800.00	10,098.51	1,923,929.00		4,188,256.00	966.90	68,311.81
MCCOOK	*	0.00	0.00	0.00	0.00	3,362.96	680,845.60	57,246.40	899,970.00	835.37	10,514.83
MCPHERSON	*	0.00	0.00	3,237.90	443,350.00	19,254.66	3,375,636.80	6,316.50	7,651,892.00	9,715.34	169,605.46
MINER	*				·	·		140,635.46			
	*	0.00	0.00	0.00	0.00	1,545.87	153,695.00	24,122.94	5,736,065.00	1,299.80	26,968.61
MINNEHAHA	*	0.00	0.00	0.00	0.00	4,499.63	1,100,286.00 927,478.85	1,640.96	351,295.00 645,930.00	10.00	6,150.59
MOODY	*	0.00	0.00	0.00	0.00	2,903.78	,	1,959.02	,	705.89	5,568.69
POTTER		0.00	0.00	0.00	0.00	652.63	71,179.00	23,258.73	1,324,755.00	415.10	24,326.46
ROBERTS	<u> </u>	0.00	0.00	154.00	37,900.00	5,032.73	625,710.80	49,403.23	2,945,400.00	2,594.11	57,030.07
SANBORN	.	0.00	0.00	287.91	212,350.00	93.00	5,250.00	38,295.87	4,357,920.00	602.80	38,991.67
SPINK	* *	0.00	0.00	934.31	356,650.00	2,226.43	388,680.00	27,138.95	3,287,500.00	1,308.20	30,673.58
STANLEY FSA	** *	0.00	0.00	0.00	0.00	0.00	0.00	0.00	0.00	1,431.40	1,431.40
SULLY	*	0.00	0.00	0.00	0.00	266.48	9,993.00	3,474.81	384,840.00	974.70	4,715.99
TRIPP FSA	** *	0.00	0.00	0.00	0.00	0.00	0.00	0.00	0.00	5.90	5.90
TURNER	*	0.00	0.00	0.00	0.00	850.09	430,044.90	353.00	106,090.00	126.90	1,329.99
UNION		0.00	0.00	0.00	0.00	96.02	22,331.00	0.00	0.00	0.00	96.02
WALWORTH	*	0.00	0.00	0.00	0.00	1,524.54	191,800.00	19,184.48	1,499,265.00	553.30	21,262.32
YANKTON TOTAL	44	0.00 22.50	0.00 22,500.00	0.00 21,826.96	7,795,349.00	294.63 146,520.97	128,562.00 27,751,892.49	123.00 1,142,282.12	5,375.00 107,264,598.00	365.60 68,517.36	783.23 1,357,320.45

		ı	FISCAL YEAR M	IBCF ACQUISI	TION	CUMULATIVE TOTALS AT END OF FISCAL YEAR						
		PURCI	HASED	FASEMEN1	OR LEASE		МВ	CF		ALL OTHER	TOTAL	
STATE AND UNIT				2,102.112.11			ASED	EASEMENT	Γ OR LEASE	ACRES	ACRES	
		ACRES	COST	ACRES	COST	ACRES	COST	ACRES	COST			
W ISCONSIN ADAMS		0.00	0.00	0.00	0.00	344.00	172,500.00	0.00	0.00	0.00	344.00	
COLUMBIA		19.99	190,000.00	0.00	0.00	3,365.63	3,573,816.45	0.00	0.00	26.00	3,391.63	
DANE		0.00	0.00	0.00	0.00	1,535.58	1,984,875.65	0.00	0.00	55.50	1,591.08	
DODGE		37.96	137,000.00	0.00	0.00	617.16	784,371.16	0.43	1,000.00	109.81	727.40	
DUNN		0.00	0.00	0.00	0.00	438.68	502,200.00	0.00	0.00	183.30	621.98	
FOND DU LAC		0.00	0.00	0.00	0.00	664.52	849,548.00	0.00	0.00	284.84	949.36	
JEFFERSON		0.00	0.00	0.00	0.00	249.79	241,239.00	0.00	0.00	0.00	249.79	
MANITOWOC		0.00	0.00	0.00	0.00	120.00	88,000.00	0.00	0.00	0.00	120.00	
MARQUETTE		0.00	0.00	0.00	0.00	259.97	119,480.00	0.00	0.00	0.00	259.97	
OZAUKEE		0.00	0.00	0.00	0.00	536.30	679,413.40	0.00	0.00	0.00	536.30	
POLK		0.00	0.00	0.00	0.00	845.09	417,424.00	0.00	0.00	199.98	1,045.07	
ROCK		0.00	0.00	0.00	0.00	349.32	302,358.71	0.00	0.00	0.00	349.32	
SAUK		0.00	0.00	0.00	0.00	0.00	0.00	0.00	0.00	210.88	210.88	
SHEBOYGAN		0.00	0.00	0.00	0.00	485.92	1,322,636.94	0.00	0.00	223.99	709.91	
ST. CROIX		117.00	740,000.00	0.00	0.00	5,209.94	6,835,404.56	0.64	1,500.00	235.73	5,446.31	
WAUSHARA		0.00	0.00	0.00	0.00	232.30	243,000.00	0.00	6,000.00	0.00	232.30	
WINNEBAGO		0.00	0.00	0.00	0.00	1,842.33	1,272,300.00	0.00	0.00	75.94	1,918.27	
101112	17	174.95	1,067,000.00	0.00	0.00	17,096.53	19,388,567.87	1.07	8,500.00	1,605.97	18,703.57	
GRAND TOTAL	204	2,862.46	7,314,978.00	31,816.10	11,494,764.45	677,213.03	202,352,295.41	2,181,627.69	177,823,021.31	386,589.10	3,245,429.82	

<sup>\* -</sup> THESE COUNTIES INCLUDE INTERESTS TRANSFERRED BY THE FSA
\*\* - DENOTES INTERESTS TRANSFERRED BY THE FSA
FSA - FARM SERVICE AGENCY (FORMERLY FARMERS HOME ADMINISTRATION, DEPARTMENT OF AGRICULTURE)

#### North American Wetlands Conservation Fund - Migratory Bird Conservation Commission Approvals for Fiscal Year 2006 (Summary)

The Migratory Bird Conservation Commission approved 84 standard wetlands conservation project proposals for funding in Fiscal Year 2006 under the North American Wetlands Conservation Act. A total of \$66,717,373 from the North American Wetlands Conservation Fund (Fund), together with \$200,206,002 in partner funds, are supporting 46 projects in the United States, 22 in Canada, and 16 in Mexico. The following tables provide summary and detailed allocation information.

Fiscal Year 2006
Projects Approved by the Migratory Bird Conservation Commission and Active Under The North American Wetlands Conservation Act

Country	Number of Projects	Act Funds	Partner Funds	Acres Affected
U.S.	46	\$41,454,234	\$161,981,562	303,300
Canada	22	\$22,732,734	\$34,393,310	115,375
Mexico	16	\$2,530,405	\$3,831,130	36,500
Total	84	\$66,717,373	\$200,206,002	455,175

Additionally, 46 small grants were approved, totaling \$1,945,958 from the Fund, supported by \$16,494,384 in partner funds and affecting 25,282 acres.

## **United States Wetlands Conservation Standard Grant Proposal Approvals**

#### **Table Three**

Project Name	State	NAWCA Grant (\$)	Non-Fed Match	Non-Fed Non-Match	Federal Non-Matc	Total h Partners	Total Cost	Total Acres	MBCC Approval
Ace Basin: Edisto River Corridor Protection Project II	SC	\$1,000,000	\$3,468,325	\$1,006,000	\$650,000	\$5,124,325	\$6,124,325	4,401	9/21/05
Bear Lake Valley Wetlands Restoration	ID	\$625,000	\$1,321,465	\$0	\$371,087	\$1,692,552	\$2,317,552	14,149	9/21/05
Bottomland Conservation In The Arkansas Delta	AR	\$917,140	\$1,834,281	\$0	\$0	\$1,834,281	\$2,751,421	1,720	3/8/06
Buzzards Bay Watershed: Nasketucket Bay II	MA	\$1,000,000	\$2,210,000	\$0	\$0	\$2,210,000	\$3,210,000	176	9/21/05
Buzzards Bay Watershed: Westport River	MA	\$1,000,000	\$2,335,000	\$0	\$0	\$2,335,000	\$3,335,000	207	9/21/05
Chehalis River Floodplain & Estuary Wetland Conservation	WA	\$988,425	\$1,977,000	\$0	\$5,651,000	\$7,628,000	\$8,616,425	3,968	3/8/06
Chenier Plain - Additional Funds For Hurricane Damage	LA	\$206,000	\$0	\$0	\$0	\$0	\$206,000	0	3/8/06
Chenier Plain Coastal Wetlands Conservation IV	LA,TX	\$637,771	\$1,307,224	\$286,400	\$0	\$1,593,624	\$2,231,395	1,802	3/8/06
Coastal Prairie Wetlands Restoration & Acquisition	TX	\$1,000,000	\$2,598,280	\$0	\$0	\$2,598,280	\$3,598,280	10,248	9/21/05
Crows Nest Acquisition I	VA	\$1,000,000	\$4,100,000	\$13,500,000	\$1,000,000	\$18,600,000	\$19,600,000	1,500	9/21/05
Greater York River Project Area	ME	\$1,000,000	\$2,005,200	\$375,000	\$0	\$2,380,200	\$3,380,200	934	9/21/05
Henry's Fork Wetlands II	ID	\$1,000,000	\$4,792,174	\$0	\$1,607,931	\$6,400,105	\$7,400,105	5,483	9/21/05
James River Lowlands / Missouri Coteau Project II	SD	\$1,000,000	\$1,010,571	\$0	\$840,820	\$1,851,391	\$2,851,391	8,426	3/8/06
Jamestown Wildlife Area Phase I	KS	\$999,345	\$2,192,117	\$20,000	\$500	\$2,212,617	\$3,211,962	2,570	3/8/06
Lafitte Terracing Project	LA	\$439,182	\$889,043	\$0	\$4,272	\$893,315	\$1,332,497	702	3/8/06
Louisiana Coastal Wetlands III	LA	\$995,500	\$2,317,639	\$0	\$11,816	\$2,329,455	\$3,324,955	1,575	9/21/05
Lower Chippewa River Wetland Protection Partnership II	WI	\$1,000,000	\$3,110,010	\$0	\$0	\$3,110,010	\$4,110,010	2,811	3/8/06
Lower Columbia River Ecoregion IV	OR,WA	\$1,000,000	\$2,518,500	\$335,000	\$656,533	\$3,510,033	\$4,510,033	1,279	3/8/06
Lower Columbia River Estuary Project II	OR,WA	\$1,000,000	\$2,013,297	\$0	\$199,785	\$2,213,082	\$3,213,082	1,274	9/21/05
Lower Minnesota Valley Wetland Conservation Initiative	MN	\$1,000,000	\$2,000,113	\$0	\$155,534	\$2,155,647	\$3,155,647	2,468	3/8/06
Lower Obion River III	TN	\$1,000,000	\$3,387,063	\$19,800	\$0	\$3,406,863	\$4,406,863	1,900	3/8/06
Lower Rappahannock Phase III	VA	\$700,000	\$2,450,000	\$758,000	\$1,300,200	\$4,508,200	\$5,208,200	3,497	3/8/06
Lower South Platte River Wetland & Riparian Restoration II	CO	\$999,977	\$3,683,360	\$0	\$1,090,277	\$4,773,637	\$5,773,614	6,106	9/21/05
Machias River Project	ME	\$1,000,000	\$2,370,000	\$2,580,000	\$4,150,000	\$9,100,000	\$10,100,000	7,785	9/21/05
Madison - Gallatin Wetlands Conservation Project I	MT	\$1,000,000	\$7,573,430	\$5,124,375	\$1,770,000	\$14,467,805	\$15,467,805	5,867	3/8/06
Maurepas / Pontchartrain Habitat Conservation Effort II	LA	\$1,000,000	\$2,100,000	\$500,000	\$1,174,000	\$3,774,000	\$4,774,000	7,600	9/21/05
Middle Missouri River II	IA,NE	\$1,000,000	\$2,530,933	\$0	\$0	\$2,530,933	\$3,530,933	6,222	3/8/06
Middle Puget Sound Wetlands Phase I	WA	\$1,000,000	\$2,162,389	\$0	\$171,070	\$2,333,459	\$3,333,459	549	9/21/05
Missouri Coteau Habitat Conservation Project IV	ND	\$1,000,000	\$1,020,430	\$0	\$92,000	\$1,112,430	\$2,112,430	18,445	9/21/05
Modoc Plateau / Pit River Wetlands Project	CA	\$1,000,000	\$2,366,234	\$114,496	\$243,314	\$2,724,044	\$3,724,044	5,843	3/8/06
Mouse River Watershed Enhancement Project V	ND	\$510,000	\$512,891	\$0	\$174,500	\$687,391	\$1,197,391	23,598	3/8/06
North Carolina Onslow Bight Partnership II	NC	\$1,000,000	\$3,000,000	\$140,000	\$24,000	\$3,164,000	\$4,164,000	12,044	9/21/05
North Sacramento Valley Wetland Habitat Project II	CA	\$1,000,000	\$2,119,520	\$0	\$515,959	\$2,635,479	\$3,635,479	6,566	9/21/05
North San Joaquin Valley Wetland Habitat Project II	CA	\$1,000,000	\$2,829,225	\$0	\$138,761	\$2,967,986	\$3,967,986	16,304	3/8/06
Northern Coteau Project V	ND	\$1,000,000	\$1,006,797	\$0	\$91,400	\$1,098,197	\$2,098,197	30,406	9/21/05
Northern Tulare / San Joaquin Basins I	CA	\$1,000,000	\$2,323,714	\$0	\$0	\$2,323,714	\$3,323,714	23,198	9/21/05
Ohio Grand River Wetlands Project	OH	\$1,000,000	\$2,005,064	\$0	\$0	\$2,005,064	\$3,005,064	1,775	9/21/05
Pointe - Aux - Chenes - Additional Funds For Hurricane Damage	LA	\$161,750	\$0	\$0	\$0	\$0	\$161,750	0	3/8/06
Private Lands In The Lower Mississippi Valley & Gulf Coastal Plain II	$AR,\!LA,\!MS$	\$495,000	\$5,529,797	\$0	\$200,000	\$5,729,797	\$6,224,797	25,698	9/21/05
Roanoke River Migratory Bird Initiative II	NC,VA	\$999,920	\$2,735,686	\$0	\$60,000	\$2,795,686	\$3,795,606	2,159	3/8/06
Sabine Island Wildlife Management Area - Acquisition Effort	LA	\$800,000	\$2,470,000	\$0	\$0	\$2,470,000	\$3,270,000	600	3/8/06
Saginaw Bay To Lake Erie Coastal Habitat Project	MI	\$1,000,000	\$2,101,652	\$127,700	\$238,000	\$2,467,352	\$3,467,352	3,891	9/21/05
San Luis Valley Wetland Project III	CO	\$1,000,000	\$3,577,422	\$0	\$85,000	\$3,662,422	\$4,662,422	13,423	3/8/06
Sound Investment Phase II	NC,VA	\$1,000,000	\$2,181,633	\$0	\$100,000	\$2,281,633	\$3,281,633	4,427	9/21/05
Southcentral Wisconsin Prairie Pothole Initiative III	WI	\$1,000,000	\$2,862,388	\$0	\$284,847	\$3,147,235	\$4,147,235	4,256	9/21/05
St. Lawrence River Valley I	NY	\$979,224	\$1,960,069	\$0	\$3,182,249	\$5,142,318	\$6,121,542	5,449	9/21/05
Number of Projects: 46		\$41,454,234 \$	3110,859,936	\$24,886,771	\$26,234,855	\$161,981,562	\$203,435,796	303,300	

## **United States Wetlands Conservation Small Grant Proposal Approvals**

#### **Table Three**

Project Name	State	NAWCA Grant (\$)	Non-Fed Match	Non-Fed Non-Match	Federal Non-Matc	Total h Partners	Total Cost	Total Acres	MBCC Approval
Acadiana Park Wetland Preservation	LA	\$50,000	\$50,000	\$6,000	\$0	\$56,000	\$106,000	25	6/21/05
Acquisition & Protection of Private Property Within Wetland Complex	NY	\$16,400	\$35,500	\$0	\$0	\$35,500	\$51,900	15	6/21/05
Bagley Lake Farm Wetland Restoration, Olympic Peninsula	WA	\$15,918	\$15,918	\$0	\$1,276	\$17,194	\$33,112	10	6/21/05
Black Gold Nesting Habitat Enhancement Project	IL	\$50,000	\$50,000	\$0	\$0	\$50,000	\$100,000	286	6/21/05
Blaisdell - Clough I on the York River	ME	\$30,000	\$241,200	\$0	\$0	\$241,200	\$271,200	25	6/21/05
Burton Property - Litchfield Habitat Restoration & Enhancement Project	CA	\$36,700	\$91,859	\$46,438	\$5,000	\$143,297	\$179,997	77	6/21/05
Butner - Falls of Neuse Game Land Managed Wetlands Enhancement Project		\$50,000	\$50,000	\$0	\$0	\$50,000	\$100,000	246	6/21/05
Camas Creek Ranch	ID	\$50,000	\$586,665	\$0	\$50,000	\$636,665	\$686,665	1,910	6/21/05
Cedar Island Enhancement Project	SC	\$50,000	\$50,000	\$0	\$3,000	\$53,000	\$103,000	2,316	6/21/05
Chena Flats Greenbelt Project	AK	\$50,000	\$108,360	\$0	\$26,000	\$134,360	\$184,360	79	6/21/05
Combahee Fields Revitalization Project	SC	\$20,000	\$20,000	\$0	\$10,000	\$30,000	\$50,000	375	6/21/05
Conservation of a Playa Complex In Eastern Colorado	СО	\$11,550	\$12,550	\$0	\$10,000	\$22,550	\$34,100	640	6/21/05
Conserving A Network of Wetlands in the Tatnics: Tatnic Woods III	ME	\$50,000	\$211,000	\$0	\$0	\$211,000	\$261,000	29	6/21/05
E.A. Vaughn Wildlife Management Area Wetland Restoration Project	MD	\$39,000	\$39,630	\$8,000	\$8,000	\$55,630	\$94,630	400	6/21/05
Fitzgerald Lake Cons. Area & Saw Mill Hills Cons. Area	MA	\$50,000	\$62,000	\$0	\$0	\$62,000	\$112,000	100	6/21/05
Frazier Park Lake Restoration Project: Sediment Removal	KS	\$50,000	\$267,000	\$0	\$0	\$267,000	\$317,000	28	6/21/05
Freshwater Creek Estuary Rehabilitation Project	CA	\$50,000	\$62,000	\$510,030	\$0	\$572,030	\$622,030	54	6/21/05
Invasive Species Eradication & Mangrove Planting in the Indian River Lagoor		\$22,053	\$45,261	\$0	\$0	\$45,261	\$67,314	34	6/21/05
Iowa Living Lakes - Diamond Lake	IA	\$50,000	\$142,500	\$0	\$0	\$142,500	\$192,500	166	6/21/05
Janes Creek Log Pond Acquisition Project	CA	\$50,000	\$75,000	\$0	\$0	\$75,000	\$125,000	7	6/21/05
Leopold Memorial Reserve - Migratory Habitat Expansion - 2005	WI	\$50,000	\$91,550	\$0	\$0	\$91,550	\$141,550	15	6/21/05
Limberlost & Loblolly Wetland Restoration Project	IN	\$35,750	\$120,451	\$0	\$0	\$120,451	\$156,201	287	6/21/05
Michael Wolff Memorial Wetland Project	IL	\$47,142	\$47,225	\$0	\$3,500	\$50,725	\$97,867	100	6/21/05
Mitchell County Wetland Habitat Development Project	IA	\$50,000	\$96,528	\$20,125	\$68,747	\$185,400	\$235,400	222	6/21/05
Murphy Island Enhancement Project	SC	\$50,000	\$80,000	\$0	\$3,000	\$83,000	\$133,000	2,572	6/21/05
Nayanquing Point State Wildlife Area Coastal Wetland & Grassland Project	MI	\$36,105	\$38,735	\$0	\$152,895	\$191,630	\$227,735	865	6/21/05
Otto Preserve Expansion Project	WA	\$50,000	\$339,000	\$1,000	\$0	\$340,000	\$390,000	24	6/21/05
Piscassic Greenway Conservation Initiative	NH	\$50,000		\$4,422,908	\$4,000,000	\$8,522,908	\$8,572,908	329	6/21/05
Potter Marsh State Wildlife Refuge Protection Project	AK	\$50,000	\$609,980	\$0	\$0	\$609,980	\$659,980	5	6/21/05
Rapids Lake Acquisition & Restoration Project	MN	\$50,000	\$75,000	\$0	\$4,741	\$79,741	\$129,741	156	6/21/05
Restoring a Large Native Prairie / Wetland Complex	$_{ m IL}$	\$50,000	\$50,000	\$16,100	\$0	\$66,100	\$116,100	164	6/21/05
Richardson Seal Cove Property Acquisition	ME	\$50,000	\$700,000	\$0	\$0	\$700,000	\$750,000	43	6/21/05
Rio Bosque Water Supply Well	TX	\$9,000	\$32,786	\$0	\$13,032	\$45,818	\$54,818	68	6/21/05
Roberts Waterfowl Production Area Restoration Initiative	MN	\$50,000	\$360,700	\$0	\$5,000	\$365,700	\$415,700	280	6/21/05
Ruby Lake NWR Wetland Enhancement	NV	\$50,000	\$125,000	\$0	\$469,760	\$594,760	\$644,760	9,055	6/21/05
San Joaquin Basin Wetland Restoration II	CA	\$50,000	\$90,005	\$0	\$0	\$90,005	\$140,005	415	6/21/05
Scuppernong River Wetland Restoration Phase II	WI	\$50,000	\$67,000	\$0	\$23,000	\$90,000	\$140,000	200	6/21/05
Suggs Millpond Game Land Managed Wetlands Enhancement Project	NC	\$28,000	\$80,052	\$0	\$0	\$80,052	\$108,052	183	6/21/05
The New State Wetland Enhancement	UT	\$49,112	\$131,923	\$0	\$0	\$131,923	\$181,035	1,200	6/21/05
Upper Saco River Project: Hancock I	ME	\$50,000	\$105,000	\$0	\$0	\$105,000	\$155,000	408	6/21/05
Wetland Enhancement For The Myrtle Foester - Whitmire Preserve	TX	\$37,228	\$37,228	\$6,716	\$0	\$43,944	\$81,172	1,140	6/21/05
Wetland Property Acquisition For Migratory Birds	MI	\$50,000	\$61,800	\$0	\$0	\$61,800	\$111,800	82	6/21/05
Wetland Rest. on Three National Wildlife Refuges & Adjacent Land Phase I	RI	\$50,000	\$60,938	\$0	\$47,500	\$108,438	\$158,438	52	6/21/05
Whitefish Lake & Wetland Preservation	WI	\$50,000	\$726,500	\$0	\$0	\$726,500	\$776,500	37	6/21/05
Willow River & Kinnickinnic State Parks Nesting Habitat Enhancement	WI	\$50,000	\$96,075	\$0	\$0	\$96,075	\$146,075	470	6/21/05
Wisconsin Private Lands Conservation: 10 Projects in Southern Wisconsin	WI	\$12,000	\$12,697	\$0	\$0	\$12,697	\$24,697	89	6/21/05
Number of Projects: 46		\$1,945,958	\$6,552,616	\$5,037,317	\$4,904,451	\$16,494,384	\$18,440,342	25,282	

# **Canadian Wetlands Conservation Proposal Approvals**

#### **Table Four**

Project Name	Province	NAWCA Grant (\$)	Non-Fed Match	Non-Fed Non-Match	Total Partners	Total Cost	Total Acres	MBCC Approval
Alberta Habitat Program	AB,BC	\$1,020,072	\$1,020,072	\$547,000	\$1,567,072	\$2,587,144	1,174	9/21/05
Atlantic Canada Wetland Securement Project	NB,NF	\$78,600	\$78,600	\$27,000	\$105,600	\$184,200	200	9/21/05
Atlantic Canada Wetlands Conservation	NB,NF,NS	\$150,400	\$150,400	\$10,000	\$160,400	\$310,800	1,479	9/21/05
CIJV & PCJV Wetland - Associated Migratory Bird Habitat	Cons., NCC BC AB,BC	\$296,612	\$296,612	\$376,776	\$673,388	\$970,000	181	6/14/06
$\operatorname{CIJV}$ & $\operatorname{PCJV}$ Wetland - Associated Migratory Bird Habitat	Conservation AB,BC	\$172,500	\$172,500	\$520,000	\$692,500	\$865,000	345	9/21/05
Cons. Of Critical Wetlands & Associated Upland Habitats In	BC BC	\$294,128	\$294,128	\$675,000	\$969,128	\$1,263,256	853	9/21/05
Conservation Of Critical Wetlands & Assoc. Upland Habitats	In BC BC	\$1,527,231	\$1,527,231	\$1,042,000	\$2,569,231	\$4,096,462	1,420	6/14/06
Critical Wetland & Upland Habitat - Alberta	AB	\$420,000	\$420,000	\$772,000	\$1,192,000	\$1,612,000	4,500	9/21/05
$\operatorname{DUC}/\operatorname{EHJV}$ Wetlands Conservation - 2006.3	NB,NF,NS,ON,PE,QC	\$2,531,068	\$2,531,068	\$794,000	\$3,325,068	\$5,856,136	6,973	6/14/06
DUC Ontario Project	ON	\$137,000	\$137,000	\$30,000	\$167,000	\$304,000	282	9/21/05
Great Lakes Wetlands Habitat Conservation Project	ON	\$127,500	\$127,500	\$200,000	\$327,500	\$455,000	100	9/21/05
Manitoba Critical Wetland & Upland Habitat	MB	\$192,124	\$192,124	\$145,000	\$337,124	\$529,248	2,240	9/21/05
Maritimes Wetland Securement Project 2006.3, EHJV	NB,NS,PE	\$258,814	\$258,814	\$80,000	\$338,814	\$597,628	500	6/14/06
NCC - Quebec: Protecting Wetland & Upland Habitat 2006-3	QC	\$223,280	\$223,280	\$156,000	\$379,280	\$602,560	1,311	6/14/06
Ontario Wetland Habitat Fund Program	ON	\$150,436	\$150,436	\$753,000	\$903,436	\$1,053,872	4,319	9/21/05
Potholes Plus Project	AB,MB	\$491,300	\$491,300	\$492,800	\$984,100	\$1,475,400	5,600	9/21/05
Prairie - Western Boreal Region Habitat Program	AB,BC,MB,NT,SK,YT	\$11,505,693	\$11,505,693	\$3,145,000	\$14,650,693	\$26,156,386	61,956	6/14/06
Prairie Canada Wetlands & Uplands 2006-3	AB,SK	\$1,508,436	\$1,508,436	\$1,070,000	\$2,578,436	\$4,086,872	14,800	6/14/06
Quebec / Saint Lawrence Watershed	QC	\$143,718	\$143,718	\$100,000	\$243,718	\$387,436	750	9/21/05
Saskatchewan Habitat Program	SK	\$1,020,072	\$1,020,072	\$145,000	\$1,165,072	\$2,185,144	2,192	9/21/05
Saskatchewan Wetlands & Uplands	SK	\$420,000	\$420,000	\$380,000	\$800,000	\$1,220,000	4,000	9/21/05
St. Lawrence River & Lake Champlain Critical Wetland Hab	itat Project QC	\$63,750	\$63,750	\$200,000	\$263,750	\$327,500	200	9/21/05
Number of Projects: 22		\$22,732,734	\$22,732,734	\$11,660,576	\$34,393,310	\$57,126,044	115,375	

# **Mexican Wetlands Conservation Proposal Approvals**

Table Five		NAWCA	Non-Fed	Total	Total	Total	MBCC
Project Name	State	Grant (\$)	Match	Partners	Cost		Approval
Bahia San Quintin: Prot & Managing a Critical Wetland for Pacific Brant	BCN	\$100,168	\$114,500	\$114,500	\$214,668	0	3/8/06
Cons of Brant & Other Mig Waterbirds, Guerrero Negro - Ojo De Liebre Lagoon	BCN,BCS	\$251,115	\$371,704	\$371,704	\$622,819	0	3/8/06
Conservation in a Maritime Zone in Bahia San Quintin	BCN	\$99,598	\$100,750	\$100,750	\$200,348	0	3/8/06
Development of a Watershed Mgmt Plan, Conservation & Mgmt, Mexicanos Lagoo	n CHIH	\$40,021	\$40,024	\$40,024	\$80,045	0	3/8/06
Ecotourism & Restoration of Habitat at Laguna Sayula II	JAL	\$98,746	\$272,376	\$272,376	\$371,122	494	3/8/06
Environmental Education Workshops for Wetland Conservation	TAB	\$155,696	\$362,300	\$362,300	\$517,996	0	3/8/06
Inventory & Classification of Critical Wetlands V: Central Highlands AGS, COL, D	O.F. GTO,JAL,	\$306,979	\$309,737	\$309,737	\$616,716	0	3/8/06
MEX,MICE	H, MOR,NAY,						
PUE,QRO,SL	P,TLAX,ZAC						
Joint Initiative for the Restoration of the Colorado River Delta	BCN,SON	\$293,675	\$310,311	\$310,311	\$603,986	4,200	3/8/06
Lagoon Restoration in the Natural Protected Area, Laguna Madre	TAMPS	\$147,224	\$149,760	\$149,760	\$296,984	1,976	3/8/06
Mgmt & Prot of the Wintering Habitat of the Pacific Brant in Bahia Magdalena	BCS	\$76,154	\$96,845	\$96,845	\$172,999	0	3/8/06
Restoration & Planning for Migratory Bird Habitat Conservation, Tamiahua, Verac	eruz VER	\$108,169	\$118,296	\$118,296	\$226,465	0	3/8/06
Restoration Program for Critical Wetland Habitat, Ensenada De Pabellones II	SIN	\$386,868	\$875,416	\$875,416	\$1,262,284	870	3/8/06
Social & Public Outreach Prog, Conservation & Sust Use, Yuriria Lagoon	GTO	\$57,732	\$148,266	\$148,266	\$205,998	0	3/8/06
Strengthening the National Shorebird Plan Through Development & Distrib of Out	reach	\$14,620	\$15,845	\$15,845	\$30,465	0	3/8/06
Waterfowl Refuges, Cuatrocienegas, Coahuila	COAH	\$159,600	\$273,760	\$273,760	\$433,360	21,547	3/8/06
Waterfowl Reserve Network, NW Chihuahua	CHIH	\$234,040	\$271,240	\$271,240	\$505,280	7,413	3/8/06
Number of Projects: 16		\$2,530,405	\$3,831,130	\$3,831,130	\$6,361,535	36,500	

#### **Events**

• Federal Duck Stamp 75th Anniversary Contest and Celebration

October 12-13, 2007

J.N. "Ding" Darling National Wildlife Refuge, Sanibel, Florida http://www.fws.gov/duckstamp75

• Small Wetlands Acquisition Program 50th Anniversary
August 1, 2008 — Date Legislation Passed (8/01/1958)
http://realty.fws.gov

Note: a website is being developed for this event - please check website above periodically.

