
U.S. Fish & Wildlife Service

FY 2015 Annual Report

Migratory Bird Conservation Commission





On the Cover: Pair of ruddy ducks. Painting by Jennifer Miller for the 2015–2016 Federal Duck Stamp.

 $Illustrations: Bob\ Hines$

Table of Contents

The Service's Legacy of Conserving Migratory Waterfowl Habitat	. 2
The Migratory Bird Conservation Commission	3
The Migratory Bird Conservation Fund	. 4
MBCF Collections and Obligations for Fiscal Year 2015	5
MBCF Land Acquisitions for Fiscal Year 2015	. 6
Migratory Bird Conservation Act: MBCC Approvals for Fiscal Year 2015	. 8
Migratory Bird Conservation Act: New Area Boundary and Boundary Addition Approvals for Fiscal Year 2015	9
New Area Boundary Approval and Map	. 10
Boundary Addition Approvals and Maps	. 12
Status of Wetlands Conservation Projects for Migratory Bird Conservation	24
Migratory Bird Refuges Map	. 25
Table 1. Migratory Bird Refuges	. 26
Wetland Management Districts Map	. 35
Table 2. Waterfowl Production Areas	. 36
The National Wildlife Refuge System: Public Hunting and Fishing	42
Lands Opened and Expanded for Public Hunting and Fishing for Fiscal Year 2015.	43
Table 3. National Wildlife Refuge Hunting Expansions	44
Table 4. Waterfowl Production Area Hunting Expansions	45
Lands Closed for Public Hunting and Fishing for Fiscal Year 2015	46
Status of Public Hunting and Fishing on Lands Acquired in Fiscal Year 2015	. 47
North American Wetlands Conservation Act Grants: Summary of MBCC Approvals for Fiscal Year 2015	48
Table 5. U.S. Wetlands Conservation Standard Grants	49
Table 6. U.S. Wetlands Conservation Small Grants	51
Table 7. Canadian Wetlands Conservation Standard Grants	. 52
Table 8. Mexican Wetlands Conservation Standard Grants	. 53
Membership of the Migratory Bird Conservation Commission	54

The Service's Legacy of Conserving Migratory Waterfowl Habitat

For more than 80 years, the Migratory Bird Conservation Program and the Federal Duck Stamp Program have helped secure key habitats to sustain migratory bird populations. These programs protect wetlands, which help dissipate storm water runoff, purify water supplies, and store flood water. As we look forward to the continuing conservation of these critical resources, we find inspiration in these programs' extraordinary history of success.

At the turn of the 20th century, overeager hunters and the commercial demand for meat and feathers had decimated waterfowl populations. At the same time, periodic droughts caused wetlands and other valuable waterfowl habitat to disappear. In the late 1920s, conservationists, hunters, and government officials worked together to create the Migratory Bird Conservation Act, which Congress passed in 1929. This landmark legislation authorized the Federal government to acquire and permanently protect wetlands for waterfowl. It also created the Migratory Bird Conservation Commission—composed of Federal and State officials—to consider and approve proposals for land acquisition to conserve migratory waterfowl habitat.

Although the Act gave the Federal Government authority to create migratory bird refuges, it did not provide a permanent source of acquisition funding. This problem was addressed in the 1930s when President Franklin D. Roosevelt appointed Jay N. "Ding" Darling, a nationally known wildlife conservationist and political cartoonist, to serve as the Chief of the Bureau of Biological Survey. Darling was instrumental in the creation of a stamp, to be purchased by all waterfowl hunters, that would generate funds to pay for the acquisition of waterfowl habitat. In 1934, Congress passed the Migratory Bird Hunting and Conservation Stamp Act, which requires all hunters older than 16 to purchase and possess a Federal Duck Stamp while hunting waterfowl.

Revenues from Duck Stamp sales are deposited into the Migratory Bird Conservation Fund. The Fund also includes import duties collected on arms and ammunition, and any appropriations from the Wetlands Loan Act, which Congress authorized in 1961 as an advance of funds against future revenues from the sale of Duck Stamps. The Fund is further supplemented by the proceeds from the sale of products and from rights-of-way granted across national wildlife refuges, disposals of refuge land, and reverted Federal Aid funds.

Since 1934, the Service has spent more than 1.3 billion Migratory Bird Conservation Fund dollars to permanently protect more than 5.7 million acres of important waterfowl habitat, including more than three million acres of Waterfowl Production Areas (WPAs) in the U.S. Prairie Pothole Region. In fiscal year 2015 alone, the Service used more than \$55 million from the Migratory Bird Conservation Fund to protect more than 7,000 acres of waterfowl habitat at migratory bird refuges and more than 41,000 acres in the Prairie Pothole Region, by fee purchase, lease, or easement.

Today, as in the past, the Migratory Bird Conservation Program and the Federal Duck Stamp Program depend on the support of people who understand and connect with our natural world—people who understand the importance of our wildlife resources and take action. What can you do? Buy a Federal Duck Stamp. Tell people how important Federal Duck Stamps are to ensuring healthy populations of all migratory birds and other wildlife. For more information, visit our Federal Duck Stamp Web site < www. fws.gov/duckstamps/> or our Division of Realty Web site < www.fws.gov/refuges/ realty>.

The Migratory Bird Conservation Commission

Section 2 of the Migratory Bird Conservation Act of 1929 established the Migratory Bird Conservation Commission. It reads as follows:

Section 2. as amended. A commission to be known as the Migratory Bird Conservation Commission, consisting of the Secretary of the Interior, as chairman, the Administrator of the Environmental Protection Agency. the Secretary of Agriculture, and two Members of the Senate, to be selected by the President of the Senate. and two Members of the House of Representatives to be selected by the Speaker, is created and authorized to consider and pass upon any area of land, water, or land and water that may be recommended by the Secretary of the Interior for purchase or rental under this subchapter, and to fix the price or prices at which such area may be purchased or rented; and no purchase or rental shall be made of any such area until it has been duly approved for purchase or rental by said commission. Any Member of the House of Representatives who is a

member of the commission, if reelected to the succeeding Congress, may serve on the commission notwithstanding the expiration of a Congress. Any vacancy on the commission shall be filled in the same manner as the original appointment. The ranking officer of the branch or department of a State to which is committed the administration of its game laws, or his authorized representative, and in a State having no such branch or department, the governor thereof, or his authorized representative, shall be a member ex officio of said commission for the purpose of considering and voting on all questions relating to the acquisition, under this subchapter, of areas in his State. For purposes of this subchapter, the purchase or rental of any area of land, water, or land and water includes the purchase or rental of any interest in any such area of land, water, or land and water.

Additional Responsibility: In 1989, the Commission acquired the additional responsibility of approving project funding under the North American Wetlands Conservation Act. This Act provides Federal funding to encourage partnerships to protect, enhance, restore, and manage wetlands and other habitats for migratory birds and other fish and wildlife. The North American Wetlands Conservation Council, which was created by the legislation, submits project recommendations to the Commission for funding approval.

2015 Membership

Hon. Sally Jewell Secretary of the Interior, Chair

Hon. Tom Vilsack Secretary of Agriculture

Hon. Gina McCarthy
Administrator, Environmental
Protection Agency

Hon. Thad Cochran Senator from Mississippi Hon. Martin Heinrich Senator from New Mexico

Hon. Robert J. Wittman Representative from Virginia

Hon. Mike Thompson Representative from California

A Eric Alvarez Secretary to the Commission Telephone: 703/358-1716

The Migratory Bird Conservation Fund

The Migratory Bird Hunting and Conservation Stamp Act of March 18, 1934 (Duck Stamp Act), created the Migratory Bird Conservation Fund (MBCF) to provide the Department of the Interior with monies to acquire migratory bird habitat.

There are three major sources of funds deposited into the MBCF account. The most well-known source is the revenue received from the sale of Migratory Bird Hunting and Conservation Stamps, commonly known as Duck Stamps, as provided for under the Duck Stamp Act. The other two major sources include appropriations authorized by the Wetlands Loan Act of October 4, 1961, as amended, and import duties collected on arms and ammunition, as provided for under the Emergency Wetlands Resources Act of 1986. The MBCF is further supplemented by the proceeds from the sale of products and from rights-of-way granted across national wildlife refuges, disposals of refuge land, and reverted Federal Aid funds.

The MBCF finances two Fish and Wildlife Service land acquisition programs that are administered by the Division of Realty. The first program acquires waterfowl habitat in major migratory bird conservation areas under the authority of the Migratory Bird Conservation Act of 1929 (MBCA). The second program acquires small natural wetlands, grasslands, and interests in wetlands and grasslands, known as Waterfowl Production Areas (WPAs), under the authority of the Duck Stamp Act. WPAs are located primarily in the Prairie Pothole Region of the upper Midwest region of the United States.

In accordance with the Federal Duck Stamp Act of 2014 (Pub. L. 113-264), which amended the Duck Stamp Act, all amounts in excess of \$15 received from the sale of each Duck Stamp are deposited into a MBCF subaccount that can only be used for conservation easement acquisition. This Act also established reporting requirements for MBCF expenditures, and requires the Service to identify areas open and closed to hunting and fishing.

Fiscal year 2015 collections totaled \$75,299,617, including \$12,136,401 from fiscal year 2014 carryover and \$4,956,526 in returned fiscal year 2014 sequestration funding. Of the total, \$69,774,705 was available for obligation during fiscal year 2015, including \$69,163,990 from MBCF collections and \$610,715 in reverted Federal Aid Wildlife Restoration grant money. The remaining funds, deposited at the end of the fiscal year, will carry over for use in fiscal year 2016, along with other unobligated funds.

Fiscal year 2015 obligations for MBCF land acquisition totaled \$66,077,620. Obligations included \$15,667,245 to acquire lands at migratory bird refuges, and \$48,278,225 to acquire WPAs. Printing expenses for the Federal Duck Stamp and other overhead costs make up the remaining \$2,132,151. The unobligated balance of \$9,221,997, along with \$4,535,605 in returned sequestered fiscal year 2015 funding, will be available for obligation during fiscal year 2016.

MBCF Collections and Obligations for Fiscal Year 2015

	Funding Available	Total Funding
	For Obligation	(as of 9/30/2015)
	(as of 9/10/2015)	
Carryover from FY 2014	\$12,136,401	\$12,136,401
Return of Sequestered FY 2014 Funds***	\$4,956,526	\$4,956,526
Federal Duck Stamps	\$24,890,389	\$24,890,389
Import Duties on Arms/Ammunition	\$25,684,154	\$25,684,154
Proceeds from Right-of-Way Permits	\$1,369,239	\$1,369,239
Proceeds from Land Sales	\$127,280	\$127,280
MBCF Collections (as of 9/10/2015)	\$69,163,990	\$69,163,990
Reverted Federal Aid Funds	\$610,715	\$610,715
Funding Available for Obligation	\$69,774,705	\$69,774,705
End of FY Deposit: Import Duties		\$10,039,752
End of FY Deposit: Federal Duck Stamps		\$20,765
Sequestered FY 2015 Funds***		(\$4,535,605)
Total Collections		\$75,299,617

MBCF Obligations for Fiscal Year 2015	
	$Funding\ Obligated$
Land Acquisition Costs	
Refuge Land Costs*	(\$11,063,799)
Refuge Easement Costs*	(\$880,900)
Refuge Acquisition Costs**	(\$3,722,546)
WPA Land Costs*	(\$694,508)
WPA Easement Costs*	(\$41,503,623)
WPA Acquisition Costs**	(\$6,080,094)
Overhead Costs	
MBCC Meeting Expenses	(\$6,617)
U.S. Postal Service Duck Stamp Costs	(\$625,162)
National Realty Space Costs	(\$454,485)
Enterprise Shared Costs	(\$1,045,886)
Total Obligations	(\$66,077,620)

MBCF Funding for Obligation in Fiscal Year 2016	
	$Funding\ for\ FY\ 2016$
FY 2015 Total Funding (Collections)	\$75,299,617
FY 2015 Total Obligations	(\$66,077,620)
Carryover into FY 2016	\$9,221,997
Return of Sequestered FY 2015 Funds***	\$4,535,605
Total Funding for Obligation in FY 2016	\$13,757,602

 $^{* \} Payments \ to \ landowners \ for \ a \ real \ property \ interest.$

^{**} Includes incidental costs for contracted appraisals, surveys, title work, etc., and salaries for Realty personnel (Realty Specialists, Legal Instruments Examiners, etc.) working on MBCF land acquisitions.

*** Per the MBCA and section 251A of the Balanced Budget and Emergency Deficit Control Act, 2 U.S.C. 901a, a portion of the MBCF is sequestered each year and then returned the following year:

MBCF Land Acquisitions for Fiscal Year 2015

Land Acquired by Purchase, Permanent Easement, or Lease

Refuge Acquisition Program

Fee Title Acquisitions			
Area	State	Acres	Cost
Bear River NWR	Utah	359	\$1,080,400
Black Bayou Lake NWR	Louisiana	804	\$2,010,350
Blackwater NWR	Maryland	510	\$1,275,000
Cache River NWR	Arkansas	909	\$2,000,000
Red River NWR	Louisiana	1,456	\$1,930,000
San Bernard NWR	Texas	408	\$1,197,280
Tensas River NWR	Louisiana	1,146	\$1,000,000
Trinity River NWR	Texas	710	\$769,200
Turnbull NWR	Washington	303	\$455,000
Upper Ouachita NWR	Louisiana	401	\$560,743
Total		7,006	\$12,277,973
Permanent Easement Acquisitions			
Area	State	Acres	Cost
Grasslands WMA	California	502	\$1,000,900
Total		502	\$1,000,900
Leases			
Area	State	Acres	Cost
Dahomey NWR	Mississippi	260	\$10,790
Lacassine NWR	Louisiana	640	\$25,600
Panther Swamp NWR	Mississippi	640	\$19,200
Red Rock Lakes NWR	Montana	6,314	\$24,100
St. Catherine Creek NWR	Mississippi	502	\$19,600
Total		8,356	\$99,290
Refuge Acquisition Program Net Total		15,864	\$13,378,163

Note: Through a land exchange with the State of North Dakota, the Service acquired 3.16 acres at the Barnes County WPA, and divested 6.66 acres at J. Clark Salyer NWR. Also, at Ouray NWR in the State of Utah, the Service did not renew a lease on 344.60 acres.

MBCF Land Acquisitions for Fiscal Year 2015, (continued)
Land Acquired by Purchase,
Permanent Easement, or Lease

Small Wetlands Acquisition Program

 $Water fowl\ Production\ Areas$

Permanent Easement Acquisitions		
State	Acres	Cost
Minnesota	1,818	\$3,677,200
Montana	5,636	\$972,803
North Dakota	12,211	\$16,974,700
South Dakota	21,529	\$19,825,280
Total	41,194	\$41,449,983
Fee Title Acquisitions		
State	Acres	Cost
Minnesota	8	\$210,000
North Dakota	79	\$152,525
South Dakota	82	\$197,150
Total	169	\$559,675
Leases		
State	Acres	Cost
Montana	1,560	\$8,483
Total	1,560	\$8,483
Small Wetlands Acquisition Program Net Total	42,923	\$42,018,141
Grand Total	58,787	\$55,396,304

Migratory Bird Conservation Act: MBCC Approvals for Fiscal Year 2015

The Migratory Bird Conservation Commission approved 14 Migratory Bird Conservation Act proposals recommended for funding by the Secretary of the Interior in fiscal year 2015. Commission approvals included a 96,561-acre area boundary approval, boundary addition approvals totaling 106,081 acres, and price approvals or re-approvals to purchase or lease 19,318 acres for \$15,302,179. All proposals were approved in writing by a Governor or the appropriate State agency in the State where the land is located.

New Area Boundary and Price Approval					
Area	State	$Approval\ Date$	$Boundary \\ ApprovalAcres$	$\begin{array}{c} \textit{Price Approval} \\ \textit{Acres} \end{array}$	Price Approva Cos
Felsenthal NWR	Arkansas	04/29/15	96,561	1,383	\$1,991,35
Boundary Addition and Price Approvals					
Area	State	$Approval\ Date$	$Boundary\\ AdditionAcres$	$PriceApproval\ Acres$	Price Approva Cos
Brazoria NWR	Texas	09/09/15	+525	1,090	\$1,962,000
Cache River NWR	Arkansas	04/29/15	+102,000	909	\$2,000,000
Klamath Marsh NWR	Oregon	09/09/15	+60	400	\$400,000
Laguna Atascosa NWR	Texas	04/29/15	+1,778	1,778	\$1,000,000
Mackay Island NWR	North Carolina	04/29/15	+1,358	288	\$944,90
San Bernard NWR	Texas	04/29/15	+360	360	\$1,080,480
Total			+106,081	4,825	\$7,387,38
Price Approvals					
Area	State	$Approval\ Date$	$Boundary \\ ApprovalAcres$	$\begin{array}{c} PriceApproval\\ Acres \end{array}$	Price Approva Cos
Blackwater NWR	Maryland	09/09/15		758	\$2,235,00
Cat Island NWR	Louisiana	04/29/15		383	\$728,60
Tulare Basin WMA (easement)	California	09/09/15		205	\$580,00
Turnbull NWR	Washington	09/09/15		821	\$1,298,00
Upper Ouachita NWR	Louisiana	04/29/15		861	\$1,008,68
Total				3,028	\$5,850,28
Price Re-Approvals					
Area	State	$Approval\ Date$	$Boundary \\ ApprovalAcres$	Price Re-Approval Acres	Price Re-Approva Cos
Red Rock Lakes NWR (lease)	Montana	04/29/15		9,580	\$53,56
St. Catherine Creek NWR (lease)	Mississippi	04/29/15		502	\$19,60
Total				10,082	\$73,16
Grand Total			202,642	19,318	\$15,302,179

Migratory Bird Conservation Act: New Area Boundary and Boundary Addition Approvals for Fiscal Year 2015

New Area Boundary Approval

Felsenthal National Wildlife Refuge Ashley, Bradley, and Union Counties, Arkansas

Boundary Addition Approvals

Brazoria National Wildlife Refuge Brazoria County, Texas

Cache River National Wildlife Refuge Cross, Jackson, Monroe, Poinsett, Prairie, and Woodruff Counties, Arkansas

Klamath Marsh National Wildlife Refuge Klamath County, Oregon

Laguna Atascosa National Wildlife Refuge Cameron and Willacy Counties, Texas

Mackay Island National Wildlife Refuge Currituck County, North Carolina



Felsenthal National Wildlife Refuge

Ashley, Bradley, and Union Counties, Arkansas

On April 29, 2015, the Migratory Bird Conservation Commission approved the 96,561-acre Felsenthal National Wildlife Refuge boundary, and granted price approval for the fee title acquisition of 1,383 acres.

The Felsenthal NWR is located approximately 5 miles north of Huttig, Arkansas. The refuge encompasses bottomland hardwood forest, pine, and pine/hardwood mixed forests, shrubscrub habitats, moist soil areas, and open

water. Thousands of waterfowl winter in the area, including mottled ducks, mallards, northern pintails, gadwalls, wigeons, northern shovelers, blue- and green-winged teals, and ruddy ducks.

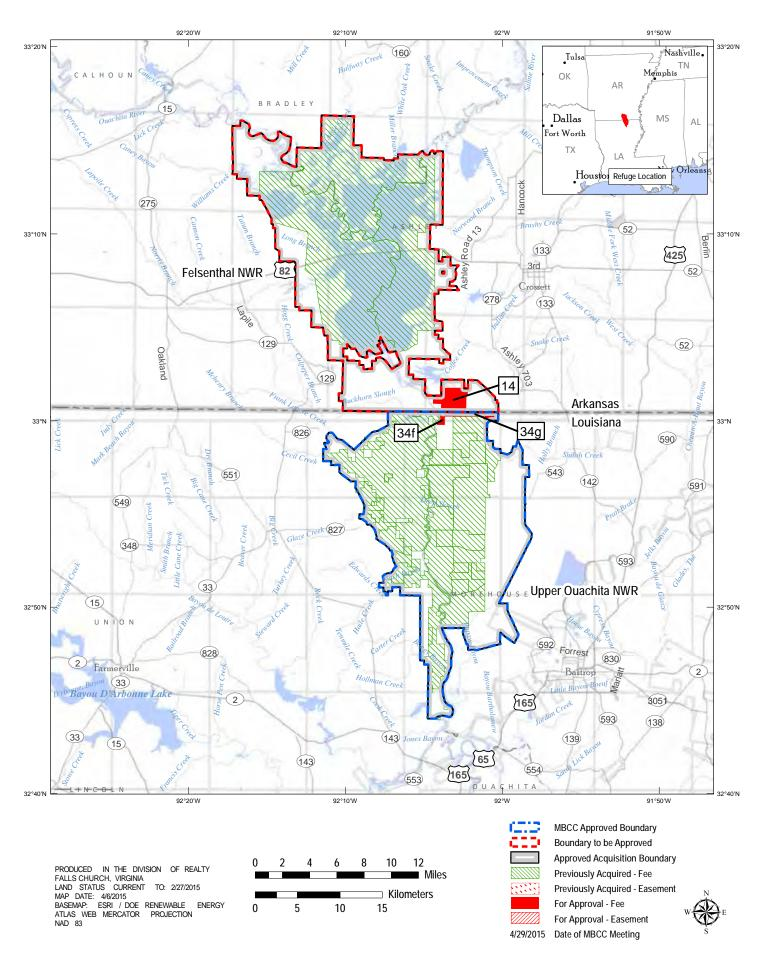
The 1,383 acres approved for acquisition consist primarily of bottomland hardwoods. The property is part of a larger 9,256-acre ownership that straddles the Arkansas-Louisiana state line. The property spans the Felsenthal NWR acquisition boundary

in Arkansas and the Upper Ouachita NWR acquisition boundary in Louisiana; acquisition connects these two refuges. Management of the property will focus on protecting habitats for waterfowl, wading birds, neo-tropical migrants, and other wildlife that depend on bottomland hardwood forests, and providing opportunities for compatible public uses, such as environmental education, interpretation, and wildlife-oriented recreation, including hunting and fishing.



Felsenthal NWR

New Area Boundary Approval: $Felsenthal\ National\ Wildlife\ Refuge$



Brazoria National Wildlife Refuge

Brazoria County, Texas

On September 9, 2015, the Migratory Bird Conservation Commission granted boundary approval for 525 acres at the Brazoria National Wildlife Refuge, and price approval for the fee title acquisition of 1,090 acres.

The Brazoria NWR is located in Brazoria County, Texas, northeast of Freeport. The 44,000-acre refuge includes a rich and productive Freshwater Lake and Slop Bowl tidal wetlands area,

which supports thousands of wintering waterfowl, including northern pintails, gadwalls, widgeons, northern shovelers, blue- and green-winged teals, and ruddy ducks. In addition, the area provides breeding and molting habitat for mottled ducks, black-bellied whistling ducks, and fulvous whistling ducks.

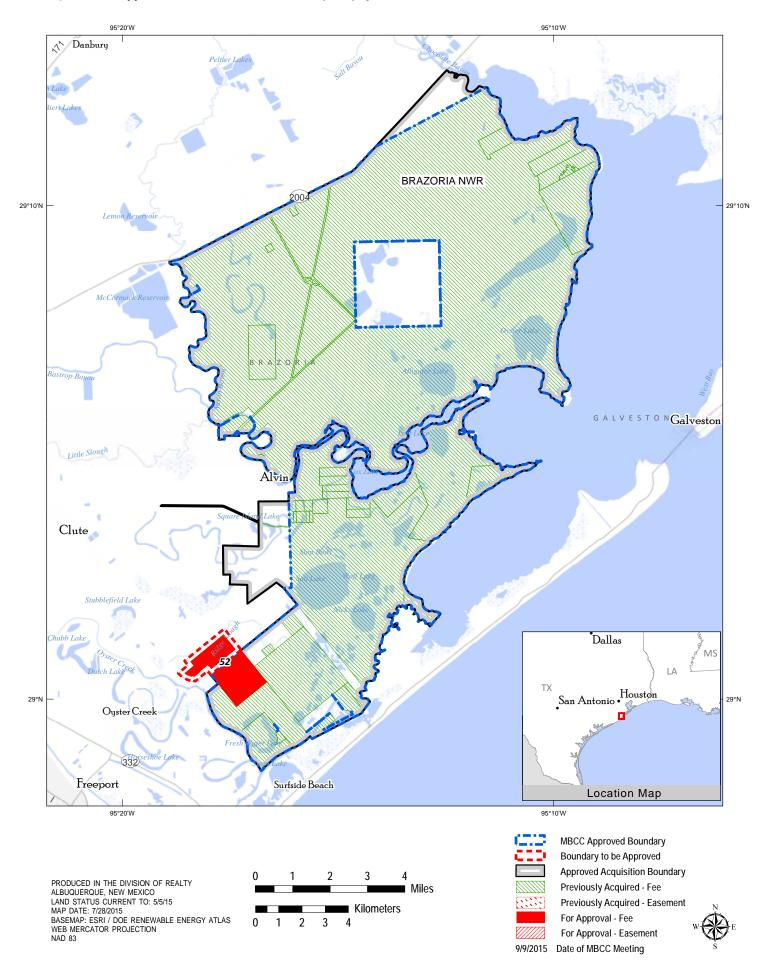
The 1,090 acres approved for acquisition consist mainly of tidal wetlands. The Service plans to restore native marsh

grasses and manage the tract as habitat for waterfowl, wading birds, neo-tropical migrants, and other wildlife that depend on cordgrass prairie and fresh and saltwater marsh. The Service also plans to offer compatible public uses such as hunting, fishing, wildlife observation, and environmental education and interpretation.



Brazoria NWR

Boundary Addition Approval: $Brazoria\ National\ Wildlife\ Refuge$



Cache River National Wildlife Refuge

Cross, Jackson, Monroe, Poinsett, Prairie, and Woodruff Counties, Arkansas

On April 29, 2015, the Migratory Bird Conservation Commission granted boundary approval for 102,000 acres at the Cache River National Wildlife Refuge, and price approval for the fee title acquisition of 909 acres.

The Cache River NWR is located in northeast Arkansas in the lower Cache River Basin, approximately 60 miles east-northeast of Little Rock. The refuge encompasses some of the largest remaining blocks of bottomland hardwood forest in the Lower Mississippi Valley, and some of the largest expanses of forested wetlands on any

tributary within the Mississippi Alluvial Valley. Designated by the RAMSAR convention as a Wetland of International Importance, the refuge supports one of the largest concentrations of mallards anywhere in North America, and also supports northern pintails, teals, Canada geese, and other migratory waterfowl species.

The 909 acres approved for acquisition contain a mix of mature bottomland forest habitats that flood during the winter months, providing excellent waterfowl habitat. The property also includes large fields that were recently

restored to native bottomland hardwoods and will connect to existing forest blocks. Acquisition will enhance the Service's bottomland hardwood conservation and restoration efforts by enlarging the Cache River NWR and connecting habitat blocks within the important wetland corridor of Bayou DeView. The Service will restore this property to its full wildlife and public recreational potential, creating a larger block of contiguous forestland managed for waterfowl and other migratory birds, and allowing the Service to restore important hydrologic functions in the lower Cache River watershed.



Cache River NWR

Boundary Addition Approval: $Cache\ River\ National\ Wildlife\ Refuge$ 91°40'W 91°30'W 91°20'W 91°10'W 91°W 90°50'W 90°40'W 35°50'N 35°50'N 71 Jonesboro 63 TONE 167 67 POINSET 35°30'N 35°30'N 35°20'N 64 WHITE CROSS [64] 64 35°10'N 35°10'N [70] 0 FRANCIS 35°N 40 See Detail 908 9080 34°50'N 34°50'N Kansas City KS 908a MO Hazen Nashvill Tuls 79 908b ОК 34°40'N 34°40'N Dallas ΑL Refuge Location TX Detail "A' ANSAS 91°50'W 91°40'W 91°30'W 91°20'W 91°10'W 91°W 90°50'W MBCC Approved Boundary Boundary to be Approved Approved Acquisition Boundary 25 PRODUCED IN THE DIVISION OF REALTY FALLS CHURCH, VIRGINIA LAND STATUS CURRENT TO: 2/27/2015 MAP DATE: 4/7/2015 SASEMAP: ESRI / DOE RENEWABLE ENERGY ATLAS WEB MERCATOR PROJECTION NAD 83 5 10 15 20 30 Previously Acquired - Fee Miles Previously Acquired - Easement ☐ Kilometers For Approval - Fee 10 20 30 For Approval - Easement

4/29/2015 Date of MBCC Meeting

Klamath Marsh National Wildlife Refuge

Klamath County, Oregon

On September 9, 2015, the Migratory Bird Conservation Commission granted boundary approval for 60 acres at the Klamath Marsh National Wildlife Refuge, and price approval for the fee title acquisition of 400 acres.

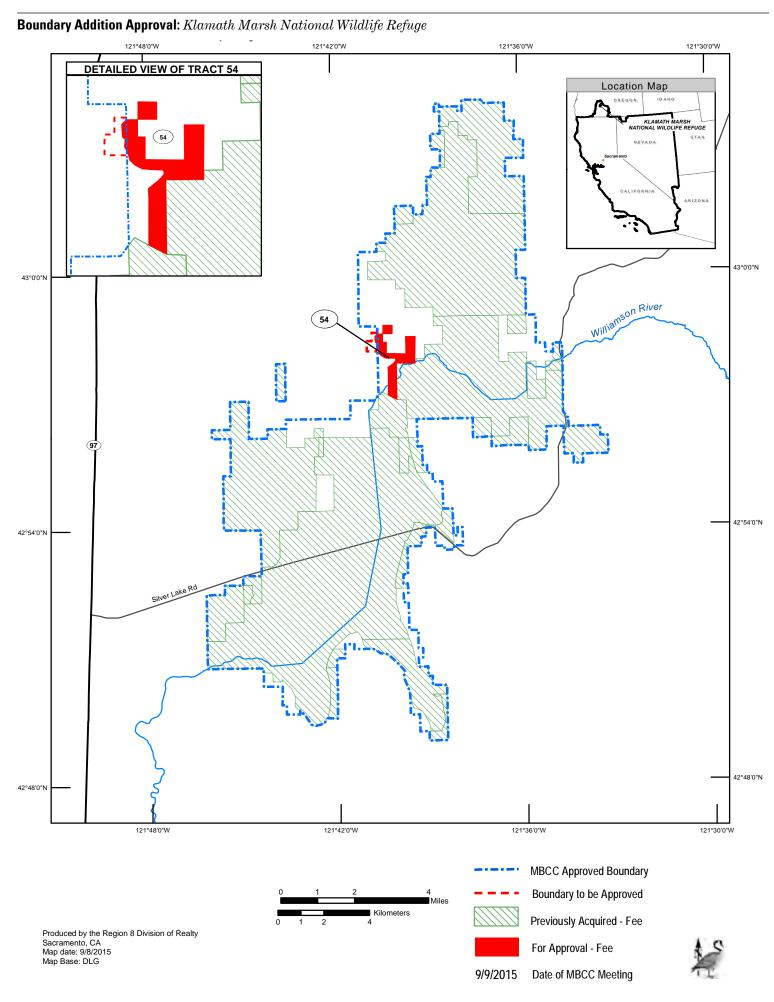
The Klamath Marsh NWR is located in the Klamath Basin of southern Oregon, approximately 60 miles north of Klamath Falls. The refuge provides migration and nesting habitat for many waterfowl species, including mallards, pintails, gadwalls, cinnamon teals, redheads, ruddys, Canada geese, and white-fronted geese. The refuge is also an important migration and nesting area for greater sandhill cranes and bald eagles.

The 400 acres approved for acquisition consist primarily of permanent marsh composed of cattail and hardstem bulrush. This large natural marsh provides important nesting, feeding, and resting habitat for waterfowl. The Service will continue to work with others to preserve, restore, and enhance the natural hydrology and biological integrity

of Klamath Marsh and the associated uplands as habitat for migratory birds and other indigenous wildlife. The tract will also provide public access through abutting refuge lands.



Klamath Marsh NWR



Laguna Atascosa National Wildlife Refuge

Cameron County, Texas

On April 29, 2015, the Migratory Bird Conservation Commission granted boundary and price approval for the fee title acquisition of 1,777.8 acres at the Laguna Atascosa National Wildlife Refuge.

Located in Cameron and Willacy counties, Texas, the Laguna Atascosa NWR is part of a highly productive and valuable hyper-saline wetland complex that provides wintering, migration, and resident habitat for waterfowl, shorebirds, wading birds, neo-tropical migratory birds, and other wetland-dependent wildlife species. The refuge supports thousands of redhead ducks, mottled ducks, northern pintails, Canada geese, American widgeons, and mallards. The redhead duck population that winters on the refuge is the largest single concentration of redhead ducks in the country.

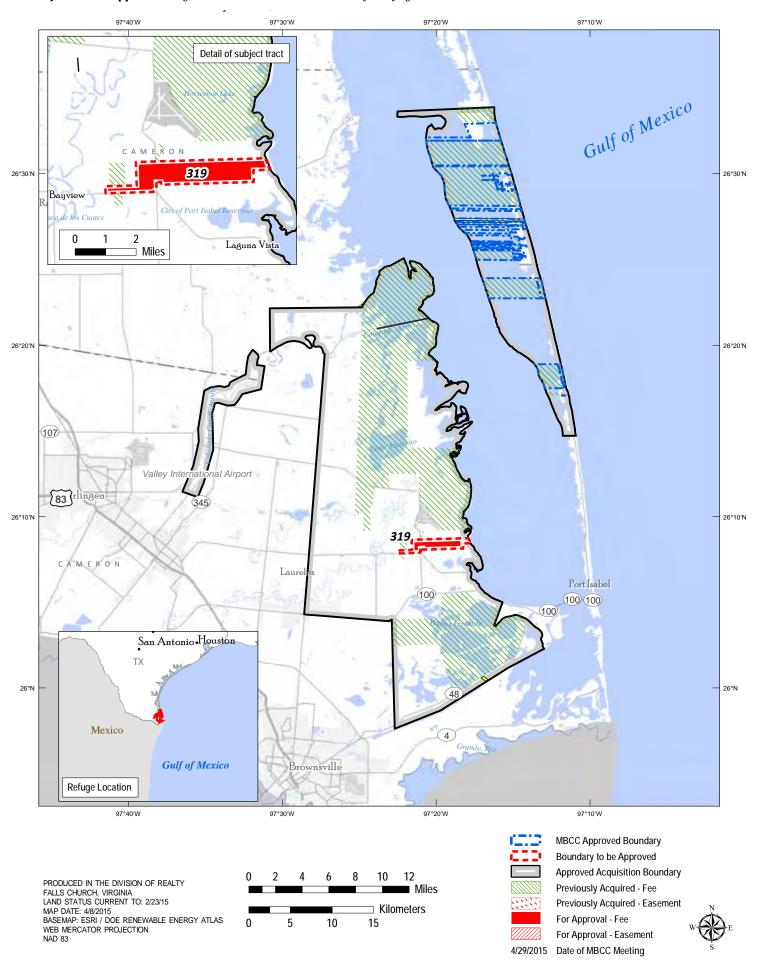
The 1,777.8 acres approved for acquisition include bay frontage along the Laguna Madre and coastal prairie wetlands. Acquisition will help create a corridor

linking the Refuge's main unit with its Bahia Grande unit. The Conservation Fund agreed to purchase the \$4,500,000 property and then sell it to the Service in a bargain sale, for \$1,000,000. The property is former pasture with public recreational opportunities, and, without this acquisition, the risk of future development would be high. The Service plans to manage most of the property for compatible, wildlife-dependent public recreational activities such as hunting, fishing, wildlife observation, and environmental education.



Laguna Atascosa NWR

$\textbf{Boundary Addition Approval:} \ Laguna\ Atascosa\ National\ Wildlife\ Refuge$



Mackay Island National Wildlife Refuge

Currituck County, North Carolina

On April 29, 2015, the Migratory Bird Conservation Commission granted boundary approval for 1,358 acres at the Mackay Island National Wildlife Refuge, and price approval for the fee title acquisition of 288 acres.

The Mackay Island NWR is located in the northern portion of Currituck Sound and the southern portion of Back Bay on a peninsula that juts into the Sound. Refuge habitats range from fresh and brackish marsh to upland and lowland Eastern pine hardwood forest. These habitats support a breeding population of wood ducks, and attract concentrations of wintering waterfowl, including black ducks, Canada geese, tundra swans, pintails, green- and blue-winged teals, shovelers, gadwalls, and wigeons, as well as migrating shorebirds and wading birds.

The 288 acres approved for acquisition consist primarily of marshland that was once part of a historical hunting lodge called "The Flyway." The tract will expand the area that is heavily used by

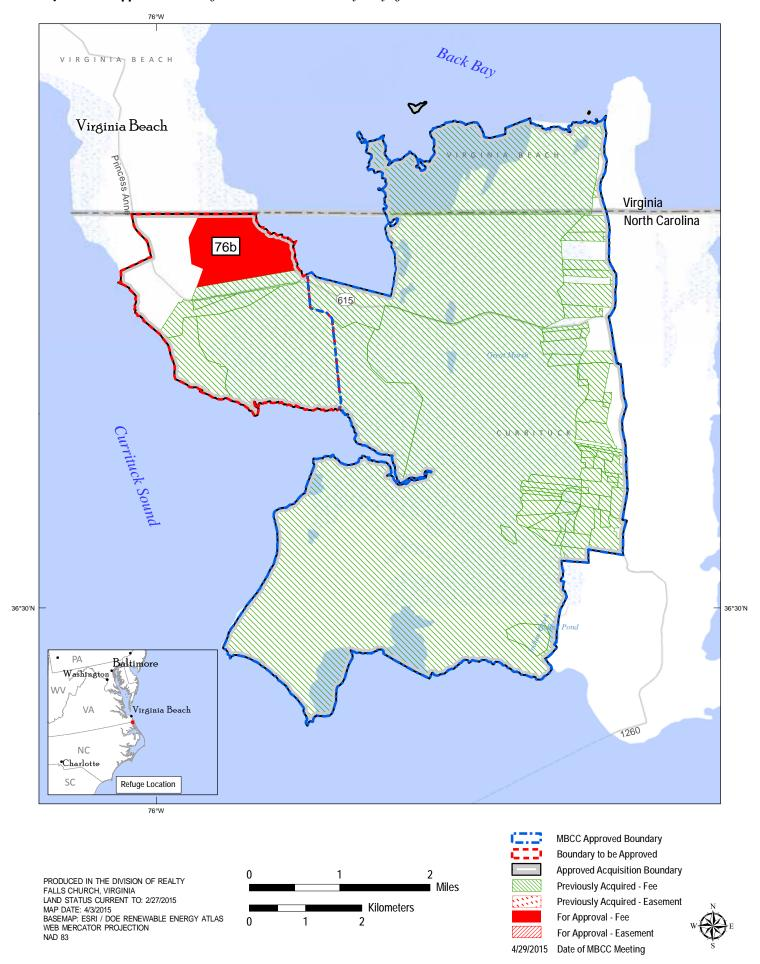
migrating and wintering waterfowl for feeding, resting, and roosting.

Where compatible with refuge objectives, the refuge offers public recreational opportunities, including bird watching, nature photography, wildlife observation, and other wildlife-oriented recreation.



Mackay NWR

Boundary Addition Approval: Mackay Island National Wildlife Refuge



San Bernard National Wildlife Refuge

Fort Bend County, Texas


On April 29, 2015, the Migratory Bird Conservation Commission granted boundary and price approval for the fee title acquisition of 360.16 acres at the Austin's Woods Unit of the San Bernard National Wildlife Refuge.

The Austin's Woods Unit is located 50 miles south of Houston, Texas. It is a productive and valuable wetland complex that provides habitat for migrating, wintering, and resident waterfowl, wading birds, neo-tropical migratory birds, and other wetland-dependent

wildlife species. Thousands of waterfowl winter in the area, including mottled ducks, mallards, northern pintails, gadwalls, widgeons, northern shovelers, blue- and green-winged teals, blackbellied whistling ducks, and ruddy ducks.

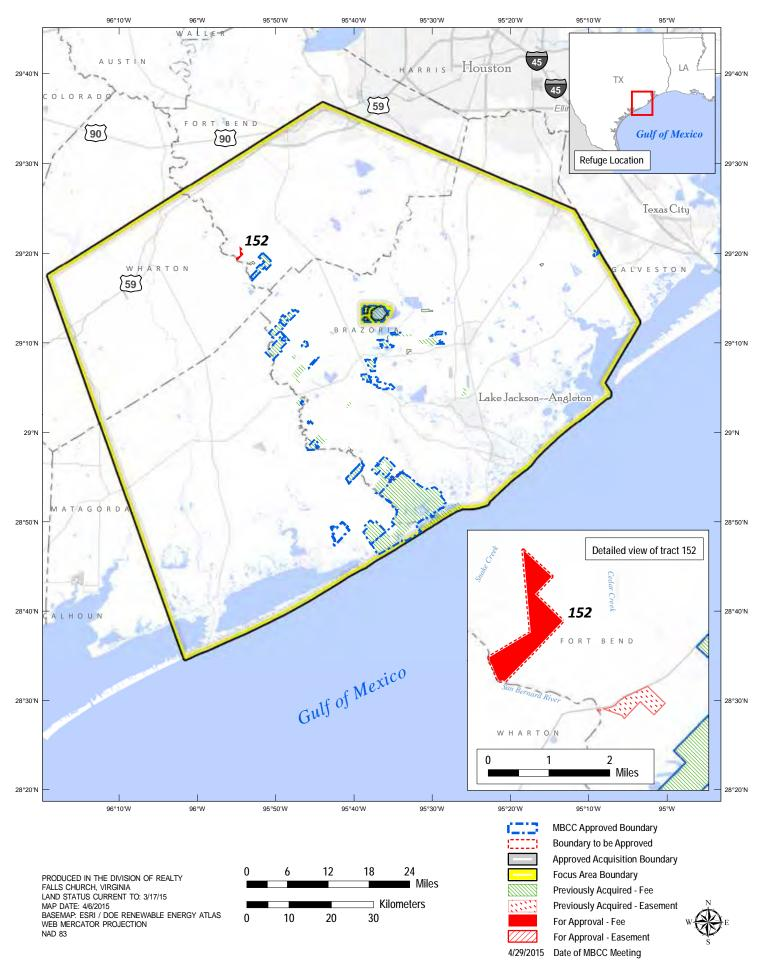
The tract approved for acquisition has river frontage on the San Bernard River. River front tracts are in high demand for development, including subdivision, which fragments habitat. The Service will manage the tract as habitat for waterfowl, wading birds, neo-tropical

migrants, and other wildlife. The Service also plans to offer compatible public uses such as hunting, fishing, wildlife observation, and environmental education and interpretation.



San Bernard NWR

Boundary Addition Approval: $San\ Bernard\ National\ Wildlife\ Refuge$



Status of Wetlands Conservation Projects for Migratory Bird Conservation

The information contained in these tables reflect acquisitions and dispositions of land and interests in land that were purchased with Migratory Bird Conservation Fund monies or acquired under the authority of the Migratory Bird Conservation Act. The tables also include other migratory bird areas such as those that were transferred to the Fish and Wildlife Service under the authority of the Transfer of Certain Real Property for Wildlife Conservation Purposes Act of 1948 (Pub. L. 80-537) to carry out a migratory bird management program.

Notes on Tables 1 and 2

In an ongoing effort to improve data quality, the Service has revised slightly the figures in Tables 1 and 2 from previous reports. For example, the Service may acquire a fee interest in lands in which it previously held a less-than-fee interest (lease or easement); accordingly, the number of lease or easement acres will decrease, and the number of fee acres will increase. The acreage appearing in the Approvals section of this report will not appear in Tables 1 or 2 until after the Service

expends the funds and acquires the tracts. Also, a newly approved refuge will not appear on Table 1 until the Service acquires the first tract(s).

Refer to the Annual Report of Lands of the U.S. Fish and Wildlife Service for information on all lands and interests in land managed by the Service. This report is available from the U.S. Fish and Wildlife Service, Division of Realty at <www.fws.gov/refuges/realty>, or by calling 703/358-1713.



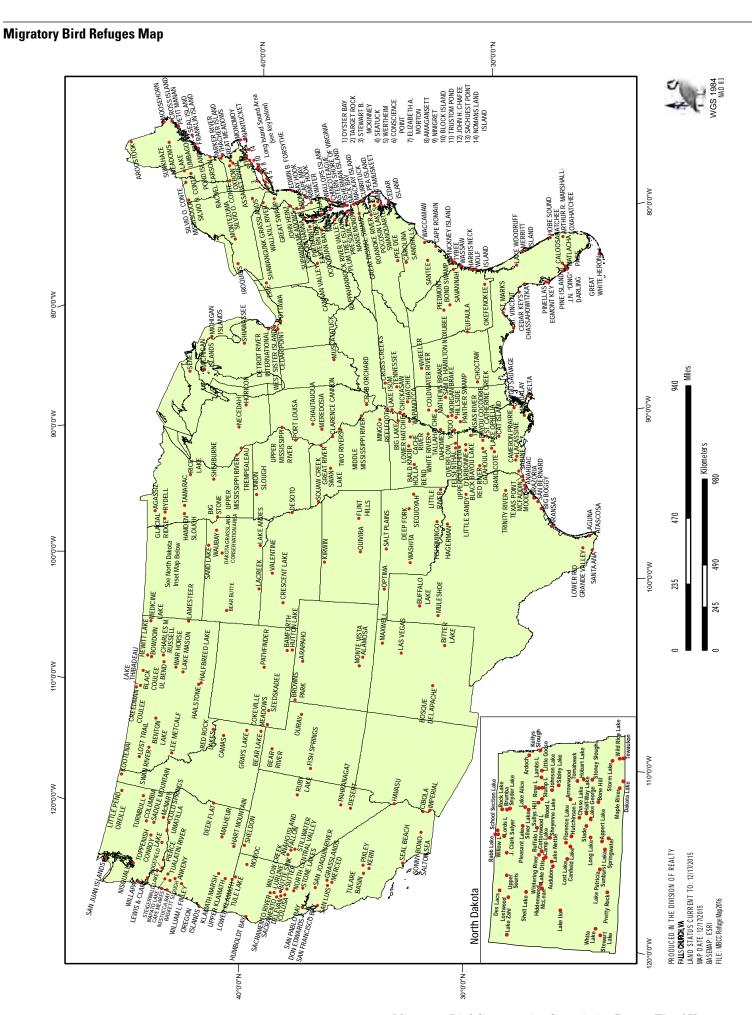


Table 1. Migratory Bird Refuges

		FIS	CAL YEAR MBC	F ACQUIS	ITION	CUMULATIVE TOTALS AT END OF FISCA				L YEAR	
		Fee	e Title	Easement or Lease			MB	All Other	Total		
04-4						Fee Title			nt or Lease	Acres	Acres
State and Unit		Acres	Cost	Acres	Cost	Acres	Cost	Acres	Cost		
Alabama		0.00	#0.00	0.00	**	0.00	Ф0.00	0.00	#0.00	4 040 00	4.040.00
Choctaw	(-)	0.00	\$0.00	0.00	\$0.00	0.00	\$0.00	0.00	\$0.00	4,218.00	4,218.00
Eufaula	(1) ***	0.00	\$0.00	0.00	\$0.00	0.00	\$0.00	0.00	\$0.00	7,953.19	7,953.19
FSA Interest AL	***	0.00	\$0.00	0.00	\$0.00	0.00	\$0.00	0.00	\$0.00	842.64	842.64
Wheeler		0.00	\$0.00	0.00	\$0.00	0.00	\$0.00	0.00	\$0.00	34,430.66	34,430.66
State Total	3	0.00	\$0.00	0.00	\$0.00	0.00	\$0.00	0.00	\$0.00	47,444.49	47,444.49
Arizona											
Cibola	(2)	0.00	\$0.00	0.00	\$0.00	0.00	\$0.00	0.00	\$0.00	13,199.34	13,199.34
Havasu	(2)	0.00	\$0.00	0.00	\$0.00	0.00	\$0.00	0.00	\$0.00	30,279.82	30,279.82
Imperial	(2)	0.00	\$0.00	0.00	\$0.00	0.00	\$0.00	0.00	\$0.00	17,809.76	17,809.76
State Total	3	0.00	\$0.00	0.00	\$0.00	0.00	\$0.00	0.00	\$0.00	61,288.92	61,288.92
Arkansas											
Bald Knob		0.00	\$0.00	0.00	\$0.00	4,748.40	\$3,427,000.00	0.00	\$0.00	10,273.95	15,022.35
Big Lake		0.00	\$0.00	0.00	\$0.00	562.91	\$31,854.69	0.25	\$3.00	10,483.79	11,046.95
Cache River		909.10	\$2,000,000.00	0.00	\$0.00	50,090.08	\$50,351,291.92	0.00	\$0.00	20,179.21	70,269.29
Dale Bumpers White River		0.00	\$0.00	0.00	\$0.00	10,684.67	\$5,923,070.37	252.87	\$22.00	149,220.71	160,158.25
Felsenthal		0.00	\$0.00	0.00	\$0.00	0.00	\$0.00	0.00	\$0.00	64,902.14	64,902.14
FSA Interest AR	***	0.00	\$0.00	0.00	\$0.00	0.00	\$0.00	0.00	\$0.00	3,461.90	3,461.90
Holla Bend		0.00	\$0.00	0.00	\$0.00	690.45	\$336,903.00	0.00	\$5,175.00	5,608.58	6,299.03
Overflow		0.00	\$0.00	0.00	\$0.00	13,416.75	\$10,943,020.50	9.60	\$0.00	0.00	13,426.35
Wapanocca		0.00	\$0.00	0.00	\$0.00	5,629.25	\$1,528,416.00	0.00	\$0.00	0.00	5,629.25
State Total	8	909.10	\$2,000,000.00	0.00	\$0.00	85,822.51	\$72,541,556.48	262.72	\$5,200.00	264,130.28	350,215.51
California											
Butte Sink		0.00	\$0.00	0.00	\$0.00	514.98	\$1,650,700.00	10,310.64	\$12,816,903.00	217.88	11,043.50
Cibola	(3)*	0.00	\$0.00	0.00	\$0.00	0.00	\$0.00	0.00	\$0.00	5,245.33	5,245.33
Colusa		0.00	\$0.00	0.00	\$0.00	2,384.74	\$107,313.30	0.00	\$0.00	1,655.24	4,039.98
Delevan		0.00	\$0.00	0.00	\$0.00	5,796.54	\$2,345,739.00	0.00	\$175,000.00	0.00	5,796.54
Don Edwards San Fran. Bay		0.00	\$0.00	0.00	\$0.00	0.00	\$0.00	0.00	\$0.00	29,371.43	29,371.43
FSA Interest CA	***	0.00	\$0.00	0.00	\$0.00	0.00	\$0.00	0.00	\$0.00	6,685.64	6,685.64
Grasslands		0.00	\$0.00	501.80	\$1,000,900.00	6,442.28	\$9,158,896.00	74,088.00	\$42,665,714.00	14,045.81	94,576.09
Havasu	(3)*	0.00	\$0.00	0.00	\$0.00	0.00	\$0.00	0.00	\$0.00	7,235.34	7,235.34
Humboldt Bay		0.00	\$0.00	0.00	\$0.00	2,884.34	\$6,492,650.00	0.00	\$0.00	667.55	3,551.89
Imperial	(3)*	0.00	\$0.00	0.00	\$0.00	0.00	\$0.00	0.00	\$0.00	8,198.19	8,198.19
Kern		0.00	\$0.00	0.00	\$0.00	10,543.86	\$579,912.00	0.00	\$0.00	705.31	11,249.17
Lower Klamath	(4)	0.00	\$0.00	0.00	\$0.00	4.530.53	\$3,390,123.00	0.00	\$0.00	39,764.02	44,294.55
Merced		0.00	\$0.00	0.00	\$0.00	3,803.82	\$2,180,000.00	0.00	\$0.00	1.76	3,805.58
Modoc		0.00	\$0.00	0.00	\$0.00	5,359.58	\$1,077,634.19	0.00	\$0.00	1,731.65	7,091.23
North Central Valley		0.00	\$0.00	0.00	\$0.00	1,033.28	\$4,445,531.00		\$14,729,148.00	7,365.52	17,845.12
Pixley		0.00	\$0.00	0.00	\$0.00	0.00	\$0.00	0.00	\$0.00	7,285.00	7,285.00
Sacramento		0.00	\$0.00	0.00	\$0.00	10,775.61	\$150,498.00	0.00	\$0.00	43.39	10,819.00
Sacramento River		0.00	\$0.00	0.00	\$0.00	126.40	\$145,000.00	0.00	\$0.00	11,624.65	11,751.05
San Joaquin River		0.00	\$0.00	0.00	\$0.00	1,239.18	\$7,030,819.00	366.55	\$3,576,435.00	9,791.43	11,397.16
San Luis		0.00	\$0.00	0.00	\$0.00	7,422.41	\$2,171,055.00	703.00	\$2,284,000.00	10,337.00	18,462.41
San Pablo Bay		0.00	\$0.00	0.00	\$0.00	248.00	\$243,400.00	0.00	\$0.00	18,471.82	18,719.82
Seal Beach		0.00	\$0.00	0.00	\$0.00	0.00	\$0.00	0.00	\$0.00	910.71	910.71
Sonny Bono Salton Sea		0.00	\$0.00	0.00	\$0.00	9,342.14	\$294,461.80	637.00	\$1,089.27	27,679.73	37,658.87
Stone Lakes		0.00	\$0.00	0.00	\$0.00	214.61	\$1,240,000.00	138.56	\$365,800.00	6,188.40	6,541.57
Sutter		0.00	\$0.00	0.00	\$0.00	2,590.16	\$291,281.80	0.00	\$3,850.00	0.00	2,590.16
Tulare Basin		0.00	\$0.00	0.00	\$0.00	0.00	\$0.00	3,905.30	\$7,502,518.00	169.44	4,074.74
Tule Lake		0.00	\$0.00	0.00	\$0.00	0.00	\$0.00	0.00	\$0.00	39,116.58	39,116.58
Willow Creek-Lurline		0.00	\$0.00	0.00	\$0.00	0.00	\$0.00	5,786.70	\$7,173,433.00	77.41	5,864.11
State Total	24	0.00	\$0.00	501.80	\$1,000,900.00	75,252.46	\$42,995,014.09	105,382.07	\$91,293,890.27	254,586.23	435,220.76
Colorado		0.00	ψ0.00	001.00	Ţ.,000,000.00	, U,LUL. 70	Ţ.= 000 017100			_5 1,030.20	.30,220.70
Alamosa		0.00	\$0.00	0.00	\$0.00	10,904.78	\$2,377,463.16	0.00	\$24,035.90	1,121.59	12,026.37
Arapaho		0.00	\$0.00	0.00	\$0.00	17,811.33	\$4,798,286.00	23.23	\$35,358.66	7,686.84	25,521.40
· · · · · · · · · · · · · · · · · · ·		0.00									-
Browns Park	***		\$0.00	0.00	\$0.00	5,275.63	\$614,976.00	0.00	\$68,118.76	6,874.25	12,149.88
FSA Interest CO		0.00	\$0.00	0.00	\$0.00	0.00	\$0.00	0.00	\$0.00	1,206.64	1,206.64
Monte Vista		0.00	\$0.00	0.00	\$0.00	13,950.66	\$2,241,750.00	0.00	\$0.00	883.33	14,833.99
State Total	4	0.00	\$0.00	0.00	\$0.00	47,942.40	\$10,032,475.16	23.23	\$127,513.32	17,772.65	65,738.28
Connecticut							*				
Stewart B. McKinney		0.00	\$0.00	0.00	\$0.00	361.24	\$2,263,560.00	0.00	\$0.00	585.94	947.18
State Total	1	0.00	\$0.00	0.00	\$0.00	361.24	\$2,263,560.00	0.00	\$0.00	585.94	947.18

Table 1. Migratory Bird Refuges

	FIS	CAL YEAR MBO	CF ACQUISI	TION	CUMULATIVE TOTALS AT END OF FISCAL				L YEAR	
	Fe	e Title	Easeme	nt or Lease	Fee	MBC Title		nt or Lease	All Other	Total
State and Unit	Acres	Cost	Acres	Cost	Acres	Cost	Acres	Cost	Acres	Acres
Delaware										
Bombay Hook	0.00	\$0.00	0.00	\$0.00	15,551.48	\$2,074,738.56	0.00	\$1.00	779.28	16,330.76
FSA Interest DE ***	0.00	\$0.00	0.00	\$0.00	0.00	\$0.00	0.00	\$0.00	2.60	2.60
Prime Hook	0.00	\$0.00	0.00	\$0.00	8,285.70	\$3,735,464.16	79.19	\$5,346.20	1,797.93	10,162.82
State Total 2	0.00	\$0.00	0.00	\$0.00	23,837.18	\$5,810,202.72	79.19	\$5,347.20	2,579.81	26,496.18
Florida										
Arthur R. Marshall Loxahatchee	0.00	\$0.00	0.00	\$0.00	2,549.77	\$118,511.97	0.00	\$0.00	141,404.00	143,953.77
Caloosahatchee	0.00	\$0.00	0.00	\$0.00	0.00	\$0.00	0.00	\$0.00	40.00	40.00
Cedar Keys Chassahowitzka	0.00	\$0.00 \$0.00	0.00	\$0.00 \$0.00	0.00 22,556.82	\$0.00 \$267,529.26	0.00	\$0.00 \$0.00	891.15 8,286.09	891.15 30,842.91
Egmont Key	0.00	\$0.00	0.00	\$0.00	0.00	\$0.00	0.00	\$0.00	328.30	328.30
FSA Interest FL ***	0.00	\$0.00	0.00	\$0.00	0.00	\$0.00	0.00	\$0.00	3,165.18	3,165.18
Great White Heron	0.00	\$0.00	0.00	\$0.00	1,326.54	\$906,195.00	0.00	\$0.00	116,395.99	117,722.53
Hobe Sound	0.00	\$0.00	0.00	\$0.00	0.00	\$0.00	0.00	\$0.00	1,027.13	1,027.13
J. N. Ding Darling	0.00	\$0.00	0.00	\$0.00	541.98	\$372,370.00	0.00	\$0.00	5,932.51	6,474.49
Lake Woodruff	0.00	\$0.00	0.00	\$0.00	18,413.39	\$1,340,310.75	0.00	\$0.00	2,745.63	21,159.02
Matlacha Pass	0.00	\$0.00	0.00	\$0.00	0.00	\$0.00	0.00	\$0.00	564.73	564.73
Merritt Island	0.00	\$0.00	0.00	\$0.00	0.00	\$0.00	0.00	\$0.00	139,196.47	139,196.47
Okefenokee (1)	0.00	\$0.00	0.00	\$0.00	0.00	\$0.00	0.00	\$0.00	3,694.92	3,694.92
Pine Island	0.00	\$0.00	0.00	\$0.00	0.00	\$0.00	0.00	\$0.00	608.48	608.48
Pinellas	0.00	\$0.00	0.00	\$0.00	0.00	\$0.00	0.00	\$0.00	394.35	394.35
St. Marks	0.00	\$0.00	0.00	\$0.00	30,742.44	\$101,704.79	0.00	\$0.00	41,347.30	72,089.74
St. Vincent State Total 16	0.00 0.00	\$0.00 \$0.00	0.00 0.00	\$0.00 \$0.00	12,358.20 88,489.14	\$2,035,000.00 \$5,141,621.77	0.00 0.00	\$0.00 \$0.00	135.66 466,157.89	12,493.86 554,647.03
Georgia	0.00	\$0.00	0.00	\$0.00	00,403.14	\$3,141,021.77	0.00	\$0.00	400,137.03	334,047.03
Bond Swamp	0.00	\$0.00	0.00	\$0.00	256.41	\$1,000,000.00	0.00	\$0.00	6,625.90	6,882.31
Eufaula (5)*	0.00	\$0.00	0.00	\$0.00	0.00	\$0.00	0.00	\$0.00	3,231.00	3,231.00
FSA Interest GA ***	0.00	\$0.00	0.00	\$0.00	0.00	\$0.00	0.00	\$0.00	4,974.52	4,974.52
Harris Neck	0.00	\$0.00	0.00	\$0.00	0.00	\$0.00	0.00	\$0.00	2,822.68	2,822.68
Okefenokee (6)*	0.00	\$0.00	0.00	\$0.00	345,208.87	\$867,318.12	0.00	\$0.00	54,425.58	399,634.45
Piedmont	0.00	\$0.00	0.00	\$0.00	473.97	\$44,000.00	0.00	\$0.00	34,491.93	34,965.90
Savannah (7)	0.00	\$0.00	0.00	\$0.00	8,013.39	\$1,705,352.40	0.00	\$0.00	6,150.09	14,163.48
Wassaw	0.00	\$0.00	0.00	\$0.00	0.00	\$0.00	0.00	\$0.00	10,053.30	10,053.30
Wolf Island	0.00	\$0.00	0.00	\$0.00	4,587.82	\$120,813.52	0.00	\$0.00	538.00	5,125.82
State Total 6	0.00	\$0.00	0.00	\$0.00	358,540.46	\$3,737,484.04	0.00	\$0.00	123,313.00	481,853.46
Idaho										
Bear Lake	0.00	\$0.00	0.00	\$0.00	626.57	\$212,279.30	0.00	\$1.00	17,582.09	18,208.66
Camas	0.00	\$0.00	0.00	\$0.00	10,437.00	\$202,700.84	0.00	\$0.00	220.19	10,657.19
Deer Flat (4) FSΔ Interest ID ***	0.00	\$0.00	0.00	\$0.00	242.89	\$26,415.50	0.00	\$0.00	11,172.06	11,414.95
FSA Interest ID *** Grays Lake	0.00	\$0.00 \$0.00	0.00	\$0.00 \$0.00	0.00 4,038.18	\$0.00 \$1,843,000.00	32.49	\$0.00 \$4,518.30	1,324.40 16,054.41	1,324.40 20,125.08
Kootenai	0.00	\$0.00	0.00	\$0.00	2,774.15	\$708,100.00	0.00	\$0.00	0.14	2,774.29
State Total 5	0.00	\$0.00	0.00	\$0.00 \$0.00	18,118.79	\$2,992,495.64	32.49	\$4,519.30	46.353.29	64,504.57
Illinois	5.50	45.30	2.20	75.30	,		320	÷ .,e . e . s	,	- 1,00 1.07
Chautauqua	0.00	\$0.00	0.00	\$0.00	44.54	\$2,525.38	0.00	\$0.00	6,543.45	6,587.99
Crab Orchard	0.00	\$0.00	0.00	\$0.00	651.07	\$0.00	0.00	\$0.00	43,324.46	43,975.53
FSA Interest IL ***	0.00	\$0.00	0.00	\$0.00	0.00	\$0.00	0.00	\$0.00	806.40	806.40
Great River (8)	0.00	\$0.00	0.00	\$0.00	1,559.87	\$353,202.72	0.00	\$0.00	6,410.76	7,970.63
Meredosia	0.00	\$0.00	0.00	\$0.00	0.00	\$0.00	0.00	\$0.00	3,398.46	3,398.46
Middle Mississippi River (8)	0.00	\$0.00	0.00	\$0.00	0.00	\$0.00	0.00	\$0.00	6,398.94	6,398.94
Port Louisa (19)	0.00	\$0.00	0.00	\$0.00	0.00	\$0.00	0.00	\$0.00	1,470.89	1,470.89
Two Rivers (8)	0.00	\$0.00	0.00	\$0.00	796.17	\$346,943.75	0.00	\$0.00	7,237.03	8,033.20
State Total 8	0.00	\$0.00	0.00	\$0.00	3,051.65	\$702,671.85	0.00	\$0.00	75,590.39	78,642.04
Indiana										
FSA Interest IN ***	0.00	\$0.00	0.00	\$0.00	0.00	\$0.00	0.00	\$0.00	689.20	689.20
Muscatatuck	0.00	\$0.00	0.00	\$0.00	7,713.53	\$3,582,837.72	0.00	\$0.00	88.69	7,802.22
State Total 1	0.00	\$0.00	0.00	\$0.00	7,713.53	\$3,582,837.72	0.00	\$0.00	777.89	8,491.42
lowa (10)	0.00	#0.00	0.00	#0.00	0.444.70	#000 447 F0	0.00	#0.00	E7.00	0 500 77
Desoto (10) FSA Interest IA ***	0.00	\$0.00	0.00	\$0.00	3,444.79	\$639,117.53	0.00	\$0.00	57.98 566.17	3,502.77
FSA Interest IA *** Port Louisa (11)*	0.00	\$0.00 \$0.00	0.00	\$0.00 \$0.00	0.00 47.50	\$0.00 \$16,000.00	0.00	\$0.00 \$0.00	566.17 22,596.86	566.17 22,644.36
i dit Louisa (11)"	0.00	φυ.υυ	0.00	φυ.υυ	47.30	φ10,000.00	0.00	φυ.υυ	44,530.00	44.044.30

Table 1. Migratory Bird Refuges

		FIS	CAL YEAR MBC	F ACQUISI	TION		CUMULATIVE TOTALS AT END OF FISCA				
		Fee	e Title	Easeme	nt or Lease	Eas	MBC Title		.t a. l acaa	All Other	Total
State and Unit		Acres	Cost	Acres	Cost	Acres	Cost	Acres	t or Lease Cost	Acres	Acres
Iowa (Continued)		710100	0001	710100	0001	710100	0001	710100	0001		
Union Slough		0.00	\$0.00	0.00	\$0.00	2,845.24	\$210,406.69	70.70	\$608.00	0.00	2,915.94
State Total	2	0.00	\$0.00	0.00	\$0.00	6,337.53	\$865,524.22	70.70	\$608.00	23,221.01	29,629.24
Kansas							, ,			,	
Flint Hills		0.00	\$0.00	0.00	\$0.00	0.00	\$0.00	0.00	\$0.00	18,463.36	18,463.36
FSA Interest KS	***	0.00	\$0.00	0.00	\$0.00	0.00	\$0.00	0.00	\$0.00	116.50	116.50
Kirwin		0.00	\$0.00	0.00	\$0.00	0.00	\$0.00	0.00	\$0.00	10,778.00	10,778.00
Quivira		0.00	\$0.00	0.00	\$0.00	21,820.10	\$2,059,238.00	0.00	\$0.00	199.20	22,019.30
State Total	3	0.00	\$0.00	0.00	\$0.00	21,820.10	\$2,059,238.00	0.00	\$0.00	29,557.06	51,377.16
Kentucky											
Reelfoot	(14)	0.00	\$0.00	0.00	\$0.00	2,039.64	\$418,450.15	0.00	\$0.00	0.00	2,039.64
State Total	1	0.00	\$0.00	0.00	\$0.00	2,039.64	\$418,450.15	0.00	\$0.00	0.00	2,039.64
Louisiana											
Bayou Cocodrie		0.00	\$0.00	0.00	\$0.00	4,913.60	\$3,697,578.00	0.00	\$0.00	9,804.91	14,718.51
Bayou Sauvage		0.00	\$0.00	0.00	\$0.00	2,027.40	\$1,112,500.00	0.00	\$0.00	22,623.33	24,650.73
Black Bayou Lake		804.14	\$2,010,350.00	0.00	\$0.00	892.74	\$2,160,350.00	0.00	\$0.00	4,433.71	5,326.45
Cameron Prairie Cat Island		0.00	\$0.00 \$0.00	0.00	\$0.00 \$0.00	9,621.30 1,641.44	\$5,090,650.00 \$2,576,000.00	0.00	\$0.00 \$0.00	14,926.73 8,832.91	24,548.03 10,474.35
Cat Island		0.00	\$0.00	0.00	\$0.00	14,869.86	\$2,190,082.25	0.00	\$0.00	10,154.05	25,023.91
D'Arbonne		0.00	\$0.00	0.00	\$0.00	0.00	\$2,190,082.23	0.00	\$0.00	17,419.63	17,419.63
Delta		0.00	\$0.00	0.00	\$0.00	34,462.73	\$233,324.17	0.00	\$0.00	14,338.68	48,801.41
FSA Interest LA	***	0.00	\$0.00	0.00	\$0.00	0.00	\$0.00	0.00	\$0.00	10,882.39	10,882.39
Grand Cote		0.00	\$0.00	0.00	\$0.00	1,882.56	\$876,173.00	0.00	\$0.00	4,131.77	6,014.33
Lacassine		0.00	\$0.00	0.00	\$0.00	9,880.42	\$999,156.43	640.00	\$337,600.00	23,839.97	34,360.39
Lake Ophelia		0.00	\$0.00	0.00	\$0.00	3,064.90	\$1,451,930.00	0.00	\$0.00	14,496.56	17,561.46
Mandalay		0.00	\$0.00	0.00	\$0.00	0.00	\$0.00	0.00	\$0.00	4,619.73	4,619.73
Red River		1,455.96	\$1,930,000.00	0.00	\$0.00	5,045.92	\$4,922,901.00	0.00	\$0.00	9,752.59	14,798.51
Sabine		0.00	\$0.00	0.00	\$0.00	566.66	\$14,000.51	0.00	\$0.00	125,223.42	125,790.08
Tensas River		1,146.05	\$1,000,000.00	0.00	\$0.00	2,657.94	\$2,220,227.00	0.00	\$0.00	74,785.99	77,443.93
Upper Ouachita State Total	16	400.64 3,806.79	\$560,743.00 \$5,501,093.00	0.00 0.00	\$0.00 \$0.00	51,226.22 142,753.69	\$35,124,328.00 \$62,669,200.36	0.00 640.00	\$1,823,540.00	2,110.30	53,336.52
Maine	10	3,000.79	\$5,501,053.00	0.00	\$0.00	142,/33.09	\$02,009,200.30	040.00	\$2,161,140.00	372,376.67	515,770.36
Aroostook		0.00	\$0.00	0.00	\$0.00	0.00	\$0.00	0.00	\$0.00	5,252.25	5,252.25
Cross Island		0.00	\$0.00	0.00	\$0.00	0.00	\$0.00	0.00	\$0.00	1,723.10	1,723.10
Franklin Island		0.00	\$0.00	0.00	\$0.00	0.00	\$0.00	0.00	\$0.00	11.94	11.94
FSA Interest ME	***	0.00	\$0.00	0.00	\$0.00	0.00	\$0.00	0.00	\$0.00	622.08	622.08
Moosehorn		0.00	\$0.00	0.00	\$0.00	19,782.52	\$2,023,308.59	0.00	\$0.00	9,836.22	29,618.74
Petit Manan		0.00	\$0.00	0.00	\$0.00	1,472.30	\$350,000.00	0.00	\$0.00	4,957.54	6,429.84
Pond Island		0.00	\$0.00	0.00	\$0.00	0.00	\$0.00	0.00	\$0.00	10.00	10.00
Rachel Carson		0.00	\$0.00	0.00	\$0.00	2,870.31	\$1,539,347.75	2.97	\$3,100.00	2,679.57	5,552.85
Seal Island		0.00	\$0.00	0.00	\$0.00	0.00	\$0.00	0.00	\$0.00	65.00	65.00
Sunkhaze Meadows		0.00	\$0.00	0.00	\$0.00	1,170.00	\$250,500.00	0.00	\$0.00	10,265.71	11,435.71
Umbagog	(36)*	0.00	\$0.00	0.00	\$0.00	3,993.24	\$1,926,119.70	0.00	\$0.00	3,983.17	7,976.41
State Total	9	0.00	\$0.00	0.00	\$0.00	29,288.37	\$6,089,276.04	2.97	\$3,100.00	39,406.58	68,697.92
Maryland		F00 FF	Ø1 07F 000 00	0.00	Ф0.00	01 100 00	M14 F01 400 00	0.00	#0.00	7 701 07	00 004 05
Blackwater	/1C*	509.55	\$1,275,000.00	0.00	\$0.00	21,163.28	\$14,521,496.86	0.00	\$0.00	7,731.07	28,894.35
Chincoteague Eastern Neck	(16)*	0.00	\$0.00 \$0.00	0.00	\$0.00 \$0.00	417.81 2,286.27	\$13,780.42 \$1,606,145.09	0.00	\$0.00 \$0.00	0.00	417.81 2,286.27
FSA Interest MD	***	0.00	\$0.00	0.00	\$0.00	0.00	\$0.00	0.00	\$0.00	67.94	67.94
Martin	(16)	0.00	\$0.00	0.00	\$0.00	1,853.57	\$61,027.00	0.00	\$0.00	2,569.86	4,423.43
Patuxent	1.01	0.00	\$0.00	0.00	\$0.00	431.93	\$7,667.57	0.00	\$0.00	12,409.00	12,840.93
Susquehanna		0.00	\$0.00	0.00	\$0.00	0.00	\$0.00	0.00	\$0.00	3.79	3.79
State Total	5	509.55	\$1,275,000.00	0.00	\$0.00	26,152.86	\$16,210,116.94	0.00	\$0.00	22,781.66	48,934.52
Massachusetts											
Assabet River		0.00	\$0.00	0.00	\$0.00	103.38	\$125,273.00	0.00	\$0.00	2,229.20	2,332.58
Great Meadows		0.00	\$0.00	0.00	\$0.00	2,902.81	\$2,209,918.90	0.00	\$0.00	948.00	3,850.81
Monomoy		0.00	\$0.00	0.00	\$0.00	7,435.46	\$18,339.00	0.00	\$0.00	168.54	7,604.00
Nantucket		0.00	\$0.00	0.00	\$0.00	0.00	\$0.00	0.00	\$0.00	24.00	24.00
Nomans Land Island		0.00	\$0.00	0.00	\$0.00	0.00	\$0.00	0.00	\$0.00	628.00	628.00
Oxbow		0.00	\$0.00	0.00	\$0.00	0.00	\$0.00	0.00	\$0.00	1,697.53	1,697.53
Parker River	//1/*	0.00	\$0.00	0.00	\$0.00	4,617.79	\$107,740.84	0.00	\$0.00	109.42	4,727.21
Silvio O. Conte	(41)*	0.00	\$0.00	0.00	\$0.00	230.38	\$371,361.00	0.00	\$0.00	719.18	949.56

Table 1. Migratory Bird Refuges

		FIS	CAL YEAR MBC	F ACQUISI	TION		CUMULATIVI	YEAR			
		Fee	e Title	Easeme	nt or Lease	_	MBC		_	All Other	Total
							Fee Title		t or Lease	All Other	Acres
State and Unit		Acres	Cost	Acres	Cost	Acres	Cost	Acres	Cost	710100	710100
Massachusetts (Continued)											
Thacher Island		0.00	\$0.00	0.00	\$0.00	0.00	\$0.00	0.00	\$0.00	22.00	22.00
State Total	8	0.00	\$0.00	0.00	\$0.00	15,289.82	\$2,832,632.74	0.00	\$0.00	6,545.87	21,835.69
Michigan											
Detroit River		0.00	\$0.00	0.00	\$0.00	283.95	\$1,749,068.00	0.00	\$0.00	5,584.14	5,868.09
FSA Interest MI	***	0.00	\$0.00	0.00	\$0.00	0.00	\$0.00	0.00	\$0.00	5,220.70	5,220.70
Michigan Islands		0.00	\$0.00	0.00	\$0.00	0.00	\$0.00	0.00	\$0.00	744.39	744.39
Seney		0.00	\$0.00	0.00	\$0.00	44,201.80	\$127,726.66	0.00	\$0.00	51,062.86	95,264.66
Shiawassee		0.00	\$0.00	0.00	\$0.00	8,376.46	\$1,401,015.67	0.00	\$0.00	1,493.89	9,870.35
State Total	4	0.00	\$0.00	0.00	\$0.00	52,862.21	\$3,277,810.33	0.00	\$0.00	64,105.98	116,968.19
Minnesota											
Agassiz		0.00	\$0.00	0.00	\$0.00	700.11	\$40,226.04	0.00	\$0.00	60,800.82	61,500.93
Big Stone		0.00	\$0.00	0.00	\$0.00	0.00	\$0.00	0.00	\$0.00	11,585.42	11,585.42
FSA Interest MN	***	0.00	\$0.00	0.00	\$0.00	0.00	\$0.00	0.00	\$0.00	8,906.20	8,906.20
Glacial Ridge		0.00	\$0.00	0.00	\$0.00	16,722.61	\$4,175,000.00	0.00	\$0.00	6,128.40	22,851.01
Hamden Slough		0.00	\$0.00	0.00	\$0.00	3,136.45	\$1,832,872.00	73.40	\$0.00	13.14	3,222.99
Rice Lake		0.00	\$0.00	0.00	\$0.00	6,435.60	\$197,329.77	0.00	\$0.00	7,991.32	14,426.92
Rydell		0.00	\$0.00	0.00	\$0.00	0.00	\$0.00	0.00	\$0.00	2,070.00	2,070.00
Sherburne		0.00	\$0.00	0.00	\$0.00	29,556.90	\$3,273,341.05	0.00	\$0.00	120.94	29,677.84
Tamarac		0.00	\$0.00	0.00	\$0.00	35,151.38	\$612,159.93	0.00	\$0.00	46.58	35,197.96
State Total	8	0.00	\$0.00	0.00	\$0.00	91,703.05	\$10,130,928.79	73.40	\$0.00	97,662.82	189,439.27
Mississippi											
Coldwater River		0.00	\$0.00	0.00	\$0.00	2,387.50	\$2,198,450.00	0.00	\$0.00	94.26	2,481.76
Dahomey		0.00	\$0.00	0.00	\$0.00	0.00	\$0.00	260.00	\$63,180.00	8,906.80	9,166.80
FSA Interest MS	***	0.00	\$0.00	0.00	\$0.00	0.00	\$0.00	0.00	\$0.00	17,388.64	17,388.64
Hillside		0.00	\$0.00	0.00	\$0.00	291.43	\$164,500.00	0.00	\$0.00	15,407.37	15,698.80
Mathews Brake		0.00	\$0.00	0.00	\$0.00	2,406.07	\$1,691,446.00	0.00	\$0.00	8.64	2,414.71
Morgan Brake		0.00	\$0.00	0.00	\$0.00	7,241.28	\$4,517,482.20	0.00	\$0.00	222.49	7,463.77
Panther Swamp		0.00	\$0.00	0.00	\$0.00	32,243.96	\$20,453,483.00	640.00	\$244,710.00	7,765.06	40,649.02
Sam D. Hamilton Noxubee		0.00	\$0.00	0.00	\$0.00	1,427.14	\$145,413.05	0.00	\$0.00	45,827.46	47,254.60
St. Catherine Creek		0.00	\$0.00	0.00	\$0.00	24,429.29	\$12,925,167.00	502.10	\$164,799.92	160.00	25,091.39
Tallahatchie		0.00	\$0.00	0.00	\$0.00	2,489.63	\$1,361,000.00	0.00	\$0.00	2,098.11	4,587.74
Yazoo		0.00	\$0.00	0.00	\$0.00	12,940.43	\$2,659,743.78	0.00	\$32,760.00	2.21	12,942.64
State Total	10	0.00	\$0.00	0.00	\$0.00	85,856.73	\$46,116,685.03	1,402.10	\$505,449.92	97,881.04	185,139.87
Missouri											
Clarence Cannon		0.00	\$0.00	0.00	\$0.00	3,736.04	\$1,163,649.25	0.00	\$0.00	14.44	3,750.48
FSA Interest MO	***	0.00	\$0.00	0.00	\$0.00	0.00	\$0.00	0.00	\$0.00	6,343.75	6,343.75
Great River	(11)*	0.00	\$0.00	0.00	\$0.00	1,119.78	\$460,000.00	0.00	\$0.00	988.15	2,107.93
Middle Mississippi River	(11)*	0.00	\$0.00	0.00	\$0.00	0.00	\$0.00	0.00	\$0.00	1,704.17	1,704.17
Mingo		0.00	\$0.00	0.00	\$0.00	21,535.95	\$298,615.82	11.86	\$27.00	113.24	21,661.05
Squaw Creek		0.00	\$0.00	0.00	\$0.00	801.32	\$38,275.46	1.00	\$0.00	6,612.57	7,414.89
Swan Lake		0.00	\$0.00	0.00	\$0.00	5,379.32	\$355,193.19	0.00	\$0.00	6,113.65	11,492.97
Two Rivers	(11)*	0.00	\$0.00	0.00	\$0.00	0.00	\$0.00	0.00	\$0.00	232.00	232.00
State Total	4	0.00	\$0.00	0.00	\$0.00	32,572.41	\$2,315,733.72	12.86	\$27.00	22,121.97	54,707.24
Montana											
Benton Lake		0.00	\$0.00	0.00	\$0.00	147.64	\$5,315.00	60.94	\$8,763.00	12,292.94	12,501.52
Black Coulee		0.00	\$0.00	0.00	\$0.00	0.00	\$0.00	0.00	\$0.00	1,308.88	1,308.88
Bowdoin		0.00	\$0.00	0.00	\$0.00	0.00	\$0.00	0.00	\$0.00	15,551.97	15,551.97
Charles M. Russell		0.00	\$0.00	0.00	\$0.00	0.00	\$0.00	0.00	\$0.00	933,630.88	933,630.88
Creedman Coulee		0.00	\$0.00	0.00	\$0.00	0.00	\$0.00	0.00	\$0.00	2,728.00	2,728.00
FSA Interest MT	***	0.00	\$0.00	0.00	\$0.00	0.00	\$0.00	0.00	\$0.00	2,065.12	2,065.12
Hailstone		0.00	\$0.00	0.00	\$0.00	0.00	\$0.00	0.00	\$0.00	920.00	920.00
Halfbreed Lake		0.00	\$0.00	0.00	\$0.00	3,279.02	\$291,000.00	640.00	\$35,328.86	399.22	4,318.24
Hewitt Lake		0.00	\$0.00	0.00	\$0.00	0.00	\$0.00	0.00	\$0.00	1,360.92	1,360.92
Lake Mason		0.00	\$0.00	0.00	\$0.00	4,100.45	\$0.00	0.00	\$0.00	12,714.07	16,814.52
Lake Thibadeau		0.00	\$0.00	0.00	\$0.00	0.00	\$0.00	0.00	\$0.00	3,868.48	3,868.48
Lamesteer		0.00	\$0.00	0.00	\$0.00	0.00	\$0.00	0.00	\$0.00	800.00	800.00
Lee Metcalf		0.00	\$0.00	0.00	\$0.00	2,696.29	\$799,680.00	0.00	\$0.00	103.23	2,799.52
Lost Trail		0.00	\$0.00	0.00	\$0.00	4,693.20	\$1,728,205.00	1,029.04	\$4,128.48	3,182.87	8,905.11
Medicine Lake		0.00	\$0.00	0.00	\$0.00	2,513.26	\$25,460.00	0.00	\$0.00	29,020.45	31,533.71
Red Rock Lakes		0.00	\$0.00	0.00	\$24,100.00	3,615.28	\$4,544,191.00	3,106.32	\$103,496.38	78,050.87	84,772.47
Swan River		0.00	\$0.00	0.00	\$0.00	1,568.81	\$901,645.00	0.00	\$0.00	0.00	1,568.81

Table 1. Migratory Bird Refuges

		FIS	CAL YEAR MB(F ACQUISI	TION	CUMULATIVE TOTALS AT END OF FISCA				L YEAR	
		Fed	e Title	Easeme	Easement or Lease		MBCF				Total
State and Unit		_	Cost				Title Cost		t or Lease Cost	All Other Acres	Acres
		Acres	Cost	Acres	Cost	Acres	COSI	Acres	COST		
Montana (Continued)		0.00	#0.00	0.00	60.00	0.000.10	ФЕ77 200 00	0.00	#0.00	AC 401 07	EC 000 EC
UL Bend War Horse		0.00	\$0.00 \$0.00	0.00	\$0.00 \$0.00	9,688.19 0.00	\$577,280.00 \$0.00	0.00	\$0.00 \$0.00	46,401.37 3,392.87	56,089.56 3,392.87
State Total	18	0.00	\$0.00	0.00	\$24,100.00	32,302.14	\$8,872,776.00	4,836.30	\$151,716.72	1,147,792.14	1,184,930.58
Nebraska	10	0.00	ψ0.00	0.00	ΨΣ-1,100.00	02,002.14	\$6,672,776.00	4,000.00	Q131,710.72	1,147,702.14	1,104,300.30
Crescent Lake		0.00	\$0.00	0.00	\$0.00	3,710.00	\$31,048.00	31.49	\$3,189.00	42,253.86	45,995.35
Desoto	(19)*	0.00	\$0.00	0.00	\$0.00	3,660.32	\$591,507.20	0.00	\$0.00	663.88	4,324.20
FSA Interest NE	***	0.00	\$0.00	0.00	\$0.00	0.00	\$0.00	0.00	\$0.00	3,113.76	3,113.76
Valentine		0.00	\$0.00	0.00	\$0.00	6,158.34	\$62,747.00	0.00	\$0.00	66,939.75	73,098.09
State Total	2	0.00	\$0.00	0.00	\$0.00	13,528.66	\$685,302.20	31.49	\$3,189.00	112,971.25	126,531.40
Nevada											
Anaho Island		0.00	\$0.00	0.00	\$0.00	0.00	\$0.00	0.00	\$0.00	247.73	247.73
Desert		0.00	\$0.00	0.00	\$0.00	320.00	\$5,600.00	0.00	\$0.00	1,614,993.49	1,615,313.49
Fallon		0.00	\$0.00	0.00	\$0.00	0.00	\$0.00	0.00	\$0.00	17,901.94	17,901.94
Pahranagat		0.00	\$0.00	0.00	\$0.00	3,915.60	\$500,000.00	0.75	\$0.00	1,467.55	5,383.90
Ruby Lake Sheldon	(4)	0.00	\$0.00 \$0.00	0.00	\$0.00	29,945.73 23,143.67	\$208,437.25 \$2,002.00	0.00	\$0.00 \$0.00	9,980.37	39,926.10 572,986.15
Stillwater	(4)	0.00	\$0.00	0.00	\$0.00 \$0.00	23,143.67	\$2,002.00	0.00	\$0.00	549,842.48 87,265.31	87,265.31
State Total	7	0.00	\$0.00	0.00	\$0.00	57,325.00	\$716,039.25	0.00	\$0.00	2,281,698.87	2,339,024.62
New Hampshire	,	0.00	ψ0.00	0.00	ψ0.00	37,023.00	ψ7 10,003.23	0.75	ψ0.00	2,201,000.07	2,000,024.02
Silvio O. Conte	(42)*	0.00	\$0.00	0.00	\$0.00	2,690.09	\$2,733,645.50	3.40	\$2,054.50	5,687.89	8,381.38
Umbagog	(37)	0.00	\$0.00	0.00	\$0.00	10,656.39	\$6,135,246.58	0.00	\$1.00	13,971.62	24,628.01
State Total	1	0.00	\$0.00	0.00	\$0.00	13,346.48	\$8,868,892.08	3.40	\$2,055.50	19,659.51	33,009.39
New Jersey											
Cape May		0.00	\$0.00	0.00	\$0.00	4,564.56	\$5,038,193.00	0.00	\$0.00	7,568.11	12,132.67
Edwin B. Forsythe		0.00	\$0.00	0.00	\$0.00	40,002.73	\$17,903,592.97	0.00	\$1,300.00	7,434.44	47,437.17
Great Swamp		0.00	\$0.00	0.00	\$0.00	2,808.67	\$3,577,691.05	0.00	\$0.00	4,970.92	7,779.59
Supawna Meadows		0.00	\$0.00	0.00	\$0.00	2,526.83	\$968,744.00	0.00	\$0.00	746.52	3,273.35
Wallkill River	(39)*	0.00	\$0.00	0.00	\$0.00	1,382.51	\$3,001,912.50	2.08	\$1.00	4,266.08	5,650.67
State Total	4	0.00	\$0.00	0.00	\$0.00	51,285.30	\$30,490,133.52	2.08	\$1,301.00	24,986.07	76,273.45
New Mexico			***		**	40.000	4== == ==		***	40.004.00	24.222.24
Bitter Lake		0.00	\$0.00	0.00	\$0.00	10,753.66	\$52,304.00	0.00	\$0.00	13,854.98	24,608.64
Bosque del Apache Las Vegas		0.00	\$0.00 \$0.00	0.00	\$0.00 \$0.00	56,850.31 8,672.08	\$125,311.00 \$2,121,150.00	0.00	\$0.00 \$0.00	480.87 0.00	57,331.18 8,672.08
Maxwell		0.00	\$0.00	0.00	\$0.00	2,791.69	\$423,370.79	0.00	\$0.00	906.90	3,698.59
State Total	4	0.00	\$0.00	0.00	\$0.00	79,067.74	\$2,722,135.79	0.00	\$0.00	15,242.75	94,310.49
New York			,		,						
Amagansett		0.00	\$0.00	0.00	\$0.00	0.00	\$0.00	0.00	\$0.00	35.84	35.84
Conscience Point		0.00	\$0.00	0.00	\$0.00	0.00	\$0.00	0.00	\$0.00	60.40	60.40
Elizabeth A. Morton		0.00	\$0.00	0.00	\$0.00	0.00	\$0.00	0.00	\$0.00	187.19	187.19
FSA Interest NY	***	0.00	\$0.00	0.00	\$0.00	0.00	\$0.00	0.00	\$0.00	2,706.76	2,706.76
Iroquois		0.00	\$0.00	0.00	\$0.00	10,757.81	\$1,279,615.46	0.00	\$0.00	70.25	10,828.06
Montezuma		0.00	\$0.00	0.00	\$0.00	8,612.60	\$5,027,718.56	0.00	\$0.00	1,391.98	10,004.58
Oyster Bay		0.00	\$0.00	0.00	\$0.00	0.00	\$0.00	0.00	\$0.00	3,204.08	3,204.08
Seatuck Shawangunk Grandlanda		0.00	\$0.00	0.00	\$0.00	0.00	\$0.00	0.00	\$0.00	209.23	209.23
Shawangunk Grasslands Target Rock		0.00	\$0.00 \$0.00	0.00	\$0.00 \$0.00	0.00	\$0.00 \$0.00	0.00	\$0.00 \$0.00	597.54 80.09	597.54 80.09
Wallkill River	(40)	0.00	\$0.00	0.00	\$0.00	0.00	\$0.00	0.00	\$0.00	307.69	307.69
Wertheim	(10)	0.00	\$0.00	0.00	\$0.00	188.70	\$193,217.80	0.00	\$0.00	2,499.09	2,687.79
State Total	11	0.00	\$0.00	0.00	\$0.00	19,559.11	\$6,500,551.82	0.00	\$0.00	11,350.14	30,909.25
North Carolina											
Cedar Island		0.00	\$0.00	0.00	\$0.00	12,498.77	\$389,171.21	0.00	\$0.00	1,997.55	14,496.32
Currituck		0.00	\$0.00	0.00	\$0.00	3,762.61	\$8,689,434.00	225.76	\$120,000.00	4,335.52	8,323.89
FSA Interest NC	***	0.00	\$0.00	0.00	\$0.00	0.00	\$0.00	0.00	\$0.00	7,336.58	7,336.58
Great Dismal Swamp	(16)	0.00	\$0.00	0.00	\$0.00	2,790.60	\$3,155,540.00	0.00	\$1.00	24,811.80	27,602.40
Mackay Island	(16)	0.00	\$0.00	0.00	\$0.00	6,370.24	\$1,172,606.95	0.00	\$0.00	1,015.56	7,385.80
Mattamuskeet		0.00	\$0.00	0.00	\$0.00	252.04	\$1,285.35	0.00	\$0.00	49,921.89	50,173.93
Pea Island		0.00	\$0.00	0.00	\$0.00	5,787.97	\$40,401.86	0.00	\$0.00	46.40	5,834.37
Pee Dee		0.00	\$0.00	0.00	\$0.00	8,438.19	\$2,561,694.76	0.75	\$157.00	27.66	8,466.60
Pocosin Lakes		0.00	\$0.00	0.00	\$0.00	12,350.35	\$1,682,157.99	0.00	\$0.00	97,756.29	110,106.64
Roanoke River		0.00	\$0.00	0.00	\$0.00	15,692.43	\$8,338,258.00	0.00	\$0.00	4,870.00	20,562.43

Table 1. Migratory Bird Refuges

	FIS	SCAL YEAR MB	CF ACQUISI	TION		CUMULATIV	L YEAR			
	Fe	Fee Title		nt or Lease	F	MB	All Other	Total		
State and Unit	Acres	Cost	Acres	Cost	Acres	e Title Cost	Easeme Acres	nt or Lease Cost	Acres	Acres
North Carolina (Continued)	Acres	CUSI	Acres	CUSI	Acres	Cost	Acres	COSI		
Swanguarter	0.00	\$0.00	0.00	\$0.00	15,492.76	\$60,920.93	0.00	\$0.00	918.33	16,411.09
State Total 10		\$0.00	0.00	\$0.00	83,435.96	\$26,091,471.05	226.51	\$120,158.00	193,037.58	276,700.05
North Dakota										
Appert Lake	0.00	\$0.00	0.00	\$0.00	0.00	\$0.00	0.00	\$0.00	907.75	907.75
Ardoch	0.00	\$0.00	0.00	\$0.00	288.13	\$2,739.00	0.00	\$0.00	2,408.00	2,696.13
Arrowwood	0.00	\$0.00	0.00	\$0.00	2,097.51	\$46,906.58	0.00	\$0.00	13,845.35	15,942.86
Audubon Bone Hill	0.00	\$0.00 \$0.00	0.00	\$0.00 \$0.00	0.00	\$0.00 \$0.00	0.00	\$0.00 \$0.00	14,739.19 640.00	14,739.19 640.00
Brumba	0.00	\$0.00	0.00	\$0.00	0.00	\$0.00	0.00	\$0.00	1,977.48	1,977.48
Buffalo Lake	0.00	\$0.00	0.00	\$0.00	0.00	\$0.00	0.00	\$0.00	1,563.72	1,563.72
Camp Lake	0.00	\$0.00	0.00	\$0.00	0.00	\$0.00	0.00	\$0.00	584.70	584.70
Canfield Lake	0.00	\$0.00	0.00	\$0.00	3.10	\$100.00	0.00	\$0.00	310.13	313.23
Chase Lake	0.00	\$0.00	0.00	\$0.00	4,449.47	\$25,611.00	0.00	\$0.00	0.00	4,449.47
Cottonwood Lake	0.00	\$0.00	0.00	\$0.00	0.00	\$0.00	0.00	\$0.00	1,013.47	1,013.47
Dakota Grassland	0.00	\$0.00	0.00	\$0.00	0.00	\$0.00	0.00	\$0.00	41,621.77	41,621.77
Dakota Lake	0.00	\$0.00	0.00	\$0.00	0.00	\$0.00	0.00	\$0.00	2,799.78	2,799.78
Des Lacs	0.00	\$0.00	0.00	\$0.00	631.63	\$6,893.60	2.70	\$0.00	18,912.81	19,547.14
Florence Lake FSA Interest ND ***	0.00 ** 0.00	\$0.00 \$0.00	0.00	\$0.00 \$0.00	1,468.40 0.00	\$31,485.00 \$0.00	0.00	\$0.00 \$0.00	419.80 4,750.20	1,888.20 4,750.20
Half-way Lake	0.00	\$0.00	0.00	\$0.00	0.00	\$0.00	160.00	\$0.00	4,750.20 0.00	4,750.20 160.00
Hiddenwood	0.00	\$0.00	0.00	\$0.00	0.00	\$0.00	568.35	\$0.00	0.00	568.35
Hobart Lake	0.00	\$0.00	0.00	\$0.00	236.49	\$5,165.00	0.00	\$0.00	1,840.61	2,077.10
Hutchinson Lake	0.00	\$0.00	0.00	\$0.00	0.00	\$0.00	0.00	\$0.00	478.90	478.90
J. Clark Salyer	-6.66	\$0.00	0.00	\$0.00	21,643.29	\$306,352.60	50.52	\$0.00	37,660.65	59,354.46
Johnson Lake	0.00	\$0.00	0.00	\$0.00	0.00	\$0.00	0.00	\$0.00	2,007.91	2,007.91
Kellys Slough	0.00	\$0.00	0.00	\$0.00	0.00	\$0.00	0.00	\$0.00	1,269.50	1,269.50
Lake Alice	0.00	\$0.00	0.00	\$0.00	8,027.86	\$2,067,184.00	8.00	\$0.00	4,059.68	12,095.54
Lake George	0.00	\$0.00	0.00	\$0.00	0.00	\$0.00	0.00	\$0.00	3,118.81	3,118.81
Lake IIo	0.00	\$0.00	0.00	\$0.00	3,178.30	\$78,582.98	0.00	\$0.00	854.82	4,033.12
Lake Nettie Lake Otis	0.00	\$0.00 \$0.00	0.00	\$0.00 \$0.00	2,420.60 0.00	\$148,245.00 \$0.00	0.00	\$0.00 \$0.00	634.30 320.00	3,054.90 320.00
Lake Ous Lake Patricia	0.00	\$0.00	0.00	\$0.00	0.00	\$0.00	0.00	\$0.00	800.23	800.23
Lake Zahl	0.00	\$0.00	0.00	\$0.00	3,178.98	\$53,275.00	0.00	\$0.00	644.21	3,823.19
Lambs Lake	0.00	\$0.00	0.00	\$0.00	0.00	\$0.00	0.00	\$0.00	1,206.67	1,206.67
Little Goose	0.00	\$0.00	0.00	\$0.00	0.00	\$0.00	0.00	\$0.00	288.41	288.41
Long Lake	0.00	\$0.00	0.00	\$0.00	12,578.82	\$77,180.00	217.35	\$10.00	9,702.33	22,498.50
Lords Lake	0.00	\$0.00	0.00	\$0.00	0.00	\$0.00	0.00	\$0.00	1,915.29	1,915.29
Lost Lake	0.00		0.00	\$0.00	0.00	\$0.00	0.00	\$0.00	960.21	960.21
Lostwood	0.00		0.00	\$0.00	3,148.01	\$24,553.00	0.00	\$0.00	24,440.57	27,588.58
Maple River	0.00		0.00	\$0.00	0.00	\$0.00	0.00	\$0.00	712.00	712.00
McLean Pleasant Lake	0.00		0.00	\$0.00 \$0.00	344.00 0.00	\$12,516.00 \$0.00	0.00	\$0.00 \$0.00	416.00 897.80	760.00 897.80
Pretty Rock	0.00		0.00	\$0.00	0.00	\$0.00	0.00	\$0.00	897.80	800.00
Rabb Lake	0.00		0.00	\$0.00	0.00	\$0.00	0.00	\$0.00	260.80	260.80
Rock Lake	0.00		0.00	\$0.00	0.00	\$0.00	0.00	\$0.00	5,665.96	5,665.96
Rose Lake	0.00	\$0.00	0.00	\$0.00	0.00	\$0.00	0.00	\$0.00	836.30	836.30
School Section Lake	0.00		0.00	\$0.00	0.00	\$0.00	0.00	\$0.00	297.30	297.30
Shell Lake	0.00		0.00	\$0.00	710.20	\$17,902.00	0.00	\$0.00	1,124.90	1,835.10
Sheyenne Lake	0.00		0.00	\$0.00	0.00	\$0.00	0.00	\$0.00	797.30	797.30
Sibley Lake	0.00		0.00	\$0.00	0.00	\$0.00	0.00	\$0.00	1,077.40	1,077.40
Silver Lake	0.00		0.00	\$0.00	0.00	\$0.00	0.00	\$0.00	3,347.64	3,347.64
Slade Snyder Lake	0.00	\$0.00 \$0.00	0.00	\$0.00 \$0.00	0.00	\$0.00 \$0.00	0.00	\$0.00 \$0.00	3,000.20 1,550.18	3,000.20 1,550.18
Springwater	0.00		0.00	\$0.00	0.00	\$0.00	0.00	\$0.00	640.00	640.00
Stewart Lake	0.00		0.00	\$0.00	0.00	\$0.00	0.00	\$0.00	2,230.40	2,230.40
Stoney Slough	0.00		0.00	\$0.00	0.00	\$0.00	0.00	\$0.00	880.00	880.00
Storm Lake	0.00		0.00	\$0.00	0.00	\$0.00	0.00	\$0.00	685.90	685.90
Stump Lake	0.00	\$0.00	0.00	\$0.00	0.00	\$0.00	0.00	\$0.00	27.39	27.39
Sunburst Lake	0.00		0.00	\$0.00	0.00	\$0.00	0.00	\$0.00	327.51	327.51
Tewaukon	0.00		0.00	\$0.00	6,790.23	\$460,122.00	0.00	\$0.00	1,573.39	8,363.62
Tomahawk	0.00	\$0.00	0.00	\$0.00	0.00	\$0.00	0.00	\$0.00	440.00	440.00

Table 1. Migratory Bird Refuges

	FISCAL YEAR MBCF ACQUISITION						CUMULATIVE TOTALS AT END OF FISCAL YEAR							
	Fe	e Title	Easeme	nt or Lease	Fee	MB Title		nt or Lease	All Other	Total				
State and Unit	Acres	Cost	Acres	Cost	Acres	Cost	Acres	Cost	Acres	Acres				
North Dakota (Continued)														
Upper Souris	0.00	\$0.00	0.00	\$0.00	2,939.17	\$41,220.00	3.76	\$0.00	29,359.32	32,302.25				
White Lake	0.00	\$0.00	0.00	\$0.00	1,040.00	\$28,800.00	0.00	\$0.00	0.00	1,040.00				
Wild Rice Lake	0.00	\$0.00	0.00	\$0.00	0.00	\$0.00	0.00	\$0.00	778.80	778.80				
Willow Lake	0.00	\$0.00	0.00	\$0.00	0.00	\$0.00	0.00	\$0.00	2,620.38	2,620.38				
Wintering River	0.00	\$0.00	0.00	\$0.00	0.00	\$0.00	0.00	\$0.00	239.26	239.26				
Wood Lake	0.00	\$0.00	0.00	\$0.00	0.00	\$0.00	0.00	\$0.00	280.00	280.00				
State Total 63	-6.66	\$0.00	0.00	\$0.00	75,174.19	\$3,434,832.76	1,010.68	\$10.00	259,563.38	335,748.25				
Ohio														
Cedar Point	0.00	\$0.00	0.00	\$0.00	0.00	\$0.00	0.00	\$0.00	2,449.77	2,449.77				
FSA Interest OH ***	0.00	\$0.00	0.00	\$0.00	0.00	\$0.00	0.00	\$0.00	5.00	5.00				
Ottawa	0.00	\$0.00	0.00	\$0.00	5,172.11	\$2,572,893.55	590.80	\$2.00	1,095.00	6,857.91				
West Sister Island	0.00	\$0.00	0.00	\$0.00	0.00	\$0.00	0.00	\$0.00	80.13	80.13				
State Total 3	0.00	\$0.00	0.00	\$0.00	5,172.11	\$2,572,893.55	590.80	\$2.00	3,629.90	9,392.81				
Oklahoma														
Deep Fork	0.00	\$0.00	0.00	\$0.00	1,571.50	\$421,000.00	0.00	\$0.00	8,176.78	9,748.28				
Little River	0.00	\$0.00	0.00	\$0.00	12,262.16	\$9,881,540.94	0.00	\$0.00	1,748.42	14,010.58				
Optima	0.00	\$0.00	0.00	\$0.00	0.00	\$0.00	0.00	\$0.00	4,332.81	4,332.81				
Salt Plains	0.00	\$0.00	0.00	\$0.00	1,117.39	\$50,837.00	0.00	\$0.00	31,079.92	32,197.31				
Sequoyah	0.00	\$0.00	0.00	\$0.00	0.00	\$0.00	0.00	\$0.00	20,800.00	20,800.00				
Tishomingo	0.00	\$0.00	0.00	\$0.00	0.00	\$0.00	0.00	\$0.00	16,464.18	16,464.18				
Washita	0.00	\$0.00	0.00	\$0.00	0.00	\$0.00	0.00	\$1.00	8,075.37	8,075.37				
State Total 7	0.00	\$0.00	0.00	\$0.00	14,951.05	\$10,353,377.94	0.00	\$1.00	90,677.48	105,628.53				
Oregon														
Ankeny	0.00	\$0.00	0.00	\$0.00	2,796.33	\$893,600.00	0.00	\$0.00	0.00	2,796.33				
Baskett Slough	0.00	\$0.00	0.00	\$0.00	2,492.33	\$941,985.00	0.00	\$0.00	0.00	2,492.33				
Cape Meares	0.00	\$0.00	0.00	\$0.00	0.00	\$0.00	0.00	\$0.00	138.51	138.51				
Cold Springs	0.00	\$0.00	0.00	\$0.00	386.88	\$2,760.00	0.00	\$0.00	2,729.95	3,116.83				
Deer Flat (21)* FSA Interest OB ***	0.00	\$0.00	0.00	\$0.00	0.00	\$0.00	0.00	\$0.00	220.57	220.57				
TOA IIItorost on	0.00	\$0.00	0.00	\$0.00	0.00	\$0.00	0.00	\$0.00	1,571.76	1,571.76				
Hart Mountain Klamath Marsh	0.00	\$0.00 \$0.00	0.00	\$0.00 \$0.00	54,837.26 18,288.86	\$216,114.58 \$2,070,694.00	0.00	\$0.00 \$0.00	216,409.67	271,246.93 41,045.18				
Lewis and Clark	0.00	\$0.00	0.00	\$0.00	2,850.63	\$469,250.00	0.00	\$0.00	22,756.32 9,316.22	12,166.85				
Lower Klamath (2)*	0.00	\$0.00	0.00	\$0.00	0.00	\$0.00	0.00	\$0.00	6,618.13	6,618.13				
Malheur	0.00	\$0.00	0.00	\$0.00	48,305.48	\$2,474,615.75	0.00	\$0.00	138,861.36	187,166.84				
McNary *	0.00	\$0.00	0.00	\$0.00	0.00	\$0.00	0.00	\$0.00	1,185.10	1,185.10				
Nestucca Bay	0.00	\$0.00	0.00	\$0.00	20.81	\$105,000.00	0.00	\$0.00	1,171.69	1,192.50				
Oregon Islands	0.00	\$0.00	0.00	\$0.00	0.00	\$0.00	0.00	\$0.00	759.42	759.42				
Sheldon (15)*	0.00	\$0.00	0.00	\$0.00	627.48	\$4,079.00	0.00	\$0.00	0.00	627.48				
Umatilla (26)	0.00	\$0.00	0.00	\$0.00	0.00	\$0.00	0.00	\$0.00	8,907.37	8,907.37				
Upper Klamath	0.00	\$0.00	0.00	\$0.00	4,146.10	\$123,476.00	0.00	\$0.00	18,951.58	23,097.68				
Wapato Lake	0.00	\$0.00	0.00	\$0.00	504.40	\$2,754,296.00	0.80	\$4,375.00	439.16	944.36				
William L. Finley	0.00	\$0.00	0.00	\$0.00	5,697.06	\$2,600,006.00	8.94	\$6,797.00	0.00	5,706.00				
State Total 14	0.00	\$0.00	0.00	\$0.00	140,953.62	\$12,655,876.33	9.74	\$11,172.00	430,036.81	571,000.17				
Pennsylvania														
Erie	0.00	\$0.00	0.00	\$0.00	7,962.81	\$911,480.12	0.00	\$0.00	852.42	8,815.23				
John Heinz	0.00	\$0.00	0.00	\$0.00	80.33	\$20,966.00	0.00	\$0.00	912.84	993.17				
State Total 2	0.00	\$0.00	0.00	\$0.00	8,043.14	\$932,446.12	0.00	\$0.00	1,765.26	9,808.40				
Rhode Island														
Block Island	0.00	\$0.00	0.00	\$0.00	0.00	\$0.00	0.00	\$0.00	132.72	132.72				
John H. Chafee	0.00	\$0.00	0.00	\$0.00	0.00	\$0.00	0.00	\$0.00	550.42	550.42				
Ninigret	0.00	\$0.00	0.00	\$0.00	0.00	\$0.00	0.00	\$0.00	868.40	868.40				
Sachuest Point	0.00	\$0.00	0.00	\$0.00	0.00	\$0.00	0.00	\$0.00	241.90	241.90				
Trustom Pond	0.00	\$0.00	0.00	\$0.00	0.00	\$0.00	0.00	\$0.00	777.30	777.30				
State Total 5	0.00	\$0.00	0.00	\$0.00	0.00	\$0.00	0.00	\$0.00	2,570.74	2,570.74				
South Carolina														
Cape Romain	0.00	\$0.00	0.00	\$0.00	22,204.29	\$17,218.18	0.00	\$0.00	44,058.45	66,262.74				
Carolina Sandhills	0.00	\$0.00	0.00	\$0.00	580.20	\$38,352.75	0.00	\$0.00	45,346.09	45,926.29				
FSA Interest SC ***	0.00	\$0.00	0.00	\$0.00	0.00	\$0.00	0.00	\$0.00	1,783.13	1,783.13				
Pinckney Island	0.00	\$0.00	0.00	\$0.00	0.00	\$0.00	0.00	\$0.00	4,052.70	4,052.70				
Santee	0.00	\$0.00	0.00	\$0.00	4,322.43	\$549,953.57	0.00	\$0.00	8,308.98	12,631.41				
Savannah (1)*	0.00	\$0.00	0.00	\$0.00	7,991.40	\$1,554,443.30	0.00	\$0.00	7,127.92	15,119.32				

Table 1. Migratory Bird Refuges

	-	FIS	CAL YEAR MBC	F ACQUISI	TION			T END OF FISCA	CAL YEAR		
		Fee Title		Easeme	nt or Lease	Fee	MB Title		nt or Lease	All Other	Total
State and Unit		Acres	Cost	Acres	Cost	Acres	Cost	Acres	Cost	Acres	Acres
South Carolina (Continued)											
Tybee		0.00	\$0.00	0.00	\$0.00	0.00	\$0.00	0.00	\$0.00	100.00	100.00
Waccamaw		0.00	\$0.00	0.00	\$0.00	2,642.47	\$3,429,000.00	0.00	\$0.00	26,006.92	28,649.39
State Total	6	0.00	\$0.00	0.00	\$0.00	37,740.79	\$5,588,967.80	0.00	\$0.00	136,784.19	174,524.98
South Dakota											
Bear Butte		0.00	\$0.00	0.00	\$0.00	0.00	\$0.00	0.00	\$0.00	374.20	374.20
Dakota Grassland	*	0.00	\$0.00	0.00	\$0.00	0.00	\$0.00	2,794.18	\$1,445,125.00	0.00	2,794.18
FSA Interest SD	***	0.00	\$0.00	0.00	\$0.00	0.00	\$0.00	0.00	\$0.00	151.00	151.00
Lacreek		0.00	\$0.00	0.00	\$0.00	9,379.75	\$768,491.00	80.00	\$35,933.00	7,395.58	16,855.33
Lake Andes		0.00	\$0.00	0.00	\$0.00	617.64	\$92,322.00	0.00	\$0.00	5,021.79	5,639.43
Sand Lake		0.00	\$0.00	0.00	\$0.00	3,917.39	\$90,622.00	0.00	\$0.00	17,902.80	21,820.19
Waubay		0.00	\$0.00	0.00	\$0.00	683.77	\$23,838.00	90.53	\$0.00	3,965.92	4,740.22
State Total	5	0.00	\$0.00	0.00	\$0.00	14,598.55	\$975,273.00	2,964.71	\$1,481,058.00	34,811.29	52,374.55
Tennessee											
Chickasaw		0.00	\$0.00	0.00	\$0.00	15,637.96	\$18,331,568.72	0.00	\$0.00	10,880.95	26,518.91
Cross Creeks		0.00	\$0.00	0.00	\$0.00	87.64	\$26,200.00	0.00	\$0.00	8,773.85	8,861.49
FSA Interest TN	***	0.00	\$0.00	0.00	\$0.00	0.00	\$0.00	0.00	\$0.00	685.40	685.40
Hatchie		0.00	\$0.00	0.00	\$0.00	11,220.73	\$1,862,329.25	0.00	\$0.00	335.37	11,556.10
Lake Isom		0.00	\$0.00	0.00	\$0.00	344.65	\$27,290.72	0.00	\$0.00	1,513.73	1,858.38
Lower Hatchie	/00\ *	0.00	\$0.00	0.00	\$0.00	8,889.46	\$12,854,392.00	0.00	\$0.00	4,875.44	13,764.90
Reelfoot	(22)*	0.00	\$0.00	0.00	\$0.00	496.53	\$109,531.78 \$72,151,10	0.00	\$0.00	7,914.17	8,410.70
Tennessee State Total	6	0.00 0.00	\$0.00 \$0.00	0.00 0.00	\$0.00 \$0.00	430.45	\$72,151.10	0.00 0.00	\$0.00 \$0.00	50,929.01 85,907.92	51,359.46 123,015.34
	0	0.00	\$0.00	0.00	\$0.00	37,107.42	\$33,283,463.57	0.00	\$0.00	65,507.52	123,013.34
Texas		0.00	60.00	0.00	#0.00	21 001 02	#14 O14 7E4 OO	C2 00	#0.00	7 701 70	20.000.71
Anahuac		0.00	\$0.00 \$0.00	0.00	\$0.00 \$0.00	31,081.83 49,235.68	\$14,014,754.08 \$1,833,531.80	63.09	\$0.00 \$0.00	7,721.79 66,088.73	38,866.71 115,324.41
Aransas Big Boggy		0.00	\$0.00	0.00	\$0.00	4,113.41	\$2,374,594.19	258.23	\$58,112.00	154.53	4,526.17
Brazoria		0.00	\$0.00	0.00	\$0.00	42,641.23	\$13,822,482.26	0.00	\$0.00	1,772.65	44,413.88
Buffalo Lake		0.00	\$0.00	0.00	\$0.00	0.00	\$0.00	0.00	\$0.00	7,664.16	7,664.16
FSA Interest TX	***	0.00	\$0.00	0.00	\$0.00	0.00	\$0.00	0.00	\$0.00	2,776.21	2,776.21
Hagerman		0.00	\$0.00	0.00	\$0.00	0.00	\$0.00	0.00	\$0.00	11,319.84	11,319.84
Laguna Atascosa		0.00	\$0.00	0.00	\$0.00	77,309.93	\$12,475,079.19	0.00	\$0.00	12,535.34	89,845.27
Little Sandy		0.00	\$0.00	0.00	\$0.00	0.00	\$0.00	3,802.00	\$0.00	0.00	3,802.00
Lower Rio Grande Valley		0.00	\$0.00	0.00	\$0.00	0.00	\$0.00	0.00	\$0.00	97,908.59	97,908.59
McFaddin		0.00	\$0.00	0.00	\$0.00	51,112.55	\$10,956,489.20	7,748.88	\$1,394,170.00	0.00	58,861.43
Moody		0.00	\$0.00	0.00	\$0.00	0.00	\$0.00	3,516.87	\$0.00	0.00	3,516.87
Muleshoe		0.00	\$0.00	0.00	\$0.00	2,154.80	\$25,740.00	0.00	\$0.00	4,294.30	6,449.10
San Bernard		408.14	\$1,197,280.00	0.00	\$0.00	46,982.77		2.32	\$1.00	15,624.83	62,609.92
Santa Ana		0.00	\$0.00	0.00	\$0.00	1,980.50	\$23,766.00	0.00	\$0.00	107.00	2,087.50
Texas Point		0.00	\$0.00	0.00	\$0.00	8,952.02	\$1,719,000.00	0.00	\$0.00	0.00	8,952.02
Trinity River	40	709.98	\$769,200.00	0.00	\$0.00	16,334.84	\$13,601,156.99	4.02	\$3,857.54	12,849.70	29,188.56
State Total	16	1,118.12	\$1,966,480.00	0.00	\$0.00	331,899.56	\$105,630,220.78	15,395.41	\$1,456,140.54	240,817.67	588,112.64
Utah		050.00	\$1 000 100 00	0.00	#0.00	00.400.44	* 40.005.040.47	45.70	4740.00	40.047.40	77 404 00
Bear River		359.08	\$1,080,400.00	0.00	\$0.00	28,439.11	\$10,385,049.47	45.76	\$740.00	48,617.12	77,101.99
Fish Springs	***	0.00	\$0.00 \$0.00	0.00	\$0.00	3,774.82	\$93,325.00	0.00	\$73.00 \$0.00	14,217.42	17,992.24 442.52
FSA Interest UT			\$0.00		\$0.00	0.00 5,014.98	\$0.00 \$461,084.25	0.00	\$501,793.15	442.52	9,271.74
Ouray State Total	3	0.00 359.08	\$0.00 \$1,080,400.00	-344.60 -344.60	\$0.00 \$0.00	37,228.91	\$461,084.25 \$10,939,458.72	1,139.86 1,185.62	\$502,606.15	3,116.90 66,393.96	104,808.49
Vermont	J	000.00	¥1,000,700.00	U-T-1.UU	ψυ.υυ	01,EE0.J1	ψ.υ,υυυ,τυυ./Z	1,103.02	4302,000.13	50,030.30	. 57,000.73
FSA Interest VT	***	0.00	\$0.00	0.00	\$0.00	0.00	\$0.00	0.00	\$0.00	71.00	71.00
Missisquoi		0.00	\$0.00	0.00	\$0.00	6,324.65	\$582,134.27	0.00	\$0.00	905.04	7,229.69
Silvio O. Conte	(43)	0.00	\$0.00	0.00	\$0.00	17,189.21	\$4,337,574.00	0.00	\$0.00	9,697.37	26,886.58
State Total	2	0.00	\$0.00	0.00	\$0.00	23,513.86	\$4,919,708.27	0.00	\$0.00	10,673.41	34,187.27
Virginia	_	2,23	40.00	,	Ţ5.5 0		, ,===,, •===	5.55	Ţ .	-,	.,
Back Bay		0.00	\$0.00	0.00	\$0.00	7,482.09	\$5,160,662.00	0.00	\$0.00	1,693.62	9,175.71
Chincoteague	(23)	0.00	\$0.00	0.00	\$0.00	9,513.02	\$635,403.91	0.00	\$0.00	4,101.66	13,614.68
Eastern Shore of Virginia	(==)	0.00	\$0.00	0.00	\$0.00	522.50	\$1,844,370.00	0.00	\$0.00	920.03	1,442.53
Fisherman Island		0.00	\$0.00	0.00	\$0.00	825.00	\$1,600,000.00	0.00	\$0.00	1,071.30	1,896.30
FSA Interest VA	***	0.00	\$0.00	0.00	\$0.00	0.00	\$0.00	0.00	\$0.00	133.70	133.70
Great Dismal Swamp	(24)*	0.00	\$0.00	0.00	\$0.00	3,128.95	\$4,233,762.98	0.00	\$0.00	82,196.69	85,325.64
Mackay Island	(24)*	0.00	\$0.00	0.00	\$0.00	874.40	\$26,855.75	0.00	\$0.00	7.74	882.14
Martin	(23)*	0.00	\$0.00	0.00	\$0.00	0.00	\$0.00	0.00	\$0.00	145.62	145.62

Table 1. Migratory Bird Refuges

FISCAL YEAR MBCF ACQUISITION						CUMULATIVE TOTALS AT END OF FISCAL YEAR							
	Fe	e Title	Easeme	nt or Lease		MB	All Other	Total					
State and Unit		Acres Cost		Acres Cost		Fee Title Acres Cost		nt or Lease Cost	Arres	Acres			
	Acres	Cost	Acres	Cost	Acres	COST	Acres	COST					
Virginia (Continued)		2.00	** 0.00	0.00	***	2.22	**	0.00	40.00	400.00	400.00		
Nansemond		0.00	\$0.00	0.00	\$0.00	0.00	\$0.00	0.00	\$0.00	422.99	422.99		
Occoquan Bay		0.00	\$0.00	0.00	\$0.00	0.00	\$0.00	0.00	\$0.00	642.07	642.07		
Plum Tree Island		0.00	\$0.00	0.00	\$0.00	0.00	\$0.00	0.00	\$0.00	3,501.68	3,501.68		
Presquile		0.00	\$0.00	0.00	\$0.00	0.00	\$0.00	0.00	\$0.00	1,328.92	1,328.92		
Rappahannock River Valley		0.00	\$0.00	0.00	\$0.00	1,287.30	\$2,270,200.00	123.40	\$585,001.00	7,308.72	8,719.42		
Wallops Island		0.00	\$0.00	0.00	\$0.00	0.00	\$0.00	0.00	\$0.00	373.00	373.00		
State Total	10	0.00	\$0.00	0.00	\$0.00	23,633.26	\$15,771,254.64	123.40	\$585,001.00	103,847.74	127,604.40		
Washington													
Columbia		0.00	\$0.00	0.00	\$0.00	11,361.77	\$426,346.04	0.00	\$0.00	16,933.76	28,295.53		
Conboy Lake		0.00	\$0.00	0.00	\$0.00	5,964.96	\$2,289,100.00	718.29	\$400,000.00	388.45	7,071.70		
FSA Interest WA	***	0.00	\$0.00	0.00	\$0.00	0.00	\$0.00	0.00	\$0.00	1,497.86	1,497.86		
Little Pend Oreille		0.00	\$0.00	0.00	\$0.00	4,216.65	\$27,414.00	0.00	\$0.00	38,376.92	42,593.57		
McNary		0.00	\$0.00	0.00	\$0.00	185.16	\$865.00	0.00	\$0.00	14,481.23	14,666.39		
Nisqually		0.00	\$0.00	0.00	\$0.00	2,494.24	\$3,861,990.17	0.55	\$3,000.00	2,080.05	4,574.84		
Pierce		0.00	\$0.00	0.00	\$0.00	0.00	\$0.00	0.00	\$0.00	329.38	329.38		
Ridgefield		0.00	\$0.00	0.00	\$0.00	4,670.16	\$4,033,600.00	1.74	\$21.00	556.34	5,228.24		
Saddle Mountain		0.00	\$0.00	0.00	\$0.00	0.00	\$0.00	0.00	\$0.00	161,485.93	161,485.93		
San Juan Islands		0.00	\$0.00	0.00	\$0.00	0.00 \$0.00		0.00	\$0.00	448.50	448.50		
Steigerwald Lake		0.00	\$0.00	0.00	\$0.00	50.00 \$500,000.00		0.00	\$0.00	996.02	1,046.02		
Toppenish		0.00	\$0.00	0.00	\$0.00	1,762.80	\$599,137.00	1.29	\$0.00	214.75	1,978.84		
Turnbull		303.00	\$455,000.00	0.00	\$0.00	14,617.70	\$1,509,411.38	0.00	\$0.00	4,791.30	19,409.00		
Umatilla	(4)*	0.00	\$0.00	0.00	\$0.00	0.00	0.00 \$0.00 0.0		\$0.00	14,875.83	14,875.83		
Willapa		0.00	\$0.00	0.00	\$0.00	8,616.42	\$5,122,010.74	0.12	\$0.00	8,335.69	16,952.23		
State Total	13	303.00	\$455,000.00	0.00	\$0.00	53,939.86	\$18,369,874.33	721.99	\$403,021.00	265,792.01	320,453.86		
West Virginia													
Canaan Valley		0.00	\$0.00	0.00	\$0.00	683.79	\$2,296,884.98	0.00	\$0.00	15,929.65	16,613.44		
FSA Interest WV	***	0.00	\$0.00	0.00	\$0.00	0.00	\$0.00	0.00	\$0.00	8.37	8.37		
State Total	1	0.00	\$0.00	0.00	\$0.00	683.79	\$2,296,884.98	0.00	\$0.00	15,938.02	16,621.81		
Wisconsin													
FSA Interest WI	***	0.00	\$0.00	0.00	\$0.00	0.00	\$0.00	0.00	\$0.00	6,126.70	6,126.70		
Horicon		0.00	\$0.00	0.00	\$0.00	21,098.37	\$555,238.34	29.00	\$356.00	286.59	21,413.96		
Necedah		0.00	\$0.00	0.00	\$0.00	244.92	\$3,194.26	0.00	\$0.00	43,470.94	43,715.86		
Trempealeau		0.00	\$0.00	0.00	\$0.00	593.89	\$0.00	0.00	\$0.00	5,824.54	6,418.43		
State Total	3	0.00	\$0.00	0.00	\$0.00	21,937.18	\$558,432.60	29.00	\$356.00	55,708.77	77,674.95		
Wyoming		0.00	\$0.00	0.00	\$0.00	21,007.10	\$666, ISE.66	20.00		55,755.77	77,07 1.00		
Bamforth		0.00	\$0.00	0.00	\$0.00	964.80	¢c 2c0 00	0.00	\$0.00	201.23	1,166.03		
Cokeville Meadows		0.00	\$0.00	0.00	\$0.00	4,738.89	\$6,368.00 \$2,101,412.61	320.00	\$36,037.42	4,200.43	9,259.32		
FSA Interest WY	***	0.00	\$0.00	0.00	\$0.00	4,738.89	\$2,101,412.61	0.00	\$30,037.42	3,287.75	3,287.75		
Hutton Lake		0.00	\$0.00	0.00	\$0.00			0.00	\$0.00	3,287.75 152.85			
Pathfinder		0.00	\$0.00		\$0.00	1,815.49	\$7,944.00 \$0.00	0.00			1,968.34		
			*	0.00	*	0.00	*		\$0.00	16,806.90	16,806.90		
Seedskadee State Total	-	0.00	\$0.00	0.00	\$0.00	0.00	\$0.00	0.00	\$0.00	27,235.22	27,235.22 E0 733 EG		
State Total	5	0.00	\$0.00	0.00	\$0.00	7,519.18	\$2,115,724.61	320.00	\$36,037.42	51,884.38	59,723.56		
Grand Total	372	6,998.98	\$12,277,973.00	157.20	\$1,025,000.00	2,399,752.63	\$618,131,507.50	135,433.61	\$98,860,620.34	7,799,782.68	10,334,968.92		

(1)	Als	o ir	ı Georgia	(16)	Als	o ir	n Virginia	(36)	Also	in New Hampshire
(2)	"	"	California	(17)	"	"	New Mexico	(37)	"	" Maine
(3)	"	"	Arizona	(18)	"	"	Illinois, Iowa, and Wisconsin	(38)	"	" West Virginia and Pennsylvania
(4)	"	"	Oregon	(19)	"	"	Iowa	(39)	"	" New York
(5)	"	"	Alabama	(20)	"	"	South Dakota	(40)	"	" New Jersey
(6)	"	"	Florida	(21)	"	"	Idaho	(41)	"	" New Hampshire and Vermont
(7)	"	"	South Carolina	(22)	"	"	Kentucky	(42)	"	" Massachusetts and Vermont
(8)	"	"	Missouri	(23)	"	"	Maryland	(43)	"	" Massachusetts and New Hampshire
(9)	"	"	Iowa, Minnesota, and Wisconsin	(24)	"	"	North Carolina			
(10)	"	"	Nebraska	(25)	"	"	Illinois, Iowa, and Minnesota	* -		Counted in another state
(11)	"	"	Illinois	(26)	"	"	Washington	** -		Denotes interests transferred by the FSA
(12)	"	"	Texas	(27)	"	"	Mississippi	FSA	-	Farm Service Agency (formerly Farmers Home
(13)	"	"	Illinois, Minnesota, and Wisconsin	(28)	"	"	Louisiana			Administration, Department of Agriculture)
(14)	"	"	Tennessee	(34)	"	"	West Virginia and Kentucky			
(15)	"	"	Nevada	(35)	"	"	Pennsylvania and Kentucky			

Negative numbers in the $Fiscal\ Year\ MBCF\ Acquisition\$ acreage totals reflect acres disposed through land-for-land exchanges, where the Service exchanged previously acquired refuge lands for other lands with superior wildlife habitat values. Exchanges also help to consolidate land holdings and improve land management efficiency.

Wetland Management Districts Map

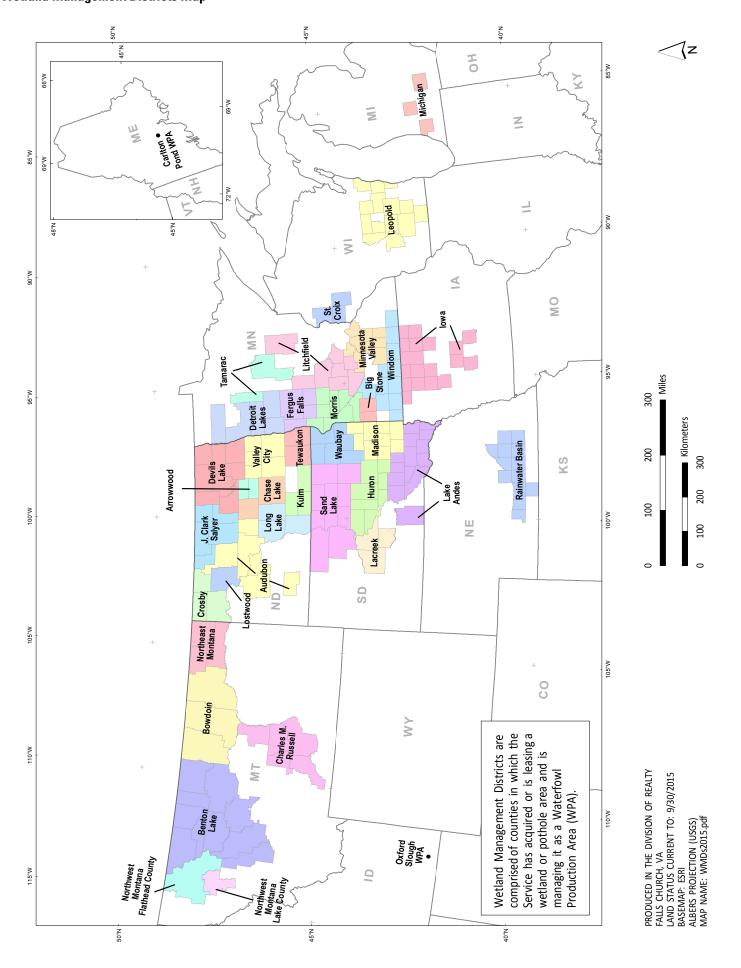


Table 2. Waterfowl Production Areas

1 1	0.00 0.00 0.00 0.00 0.00 0.00 0.00 0.0	\$0.00 \$0.00 \$0.00 \$0.00 \$0.00 \$0.00 \$0.00	0.00 0.00 0.00	\$0.00 \$0.00 \$0.00	1,878.41 1,878.41 1,878.41	**S530,000.00 **S530,000.00		cost \$0.00	All Other Acres	Total Acres
-	0.00 0.00 0.00 0.00 0.00 0.00 0.00	\$0.00 \$0.00 \$0.00 \$0.00	0.00 0.00 0.00	\$0.00 <i>\$0.00</i>	1,878.41 1,878.41	Cost \$530,000.00		Cost	Acres	Acres
-	0.00 0.00 0.00 0.00 0.00 0.00 0.00	\$0.00 \$0.00 \$0.00 \$0.00	0.00 0.00 0.00	\$0.00 <i>\$0.00</i>	1,878.41 1,878.41	\$530,000.00	0.00		0.00	1.05-
-	0.00 0.00 0.00 0.00 0.00 0.00	\$0.00 \$0.00 \$0.00 \$0.00	0.00 0.00	\$0.00	1,878.41		0.00	\$0.00	0.00	
-	0.00 0.00 0.00 0.00 0.00 0.00	\$0.00 \$0.00 \$0.00 \$0.00	0.00 0.00	\$0.00	1,878.41		0.00			1,878.41
-	0.00 0.00 0.00 0.00 0.00	\$0.00 \$0.00 \$0.00	0.00			φυου,υυυ.υυ	0.00	\$0.00	0.00 0.00	1,878.41
	0.00 0.00 0.00 0.00	\$0.00 \$0.00	0.00	40.00	1,070.41	\$530,000.00	0.00	\$0.00	0.00	1,878.41
	0.00 0.00 0.00	\$0.00				\$330,000.00	0.00	\$0.00	0.00	1,070.41
	0.00 0.00 0.00	\$0.00								
	0.00 0.00 0.00	\$0.00		\$0.00	391.33	\$599,600.00	0.00	\$0.00	0.00	391.33
	0.00		0.00	\$0.00	69.09	\$169,000.00	0.00	\$0.00	0.00	69.09
	0.00	\$0.00	0.00	\$0.00	2,720.25	\$3,284,677.82	5.70	\$10,200.00	0.00	2,725.95
		\$0.00	0.00	\$0.00	989.98	\$1,759,306.85	0.00	\$0.00	0.00	989.98
	0.00	\$0.00	0.00	\$0.00	5,717.48	\$10,542,966.00	84.00	\$37,725.00	649.29	6,450.77
	0.00	\$0.00	0.00	\$0.00	2,055.04	\$3,965,475.00	16.00	\$40,000.00	249.99	2,321.03
	0.00	\$0.00	0.00	\$0.00	1,133.43	\$3,305,500.00	0.00	\$0.00	0.00	1,133.43
	0.00	\$0.00	0.00	\$0.00	302.53	\$609,740.00	0.00	\$0.00	0.00	302.53
				-				-		837.50
										3,635.92
										41.00
										965.81
								-		
										654.16 110.00
										1,098.54
								· ·		1,096.54
				-	,					
								· ·		1,516.50
10								· ·		1,845.72
								·		26,310.77 26,310.77
10	0.00	\$U.UU	0.00	\$0.00	24,040.37	\$40,006,020.74	4/1./0	\$422,323.00	1,150.70	20,310.77
	0.00	¢0.00	0.00	60.00	1 000 21	£10.277.00	0.00	60.00	0.00	1 000 01
1										1,068.21
										1,068.21 1,068.21
	0.00	\$0.00	0.00	\$0.00	1,000.21	\$10,277.00	0.00	\$0.00	0.00	1,000.21
	0.00	¢0.00	0.00	60.00	110.00	ΦΕΕΩ 000 00	0.00	#0.00	271.20	201.20
						-				381.30 660.21
										394.40
2										1,435.91
										1,435.91
3	0.00	φυ.υυ	0.00	\$0.00	347.00	\$703,000.00	0.00	\$0.00	1,000.03	1,433.31
	0.00	90.00	0.00	00.00	E10.00	\$400,400,00	0.00	00.00	0.00	510.00
1										
,	0.00	\$0.00	0.00	\$0.00	310.00	\$400,400.00	0.00	\$0.00	0.00	510.00
	0.00	00.00	0.00	\$0.00	1 25/ 01	\$1 218 200 00	1 9/1 12	\$1 A72 Q71 QA	226.25	3,321.38
										2,300.84
2										· · · · · ·
2	0.00	\$0.00	110.42	\$154,450.00	3,043.23	\$3,200,420.00	2,330.74	\$1,000,320.04	220.23	5,622.22
	0.00	¢0.00	11.42	\$22.02E.00	12 212 22	ØE 270 470 EG	2 070 26	¢1 200 40E 00	47.22	16 120 02
										16,139.02
										16,269.38
								· ·		12,462.55
					-					1,583.88
-										16,008.29
5	7.50	\$21U,UUU.UU	130.11	\$147,675.00	44,3/9./6	\$13,902,327.50	14,247.90	\$3,094,854.49	3,835.46	62,463.12
	0.00	#0.00	0.00	00.00	0.010.00	62 400 140 00	C 140 0F	¢1 000 005 00	710.01	10 704 00
					-	1				16,764.82
							-			14,833.35
										40,638.30
					·	-		· ·		2,836.90
4	0.00	\$0.00	109.04	\$138,700.00	45,555.54	\$18,896,397.93	26,/83.71	\$8,442,997.23	2,/34.12	75,073.37
										111.86
	18 18 1 1 1 1 2 2 5 5 5 5 5 5 5 5 5 5 5 5 5 5	18 0.00 1 0.00 1 0.00 1 0.00 1 0.00 0.00 0	0.00 \$0.00	0.00 \$0.00 0.00	0.00	0.00	0.00	0.00	0.00	0.00

Table 2. Waterfowl Production Areas

		FISC	CAL YEAR MBO	CF ACQUIS	TION		CUMULATIV	L YEAR			
		Fee	Title	Easeme	nt or Lease	MBCF Fee Title Easement or Lease				All Other	Total
State and Unit		Acres	Cost	Acres	Cost	Acres	Cost	Lascine	Cost	Acres	Acres
Minnesota (Continued)											
Litchfield WMD											
Kandiyohi		0.00	\$0.00	-5.53	\$153,975.00	13,901.67	\$6,566,593.93	5,027.76	\$2,145,051.80	382.08	19,311.51
McLeod		0.00	\$0.00	0.00	\$0.00	1,720.79	\$3,646,793.00	1,111.46	\$1,271,544.90	0.00	2,832.25
Meeker		0.00	\$0.00	40.31	\$126,550.00	4,866.29	\$4,157,389.10	2,873.73	\$2,121,942.00	40.61	7,780.63
Renville		0.00	\$0.00	0.00	\$0.00	1,658.03	\$2,211,040.00	0.00	\$0.00	165.67	1,823.70
Stearns		0.00	\$0.00	0.00	\$0.00	9,175.07	\$3,127,833.87	1,602.81	\$734,660.70	354.61	11,132.49
Todd		0.00	\$0.00	0.00	\$0.00	802.85	\$385,672.20	42.58	\$17,480.00	0.00	845.43
Wright		0.00	\$0.00	7.37	\$22,925.00	3,044.57	\$6,276,520.90	444.87	\$246,500.00	142.80	3,632.24
WMD Total:	8	0.00	\$0.00	42.15	\$303,450.00	35,239.13	\$26,399,843.00	11,103.21	\$6,537,179.40	1,127.77	47,470.11
	0	0.00	\$0.00	42.13	\$303,430.00	33,233.13	\$20,333,043.00	11,103.21	φυ,337,173.40	1,127.77	47,470.11
Minnesota Valley WMD		0.00	¢0.00	0.00	¢0.00	1 102 77	¢1 657 250 00	725 61	¢1 1EC EEO OO	120 27	2.056.75
Blue Earth		0.00	\$0.00	0.00	\$0.00	1,182.77	\$1,657,250.00	735.61	\$1,156,550.00	138.37	2,056.75
Carver		0.00	\$0.00	0.00	\$0.00	0.00	\$0.00	47.57	\$68,976.50	219.00	266.57
Dakota		0.00	\$0.00	0.00	\$0.00	73.90	\$201,747.00	0.00	\$0.00	11.05	84.95
Le Sueur		0.00	\$0.00	0.00	\$0.00	356.11	\$525,754.50	242.15	\$222,878.50	85.88	684.14
Rice		0.00	\$0.00	0.00	\$0.00	315.60	\$438,999.35	580.79	\$1,020,141.25	206.64	1,103.03
Scott		0.00	\$0.00	0.00	\$0.00	40.00	\$109,200.00	164.21	\$248,001.00	82.91	287.12
Sibley		0.00	\$0.00	0.00	\$0.00	793.52	\$1,007,681.32	267.01	\$234,415.00	159.36	1,219.89
Steele		0.00	\$0.00	0.00	\$0.00	650.11	\$833,744.00	0.00	\$0.00	16.59	666.70
Waseca		0.00	\$0.00	0.00	\$0.00	260.00	\$646,000.00	0.00	\$0.00	40.00	300.00
WMD Total:	9	0.00	\$0.00	0.00	\$0.00	3,672.01	\$5,420,376.17	2,037.34	\$2,950,962.25	959.80	6,669.15
Morris WMD											
Big Stone		0.00	\$0.00	93.40	\$195,025.00	11,555.04	\$2,413,245.83	11,153.94	\$5,243,731.16	309.77	23,018.75
Chippewa		0.00	\$0.00	0.00	\$0.00	244.10	\$127,050.00	115.10	\$105,525.00	0.00	359.20
Lac Qui Parle		0.00	\$0.00	153.22	\$344,000.00	3,808.79	\$1,002,339.73	2,324.75	\$1,670,591.00	815.03	6,948.57
Pope		0.00	\$0.00	547.50	\$1,187,100.00	13,120.49	\$3,066,945.07	12,453.50	\$5,243,236.70	584.45	26,158.44
Stevens		0.00	\$0.00	0.00	\$0.00	9,552.66	\$3,463,001.64	1,242.87	\$386,515.00	338.93	11,134.46
Swift		0.00	\$0.00	0.00	\$0.00	7,635.58	\$1,860,080.17	2,194.97	\$1,028,119.40	320.00	10,150.55
Traverse		0.00	\$0.00	0.00	\$0.00	4,105.55	\$1,469,588.63	1,443.61	\$307,665.00	0.00	5,549.16
Yellow Medicine		0.00	\$0.00	0.00	\$0.00	1,082.68	\$879,683.30	1,273.77	\$963,152.40	332.00	2,688.45
WMD Total:	8	0.00	\$0.00	794.12	\$1,726,125.00	51,104.89	\$14,281,934.37	32,202.51	\$14,948,535.66	2,700.18	86,007.58
Tamarac WMD											
Cass		0.00	\$0.00	0.00	\$0.00	0.00	\$0.00	43.00	\$6,000.00	0.00	43.00
Clearwater		0.00	\$0.00	400.60	\$301,500.00	0.00	\$0.00	1,855.33	\$756,625.00	304.00	2,159.33
WMD Total:	2	0.00	\$0.00	400.60	\$301,500.00	0.00	\$0.00	1,898.33	\$762,625.00	304.00	2,202.33
Windom WMD							·	,			· ·
Cottonwood		0.00	\$0.00	65.47	\$322,300.00	3,137.96	\$1,681,553.85	298.59	\$454,925.00	354.00	3,790.55
Faribault		0.00	\$0.00	0.00	\$0.00	830.06	\$800,991.80	129.37	\$110,775.00	80.00	1,039.43
Freeborn		0.00	\$0.00	0.00	\$0.00	2,139.90	\$3,289,117.25	132.99	\$161,650.00	290.61	2,563.50
Jackson		0.00	\$0.00	0.00	\$0.00	4,695.00	\$4,497,146.28	477.69	\$961,550.00	143.07	5,315.76
Martin		0.00	\$0.00	0.00	\$0.00	333.89	\$645,369.60	271.65	\$287,184.39	43.00	648.54
Mower		0.00	\$0.00	0.00	\$0.00	0.00	\$0.00	0.00	\$0.00	137.94	137.94
Murray		0.00	\$0.00	158.24	\$583,000.00	2,221.94	\$2,691,477.00	297.28	\$887,725.00	480.26	2,999.48
Nobles		0.00	\$0.00	0.00	\$0.00	643.40	\$1,098,202.00	26.00	\$15,600.00	0.00	669.40
Redwood		0.00	\$0.00	0.00	\$0.00	0.00	\$0.00	62.02	\$48,875.00	0.00	62.02
Rock		0.00	\$0.00	0.00	\$0.00	0.00	\$0.00	104.79	\$233,950.00	0.00	104.79
Watonwan		0.00	\$0.00	0.00	\$0.00	56.65	\$31,157.50	168.42	\$112,209.80	0.00	225.07
WMD Total:	11	0.00	\$0.00	223.71	\$905,300.00	14,058.80	\$14,735,015.28	1,968.80	\$3,274,444.19	1,528.88	17,556.48
State Total	50	7. 50	\$210,000.00	1,818.15		197,565.36	\$14,735,015.26 \$97,356,714.25	92,592.54	\$42,478,124.26	13,416.46	303,574.36
	30	7.30	ψ= 10,000.00	.,010.13	ψυ υ111 <u>200.00</u>	. 01,000.00	ψυ.,υυυ,1 14.23	02,002.04	Ç.L,170,124.20	.0,710.70	550,51 T.50
Montana Ranton Laka IVMD											
Benton Lake WMD		0.00	ሰ ስ ስስ	0.00	60.00	707 40	¢200 ene 00	70.00	¢1E EEO 00	102 50	000.00
Cascade		0.00	\$0.00	0.00	\$0.00	727.46	\$299,606.00	78.00	\$15,550.00	193.50	998.96
Chouteau		0.00	\$0.00	0.00	\$1,844.57	2,136.13	\$538,543.00	661.03	\$34,377.00	280.00	3,077.16
Glacier		0.00	\$0.00	0.00	\$0.00	94.20	\$17,898.00	10,146.83	\$953,495.00	96.50	10,337.53
Hill		0.00	\$0.00	0.00	\$2,800.00	0.00	\$0.00	918.00	\$96,733.00	378.93	1,296.93
Lewis and Clark		0.00	\$0.00	0.00	\$0.00	0.00	\$0.00	3,317.07	\$1,071,782.00	2,810.88	6,127.95
Liberty		0.00	\$0.00	0.00	\$0.00	0.00	\$0.00	428.00	\$14,100.00	0.00	428.00
Pondera		0.00	\$0.00	0.00	\$0.00	640.00	\$93,000.00	8,715.01	\$1,990,000.00	94.96	9,449.97
Powell		0.00	\$0.00	0.00	\$0.00	1,886.81	\$2,130,084.00	23,203.06	\$6,650,635.00	4,807.60	29,897.47

Table 2. Waterfowl Production Areas

		FIS	CAL YEAR MB	CF ACQUIS	ITION				T END OF FISCA	L YEAR	
		Fee	e Title	Easeme	nt or Lease	Fee	MB Title		nt or Lease	All Other	Total
State and Unit		Acres	Cost	Acres	Cost	Acres	Cost		Cost	Acres	Acres
Montana (Continued)											
Benton Lake WMD											
Teton	*	0.00	\$0.00	0.00	\$0.00	1,486.05	\$376,253.00	5,413.13	\$241,818.00	921.64	7,820.82
Toole		0.00	\$0.00	0.00	\$0.00	4,610.48	\$1,003,964.00	12,161.09	\$916,245.00	5.28	16,776.85
WMD Total:	10	0.00	\$0.00	0.00	\$4,644.57	11,581.13	\$4,459,348.00	65,041.22	\$11,984,735.00	9,589.29	86,211.64
Bowdoin WMD			• • • • • • • • • • • • • • • • • • • •			,	, , ,	, .	,,,,,,,,,,,,,,,,,,,,,,,,,,,,,,,,,,,,,,,		
Blaine		0.00	\$0.00	1,006.00	\$147,600.00	2,435.26	\$167,340.00	9,083.44	\$1,090,395.00	12,164.00	23,682.70
Phillips	*	0.00	\$0.00	1,933.96	\$338,288.08	7,739.96	\$2,034,063.00	62,748.48	\$7,679,633.26	13,780.68	84,269.12
Valley		0.00	\$0.00	1,879.00	\$322,100.00	0.00	\$0.00	2,080.00	\$350,260.00	30.00	2,110.00
WMD Total:	3	0.00	\$0.00	4,818.96	\$807,988.08	10,175.22	\$2,201,403.00	73,911.92	\$9,120,288.26	25,974.68	110,061.82
Charles M. Russell WMD			71.00	,,,,,,,,,,,,,,,,,,,,,,,,,,,,,,,,,,,,,,,	4001,000100	10,110.22	42,201,100.00	,	4 0,120,200.20	20,011100	110,00110
Golden Valley		0.00	\$0.00	0.00	\$489.94	760.27	\$76,427.00	160.00	\$8,342.99	0.00	920.27
Musselshell		0.00	\$0.00	0.00	\$2,080.00	532.45	\$163,001.00	160.00	\$17,355.20	0.00	692.45
Petroleum		0.00	\$0.00	0.00	\$0.00	40.00	\$23,800.00	0.00	\$0.00	0.00	40.00
Stillwater		0.00	\$0.00	0.00	\$0.00	1,828.10	\$207,625.00	0.00	\$0.00	0.38	1,828.48
Yellowstone		0.00	\$0.00	0.00	\$0.00	486.42	\$55,600.00	0.00	\$0.00	0.00	486.42
WMD Total:	5	0.00	\$0.00	0.00	\$2.569.94	3,647.24	\$526,453.00	320.00	\$25,698.19	0.00	3,967.62
	J	0.00	φυ.υυ	0.00	\$2,303.34	3,047.24	φυ20,403.00	320.00	φ∠3,030.19	0.38	3,307.02
NE Montana WMD		0.00	#0.00	0.00	#0.00	1 000 50	607 CC0 00	470 CF	¢41 10F 00	E40 F0	2 000 75
Daniels		0.00	\$0.00	0.00	\$0.00	1,080.58	\$97,669.00	472.65	\$41,125.00	546.52	2,099.75
Roosevelt		0.00	\$0.00	0.00	\$0.00	179.20	\$14,000.00	7,402.42	\$392,500.00	0.00	7,581.62
Sheridan	_	0.00	\$0.00	817.21	\$157,600.00	9,328.01	\$950,442.23	10,847.41	\$856,625.00	2,735.03	22,910.45
WMD Total:	3	0.00	\$0.00	817.21	\$157,600.00	10,587.79	\$1,062,111.23	18,722.48	\$1,290,250.00	3,281.55	32,591.82
NW Montana - Flathead WMD			*		*		*				
Flathead		0.00	\$0.00	0.00	\$0.00	4,410.31	\$2,246,518.00	0.00	\$0.00	996.51	5,406.82
WMD Total:	1	0.00	\$0.00	0.00	\$0.00	4,410.31	\$2,246,518.00	0.00	\$0.00	996.51	5,406.82
NW Montana - Lake WMD											
Lake	*	0.00	\$0.00	0.00	\$0.00	1,480.86	\$1,460,555.00	4,131.61	\$3,103,430.00	1,949.14	7,561.61
WMD Total:	1	0.00	\$0.00	0.00	\$0.00	1,480.86	\$1,460,555.00	4,131.61	\$3,103,430.00	1,949.14	7,561.61
State Total	23	0.00	\$0.00	5,636.17	\$972,802.59	41,882.55	\$11,956,388.23	162,127.23	\$25,524,401.45	41,791.55	245,801.33
Nebraska											
Rainwater Basin WMD											
Adams		0.00	\$0.00	0.00	\$0.00	160.00	\$110,000.00	0.00	\$11,316.89	234.56	394.56
Clay		0.00	\$0.00	0.00	\$0.00	4,216.27	\$1,622,444.00	0.80	\$0.00	2,988.34	7,205.41
Fillmore		0.00	\$0.00	0.00	\$0.00	2,937.60	\$1,142,453.00	6.60	\$24.00	638.90	3,583.10
Franklin		0.00	\$0.00	0.00	\$0.00	1,625.96	\$402,698.00	0.00	\$0.00	319.24	1,945.20
Gosper		0.00	\$0.00	0.00	\$0.00	1,451.50	\$233,923.00	0.00	\$0.00	0.00	1,451.50
Hall	*	0.00	\$0.00	0.00	\$0.00	328.77	\$433,000.00	0.00	\$0.00	320.70	649.47
Hamilton	*	0.00	\$0.00	0.00	\$0.00	400.00	\$407,450.00	0.00	\$5,899.02	785.17	1,185.17
Kearney	*	0.00	\$0.00	0.00	\$0.00	2,874.43	\$657,681.00	0.00	\$0.00	253.98	3,128.41
Phelps		0.00	\$0.00	0.00	\$0.00	4,195.14	\$3,052,111.00	0.00	\$0.00	626.39	4,821.53
Polk FSA	**	0.00	\$0.00	0.00	\$0.00	0.00	\$0.00	0.00	\$0.00	140.78	140.78
Saline FSA	**	0.00	\$0.00	0.00	\$0.00	0.00	\$0.00	0.00	\$0.00	104.35	104.35
Seward		0.00	\$0.00	0.00	\$0.00	278.67	\$101,746.45	0.00	\$0.00	342.31	620.98
York	*	0.00	\$0.00	0.00	\$0.00	679.20	\$194,429.00	0.00	\$0.00	372.86	1,052.06
WMD Total:	11	0.00	\$0.00	0.00	\$0.00	19,147.54	\$8,357,935.45	7.40	\$17,239.91	7,127.58	26,282.52
State Total	11	0.00	\$0.00	0.00	\$0.00	19,147.54	\$8,357,935.45	7.40	\$17,239.91	7,127.58	26,282.52
North Dakota											
Arrowwood WMD											
Eddy	*	0.00	\$0.00	0.00	\$0.00	4,627.21	\$498,001.00	12,062.63	\$399,970.00	446.34	17,136.18
Foster		0.00	\$0.00	0.00	\$0.00	1,487.07	\$96,568.00	7,768.00	\$2,059,515.00	0.00	9,255.07
WMD Total:	2	0.00	\$0.00	0.00	\$0.00	6,114.28	\$594,569.00	19,830.63	\$2,459,485.00	446.34	26,391.25
Audubon WMD											
Dunn FSA	**	0.00	\$0.00	0.00	\$0.00	0.00	\$0.00	0.00	\$0.00	1,235.20	1,235.20
Hettinger		0.00	\$0.00	0.00	\$0.00	0.00	\$0.00	0.00	\$0.00	1,202.60	1,202.60
McLean		0.00	\$0.00	1,864.00		4,219.10	\$536,234.00	26,846.00	\$4,538,690.00	24,876.48	55,941.58
	*	0.00	\$0.00	0.00	\$0.00	0.00	\$0.00	0.00	\$0.00	1,046.00	1,046.00
Mercer			ψυ.υυ	0.00	ψ0.00	0.00	ψ0.00				
Mercer Sheridan	*	በ በበ	ድበ በብ	447 NO	\$298 025 00	7 661 50	\$468 427 00	36 542 34	\$3 228 670 00	34 968 27	/91/211
Sheridan Ward	*	0.00	\$0.00 \$0.00	447.00 -1.10	\$298,025.00 \$1,300.00	7,661.50 5,868.60	\$468,427.00 \$489,211.00	36,542.34 38,940.51	\$3,228,670.00 \$1,467,339.00	34,968.27 15,084.53	79,172.11 59,893.64

Table 2. Waterfowl Production Areas

	FISCAL YEAR MBCF ACQUISITION CUMULATIVE TOTALS AT END (T END OF FISCA	L YEAR			
		Fee	Fee Title Easement or Lease		nt or Lease	Fee	Title		nt or Lease	All Other	Total
State and Unit	1	Acres	Cost	Acres	Cost	Acres	Cost		Cost	Acres	Acres
North Dakota (Continued)											
Chase Lake Prairie Project WN	1D										
Stutsman	*	0.00	\$0.00	1,644.00		23,403.35	\$1,308,016.00	52,352.44	\$9,098,403.00	41,781.06	117,536.85
Wells	*	0.00	\$0.00	51.00	\$18,500.00	7,471.61	\$1,153,059.00	13,894.00	\$774,127.00	6,882.34	28,247.95
WMD Total:	2	0.00	\$0.00	1,695.00	\$2,317,550.00	30,874.96	\$2,461,075.00	66,246.44	\$9,872,530.00	48,663.40	145,784.80
Crosby WMD											
Burke		0.00	\$0.00	0.00	\$0.00	3,545.96	\$180,068.00	27,018.00	\$799,705.00	20,797.95	51,361.91
Divide	*	30.00	\$24,750.00	86.00	\$42,350.00	9,474.62	\$499,540.00	35,871.69	\$854,835.00	11,694.16	57,040.47
Williams		0.00	\$0.00	43.00	\$17,400.00	4,163.17	\$278,057.00	8,585.00	\$275,475.00	1,985.86	14,734.03
WMD Total:	3	30.00	\$24,750.00	129.00	\$59,750.00	17,183.75	\$957,665.00	71,474.69	\$1,930,015.00	34,477.97	123,136.41
Devils Lake WMD	*		***		A.O. O. O.		****		** *** *** ***		
Benson	*	0.00	\$0.00	521.00	\$467,675.00	7,296.77	\$607,908.00	37,231.81	\$2,143,880.00	9,525.39	54,053.97
Cavalier	*	0.00	\$0.00	0.00	\$0.00	10,129.12	\$1,354,471.00	14,521.00	\$1,277,315.00	1,273.71	25,923.83
Grand Forks	*	0.00	\$0.00	63.00	\$82,825.00	6,934.43	\$1,874,422.05	1,228.00	\$143,785.00	1,021.26	9,183.69
Nelson	*	0.00	\$0.00	0.00	\$0.00	3,203.23	\$174,341.00 \$218,677.00	37,856.70	\$1,336,445.00	3,943.12	45,003.05 2,691.46
Pembina Ramsov	*	0.00	\$0.00	0.00	\$0.00	2,258.56 8,183.04	\$218,677.00	139.00	\$1,900.00	293.90	40,994.31
Ramsey Towner	 *	0.00	\$0.00 \$0.00	108.00 772.96	\$91,600.00 \$867,750.00	3,837.02	\$1,144,252.00	29,991.00 25,556.36	\$1,319,660.00 \$1,553,540.00	2,820.27 7,451.35	36,844.73
Walsh	*	0.00	\$0.00	0.00	\$0.00	1,393.19	\$98,128.00	8,463.00		1,323.63	11,179.82
WMD Total:	8	0.00	\$0.00	1,464.96	\$1,509,850.00	43.235.36	\$5,966,345.05	154,986.87	\$254,150.00 \$8,030,675.00	27,652.63	225,874.86
J. Clark Salyer WMD	0	0.00	\$0.00	1,404.30	\$1,505,650.00	43,233.30	\$3,300,345.05	134,300.07	\$6,030,073.00	27,032.03	223,074.00
Bottineau	*	0.00	\$0.00	644.00	\$801,400.00	2,334.06	\$200,763.00	31,020.69	\$2,573,755.00	1,393.13	34,747.88
McHenry	*	0.00	\$0.00	0.00	\$0.00	4,888.80	\$374,404.50	32,353.00	\$1,583,545.00	37,286.47	74,528.27
Pierce	×	0.00	\$0.00	46.00	\$72,650.00	8,403.66	\$936,855.00	37,915.00	\$1,713,760.00	13,485.57	59,804.23
Renville		0.00	\$0.00	0.00	\$0.00	311.09	\$23,523.00	17,028.00	\$1,890,140.00	54.60	17,393.69
Rolette		0.00	\$0.00	0.00	\$0.00	5,685.92	\$759,347.00	21,028.01	\$847,295.00	722.96	27,436.89
WMD Total:	5	0.00	\$0.00	690.00	\$874,050.00	21,623.53	\$2,294,892.50	139,344.70	\$8,608,495.00	52,942.73	213,910.96
Kulm WMD	J	0.00	φυ.υυ	000.00	ψ074,030.00	21,020.30	Ψ2,234,032.30	100,077.70	ψυ,υυυ, τυυ.υυ	32,042.70	210,010.00
Dickey	×	0.00	\$0.00	962.00	\$2,450,900.00	9,735.40	\$1,150,816.00	32,471.02	\$7,458,025.00	20,520.72	62,727.14
La Moure	×	0.00	\$0.00	1,243.00	\$2,407,950.00	4,799.96	\$505,095.00	23,747.25	\$17,546,674.00	2,629.31	31,176.52
Logan	*	0.00	\$0.00	0.00	\$0.00	11,226.24	\$1,006,598.00	39,867.73	\$1,451,786.00	24,938.19	76,032.16
McIntosh	*	0.00	\$0.00	1,526.00	\$1,198,725.00	17,373.48	\$1,368,865.00	33,642.00	\$2,672,685.00	17,091.34	68,106.82
WMD Total:	4	0.00	\$0.00	3,731.00	\$6,057,575.00	43,135.08	\$4,031,374.00	129,728.00	\$29,129,170.00	65,179.56	238,042.64
Long Lake WMD				,		,		,		,	<u> </u>
Burleigh	×	0.00	\$0.00	149.00	\$209,575.00	9,451.44	\$1,899,164.00	28,822.10	\$1,553,150.00	39,825.79	78,099.33
Emmons	*	0.00	\$0.00	158.00	\$228,050.00	3,135.29	\$174,321.75	13,035.00	\$842,175.00	5,102.48	21,272.77
Kidder	×	0.00	\$0.00	541.00	\$453,125.00	5,547.52	\$438,439.00	65,787.02	\$1,681,305.00	51,823.32	123,157.86
WMD Total:	3	0.00	\$0.00	848.00	\$890,750.00	18,134.25	\$2,511,924.75	107,644.12	\$4,076,630.00	96,751.59	222,529.96
Lostwood WMD											
Mountrail	*	0.00	\$0.00	6.00	\$7,300.00	9,905.10	\$940,661.00	32,358.00	\$1,345,206.00	37,721.28	79,984.38
WMD Total:	1	0.00	\$0.00	6.00	\$7,300.00	9,905.10	\$940,661.00	32,358.00	\$1,345,206.00	37,721.28	79,984.38
Tewaukon WMD											
Ransom		0.00	\$0.00	153.00	\$379,200.00	4,315.02	\$617,357.00	21,427.08	\$2,792,025.00	3,959.58	29,701.68
Richland		0.00	\$0.00	112.00	\$179,250.00	6,523.60	\$2,085,181.00	2,744.80	\$1,232,420.00	4,886.32	14,154.72
Sargent	*	0.00	\$0.00	99.00	\$221,450.00	3,537.46	\$305,439.00	15,307.40	\$2,232,510.00	10,000.81	28,845.67
WMD Total:	3	0.00	\$0.00	364.00	\$779,900.00	14,376.08	\$3,007,977.00	39,479.28	\$6,256,955.00	18,846.71	72,702.07
Valley City WMD											
Barnes	*	49.04	\$127,775.00	726.45		6,710.72	\$1,085,862.00	22,545.45	\$6,878,860.00	2,350.67	31,606.84
Cass		0.00	\$0.00	0.00	\$0.00	3,439.89	\$628,344.00	1,709.00	\$133,825.00	50.90	5,199.79
Griggs		0.00	\$0.00	247.00	\$344,175.00	3,069.46	\$373,990.00	17,617.00	\$1,398,550.00	260.25	20,946.71
Steele		0.00	\$0.00	0.00	\$0.00	3,249.25	\$538,345.00	4,045.00	\$274,320.00	359.30	7,653.55
Traill		0.00	\$0.00	0.00	\$0.00	719.36	\$75,109.00	233.00	\$4,830.00	1.00	953.36
WMD Total:	5	49.04	\$127,775.00	973.45		17,188.68	\$2,701,650.00	46,149.45	\$8,690,385.00	3,022.12	66,360.25
State Total	41	79.04	\$152,525.00	12,211.31	\$16,974,700.00	239,520.27	\$26,962,005.30	909,571.03	\$89,634,245.00	464,117.41	1,613,208.71
South Dakota											
Huron WMD	*	0.00	40.00	75440	MO10 F7F 00	7.440.00	Ø1 0FF 040 00	FF 000 04	M1F CO7 4F0 00	4 005 0	00 400 71
Beadle	^	0.00	\$0.00	754.40	\$912,575.00	7,419.36	\$1,855,212.69	55,008.01	\$15,667,450.00	4,005.34	66,432.71
Buffalo		0.00	\$0.00	3,022.67	\$2,182,200.00	0.00	\$0.00	7,721.47	\$4,196,678.00	6,472.23	14,193.70

Table 2. Waterfowl Production Areas

		FIS	CAL YEAR MB	CF ACQUIS	ITION		CUMULATIV	L YEAR			
		Fee	Title	Easement or Lease		Fee	MB Title		nt or Lease	All Other	Total
State and Unit		Acres	Cost	Acres	Cost	Acres	Cost		Cost	Acres	Acres
South Dakota (Continued	d)										
Huron WMD											
Hand	*	0.00	\$0.00	2,556.08	\$2,257,925.00	3,700.56	\$616,260.35	73,113.71	\$15,143,299.00	6,966.72	83,780.99
Hughes		0.00	\$0.00	0.00	\$0.00	455.99	\$82,800.00	3,260.89	\$444,875.00	72.20	3,789.08
Hyde	*	0.00	\$0.00	41.00	\$18,525.00	0.00	\$0.00	36,969.79	\$5,842,135.00	14,476.14	51,445.93
Jerauld	*	0.00	\$0.00	0.00	\$0.00	1,430.40	\$217,041.00	28,456.83	\$5,088,640.00	894.70	30,781.93
Sanborn	*	0.00	\$0.00	0.00	\$0.00	93.00	\$5,250.00	46,098.13	\$9,348,345.00	738.15	46,929.28
Sully	*	0.00	\$0.00	0.00	\$0.00	266.48	\$9,993.00	4,072.73	\$626,590.00	1,983.48	6,322.69
WMD Total:	8	0.00	\$0.00	6,374.15	\$5,371,225.00	13,365.79	\$2,786,557.04	254,701.56	\$56,358,012.00	35,608.96	303,676.31
Lacreek WMD											
Haakon FSA	**	0.00	\$0.00	0.00	\$0.00	0.00	\$0.00	0.00	\$0.00	1,806.10	1,806.10
Jones FSA	**	0.00	\$0.00	0.00	\$0.00	0.00	\$0.00	0.00	\$0.00	221.97	221.97
Stanley FSA	**	0.00	\$0.00	0.00	\$0.00	0.00	\$0.00	0.00	\$0.00	1,430.30	1,430.30
WMD Total:	0	0.00	\$0.00	0.00	\$0.00	0.00	\$0.00	0.00	\$0.00	3,458.37	3,458.37
Lake Andes WMD											
Aurora	*	0.00	\$0.00	135.41	\$225,475.00	4,876.08	\$798,316.00	43,674.28	\$10,027,795.00	1,511.37	50,061.73
Bon Homme	*	0.00	\$0.00	0.00	\$0.00	1,174.17	\$323,624.90	403.00	\$217,130.00	323.54	1,900.71
Brule		0.00	\$0.00	1,933.50	\$2,392,950.00	1,074.13	\$89,404.00	25,711.11	\$8,143,330.00	2,501.77	29,287.01
Charles Mix	*	0.00	\$0.00	0.00	\$0.00	4,110.82	\$1,162,147.00	8,988.41	\$1,819,935.00	1,546.31	14,645.54
Clay	*	0.00	\$0.00	0.00	\$0.00	40.00	\$8,000.00	7.00	\$200.00	52.50	99.50
Davison	*	0.00	\$0.00	675.90	\$705,639.57	229.92	\$24,540.00	1,849.07	\$1,637,604.57	333.11	2,412.10
Douglas	*	0.00	\$0.00	0.00	\$0.00	3,852.05	\$647,691.00	4,438.64	\$895,250.00	619.27	8,909.96
Hanson	*	0.00	\$0.00	217.79	\$439,525.00	1,075.60	\$281,853.00	4,355.20	\$2,117,930.00	132.80	5,563.60
Hutchinson	*	0.00	\$0.00	0.00	\$0.00	789.51	\$227,646.25	1,057.00	\$151,075.00	172.50	2,019.01
Lincoln		0.00	\$0.00	0.00	\$0.00	177.22	\$39,925.00	300.50	\$112,645.00	0.00	477.72
Tripp FSA	**	0.00	\$0.00	0.00	\$0.00	0.00	\$0.00	0.00	\$0.00	5.90	5.90
Turner	*	0.00	\$0.00	0.00	\$0.00	991.73	\$727,444.90	353.00	\$106,090.00	126.90	1,471.63
Union		0.00	\$0.00	0.00	\$0.00	96.02	\$22,331.00	0.00	\$0.00	0.00	96.02
Yankton		0.00	\$0.00	0.00	\$0.00	294.63	\$128,562.00	123.00	\$5,375.00	365.60	783.23
WMD Total:	13	0.00	\$0.00	2,962.60	\$3,763,589.57	18,781.88	\$4,481,485.05	91,260.21	\$25,234,359.57	7,691.57	117,733.66
Madison WMD	*		***		***	0.450.45	** *** ***		**********		40.400.00
Brookings	*	0.00	\$0.00	0.00	\$0.00	6,159.47	\$1,650,276.70	7,976.05	\$2,188,866.00	4,303.31	18,438.83
Deuel	*	0.00	\$0.00	241.00	\$86,640.00	3,228.87	\$492,022.00	30,172.08	\$4,942,732.00	9,582.96	42,983.91
Hamlin	*	0.00	\$0.00	0.00	\$0.00	3,375.89	\$943,938.00	6,242.74	\$1,130,630.00	323.90	9,942.53
Kingsbury	*	0.00	\$0.00	39.43	\$103,638.00	5,256.36	\$1,258,255.50	26,369.04	\$5,274,219.00	6,523.06	38,148.46
Lake	*	-4.03	\$0.00	0.00	\$0.00	5,668.92	\$1,296,457.75	6,657.32	\$1,953,635.00	917.12	13,243.36
McCook	*	0.00	\$0.00	194.00	\$393,150.00	3,362.96	\$680,845.60	7,212.31	\$1,975,270.00	958.68	11,533.95
Miner	*	0.00	\$0.00	289.00	\$643,935.00	1,545.87	\$153,695.00	31,111.02	\$11,906,650.00	1,592.64	34,249.53
Minnehaha	*	-3.49	\$0.00	0.00	\$0.00	4,602.54	\$1,342,286.00	1,720.44	\$387,620.00	79.10	6,402.08
Moody		0.00	\$0.00	0.00	\$0.00	2,903.78	\$927,478.85	1,959.02	\$645,930.00	828.37	5,691.17
WMD Total:	9	-7.52	\$0.00	763.43	\$1,227,363.00	36,104.66	\$8,745,255.40	119,420.02	\$30,405,552.00	25,109.14	180,633.82
Sand Lake WMD		0.00	¢0.00	2 000 05	¢1 040 202 42	4 207 CE	¢06E E33 00	E7 EC0 20	¢12 CE7 010 42	1 620 40	62 405 42
Brown Campbell		0.00	\$0.00	2,008.05	\$1,948,202.43 \$2,765,450.00	4,207.65 1,919.71	\$865,523.80 \$185.541.00	57,568.29	\$12,657,810.43	1,629.49	63,405.43 42,531.13
	**	0.00	\$0.00	3,686.11		,	,,.	37,256.15	\$8,101,555.00	3,355.27	
Corson FSA Dewey FSA	**	0.00	\$0.00 \$0.00	0.00	\$0.00 \$0.00	0.00	\$0.00 \$0.00	0.00	\$0.00 \$0.00	1,105.90 2,361.80	1,105.90 2,361.80
Edmunds	*	0.00	\$0.00	0.00	\$0.00	9,074.49	\$1,767,201.00	135,091.10	\$0.00	3,171.04	147,336.63
Faulk	*	0.00	\$0.00	0.00	\$0.00	2,726.88	\$1,767,201.00	140,136.27	\$10,157,823.00	3,721.51	146,584.66
McPherson	*	89.61	\$197,150.00	699.45	\$628,900.00	19,331.63	\$712,995.00	158,078.64	\$12,932,840.00	14,739.95	192,150.22
Potter	*	0.00	\$0.00	196.27	\$172,600.00	652.63	\$3,376,761.60	29,753.51	\$4,480,680.00	415.10	30,821.24
Spink	*	0.00	\$0.00	219.30	\$172,800.00	2,220.86	\$71,179.00	32,285.05	\$4,480,680.00	1,650.21	36,156.12
Walworth	*	0.00	\$0.00	389.12	\$326,950.00	1,270.54	\$399,130.00	23,359.84	\$2,779,515.00	853.30	25,483.68
WMD Total:	8	89.61	\$197,150.00	7,198.30	\$5,992,952.43	41,404.39	\$7,772,131.60	613,528.85	\$78,368,173.43	33,003.57	687,936.81
	ŏ	09.01	φισ/,ισυ.υ0	1,138.30	φυ,συΖ,υΌΖ.43	41,404.39	φ1,112,131.00	U13,328.85	φ10,300,113.43	JJ,UUJ.5/	007,330.8T
Waubay WMD	*	0.00	ድ ስ ስስ	1 520 62	¢1 571 025 00	E 010 0F	\$014 E02 00	VO 236 64	\$5 670 000 00	1 100 40	EC 242 12
Clark Codington	*	0.00	\$0.00 \$0.00	1,530.62 478.19	\$1,571,925.00 \$410,300.00	5,819.05 4,915.24	\$814,503.90 \$882,837.70	49,336.64 13,150.86	\$5,678,800.00 \$2,447,715.00	1,186.43 1,546.65	56,342.12 19,612.75
	**	0.00	\$0.00	1,240.43	\$735,400.00	7,025.43	\$882,837.70	47,206.93	\$4,478,420.00	-	55,886.11
Day Grant		0.00	\$0.00	641.64	\$461,225.00	5,362.99	\$1,005,000.00	26,969.00	\$4,478,420.00	1,653.75 819.60	33,151.59
Marshall	*	0.00	\$0.00	339.41	\$291,300.00	10,841.65	\$1,005,000.00	59,633.84	\$5,578,845.00	767.26	71,242.75
iviai siiall		0.00	\$0.00	ააუ.41	φεσι,ουυ.υυ	10,041.00	φ1,323,323.00	JJ,UJJ.04	φυ,4ο1,700.00	101.20	/1,242./3

Table 2. Waterfowl Production Areas

		FIS	CAL YEAR MB	CF ACQUIS	ITION		CUMULATI	VE TOTALS A	T END OF FISCA	L YEAR	
		Г	e Title	F			МЕ	BCF			
		ree	e i itie	Easeme	ent or Lease	Fee	Title	Easeme	nt or Lease	All Other	Total
State and Unit		Acres	Cost	Acres	Cost	Acres	Cost		Cost	Acres	Acres
South Dakota (Continued)											
Waubay WMD											
Roberts	*	0.00	\$0.00	0.00	\$0.00	4,908.32	\$823,410.80	52,251.10	\$4,078,900.00	2,728.08	59,887.50
WMD Total:	6	0.00	\$0.00	4,230.29	\$3,470,150.00	38,872.68	\$6,296,788.40	248,548.37	\$27,694,436.00	8,701.77	296,122.82
State Total	44	82.09	\$197,150.00	21,528.77	\$19,825,280.00	148,529.40	\$30,082,217.49	1,327,459.01	\$218,060,533.00	113,573.38	1,589,561.79
Wisconsin											
Leopold WMD											
Adams		0.00	\$0.00	0.00	\$0.00	344.00	\$172,500.00	0.00	\$0.00	0.00	344.00
Columbia		0.00	\$0.00	0.00	\$0.00	3,745.43	\$5,354,951.45	0.00	\$0.00	97.85	3,843.28
Dane		0.00	\$0.00	0.00	\$0.00	1,671.36	\$2,979,875.65	0.00	\$0.00	117.21	1,788.57
Dodge		0.00	\$0.00	0.00	\$0.00	698.98	\$1,079,141.16	0.43	\$1,000.00	154.81	854.22
Fond du Lac		0.00	\$0.00	0.00	\$0.00	881.06	\$1,699,888.00	0.00	\$0.00	373.84	1,254.90
Jefferson		0.00	\$0.00	0.00	\$0.00	249.79	\$241,239.00	0.00	\$0.00	62.00	311.79
Manitowoc		0.00	\$0.00	0.00	\$0.00	256.13	\$186,000.00	0.00	\$0.00	75.00	331.13
Marquette		0.00	\$0.00	0.00	\$0.00	259.97	\$119,480.00	0.00	\$0.00	0.00	259.97
Ozaukee		0.00	\$0.00	0.00	\$0.00	709.30	\$1,591,413.40	0.00	\$0.00	0.00	709.30
Rock		0.00	\$0.00	0.00	\$0.00	349.32	\$302,358.71	0.00	\$0.00	100.00	449.32
Sauk		0.00	\$0.00	0.00	\$0.00	26.87	\$191,000.00	0.00	\$0.00	210.88	237.75
Sheboygan		0.00	\$0.00	0.00	\$0.00	499.03	\$1,364,636.94	0.00	\$0.00	311.99	811.02
Waushara		0.00	\$0.00	0.00	\$0.00	232.30	\$243,000.00	0.00	\$6,000.00	0.00	232.30
Winnebago		0.00	\$0.00	0.00	\$0.00	1,870.13	\$1,348,651.00	0.00	\$0.00	318.45	2,188.58
WMD Total:	14	0.00	\$0.00	0.00	\$0.00	11,793.67	\$16,874,135.31	0.43	\$7,000.00	1,822.03	13,616.13
St. Croix WMD											
Dunn		0.00	\$0.00	0.00	\$0.00	726.45	\$1,043,700.00	0.00	\$0.00	150.80	877.25
Polk		0.00	\$0.00	0.00	\$0.00	935.09	\$875,424.00	0.00	\$0.00	221.98	1,157.07
St. Croix		0.00	\$0.00	0.00	\$0.00	5,773.55	\$9,059,904.56	0.64	\$1,500.00	433.84	6,208.03
WMD Total:	3	0.00	\$0.00	0.00	\$0.00	7,435.09	\$10,979,028.56	0.64	\$1,500.00	806.62	8,242.35
State Total	17	0.00	\$0.00	0.00	\$0.00	19,228.76	\$27,853,163.87	1.07	\$8,500.00	2,628.65	21,858.48
Grand Total	209	168.63	\$559,675.00	41,194.40	\$41,449,982.59	693,815.95	\$249,438,622.41	2,492,229.98	\$376,145,368.62	644,934.56	3,830,980.49

^{*} These counties include interests transferred by the FSA.

 $FSA - Farm \ Service \ Agency \ (formerly \ Farmers \ Home \ Administration, \ Department \ of \ Agriculture)$

Negative numbers in the $Fiscal\ Year\ MBCF\ Acquisition\$ acreage totals reflect acres disposed through land-for-land exchanges, where the Service exchanged previously acquired WPA lands for other lands with superior wildlife habitat values. Exchanges also help to consolidate land holdings and improve land management efficiency.



^{**} Denotes interests transferred by the FSA.

The National Wildlife Refuge System: Public Hunting and Fishing

The mission of the National Wildlife Refuge System is to administer a national network of lands and waters for the conservation, management, and, where appropriate, restoration of the fish, wildlife, and plant resources and their habitats within the United States for the benefit of present and future generations of Americans. The Service acquires lands for the Refuge System primarily to conserve important wildlife habitat; however, the overwhelming majority of the Service's fee and lease acquisitions also provide opportunities for public wildlife-dependent recreation, such as hunting and fishing.

The Refuge System Improvement Act of 1997 (Improvement Act) amended the Refuge System Administration Act of 1966, making hunting and fishing, along with wildlife observation, photography, and environmental education and interpretation, priority public uses of the Refuge System. However, the Act also requires the Secretary of the Interior, before allowing a use such as hunting or fishing, to determine that the use is compatible with the purpose for which the refuge was established and the mission of the Refuge System. This requirement ensures that the Service maintains the biological integrity, diversity, and environmental health of the Refuge System.

In consultation with State fish and wildlife agencies, the Service develops specific management plans for a refuge prior to opening it to public hunting or fishing. In many cases, the Service develops refuge-specific regulations to ensure the compatibility of the plans with the purpose(s) for which the refuge was established and the Refuge System mission.

In addition to increasing the number of acres available for public use, land acquisitions often enhance public recreational access to existing Refuge System lands. Since the passage of the Improvement Act, the Service has opened 109 refuges to public hunting and/or fishing for the first time, and expanded hunting and fishing at 116 refuges. Expansions include adding new lands or waters, increasing the types of hunts, or increasing the kinds of species to be hunted on refuges previously open to hunting and/or fishing.

As of the end of fiscal year 2015, 336 national wildlife refuges were open for public hunting, including 85.5 million of these refuges' 89 million fee or lease acres. These refuges include 258 migratory bird refuges, in which 6.3 million of the 9.4 million fee or lease acres were open for public hunting. In waterfowl production areas, all 781,733 fee acres were open for public hunting.

As of the end of fiscal year 2015, 275 national wildlife refuges were open for public fishing. Specific acreages for public fishing are not available because States often own the lakebed, i.e., the land beneath the lake water, within refuge boundaries; public fishing is subject to State law and Federal regulations.

The Refuge System also includes nearly four million acres of conservation easements, where private landowners retain fee ownership, and, in most cases, control over public access. Many of these acres are enrolled in State programs that provide public hunting opportunities; however, the Service does not track which lands private landowners have enrolled in these programs.

	Units Open to Public Hunting and Fishing in FY 2015					Acres Op			
	Fishing Authorized	Hunting Authorized	Migratory Bird Hunting	Upland Game Hunting	Big Game Hunting	Acres Open as of FY 2014	Change in FY 2015	Acres Open as of FY 2015	Total Act
Refuges	275	336	261	223	264	85,488,994	+44,299	85,533,293	146
WMDs	34	37	37	37	37	780,655	+1,078	781,733	3,
Total	309	373	298	260	301	86,269,649	+45,377	86,316,026	150

Notes: Wetland Management Districts (WMDs) are complexes that manage waterfowl production areas. Total refuge acreage includes over 54 million submerged acres in refuges in marine national monuments, as well as 4 million easement acres where landowners retain fee ownership including control over public access. For a full breakout by refuge, download the FY 2015 Report, Status of Hunting and Fishing on NWRS Lands, from http://www.fws.gov/refuges/realty/mbcc.html.

In accordance with the Improvement Act and Federal regulations (50 CFR 32.1 and 50 CFR 32.4), the Service must publish a rule, pursuant to the Administrative Procedure Act (5 U.S.C. 553), to open national wildlife refuge lands to hunting and fishing. The Service must also publish a rule to close refuge lands to hunting and fishing once they have been opened to those uses. In contrast, fee title lands acquired as WPAs are immediately open to hunting of migratory game birds, upland game, and big game, as well as fishing, subject to State law and Federal regulations.

Openings for Fiscal Year 2015

On August 26, 2015, the Service published a rule in the *Federal Register* (80 FR 51877) that added one refuge to the list of national wildlife refuges open to public hunting, and added four refuges to the list of refuges open to public fishing.

Opened to Migratory Bird Hunting

• Tualatin River National Wildlife Refuge (Oregon)

Opened to Fishing

- Ardoch National Wildlife Refuge (North Dakota)
- Lake Alice National Wildlife Refuge (North Dakota)
- Rose Lake National Wildlife Refuge (North Dakota)
- Silver Lake National Wildlife Refuge (North Dakota)

Expansions for Fiscal Year 2015

The Service's August 26, 2015, rule expanded public hunting at 16 refuges, and expanded public fishing at one refuge (Patoka River NWR in Indiana).

Four of the expansions opened existing refuge lands to hunting for additional species, and the remaining 12 expansions opened additional lands to public hunting. In all, these expansions opened 44,249 more acres to public hunting, in addition to the 50 acres opened to public youth hunting at Tualatin River NWR. In waterfowl production areas, fee title acquisitions expanded the acres open to public hunting and fishing by 1,078 acres.

Table 3. National Wildlife Refuge Hunting Expansions

Unit	State(s)	Acres Opened to Hunting in 2015	Description
Bayou Cocodrie	Louisiana	14,200	Opened additional acres for upland game hunting and big game hunting, and added species for big game hunting.
Great River	Illinois, Missouri	380	Opened additional acres for upland game hunting and big game hunting.
Merritt Island	Florida	0	Existing lands opened to big game hunting. No change in acres.
Missisquoi	Vermont	457	Opened additional acres and added species for migratory bird hunting, upland game hunting, and big game hunting.
Mingo	Missouri	0	Added species for big game hunting. No change in acres.
Minnesota Valley	Minnesota	0	Added species for upland game hunting. No change in acres.
Northern Tallgrass Prairie	Iowa, Minnesota	849	Opened additional acres and added species for migratory bird hunting, upland game hunting, and big game hunting.
Patoka River	Indiana	1,334	Opened additional acres for migratory bird hunting, upland game hunting, big game hunting, and fishing.
Prime Hook	Delaware	1,495	Opened additional acres for migratory bird hunting, upland game hunting, and big game hunting, and added species for upland game hunting.
Sacramento River	California	814	Opened additional acres and added species for big game hunting.
St. Marks	Florida	20,414	Opened additional acres for migratory bird hunting and upland game hunting.
Seney	Michigan	400	Opened additional acres for migratory bird hunting, upland game hunting, and big game hunting.
Swan Lake	Missouri	1,361	Opened additional acres and added species for migratory bird hunting, upland game hunting, and big game hunting.
Two Rivers	Indiana	860	Opened additional acres for migratory bird hunting and big game hunting.
Wallkill River	New Jersey, New York	1,685	Opened refuge to upland game hunting, and opened additional acres and added species for big game hunting.
William L. Finley	Oregon	0	Added species for big game hunting. No change in acres.
Total		44,249	

Table 4. Waterfowl Production Area Hunting Expansions

State	WMD	WPA County	Acres Opened to Hunting in 2015	Description
Minnesota	Detroit Lakes	Clay	8	Added acres for fishing, migratory bird hunting, upland game hunting, and big game hunting.
		Polk	162	u
	Litchfield	Kandiyohi	41	u
		Stearns	54	u
	Minnesota Valley	Rice	79	u
		Sibley	47	
	Morris	Lac qui Parle	36	u
	Windom	Jackson	83	u
		Murray	325	u
North Dakota	Crosby	Divide	30	u
	Valley City	Barnes	52	u
South Dakota	Sand Lake	McPherson	160	u
Wisconsin	St. Croix	St. Croix	1	u
Total			1,078	



 $A\ group\ of\ duck\ hunters\ looking\ for\ Black\ brant\ at\ the\ Izembek\ National\ Wildlife\ Refuge$

During fiscal year 2015, the Service did not close any lands or waters to public hunting or fishing that were already open to those uses.

Although no lands or waters were closed to public hunting or fishing, refuge managers have the authority to issue temporary closures, which may be for as little as one day and at most one season. Temporary closures may be necessary when unpredictable changes occur in wildlife populations, habitat conditions, or other factors affecting a refuge's wildlife resources. A refuge management action, conducted to meet a refugespecific purpose, may also warrant a temporary closure. For example, for public safety reasons, a refuge manager may temporarily close an area of a refuge to public hunting and fishing to conduct a prescribed burn. Below is the regulation related to temporary closures:

50 CFR Part 32.1, Opening of wildlife refuge areas to hunting.

...Provided, that all forms of hunting or entry on all or any part of individual areas may be temporarily suspended by posting [with a sign] upon occasions of unusual or critical conditions of, or affecting land, water, vegetation, or wildlife populations.

There are several reasons why all or part of a refuge may not be open to public hunting or fishing. These reasons include, but are not limited to:

- The refuge is geographically inaccessible (e.g., Pacific island refuges).
- Hunting cannot be authorized due to public safety concerns (e.g., due to the proximity to development or a location within city limits where hunting is prohibited).
- The Service has limited conservation easement rights on the land; private landowners retain fee ownership and control public access.
- The refuge does not have potential hunting or fishing opportunities (e.g., Hobe Sound NWR in Florida is dedicated to sea turtle conservation and provides public fishing but no public hunting).
- The refuge is newly established, and the Service is still developing the public visitation plan. The refuge may be opened for public hunting and/or fishing once the Service completes the necessary planning.

- The refuge supports critically endangered or sensitive species that would be easily disturbed by visitation (e.g., Ozark Plateau NWR in Oklahoma is mostly a network of underground caves and tunnels for federally listed endangered and threatened Ozark cave species).
- The refuge is closed to the public for national security reasons (e.g., San Andres NWR in New Mexico is located within the boundary of the White Sands Missile Range).



Recreational Hunting



Hunter with his pointing English Springer Spaniel, Allie.



U.S. Fish and Wildlife Service Officer checking the license of a trapper.

Public hunting and fishing uses are evaluated on all land acquisitions for compatibility with refuge purposes, and, if found compatible, the lands are opened to those uses. Fee title lands acquired as waterfowl production areas are immediately open to hunting of migratory game birds, upland game, and big game, as well as fishing, subject to State law and Federal regulations.

The Service's most recent update to its hunting and fishing regulations,

published in the *Federal Register* on, and effective as of, August 26, 2015 (80 FR 51877), did not cover any fee title lands acquired during fiscal year 2015; it only covered lands acquired in prior fiscal years. Thus, the only fee lands acquired during fiscal year 2015 that were open to hunting and fishing as of September 30, 2015, were the 1,078 fee acres acquired as waterfowl production areas, including 835 acres in Minnesota, 82 acres in North Dakota, 160 acres in South Dakota, and 1.43 acres in Wisconsin.



Duck hunting at Izembek National Wildlife Refuge

North American Wetlands Conservation Act Grants: Summary of MBCC Approvals for Fiscal Year 2015

The Migratory Bird Conservation Commission approved 72 standard wetland conservation grant proposals recommended for funding in Fiscal Year 2015 by the North American Wetlands Conservation Council. A total of \$74,069,996 from the North American Wetlands Conservation Fund, together with \$139,897,067 in partner funds, support 48 standard grants in the United States, 12 in Canada, and 12 in Mexico. In addition, the Commission approved 45 United States small grant proposals, totaling \$3,012,348 from the Fund, supported by \$6,368,637 in total partner funds, affecting 38,848 acres. The following tables provide summary and detailed project information.

Fiscal Year 2015

NAWCA grants approved by the Migratory Bird Conservation Commission

Country	$Number\ of\ Proposals$	ActFunds	PartnerFunds	$Acres \ Affected$
U.S.	48	\$49,684,980	\$112,518,948	210,714
Canada	12	\$21,649,183	\$21,649,183	47,530
Mexico	12	\$2,735,833	\$5,728,936	58,383
Standard Grants	72	\$74,069,996	\$139,897,067	316,627
U.S. Small Grants	45	\$3,012,348	\$6,368,637	38,848

Table 5. U.S. Wetlands Conservation Standard Grants

Arkansas MAV Protection, Restoration and Enhancement II AR \$1,000,000 \$2,589,049 \$2,147 Inches of the protection of the	Project Title	State	NAWCA Request	Partner Match	Acres	Grant Funds for USFWS	Coastal Project
Bayou L'Ours Marsh Terracing	Albemarle-Chowan-Currituck Wetlands Conservation Initiative	NC, VA	\$1,000,000	\$2,200,000	2,745		Yes
Bayou Sauvage Protection	Arkansas MAV Protection, Restoration and Enhancement II	AR	\$1,000,000	\$2,589,049	2,147		No
Central Flyway Migration Corridor KS, NE \$1,000,000 \$2,183,087 5,119 1	Bayou L'Ours Marsh Terracing	LA	\$973,096	\$1,946,191	1,384		Yes
Central Platte River Partnership I	Bayou Sauvage Protection	LA	\$888,735	\$2,000,000	30,239	\$888,735	Yes
Central South Dakota Wetlands and Prairies SD \$1,000,000 \$1,014,604 8,410 \$533,386 \$1,000,000 \$2,077,000 \$2,624 \$2,000,000 \$2,077,000 \$2,624 \$2,000,000 \$2,077,000 \$2,624 \$2,000,000 \$2,077,000 \$2,624 \$2,000,000 \$2,077,000 \$2,624 \$2,000,000 \$2,033,000 \$2,045,000 \$2,033,770 \$2,000,000 \$2,033,770 \$2,000,000 \$2,033,770 \$2,000,000 \$2,033,770 \$2,000,000 \$2,000	Central Flyway Migration Corridor	KS, NE	\$1,000,000	\$2,193,087	5,119		No
Coastal South Carolina Wetlands Partnership SC \$1,000,000 \$2,077,000 2,624 Y Y Coastal South Carolina Wetlands Partnership II SC \$1,000,000 \$2,045,000 1,847 \$200,000 Y Y Coastal South Carolina Wetlands Partnership II SC \$1,000,000 \$2,045,000 1,847 \$200,000 Y Y Y Y Y Y Y Y Y	Central Platte River Partnership II	NE	\$939,062	\$1,414,194	2,686		No
Coastal South Carolina Wetlands Partnership II SC \$1,000,000 \$2,045,000 1,847 \$200,000 Y	Central South Dakota Wetlands and Prairies	SD	\$1,000,000	\$1,014,604	8,410	\$533,386	No
Crown of the Continent East MT \$1,000,000 \$2,133,770 8,610 \$1,000,000 Freshwater Bayou LA \$800,000 \$1,603,924 5,650 Y Glaciated Valleys of Northwest Montana III MT \$993,700 \$2,906,667 1,557 I Glaciated Wetlands and Prairies of North Dakota and Minnesota ND/MN \$2,000,000 \$2,069,897 7,717 I Golden Meadow Marsh LA \$846,215 \$2,204,623 3,294 Y Great Marsh II MA \$720,002 \$2,094,934 1,142 Y Iowa Mississippi River Valley IA \$1,000,000 \$2,301,687 3,173 I Iowa Prairie Lakes 7 Wetland Initiative IA \$2,000,000 \$5,068,472 3,675 \$250,000 Iowa/Minnesota Prairie Potholes IA/MN \$2,000,000 \$6,366,853 1,832 I James River Lowlands/Missouri Coteau Project-Phase VII SD \$1,000,000 \$1,072,875 3,502 I Kansas Prairie Wetlands KS \$1,000,000 \$2,000,000 6,799	Coastal South Carolina Wetlands Partnership	SC	\$1,000,000	\$2,077,000	2,624		Yes
Freshwater Bayou	Coastal South Carolina Wetlands Partnership II	SC	\$1,000,000	\$2,045,000	1,847	\$200,000	Yes
Glaciated Valleys of Northwest Montana III	Crown of the Continent East	MT	\$1,000,000	\$2,133,770	8,610	\$1,000,000	No
Glaciated Wetlands and Prairies of North Dakota and Minnesota ND/MN \$2,000,000 \$2,069,897 7,717	Freshwater Bayou	LA	\$800,000	\$1,603,924	5,650		Yes
Golden Meadow Marsh	Glaciated Valleys of Northwest Montana III	MT	\$993,700	\$2,906,667	1,557		No
Great Marsh II MA \$720,002 \$2,094,934 1,142 Y Iowa Mississippi River Valley IA \$1,000,000 \$2,301,687 3,173 Id Iowa Prairie Lakes 7 Wetland Initiative IA \$2,000,000 \$5,068,472 3,675 \$250,000 Id Iowa/Minnesota Prairie Potholes IA/MN \$2,000,000 \$6,366,853 1,832 Id James River Lowlands/Missouri Coteau Project-Phase VII \$D \$1,000,000 \$1,072,875 3,502 Id Jefferson County Wetlands Improvement Project TX \$1,000,000 \$2,000,000 6,799 Y Kansas Prairie Wetlands KS \$1,000,000 \$2,389,847 11,201 Id Lake Ontario Watershed II NY \$990,012 \$2,009,988 3,528 Y Lowcountry Protection I SC \$1,000,000 \$2,060,116 2,445 Y Lower Obion River - Wetland Acquisition TN \$1,000,000 \$3,369,000 2,816 Id Mid-Valley Wetland Habitat Project III CA \$838,350 \$1,588,134	Glaciated Wetlands and Prairies of North Dakota and Minnesota	ND/MN	\$2,000,000	\$2,069,897	7,717		No
IA	Golden Meadow Marsh	LA	\$846,215	\$2,204,623	3,294		Yes
Incomposition Incompositio	Great Marsh II	MA	\$720,002	\$2,094,934	1,142		Yes
Incomession	Iowa Mississippi River Valley	IA	\$1,000,000	\$2,301,687	3,173		No
James River Lowlands/Missouri Coteau Project-Phase VII SD \$1,000,000 \$1,072,875 3,502 Jefferson County Wetlands Improvement Project TX \$1,000,000 \$2,000,000 6,799 Y Kansas Prairie Wetlands KS \$1,000,000 \$2,389,847 \$11,201 \$1,201 Lake Ontario Watershed II NY \$990,012 \$2,009,988 3,528 Y Lowcountry Protection I SC \$1,000,000 \$2,060,116 2,445 Y Lower Obion River - Wetland Acquisition TN \$1,000,000 \$3,369,000 2,816 \$3,528 \$4,436	Iowa Prairie Lakes 7 Wetland Initiative	IA	\$2,000,000	\$5,068,472	3,675	\$250,000	No
Jefferson County Wetlands Improvement Project TX \$1,000,000 \$2,000,000 6,799 Y Kansas Prairie Wetlands KS \$1,000,000 \$2,389,847 \$11,201 \$	Iowa/Minnesota Prairie Potholes	IA/MN	\$2,000,000	\$6,366,853	1,832		No
Kansas Prairie Wetlands KS \$1,000,000 \$2,389,847 \$11,201 Lake Ontario Watershed II NY \$990,012 \$2,009,988 3,528 Y Lowcountry Protection I SC \$1,000,000 \$2,060,116 2,445 Y Lower Obion River - Wetland Acquisition TN \$1,000,000 \$3,369,000 2,816 I Mid-Valley Wetland Habitat Project III CA \$838,350 \$1,588,134 4,436 I Missouri Coteau Habitat Conservation XIII ND \$2,000,000 \$2,017,604 10,074 I Montana Hi-Line Prairie Wetland V MT \$1,000,000 \$2,012,000 1,557 \$1,000,000 North Dakota Great Plains Project - VIII ND \$448,396 \$448,397 13,390 \$448,396 Northeast Cape Fear River Corridor Project NC \$1,000,000 \$2,550,000 4,310 Y	James River Lowlands/Missouri Coteau Project-Phase VII	SD	\$1,000,000	\$1,072,875	3,502		No
Lake Ontario Watershed II NY \$990,012 \$2,009,988 3,528 Y Lowcountry Protection I SC \$1,000,000 \$2,060,116 2,445 Y Lower Obion River - Wetland Acquisition TN \$1,000,000 \$3,369,000 2,816 Mid-Valley Wetland Habitat Project III CA \$838,350 \$1,588,134 4,436 Missouri Coteau Habitat Conservation XIII ND \$2,000,000 \$2,017,604 10,074 Montana Hi-Line Prairie Wetland V MT \$1,000,000 \$2,012,000 1,557 \$1,000,000 North Dakota Great Plains Project - VIII ND \$448,396 \$448,397 13,390 \$448,396 Northeast Cape Fear River Corridor Project NC \$1,000,000 \$2,550,000 4,310 Y	Jefferson County Wetlands Improvement Project	TX	\$1,000,000	\$2,000,000	6,799		Yes
Lowcountry Protection I SC \$1,000,000 \$2,060,116 2,445 Y Lower Obion River - Wetland Acquisition TN \$1,000,000 \$3,369,000 2,816 I Mid-Valley Wetland Habitat Project III CA \$838,350 \$1,588,134 4,436 I Missouri Coteau Habitat Conservation XIII ND \$2,000,000 \$2,017,604 10,074 I Montana Hi-Line Prairie Wetland V MT \$1,000,000 \$2,012,000 1,557 \$1,000,000 North Dakota Great Plains Project - VIII ND \$448,396 \$448,397 13,390 \$448,396 Northeast Cape Fear River Corridor Project NC \$1,000,000 \$2,550,000 4,310 Y	Kansas Prairie Wetlands	KS	\$1,000,000	\$2,389,847	11,201		No
Lower Obion River - Wetland Acquisition TN \$1,000,000 \$3,369,000 2,816 Mid-Valley Wetland Habitat Project III CA \$838,350 \$1,588,134 4,436 Missouri Coteau Habitat Conservation XIII ND \$2,000,000 \$2,017,604 10,074 Montana Hi-Line Prairie Wetland V MT \$1,000,000 \$2,012,000 1,557 \$1,000,000 North Dakota Great Plains Project - VIII ND \$448,396 \$448,397 13,390 \$448,396 Northeast Cape Fear River Corridor Project NC \$1,000,000 \$2,550,000 4,310 Year	Lake Ontario Watershed II	NY	\$990,012	\$2,009,988	3,528		Yes
Mid-Valley Wetland Habitat Project III CA \$838,350 \$1,588,134 4,436 Missouri Coteau Habitat Conservation XIII ND \$2,000,000 \$2,017,604 10,074 Montana Hi-Line Prairie Wetland V MT \$1,000,000 \$2,012,000 1,557 \$1,000,000 North Dakota Great Plains Project - VIII ND \$448,396 \$448,397 13,390 \$448,396 Northeast Cape Fear River Corridor Project NC \$1,000,000 \$2,550,000 4,310 Y	Lowcountry Protection I	SC	\$1,000,000	\$2,060,116	2,445		Yes
Missouri Coteau Habitat Conservation XIII ND \$2,000,000 \$2,017,604 10,074 Montana Hi-Line Prairie Wetland V MT \$1,000,000 \$2,012,000 1,557 \$1,000,000 North Dakota Great Plains Project - VIII ND \$448,396 \$448,397 13,390 \$448,396 Northeast Cape Fear River Corridor Project NC \$1,000,000 \$2,550,000 4,310 Y	Lower Obion River - Wetland Acquisition	TN	\$1,000,000	\$3,369,000	2,816		No
Montana Hi-Line Prairie Wetland V MT \$1,000,000 \$2,012,000 1,557 \$1,000,000 North Dakota Great Plains Project - VIII ND \$448,396 \$448,397 13,390 \$448,396 Northeast Cape Fear River Corridor Project NC \$1,000,000 \$2,550,000 4,310 Y	Mid-Valley Wetland Habitat Project III	CA	\$838,350	\$1,588,134	4,436		No
North Dakota Great Plains Project - VIII ND \$448,396 \$448,397 13,390 \$448,396 Northeast Cape Fear River Corridor Project NC \$1,000,000 \$2,550,000 4,310 Y	Missouri Coteau Habitat Conservation XIII	ND	\$2,000,000	\$2,017,604	10,074		No
Northeast Cape Fear River Corridor Project NC \$1,000,000 \$2,550,000 4,310 Y	Montana Hi-Line Prairie Wetland V	MT	\$1,000,000	\$2,012,000	1,557	\$1,000,000	No
	North Dakota Great Plains Project - VIII	ND	\$448,396	\$448,397	13,390	\$448,396	No
Northeast Morainal Wetlands IN \$1,000,000 \$2,022,361 1,600 Y	Northeast Cape Fear River Corridor Project	NC	\$1,000,000	\$2,550,000	4,310		Yes
	Northeast Morainal Wetlands	IN	\$1,000,000	\$2,022,361	1,600		Yes
Northeastern California Wetland Habitat Project, Phase III CA \$858,227 \$1,300,327 3,809	Northeastern California Wetland Habitat Project, Phase III	CA	\$858,227	\$1,300,327	3,809		No
San Francisco Bay Multi-Habitat Enhancement CA \$500,000 \$1,006,000 230 Y	San Francisco Bay Multi-Habitat Enhancement	CA	\$500,000	\$1,006,000	230		Yes
South Carolina Coastal Refuges Partnership II SC \$1,000,000 \$1,506,000 2,254 \$1,000,000 Y	South Carolina Coastal Refuges Partnership II	SC	\$1,000,000	\$1,506,000	2,254	\$1,000,000	Yes
South Carolina Lowcountry Wetlands VI SC \$1,000,000 \$1,796,536 2,783	South Carolina Lowcountry Wetlands VI	SC	\$1,000,000	\$1,796,536	2,783		Yes
South Carolina Wetlands Landscape III SC \$1,000,000 \$2,039,121 3,608	South Carolina Wetlands Landscape III	SC	\$1,000,000	\$2,039,121	3,608		Yes
Southeast New Jersey Coastal Initiative II NJ \$1,000,000 \$4,971,634 1,673	Southeast New Jersey Coastal Initiative II	NJ	\$1,000,000	\$4,971,634	1,673		Yes
Southeastern Lake Michigan Coastal Habitat II MI \$1,000,000 \$2,113,303 1,910 \$80,000 Y	Southeastern Lake Michigan Coastal Habitat II	MI	\$1,000,000	\$2,113,303	1,910	\$80,000	Yes
Southern Red River Valley Wetlands MN \$993,723 \$3,341,458 2,101	Southern Red River Valley Wetlands	MN	\$993,723	\$3,341,458	2,101		No
Southern San Joaquin Valley Wetland Habitat Project III CA \$900,000 \$2,284,461 5,463	Southern San Joaquin Valley Wetland Habitat Project III	CA	\$900,000	\$2,284,461	5,463		No
Southwest Wetland Initiative of Minnesota (SWIM) II MN \$1,000,000 \$7,130,189 2,040	Southwest Wetland Initiative of Minnesota (SWIM) II	MN	\$1,000,000	\$7,130,189	2,040		No

Table 5. U.S. Wetlands Conservation Standard Grants

State	NAWCA Request	Partner Match	Acres	Grant Funds for USFWS	Coastal Project
NY	\$1,000,000	\$2,136,773	2,133		Yes
CA	\$998,400	\$2,033,756	3,763		Yes
TX	\$997,766	\$2,000,292	2,800		Yes
TX	\$999,396	\$2,000,920	3,353		Yes
MN	\$1,000,000	\$2,477,698	1,266		No
TN	\$999,900	\$2,263,507	2,441		No
LA	\$1,000,000	\$2,100,000	8,547		No
OR	\$1,000,000	\$2,246,699	1,031	\$18,632	No
	\$49,684,980	\$112,518,948	210,714	\$5,419,149	
	NY CA TX TX MN TN LA	NY \$1,000,000 CA \$998,400 TX \$997,766 TX \$999,396 MN \$1,000,000 TN \$999,900 LA \$1,000,000 OR \$1,000,000	NY \$1,000,000 \$2,136,773 CA \$998,400 \$2,033,756 TX \$997,766 \$2,000,292 TX \$999,396 \$2,000,920 MN \$1,000,000 \$2,477,698 TN \$999,900 \$2,263,507 LA \$1,000,000 \$2,100,000 OR \$1,000,000 \$2,246,699	NY \$1,000,000 \$2,136,773 2,133 CA \$998,400 \$2,033,756 3,763 TX \$997,766 \$2,000,292 2,800 TX \$999,396 \$2,000,920 3,353 MN \$1,000,000 \$2,477,698 1,266 TN \$999,900 \$2,263,507 2,441 LA \$1,000,000 \$2,100,000 8,547 OR \$1,000,000 \$2,246,699 1,031	NY \$1,000,000 \$2,136,773 2,133 CA \$998,400 \$2,033,756 3,763 TX \$997,766 \$2,000,292 2,800 TX \$999,396 \$2,000,920 3,353 MN \$1,000,000 \$2,477,698 1,266 TN \$999,900 \$2,263,507 2,441 LA \$1,000,000 \$2,100,000 8,547 OR \$1,000,000 \$2,246,699 1,031 \$18,632



Table 6. U.S. Wetlands Conservation Small Grants

			NAWCA	Partner		Grant Funds for	Coastal
Project Title	Grantee Organization	State	Request	Match	Acres	USFWS	Project
Austinburg Lowlands	Western Reserve Land Conservancy	OH	\$75,000	\$267,000	114	No	Yes
Beaver Dam Heath Wetlands I - Emack	Great Works Regional Land Trust	ME	\$45,000	\$93,300	32	No	Yes
Benton Lake NWR Watershed Restoration Phase II	Ducks Unlimited	MT	\$75,000	\$87,000	2,194	No	No
Bergstrom Waterfowl Complex	Ducks Unlimited	WI	\$75,000	\$75,000	261	No	Yes
Bonser Marsh	Oklahoma Department of Wildlife Conservation	0K	\$31,000	\$42,343	208	No	No
Central MN WPA Enhancement	Pheasants Forever	MN	\$75,000	\$78,950	511	No	No
Cranberry Creek - St. Lawrence River / Thousand Islands	Thousand Island Land Trust	NY	\$75,000	\$176,500	270	No	No
Crenshaw Wetland Enhancement / Restoration Project	Ducks Unlimited	KY	\$75,000	\$115,000	109	No	No
Crystal Bog	The Nature Conservancy	ME	\$58,308	\$58,308	234	No	No
Cypress Is Wetland Acquisition	The Nature Conservancy	LA	\$75,000	\$128,868	146	No	No
Cypress Knee Ranch Land Bridge Project	Land Trust For Louisiana	LA	\$68,713	\$68,713	365	No	Yes
De Lorenzo Restoration	California Waterfowl Association	CA	\$75,000	\$75,000	40	No	No
Dolven WMA Addition	Pheasants Forever	MN	\$75,000	\$88,200	28	No	No
Eagle Reserve Recreation Area	Mount Grace Land Conservation Trust	MA	\$75,000	\$203,900	144	No	No
Flint River WMA Wetland Project	Ducks Unlimited	GA	\$75,000	\$113,708	215	No	Yes
Forked Deer River - Miller Tract Acquisition	Tennessee Wildlife Resources Agency	TN	\$75,000	\$134,500	124	No	No
Gardiner Pond Wetlands Project	Kennebec Estuary Land Trust	ME	\$75,000	\$142,750	301	No	Yes
Grand Forks Prairie Project II	U.S. Fish & Wildlife Service	ND	\$75,000	\$75,000	333	No	No
Gulf Coast Mottled Duck Conservation Plan - Phase 8	Texas R.IC.E	TX	\$75,000	\$176,750	300	No	Yes
Gulf Coast Mottled Duck Conservation Plan - Phase 9	Texas R.IC.E	TX	\$64,000	\$152,500	285	No	Yes
Gulf Coast Mottled Duck Conservation Plan - Phase 10	Texas R.IC.E	TX	\$61,000	\$85,000	309	No	Yes
Island Park Wetland Restoration	U.S. Forest Service, Caribou-Targhee National Forest	ID	\$6,000	\$8,500	50	No	No
Knight's Pond & Blueberry Hill	The Trust For Public Land	ME	\$75,000	\$825,000	215	No	Yes
Lampson Lake Expansion	Western Reserve Land Conservancy	ОН	\$75,000	\$100,000	70	No	No
Lindsay - Parsons Biodiversity Preserve (Allport)	Finger Lakes Land Trust	NY	\$25,000	\$29,780	30	No	No
Lower Angeline Brook	Buzzards Bay Coalition	MA	\$75,000	\$75,000	50	No	Yes
Mead Wetland Enhancement Phase I	Wisconsin Department of Natural Resources	WI	\$75,000	\$82,732	1,025	No	No
Meadow Valley Flowage - Phase IV	Ducks Unlimited	WI	\$75,000	\$75,000	305	No	No
Mud Lake WPA II	Pheasants Forever	MN	\$75,000	\$256,000	50	Yes	No
NW Minnesota Wetlands	Ducks Unlimited	MN	\$75,000	\$339,489	390	No	No
Ocean Lake Wetlands	Ducks Unlimited	WY	\$75,000	\$135,031	135	No	No
Paulinskill Wetland Restoration	Ducks Unlimited	NJ	\$66,427	\$90,553	76	No	No
Pelican Lake Enhancement	Ducks Unlimited	MN	\$75,000	\$627,099	3,765	No	No
Priority Area Restoration I	Wisconsin Waterfowl Association	WI	\$33,000	\$48,000	202	No	Yes
Republican River Restoration II	U.S. Fish and Wildlife Service	CO	\$40,000	\$40,000	135	No	No
Rolling Plains Wetland Ecosystem Enhancement	Texas Parks and Wildlife Department	TX	\$60,000	\$60,970	188	No	No
Sheep Island In Pleasant Bay	Downeast Coastal Conservancy	ME	\$75,000	\$84,700	18	No	Yes
South Central Indiana Wetlands	U.S. Forest Service, Hoosier National Forest	IN	\$60,900	\$66,610	513	No	No
South Central MN Wetlands	Pheasants Forever	MN	\$75,000	\$79,460	394	No	No
Spring Lake Area Habitat Project	Ducks Unlimited	SD	\$75,000	\$128,000	9,462	No	No
Upper Minnesota River Grasslands Enhancement	Pheasants Forever	MN	\$75,000	\$282,350	492	No	No
WB Pleasant River Gulf Hagas	Forest Society of Maine	ME	\$75,000	\$100,000	13,745	No	No
West Sloughs Enhancement Phase I	Idaho Department of Fish and Game	ID	\$75,000	\$75,000	177	No	No
Woodward Cove Wetlands Project	Brunswick-Topsham Land Trust	ME	\$68,000	\$68,500	25	No	Yes
Wright County Wetlands	Ducks Unlimited	MN	\$75,000	\$252,574	813	No	No
Totals:			\$3,012,348	\$6,368,637	38,848		

Table 7. Canadian Wetlands Conservation Standard Grants

			NAWCA	Partner	Securement	Enhancement	Management
Project Title (Rank)*	Province**	Recipient	Request	Match	Acres	Acres	Acres
British Columbia PCJV and CIJV Conservation Program (3)	AB, BC	Ducks Unlimited Canada	\$1,438,273	\$1,438,273	642	325	420,467
EHJV Wetlands Conservation (2)	ON, NB, NL, NS, PEI, QB	Ducks Unlimited Canada	\$2,445,296	\$2,445,296	2,865	2,121	1,074,179
Killarney Landscape (9)	MB	Ducks Unlimited Canada	\$1,200,000	\$1,200,000	1,742	1,032	
Loyalist - St. Lawrence Wetland Restoration Initiative (8)	QB	Ducks Unlimited Canada	\$122,088	\$122,088		482	
Missouri Coteau, SK: Protecting Wetland and Upland Habitat (12)	SK	Nature Conservancy Canada	\$175,106	\$175,106	480	522	
Nicolet Marsh Restoration (10)	QB	Ducks Unlimited Canada	\$300,000	\$300,000		316	
Potholes Plus Project (6)	AB, MB, SK	Manitoba Habitat Heritage Corporation	\$500,000	\$500,000	16,670	300	77,579
Prairie/Parkland and Western Boreal Habitat (1)	AB, BC, MB, NT, SK, YT	Ducks Unlimited Canada	\$11,114,250	\$11,114,250	8,957	3,204	4,462,716
Prairies: Protecting Wetland and Upland Habitat (4)	AB, MB, SK	Nature Conservancy Canada	\$1,109,724	\$1,109,724	1,239	210	78,560
Quebec, and Atlantic: Protecting Wetland and Upland Habitat (5)	NB, NL, NS, PEI, QB	Nature Conservancy Canada	\$944,446	\$944,446	1,910	25	68,546
Quebec: Protecting Wetland and Upland Habitat (11)	QB	Nature Conservancy Canada	\$200,000	\$200,000	279		
Touchwood Hills/Conjuring Creek Landscape (7)	SK	Ducks Unlimited Canada	\$2,100,000	\$2,100,000	2,775	1,434	
Totals:			\$21,649,183	\$21,649,183	37,559	9,971	6,182,047

^{*} Funds include contributions from Canadian, U.S., and/or other international partners that are in addition to NAWCA and match funding.

*CIJV: Canadian Internountain Joint Venture EHJV: Eastern Habitat Joint Venture PCJV: Pacific Coast Joint Venture **AB Alberta
BC British Columbia
MB Manitoba
NB New Brunswick
NL Newfoundland/Labrador
NS Nova Scotia

NT Northwest Territory
ON Ontario
PE Prince Edward Island
QB Quebec
SK Saskatchewan
YT Yukon Territory



Table 8. Mexican Wetlands Conservation Standard Grants						
Project Title (Rank)	Applicant Organization**	State	NAWCA Request	Partner Contribution	Total	Acres
Enhancement of Habitat for Waterfowl in Northern Yucatán Peninsula Ia (9)	DUMAC	Yucatan	\$325,915	\$341,081	\$666,996	1,079
Enhancement of Habitat for Waterfowl in Northern Yucatán Peninsula Ib (10)	DUMAC	Yucatan	\$59,277	\$59,277	\$118,554	179
Enhancement of Wetlands Important to Migratory Waterfowl: Moroncarit Lagoon (8)	DUMAC	Sonora	\$118,964	\$127,502	\$246,466	1,043
Environmental Water Reserves: Securing Migratory Bird Habitat (11)	WWF-Mex	Nayarit, Veracruz	\$230,000	\$407,049	\$637,049	
Implementation for the National Strategy for the Conservation of Shorebirds, Phase III: Monitoring and Evaluation of the Mexican Pacific Region (6)	DUMAC	9 States	\$179,872	\$244,988	\$424,860	
Long Term Conservation of Key Wetlands in the Alvarado Lagoon System Ia (2)	PN-Vz	Veracruz	\$414,521	\$454,326	\$868,847	15,355
Long Term Conservation of Key Wetlands in the Alvarado Lagoon System Ib (3)	PN-Vz	Veracruz	\$184,353	\$552,851	\$737,204	3,233
Protection and Management of Babícora Lagoon, Chihuahua Phase III (12)	PN0	Chihuahua	\$224,319	\$344,815	\$569,134	4,203
Protection, Management and Resource Use of the Black Brant Habitat and other Migratory Birds in Bahia San Quintin, Baja California (4)	Terra Pen	Baja California North	\$126,811	\$188,773	\$315,584	5,506
Restoration and Enhancement of Freshwater Wetlands on the Coastal Plain of Tamaulipas: Rancho El Mezquite (1)	DUMAC	Tamaulipas	\$280,109	\$1,203,340	\$1,483,449	4,670
Strategy for the Conservation and Management of the Mexicanos and Bustillos Lagoon Wetland Complex, Chihuahua (5)	DUMAC	Chihuahua	\$299,222	\$942,498	\$1,241,720	15,345
Wetland Restoration in the Laguna Madre Wetlands (7)	PN0	Tamaulipas	\$292,470	\$862,436	\$1,154,906	7,770
Totals:			\$2,735,833	\$5,728,936	\$8,464,769	58,383

**DUMAC: Ducks Unlimited de Mexico, A.C. WWF-Mex: World Wildlife Fund, Inc. PN-Vz: Pronatura Mexcio, A.C. – Veracruz PNO: Pronatura Noroeste, A.C. Terra Pen: Terra Peninsular, A.C.



Membership of the Migratory Bird Conservation Commission

Secretary to the Commissio	Rudolph Dieffenbach																			Arthur A. Riemer									Albert J. Rissman								F.G.Spoden Jr.						Walter R. McAllester
t of the House	Ernest R. Ackerman			August H. Andresen	Roy O. Woodruff	Chester C. Bolton			James Wolfenden							Walter E. Brehm								August H. Andresen						Leon H. Gavin						George A. Gooding	Silvio O. Conte						
Members on Part of the House	Sam D. McReynolds											John J. Cochran							Frank M. Karsten																						John D. Dingell		
t of the Senate	Peter Norbeck								Charles L. McNary							Vacant	C. Wayland Brooks				Raymond E. Baldwin	Vacant	John W. Bricker								Roman L. Hruska										Henry L. Bellman		
Members on Part of the Senate	Harry B. Hawes				Key Pittman								George L. Radcliffe						A. Willis Robertson									Thomas C. Hennings, Jr.					Lee Metcalf									Joseph D. Tydings	Lee Metcalf
Administrator of EPA§																																											
Secretary of Transportation																																								Alan S. Boyd	John A. Volpe		
Secretary of Commerce 3	Robert P. Lamont				Daniel C. Roper						Harry L. Hopkins		Jessie H. Jones				Henry A. Wallace		W. Averell Harriman	Charles W. Sawyer					Sinclair Weeks						Lewis L. Strauss	Frederick H. Meuller	Luther H. Hodges				John T. Connor		Alexander B. Trowbridge				
Secretary of Aariculture ²	Arthur M. Hyde				Henry A. Wallace								Claude R. Wickard				Clinton P. Anderson			Charles F. Brannon					Ezra Taft Benson								Orville L. Freeman								Clifford M. Hardin		
Secretary of the Interior!	Roy L. Wilbur				Harold L. Ickes													Julius A. Krug				Oscar L. Chapman			Douglas McKay			Fred A. Seaton					Stewart L. Udall								Walter J. Hickel		Rogers C.B. Morton
grato	1929	1930	1931	1932	1933	1934	1935	1936	1937	1938	1939	1940	1941	1942	1943	1944	1945	1946	1947	1948	1949	1950	1921	1952	1953	1954	1955	1956	1957	1958	1959	1960	1961	1962	1963	1964	1965	1966	1967	1968	1969	1970	1971

		O or Principal					
		ממחתם כי הוויפמים					
Stanley Hathaway		William T. Coleman		Quentin N. Burdick			
Thomas S. Kleppe							
Cecil D. Andrus	Bob Bergland	Brook Adams		Floyd K. Haskell			
		Neil Goldschmidt		David H. Pryor			
James G. Watt	James R. Block	Drew Lewis			Thad Cochran		
		Elizabeth H. Dole					
William P. Clark							
Donald Hodel							
	Richard Lyng						William F. Hartwig
		James Burnley IV					
Manuel Lujan, Jr.	Clayton Yeutter	Samuel K. Skinner					
			William K. Reilly				
	Edward R. Madigan					Richard T. Schulze	
							Geoffrey L. Haskett
Bruce Babbitt	Mike Espy		Carol M. Browner			Curt Weldon	
	Daniel R. Glickman						Jeffery M. Donahoe
				John B. Breaux			
Gale Norton	Ann M. Veneman		Christine Todd-Whitman				
			Michael 0. Leavitt				A. Eric Alvarez
	Mike Johanns		Stephen L. Johnson	Blanche L. Lincoln			
Dirk Kempthorne							
						Wayne T. Gilchrest	
	Edward Schafer						
Kenneth L. Salazar	Thomas J. Vilsack		Lisa P. Jackson			Robert J. Wittman	
				Mark Pryor			
Sally Jewell			Gina McCarthy				

4. Member, March 2, 1968, to December 12, 1989 5. Member, December 13, 1989, to date

Chairman, 1940 to date
 Chairman, 1929 to 1939
 Member, 1929 to March 1, 1968

U.S. Department of the Interior U.S. Fish and Wildlife Service Division of Realty realty.fws.gov

April 2016



