U.S. Fish & Wildlife Service

# **2013 Annual Report**

Migratory Bird Conservation Commission





**On the Cover:** Common Goldeneye Drake. Painting by Robert Steiner for the 2013–2014 Federal Duck Stamp.

# **Table of Contents**

The Service's Legacy of Conserving Migratory Waterfowl Habitat
The Migratory Bird Conservation Commission
The Migratory Bird Conservation Fund
MBCF Approvals for Fiscal Year 2013
MBCF Land Acquisitions for Fiscal Year 2013
National Wildlife Refuge System: New Area and Boundary Approvals for Fiscal Year 2013
Boundary Addition Approvals and Maps10
National Migratory Bird Refuge Areas and Waterfowl Production Areas
Notes on Tables 1 and 2
National Migratory Bird Refuge Areas Map
Table 1. National Migratory Bird Refuges
Wetland Management Districts Map
Table 2. Waterfowl Production Areas by State
North American Wetlands Conservation Fund: Summary of MBCC Approvals for Fiscal Year 2013
Table 3. U.S. Wetlands Conservation Standard Grants Proposals
Table 4. U.S. Wetlands Conservation Small Grant Proposals
Table 5. Canadian Wetlands Conservation Proposals
Table 6. Mexican Wetlands Conservation Proposals
Membership of the Migratory Bird Conservation Commission

# The Service's Legacy of Conserving Migratory Waterfowl Habitat

For more than 80 years, the Federal Duck Stamp Program and the Migratory Bird Conservation Program have helped secure key habitats to sustain migratory bird populations. They protect wetlands, help dissipate storm water runoff, purify water supplies, and store flood water. As we look forward to the continuing conservation of these critical resources, we can find inspiration in these programs' extraordinary history of success.

At the turn of the 20th century, overeager hunters and the commercial demand for meat and feathers had decimated waterfowl populations. At the same time, periodic droughts caused wetlands and other valuable waterfowl habitat to disappear. In the late 1920s, conservationists, hunters, and government officials worked together to create the Migratory Bird Conservation Act, which Congress passed in 1929. This landmark legislation authorized the Federal government to acquire and permanently protect wetlands for waterfowl. It also created the Migratory Bird Conservation Commission – composed of Federal and State officials – to consider and approve proposals for land acquisition.

Although the Act gave the Federal Government authority to create migratory bird refuges, it did not provide a permanent source of acquisition funding. This problem was addressed in the 1930s when President Franklin D. Roosevelt appointed Jay N. "Ding" Darling, a nationally known wildlife conservationist and political cartoonist, to serve as the Chief of the Bureau of Biological Survey. Darling was instrumental in the creation of a stamp, to be purchased by all waterfowl hunters, that would generate funds to pay for the acquisition of waterfowl habitat. In 1934, Congress passed the Migratory Bird Hunting and Conservation Stamp Act, which requires all hunters older than 16 to purchase and possess a Federal Duck Stamp while hunting waterfowl. Revenues from Duck Stamp sales are now deposited in the Migratory Bird Conservation Fund. The fund also includes import duties collected on arms and ammunition, receipts from permits for rights-of-way across refuge

lands, and any appropriations from the Wetlands Loan Act, which Congress authorized in 1961 as an advance of funds against future revenues from the sale of Duck Stamps.

Since 1934, the Service has spent more than one billion Migratory Bird Conservation Fund dollars to permanently protect more than five million acres of important waterfowl habitat – including more than three million acres of waterfowl production areas in the U.S. Prairie Pothole Region. In 2013 alone, the Service used close to \$53 million in funds from the Migratory Bird Conservation Fund to purchase, lease, or protect via easement more than seven thousand acres of waterfowl habitat at migratory bird refuges and nearly 53,000 acres in the Prairie Pothole Region.

Today, as in the past, the Federal Duck Stamp Program and Migratory Bird Conservation Program depend on the support of people who understand and connect with our natural world – people who understand the importance of our wildlife resources and take action. What can you do? Buy a Federal Duck Stamp. Tell people how important Federal Duck Stamps are to ensuring healthy populations of all migratory birds and other wildlife. For more information, visit our Federal Duck Stamp Web site < www.fws.gov/duckstamps/> or our Division of Realty Web site <www.fws.gov/refuges/realty>.



# The Migratory Bird Conservation Commission

# Section 2 of the Migratory Bird Conservation Act of 1929 established the Migratory Bird Conservation Commission. It reads as follows:

**Section 2. as amended.** A commission to be known as the Migratory Bird Conservation Commission, consisting of the Secretary of the Interior, as chairman, the Administrator of the Environmental Protection Agency, the Secretary of Agriculture, and two Members of the Senate, to be selected by the President of the Senate. and two Members of the House of Representatives to be selected by the Speaker, is created and authorized to consider and pass upon any area of land, water, or land and water that may be recommended by the Secretary of the Interior for purchase or rental under this subchapter, and to fix the price or prices at which such area may be purchased or rented; and no purchase or rental shall be made of any such area until it has been duly approved for purchase or rental by said commission. Any Member of the House of Representatives, who is

a member of the commission, if reelected to the succeeding Congress, may serve on the commission notwithstanding the expiration of a Congress. Any vacancy on the commission shall be filled in the same manner as the original appointment. The ranking officer of the branch or department of a State to which is committed the administration of its game laws, or his authorized representative, and in a State having no such branch or department, the governor thereof, or his authorized representative, shall be a member ex officio of said commission for the purpose of considering and voting on all questions relating to the acquisition, under this subchapter, of areas in his State. For purposes of this subchapter, the purchase or rental of any area of land, water, or land and water includes the purchase or rental of any interest in any such area of land, water, or land and water.

Additional Act: In 1989, the Commission acquired the additional responsibility of approving project funding under the North American Wetlands Conservation Act. This Act provides Federal funding to encourage partnerships to protect, enhance, restore, and

manage wetlands and other habitats for migratory birds and other fish and wildlife. The North American Wetlands Conservation Council, which was created by the legislation, submits project recommendations to the Commission for funding approval.



Hon. Sally Jewell Secretary of the Interior, Chairman

Hon. Tom Vilsack Secretary of Agriculture

Hon. Gina McCarthy Administrator, Environmental Protection Agency

Hon. Thad Cochran Senator from Mississippi Hon. Mark Pryor Senator from Arkansas

Hon. John D. Dingell Representative from Michigan

Hon. Robert J. Wittman Representative from Virginia

A Eric Alvarez Secretary to the Commission Telephone: 703/358-1716



# **The Migratory Bird Conservation Fund**

The Migratory Bird Hunting and Conservation Stamp Act of March 18, 1934 (Duck Stamp Act), created the Migratory Bird Conservation Fund (MBCF) to provide the Department of the Interior with monies to acquire migratory bird habitat.

There are three major sources of funds deposited into the MBCF account. The most well-known source is the revenue received from the sale of Migratory Bird Hunting and Conservation Stamps, commonly known as Duck Stamps, as provided for under the Duck Stamp Act. The other two major sources include appropriations authorized by the Wetlands Loan Act of October 4, 1961, as amended, and import duties collected on arms and ammunition, as provided for under the Emergency Wetlands Resources Act of 1986.

The MBCF finances two Service land acquisition programs that are administered by the Division of Realty. The first program acquires waterfowl habitat in major migratory bird conservation areas under the authority of the Migratory Bird Conservation Act of 1929. The second program acquires small natural wetlands, grasslands, and interests, known as Waterfowl Production Areas, under the authority of the Duck Stamp Act. Waterfowl Production Areas are located primarily in the Prairie Pothole Region of the upper Midwest of the United States.

A total of \$65,379,314 was available for obligation from the MBCF during fiscal year 2013. Collections included \$3,405,108 in reverted Federal Aid Wildlife Restoration grant money. Sequestration claimed \$3,490,991 from MBCF collections.

Disbursements for all MBCF land acquisition functions during the fiscal year totaled \$66,390,697, which included \$1,011,383 in disbursements from prior year obligations. The disbursement total includes \$18,465,238 for the acquisition of land and interests in land totaling 7,409 acres at major migratory bird conservation areas, and \$46,356,554 for land and interests in land totaling 52,895 acres at Waterfowl Production Areas. Printing expenses for the Federal Duck Stamp and other support costs make up the remaining \$1,568,905.



# MBCF Approvals for Fiscal Year 2013 (fee unless otherwise indicated)

Area Approvals - Boundary Additions			
Area	State	ApprovalDate	Acres
Red Rock Lakes NWR (lease)	Montana	06/05/13	489
San Bernard NWR	Texas	03/22/13	264
San Bernard NWR	Texas	09/12/13	2,072
Trinity River NWR	Texas	03/22/13	230
Trinity River NWR	Texas	06/05/13	81
Turnbull NWR	Washington	09/12/13	39,601
Total			42,737

Price Approvals			
Area	State	$Approval\ Date$	Acres
Blackwater NWR	Maryland	09/12/13	201
Red Rock Lakes NWR (lease)	Montana	06/05/13	489
San Bernard NWR	Texas	03/22/13	264
San Bernard NWR	Texas	09/12/13	2,072
San Joaquin NWR (easement)	Californa	03/22/13	367
Trinity River NWR	Texas	03/22/13	230
Trinity River NWR	Texas	06/05/13	81
Turnbull NWR	Washington	09/12/13	405
Upper Ouachita NWR	Louisiana	06/05/13	3,219
Total			7,328

Price Re-Approvals			
Area	State	ApprovalDate	Acres
Red Rock Lakes NWR (lease)	Montana	06/05/13	5,834
Waccamaw NWR	South Carolina	03/22/13	1,362
Total			7,196

# MBCF Land Acquisitions for Fiscal Year 2013

 $\begin{array}{c} Land\ Contracted\ for\ Purchase,\\ Permanent\ Easement,\ or\ Lease \end{array}$ 

### **Refuge Acquisition Program**

Fee Title Acquisitions			
Area	State	Acres	Cost
Chickasaw NWR	Tennessee	3	\$55,000
Glacial Ridge NWR	Minnesota	2,692	\$1,175,000
Montezuma NWR	New York	625	\$2,377,000
Red Rock Lakes NWR	Montana	75	\$377,000
San Bernard NWR	Texas	1,653	\$2,961,700
Trinity River NWR	Texas	227	\$195,854
Tualatin River NWR	Oregon	24	\$82,500
Upper Ouachita NWR	Louisiana	1,781	\$2,082,712
Total		7,081	\$9,306,766
Permanent Easement Acquisitions			
Area	State	Acres	Cost
Grasslands WMA	California	262	\$465,962
San Joaquin River NWR	California	182	\$1,634,040
Tulare Basin WMA	California	123	\$235,000
Total		566	\$2,335,002
Leases			
Area	State	Acres	Cost
Dahomey NWR	Mississippi	260	\$10,790
Halfbreed Lake NWR	Montana	640	\$1,879
Lacassine NWR	Louisiana	640	\$25,600
Ouray NWR	Utah	1,486	\$8,870
Panther Swamp NWR	Mississippi	640	\$19,200
St. Catherine Creek NWR	Mississippi	502	\$15,566
Total		4,168	\$81,905
Refuge Acquisition Program Net Total		11,815	\$11,723,673

# MBCF Land Acquisitions for Fiscal Year 2013, continued

Land Contracted for Purchase, Permanent Easement, or Lease


### **Small Wetlands Acquisition Program**

 $Water fowl\ Production\ Areas$ 

Acres	Cost
2,454	\$3,165,225
5,899	\$1,338,721
13,990	\$15,240,020
29,990	\$18,418,558
52,333	\$38,162,524
	2,454 5,899 13,990 29,990

Fee Title Acquisitions		
State	Acres	Cost
Iowa	230	\$1,642,200
Minnesota	228	\$879,800
South Dakota	40	\$41,975
Wisconsin	65	\$299,000
Total	563	\$2,862,975

Leases		
State	Acres	Cost
Montana	1,560	\$3,846
Total	1,560	\$3,846
Small Wetlands Acquisition Program Net Total	54,455	\$41,029,345
Grand Total	66,270	\$52,753,018





## National Wildlife Refuge System: New Boundary Addition Approvals for Fiscal Year 2013

### **Boundary Addition Approvals**

Red Rock Lakes National Wildlife Refuge Beaverhead County, Montana

San Bernard National Wildlife Refuge Brazoria County, Texas

Trinity River National Wildlife Refuge Liberty County, Texas

**Turnbull National Wildlife Refuge** Spokane County, Washington



### **Red Rock Lakes National Wildlife Refuge**

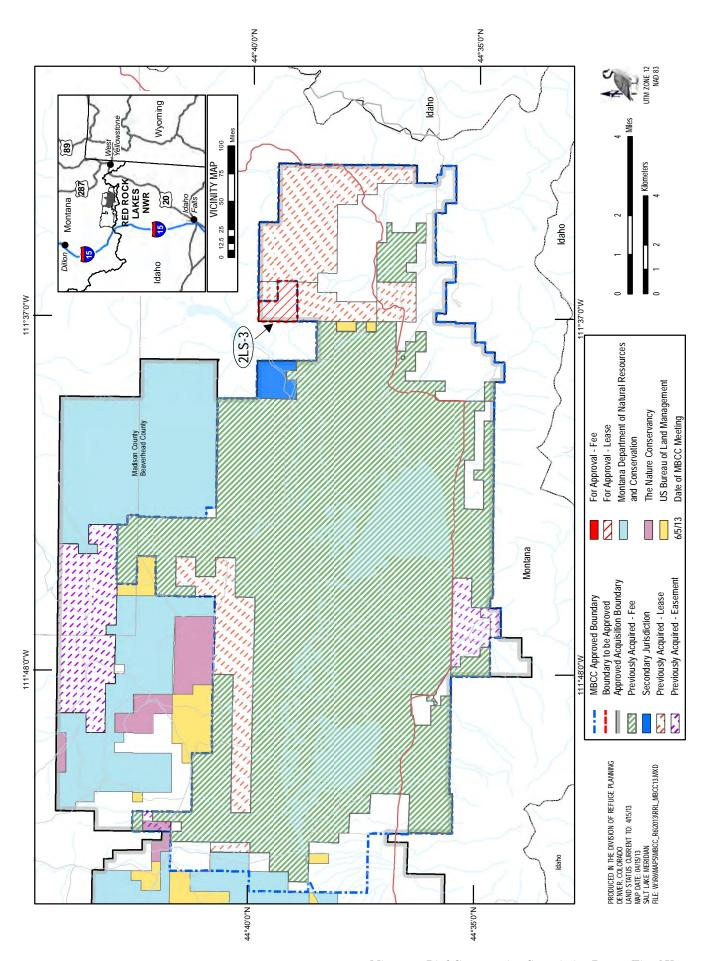
Beaverhead County, Montana

On June 5, 2013, the Migratory Bird Conservation Commission granted boundary approval for 489 additional lease acres at Red Rock Lakes National Wildlife Refuge, and price re-approval for the lease payment on 5,834 acres.

Red Rock Lakes NWR is located approximately 60 miles southeast of Dillon, Montana. The Lower Red Rock Lake area of the Refuge supports one of the highest densities of breeding lesser scaup on the continent. The Refuge and Centennial Valley support the highest density of breeding trumpeter swans in the tri-state flock (Idaho, Montana, Wyoming). Swans in the Refuge and Centennial Valley produce more cygnets than any other single area in the western United States.

The boundary addition squares off the Refuge boundary which allows more consistent management of the area.





### San Bernard National Wildlife Refuge

Brazoria and Matagorda Counties, Texas

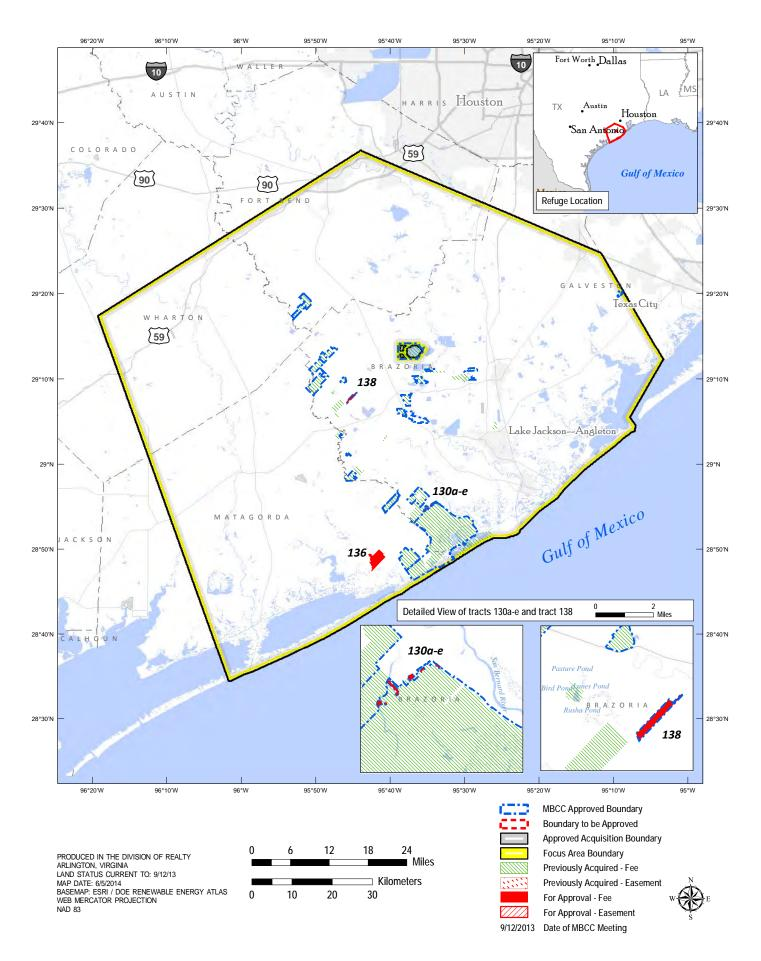
During Fiscal Year 2013, the Migratory Bird Conservation Commission granted boundary and price approval for the fee title acquisition of 2,336.37 acres at the Austin's Woods Unit of the San Bernard National Wildlife Refuge. This included Commission boundary and price approvals of 264.06 acres in March, and 2,072.31 acres in September.

The Austin's Woods Unit is located 50 miles south of Houston, Texas. It is a productive and valuable wetland complex that provides habitat for migrating, wintering, and resident waterfowl, wading birds, neo-tropical migratory birds, and other wetland-dependent

wildlife species. Thousands of waterfowl winter in the area, including mottled ducks, mallards, northern pintails, gadwalls, widgeons, northern shovelers, blue – and green-winged teal, blackbellied whistling ducks, and ruddy ducks.

The acquired tracts are in the Central and South-central part of the Austin's Woods Unit. The Service will manage the land as habitat for waterfowl, wading birds, neo-tropical migrants, and other wildlife. These acquisitions further the objectives of the North American Waterfowl Management Plan in assuring the future of the nation's waterfowl resource.





### **Trinity River National Wildlife Refuge**

Liberty County, Texas

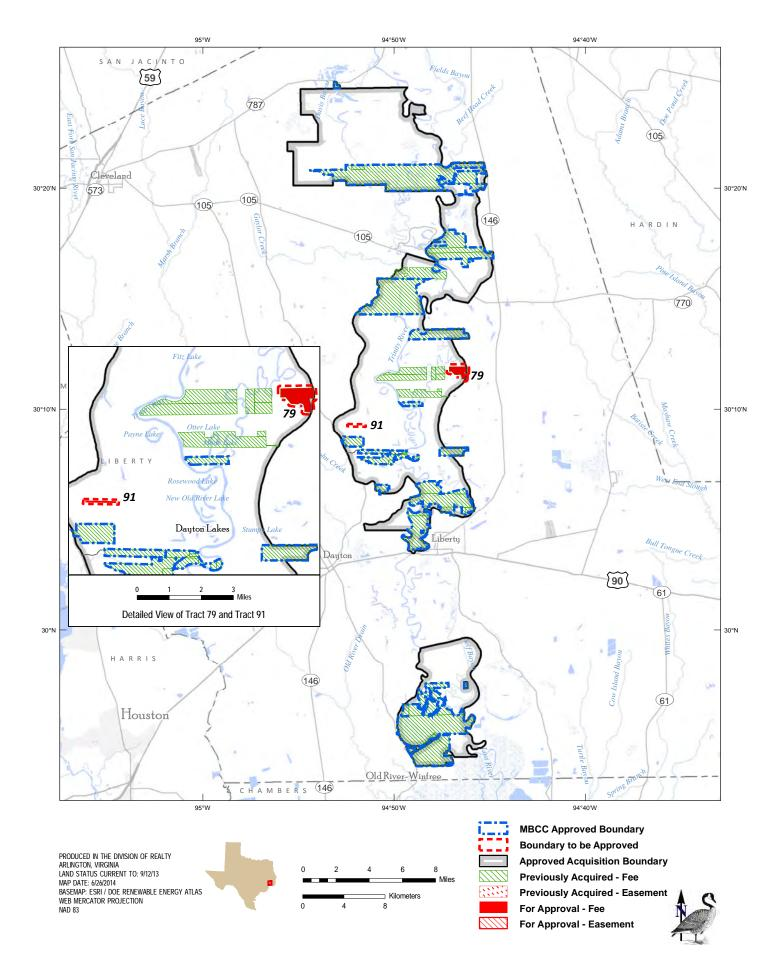
During Fiscal Year 2013, the Migratory Bird Conservation Commission granted boundary and price approval for the fee title acquisition of 311.32 acres at Trinity River National Wildlife Refuge. This included Commission boundary and price approvals of 230 acres in March, and 81.32 acres in June.

Trinity River NWR is located 45 miles northeast of Houston in Liberty County, Texas. The Refuge protects important remnant bottomland hardwood and associated habitats for migrating, wintering, and breeding waterfowl, including wood duck, mallard, gadwall,

American widgeon, green – and bluewinged teal, and mottled duck. Mature cavity trees provide important nesting habitat for wood ducks and black-bellied whistling ducks.

The 311.32 acres approved for acquisition contain flood-prone bottomland hardwood habitat. The Service will manage the tract to protect important waterfowl habitat in the Trinity River floodplain. The Service also plans to offer compatible public use such as hunting, wildlife observation, environmental education, and interpretation.





### **Turnbull National Wildlife Refuge**

Spokane County, Washington

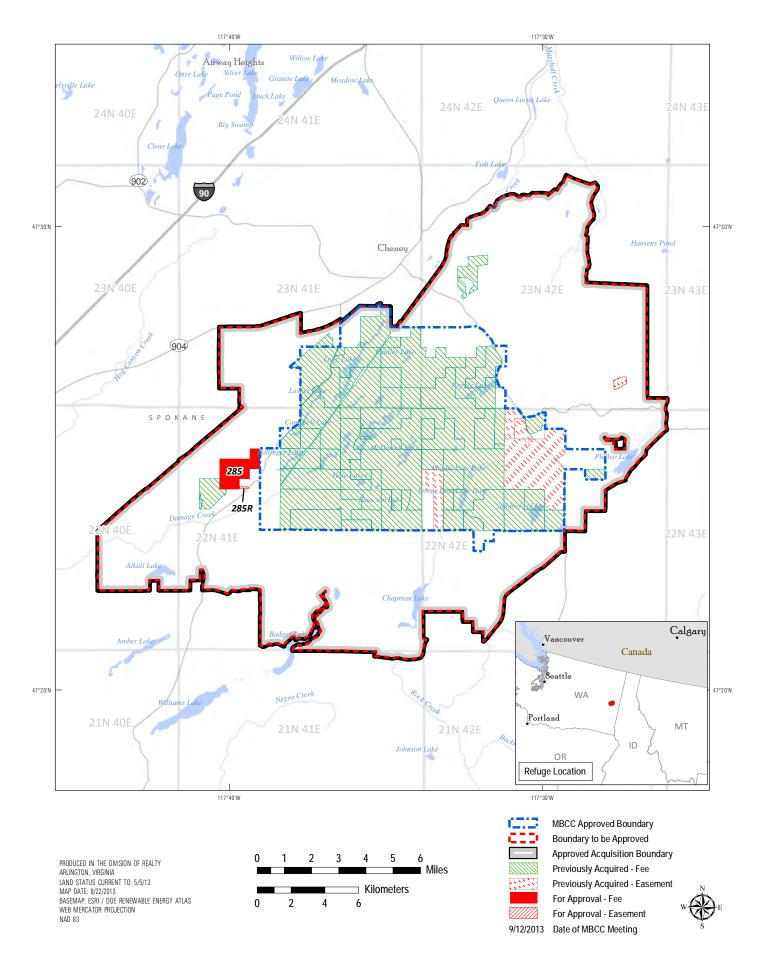
On September 12, 2013, the Migratory Bird Conservation Commission granted boundary approval for an additional 405.38 acres at Turnbull National Wildlife Refuge, including a 60' access easement.

Turnbull NWR is located approximately 17 miles southwest of Spokane, Washington. The Refuge serves as a breeding ground for migratory birds, primarily diving ducks such as canvasback and redhead. It contains

a diverse landscape of the channeled scablands – a mosaic of ponderosa pine, wetlands, and shrub-steppe habitats. This acquisition contains more than 57 acres of drained wetlands which the Service plans to restore and manage for waterfowl and other wildlife.

The boundary addition expands the Refuge's footprint to 39,601 acres, of which up to 12,000 acres may be acquired.





# National Migratory Bird Refuges and Waterfowl Production Areas


The information contained in this report includes those acquisitions and dispositions of land and interests therein that are purchased with Migratory Bird Conservation Fund monies or acquired under the authority of the Migratory Bird Conservation Act. It also includes other migratory bird areas such as those that are transferred to the Fish and Wildlife Service under the authority of Public Law 80-537 to carry out a migratory bird management program.

### Notes on Tables 1 and 2

In an ongoing effort to improve data quality, the figures in Tables 1 and 2 may show minor changes from previous annual reports. Lands in which the Service previously acquired a less-thanfee interest (leases and easements) may be purchased in fee during the year, so the number of easement or lease acres will show a decrease and the number of purchased acres will show an increase. The acreage appearing in the Approvals section of this report will not appear in Tables 1 or 2 until after the Service

acquires the tracts and expends the funds. Also, a newly approved refuge will not appear on Table 1 until the Service acquires the tract(s).

For information on all lands and interests under U.S. Fish and Wildlife Service control, refer to the Annual Report of Lands Under Control of the U.S. Fish and Wildlife Service. This report is available from the U.S. Fish and Wildlife Service, Division of Realty at <www.fws.gov/refuges/realty>, or by calling 703/358-1713.



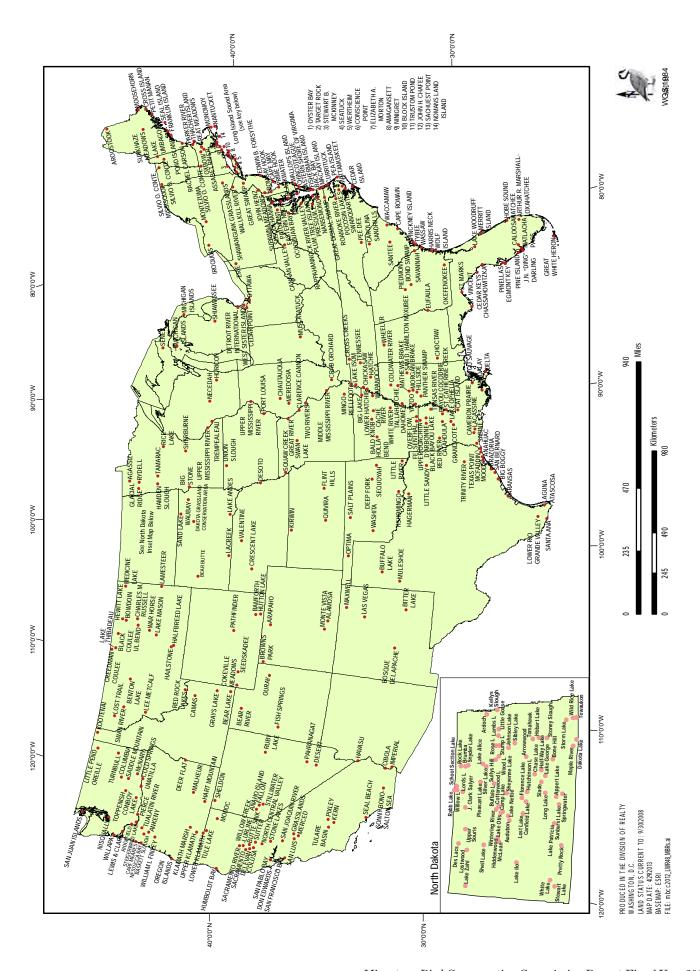


Table 1. National Migratory Bird Refuges

		FIS	CAL YEAR MBO	CF ACQUISI	TION				T END OF FISCA	L YEAR	
		Pur	chased	Easeme	nt or Lease	Pure	ME chased	1	ent or Lease	All Other	Total
State and Unit		Acres	Cost	Acres	Cost	Acres	Cost	Laseme	Cost	Acres	Acres
Alabama											
Choctaw		0.00	\$0.00	0.00	\$0.00	0.00	\$0.00	0.00	\$0.00	4,218.00	4,218.00
Eufaula	(1)	0.00	\$0.00	0.00	\$0.00	0.00	\$0.00	0.00	\$0.00	7,953.19	7,953.19
FSA Interest AL	***	0.00	\$0.00	0.00	\$0.00	0.00	\$0.00	0.00	\$0.00	842.64	842.64
Wheeler		0.00	\$0.00	0.00	\$0.00	0.00	\$0.00	0.00	\$0.00	34,430.66	34,430.66
State Total	3	0.00	\$0.00	0.00	\$0.00	0.00	\$0.00	0.00	\$0.00	47,444.49	47,444.49
Arizona											
Cibola	(2)	0.00	\$0.00	0.00	\$0.00	0.00	\$0.00	0.00	\$0.00	13,199.34	13,199.34
Havasu	(2)	0.00	\$0.00	0.00	\$0.00	0.00	\$0.00	0.00	\$0.00	30,279.82	30,279.82
Imperial	(2)	0.00	\$0.00	0.00	\$0.00	0.00	\$0.00	0.00	\$0.00	17,809.76	17,809.76
State Total	3	0.00	\$0.00	0.00	\$0.00	0.00	\$0.00	0.00	\$0.00	61,288.92	61,288.92
Arkansas											
Bald Knob		0.00	\$0.00	0.00	\$0.00	4,748.40	\$3,427,000.00	0.00	\$0.00	10,273.95	15,022.35
Big Lake		0.00	\$0.00	0.00	\$0.00	562.91	\$31,854.69	0.25	\$3.00	10,483.79	11,046.95
Cache River		0.00	\$0.00	0.00	\$0.00	49,180.98	\$48,351,291.92	0.00	\$0.00	19,478.40	68,659.38
Felsenthal	***	0.00	\$0.00	0.00	\$0.00	0.00	\$0.00	0.00	\$0.00	64,902.14	64,902.14
FSA Interest AR	***	0.00	\$0.00	0.00	\$0.00	0.00	\$0.00	0.00	\$0.00	3,461.90	3,461.90
Holla Bend		0.00	\$0.00	0.00	\$0.00	690.45	\$336,903.00	0.00	\$5,175.00	5,608.58	6,299.03
Overflow Wapanocca		0.00	\$0.00 \$0.00	0.00	\$0.00 \$0.00	13,416.75 5,629.25	\$10,943,020.50 \$1,528,416.00	9.60 0.00	\$0.00 \$0.00	0.00	13,426.35 5,629.25
White River		0.00	\$0.00	0.00	\$0.00	10,684.67	\$5,923,070.37	252.87	\$22.00	149,220.71	160,158.25
State Total	8	0.00	\$0.00	0.00	\$0.00	84,913.41	\$70,541,556.48	262.72	\$5,200.00	263,429.47	348,605.60
California		0.00	<b>40.00</b>	0.00	ψ0.00	04,010.41	\$70,541,550.40	202.72	<b>\$3,200.00</b>	200,420.47	040,003.00
Butte Sink		0.00	\$0.00	0.00	\$0.00	514.98	\$1,650,700.00	10,310.64	\$12,816,903.00	217.88	11,043.50
Cibola	(3)*	0.00	\$0.00	0.00	\$0.00	0.00	\$0.00	0.00	\$0.00	5,245.33	5,245.33
Colusa	(0)	0.00	\$0.00	0.00	\$0.00	2,384.74	\$107,313.30	0.00	\$0.00	1,655.24	4,039.98
Delevan		0.00	\$0.00	0.00	\$0.00	5,796.54	\$2,345,739.00	0.00	\$175,000.00	0.00	5,796.54
Don Edwards San Fran. Bay		0.00	\$0.00	0.00	\$0.00	0.00	\$0.00	0.00	\$0.00	29,416.57	29,416.57
FSA Interest CA	***	0.00	\$0.00	0.00	\$0.00	0.00	\$0.00	0.00	\$0.00	6,673.24	6,673.24
Grasslands		0.00	\$0.00	262.00	\$465,962.00	6,442.28	\$9,158,896.00	73,374.80	\$41,260,421.00	13,866.17	93,683.25
Havasu	(3)*	0.00	\$0.00	0.00	\$0.00	0.00	\$0.00	0.00	\$0.00	7,235.34	7,235.34
Humboldt Bay		0.00	\$0.00	0.00	\$0.00	2,884.34	\$6,492,650.00	0.00	\$0.00	667.55	3,551.89
Imperial	(3)*	0.00	\$0.00	0.00	\$0.00	0.00	\$0.00	0.00	\$0.00	8,198.19	8,198.19
Kern		0.00	\$0.00	0.00	\$0.00	10,543.86	\$579,912.00	0.00	\$0.00	705.31	11,249.17
Lower Klamath	(4)	0.00	\$0.00	0.00	\$0.00	4,530.53	\$3,390,123.00	0.00	\$0.00	39,764.02	44,294.55
Merced		0.00	\$0.00	0.00	\$0.00	3,803.82	\$2,180,000.00	0.00	\$0.00	1.76	3,805.58
Modoc		0.00	\$0.00	0.00	\$0.00	5,359.58	\$1,077,634.19	0.00	\$0.00	1,711.65	7,071.23
North Central Valley Pixley		0.00	\$0.00 \$0.00	0.00	\$0.00 \$0.00	1,033.28	\$4,445,531.00 \$0.00	9,446.32	\$14,729,148.00 \$0.00	7,365.52 7,282.91	17,845.12 7,282.91
Sacramento		0.00	\$0.00	0.00	\$0.00	10,775.61	\$150,498.00	0.00	\$0.00	43.39	10,819.00
Sacramento River		0.00	\$0.00	0.00	\$0.00	126.40	\$145,000.00	0.00	\$0.00	11,495.69	11,622.09
San Joaquin River		0.00	\$0.00	181.56	\$1,634,040.00	1,239.18	\$7,030,819.00	181.56	\$1,634,040.00	9,781.43	11,202.17
San Luis		0.00	\$0.00	0.00	\$0.00	7,422.41	\$2,171,055.00	703.00	\$2,284,000.00	10,337.00	18,462.41
San Pablo Bay		0.00	\$0.00	0.00	\$0.00	248.00	\$243,400.00	0.00	\$0.00	16,251.72	16,499.72
Seal Beach		0.00	\$0.00	0.00	\$0.00	0.00	\$0.00	0.00	\$0.00	910.71	910.71
Sonny Bono Salton Sea		0.00	\$0.00	0.00	\$0.00	9,342.14	\$294,461.80	637.00	\$1,089.27	27,679.73	37,658.87
Stone Lakes		0.00	\$0.00	0.00	\$0.00	214.61	\$1,240,000.00	138.56	\$365,800.00	6,188.40	6,541.57
Sutter		0.00	\$0.00	0.00	\$0.00	2,590.16	\$291,281.80	0.00	\$3,850.00	0.00	2,590.16
Tulare Basin		0.00	\$0.00	122.90	\$235,000.00	0.00	\$0.00	3,560.50	\$6,646,518.00	89.44	3,649.94
Tule Lake		0.00	\$0.00	0.00	\$0.00	0.00	\$0.00	0.00	\$0.00	39,116.58	39,116.58
Willow Creek-Lurline		0.00	\$0.00	0.00	\$0.00	0.00	\$0.00	5,786.70	\$7,173,433.00	77.41	5,864.11
State Total	24	0.00	\$0.00	566.46	\$2,335,002.00	75,252.46	\$42,995,014.09	104,139.08	\$87,090,202.27	251,978.18	431,369.72
Colorado			***				40.05		****		40
Alamosa		0.00	\$0.00	0.00	\$0.00	10,904.78	\$2,377,463.16	0.00	\$24,035.90	1,121.59	12,026.37
Arapaho		0.00	\$0.00	0.00	\$0.00	17,811.33	\$4,798,286.00	23.23	\$35,358.66	7,686.84	25,521.40
Browns Park	***	0.00	\$0.00	0.00	\$0.00	5,275.63	\$614,976.00	0.00	\$68,118.76	6,874.25	12,149.88
FSA Interest CO Monte Vista		0.00	\$0.00	0.00	\$0.00 \$0.00	0.00 13,950.66	\$0.00 \$2,241,750.00	0.00	\$0.00 \$0.00	1,206.64	1,206.64 14,833.99
State Total	4	0.00	\$0.00 <b>\$0.00</b>	0.00	\$0.00 <b>\$0.00</b>	47,942.40	\$2,241,750.00 \$10,032,475.16	23.23	\$0.00 \$127,513.32	883.33 <b>17,772.65</b>	65,738.28
Connecticut	4	0.00	\$0.00	0.00	\$U.UU	47,342.40	\$10,U3Z,473.10	23.23	\$121,313.3Z	17,772.03	00,730.28
		0.00	<b>ቀ</b> ስ ስስ	0.00	<b>ቀ</b> በ በባ	201.24	¢2 262 E60 00	0.00	<b>60.00</b>	E0E 04	047.10
Stewart B. McKinney State Total	1	0.00	\$0.00 <b>\$0.00</b>	0.00	\$0.00 <b>\$0.00</b>	361.24 361.24	\$2,263,560.00 <b>\$2,263,560.00</b>	0.00 <b>0.00</b>	\$0.00 <b>\$0.00</b>	585.94 <b>585.94</b>	947.18 <b>947.18</b>
SIGIE IVIDI	ı	0.00	\$0.00	0.00	\$0.00	361.24	<b>∌∠,∠03,30</b> U.UU	U.UU	\$0.00	<b>363.94</b>	547.18

Table 1. National Migratory Bird Refuges

		FIS	CAL YEAR MBO	F ACQUISI	TION				T END OF FISCA	L YEAR	
		Puro	hased	Easeme	nt or Lease	D	MBC			All Other	Total
State and Unit		Acres	Cost	Acres	Cost	Puro Acres	chased Cost	Easemei	nt or Lease Cost	Acres	Acres
Delaware		Acies	CUST	Autes	CUSI	Autos	COST		CUST		
Bombay Hook		0.00	\$0.00	0.00	\$0.00	15,551.48	\$2,074,738.56	0.00	\$1.00	779.28	16,330.7
FSA Interest DE	***	0.00	\$0.00	0.00	\$0.00	0.00	\$0.00	0.00	\$0.00	2.60	2.6
Prime Hook		0.00	\$0.00	0.00	\$0.00	8,285.70	\$3,735,464.16	79.19	\$5,346.20	1,797.93	10,162.8
State Total	2	0.00	\$0.00	0.00	\$0.00	23,837.18	\$5,810,202.72	79.19	\$5,347.20	2,579.81	26,496.1
Florida	_	0.00	Ç	0.00	Ç	20,007.110	46/616/2020/2		40,011.120		
Arthur R. Marshall		0.00	\$0.00	0.00	\$0.00	2,549.77	\$118,511.97	0.00	\$0.00	141,404.00	143,953.7
Caloosahatchee		0.00	\$0.00	0.00	\$0.00	0.00	\$0.00	0.00	\$0.00	40.00	40.0
Cedar Keys		0.00	\$0.00	0.00	\$0.00	0.00	\$0.00	0.00	\$0.00	891.15	891.1
Chassahowitzka		0.00	\$0.00	0.00	\$0.00	22,556.82	\$267,529.26	0.00	\$0.00	8,286.09	30,842.9
Egmont Key		0.00	\$0.00	0.00	\$0.00	0.00	\$0.00	0.00	\$0.00	328.30	328.3
FSA Interest FL	***	0.00	\$0.00	0.00	\$0.00	0.00	\$0.00	0.00	\$0.00	3,057.15	3,057.1
Great White Heron		0.00	\$0.00	0.00	\$0.00	1,326.54	\$906,195.00	0.00	\$0.00	116,395.99	117,722.5
Hobe Sound		0.00	\$0.00	0.00	\$0.00	0.00	\$0.00	0.00	\$0.00	1,035.63	1,035.6
J. N. Ding Darling		0.00	\$0.00	0.00	\$0.00	541.98	\$372,370.00	0.00	\$0.00	5,864.81	6,406.7
Lake Woodruff		0.00	\$0.00	0.00	\$0.00	18,413.39	\$1,340,310.75	0.00	\$0.00	3,145.63	21,559.0
Matlacha Pass		0.00	\$0.00	0.00	\$0.00	0.00	\$0.00	0.00	\$0.00	564.73	564.7
Merritt Island		0.00	\$0.00	0.00	\$0.00	0.00	\$0.00	0.00	\$0.00	139,196.47	139,196.4
Okefenokee	(1)	0.00	\$0.00	0.00	\$0.00	0.00	\$0.00	0.00	\$0.00	3,694.92	3,694.9
Pine Island		0.00	\$0.00	0.00	\$0.00	0.00	\$0.00	0.00	\$0.00	608.48	608.4
Pinellas		0.00	\$0.00	0.00	\$0.00	0.00	\$0.00	0.00	\$0.00	394.35	394.3
St. Marks		0.00	\$0.00	0.00	\$0.00	30,742.44	\$101,704.79	0.00	\$0.00	40,828.07	71,570.5
St. Vincent	40	0.00	\$0.00	0.00	\$0.00	12,358.20	\$2,035,000.00	0.00	\$0.00	131.73	12,489.9
State Total	16	0.00	\$0.00	0.00	\$0.00	88,489.14	\$5,141,621.77	0.00	\$0.00	465,867.50	554,356.6
Georgia					*		*				
Bond Swamp	(=\x	0.00	\$0.00	0.00	\$0.00	256.41	\$1,000,000.00	0.00	\$0.00	6,625.90	6,882.3
Eufaula	(5)* ***	0.00	\$0.00	0.00	\$0.00	0.00	\$0.00	0.00	\$0.00	3,231.00	3,231.0
FSA Interest GA	***	0.00	\$0.00	0.00	\$0.00	0.00	\$0.00 \$0.00	0.00	\$0.00	4,952.93	4,952.9
Harris Neck	(6)*	0.00	\$0.00	0.00	\$0.00	0.00 345,208.87	\$867,318.12	0.00	\$0.00 \$0.00	2,822.68	2,822.6
Okefenokee Piedmont	(0)	0.00	\$0.00 \$0.00	0.00	\$0.00 \$0.00	473.97	\$44,000.00	0.00	\$0.00	54,425.58 34,491.93	399,634.4 34,965.9
Savannah	(7)	0.00	\$0.00	0.00	\$0.00	8,013.39	\$1,705,352.40	0.00	\$0.00	6,150.09	14,163.4
Wassaw	(7)	0.00	\$0.00	0.00	\$0.00	0.00	\$0.00	0.00	\$0.00	10,053.30	10,053.3
Wolf Island		0.00	\$0.00	0.00	\$0.00	4,587.82	\$120,813.52	0.00	\$0.00	538.00	5,125.8
State Total	6	0.00	\$0.00	0.00	\$0.00	358,540.46	\$3,737,484.04	0.00	\$0.00	123,291.41	481,831.8
Idaho									-		
Bear Lake		0.00	\$0.00	0.00	\$0.00	626.57	\$212,279.30	0.00	\$1.00	17,582.09	18,208.6
Camas		0.00	\$0.00	0.00	\$0.00	10,437.05	\$202,700.84	0.00	\$0.00	139.88	10,576.9
Deer Flat	(4)	0.00	\$0.00	0.00	\$0.00	242.89	\$26,415.50	0.00	\$0.00	11,172.06	11,414.9
FSA Interest ID	***	0.00	\$0.00	0.00	\$0.00	0.00	\$0.00	0.00	\$0.00	1,300.57	1,300.5
Grays Lake		0.00	\$0.00	0.00	\$0.00	4,038.18	\$1,843,000.00	32.49	\$4,518.30	16,054.41	20,125.0
Kootenai		0.00	\$0.00	0.00	\$0.00	2,774.15	\$708,100.00	0.00	\$0.00	0.14	2,774.2
State Total	5	0.00	\$0.00	0.00	\$0.00	18,118.84	\$2,992,495.64	32.49	\$4,519.30	46,249.15	64,400.4
Illinois											
Chautauqua		0.00	\$0.00	0.00	\$0.00	44.54	\$2,525.38	0.00	\$0.00	6,543.45	6,587.9
Crab Orchard		0.00	\$0.00	0.00	\$0.00	651.07	\$0.00	0.00	\$0.00	43,324.46	43,975.5
FSA Interest IL	***	0.00	\$0.00	0.00	\$0.00	0.00	\$0.00	0.00	\$0.00	806.40	806.4
Great River	(8)	0.00	\$0.00	0.00	\$0.00	1,559.87	\$353,202.72	0.00	\$0.00	6,410.76	7,970.6
Hackmatack		0.00	\$0.00	0.00	\$0.00	0.00	\$0.00	0.00	\$0.00	13.55	13.5
Meredosia		0.00	\$0.00	0.00	\$0.00	0.00	\$0.00	0.00	\$0.00	3,400.80	3,400.8
Middle Mississippi River	(8)	0.00	\$0.00	0.00	\$0.00	0.00	\$0.00	0.00	\$0.00	6,398.94	6,398.9
Port Louisa	(19)	0.00	\$0.00	0.00	\$0.00	0.00	\$0.00	0.00	\$0.00	1,470.89	1,470.8
Two Rivers	(8)	0.00	\$0.00	0.00	\$0.00	796.17	\$346,943.75	0.00	\$0.00	7,237.03	8,033.2
State Total	8	0.00	\$0.00	0.00	\$0.00	3,051.65	\$702,671.85	0.00	\$0.00	75,606.28	78,657.93
Indiana											
FSA Interest IN	***	0.00	\$0.00	0.00	\$0.00	0.00	\$0.00	0.00	\$0.00	689.20	689.2
Muscatatuck		0.00	\$0.00	0.00	\$0.00	7,713.53	\$3,582,837.72	0.00	\$0.00	88.69	7,802.2
State Total	1	0.00	\$0.00	0.00	\$0.00	7,713.53	\$3,582,837.72	0.00	\$0.00	777.89	8,491.4
lowa											
Desoto	(10)	0.00	\$0.00	0.00	\$0.00	3,444.79	\$639,117.53	0.00	\$0.00	57.98	3,502.7
			\$0.00			0.00	\$0.00				566.1 22,644.3
FSA Interest IA Port Louisa	*** (11)*	0.00		0.00	\$0.00 \$0.00			0.00	\$0.00 \$0.00	566.17 22,596.86	ĺ

Table 1. National Migratory Bird Refuges

		FIS	CAL YEAR MBC	F ACQUISI	TION		CUMULATIV	E TOTALS A	T END OF FISCA	L YEAR	
		Puro	chased	Easemei	nt or Lease	D	MB			All Other	Total
State and Unit		Acres	Cost	Acres	Cost	Acres	hased Cost	Easeme	nt or Lease Cost	Acres	Acres
Iowa (Continued)		Acics	0031	Acics	0031	Acics	OUST		0031		
Union Slough		0.00	\$0.00	0.00	\$0.00	2,845.24	\$210,406.69	70.70	\$608.00	0.00	2,915.94
State Total	2	0.00	\$0.00	0.00	\$0.00	6,337.53	\$865,524.22	70.70	\$608.00	23,221.01	29,629.2
Kansas	_	0.00	\$5.55	0.00	ψ0.00	0,007.00	QUOU,UE IIEE	70.70	\$555.55	20,221101	20,020.2
Flint Hills		0.00	\$0.00	0.00	\$0.00	0.00	\$0.00	0.00	\$0.00	18,463.36	18,463.36
FSA Interest KS	***	0.00	\$0.00	0.00	\$0.00	0.00	\$0.00	0.00	\$0.00	116.50	116.50
Kirwin		0.00	\$0.00	0.00	\$0.00	0.00	\$0.00	0.00	\$0.00	10,778.00	10,778.0
Quivira		0.00	\$0.00	0.00	\$0.00	21,820.10	\$2,059,238.00	0.00	\$0.00	199.20	22,019.30
State Total	3	0.00	\$0.00	0.00	\$0.00	21,820.10	\$2,059,238.00	0.00	\$0.00	29,557.06	51,377.10
Kentucky			,						,	,,,,,,,,,,,,,,,,,,,,,,,,,,,,,,,,,,,,,,,	
Reelfoot	(14)	0.00	\$0.00	0.00	\$0.00	2,039.64	\$418,450.15	0.00	\$0.00	0.00	2,039.6
State Total	1	0.00	\$0.00	0.00	\$0.00	2,039.64	\$418,450.15	0.00	\$0.00	0.00	2,039.64
Louisiana						-					<u> </u>
Bayou Cocodrie		0.00	\$0.00	0.00	\$0.00	4,913.60	\$3,697,578.00	0.00	\$0.00	9,804.91	14,718.5
Bayou Sauvage		0.00	\$0.00	0.00	\$0.00	2,027.40	\$1,112,500.00	0.00	\$0.00	22,623.33	24,650.7
Black Bayou Lake		0.00	\$0.00	0.00	\$0.00	88.60	\$150,000.00	0.00	\$0.00	4,433.71	4,522.3
Cameron Prairie		0.00	\$0.00	0.00	\$0.00	9,621.30	\$5,090,650.00	0.00	\$0.00	14,926.73	24,548.0
Cat Island		0.00	\$0.00	0.00	\$0.00	1,641.44	\$2,576,000.00	0.00	\$0.00	8,832.91	10,474.3
Catahoula		0.00	\$0.00	0.00	\$0.00	14,869.86	\$2,190,082.25	0.00	\$0.00	10,154.05	25,023.9
D'Arbonne		0.00	\$0.00	0.00	\$0.00	0.00	\$0.00	0.00	\$0.00	17,419.63	17,419.63
Delta		0.00	\$0.00	0.00	\$0.00	34,462.73	\$233,324.17	0.00	\$0.00	14,338.68	48,801.4
FSA Interest LA	***	0.00	\$0.00	0.00	\$0.00	0.00	\$0.00	0.00	\$0.00	10,882.39	10,882.39
Grand Cote		-199.81	\$0.00	0.00	\$0.00	1,682.75	\$876,173.00	0.00	\$0.00	4,331.58	6,014.33
Lacassine		-5.87	\$0.00	0.00	\$0.00	9,880.42	\$999,156.43	640.00	\$337,600.00	23,839.97	34,360.39
Lake Ophelia		0.00	\$0.00	0.00	\$0.00	3,064.90	\$1,451,930.00	0.00	\$0.00	14,496.56	17,561.40
Mandalay		0.00	\$0.00	0.00	\$0.00	0.00	\$0.00	0.00	\$0.00	4,619.73	4,619.73
Red River		0.00	\$0.00	0.00	\$0.00	3,850.96	\$3,992,901.00	0.00	\$0.00	9,538.80	13,389.76
Sabine		0.00	\$0.00	0.00	\$0.00	566.66	\$14,000.51	0.00	\$0.00	125,223.42	125,790.08
Tensas River		0.00	\$0.00	0.00	\$0.00	1,511.89	\$1,220,227.00	0.00	\$0.00	74,760.78	76,272.67
Upper Ouachita	16	1,781.33 <b>1,575.65</b>	\$2,082,712.00	0.00 <b>0.00</b>	\$0.00 <b>\$0.00</b>	46,591.81	\$29,613,514.00	0.00 <b>640.00</b>	\$1,823,540.00	2,030.14	48,621.95
State Total Maine	10	1,3/3.03	\$2,082,712.00	0.00	\$0.00	134,774.32	\$53,218,036.36	040.00	\$2,161,140.00	372,257.32	507,671.64
		0.00	\$0.00	0.00	\$0.00	0.00	\$0.00	0.00	\$0.00	5,252.25	E 050 05
Aroostook Cross Island		0.00	\$0.00	0.00	\$0.00	0.00	\$0.00	0.00	\$0.00	1,723.10	5,252.25 1,723.10
Franklin Island		0.00	\$0.00	0.00	\$0.00	0.00	\$0.00	0.00	\$0.00	11.94	11.94
			ψ0.00	0.00						11.07	
	***		\$0.00	0.00			\$0.00	0.00	\$0.00	622 08	622 08
FSA Interest ME Moosehorn	***	0.00	\$0.00 \$0.00	0.00	\$0.00	0.00	\$0.00 \$2.023.308.59	0.00	\$0.00 \$0.00	622.08 9.557.82	
Moosehorn	***	0.00 0.00	\$0.00	0.00	\$0.00 \$0.00	0.00 19,782.52	\$2,023,308.59	0.00	\$0.00	9,557.82	29,340.34
	***	0.00 0.00 0.00	\$0.00 \$0.00	0.00	\$0.00 \$0.00 \$0.00	0.00 19,782.52 1,472.30	\$2,023,308.59 \$350,000.00	0.00 0.00	\$0.00 \$0.00	9,557.82 4,940.76	29,340.34 6,413.06
Moosehorn Petit Manan	***	0.00 0.00	\$0.00	0.00	\$0.00 \$0.00	0.00 19,782.52	\$2,023,308.59	0.00	\$0.00	9,557.82	29,340.34 6,413.00 10.00
Moosehorn Petit Manan Pond Island	***	0.00 0.00 0.00 0.00	\$0.00 \$0.00 \$0.00	0.00 0.00 0.00	\$0.00 \$0.00 \$0.00 \$0.00	0.00 19,782.52 1,472.30 0.00	\$2,023,308.59 \$350,000.00 \$0.00	0.00 0.00 0.00	\$0.00 \$0.00 \$0.00	9,557.82 4,940.76 10.00	29,340.34 6,413.06 10.00 5,549.31
Moosehorn Petit Manan Pond Island Rachel Carson	***	0.00 0.00 0.00 0.00 0.00	\$0.00 \$0.00 \$0.00 \$0.00	0.00 0.00 0.00 0.00	\$0.00 \$0.00 \$0.00 \$0.00 \$0.00	0.00 19,782.52 1,472.30 0.00 2,870.31	\$2,023,308.59 \$350,000.00 \$0.00 \$1,539,347.75	0.00 0.00 0.00 2.97	\$0.00 \$0.00 \$0.00 \$3,100.00	9,557.82 4,940.76 10.00 2,676.03	622.08 29,340.34 6,413.06 10.00 5,549.31 65.00 11,435.71
Moosehorn Petit Manan Pond Island Rachel Carson Seal Island	***	0.00 0.00 0.00 0.00 0.00 0.00	\$0.00 \$0.00 \$0.00 \$0.00 \$0.00	0.00 0.00 0.00 0.00 0.00	\$0.00 \$0.00 \$0.00 \$0.00 \$0.00 \$0.00	0.00 19,782.52 1,472.30 0.00 2,870.31 0.00	\$2,023,308.59 \$350,000.00 \$0.00 \$1,539,347.75 \$0.00	0.00 0.00 0.00 2.97 0.00	\$0.00 \$0.00 \$0.00 \$3,100.00 \$0.00	9,557.82 4,940.76 10.00 2,676.03 65.00	29,340.34 6,413.06 10.00 5,549.31 65.00
Moosehorn Petit Manan Pond Island Rachel Carson Seal Island Sunkhaze Meadows		0.00 0.00 0.00 0.00 0.00 0.00	\$0.00 \$0.00 \$0.00 \$0.00 \$0.00 \$0.00	0.00 0.00 0.00 0.00 0.00 0.00	\$0.00 \$0.00 \$0.00 \$0.00 \$0.00 \$0.00 \$0.00	0.00 19,782.52 1,472.30 0.00 2,870.31 0.00 1,170.00	\$2,023,308.59 \$350,000.00 \$0.00 \$1,539,347.75 \$0.00 \$250,500.00	0.00 0.00 0.00 2.97 0.00 0.00	\$0.00 \$0.00 \$0.00 \$3,100.00 \$0.00 \$0.00	9,557.82 4,940.76 10.00 2,676.03 65.00 10,265.71	29,340.34 6,413.06 10.00 5,549.31 65.00 11,435.71
Moosehorn Petit Manan Pond Island Rachel Carson Seal Island Sunkhaze Meadows Umbagog	(36)*	0.00 0.00 0.00 0.00 0.00 0.00 0.00	\$0.00 \$0.00 \$0.00 \$0.00 \$0.00 \$0.00 \$0.00	0.00 0.00 0.00 0.00 0.00 0.00	\$0.00 \$0.00 \$0.00 \$0.00 \$0.00 \$0.00 \$0.00 \$0.00	0.00 19,782.52 1,472.30 0.00 2,870.31 0.00 1,170.00 3,993.24	\$2,023,308.59 \$350,000.00 \$0.00 \$1,539,347.75 \$0.00 \$250,500.00 \$1,926,119.70	0.00 0.00 0.00 2.97 0.00 0.00	\$0.00 \$0.00 \$0.00 \$3,100.00 \$0.00 \$0.00 \$0.00	9,557.82 4,940.76 10.00 2,676.03 65.00 10,265.71 3,937.58	29,340.34 6,413.06 10.00 5,549.31 65.00 11,435.71 7,930.82
Moosehorn Petit Manan Pond Island Rachel Carson Seal Island Sunkhaze Meadows Umbagog State Total	(36)*	0.00 0.00 0.00 0.00 0.00 0.00 0.00 0.0	\$0.00 \$0.00 \$0.00 \$0.00 \$0.00 \$0.00 \$0.00	0.00 0.00 0.00 0.00 0.00 0.00	\$0.00 \$0.00 \$0.00 \$0.00 \$0.00 \$0.00 \$0.00 \$0.00 \$0.00	0.00 19,782.52 1,472.30 0.00 2,870.31 0.00 1,170.00 3,993.24 29,288.37	\$2,023,308.59 \$350,000.00 \$0.00 \$1,539,347.75 \$0.00 \$250,500.00 \$1,926,119.70 \$6,089,276.04	0.00 0.00 0.00 2.97 0.00 0.00	\$0.00 \$0.00 \$3,100.00 \$3,100.00 \$0.00 \$0.00 \$3,100.00	9,557.82 4,940.76 10.00 2,676.03 65.00 10,265.71 3,937.58	29,340.34 6,413.06 10.00 5,549.3 65.00 11,435.7 7,930.83 <b>68,353.6</b>
Moosehorn Petit Manan Pond Island Rachel Carson Seal Island Sunkhaze Meadows Umbagog State Total Maryland Blackwater Chincoteague	(36)*	0.00 0.00 0.00 0.00 0.00 0.00 0.00 0.0	\$0.00 \$0.00 \$0.00 \$0.00 \$0.00 \$0.00 \$0.00 \$0.00	0.00 0.00 0.00 0.00 0.00 0.00 0.00 0.0	\$0.00 \$0.00 \$0.00 \$0.00 \$0.00 \$0.00 \$0.00 \$0.00	0.00 19,782.52 1,472.30 0.00 2,870.31 0.00 1,170.00 3,993.24 29,288.37 20,491.19	\$2,023,308.59 \$350,000.00 \$0.00 \$1,539,347.75 \$0.00 \$250,500.00 \$1,926,119.70 \$6,089,276.04 \$12,435,183.86 \$13,780.42	0.00 0.00 0.00 2.97 0.00 0.00 0.00 2.97	\$0.00 \$0.00 \$3,100.00 \$3,000 \$0.00 \$0.00 \$3,100.00 \$0.00 \$0.00	9,557.82 4,940.76 10.00 2,676.03 65.00 10,265.71 3,937.58 <b>39,062.27</b>	29,340.34 6,413.06 10.00 5,549.3' 65.00 11,435.7' 7,930.82 <b>68,353.6</b> ' 28,183.46 417.8'
Moosehorn Petit Manan Pond Island Rachel Carson Seal Island Sunkhaze Meadows Umbagog State Total Maryland Blackwater Chincoteague Eastern Neck	(36)* 9 (16)*	0.00 0.00 0.00 0.00 0.00 0.00 0.00 0.0	\$0.00 \$0.00 \$0.00 \$0.00 \$0.00 \$0.00 \$0.00 \$0.00 \$0.00 \$0.00	0.00 0.00 0.00 0.00 0.00 0.00 0.00 0.0	\$0.00 \$0.00 \$0.00 \$0.00 \$0.00 \$0.00 \$0.00 \$0.00 \$0.00 \$0.00	0.00 19,782.52 1,472.30 0.00 2,870.31 0.00 1,170.00 3,993.24 29,288.37 20,491.19 417.81 2,286.27	\$2,023,308.59 \$350,000.00 \$0.00 \$1,539,347.75 \$0.00 \$250,500.00 \$1,926,119.70 \$6,089,276.04 \$12,435,183.86 \$13,780.42 \$1,606,145.09	0.00 0.00 0.00 2.97 0.00 0.00 2.97 0.00 0.00 0.00	\$0.00 \$0.00 \$3,100.00 \$0.00 \$0.00 \$0.00 \$3,100.00 \$0.00 \$0.00 \$0.00	9,557.82 4,940.76 10.00 2,676.03 65.00 10,265.71 3,937.58 <b>39,062.27</b> 7,692.27 0.00 0.00	29,340.34 6,413.0( 10.0( 5,549.3' 65.0( 11,435.7' 7,930.8; <b>68,353.6</b> ' 28,183.4( 417.8' 2,286.2'
Moosehorn Petit Manan Pond Island Rachel Carson Seal Island Sunkhaze Meadows Umbagog State Total Maryland Blackwater Chincoteague Eastern Neck FSA Interest MD	(36)* 9 (16)*	0.00 0.00 0.00 0.00 0.00 0.00 0.00 0.0	\$0.00 \$0.00 \$0.00 \$0.00 \$0.00 \$0.00 \$0.00 \$0.00 \$0.00 \$0.00 \$0.00	0.00 0.00 0.00 0.00 0.00 0.00 0.00 0.0	\$0.00 \$0.00 \$0.00 \$0.00 \$0.00 \$0.00 \$0.00 \$0.00 \$0.00 \$0.00 \$0.00 \$0.00	0.00 19,782.52 1,472.30 0.00 2,870.31 0.00 1,170.00 3,993.24 29,288.37 20,491.19 417.81 2,286.27 0.00	\$2,023,308.59 \$350,000.00 \$0.00 \$1,539,347.75 \$0.00 \$250,500.00 \$1,926,119.70 \$6,089,276.04 \$12,435,183.86 \$13,780.42 \$1,606,145.09 \$0.00	0.00 0.00 0.00 2.97 0.00 0.00 2.97 0.00 0.00 0.00	\$0.00 \$0.00 \$3,100.00 \$0.00 \$0.00 \$0.00 \$3,100.00 \$0.00 \$0.00 \$0.00 \$0.00	9,557.82 4,940.76 10.00 2,676.03 65.00 10,265.71 3,937.58 <b>39,062.27</b> 7,692.27 0.00 0.00 67.94	29,340.34 6,413.06 10.00 5,549.31 65.00 11,435.71 7,930.82 <b>68,353.61</b> 28,183.44 417.81 2,286.27 67.94
Moosehorn Petit Manan Pond Island Rachel Carson Seal Island Sunkhaze Meadows Umbagog State Total Maryland Blackwater Chincoteague Eastern Neck FSA Interest MD Martin	(36)* 9 (16)*	0.00 0.00 0.00 0.00 0.00 0.00 0.00 0.00 0.00 0.00 0.00 0.00 0.00	\$0.00 \$0.00 \$0.00 \$0.00 \$0.00 \$0.00 \$0.00 \$0.00 \$0.00 \$0.00 \$0.00 \$0.00 \$0.00	0.00 0.00 0.00 0.00 0.00 0.00 0.00 0.0	\$0.00 \$0.00 \$0.00 \$0.00 \$0.00 \$0.00 \$0.00 \$0.00 \$0.00 \$0.00 \$0.00 \$0.00 \$0.00	0.00 19,782.52 1,472.30 0.00 2,870.31 0.00 1,170.00 3,993.24 29,288.37 20,491.19 417.81 2,286.27 0.00 1,853.57	\$2,023,308.59 \$350,000.00 \$0.00 \$1,539,347.75 \$0.00 \$250,500.00 \$1,926,119.70 \$6,089,276.04 \$12,435,183.86 \$13,780.42 \$1,606,145.09 \$0.00 \$61,027.00	0.00 0.00 0.00 2.97 0.00 0.00 2.97 0.00 0.00 0.00 0.00	\$0.00 \$0.00 \$3,100.00 \$0.00 \$0.00 \$0.00 \$3,100.00 \$0.00 \$0.00 \$0.00 \$0.00 \$0.00	9,557.82 4,940.76 10.00 2,676.03 65.00 10,265.71 3,937.58 <b>39,062.27</b> 7,692.27 0.00 0.00 67.94 2,569.86	29,340.34 6,413.06 10.00 5,549.3' 65.00 11,435.7' 7,930.82 <b>68,353.6</b> ' 28,183.44 417.8' 2,286.2' 67.94 4,423.43
Moosehorn Petit Manan Pond Island Rachel Carson Seal Island Sunkhaze Meadows Umbagog State Total Maryland Blackwater Chincoteague Eastern Neck FSA Interest MD Martin Patuxent	(36)* 9 (16)*	0.00 0.00 0.00 0.00 0.00 0.00 0.00 0.00 0.00 0.00 0.00 0.00 0.00 0.00	\$0.00 \$0.00 \$0.00 \$0.00 \$0.00 \$0.00 \$0.00 \$0.00 \$0.00 \$0.00 \$0.00 \$0.00 \$0.00	0.00 0.00 0.00 0.00 0.00 0.00 0.00 0.0	\$0.00 \$0.00 \$0.00 \$0.00 \$0.00 \$0.00 \$0.00 \$0.00 \$0.00 \$0.00 \$0.00 \$0.00 \$0.00 \$0.00	0.00 19,782.52 1,472.30 0.00 2,870.31 0.00 1,170.00 3,993.24 29,288.37 20,491.19 417.81 2,286.27 0.00 1,853.57 431.93	\$2,023,308.59 \$350,000.00 \$0.00 \$1,539,347.75 \$0.00 \$250,500.00 \$1,926,119.70 \$6,089,276.04 \$12,435,183.86 \$13,780.42 \$1,606,145.09 \$0.00 \$61,027.00 \$7,667.57	0.00 0.00 0.00 2.97 0.00 0.00 2.97 0.00 0.00 0.00 0.00 0.00	\$0.00 \$0.00 \$3,100.00 \$0.00 \$0.00 \$0.00 \$3,100.00 \$0.00 \$0.00 \$0.00 \$0.00 \$0.00 \$0.00	9,557.82 4,940.76 10.00 2,676.03 65.00 10,265.71 3,937.58 <b>39,062.27</b> 7,692.27 0.00 0.00 67.94 2,569.86 12,409.00	29,340.34 6,413.00 10.00 5,549.3' 65.00 11,435.7' 7,930.8; 68,353.6' 28,183.44 417.8' 2,286.2: 67.94 4,423.4' 12,840.9;
Moosehorn Petit Manan Pond Island Rachel Carson Seal Island Sunkhaze Meadows Umbagog State Total Maryland Blackwater Chincoteague Eastern Neck FSA Interest MD Martin Patuxent Susquehanna	(36)* 9 (16)* *** (16)	0.00 0.00 0.00 0.00 0.00 0.00 0.00 0.00 0.00 0.00 0.00 0.00 0.00 0.00	\$0.00 \$0.00 \$0.00 \$0.00 \$0.00 \$0.00 \$0.00 \$0.00 \$0.00 \$0.00 \$0.00 \$0.00 \$0.00 \$0.00	0.00 0.00 0.00 0.00 0.00 0.00 0.00 0.0	\$0.00 \$0.00 \$0.00 \$0.00 \$0.00 \$0.00 \$0.00 \$0.00 \$0.00 \$0.00 \$0.00 \$0.00 \$0.00 \$0.00 \$0.00	0.00 19,782.52 1,472.30 0.00 2,870.31 0.00 1,170.00 3,993.24 29,288.37 20,491.19 417.81 2,286.27 0.00 1,853.57 431.93 0.00	\$2,023,308.59 \$350,000.00 \$0.00 \$1,539,347.75 \$0.00 \$250,500.00 \$1,926,119.70 \$6,089,276.04 \$12,435,183.86 \$13,780.42 \$1,606,145.09 \$0.00 \$61,027.00 \$7,667.57 \$0.00	0.00 0.00 0.00 2.97 0.00 0.00 0.00 0.00 0.00 0.00 0.00 0	\$0.00 \$0.00 \$3,100.00 \$0.00 \$0.00 \$0.00 \$3,100.00 \$0.00 \$0.00 \$0.00 \$0.00 \$0.00 \$0.00 \$0.00	9,557.82 4,940.76 10.00 2,676.03 65.00 10,265.71 3,937.58 39,062.27 7,692.27 0.00 0.00 67.94 2,569.86 12,409.00 3.79	29,340.3 <sup>2</sup> 6,413.01 10.01 5,549.3 65.01 11,435.7 7,930.8: 68,353.6 28,183.44 417.8 2,286.2 67.9 4,423.4; 12,840.9; 3.7;
Moosehorn Petit Manan Pond Island Rachel Carson Seal Island Sunkhaze Meadows Umbagog State Total Maryland Blackwater Chincoteague Eastern Neck FSA Interest MD Martin Patuxent Susquehanna State Total	(36)* 9 (16)*	0.00 0.00 0.00 0.00 0.00 0.00 0.00 0.00 0.00 0.00 0.00 0.00 0.00 0.00	\$0.00 \$0.00 \$0.00 \$0.00 \$0.00 \$0.00 \$0.00 \$0.00 \$0.00 \$0.00 \$0.00 \$0.00 \$0.00	0.00 0.00 0.00 0.00 0.00 0.00 0.00 0.0	\$0.00 \$0.00 \$0.00 \$0.00 \$0.00 \$0.00 \$0.00 \$0.00 \$0.00 \$0.00 \$0.00 \$0.00 \$0.00 \$0.00	0.00 19,782.52 1,472.30 0.00 2,870.31 0.00 1,170.00 3,993.24 29,288.37 20,491.19 417.81 2,286.27 0.00 1,853.57 431.93	\$2,023,308.59 \$350,000.00 \$0.00 \$1,539,347.75 \$0.00 \$250,500.00 \$1,926,119.70 \$6,089,276.04 \$12,435,183.86 \$13,780.42 \$1,606,145.09 \$0.00 \$61,027.00 \$7,667.57	0.00 0.00 0.00 2.97 0.00 0.00 2.97 0.00 0.00 0.00 0.00 0.00	\$0.00 \$0.00 \$3,100.00 \$0.00 \$0.00 \$0.00 \$3,100.00 \$0.00 \$0.00 \$0.00 \$0.00 \$0.00 \$0.00	9,557.82 4,940.76 10.00 2,676.03 65.00 10,265.71 3,937.58 <b>39,062.27</b> 7,692.27 0.00 0.00 67.94 2,569.86 12,409.00	29,340.34 6,413.06 10.00 5,549.3' 65.00 11,435.7' 7,930.82 <b>68,353.6</b> ' 28,183.44 417.8' 2,286.2' 67.94
Moosehorn Petit Manan Pond Island Rachel Carson Seal Island Sunkhaze Meadows Umbagog State Total Maryland Blackwater Chincoteague Eastern Neck FSA Interest MD Martin Patuxent Susquehanna State Total Massachusetts	(36)* 9 (16)* *** (16)	0.00 0.00 0.00 0.00 0.00 0.00 0.00 0.00 0.00 0.00 0.00 0.00 0.00 0.00 0.00	\$0.00 \$0.00 \$0.00 \$0.00 \$0.00 \$0.00 \$0.00 \$0.00 \$0.00 \$0.00 \$0.00 \$0.00 \$0.00 \$0.00	0.00 0.00 0.00 0.00 0.00 0.00 0.00 0.0	\$0.00 \$0.00 \$0.00 \$0.00 \$0.00 \$0.00 \$0.00 \$0.00 \$0.00 \$0.00 \$0.00 \$0.00 \$0.00 \$0.00 \$0.00	0.00 19,782.52 1,472.30 0.00 2,870.31 0.00 1,170.00 3,993.24 29,288.37  20,491.19 417.81 2,286.27 0.00 1,853.57 431.93 0.00 25,480.77	\$2,023,308.59 \$350,000.00 \$0.00 \$1,539,347.75 \$0.00 \$250,500.00 \$1,926,119.70 \$6,089,276.04 \$12,435,183.86 \$13,780.42 \$1,606,145.09 \$0.00 \$61,027.00 \$7,667.57 \$0.00 \$14,123,803.94	0.00 0.00 0.00 2.97 0.00 0.00 0.00 0.00 0.00 0.00 0.00 0	\$0.00 \$0.00 \$3,100.00 \$0.00 \$0.00 \$0.00 \$3,100.00 \$0.00 \$0.00 \$0.00 \$0.00 \$0.00 \$0.00 \$0.00 \$0.00 \$0.00	9,557.82 4,940.76 10.00 2,676.03 65.00 10,265.71 3,937.58 39,062.27 7,692.27 0.00 0.00 67.94 2,569.86 12,409.00 3.79 22,742.86	29,340.34 6,413.01 10.01 5,549.3 65.01 11,435.7 7,930.8; <b>68,353.6</b> ; 28,183.44 417.8 2,286.2 67.9; 4,423.4; 12,840.9; 3,7; <b>48,223.6</b> ;
Moosehorn Petit Manan Pond Island Rachel Carson Seal Island Sunkhaze Meadows Umbagog State Total Maryland Blackwater Chincoteague Eastern Neck FSA Interest MD Martin Patuxent Susquehanna State Total Massachusetts Assabet River	(36)* 9 (16)* *** (16)	0.00 0.00 0.00 0.00 0.00 0.00 0.00 0.00 0.00 0.00 0.00 0.00 0.00 0.00	\$0.00 \$0.00 \$0.00 \$0.00 \$0.00 \$0.00 \$0.00 \$0.00 \$0.00 \$0.00 \$0.00 \$0.00 \$0.00 \$0.00	0.00 0.00 0.00 0.00 0.00 0.00 0.00 0.0	\$0.00 \$0.00 \$0.00 \$0.00 \$0.00 \$0.00 \$0.00 \$0.00 \$0.00 \$0.00 \$0.00 \$0.00 \$0.00 \$0.00 \$0.00 \$0.00	0.00 19,782.52 1,472.30 0.00 2,870.31 0.00 1,170.00 3,993.24 29,288.37  20,491.19 417.81 2,286.27 0.00 1,853.57 431.93 0.00 25,480.77	\$2,023,308.59 \$350,000.00 \$0.00 \$1,539,347.75 \$0.00 \$250,500.00 \$1,926,119.70 \$6,089,276.04 \$12,435,183.86 \$13,780.42 \$1,606,145.09 \$0.00 \$61,027.00 \$7,667.57 \$0.00 \$14,123,803.94	0.00 0.00 0.00 2.97 0.00 0.00 0.00 0.00 0.00 0.00 0.00 0	\$0.00 \$0.00 \$3,100.00 \$0.00 \$0.00 \$0.00 \$3,100.00 \$0.00 \$0.00 \$0.00 \$0.00 \$0.00 \$0.00 \$0.00 \$0.00 \$0.00	9,557.82 4,940.76 10.00 2,676.03 65.00 10,265.71 3,937.58 39,062.27 0.00 0.00 67.94 2,569.86 12,409.00 3.79 22,742.86	29,340.3 6,413.0 10.0 5,549.3 65.0 11,435.7 7,930.8 68,353.6 28,183.4 417.8 2,286.2 67.9 4,423.4 12,840.9 3.7 48,223.6
Moosehorn Petit Manan Pond Island Rachel Carson Seal Island Sunkhaze Meadows Umbagog State Total Maryland Blackwater Chincoteague Eastern Neck FSA Interest MD Martin Patuxent Susquehanna State Total Massachusetts Assabet River Great Meadows	(36)* 9 (16)* *** (16)	0.00 0.00 0.00 0.00 0.00 0.00 0.00 0.00 0.00 0.00 0.00 0.00 0.00 0.00 0.00	\$0.00 \$0.00 \$0.00 \$0.00 \$0.00 \$0.00 \$0.00 \$0.00 \$0.00 \$0.00 \$0.00 \$0.00 \$0.00 \$0.00 \$0.00	0.00 0.00 0.00 0.00 0.00 0.00 0.00 0.0	\$0.00 \$0.00 \$0.00 \$0.00 \$0.00 \$0.00 \$0.00 \$0.00 \$0.00 \$0.00 \$0.00 \$0.00 \$0.00 \$0.00 \$0.00 \$0.00 \$0.00	0.00 19,782.52 1,472.30 0.00 2,870.31 0.00 1,170.00 3,993.24 29,288.37  20,491.19 417.81 2,286.27 0.00 1,853.57 431.93 0.00 25,480.77	\$2,023,308.59 \$350,000.00 \$0.00 \$1,539,347.75 \$0.00 \$250,500.00 \$1,926,119.70 \$6,089,276.04 \$12,435,183.86 \$13,780.42 \$1,606,145.09 \$0.00 \$61,027.00 \$7,667.57 \$0.00 \$14,123,803.94	0.00 0.00 0.00 2.97 0.00 0.00 0.00 2.97 0.00 0.00 0.00 0.00 0.00 0.00 0.00 0	\$0.00 \$0.00 \$3,100.00 \$0.00 \$0.00 \$0.00 \$3,100.00 \$0.00 \$0.00 \$0.00 \$0.00 \$0.00 \$0.00 \$0.00 \$0.00 \$0.00	9,557.82 4,940.76 10.00 2,676.03 65.00 10,265.71 3,937.58 39,062.27  7,692.27 0.00 0.00 67.94 2,569.86 12,409.00 3.79 22,742.86  2,229.20 948.00	29,340.34 6,413.01 10.01 5,549.3 65.01 11,435.7 7,930.83 <b>68,353.6</b> 28,183.44 417.8 2,286.2 67.9 4,423.4 12,840.93 3.79 <b>48,223.6</b> 2,332.56 3,850.8
Moosehorn Petit Manan Pond Island Rachel Carson Seal Island Sunkhaze Meadows Umbagog State Total Maryland Blackwater Chincoteague Eastern Neck FSA Interest MD Martin Patuxent Susquehanna State Total Massachusetts Assabet River Great Meadows Monomoy	(36)* 9 (16)* *** (16)	0.00 0.00 0.00 0.00 0.00 0.00 0.00 0.0	\$0.00 \$0.00 \$0.00 \$0.00 \$0.00 \$0.00 \$0.00 \$0.00 \$0.00 \$0.00 \$0.00 \$0.00 \$0.00 \$0.00 \$0.00 \$0.00 \$0.00	0.00 0.00 0.00 0.00 0.00 0.00 0.00 0.0	\$0.00 \$0.00 \$0.00 \$0.00 \$0.00 \$0.00 \$0.00 \$0.00 \$0.00 \$0.00 \$0.00 \$0.00 \$0.00 \$0.00 \$0.00 \$0.00 \$0.00 \$0.00 \$0.00	0.00 19,782.52 1,472.30 0.00 2,870.31 0.00 1,170.00 3,993.24 29,288.37  20,491.19 417.81 2,286.27 0.00 1,853.57 431.93 0.00 25,480.77  103.38 2,902.81 7,435.46	\$2,023,308.59 \$350,000.00 \$0.00 \$1,539,347.75 \$0.00 \$250,500.00 \$1,926,119.70 \$6,089,276.04 \$12,435,183.86 \$13,780.42 \$1,606,145.09 \$0.00 \$61,027.00 \$7,667.57 \$0.00 \$14,123,803.94 \$125,273.00 \$2,209,918.90 \$18,339.00	0.00 0.00 0.00 2.97 0.00 0.00 0.00 0.00 0.00 0.00 0.00 0	\$0.00 \$0.00 \$3,100.00 \$0.00 \$0.00 \$0.00 \$3,100.00 \$0.00 \$0.00 \$0.00 \$0.00 \$0.00 \$0.00 \$0.00 \$0.00 \$0.00 \$0.00 \$0.00	9,557.82 4,940.76 10.00 2,676.03 65.00 10,265.71 3,937.58 39,062.27  7,692.27 0.00 0.00 67.94 2,569.86 12,409.00 3.79 22,742.86  2,229.20 948.00 168.54	29,340.34 6,413.01 10.01 5,549.3 65.01 11,435.7 7,930.8: 68,353.6 28,183.44 417.8 2,286.2 67.94 4,423.4; 12,840.9; 3.7; 48,223.6; 2,332.5; 3,850.8 7,604.04
Moosehorn Petit Manan Pond Island Rachel Carson Seal Island Sunkhaze Meadows Umbagog State Total Maryland Blackwater Chincoteague Eastern Neck FSA Interest MD Martin Patuxent Susquehanna State Total Massachusetts Assabet River Great Meadows Monomoy Nantucket	(36)* 9 (16)* *** (16)	0.00 0.00 0.00 0.00 0.00 0.00 0.00 0.0	\$0.00 \$0.00 \$0.00 \$0.00 \$0.00 \$0.00 \$0.00 \$0.00 \$0.00 \$0.00 \$0.00 \$0.00 \$0.00 \$0.00 \$0.00 \$0.00 \$0.00 \$0.00	0.00 0.00 0.00 0.00 0.00 0.00 0.00 0.0	\$0.00 \$0.00 \$0.00 \$0.00 \$0.00 \$0.00 \$0.00 \$0.00 \$0.00 \$0.00 \$0.00 \$0.00 \$0.00 \$0.00 \$0.00 \$0.00 \$0.00 \$0.00 \$0.00 \$0.00	0.00 19,782.52 1,472.30 0.00 2,870.31 0.00 1,170.00 3,993.24 29,288.37  20,491.19 417.81 2,286.27 0.00 1,853.57 431.93 0.00 25,480.77  103.38 2,902.81 7,435.46 0.00	\$2,023,308.59 \$350,000.00 \$0.00 \$1,539,347.75 \$0.00 \$250,500.00 \$1,926,119.70 \$6,089,276.04 \$12,435,183.86 \$13,780.42 \$1,606,145.09 \$0.00 \$61,027.00 \$7,667.57 \$0.00 \$14,123,803.94 \$125,273.00 \$2,209,918.90 \$18,339.00 \$0.00	0.00 0.00 0.00 0.00 0.00 0.00 0.00 0.0	\$0.00 \$0.00 \$3,100.00 \$0.00 \$0.00 \$0.00 \$3,100.00 \$0.00 \$0.00 \$0.00 \$0.00 \$0.00 \$0.00 \$0.00 \$0.00 \$0.00 \$0.00 \$0.00	9,557.82 4,940.76 10.00 2,676.03 65.00 10,265.71 3,937.58 39,062.27 7,692.27 0.00 0.00 67.94 2,569.86 12,409.00 3.79 22,742.86 2,229.20 948.00 168.54 24.00	29,340.34 6,413.01 10.01 5,549.3 65.01 11,435.7 7,930.83 <b>68,353.6</b> 28,183.44 417.8 2,286.2 67.94 4,423.43 12,840.93 3.79 <b>48,223.6</b> 2,332.56 3,850.8 7,604.00 24.00
Moosehorn Petit Manan Pond Island Rachel Carson Seal Island Sunkhaze Meadows Umbagog State Total Maryland Blackwater Chincoteague Eastern Neck FSA Interest MD Martin Patuxent Susquehanna State Total Massachusetts Assabet River Great Meadows Monomoy Nantucket Nomans Land Island	(36)* 9 (16)* *** (16)	0.00 0.00 0.00 0.00 0.00 0.00 0.00 0.0	\$0.00 \$0.00 \$0.00 \$0.00 \$0.00 \$0.00 \$0.00 \$0.00 \$0.00 \$0.00 \$0.00 \$0.00 \$0.00 \$0.00 \$0.00 \$0.00 \$0.00 \$0.00 \$0.00	0.00 0.00 0.00 0.00 0.00 0.00 0.00 0.0	\$0.00 \$0.00	0.00 19,782.52 1,472.30 0.00 2,870.31 0.00 1,170.00 3,993.24 29,288.37  20,491.19 417.81 2,286.27 0.00 1,853.57 431.93 0.00 25,480.77  103.38 2,902.81 7,435.46 0.00 0.00	\$2,023,308.59 \$350,000.00 \$0.00 \$1,539,347.75 \$0.00 \$250,500.00 \$1,926,119.70 \$6,089,276.04 \$12,435,183.86 \$13,780.42 \$1,606,145.09 \$0.00 \$61,027.00 \$7,667.57 \$0.00 \$14,123,803.94 \$125,273.00 \$2,209,918.90 \$18,339.00 \$0.00 \$0.00	0.00 0.00 0.00 0.00 0.00 0.00 0.00 0.0	\$0.00 \$0.00 \$3,100.00 \$0.00 \$0.00 \$0.00 \$3,100.00 \$0.00 \$0.00 \$0.00 \$0.00 \$0.00 \$0.00 \$0.00 \$0.00 \$0.00 \$0.00 \$0.00 \$0.00 \$0.00 \$0.00	9,557.82 4,940.76 10.00 2,676.03 65.00 10,265.71 3,937.58 39,062.27  7,692.27 0.00 0.00 67.94 2,569.86 12,409.00 3.79 22,742.86  2,229.20 948.00 168.54 24.00 628.00	29,340.34 6,413.00 10.00 5,549.3 65.00 11,435.7 7,930.8 68,353.6 28,183.40 417.8 2,286.2 67.94 4,423.4 12,840.9 3.79 48,223.6 2,332.5 3,850.8 7,604.00 628.00
Moosehorn Petit Manan Pond Island Rachel Carson Seal Island Sunkhaze Meadows Umbagog State Total Maryland Blackwater Chincoteague Eastern Neck FSA Interest MD Martin Patuxent Susquehanna State Total Massachusetts Assabet River Great Meadows Monomoy Nantucket	(36)* 9 (16)* *** (16)	0.00 0.00 0.00 0.00 0.00 0.00 0.00 0.0	\$0.00 \$0.00 \$0.00 \$0.00 \$0.00 \$0.00 \$0.00 \$0.00 \$0.00 \$0.00 \$0.00 \$0.00 \$0.00 \$0.00 \$0.00 \$0.00 \$0.00 \$0.00	0.00 0.00 0.00 0.00 0.00 0.00 0.00 0.0	\$0.00 \$0.00 \$0.00 \$0.00 \$0.00 \$0.00 \$0.00 \$0.00 \$0.00 \$0.00 \$0.00 \$0.00 \$0.00 \$0.00 \$0.00 \$0.00 \$0.00 \$0.00 \$0.00 \$0.00	0.00 19,782.52 1,472.30 0.00 2,870.31 0.00 1,170.00 3,993.24 29,288.37  20,491.19 417.81 2,286.27 0.00 1,853.57 431.93 0.00 25,480.77  103.38 2,902.81 7,435.46 0.00	\$2,023,308.59 \$350,000.00 \$0.00 \$1,539,347.75 \$0.00 \$250,500.00 \$1,926,119.70 \$6,089,276.04 \$12,435,183.86 \$13,780.42 \$1,606,145.09 \$0.00 \$61,027.00 \$7,667.57 \$0.00 \$14,123,803.94 \$125,273.00 \$2,209,918.90 \$18,339.00 \$0.00	0.00 0.00 0.00 0.00 0.00 0.00 0.00 0.0	\$0.00 \$0.00 \$3,100.00 \$0.00 \$0.00 \$0.00 \$3,100.00 \$0.00 \$0.00 \$0.00 \$0.00 \$0.00 \$0.00 \$0.00 \$0.00 \$0.00 \$0.00 \$0.00	9,557.82 4,940.76 10.00 2,676.03 65.00 10,265.71 3,937.58 39,062.27 7,692.27 0.00 0.00 67.94 2,569.86 12,409.00 3.79 22,742.86 2,229.20 948.00 168.54 24.00	29,340.34 6,413.01 10.01 5,549.3 65.01 11,435.7 7,930.83 <b>68,353.6</b> 28,183.44 417.8 2,286.2 67.94 4,423.43 12,840.93 3.79 <b>48,223.6</b> 2,332.56 3,850.8 7,604.00 24.00

Table 1. National Migratory Bird Refuges

		FIS	CAL YEAR MBC	F ACQUISI	TION		CUMULATIVE	TOTALS A	T END OF FISCA	L YEAR	
		Puro	chased	Easeme	nt or Lease		MBC			All Other	Total
State and Unit							chased	Easeme	nt or Lease Cost	Acres	Acres
	,	Acres	Cost	Acres	Cost	Acres	Cost		Cost		
Massachusetts (Continued	)	0.00	<b>#0.00</b>	0.00	<b>***</b>	2.22	<b>#0.00</b>	0.00	<b>#0.00</b>	00.00	20.00
Thacher Island	•	0.00	\$0.00	0.00	\$0.00	0.00	\$0.00	0.00	\$0.00	22.00	22.00
State Total	8	0.00	\$0.00	0.00	\$0.00	15,289.82	\$2,832,632.74	0.00	\$0.00	6,506.36	21,796.18
Michigan		4.04	<b>#0.00</b>	0.00	<b>***</b>	070.04	<b>#4.740.000.00</b>	0.00	<b>#0.00</b>	F F00 F0	F 700 4
Detroit River	***	-4.34	\$0.00	0.00	\$0.00	279.61	\$1,749,068.00	0.00	\$0.00	5,506.50	5,786.1
FSA Interest MI	^^^	0.00	\$0.00	0.00	\$0.00	0.00	\$0.00 \$0.00	0.00	\$0.00 \$0.00	5,220.70	5,220.70 744.39
Michigan Islands		0.00	\$0.00 \$0.00	0.00	\$0.00 \$0.00	0.00 44,201.80	\$127,726.66	0.00	\$0.00	744.39 51,062.86	95,264.66
Seney Shiawassee		0.00	\$0.00	0.00	\$0.00	8,376.46	\$1,401,015.67	0.00	\$0.00	1,357.96	9,734.4
State Total	4	- <b>4.34</b>	\$0.00	0.00	\$0.00 \$0.00	52,857.87	\$3,277,810.33	0.00	\$0.00	63,892.41	116,750.2
Minnesota	7	-4.54	\$0.00	0.00	φυ.υυ	32,037.07	\$3,277,010.33	0.00	<b>\$0.00</b>	03,032.41	110,730.20
		0.00	\$0.00	0.00	\$0.00	700.11	\$40,226.04	0.00	\$0.00	60,800.82	61,500.93
Agassiz Big Stone		0.00	\$0.00	0.00	\$0.00	0.00	\$40,228.04	0.00	\$0.00	11,585.42	11,585.4
FSA Interest MN	***	0.00	\$0.00	0.00	\$0.00	0.00	\$0.00	0.00	\$0.00	8,906.20	8,906.2
Glacial Ridge		2,692.14	\$1,175,000.00	0.00	\$0.00	16,722.61	\$4,175,000.00	0.00	\$0.00	5,754.58	22,477.19
Hamden Slough		0.00	\$0.00	0.00	\$0.00	3,136.45	\$1,832,872.00	73.40	\$0.00	0.00	3,209.8
Rice Lake		0.00	\$0.00	0.00	\$0.00	6,435.60	\$1,032,872.00	0.00	\$0.00	7,991.32	14,426.9
Rydell		0.00	\$0.00	0.00	\$0.00	0.00	\$0.00	0.00	\$0.00	2,070.00	2,070.00
Sherburne		0.00	\$0.00	0.00	\$0.00	29,516.90	\$3,273,341.05	0.00	\$0.00	120.94	29,637.84
Tamarac		0.00	\$0.00	0.00	\$0.00	35,151.38	\$612,159.93	0.00	\$0.00	46.58	35,197.96
State Total	8	2,692.14	\$1,175,000.00	0.00	\$0.00	91,663.05	\$10,130,928.79	73.40	\$0.00	97,275.86	189,012.31
Mississippi											
Coldwater River		0.00	\$0.00	0.00	\$0.00	2,694.10	\$2,198,450.00	0.00	\$0.00	94.26	2,788.36
Dahomey		0.00	\$0.00	0.00	\$0.00	0.00	\$0.00	260.00	\$63,180.00	8,906.80	9,166.80
FSA Interest MS	***	0.00	\$0.00	0.00	\$0.00	0.00	\$0.00	0.00	\$0.00	17,388.64	17,388.64
Hillside		0.00	\$0.00	0.00	\$0.00	291.43	\$164,500.00	0.00	\$0.00	15,407.37	15,698.80
Mathews Brake		0.00	\$0.00	0.00	\$0.00	2,406.07	\$1,691,446.00	0.00	\$0.00	8.64	2,414.71
Morgan Brake		0.00	\$0.00	0.00	\$0.00	7,241.28	\$4,517,482.20	0.00	\$0.00	222.49	7,463.77
Panther Swamp		0.00	\$0.00	0.00	\$0.00	32,243.96	\$20,453,483.00	640.00	\$244,710.00	7,765.06	40,649.02
Sam D. Hamilton Noxubee		0.00	\$0.00	0.00	\$0.00	1,427.14	\$145,413.05	0.00	\$0.00	45,827.46	47,254.60
St. Catherine Creek		0.00	\$0.00	0.00	\$0.00	24,429.29	\$12,925,167.00	502.10	\$164,799.92	160.00	25,091.39
Tallahatchie		0.00	\$0.00	0.00	\$0.00	2,324.14	\$1,361,000.00	0.00	\$0.00	2,074.67	4,398.81
Yazoo		0.00	\$0.00	0.00	\$0.00	12,940.43	\$2,659,743.78	0.00	\$32,760.00	2.21	12,942.64
State Total	10	0.00	\$0.00	0.00	\$0.00	85,997.84	\$46,116,685.03	1,402.10	\$505,449.92	97,857.60	185,257.54
Missouri											
Clarence Cannon		0.00	\$0.00	0.00	\$0.00	3,736.04	\$1,163,649.25	0.00	\$0.00	14.44	3,750.48
FSA Interest MO	***	0.00	\$0.00	0.00	\$0.00	0.00	\$0.00	0.00	\$0.00	6,343.75	6,343.7
Great River	(11)*	0.00	\$0.00	0.00	\$0.00	1,119.78	\$460,000.00	0.00	\$0.00	988.15	2,107.93
Middle Mississippi River	(11)*	0.00	\$0.00	0.00	\$0.00	0.00	\$0.00	0.00	\$0.00	1,704.17	1,704.17
Mingo		0.00	\$0.00	0.00	\$0.00	21,535.95	\$298,615.82	11.86	\$27.00	113.24	21,661.05
Squaw Creek		0.00	\$0.00	0.00	\$0.00	801.32	\$38,275.46	1.00	\$0.00	6,612.57	7,414.89
Swan Lake	/11\ <del>¥</del>	0.00	\$0.00	0.00	\$0.00	5,379.32	\$355,193.19	0.00	\$0.00	6,113.65	11,492.97
Two Rivers	(11)*	0.00	\$0.00 <b>\$0.00</b>	0.00	\$0.00	0.00 <b>32,572.41</b>	\$0.00 <b>\$2,315,733.72</b>	0.00	\$0.00 <b>\$27.00</b>	232.00	232.00
State Total	4	0.00	\$0.00	0.00	\$0.00	32,372.41	\$2,315,733.72	12.86	\$27.00	22,121.97	54,707.2
Montana Pontan Laka		0.00	<b>60.00</b>	0.00	<b>#0.00</b>	147.04	фE 04E 00	00.04	<b>#0.700.00</b>	10.050.00	10 450 4
Benton Lake	-	0.00	\$0.00	0.00	\$0.00	147.64	\$5,315.00	60.94	\$8,763.00	12,250.86	12,459.44
Black Coulee Bowdoin		0.00	\$0.00	0.00	\$0.00	0.00	\$0.00	0.00	\$0.00	1,308.88	1,308.88 15,551.97
Charles M. Russell			\$0.00 \$0.00		\$0.00 \$0.00	0.00	\$0.00 \$0.00	0.00	\$0.00 \$0.00	15,551.97	
Creedman Coulee		0.00	\$0.00	0.00	\$0.00	0.00	\$0.00	0.00	\$0.00	918,326.19 2,728.00	918,326.19 2,728.00
FSA Interest MT	***	0.00	\$0.00	0.00	\$0.00	0.00	\$0.00	0.00	\$0.00	2,728.00	2,728.00
Hailstone		0.00	\$0.00	0.00	\$0.00	0.00	\$0.00	0.00	\$0.00	920.00	920.00
Halfbreed Lake		0.00	\$0.00	0.00	\$1,878.66	3,279.02	\$291,000.00	640.00	\$35,328.86	399.22	4,318.2
Hewitt Lake		0.00	\$0.00	0.00	\$0.00	0.00	\$0.00	0.00	\$0.00	1,360.92	1,360.9
Lake Mason		0.00	\$0.00	0.00	\$0.00	4,100.45	\$0.00	0.00	\$0.00	12,714.07	16,814.5
Lake Thibadeau		0.00	\$0.00	0.00	\$0.00	0.00	\$0.00	0.00	\$0.00	3,868.48	3,868.4
Lamesteer		0.00	\$0.00	0.00	\$0.00	0.00	\$0.00	0.00	\$0.00	800.00	800.00
Lee Metcalf		0.00	\$0.00	0.00	\$0.00	2,696.29	\$799,680.00	0.00	\$0.00	103.23	2,799.5
Lost Trail		0.00	\$0.00	-30.00	\$0.00	4,693.20	\$1,728,205.00	1,029.04	\$4,128.49	3,182.87	8,905.11
Medicine Lake		0.00	\$0.00	0.00	\$0.00	2,513.26	\$25,460.00	0.00	\$0.00	29,020.45	31,533.71
Red Rock Lakes		75.00	\$377,000.00	0.00	\$11,085.00	3,615.28	\$4,544,191.00	3,106.32	\$57,397.90	78,050.87	84,772.47
HEU HOUR LUKES											

Table 1. National Migratory Bird Refuges

		FIS	CAL YEAR MBC	F ACQUISI	TION		CUMULATIV	E TOTALS A	T END OF FISCA	L YEAR	
		Puro	chased	Easeme	nt or Lease		MB			All Other	Total
State and Unit		Acres	Cost	Acres	Cost	Acres	hased Cost	Easemei	nt or Lease Cost	Acres	Acres
Montana (Continued)		Acres	Cust	ACIES	CUSI	Acres	Cusi		Cust		
UL Bend		0.00	\$0.00	0.00	\$0.00	9,688.19	\$577,280.00	0.00	\$0.00	46,401.37	56,089.56
War Horse		0.00	\$0.00	0.00	\$0.00	0.00	\$0.00	0.00	\$0.00	3,392.87	3,392.87
State Total	18	75.00	\$377,000.00	-30.00	\$12,963.66	32,302.14	\$8,872,776.00	4,836.30	\$105,618.25	1,132,445.37	1,169,583.81
Nebraska						-		-			
Crescent Lake		0.00	\$0.00	0.00	\$0.00	3,710.00	\$31,048.00	31.49	\$3,189.00	42,253.86	45,995.35
Desoto	(19)*	0.00	\$0.00	0.00	\$0.00	3,660.32	\$591,507.20	0.00	\$0.00	663.88	4,324.20
FSA Interest NE	***	0.00	\$0.00	0.00	\$0.00	0.00	\$0.00	0.00	\$0.00	3,070.18	3,070.18
Valentine		0.00	\$0.00	0.00	\$0.00	6,158.34	\$62,747.00	0.00	\$0.00	66,939.75	73,098.09
State Total	2	0.00	\$0.00	0.00	\$0.00	13,528.66	\$685,302.20	31.49	\$3,189.00	112,927.67	126,487.82
Nevada											
Anaho Island		0.00	\$0.00	0.00	\$0.00	0.00	\$0.00	0.00	\$0.00	247.73	247.73
Desert		0.00	\$0.00	0.00	\$0.00	320.00	\$5,600.00	0.00	\$0.00	1,614,993.49	1,615,313.49
Fallon		0.00	\$0.00	0.00	\$0.00	0.00	\$0.00	0.00	\$0.00	17,901.94	17,901.94
Pahranagat Puby Lako		0.00	\$0.00	0.00	\$0.00	3,915.60	\$500,000.00	0.75	\$0.00	1,466.39	5,382.74
Ruby Lake Sheldon	(4)	0.00	\$0.00 \$0.00	0.00	\$0.00 \$0.00	29,945.73 23,143.67	\$208,437.25 \$2,002.00	0.00	\$0.00 \$0.00	9,980.37 549,752.48	39,926.10 572,896.15
Stillwater	(4)	0.00	\$0.00	0.00	\$0.00	0.00	\$2,002.00	0.00	\$0.00	88,446.32	88,446.32
State Total	7	0.00	\$0.00	0.00	\$0.00 \$0.00	57,325.00	\$716,039.25	0.00	\$0.00	2,282,788.72	2,340,114.47
New Hampshire	,	3.00	40.00	3.00	Ψ0.00	37,020.00	÷7.10/300.20	0.73	ψ0.00	_,_5_, 50.12	_,- 10,117.71
Silvio O. Conte	(42)*	0.00	\$0.00	0.00	\$0.00	2,690.09	\$2,733,645.50	3.40	\$2,054.50	4,910.07	7,603.56
Umbagog	(37)	0.00	\$0.00	0.00	\$0.00	10,656.39	\$6,135,246.58	0.00	\$1.00	13,918.12	24,574.51
State Total	1	0.00	\$0.00	0.00	\$0.00	13,346.48	\$8,868,892.08	3.40	\$2,055.50	18,828.19	32,178.07
New Jersey											
Cape May		0.00	\$0.00	0.00	\$0.00	4,564.56	\$5,038,193.00	0.00	\$0.00	7,549.46	12,114.02
Edwin B. Forsythe		0.00	\$0.00	0.00	\$0.00	40,002.73	\$17,903,592.97	0.00	\$1,300.00	7,380.10	47,382.83
Great Swamp		0.00	\$0.00	0.00	\$0.00	2,808.67	\$3,577,691.05	0.00	\$0.00	4,964.45	7,773.12
Supawna Meadows		0.00	\$0.00	0.00	\$0.00	2,526.83	\$968,744.00	0.00	\$0.00	746.52	3,273.35
Wallkill River	(39)*	0.00	\$0.00	0.00	\$0.00	1,382.51	\$3,001,912.50	2.08	\$1.00	4,062.65	5,447.24
State Total	4	0.00	\$0.00	0.00	\$0.00	51,285.30	\$30,490,133.52	2.08	\$1,301.00	24,703.18	75,990.56
New Mexico											
Bitter Lake		0.00	\$0.00	0.00	\$0.00	10,753.66	\$52,304.00	0.00	\$0.00	13,854.98	24,608.64
Bosque del Apache		0.00	\$0.00	0.00	\$0.00	56,850.31	\$125,311.00	0.00	\$0.00	480.87	57,331.18
Las Vegas		0.00	\$0.00	0.00	\$0.00	8,672.08	\$2,121,150.00 \$423,370.79	0.00	\$0.00	0.00	8,672.08
Maxwell State Total	4	0.00 <b>0.00</b>	\$0.00 <b>\$0.00</b>	0.00 <b>0.00</b>	\$0.00 <b>\$0.00</b>	2,791.69 <b>79,067.74</b>	\$423,370.79 <b>\$2,722,135.79</b>	0.00 <b>0.00</b>	\$0.00 <b>\$0.00</b>	906.90 <b>15.242.75</b>	3,698.59 <b>94,310.49</b>
New York	7	0.00	\$0.00	0.00	φυ.υυ	73,007.74	φ2,722,133.73	0.00	\$0.00	13,242.73	34,310.43
Amagansett		0.00	\$0.00	0.00	\$0.00	0.00	\$0.00	0.00	\$0.00	35.84	35.84
Conscience Point		0.00	\$0.00	0.00	\$0.00	0.00	\$0.00	0.00	\$0.00	60.40	60.40
Elizabeth A. Morton		0.00	\$0.00	0.00	\$0.00	0.00	\$0.00	0.00	\$0.00	187.19	187.19
FSA Interest NY	×××	0.00	\$0.00	0.00	\$0.00	0.00	\$0.00	0.00	\$0.00	2,710.64	2,710.64
Iroquois		0.00	\$0.00	0.00	\$0.00	10,757.81	\$1,279,615.46	0.00	\$0.00	70.25	10,828.06
Montezuma		625.39	\$2,377,000.00	0.00	\$0.00	8,594.00	\$5,027,718.56	0.00	\$0.00	1,216.89	9,810.89
Oyster Bay		0.00	\$0.00	0.00	\$0.00	0.00	\$0.00	0.00	\$0.00	3,204.08	3,204.08
Seatuck		0.00	\$0.00	0.00	\$0.00	0.00	\$0.00	0.00	\$0.00	209.23	209.23
Shawangunk Grasslands		0.00	\$0.00	0.00	\$0.00	0.00	\$0.00	0.00	\$0.00	566.53	566.53
Target Rock		0.00	\$0.00	0.00	\$0.00	0.00	\$0.00	0.00	\$0.00	80.09	80.09
Wallkill River	(40)	0.00	\$0.00	0.00	\$0.00	0.00	\$0.00	0.00	\$0.00	307.69	307.69
Wertheim		0.00	\$0.00	0.00	\$0.00	188.70	\$193,217.80	0.00	\$0.00	2,499.09	2,687.79
State Total	11	625.39	\$2,377,000.00	0.00	\$0.00	19,540.51	\$6,500,551.82	0.00	\$0.00	11,147.92	30,688.43
North Carolina		0.00	00.00	0.00	<b>60.00</b>	10 400 77	<b>#200 171 01</b>	0.00	<b>#0.00</b>	1 007 55	14 400 00
Cedar Island Currituck		0.00	\$0.00 \$0.00	0.00	\$0.00 \$0.00	12,498.77 3,762.61	\$389,171.21 \$8,689,434.00	0.00	\$0.00 \$120,000.00	1,997.55 4,335.52	14,496.32 8,323.89
FSA Interest NC	***	0.00	\$0.00	0.00	\$0.00	0.00	\$8,689,434.00	225.76 0.00	\$120,000.00	7,336.58	8,323.89 7,336.58
Great Dismal Swamp	(16)	0.00	\$0.00	0.00	\$0.00	2,790.60	\$3,155,540.00	0.00	\$1.00	24,811.80	27,602.40
Mackay Island	(16)	0.00	\$0.00	0.00	\$0.00	6,370.24	\$1,172,606.95	0.00	\$0.00	1,015.56	7,385.80
Mattamuskeet	()	0.00	\$0.00	0.00	\$0.00	252.04	\$1,285.35	0.00	\$0.00	49,921.89	50,173.93
Pea Island		0.00	\$0.00	0.00	\$0.00	5,787.97	\$40,401.86	0.00	\$0.00	46.40	5,834.37
Pee Dee		0.00	\$0.00	0.00	\$0.00	8,438.19	\$2,561,694.76	0.75	\$157.00	27.66	8,466.60
Pocosin Lakes		0.00	\$0.00	0.00	\$0.00	12,350.35	\$1,682,157.99	0.00	\$0.00	97,756.29	110,106.64
Roanoke River		0.00	\$0.00	0.00	\$0.00	15,692.43	\$8,338,258.00	0.00	\$0.00	4,870.00	20,562.43

Table 1. National Migratory Bird Refuges

		FIS	CAL YEAR MBC	F ACQUISITI	ON		CUMULATIVI		T END OF FISCA	L YEAR	
		Purc	hased	Easement	or Lease	Purc	hased		nt or Lease	All Other	Total
State and Unit		Acres	Cost	Acres	Cost	Acres	Cost		Cost	Acres	Acres
North Carolina (Continued)											
Swanguarter		0.00	\$0.00	0.00	\$0.00	15,492.76	\$60,920.93	0.00	\$0.00	918.33	16,411.09
State Total	10	0.00	\$0.00	0.00	\$0.00	83,435.96	\$26,091,471.05	226.51	\$120,158.00	193,037.58	276,700.05
North Dakota											
Appert Lake		0.00	\$0.00	0.00	\$0.00	0.00	\$0.00	0.00	\$0.00	907.75	907.75
Ardoch		0.00	\$0.00	0.00	\$0.00	288.13	\$2,739.00	0.00	\$0.00	2,408.00	2,696.13
Arrowwood		0.00	\$0.00	0.00	\$0.00	2,097.51	\$46,906.58	0.00	\$0.00	13,845.35	15,942.86
Audubon		0.00	\$0.00	0.00	\$0.00	0.00	\$0.00	0.00	\$0.00	14,739.19	14,739.19
Bone Hill		0.00	\$0.00	0.00	\$0.00	0.00	\$0.00	0.00	\$0.00	640.00	640.00
Brumba		0.00	\$0.00	0.00	\$0.00	0.00	\$0.00	0.00	\$0.00	1,977.48	1,977.48
Buffalo Lake		0.00	\$0.00	0.00	\$0.00	0.00	\$0.00	0.00	\$0.00	1,563.72	1,563.72
Camp Lake		0.00	\$0.00	0.00	\$0.00	0.00	\$0.00	0.00	\$0.00	584.70	584.70
Canfield Lake		0.00	\$0.00	0.00	\$0.00	3.10	\$100.00	0.00	\$0.00	310.13	313.23
Chase Lake		0.00	\$0.00	0.00	\$0.00	4,449.47	\$25,611.00	0.00	\$0.00	0.00	4,449.47
Cottonwood Lake		0.00	\$0.00	0.00	\$0.00	0.00	\$0.00	0.00	\$0.00	1,013.47	1,013.47
Dakota Grassland		0.00	\$0.00	0.00	\$0.00	0.00	\$0.00	0.00	\$0.00	10,906.25	10,906.25
Dakota Lake		0.00	\$0.00	0.00	\$0.00	0.00	\$0.00	0.00	\$0.00	2,799.78	2,799.78
Des Lacs		0.00	\$0.00	0.00	\$0.00	631.63	\$6,893.60	2.70	\$0.00	18,912.81	19,547.14
Florence Lake	***	0.00	\$0.00	0.00	\$0.00	1,468.40	\$31,485.00	0.00	\$0.00	419.80	1,888.20
FSA Interest ND	***	0.00	\$0.00	0.00	\$0.00	0.00	\$0.00	0.00	\$0.00	4,770.20	4,770.20
Half-Way Lake		0.00	\$0.00	0.00	\$0.00	0.00	\$0.00	160.00	\$0.00	0.00	160.00
Hiddenwood		0.00	\$0.00	0.00	\$0.00	0.00	\$0.00	568.35	\$0.00	0.00	568.35
Hobart Lake Hutchinson Lake		0.00	\$0.00 \$0.00	0.00	\$0.00 \$0.00	236.49 0.00	\$5,165.00 \$0.00	0.00	\$0.00 \$0.00	1,840.61 478.90	2,077.10 478.90
J. Clark Salyer		0.00	\$0.00	0.00	\$0.00	21,649.95	\$306,352.60	50.52	\$0.00	37,675.93	59,376.40
Johnson Lake		0.00	\$0.00	0.00	\$0.00	0.00	\$0.00	0.00	\$0.00	2,007.91	2,007.91
Kellys Slough		0.00	\$0.00	0.00	\$0.00	0.00	\$0.00	0.00	\$0.00	1,269.50	1,269.50
Lake Alice		0.00	\$0.00	0.00	\$0.00	8,027.86	\$2,067,184.00	8.00	\$0.00	4,059.68	12,095.54
Lake George		0.00	\$0.00	0.00	\$0.00	0.00	\$0.00	0.00	\$0.00	3,118.81	3,118.81
Lake Ilo		0.00	\$0.00	0.00	\$0.00	3,178.30	\$78,582.98	0.00	\$0.00	854.82	4,033.12
Lake Nettie		0.00	\$0.00	0.00	\$0.00	2,420.60	\$148,245.00	0.00	\$0.00	634.30	3,054.90
Lake Otis		0.00	\$0.00	0.00	\$0.00	0.00	\$0.00	0.00	\$0.00	320.00	320.00
Lake Patricia		0.00	\$0.00	0.00	\$0.00	0.00	\$0.00	0.00	\$0.00	800.23	800.23
Lake Zahl		0.00	\$0.00	0.00	\$0.00	3,178.98	\$53,275.00	0.00	\$0.00	644.21	3,823.19
Lambs Lake		0.00	\$0.00	0.00	\$0.00	0.00	\$0.00	0.00	\$0.00	1,206.67	1,206.67
Little Goose		0.00	\$0.00	0.00	\$0.00	0.00	\$0.00	0.00	\$0.00	288.41	288.41
Long Lake		0.00	\$0.00	0.00	\$0.00	12,578.82	\$77,180.00	217.35	\$10.00	9,702.33	22,498.50
Lords Lake		0.00	\$0.00	0.00	\$0.00	0.00	\$0.00	0.00	\$0.00	1,915.29	1,915.29
Lost Lake		0.00	\$0.00	0.00	\$0.00	0.00	\$0.00	0.00	\$0.00	960.21	960.21
Lostwood		0.00	\$0.00	0.00	\$0.00	3,148.01	\$24,553.00	0.00	\$0.00	24,440.57	27,588.58
Maple River		0.00	\$0.00	0.00	\$0.00	0.00	\$0.00	0.00	\$0.00	712.00	712.00
McLean		0.00	\$0.00	0.00	\$0.00	344.00	\$12,516.00	0.00	\$0.00	416.00	760.00
Pleasant Lake		0.00	\$0.00	0.00	\$0.00	0.00	\$0.00	0.00	\$0.00	897.80	897.80
Pretty Rock		0.00	\$0.00	0.00	\$0.00	0.00	\$0.00	0.00	\$0.00	800.00	800.00
Rabb Lake		0.00	\$0.00	0.00	\$0.00	0.00	\$0.00	0.00	\$0.00	260.80	260.80
Rock Lake		0.00	\$0.00	0.00	\$0.00	0.00	\$0.00	0.00	\$0.00	5,665.96	5,665.96
Rose Lake		0.00	\$0.00	0.00	\$0.00	0.00	\$0.00	0.00	\$0.00	836.30	836.30
School Section Lake Shell Lake		0.00	\$0.00 \$0.00	0.00	\$0.00 \$0.00	0.00 710.20	\$0.00	0.00	\$0.00 \$0.00	297.30 1,124.90	297.30 1,835.10
Sheyenne Lake		0.00	\$0.00	0.00	\$0.00	0.00	\$17,902.00 \$0.00	0.00	\$0.00	797.30	797.30
Sibley Lake		0.00	\$0.00	0.00	\$0.00	0.00	\$0.00	0.00	\$0.00	1,077.40	1,077.40
Silver Lake		0.00	\$0.00	0.00	\$0.00	0.00	\$0.00	0.00	\$0.00	3,347.64	3,347.64
Slade		0.00	\$0.00	0.00	\$0.00	0.00	\$0.00	0.00	\$0.00	3,000.20	3,000.20
Snyder Lake		0.00	\$0.00	0.00	\$0.00	0.00	\$0.00	0.00	\$0.00	1,550.18	1,550.18
Springwater		0.00	\$0.00	0.00	\$0.00	0.00	\$0.00	0.00	\$0.00	640.00	640.00
Stewart Lake		0.00	\$0.00	0.00	\$0.00	0.00	\$0.00	0.00	\$0.00	2,230.40	2,230.40
Stoney Slough		0.00	\$0.00	0.00	\$0.00	0.00	\$0.00	0.00	\$0.00	880.00	880.00
Storm Lake		0.00	\$0.00	0.00	\$0.00	0.00	\$0.00	0.00	\$0.00	685.90	685.90
Stump Lake		0.00	\$0.00	0.00	\$0.00	0.00	\$0.00	0.00	\$0.00	27.39	27.39
Sunburst Lake		0.00	\$0.00	0.00	\$0.00	0.00	\$0.00	0.00	\$0.00	327.51	327.51
Tewaukon		0.00	\$0.00	0.00	\$0.00	6,790.23	\$460,122.00	0.00	\$0.00	1,573.39	8,363.62
		0.00	\$0.00	0.00	\$0.00	0.00	\$0.00	0.00	\$0.00	440.00	440.00

Table 1. National Migratory Bird Refuges

		FISC	AL YEAR MBC	F ACQUISI	TION		CUMULATIV	E TOTALS AT	TEND OF FISCA	L YEAR	
		Purc	hased	Easeme	nt or Lease	D	MB			All Other	Total
State and Unit		Acres	Cost	Acres	Cost	Acres	hased Cost	Easemen	nt or Lease Cost	Acres	Acres
North Dakota (Continued)		710100	0001	710100	0001	710100	0001		0001		
Upper Souris		0.00	\$0.00	0.00	\$0.00	2,939.17	\$41,220.00	3.76	\$0.00	29,359.32	32,302.25
White Lake		0.00	\$0.00	0.00	\$0.00	1,040.00	\$28,800.00	0.00	\$0.00	0.00	1,040.00
Wild Rice Lake		0.00	\$0.00	0.00	\$0.00	0.00	\$0.00	0.00	\$0.00	778.80	778.80
Willow Lake		0.00	\$0.00	0.00	\$0.00	0.00	\$0.00	0.00	\$0.00	2,620.38	2,620.38
Wintering River		0.00	\$0.00	0.00	\$0.00	0.00	\$0.00	0.00	\$0.00	239.26	239.26
Wood Lake		0.00	\$0.00	0.00	\$0.00	0.00	\$0.00	0.00	\$0.00	280.00	280.00
State Total	63	0.00	\$0.00	0.00	\$0.00	75,180.85	\$3,434,832.76	1,010.68	\$10.00	228,883.14	305,074.67
Ohio	-	0.00	<del>\$0.00</del>	0.00	\$0.00	70,100.00	ÇO, 10 1/00Z.11 0	1,010.00	410.00	220,000.11	000,07 1.07
Cedar Point		0.00	\$0.00	0.00	\$0.00	0.00	\$0.00	0.00	\$0.00	2,449.77	2,449.77
FSA Interest OH	***	0.00	\$0.00	0.00	\$0.00	0.00	\$0.00	0.00	\$0.00	5.00	5.00
Ottawa		0.00	\$0.00	0.00	\$0.00	5,172.11	\$2,572,893.55	590.80	\$2.00	1,013.22	6,776.13
West Sister Island		0.00	\$0.00	0.00	\$0.00	0.00	\$0.00	0.00	\$0.00	80.13	80.13
State Total	3	0.00	\$0.00	0.00	\$0.00	5,172.11	\$2,572,893.55	590.80	\$2.00	3,548.12	9,311.03
Oklahoma		0.00	ψ0.00	0.00	ψ0.00	3,172.11	QE,072,030.33	330.00	Ψ2.00	0,040.12	3,011.00
Deep Fork		0.00	\$0.00	0.00	\$0.00	1,571.50	\$421,000.00	0.00	\$0.00	8,176.78	9,748.28
Little River		0.00	\$0.00	0.00	\$0.00	1,571.50	\$9,881,540.94	0.00	\$0.00	1,397.88	9,748.28
Optima		0.00	\$0.00	0.00	\$0.00	0.00	\$9,881,540.94	0.00	\$0.00	4,332.81	4,332.81
Salt Plains		0.00	\$0.00	0.00	\$0.00	1,117.39	\$50,837.00	0.00	\$0.00	31,079.92	32,197.31
Sequoyah		0.00	\$0.00	0.00	\$0.00	0.00	\$0.00	0.00	\$0.00	20,800.00	20,800.00
Tishomingo		0.00	\$0.00	0.00	\$0.00	0.00	\$0.00	0.00	\$0.00	16,464.18	16,464.18
Washita		0.00	\$0.00	0.00	\$0.00	0.00	\$0.00	0.00	\$1.00	8,075.37	8,075.37
State Total	7	0.00	\$0.00	0.00	\$0.00	14,951.05	\$10,353,377.94	0.00	\$1.00	90,326.94	105,277.99
	,	0.00	\$0.00	0.00	ψ0.00	14,331.03	\$10,030,077.37	0.00	\$1.00	30,320.34	103,277.33
Oregon		0.00	¢0.00	0.00	<b>#0.00</b>	2 700 22	\$000 C00 00	0.00	<b>#0.00</b>	0.00	2 700 22
Ankeny Baskett Slough		0.00	\$0.00 \$0.00	0.00	\$0.00 \$0.00	2,796.33 2,492.33	\$893,600.00 \$941,985.00	0.00	\$0.00 \$0.00	0.00	2,796.33 2,492.33
•		0.00		0.00		-					138.51
Cape Meares Cold Springs		0.00	\$0.00 \$0.00	0.00	\$0.00	0.00 386.88	\$0.00 \$2,760.00	0.00	\$0.00 \$0.00	138.51	
	(21)*	0.00	\$0.00	0.00	\$0.00		\$2,760.00	0.00	\$0.00	2,729.95	3,116.83 220.57
Deer Flat FSA Interest OR	(ZI)***	0.00	\$0.00	0.00	\$0.00	0.00	\$0.00	0.00	\$0.00	220.57 1,562.56	1,562.56
Hart Mountain		0.00		0.00	\$0.00	54,837.26	·	0.00	\$0.00	-	
Klamath Marsh		0.00	\$0.00 \$0.00	0.00	\$0.00 \$0.00	18,288.86	\$216,114.58 \$2,070,694.00	0.00	\$0.00	216,129.67 22,756.32	270,966.93 41,045.18
Lewis And Clark		0.00	\$0.00	0.00	\$0.00	2,850.63	\$469,250.00	0.00	\$0.00	9,316.22	12,166.85
Lower Klamath	(2)*	0.00	\$0.00	0.00	\$0.00	0.00	\$0.00	0.00	\$0.00	6,618.13	6,618.13
Malheur	(2)	0.00	\$0.00	0.00	\$0.00	47,953.58	\$2,461,939.35	0.00	\$0.00	139,173.36	187,126.94
McNary	*	0.00	\$0.00	0.00	\$0.00	0.00	\$0.00	0.00	\$0.00	1,185.10	1,185.10
Nestucca Bay		0.00	\$0.00	0.00	\$0.00	20.81	\$105,000.00	0.00	\$0.00	1,171.69	1,192.50
Oregon Islands		0.00	\$0.00	0.00	\$0.00	0.00	\$0.00	0.00	\$0.00	748.55	748.55
Sheldon	(15)*	0.00	\$0.00	0.00	\$0.00	627.48	\$4,079.00	0.00	\$0.00	0.00	627.48
Tualatin River	(13)	23.59	\$82,500.00	0.00	\$0.00	504.40	\$2,754,296.00	0.80	\$4,375.00	1,822.78	2,327.98
Umatilla	(26)	0.00	\$0.00	0.00	\$0.00	0.00	\$2,734,230.00	0.00	\$0.00	8,907.37	8,907.37
Upper Klamath	(20)	0.00	\$0.00	0.00	\$0.00	4,146.10	\$123,476.00	0.00	\$0.00	18,951.58	23,097.68
William L. Finley		0.00	\$0.00	0.00	\$0.00	5,697.06	\$2,600,006.00	8.94	\$6,797.00	0.00	5,706.00
State Total	14	23.59	\$82,500.00	0.00	\$0.00 \$0.00	140,601.72	\$12,643,199.93	9.74	\$11,172.00	431,432.36	5,700.00 572,043.82
Pennsylvania	17	20.00	₩₩.000.00	0.00	φυ.υυ	. 10,001.12	Ç.2,070,133.33	3.77	¥11,172.00	101,702.00	U, 2,UTU.UZ
Erie		0.00	\$0.00	0.00	\$0.00	7,962.81	\$911,480.12	0.00	\$0.00	837.42	8,800.23
John Heinz		0.00	\$0.00	0.00	\$0.00	80.33	\$20,966.00	0.00	\$0.00	912.84	993.17
State Total	2	0.00	\$0.00	0.00	\$0.00 <b>\$0.00</b>	8,043.14	\$932,446.12	0.00	\$0.00 \$0.00	1,750.26	9,793.40
Rhode Island		0.00	ψ <b>υ.υ</b> υ	0.00	φυ.υυ	U,U+J. 14	ψ332, <del>14</del> 0.12	0.00	<b>\$0.00</b>	1,130.20	3,133.40
		0.00	¢0.00	0.00	<b>ድ</b> ስ በር	0.00	<b>ቀ</b> በ በበ	0.00	<b>\$0.00</b>	122.72	100 70
Block Island John H. Chafee		0.00	\$0.00 \$0.00	0.00	\$0.00 \$0.00	0.00	\$0.00 \$0.00	0.00	\$0.00 \$0.00	132.72	132.72
		0.00	\$0.00	0.00	\$0.00		\$0.00	0.00	\$0.00	550.42	550.42 868.40
Ninigret Sachuest Point		0.00	\$0.00	0.00	\$0.00	0.00	\$0.00		\$0.00	868.40	
Trustom Pond		0.00	\$0.00	0.00	\$0.00	0.00	\$0.00	0.00	\$0.00	241.90 777.30	241.90 777.30
State Total	5	0.00	\$0.00	0.00	\$0.00 <b>\$0.00</b>	0.00	\$0.00	0.00	\$0.00 <b>\$0.00</b>	2,570.74	<b>2,570.74</b>
South Carolina	ð	0.00	φU.UU	0.00	<b>\$U.U</b> U	0.00	\$0.00	0.00	\$0.00	2,370.74	2,370.74
		2.22	<b>***</b>	2.22	00.00	00.004.00	017.010.10	2.22	40.65	44.000.47	00.040.10
Cape Romain		0.00	\$0.00	0.00	\$0.00	22,204.29	\$17,218.18	0.00	\$0.00	44,039.17	66,243.46
Carolina Sandhills	***	0.00	\$0.00	0.00	\$0.00	580.20	\$38,352.75	0.00	\$0.00	45,346.09	45,926.29
EOA L		n nn l	\$0.00	0.00	\$0.00	0.00	\$0.00	0.00	\$0.00	1,783.13	1,783.13
FSA Interest SC											
FSA Interest SC Pinckney Island Santee		0.00	\$0.00 \$0.00	0.00	\$0.00 \$0.00	0.00 4,322.43	\$0.00 \$0.00 \$549,953.57	0.00	\$0.00 \$0.00	4,052.70 8,193.98	4,052.70 12,516.41

Table 1. National Migratory Bird Refuges

	-	FIS	CAL YEAR MBC	F ACQUISIT	TION				T END OF FISCA	L YEAR	
		Puro	chased	Easemer	nt or Lease	D	MBC			All Other	Total
State and Unit		Acres	Cost	Acres	Cost	Puro Acres	chased Cost	Laseme	nt or Lease Cost	Acres	Acres
		ALIES	CUST	Acies	Cust	ACIES	Cust		Cust		
South Carolina (Continued)		0.00	ф0.00	0.00	00.00	0.00	<b>#0.00</b>	0.00	Φ0.00	100.00	100.0
Tybee		0.00	\$0.00	0.00	\$0.00	0.00	\$0.00	0.00	\$0.00 \$0.00	100.00	100.00
Waccamaw State Tetal	-	0.00	\$0.00	0.00	\$0.00	1,292.41	\$1,400,000.00	0.00		25,795.96	27,088.3
State Total	6	0.00	\$0.00	0.00	\$0.00	36,390.73	\$3,559,967.80	0.00	\$0.00	136,337.35	172,728.0
South Dakota							*		*		
Bear Butte		0.00	\$0.00	0.00	\$0.00	0.00	\$0.00	0.00	\$0.00	374.20	374.20
FSA Interest SD	***	0.00	\$0.00	0.00	\$0.00	0.00	\$0.00	0.00	\$0.00	151.00	151.00
Lacreek		0.00	\$0.00	0.00	\$0.00	9,379.75	\$768,491.00	80.00	\$35,933.00	7,395.58	16,855.3
Lake Andes		0.00	\$0.00	0.00	\$0.00	617.64	\$92,322.00	0.00	\$0.00	5,021.79	5,639.43
Sand Lake		0.00	\$0.00	0.00	\$0.00	3,917.39	\$90,622.00	0.00	\$0.00	17,902.80	21,820.1
Waubay		0.00	\$0.00	0.00	\$0.00	683.77	\$23,838.00	90.53	\$0.00	3,965.92	4,740.2
State Total	5	0.00	\$0.00	0.00	\$0.00	14,598.55	\$975,273.00	170.53	\$35,933.00	34,811.29	49,580.3
Tennessee											
Chickasaw		2.98	\$55,000.00	0.00	\$0.00	15,637.96	\$18,331,568.72	0.00	\$0.00	10,880.95	26,518.9
Cross Creeks		0.00	\$0.00	0.00	\$0.00	87.64	\$26,200.00	0.00	\$0.00	8,773.85	8,861.49
FSA Interest TN	***	0.00	\$0.00	0.00	\$0.00	0.00	\$0.00	0.00	\$0.00	685.40	685.40
Hatchie		0.00	\$0.00	0.00	\$0.00	11,220.73	\$1,862,329.25	0.00	\$0.00	335.37	11,556.10
Lake Isom		0.00	\$0.00	0.00	\$0.00	344.65	\$27,290.72	0.00	\$0.00	1,513.73	1,858.38
Lower Hatchie		0.00	\$0.00	0.00	\$0.00	8,889.46	\$12,854,392.00	0.00	\$0.00	4,875.44	13,764.90
Reelfoot	(22)*	0.00	\$0.00	0.00	\$0.00	496.53	\$109,531.78	0.00	\$0.00	7,914.17	8,410.70
Tennessee		0.00	\$0.00	0.00	\$0.00	430.45	\$72,151.10	0.00	\$0.00	50,929.01	51,359.46
State Total	6	2.98	\$55,000.00	0.00	\$0.00	37,107.42	\$33,283,463.57	0.00	\$0.00	85,907.92	123,015.34
Texas											
Anahuac		0.00	\$0.00	0.00	\$0.00	29,967.70	\$12,452,064.20	63.09	\$0.00	4,369.18	34,399.97
Aransas		0.00	\$0.00	0.00	\$0.00	49,235.68	\$1,833,531.80	0.00	\$0.00	65,421.37	114,657.05
Big Boggy		0.00	\$0.00	0.00	\$0.00	4,113.41	\$2,374,594.19	258.23	\$58,112.00	154.53	4,526.17
Brazoria		0.00	\$0.00	0.00	\$0.00	42,641.23	\$13,822,482.26	0.00	\$0.00	1,772.65	44,413.88
Buffalo Lake		0.00	\$0.00	0.00	\$0.00	0.00	\$0.00	0.00	\$0.00	7,664.16	7,664.16
FSA Interest TX	***	0.00	\$0.00	0.00	\$0.00	0.00	\$0.00	0.00	\$0.00	2,776.21	2,776.21
Hagerman		0.00	\$0.00	0.00	\$0.00	0.00	\$0.00	0.00	\$0.00	11,319.84	11,319.84
Laguna Atascosa		0.00	\$0.00	0.00	\$0.00	77,309.93	\$12,475,079.19	0.00	\$0.00	12,477.49	89,787.42
Little Sandy		0.00	\$0.00	0.00	\$0.00	0.00	\$0.00	3,802.00	\$0.00	0.00	3,802.00
Lower Rio Grande Valley		0.00	\$0.00	0.00	\$0.00	0.00	\$0.00	0.00	\$0.00	92,062.81	92,062.81
McFaddin		0.00	\$0.00	0.00	\$0.00	51,112.55	\$10,956,489.20	7,748.88	\$1,394,170.00	0.00	58,861.43
Moody		0.00	\$0.00	0.00	\$0.00	0.00	\$0.00	3,516.87	\$0.00	0.00	3,516.87
Muleshoe		0.00	\$0.00	0.00	\$0.00	2,154.80	\$25,740.00	0.00	\$0.00	4,294.30	6,449.10
San Bernard		1,653.42	\$2,961,700.00	0.00	\$0.00	44,383.53	\$31,579,215.07	2.32	\$1.00	15,028.00	59,413.85
Santa Ana		0.00	\$0.00	0.00	\$0.00	1,980.50	\$23,766.00	0.00	\$0.00	107.00	2,087.50
Texas Point		0.00	\$0.00	0.00	\$0.00	8,952.02	\$1,719,000.00	0.00	\$0.00	0.00	8,952.02
Trinity River		226.65	\$195,854.00	2.58	\$2,246.00	15,349.58	\$12,523,256.99	2.58	\$2,246.00	9,868.10	25,220.26
State Total	16	1,880.07	\$3,157,554.00	2.58	\$2,246.00 \$2,246.00	327,200.93	\$99,785,218.90	15,393.97	\$1,454,529.00	227,315.64	569,910.54
Utah		1,000.07	ψο,137,334.00	2.00	ΨΣ,Σ-10.00	027,200.30	\$35,765,E16.56	10,000.07	ψ1,+3+,3£3.00	227,013.04	303,310.3
Bear River		0.00	\$0.00	0.00	\$0.00	27,676.83	\$8,095,049.47	45.76	\$740.00	48,617.12	76,339.71
Fish Springs		0.00	\$0.00	0.00	\$0.00	3,774.82	\$93,325.00	0.00	\$740.00	14,217.42	17,992.24
FSA Interest UT	***	0.00	\$0.00	0.00	\$0.00	0.00	\$93,325.00	0.00	\$0.00	442.52	442.52
		0.00	\$0.00	0.00			\$461,084.25	1,484.46	\$492,923.15	3,116.90	9,616.34
Ouray State Total	3	0.00		0.00	\$8,870.00 <b>\$8,870.00</b>	5,014.98		-	\$492,923.15 \$493,736.15		
	3	0.00	\$0.00	0.00	\$0,070.00	36,466.63	\$8,649,458.72	1,530.22	\$493,730.13	66,393.96	104,390.81
Vermont	***	0.00	00.00	0.00	00.00	0.00	ф0.00	0.00	<b>#0.00</b>	71.00	71.0
FSA Interest VT	***	0.00	\$0.00	0.00	\$0.00	0.00	\$0.00	0.00	\$0.00	71.00	71.00
Missisquoi	(40)	0.00	\$0.00	0.00	\$0.00	6,324.65	\$582,134.27	0.00	\$0.00	905.04	7,229.69
Silvio O. Conte	(43)	0.00	\$0.00	0.00	\$0.00	17,189.21	\$4,337,574.00	0.00	\$0.00	9,618.25	26,807.46
State Total	2	0.00	\$0.00	0.00	\$0.00	23,513.86	\$4,919,708.27	0.00	\$0.00	10,594.29	34,108.15
Virginia											
Back Bay		0.00	\$0.00	0.00	\$0.00	7,482.09	\$5,160,662.00	0.00	\$0.00	1,693.62	9,175.71
Chincoteague	(23)	0.00	\$0.00	0.00	\$0.00	9,513.02	\$635,403.91	0.00	\$0.00	4,101.66	13,614.68
Eastern Shore Of Virginia		0.00	\$0.00	0.00	\$0.00	522.50	\$1,844,370.00	0.00	\$0.00	920.03	1,442.53
Fisherman Island		0.00	\$0.00	0.00	\$0.00	825.00	\$1,600,000.00	0.00	\$0.00	1,071.30	1,896.30
FSA Interest VA	***	0.00	\$0.00	0.00	\$0.00	0.00	\$0.00	0.00	\$0.00	133.70	133.70
Great Dismal Swamp	(24)*	0.00	\$0.00	0.00	\$0.00	3,128.95	\$4,233,762.98	0.00	\$0.00	82,196.69	85,325.64
Mackay Island	(24)*	0.00	\$0.00	0.00	\$0.00	874.40	\$26,855.75	0.00	\$0.00	3.60	878.00
Martin	(23)*	0.00	\$0.00	0.00	\$0.00	0.00	\$0.00	0.00	\$0.00	145.62	145.62
Nansemond		0.00	\$0.00	0.00	\$0.00	0.00	\$0.00	0.00	\$0.00	422.99	422.99

**Table 1. National Migratory Bird Refuges** 

		FIS	CAL YEAR MBC	F ACQUISI	TION		CUMULATIV	E TOTALS A	T END OF FISCA	L YEAR	
		Pur	chased	Faseme	nt or Lease		MB			All Other	Total
State and Unit	-						chased	Easeme	nt or Lease	Acres	Acres
		Acres	Cost	Acres	Cost	Acres	Cost		Cost		
Virginia (Continued)		0.00	00.00	0.00	ቀስ በበ	0.00	ድስ በስ	0.00	<b>¢</b> 0.00	642.07	642.07
Occoquan Bay		0.00	\$0.00 \$0.00	0.00	\$0.00	0.00	\$0.00 \$0.00	0.00	\$0.00 \$0.00	642.07	642.07
Plum Tree Island Presquile		0.00	\$0.00	0.00	\$0.00 \$0.00	0.00	\$0.00	0.00	\$0.00	3,501.68 1,328.92	3,501.68 1,328.92
Rappahannock River Valley		0.00	\$0.00	0.00	\$0.00	1,287.30	\$2,270,200.00	123.40	\$585,001.00	7,307.72	8,718.42
Wallops Island		0.00	\$0.00	0.00	\$0.00	0.00	\$2,270,200.00	0.00	\$0.00	373.00	373.00
•	10	0.00	\$0.00	0.00	\$0.00	23,633.26	\$15,771,254.64	123.40	\$585,001.00	103,842.60	127,599.26
Washington	10	0.00	\$0.00	0.00	<b>\$</b> 0.00	23,033.20	\$10,771,204.04	123.40	\$303,001.00	103,042.00	127,333.20
•		0.00	\$0.00	0.00	ድር በር	11 261 77	¢426 246 04	0.00	¢0.00	16,933.76	28,295.53
Conhay Lake		0.00	\$0.00	0.00	\$0.00	11,361.77	\$426,346.04	0.00	\$0.00 \$400,000.00	388.45	7,071.70
Conboy Lake	***				\$0.00	5,964.96	\$2,289,100.00	718.29			
FSA Interest WA Little Pend Oreille		0.00	\$0.00 \$0.00	0.00	\$0.00 \$0.00	0.00 4,216.65	\$0.00 \$27,414.00	0.00	\$0.00 \$0.00	1,471.75 38,376.92	1,471.75 42,593.57
		0.00	\$0.00	0.00		185.16		0.00	\$0.00	14,479.38	14,664.54
McNary		0.00	\$0.00	0.00	\$0.00 \$0.00		\$865.00	0.55		2,034.42	4,529.21
Nisqually Pierce		0.00	\$0.00	0.00	\$0.00	2,494.24	\$3,861,990.17 \$0.00	0.00	\$3,000.00 \$0.00	329.38	329.38
Ridgefield		0.00	\$0.00	0.00	\$0.00	4,670.16	\$4,033,600.00	1.74	\$0.00	556.20	5,228.10
Saddle Mountain		0.00	\$0.00	0.00	\$0.00	0.00	\$4,033,600.00	0.00	\$0.00	161,485.93	161,485.93
San Juan Islands		0.00	\$0.00	0.00	\$0.00	0.00	\$0.00	0.00	\$0.00	448.50	448.50
		0.00	\$0.00	0.00	\$0.00	50.00	\$500,000.00	0.00	\$0.00	996.02	1,046.02
Steigerwald Lake Toppenish		0.00	\$0.00	0.00	\$0.00	1,762.80	\$500,000.00	1.29	\$0.00	214.75	1,978.84
Turnbull		0.00	\$0.00	0.00	\$0.00	13,909.32	\$507,411.38	0.00	\$0.00	4,775.66	18,684.98
	(4)*	0.00	\$0.00	0.00	\$0.00	0.00	\$0.00	0.00	\$0.00	14,875.83	14,875.83
Willapa	(4)	0.00	\$0.00	0.00	\$0.00	8,616.42	\$5,122,010.74	0.00	\$0.00	7,819.09	16,435.63
<u> </u>	13	0.00	\$0.00	0.00	\$0.00	53,231.48	\$17,367,874.33	721.99	\$403,021.00	265,186.04	319,139.51
West Virginia	13	0.00	\$0.00	0.00	φυ.υυ	33,231.40	\$17,307,074.33	721.33	\$403,021.00	203,100.04	313,133.31
		0.00	¢0.00	0.00	фо <b>о</b> о	C02.70	#2 20C 004 00	0.00	ф0 00	15.070.10	10 550 05
Canaan Valley	***	0.00	\$0.00 \$0.00	0.00	\$0.00	683.79 0.00	\$2,296,884.98	0.00	\$0.00 \$0.00	15,876.16	16,559.95
FSA Interest WV State Total	1	0.00	\$0.00 \$0.00	0.00 <b>0.00</b>	\$0.00 <b>\$0.00</b>	683.79	\$0.00 <b>\$2,296,884.98</b>	0.00	\$0.00	8.37 <b>15,884.53</b>	8.37 <b>16,568.32</b>
Wisconsin	-	0.00	\$0.00	0.00	\$0.00	063.75	\$2,230,004.30	0.00	\$0.00	13,004.33	10,300.32
	***	0.00	\$0.00	0.00	<b>#0.00</b>	2.22	Ф0.00	0.00	<b>#0.00</b>	0.400.70	0.400.70
I SA IIILETESI VVI	***	0.00	\$0.00	0.00	\$0.00	0.00	\$0.00	0.00	\$0.00	6,126.70	6,126.70
Horicon		0.00	\$0.00	0.00	\$0.00	21,098.37	\$555,238.34	29.00	\$356.00	286.59	21,413.96
Necedah		0.00	\$0.00	0.00	\$0.00	244.92	\$3,194.26	0.00	\$0.00	43,470.94	43,715.86
Trempealeau	2	0.00	\$0.00	0.00	\$0.00	593.89	\$0.00	0.00	\$0.00	5,606.34	6,200.23
State Total	3	0.00	\$0.00	0.00	\$0.00	21,937.18	\$558,432.60	29.00	\$356.00	55,490.57	77,456.75
Wyoming			*				<b>A</b>				
Bamforth		0.00	\$0.00	0.00	\$0.00	964.80	\$6,368.00	0.00	\$0.00	201.23	1,166.03
Cokeville Meadows		0.00	\$0.00	0.00	\$0.00	4,738.89	\$2,101,412.61	320.00	\$36,037.42	4,200.43	9,259.32
1 3A IIIterest VVI	***	0.00	\$0.00	0.00	\$0.00	0.00	\$0.00	0.00	\$0.00	3,287.75	3,287.75
Hutton Lake		0.00	\$0.00	0.00	\$0.00	1,815.49	\$7,944.00	0.00	\$0.00	152.85	1,968.34
Pathfinder		0.00	\$0.00	0.00	\$0.00	0.00	\$0.00	0.00	\$0.00	16,806.90	16,806.90
Seedskadee	_	0.00	\$0.00	0.00	\$0.00	0.00	\$0.00	0.00	\$0.00	27,232.72	27,232.72
State Total	5	0.00	\$0.00	0.00	\$0.00	7,519.18	\$2,115,724.61	320.00	\$36,037.42	51,881.88	59,721.06
Grand Total 3	372	6,870.48	\$9,306,766.00	539.04	\$2,359,081.66	2,382,405.70	\$593,415,352.22	131,739.60	\$93,155,227.33	7,734,645.42	10,248,790.72

(1)	Als	o in	Georgia	(16)	Als	o in	Virginia	(36)	Als	o in	New Hampshire
(2)	"	"	California	(17)	"	"	New Mexico	(37)	"	"	Maine
(3)	"	"	Arizona	(18)	"	"	Illinois, Iowa and Wisconsin	(38)	"	"	West Virginia and Pennsylvania
(4)	"	"	Oregon	(19)	"	"	Iowa	(39)	"	"	New York
(5)	"	"	Alabama	(20)	"	"	South Dakota	(40)	"	"	New Jersey
(6)	"	"	Florida	(21)	"	"	Idaho	(41)	"	"	New Hampshire and Vermont
(7)	"	"	South Carolina	(22)	"	"	Kentucky	(42)	"	"	Massachusetts and Vermont
(8)	"	"	Missouri	(23)	"	"	Maryland	(43)	"	"	Massachusetts and New Hampshire
(9)	"	"	Iowa, Minnesota and Wisconsin	(24)	"	"	North Carolina				
(10)	"	"	Nebraska	(25)	"	"	Illinois, Iowa and Minnesota	* -			Counted in another state
(11)	"	"	Illinois	(26)	"	"	Washington	** -			Denotes interests transferred by the FSA
(12)	"	"	Texas	(27)	"	"	Mississippi	${\rm FSA}$	-		Farm Service Agency (Formerly Farmers Home
(13)	"	"	Illinois, Minnesota and Wisconsin	(28)	"	"	Louisiana				Administration, Department of Agriculture)*
(14)	"	"	Tennessee	(34)	"	"	West Virginia and Kentucky				
(15)	"	"	Nevada	(35)	"	"	Pennsylvania and Kentucky				

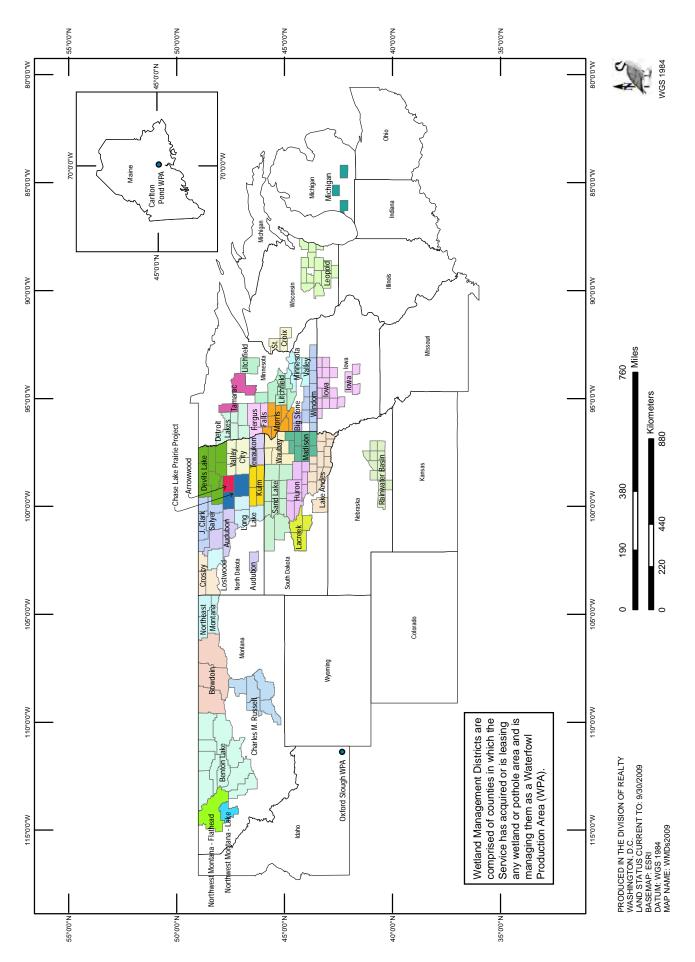


Table 2. Waterfowl Production Areas

		D									
		Purc	hased	Easeme	nt or Lease	Dura	MB hased		nt or Lease	All Other	Total
State and Unit		Acres	Cost	Acres	Cost	Acres	Cost	caseille	Cost	Acres	Acres
Idaho		110100									
Oxford Slough WPA		0.00	\$0.00	0.00	\$0.00	1,878.41	\$530,000.00	0.00	\$0.00	0.00	1,878.41
WPA Total:	1	0.00	\$0.00	0.00	\$0.00	1,878.41	\$530,000.00	0.00	\$0.00	0.00	1,878.41
State Total	1	0.00	\$0.00	0.00	\$0.00	1,878.41	\$530,000.00	0.00	\$0.00	0.00	1,878.41
lowa											
Iowa WMD											
Boone		0.00	\$0.00	0.00	\$0.00	391.33	\$599,600.00	0.00	\$0.00	0.00	391.33
Buena Vista		0.00	\$0.00	0.00	\$0.00	69.09	\$169,000.00	0.00	\$0.00	0.00	69.09
Cerro Gordo		0.00	\$0.00	0.00	\$0.00	2,720.25	\$3,284,677.82	5.70	\$10,200.00	0.00	2,725.95
Clay		69.45	\$413,200.00	0.00	\$0.00	989.98	\$1,759,306.85	0.00	\$0.00	0.00	989.98
Dickinson		80.00	\$536,000.00	0.00	\$0.00	5,717.48	\$10,542,966.00	84.00	\$37,725.00	635.34	6,436.82
Emmet		80.24	\$693,000.00	0.00	\$0.00	2,055.04	\$3,965,475.00	16.00	\$40,000.00	249.99	2,321.03
Greene		0.00	\$0.00	0.00	\$0.00	1,133.43	\$3,305,500.00	0.00	\$0.00	0.00	1,133.43
Guthrie		0.00	\$0.00	0.00	\$0.00	302.53	\$609,740.00	0.00	\$0.00	0.00	302.53
Hancock		0.00	\$0.00	0.00	\$0.00	802.70	\$545,480.26	7.00	\$2,250.00	27.80	837.50
Kossuth		0.00	\$0.00	0.00	\$0.00	3,519.86	\$7,995,046.98	23.00	\$28,775.00	26.87	3,569.73
Osceola		0.00	\$0.00	0.00	\$0.00	0.00	\$0.00	37.00	\$17,250.00	4.00	41.00
Palo Alto		0.00	\$0.00	0.00	\$0.00	731.81	\$1,180,592.65	176.00	\$222,850.00	58.00	965.81
Pocahontas		0.00	\$0.00	0.00	\$0.00	654.16	\$1,716,400.00	0.00	\$0.00	0.00	654.16
Polk		0.00	\$0.00	0.00	\$0.00	110.00	\$241,500.00	0.00	\$0.00	0.00	110.00
Sac		0.00	\$0.00	0.00	\$0.00	930.45	\$2,493,280.00	0.00	\$0.00	168.09	1,098.54
Winnebago		0.00	\$0.00	0.00	\$0.00	1,016.95	\$1,138,300.31	105.00	\$54,025.00	0.00	1,121.95
Worth		0.00	\$0.00	0.00	\$0.00	1,491.84	\$1,088,329.87	18.00	\$9,250.00	6.66	1,516.50
Wright		0.00	\$0.00	0.00	\$0.00	1,696.65	\$2,615,725.00	0.00	\$0.00	0.00	1,696.65
WMD Total:	18	229.69	\$1,642,200.00	0.00	\$0.00	24,333.55	\$43,250,920.74	471.70	\$422,325.00	1,176.75	25,982.00
State Total	18	229.69	\$1,642,200.00	0.00	\$0.00	24,333.55	\$43,250,920.74	471.70	\$422,325.00	1,176.75	25,982.00
Maine											
Carlton Pond WPA		0.00	\$0.00	0.00	\$0.00	1,068.21	\$18,277.08	0.00	\$0.00	0.00	1,068.21
WPA Total:	1	0.00	\$0.00	0.00	\$0.00	1,068.21	\$18,277.08	0.00	\$0.00	0.00	1,068.21
State Total	1	0.00	\$0.00	0.00	\$0.00	1,068.21	\$18,277.08	0.00	\$0.00	0.00	1,068.21
Michigan											
Michigan WMD		0.00	<b>#0.00</b>	0.00	<b>#0.00</b>	440.00	<b>AFFO</b> 000 00	0.00	<b>#0.00</b>	074.00	204.00
Barry		0.00	\$0.00	0.00	\$0.00	110.00	\$550,000.00	0.00	\$0.00	271.30	381.30
Jackson		0.00	\$0.00	0.00	\$0.00	160.00	\$170,000.00	0.00	\$0.00	500.21	660.21
Van Buren	0	0.00	\$0.00	0.00	\$0.00	77.08	\$43,600.00	0.00	\$0.00	317.32	394.40
WMD Total: State Total	3 3	0.00	\$0.00 \$0.00	0.00 <b>0.00</b>	\$0.00 <b>\$0.00</b>	347.08 <b>347.08</b>	\$763,600.00 <b>\$763,600.00</b>	0.00 <b>0.00</b>	\$0.00 <b>\$0.00</b>	1,088.83	1,435.91 <b>1,435.91</b>
	J	0.00	\$0.00	0.00	\$0.00	347.00	\$703,000.00	0.00	\$0.00	1,000.03	1,433.31
Minnesota Maraball W/DA		0.00	¢0.00	0.00	00.00	E10.00	¢400,400,00	0.00	¢0.00	0.00	E10.00
Marshall WPA	1	0.00 <i>0.00</i>	\$0.00 \$0.00	0.00	\$0.00 <i>\$0.00</i>	510.00	\$400,400.00 \$400,400.00	0.00 <i>0.00</i>	\$0.00	0.00 0.00	510.00
WPA Total:	,	0.00	\$0.00	0.00	\$0.00	510.00	\$400,400.00	0.00	\$0.00	0.00	510.00
Big Stone WMD Lincoln		0.00	\$0.00	0.00	\$0.00	1,254.01	\$1,218,200.00	1,781.13	\$1,272,346.04	226.25	3,261.39
		0.00	\$0.00	0.00	\$0.00	1,791.22	\$2,042,220.00	391.20	\$238,105.00	0.00	2,182.42
Lyon Totals	2	0.00	\$0.00			-					
WMD Total:	2	0.00	\$0.00	0.00	\$0.00	3,045.23	\$3,260,420.00	2,172.33	\$1,510,451.04	226.25	5,443.81
Detroit Lakes WMD  Becker		0.00	\$0.00	0.00	\$0.00	13,213.33	\$5,379,470.56	2,866.93	\$1,375,560.00	47.33	16,127.59
Clay		61.58	\$144,500.00	-0.95	\$0.00	10,787.94	\$3,664,545.18	3,623.46	\$937,872.15	953.52	15,364.92
Mahnomen		0.00	\$0.00	75.68	\$45,000.00	6,087.33	\$1,183,558.90	5,244.22	\$464,361.00	1,131.00	12,462.55
Norman		0.00	\$0.00	0.00	\$45,000.00	1,120.00	\$400,000.00	0.00	\$0.00	463.88	1,583.88
Polk		86.86	\$41,000.00	87.24	\$92,000.00	13,138.78	\$3,000,552.86	2,279.66	\$676,636.34	284.04	15,702.48
WMD Total:	5	148.44	\$185,500.00	161.97	\$137,000.00	44,347.38	\$3,000,332.60	14,014.27	\$3,454,429.49	2,879.77	61,241.42
Fergus Falls WMD	J	140.44	ψιου,υου.υυ	101.3/	ψ137,000.00	74,J41.30	ψ10,020,127.00	17,014.27	ψυ,τυτ,τ23.43	2,013.11	01,241.42
Douglas		0.00	\$0.00	0.00	\$0.00	9,913.86	\$3,486,143.20	6,102.36	\$983,105.98	710.01	16,726.23
Grant		0.00	\$0.00	33.41	\$60,125.00	10,498.09	\$3,992,838.12	3,894.80	\$1,486,029.00	439.46	14,832.35
Otter Tail		0.00	\$0.00	273.72	\$288,650.00	22,706.82	\$10,492,352.26	16,360.49	\$5,539,012.25	1,329.55	40,396.86
Wilkin		0.00	\$0.00		\$288,650.00	2,432.80	\$10,492,352.26	309.00	\$93,750.00		2,836.90
	4	0.00	\$0.00	0.00	\$0.00 \$348,775.00	45,551.57				95.10	
	4	U.31	<i>\$U.UU</i>	307.13	φυ40,770.00	43,331.3/	\$18,871,397.93	26,666.65	\$8,101,897.23	2,574.12	74,792.34
WMD Total: Litchfield WMD											

Table 2. Waterfowl Production Areas

		FIS	CAL YEAR MBC	F ACQUIS	TION				T END OF FISCA	L YEAR	
		Puro	chased	Easeme	nt or Lease	D	MB			All Other	Total
State and Unit		Acres	Cost	Acres	Cost	Acres	hased Cost	Easeme	nt or Lease Cost	Acres	Acres
		Acies	COST	Acies	CUST	Acies	COST		COST		
Minnesota (Continued)											
Litchfield WMD		0.00	¢0.00	100.07	£450 425 00	10 001 07	фс гсс гоз оз	4 000 00	¢1 EC2 2E1 00	200 50	10.074.05
Kandiyohi		0.00	\$0.00	196.07	\$459,425.00	13,901.67	\$6,566,593.93	4,902.80	\$1,562,251.80	269.58	19,074.05
McLeod		0.00	\$0.00	0.00	\$0.00	1,720.79	\$3,646,793.00	1,078.46	\$1,192,344.90	0.00	2,799.25
Meeker		0.00	\$0.00	158.41	\$392,825.00	4,866.29	\$4,157,389.10	2,738.05	\$1,736,967.00	0.61	7,604.95
Renville		0.00	\$0.00	0.00	\$0.00	1,658.03	\$2,211,040.00	0.00	\$0.00	165.67	1,823.70
Stearns		1.71	\$104,500.00	0.00	\$0.00	9,175.07	\$3,127,833.87	1,602.81	\$734,660.70	300.70	11,078.58
Todd		0.00	\$0.00	0.00	\$0.00	802.85	\$385,672.20	42.58	\$17,480.00	0.00	845.43
Wright		-25.55	\$0.00	0.00	\$0.00	3,044.57	\$6,276,520.90	437.50	\$223,575.00	124.30	3,606.37
WMD Total:	8	-23.84	\$104,500.00	354.48	\$852,250.00	35,239.13	\$26,399,843.00	10,802.20	\$5,467,279.40	902.86	46,944.19
Minnesota Valley WMD											
Blue Earth		0.00	\$0.00	0.00	\$0.00	1,182.77	\$1,657,250.00	735.61	\$1,156,550.00	138.37	2,056.75
Carver		0.00	\$0.00	0.00	\$0.00	0.00	\$0.00	47.57	\$68,976.50	219.00	266.57
Dakota		0.00	\$0.00	0.00	\$0.00	73.90	\$201,747.00	0.00	\$0.00	11.05	84.95
Le Sueur		0.00	\$0.00	0.00	\$0.00	356.11	\$525,754.50	242.15	\$222,878.50	85.88	684.14
Rice		0.00	\$0.00	0.00	\$0.00	315.60	\$438,999.35	580.79	\$1,020,141.25	127.50	1,023.89
Scott		0.00	\$0.00	0.00	\$0.00	40.00	\$109,200.00	164.21	\$248,001.00	82.91	287.12
Sibley		0.00	\$0.00	0.00	\$0.00	793.52	\$1,007,681.32	253.25	\$173,190.00	112.36	1,159.13
Steele		0.00	\$0.00	0.00	\$0.00	650.11	\$833,744.00	0.00	\$0.00	16.59	666.70
Waseca		11.22	\$238,000.00	0.00	\$0.00	260.00	\$646,000.00	0.00	\$0.00	40.00	300.00
WMD Total:	9	11.22	\$238,000.00	0.00	\$0.00	3,672.01	\$5,420,376.17	2,023.58	\$2,889,737.25	833.66	6,529.25
Morris WMD											
Big Stone		20.30	\$72,300.00	694.47	\$913,200.00	11,555.04	\$2,413,245.83	11,019.14	\$4,954,456.16	206.97	22,781.15
Chippewa		0.00	\$0.00	0.00	\$0.00	244.10	\$127,050.00	115.10	\$105,525.00	0.00	359.20
Lac Qui Parle		0.00	\$0.00	0.00	\$0.00	3,808.79	\$1,002,339.73	2,020.06	\$995,191.00	468.76	6,297.61
Pope		0.00	\$0.00	460.07	\$572,350.00	13,120.49	\$3,066,945.07	11,906.00	\$4,056,136.70	302.13	25,328.62
Stevens		0.00	\$0.00	0.00	\$0.00	9,552.66	\$3,463,001.64	1,242.87	\$386,515.00	139.72	10,935.25
Swift		0.00	\$0.00	27.30	\$40,300.00	7,635.58	\$1,860,080.17	2,194.97	\$1,028,119.40	320.00	10,150.55
Traverse		0.00	\$0.00	0.00	\$0.00	4,105.55	\$1,469,588.63	1,443.61	\$307,665.00	0.00	5,549.16
Yellow Medicine		0.00	\$0.00	160.00	\$140,850.00	1,082.68	\$879,683.30	1,273.77	\$963,152.40	332.00	2,688.45
WMD Total:	8	20.30	\$72,300.00	1.341.84	\$1,666,700.00	51,104.89	\$14,281,934.37	31,215.52	\$12.796.760.66	1,769.58	84,089.99
Tamarac WMD			, , ,	,	,,,,,,,,,,,,,,,,,,,,,,,,,,,,,,,,,,,,,,,	, , , , , , ,	, , , , , , , ,	,	, ,	,	,,,,,,,
Cass		0.00	\$0.00	0.00	\$0.00	0.00	\$0.00	43.00	\$6,000.00	0.00	43.00
Clearwater		0.00	\$0.00	304.00	\$160,500.00	0.00	\$0.00	1,183.50	\$299,175.00	304.00	1,487.50
WMD Total:	2	0.00	\$0.00	304.00	\$160,500.00	0.00	\$0.00	1,226.50	\$305,175.00	304.00	1,530.50
Windom WMD		0.00	ψ0.00	001.00	\$100,000.00	0.00	ψ0.00	1,220.00	ψουσ, 17 σ.σσ	007.00	1,000.00
Cottonwood		0.00	\$0.00	0.00	\$0.00	3,137.96	\$1,681,553.85	233.12	\$132,625.00	354.00	3,725.08
Faribault		0.00	\$0.00	0.00	\$0.00	830.06	\$800,991.80	129.37	\$110,775.00	0.00	959.43
Freeborn		71.67	\$279,500.00	-15.00	\$0.00	1,879.94	\$2,652,517.25	132.99	\$161,650.00	290.61	2,303.54
Jackson		0.00	\$0.00	0.00	\$0.00	4,695.00	\$4,497,146.28	428.02	\$658,825.00	0.07	5,123.09
Martin		0.00	\$0.00	0.00	\$0.00	333.89	\$645,369.60	271.65	\$287,184.39	43.00	648.54
Mower		0.00	\$0.00	0.00	\$0.00	0.00	\$0.00	0.00	\$0.00	137.94	137.94
Murray		0.00	\$0.00	0.00	\$0.00	2,221.94	\$2,691,477.00	139.04	\$304,725.00	0.00	2,360.98
Nobles		0.00	\$0.00	0.00	\$0.00	643.40	\$1,098,202.00	26.00	\$304,725.00	0.00	2,360.96
Redwood		0.00	\$0.00	0.00	\$0.00	0.00	\$1,096,202.00	62.02	\$48,875.00	0.00	62.02
		0.00				0.00	\$0.00		\$48,875.00		
Rock			\$0.00	0.00	\$0.00		·	104.79		0.00	104.79
Watonwan	11	0.00	\$0.00	0.00	\$0.00	56.65	\$31,157.50	168.42	\$112,209.80	0.00	225.07
WMD Total: State Total	11 <b>50</b>	71.67 <b>228.10</b>	\$279,500.00 <b>\$879,800.00</b>	-15.00 <b>2,454.42</b>	\$0.00 \$3,165,225.00	13,798.84 <b>197,269.05</b>	\$14,098,415.28 <b>\$96,360,914.25</b>	<i>1,695.42</i> <b>89,816.47</b>	\$2,066,419.19 \$36,592,149.26	<i>825.62</i> <b>10,315.86</b>	16,319.88 <b>297,401.38</b>
	30	220.10	φυ 1 3,000.00	4,434.42	φυ, ι υυ, <b>∠∠</b> υ.υ0	137,203.03	φυσ,υση 14.23	03,010.47	φυυ, J32, 143.20	10,313.00	231,701.30
Montana  Parter Lake MAAD											
Benton Lake WMD		0.00	фо ос	0.00	ф0.00	707.40	\$200 CCC CC	70.00	Ø1F FF0 00	100 50	000.00
Cascade		0.00	\$0.00	0.00	\$0.00	727.46	\$299,606.00	78.00	\$15,550.00	193.50	998.96
Chouteau		0.00	\$0.00	0.00	\$1,312.08	2,136.13	\$538,543.00	661.03	\$31,026.31	280.00	3,077.16
Glacier		0.00	\$0.00	0.00	\$0.00	94.20	\$17,898.00	10,146.83	\$953,495.00	96.50	10,337.53
Hill		0.00	\$0.00	0.00	\$1,332.00	0.00	\$0.00	918.00	\$92,601.00	378.93	1,296.93
Lewis and Clark		0.00	\$0.00	0.00	\$0.00	0.00	\$0.00	3,317.07	\$1,071,782.00	2,810.88	6,127.95
Liberty		0.00	\$0.00	0.00	\$0.00	0.00	\$0.00	428.00	\$14,100.00	0.00	428.00
Pondera		0.00	\$0.00	0.00	\$0.00	640.00	\$93,000.00	8,715.01	\$1,990,000.00	94.96	9,449.97
Powell		0.00	\$0.00	0.00	\$0.00	1,886.81	\$2,130,084.00	23,203.06	\$6,650,635.00	4,807.60	29,897.47

Table 2. Waterfowl Production Areas

	LIS	CAL YEAR MBO	F ACQUIS	TION		CUMULATIV	E TOTALS A	T END OF FISCA	L YEAR	
	Pur	chased	Easeme	nt or Lease		MB			All Other	Total
-	Aores	Coct	Aoros	Cost			Easeme		Acres	Acres
	Acres	Cust	Acres	CUSI	Acres	COST		Cust		
*	0.00	00.00	0.00	00.09	1 //26 //5	\$276 252 00	5 /12 12	\$241 818 00	021.64	7,820.82
-+								-	+	16,776.85
10										86,211.64
10	0.00	φ0.00	0.00	Ψ2,044.00	11,301.13	ψτ,τ33,3τ0.00	03,041.22	\$11,577,252.51	0,000.20	00,211.04
	0.00	\$0.00	0.00	\$0.00	2 435 26	\$167,340,00	7.783.93	\$896 395 00	11 783 00	22,002.19
*					-				-	78,485.01
	0.00	\$0.00	0.00	\$0.00	0.00	\$0.00	201.00	\$28,160.00	0.00	201.00
3	0.00	\$0.00	5,899.17	\$1,334,874.72	9,933.04	\$1,884,403.00	66,600.45	\$7,818,296.10	24,154.71	100,688.20
										•
	0.00	\$0.00	0.00	\$337.96	760.27	\$76,427.00	160.00	\$7,465.11	0.00	920.27
	0.00	\$0.00	0.00	\$864.00	532.45	\$163,001.00	160.00	\$14,411.20	0.00	692.45
	0.00	\$0.00	0.00	\$0.00	40.00	\$23,800.00	0.00	\$0.00	0.00	40.00
	0.00	\$0.00	0.00	\$0.00	1,828.10	\$207,625.00	0.00	\$0.00	0.38	1,828.48
	0.00	\$0.00	0.00	\$0.00	486.42	\$55,600.00	0.00	\$0.00	0.00	486.42
5	0.00	\$0.00	0.00	\$1,201.96	3,647.24	\$526,453.00	320.00	\$21,876.31	0.38	3,967.62
	0.00	\$0.00	0.00	\$0.00	1,080.58	\$97,669.00	472.65	\$41,125.00	546.52	2,099.75
	0.00	\$0.00	0.00	\$0.00	179.20	\$14,000.00	7,402.42	\$392,500.00	0.00	7,581.62
	0.00	\$0.00	0.00	\$0.00	9,328.01	\$950,442.23	10,030.20	\$699,025.00	2,677.13	22,035.34
3	0.00	\$0.00	0.00	\$0.00	10,587.79	\$1,062,111.23	17,905.27	\$1,132,650.00	3,223.65	31,716.71
					-			-		5,406.82
1	0.00	\$0.00	0.00	\$0.00	4,410.31	\$2,246,518.00	0.00	\$0.00	996.51	5,406.82
		***		**	4 400 00	** *** ***		40 400 400 00	4 0 4 0 4 4	
					-					7,561.61
									-	7,561.61 <b>235,552.60</b>
23	0.00	\$0.00	3,033.17	\$1,330,720.70	41,040.37	\$11,035,300.23	133,330.33	\$24,033,304.72	33,313.00	233,332.00
	0.00	\$0.00	0.00	\$0.00	160.00	\$110,000,00	0.00	\$11 316 89	234 56	394.56
								-		7,130.93
-										3,583.10
	0.00	\$0.00	0.00	\$0.00			0.00	\$0.00	319.24	1,945.20
	0.00	\$0.00	0.00	\$0.00	1,451.50		0.00	\$0.00	0.00	1,451.50
*	0.00	\$0.00	0.00	\$0.00	328.77	\$433,000.00	0.00	\$0.00	320.70	649.47
*	0.00	\$0.00	0.00	\$0.00	400.00	\$407,450.00	0.00	\$5,899.02	785.17	1,185.17
*	0.00	\$0.00	0.00	\$0.00	2,874.43	\$657,681.00	0.00	\$0.00	253.98	3,128.41
	0.00	\$0.00	0.00	\$0.00	4,195.14	\$3,052,111.00	0.00	\$0.00	626.39	4,821.53
**	0.00	\$0.00	0.00	\$0.00	0.00	\$0.00	0.00	\$0.00	140.78	140.78
**	0.00	\$0.00	0.00	\$0.00	0.00	\$0.00	0.00	\$0.00	104.35	104.35
	0.00	\$0.00	0.00	\$0.00	278.67	\$101,746.45	0.00	\$0.00	342.31	620.98
*	0.00	\$0.00	0.00	\$0.00	679.20	\$194,429.00	0.00	\$0.00	372.86	1,052.06
11	0.00	\$0.00	0.00	\$0.00	19,147.54	\$8,357,935.45	7.40	\$17,239.91	7,053.10	26,208.04
11	0.00	\$0.00	0.00	\$0.00	19,147.54	\$8,357,935.45	7.40	\$17,239.91	7,053.10	26,208.04
*									+	16,884.18
									+	8,433.07
2	0.00	\$0.00	0.00	\$0.00	6,114.28	\$594,569.00	18,/56.63	\$554,010.00	446.34	25,317.25
**	0.00	<b>#0.00</b>	0.00	ф0.00	0.00	40.00	0.00	<b>#0.00</b>	1 005 00	1 005 00
										1,235.20
				-		· ·				1,202.60
	0.00	\$0.00	1,452.00	\$652,150.00	4,219.10	\$536,234.00	24,749.00	\$2,300,815.00	24,466.68	53,434.78
*	0.00	ሰብ በባ	0.00	ቀስ ሰስ	0.00	ቀስ ስሳ	0.00	ቀስ ሰሳ	1 0/10 00	1 0/10 00
*	0.00	\$0.00	0.00	\$0.00	0.00 7.661.50	\$0.00	0.00	\$0.00	1,046.00	1,046.00
	0.00 0.00 0.00	\$0.00 \$0.00 \$0.00	0.00 580.00 42.00	\$0.00 \$144,125.00 \$49,225.00	7,661.50 5,868.60	\$0.00 \$468,427.00 \$489,211.00	0.00 34,912.34 38,941.61	\$0.00 \$2,065,545.00 \$1,466,039.00	1,046.00 32,185.64 14,652.98	1,046.00 74,759.48 59,463.19
	10 * 3 3 5 5 5 5 5 5 5 5 5 5 5 5 5 5 5 5 5	* 0.00 10 0.00 10 0.00 10 0.00 10 0.00 10 0.00 10 0.00 10 0.00 10 0.00 10 0.00 10 0.00 10 0.00 10 0.00 11 0.00 11 0.00 11 0.00 11 0.00 11 0.00 11 0.00 11 0.00 11 0.00 11 0.00 11 0.00 11 0.00 11 0.00 11 0.00 11 0.00 11 0.00	# 0.00 \$0.00  10 0.00 \$0.00  10 0.00 \$0.00  * 0.00 \$0.00  * 0.00 \$0.00  3 0.00 \$0.00  0.00 \$0.00  0.00 \$0.00  0.00 \$0.00  0.00 \$0.00  0.00 \$0.00  0.00 \$0.00  0.00 \$0.00  5 0.00 \$0.00  0.00 \$0.00  0.00 \$0.00  5 0.00 \$0.00  1 0.	* 0.00 \$0.00 0.00  * 0.00 \$0.00 \$0.00 0.00  * 0.00 \$0.00 \$0.00 \$0.00  * 0.00 \$0.00 \$0.00 \$0.00  * 0.00 \$0.00 \$0.00 \$0.00  3 0.00 \$0.00 \$0.00 \$0.00  0.00 \$0.00 \$0.00 \$0.00  3 0.00 \$0.00 \$0.00 \$0.00  0.00 \$0.00 \$0.00 \$0.00  0.00 \$0.00 \$0.00 \$0.00  0.00 \$0.00 \$0.00 \$0.00  0.00 \$0.00 \$0.00 \$0.00  5 0.00 \$0.00 \$0.00 \$0.00  5 0.00 \$0.00 \$0.00 \$0.00  1 0.00 \$0.00 \$0.00 \$0.00  3 0.00 \$0.00 \$0.00 \$0.00  1 0.00 \$0.00 \$0.00 \$0.00  1 0.00 \$0.00 \$0.00 \$0.00  2 0.00 \$0.00 \$0.00 \$0.00  1 0.00 \$0.00 \$0.00 \$0.00  1 0.00 \$0.00 \$0.00 \$0.00  2 0.00 \$0.00 \$0.00 \$0.00  1 0.00 \$0.00 \$0.00 \$0.00  1 0.00 \$0.00 \$0.00 \$0.00  2 0.00 \$0.00 \$0.00 \$0.00  1 0.00 \$0.00 \$0.00 \$0.00  2 0.00 \$0.00 \$0.00 \$0.00  1 0.00 \$0.00 \$0.00 \$0.00  2 0.00 \$0.00 \$0.00 \$0.00 \$0.00  2 0.00 \$0.00 \$0.00 \$0.00 \$0.00  2 0.00 \$0.00 \$0.00 \$0.00 \$0.00  2 0.00 \$0.00 \$0.00 \$0.00 \$0.00  2 0.00 \$0.00 \$0.00 \$0.00 \$0.00  2 0.00 \$0.00 \$0.00 \$0.00 \$0.00 \$0.00  2 0.00 \$0.00 \$0.00 \$0.00 \$0.00 \$0.00  2 0.00 \$0.00 \$0.00 \$0.00 \$0.00 \$0.00  2 0.00 \$0.00 \$0.00 \$0.00 \$0.00 \$0.00 \$0.00  2 0.00 \$0.00 \$0.00 \$0.00 \$0.00 \$0.00 \$0.00	** 0.00	Acres   Cost   Acres   Cost   Acres	Acres	Acres	Acres	Acres

Table 2. Waterfowl Production Areas

		FISC	AL YEAR MBO	CF ACQUISI	TION				T END OF FISCA	L YEAR	
		Purch	ased	Easeme	nt or Lease	Duna	MB		nt ou Loope	All Other	Total
State and Unit		Acres	Cost	Acres	Cost	Acres	hased Cost	Easeme	nt or Lease Cost	Acres	Acres
North Dakota (Continued)		710100	0001	710100	0001	710100	Cook		Cook		
Chase Lake Prairie Project	WMD										
Stutsman	*	0.00	\$0.00	2,403.45	\$2,675,300.00	23,403.35	\$1,308,016.00	49,393.44	\$5,391,278.00	38,153.07	110,949.86
Wells	*	0.00	\$0.00	0.00	\$0.00	7,471.61	\$1,153,059.00	13,843.00	\$755,627.00	6,507.34	27,821.9
WMD Total:	2	0.00	\$0.00	2,403.45	\$2,675,300.00	30,874.96	\$2,461,075.00	63,236.44	\$6,146,905.00	44,660.41	138,771.8
Crosby WMD	_	0.00	40.00	2,100110	<i>\$2,010,000.00</i>	00,07 1100	42/101/010100	00,200111	\$6,7.76,000.00	11,000111	.00,,,,,,
Burke		0.00	\$0.00	0.00	\$0.00	3,545.96	\$180,068.00	26,862.00	\$733,055.00	20,161.14	50,569.10
Divide		0.00	\$0.00	6.60	\$1,375.00	9,444.62	\$474,790.00	35,785.69	\$812,485.00	11,557.66	56,787.97
Williams	*	0.00	\$0.00	0.00	\$0.00	4,163.17	\$278,057.00	8,542.00	\$258,075.00	1,844.86	14,550.0
WMD Total:	3	0.00	\$0.00	6.60	\$1,375.00	17,153.75	\$932,915.00	71,189.69	\$1,803,615.00	33,563.66	121,907.10
Devils Lake WMD			,		,,,,,,,,,,,,,,,,,,,,,,,,,,,,,,,,,,,,,,,	,	,,,,,,,,,,,,,,,,,,,,,,,,,,,,,,,,,,,,,,,	,			,
Benson	*	0.00	\$0.00	504.00	\$320,300.00	7,296.77	\$607,908.00	36,581.81	\$1,548,080.00	9,032.05	52,910.6
Cavalier	*	0.00	\$0.00	0.00	\$0.00	10,129.12	\$1,354,471.00	13,920.00	\$403,040.00	1,272.71	25,321.83
Grand Forks		0.00	\$0.00	27.00	\$11,575.00	6,774.43	\$1,594,422.05	1,145.00	\$58,060.00	641.26	8,560.69
Nelson	*	0.00	\$0.00	0.00	\$0.00	3,203.23	\$174,341.00	37,856.70	\$1,336,445.00	2,905.12	43,965.0
Pembina	*	0.00	\$0.00	0.00	\$0.00	2,258.56	\$218,677.00	139.00	\$1,900.00	293.90	2,691.40
Ramsey	*	0.00	\$0.00	0.00	\$0.00	8,183.04	\$1,144,252.00	29,524.00	\$1,041,285.00	2,059.39	39,766.4
Towner	*	0.00	\$0.00	137.00	\$69,450.00	3,837.02	\$494,146.00	24,783.40	\$685,790.00	7,326.35	35,946.7
Walsh	*	0.00	\$0.00	143.00	\$82,650.00	1,393.19	\$98,128.00	8,463.00	\$254,150.00	1,234.63	11,090.82
WMD Total:	8	0.00	\$0.00	811.00	\$483,975.00	43,075.36	\$5,686,345.05	152,412.91	\$5,328,750.00	24,765.41	220,253.68
J. Clark Salyer WMD			70.00		<b>4</b> 100,010.00	10,010101	40,000,000	,	<i>\$3,523,133.</i>		
Bottineau	*	0.00	\$0.00	0.00	\$0.00	2,334.06	\$200,763.00	30,368.69	\$1,758,930.00	1,305.00	34,007.75
McHenry	*	0.00	\$0.00	88.00	\$70,975.00	4,888.80	\$374,404.50	32,117.00	\$1,421,070.00	34,728.03	71,733.83
Pierce	*	0.00	\$0.00	185.00	\$123,050.00	8,403.66	\$936,855.00	37,869.00	\$1,641,110.00	13,253.57	59,526.23
Renville		0.00	\$0.00	0.00	\$0.00	311.09	\$23,523.00	17,028.00	\$1,890,140.00	54.60	17,393.69
Rolette		0.00	\$0.00	72.00	\$50,800.00	5,685.92	\$759,347.00	20,876.01	\$741,620.00	722.96	27,284.89
WMD Total:	5	0.00	\$0.00	345.00	\$244,825.00	21,623.53	\$2,294,892.50	138,258.70	\$7,452,870.00	50,064.16	209,946.3
Kulm WMD			71.11		4211,020100		<b>4</b> =/=0 1/00=100	,	<i>\$11,102,010.00</i>	51,75	
Dickey	*	0.00	\$0.00	752.22	\$1,067,650.00	9,735.40	\$1,150,816.00	31,449.02	\$4,993,350.00	20,197.01	61,381.43
La Moure	*	0.00	\$0.00	3,365.00	\$5,552,950.00	4,799.96	\$505,095.00	19,573.25	\$9,478,949.00	2,629.31	27,002.52
Logan	*	0.00	\$0.00	258.23	\$113,600.00	11,226.24	\$1,006,598.00	39,867.73	\$1,451,786.00	24,938.19	76,032.10
McIntosh	*	0.00	\$0.00	410.00	\$284,075.00	17,373.48	\$1,368,865.00	31,645.00	\$1,268,360.00	14,812.12	63,830.60
WMD Total:	4	0.00	\$0.00	4,785.45	\$7,018,275.00	43,135.08	\$4,031,374.00	122,535.00	\$17,192,445.00	62,576.63	228,246.7
Long Lake WMD	-		70.00	,,,,,,,,,,,,,,,,,,,,,,,,,,,,,,,,,,,,,,,	<i>ψ1,010,</i> 210100	,	<b>4</b> 1/20 1/21 1100	,,,,,,,,,,,,,,,,,,,,,,,,,,,,,,,,,,,,	,,,,,,,,,,,,,,,,,,,,,,,,,,,,,,,,,,,,,,,	0=,01000	
Burleigh	*	0.00	\$0.00	904.00	\$417,900.00	9,451.44	\$1,899,164.00	28,666.10	\$1,341,350.00	39,541.09	77,658.63
Emmons	*	0.00	\$0.00	145.00	\$74,775.00	3,135.29	\$174,321.75	12,738.00	\$554,225.00	3,992.72	19,866.0
Kidder	*	0.00	\$0.00	61.00	\$24,925.00	5,547.52	\$438,439.00	65,127.02	\$1,134,305.00	50,445.99	121,120.53
WMD Total:	3	0.00	\$0.00	1,110.00	\$517,600.00	18,134.25	\$2,511,924.75	106,531.12	\$3,029,880.00	93,979.80	218,645.17
Lostwood WMD		0.00	40.00	.,	4017/000100	70,707.120	\$2,611,62 iii 6	,	\$5,025,000.00	00/070100	210,010111
Mountrail	*	0.00	\$0.00	125.00	\$51,675.00	9,905.10	\$940,661.00	32,106.00	\$1,099,806.00	37,721.28	79,732.38
WMD Total:	1	0.00	\$0.00	125.00	\$51,675.00	9,905.10	\$940,661.00	32,106.00	\$1,099,806.00	37,721.28	79,732.38
Tewaukon WMD	,	0.00	40.00	720.00	\$61,616.66	0,000.10	40.10/00.1100	02/100/00	<i>\$1,000,000.00</i>	07/121120	70,702.00
Ransom		0.00	\$0.00	363.00	\$505,725.00	4,315.02	\$617,357.00	21,194.08	\$2,222,200.00	3,959.58	29,468.68
Richland		0.00	\$0.00	183.00	\$224,625.00	6,420.80	\$1,676,181.00	2,444.80	\$652,245.00	4,886.32	13,751.92
Sargent	*	0.00	\$0.00	473.00	\$766,150.00	3,537.46	\$305,439.00	15,065.40	\$1,768,760.00	10,000.81	28,603.6
WMD Total:	3	0.00	\$0.00	1,019.00	\$1,496,500.00	14,273.28	\$2,598,977.00	38,704.28	\$4,643,205.00	18,846.71	71,824.2
Valley City WMD	3	0.00	Ψ0.00	.,010.00	<i>\$.,</i>	7 1,270.20	\$2,000,011.00	55,757.20	Ç.,5 15,205.00	.5,010.71	. 1,027.21
Barnes	*	0.00	\$0.00	1,162.00	\$1,822,425.00	6,661.68	\$958,087.00	21,255.00	\$4,126,510.00	2,347.51	30,264.19
Cass		0.00	\$0.00	0.00	\$0.00	3,439.89	\$628,344.00	1,709.00	\$133,825.00	50.90	5,199.7
Griggs		0.00	\$0.00	148.00	\$82,570.00	3,069.46	\$373,990.00	16,994.00	\$740,275.00	260.25	20,323.7
Steele		0.00	\$0.00	0.00	\$0.00	3,249.25	\$538,345.00	4,045.00	\$274,320.00	359.30	7,653.5
Traill		0.00	\$0.00	0.00	\$0.00	719.36	\$75,109.00	233.00	\$4,830.00	1.00	953.3
WMD Total:	5	0.00	\$0.00	1,310.00	\$1,904,995.00	17,139.64	\$2,573,875.00	44,236.00	\$5,279,760.00	3,018.96	64,394.6
State Total	41	0.00	\$0.00	-	\$1,904,999.00 \$15,240,020.00	239,178.43	\$2,573,675.00 \$26,120,480.30	886,569.72	\$58,363,645.00	444,432.46	1,570,180.6
South Dakota		3.00	Ç0.00	. 5,555.00			+==, :==, ioo:00	222,300.72	\$55,555,616.66	, 102. 10	.,,
Huron WMD											
Beadle	*	0.00	\$0.00	5,441.66	\$3,723,225.00	7,419.36	\$1,855,212.69	52,249.21	\$12,632,715.00	1,938.59	61,607.16
Buffalo		0.00	\$0.00	0.00	\$0.00	0.00	\$0.00	2,631.06	\$478,453.00	6,393.23	9,024.29

Table 2. Waterfowl Production Areas

		FIS	CAL YEAR MB	CF ACQUIS	ITION		CUMULATI	/E TOTALS A	T END OF FISCA	L YEAR	
		Puro	chased	Easeme	nt or Lease		MB			All Other	Total
State and Unit			Cost		Cost		chased Cost	Easeme	nt or Lease Cost	An other	Acres
		Acres	COST	Acres	Cost	Acres	COST		Cost		
South Dakota (Continued)											
Huron WMD Hand	*	30.00	¢26 000 00	1,298.76	¢010 47E 00	2 700 EC	\$616.260.2E	70 242 62	¢12.762.040.00	C 00C 70	80,849.91
		0.00	\$36,000.00		\$919,475.00	3,700.56	\$616,260.35	70,342.63	\$12,763,849.00	6,806.72	3,721.08
Hughes	*	0.00	\$0.00 \$0.00	0.00 383.37	\$0.00 \$241,100.00	455.99	\$82,800.00 \$0.00	3,260.89	\$444,875.00 \$4,295,760.00	4.20	-
Hyde Jerauld	*	0.00	\$0.00	1,284.64		0.00	\$217,041.00	34,968.06		13,493.14 894.70	48,461.20
Sanborn	*	0.00	\$0.00	2,078.47	\$788,850.00 \$1,142,450.00	1,430.40 93.00	\$217,041.00	26,815.47	\$4,016,240.00 \$8,730,470.00	568.20	29,140.57 46,105.68
Sully	*	0.00	\$0.00	0.00	\$1,142,430.00	266.48	\$9,993.00	45,444.48 4,072.73	\$626,590.00		6,322.69
WMD Total:	8	30.00	\$36,000.00	10,486.90	\$6,815,100.00	13,365.79	\$2,786,557.04	239,784.53	\$43,988,952.00	1,983.48 <i>32,082.26</i>	285,232.58
Lacreek WMD	0	30.00	\$30,000.00	10,400.30	\$0,013,100.00	13,303.73	\$2,760,557.04	233,704.33	\$43,300,332.00	32,002.20	203,232.30
Haakon FSA	**	0.00	\$0.00	0.00	\$0.00	0.00	\$0.00	0.00	\$0.00	1,806.10	1,806.10
Jones FSA	**	0.00	\$0.00	0.00	\$0.00	0.00	\$0.00	0.00	\$0.00	221.97	221.97
Stanley FSA	**	0.00	\$0.00	0.00	\$0.00	0.00	\$0.00	0.00	\$0.00	1,430.30	1,430.30
WMD Total:	0	0.00	\$0.00	0.00	\$0.00	0.00	\$0.00	0.00	\$0.00	3,458.37	3,458.37
Lake Andes WMD	U	0.00	ψ0.00	0.00	ψ0.00	0.00	Ψ0.00	0.00	ψ0.00	0,430.07	0,730.07
Aurora	*	0.00	\$0.00	913.57	\$608,900.00	4,876.08	\$798,316.00	42,599.58	\$8,793,695.00	1,473.37	48,949.03
Bon Homme	*	0.00	\$0.00	0.00	\$0.00	1,174.17	\$323,624.90	403.00	\$217,130.00	323.54	1,900.71
Brule		0.00	\$0.00	974.93	\$765,150.00	1,074.13	\$89,404.00	22,903.67	\$4,587,130.00	2,501.77	26,479.57
Charles Mix	*	0.00	\$0.00	0.00	\$0.00	4,110.82	\$1,162,147.00	8,988.41	\$1,819,935.00	1,396.31	14,495.54
Clay	*	0.00	\$0.00	0.00	\$0.00	40.00	\$8,000.00	7.00	\$200.00	52.50	99.50
Davison	*	0.00	\$0.00	160.00	\$146,200.00	229.92	\$24,540.00	938.67	\$561,665.00	175.10	1,343.69
Douglas	*	0.00	\$0.00	0.00	\$0.00	3,852.05	\$647,691.00	4,093.28	\$521,450.00	619.27	8,564.60
Hanson	*	0.00	\$0.00	332.59	\$398,100.00	1,075.60	\$281,853.00	4,059.40	\$1,643,130.00	132.80	5,267.80
Hutchinson	*	0.00	\$0.00	0.00	\$0.00	789.51	\$227,646.25	1,057.00	\$151,075.00	172.50	2,019.01
Lincoln		0.00	\$0.00	0.00	\$0.00	177.22	\$39,925.00	300.50	\$112,645.00	0.00	477.72
Tripp FSA	**	0.00	\$0.00	0.00	\$0.00	0.00	\$0.00	0.00	\$0.00	5.90	5.90
Turner	*	0.00	\$0.00	0.00	\$0.00	991.73	\$727,444.90	353.00	\$106,090.00	126.90	1,471.63
Union		0.00	\$0.00	0.00	\$0.00	96.02	\$22,331.00	0.00	\$0.00	0.00	96.02
Yankton		0.00	\$0.00	0.00	\$0.00	294.63	\$128,562.00	123.00	\$5,375.00	365.60	783.23
WMD Total:	13	0.00	\$0.00	2,381.09	\$1,918,350.00	18,781.88	\$4,481,485.05	85,826.51	\$18,519,520.00	7,345.56	111,953.95
Madison WMD											
Brookings	*	0.00	\$0.00	0.00	\$0.00	6,159.47	\$1,650,276.70	7,976.05	\$2,188,866.00	4,303.31	18,438.83
Deuel	*	0.00	\$0.00	495.07	\$234,992.00	3,228.87	\$492,022.00	29,324.36	\$4,329,067.00	8,275.93	40,829.16
Hamlin	*	0.00	\$0.00	0.00	\$0.00	3,375.89	\$943,938.00	6,242.74	\$1,130,630.00	323.90	9,942.53
Kingsbury	*	0.00	\$0.00	389.40	\$455,783.00	5,256.36	\$1,258,255.50	26,010.60	\$4,515,886.00	5,725.64	36,992.60
Lake	*	0.00	\$0.00	0.00	\$0.00	5,672.95	\$1,296,457.75	6,657.32	\$1,953,635.00	917.12	13,247.39
McCook	*	0.00	\$0.00	0.00	\$0.00	3,362.96	\$680,845.60	7,018.31	\$1,582,120.00	958.68	11,339.95
Miner	*	0.00	\$0.00	1,512.74	\$1,279,600.00	1,545.87	\$153,695.00	29,872.02	\$10,120,265.00	1,299.80	32,717.69
Minnehaha	*	0.00	\$0.00	0.00	\$0.00	4,606.03	\$1,342,286.00	1,720.44	\$387,620.00	79.10	6,405.57
Moody	*	0.00	\$0.00	0.00	\$0.00	2,903.78	\$927,478.85	1,959.02	\$645,930.00	828.37	5,691.17
WMD Total:	9	0.00	\$0.00	2,397.21	\$1,970,375.00	36,112.18	\$8,745,255.40	116,780.86	\$26,854,019.00	22,711.85	175,604.89
Sand Lake WMD											
Brown		0.00	\$0.00	1,681.60	\$1,586,575.00	4,207.65	\$865,523.80	54,036.46	\$9,302,275.00	1,444.49	59,688.60
Campbell		0.00	\$0.00	5,307.72	\$1,508,725.00	1,919.71	\$185,541.00	31,674.23	\$3,916,955.00	2,495.74	36,089.68
Corson FSA	**	0.00	\$0.00	0.00	\$0.00	0.00	\$0.00	0.00	\$0.00	1,105.90	1,105.90
Dewey FSA	**	0.00	\$0.00	0.00	\$0.00	0.00	\$0.00	0.00	\$0.00	2,361.80	2,361.80
Edmunds	*	0.00	\$0.00	1,001.71	\$740,188.00	9,074.49	\$1,767,201.00	135,058.10	\$16,091,123.00	3,111.04	147,243.63
Faulk	*	0.00	\$0.00	219.00	\$145,750.00	2,726.88	\$712,995.00	139,724.81	\$12,558,540.00	3,721.51	146,173.20
McPherson	*	9.72	\$5,975.00	2,144.30	\$784,100.00	19,242.02	\$3,381,611.80	151,167.53	\$10,472,515.00	14,221.33	184,630.88
Potter	*	0.00	\$0.00	1,488.93	\$1,105,375.00	652.63	\$71,179.00	29,329.27	\$4,081,730.00	415.10	30,397.00
Spink	*	0.00	\$0.00	1,113.69	\$948,760.00	2,220.86	\$399,130.00	30,729.17	\$5,598,010.00	1,308.20	34,258.23
Walworth	*	0.00	\$0.00	0.00	\$0.00	1,270.54	\$191,800.00	22,592.69	\$2,229,115.00	853.30	24,716.53
WMD Total:	8	9.72	\$5,975.00	12,956.95	\$6,819,473.00	41,314.78	\$7,574,981.60	594,312.26	\$64,250,263.00	31,038.41	666,665.45
Waubay WMD			12.2				<b>***</b>	40.07	40 511 555		F0.000
Clark	*	0.00	\$0.00	0.00	\$0.00	5,819.05	\$814,503.90	46,960.74	\$3,514,225.00	1,186.43	53,966.22
Codington	*	0.00	\$0.00	880.35	\$450,650.00	4,915.24	\$882,837.70	11,997.52	\$1,393,165.00	1,546.65	18,459.41
Day		0.00	\$0.00	412.74	\$156,975.00	7,025.43	\$847,107.00	45,681.93	\$3,502,020.00	1,653.75	54,361.11
Grant	*	0.00	\$0.00	390.43	\$234,610.00	5,362.99	\$1,005,000.00	25,102.15	\$4,361,795.00	698.06	31,163.20
Marshall	*	0.00	\$0.00	0.00	\$0.00	10,841.65	\$1,923,929.00	58,819.91	\$4,830,956.00	767.26	70,428.82

**Table 2. Waterfowl Production Areas** 

		FIS	CAL YEAR MBO	F ACQUIS	ITION		CUMULATI	VE TOTALS A	T END OF FISCA	L YEAR	
		Dur	chased	Eacomo	nt or Lease		ME	BCF		AU 0:1	
	L	ruit	Jilaseu	Laseille	III UI LEASE	Purc	hased	Easeme	ent or Lease	All Other	Total
State and Unit		Acres	Cost	Acres	Cost	Acres	Cost		Cost	Acres	Acres
South Dakota (Continued)											
Waubay WMD											
Roberts	*	0.00	\$0.00	84.00	\$53,025.00	4,908.32	\$823,410.80	52,197.12	\$4,040,675.00	2,728.08	59,833.52
WMD Total:	6	0.00	\$0.00	1,767.52	\$895,260.00	38,872.68	\$6,296,788.40	240,759.37	\$21,642,836.00	8,580.23	288,212.28
State Total	44	39.72	\$41,975.00	29,989.67	\$18,418,558.00	148,447.31	\$29,885,067.49	1,277,463.53	\$175,255,590.00	105,216.68	1,531,127.52
Wisconsin											
Leopold WMD											
Adams		0.00	\$0.00	0.00	\$0.00	344.00	\$172,500.00	0.00	\$0.00	0.00	344.00
Columbia		0.00	\$0.00	0.00	\$0.00	3,745.43	\$5,354,951.45	0.00	\$0.00	97.85	3,843.28
Dane		0.00	\$0.00	0.00	\$0.00	1,671.36	\$2,979,875.65	0.00	\$0.00	117.21	1,788.57
Dodge		0.00	\$0.00	0.00	\$0.00	698.98	\$1,079,141.16	0.43	\$1,000.00	154.81	854.22
Fond Du Lac		0.00	\$0.00	0.00	\$0.00	881.06	\$1,699,888.00	0.00	\$0.00	373.84	1,254.90
Jefferson		0.00	\$0.00	0.00	\$0.00	249.79	\$241,239.00	0.00	\$0.00	62.00	311.79
Manitowoc		0.00	\$0.00	0.00	\$0.00	256.13	\$186,000.00	0.00	\$0.00	75.00	331.13
Marquette		0.00	\$0.00	0.00	\$0.00	259.97	\$119,480.00	0.00	\$0.00	0.00	259.97
Ozaukee		0.00	\$0.00	0.00	\$0.00	709.30	\$1,591,413.40	0.00	\$0.00	0.00	709.30
Rock		0.00	\$0.00	0.00	\$0.00	349.32	\$302,358.71	0.00	\$0.00	100.00	449.32
Sauk		0.00	\$0.00	0.00	\$0.00	26.87	\$191,000.00	0.00	\$0.00	210.88	237.75
Sheboygan		0.00	\$0.00	0.00	\$0.00	499.03	\$1,364,636.94	0.00	\$0.00	311.99	811.02
Waushara		0.00	\$0.00	0.00	\$0.00	232.30	\$243,000.00	0.00	\$6,000.00	0.00	232.30
Winnebago		0.00	\$0.00	0.00	\$0.00	1,870.13	\$1,348,651.00	0.00	\$0.00	249.24	2,119.37
WMD Total:	14	0.00	\$0.00	0.00	\$0.00	11,793.67	\$16,874,135.31	0.43	\$7,000.00	1,752.82	13,546.92
St. Croix WMD											
Dunn		0.00	\$0.00	0.00	\$0.00	726.45	\$1,043,700.00	0.00	\$0.00	150.80	877.25
Polk		0.00	\$0.00	0.00	\$0.00	935.09	\$875,424.00	0.00	\$0.00	221.98	1,157.07
St. Croix		65.00	\$299,000.00	0.00	\$0.00	5,773.55	\$9,059,904.56	0.64	\$1,500.00	432.41	6,206.60
WMD Total:	3	65.00	\$299,000.00	0.00	\$0.00	7,435.09	\$10,979,028.56	0.64	\$1,500.00	805.19	8,240.92
State Total	17	65.00	\$299,000.00	0.00	\$0.00	19,228.76	\$27,853,163.87	1.07	\$8,500.00	2,558.01	21,787.84
Grand Total 20	09	562.51	\$2,862,975.00	52,332.76	\$38,162,523.76	692,538.71	\$244,779,747.41	2,408,328.44	\$294,712,953.89	611,755.37	3,712,622.52

These counties include interests transferred by the FSA.

 $FSA - Farm \ Service \ Agency \ (Formerly \ Farmers \ Home \ Administration, \ Department \ of \ Agriculture)$ 

 $Negative \ numbers \ in \ the \ \textit{Fiscal Year MBCF Acquisition} \ a \ creage \ totals \ reflect \ acres \ disposed \ through \ land-for-land \ exchanges, \ where \ the \ Service \ exchanged \ previously$ acquired WPA lands for other lands to consolidate land holdings, improve land management efficiency, and eliminate confusion for the visiting public.

Denotes interests transferred by the FSA.

# North American Wetlands Conservation Fund: Summary of MBCC Approvals for Fiscal Year 2013


The Migratory Bird Conservation Commission approved 53 standard wetland conservation project proposals for funding in Fiscal Year 2013 under the North American Wetlands Conservation Act. A total of \$59,403,424 from the North American Wetlands Conservation Fund, together with \$141,238,559 in partner funds, are supporting 37 projects in the United States, 8 in Canada, and 8 in Mexico. The following tables provide summary and detailed project information.

### Fiscal Year 2013

Standard projects Approved by the Migratory Bird Conservation Commission and Active Under the North American Wetlands Conservation Act

Country	$Number of \ Projects$	$Act\ Funds$	PartnerFunds	$Acres \ Affected$
U.S.	37	\$36,268,775	\$95,537,383	246,124
Canada	8	\$20,671,565	\$31,122,105	36,744
Mexico	8	\$2,463,084	\$14,579,071	27,489
Totals	53	\$59,403,424	\$141,238,559	310,357
U.S. Small Grants	46	\$3,028,878	\$7,575,209	52,145

In addition, the Commission approved 46 United States small grant proposals, totaling \$3,028,878 from the Fund, supported by \$7,575,209 in total partner funds, affecting 52,145 acres.



**Table 3. U.S. Wetlands Conservation Standard Grants Proposals** 

Title (rank)	State	NAWCA Request	Partner Match	Acres	Grant Funds for USFWS	Coastal Project
Butte and Colusa Basins Wetland IV (1)	CA	\$1,000,000	\$4,108,049	3,209		No
Coastal Prairie Wetlands Preservation Project (9)	TX	\$1,000,000	\$3,514,950	5,223		Yes
Conservation in the Confluence III (12)	M0	\$1,000,000	\$5,211,300	3,041		No
Dragon Run (15)	VA	\$1,000,000	\$2,140,000	14,525		Yes
Fall River Valley - Big Valley Wetlands I Project (13)	CA	\$1,000,000	\$2,512,192	6,481		No
Harvey Dunn Grassland Preservation Project - V (11)	SD	\$1,000,000	\$1,141,111	1,657		No
Lower Mississippi Valley Wetlands (8)	AR, LA, MS	\$1,000,000	\$4,290,292	6,035		No
Missouri Coteau Habitat Conservation Project - XI (2)	ND	\$1,000,000	\$1,081,332	5,463		No
New York's Great Swamp Corridor: Phase II (16)	NY	\$1,000,000	\$2,720,405	1,561		Yes
North Dakota Great Plains Project - VII (19)	ND	\$740,866	\$742,693	15,557	\$740,866	No
North Platte River Wetlands (7)	NE	\$1,000,000	\$2,175,531	3,066		No
Northeastern California Wetlands Habitat Project, Phase II (17)	CA	\$1,000,000	\$1,686,974	3,620		No
Prairie Lakes 6 Wetland Initiative (4)	IA	\$1,000,000	\$3,442,255	3,128		No
Rio Grande Corridor New Mexico, Phase I (18)	NM	\$1,000,000	\$2,093,607	1,857	\$382,090	No
San Joaquin Wetlands Conservation (5)	CA	\$1,000,000	\$1,503,468	3,724		No
Santee Delta and Winyah Bay Protection Project: Phase II (3)	SC	\$1,000,000	\$4,140,185	2,951	\$678,700	Yes
South Carolina Low Country Wetlands Initiative III (14)	SC	\$1,000,000	\$3,938,215	4,764		Yes
Texas Gulf Coast X (6)	TX	\$996,110	\$1,500,921	8,300		Yes
Texas Mid-Coast Wetlands Project (10)	TX	\$734,670	\$1,474,000	2,431		Yes
		640 A74 CAC	640 447 400	06 503		
		\$18,471,646	\$49,417,480	96,593		
		\$18,471,040	\$49,417,480	30,333		
		NAWCA	Partner		Grant Funds	Coastal
Title (rank)	State	NAWCA Request	Partner Match	Acres	Grant Funds for USFWS	Project
Boyles Island (16)	GA	NAWCA Request \$900,000	Partner Match \$1,804,067	<i>Acres</i> 2,134		Project Yes
Boyles Island (16)  Delaware Bayshore Land Conservation Initiative - Phase I (12)	GA DE	NAWCA Request \$900,000 \$1,000,000	Partner Match \$1,804,067 \$3,366,000	Acres 2,134 1,303		Project Yes Yes
Boyles Island (16)  Delaware Bayshore Land Conservation Initiative - Phase I (12)  Glaciated Wetlands and Prairies of ND and MN - III (1)	GA DE MN,ND	NAWCA Request \$900,000 \$1,000,000	Partner Match \$1,804,067 \$3,366,000 \$1,026,892	Acres 2,134 1,303 5,590		Yes Yes No
Boyles Island (16)  Delaware Bayshore Land Conservation Initiative - Phase I (12)  Glaciated Wetlands and Prairies of ND and MN - III (1)  Green Bay - Marquette Coastal (10)	GA DE MN,ND WI	NAWCA Request \$900,000 \$1,000,000 \$1,000,000	Partner Match \$1,804,067 \$3,366,000 \$1,026,892 \$2,052,971	Acres 2,134 1,303 5,590 3,108		Yes Yes No Partial
Boyles Island (16)  Delaware Bayshore Land Conservation Initiative - Phase I (12)  Glaciated Wetlands and Prairies of ND and MN - III (1)  Green Bay - Marquette Coastal (10)  Gum Cove (7)	GA  DE  MN,ND  WI  LA	NAWCA Request \$900,000 \$1,000,000 \$1,000,000 \$1,000,000	Partner Match \$1,804,067 \$3,366,000 \$1,026,892 \$2,052,971 \$2,155,025	Acres 2,134 1,303 5,590 3,108 8,532		Project Yes Yes No Partial Yes
Boyles Island (16)  Delaware Bayshore Land Conservation Initiative - Phase I (12)  Glaciated Wetlands and Prairies of ND and MN - III (1)  Green Bay - Marquette Coastal (10)  Gum Cove (7)  Indianola WMA Wetland Habitat Enhancements (8)	GA DE MN,ND WI LA MS	NAWCA Request \$900,000 \$1,000,000 \$1,000,000 \$1,000,000 \$1,000,000	Partner Match \$1,804,067 \$3,366,000 \$1,026,892 \$2,052,971 \$2,155,025 \$3,719,159	Acres 2,134 1,303 5,590 3,108 8,532 1,528		Project Yes Yes No Partial Yes No
Boyles Island (16)  Delaware Bayshore Land Conservation Initiative - Phase I (12)  Glaciated Wetlands and Prairies of ND and MN - III (1)  Green Bay - Marquette Coastal (10)  Gum Cove (7)  Indianola WMA Wetland Habitat Enhancements (8)  James River Lowlands/Missouri Coteau Project - V (4)	GA  DE  MN,ND  WI  LA  MS  SD	NAWCA Request \$900,000 \$1,000,000 \$1,000,000 \$1,000,000 \$999,504 \$1,000,000	Partner Match \$1,804,067 \$3,366,000 \$1,026,892 \$2,052,971 \$2,155,025 \$3,719,159 \$1,043,425	Acres 2,134 1,303 5,590 3,108 8,532 1,528 3,991		Project Yes Yes No Partial Yes No No
Boyles Island (16)  Delaware Bayshore Land Conservation Initiative - Phase I (12)  Glaciated Wetlands and Prairies of ND and MN - III (1)  Green Bay - Marquette Coastal (10)  Gum Cove (7)  Indianola WMA Wetland Habitat Enhancements (8)  James River Lowlands/Missouri Coteau Project - V (4)  Liner's Canal (17)	GA DE MN,ND WI LA MS SD LA	NAWCA Request \$900,000 \$1,000,000 \$1,000,000 \$1,000,000 \$999,504 \$1,000,000 \$997,506	Partner Match \$1,804,067 \$3,366,000 \$1,026,892 \$2,052,971 \$2,155,025 \$3,719,159 \$1,043,425 \$2,058,910	Acres 2,134 1,303 5,590 3,108 8,532 1,528 3,991 16,239		Project Yes Yes No Partial Yes No
Boyles Island (16)  Delaware Bayshore Land Conservation Initiative - Phase I (12)  Glaciated Wetlands and Prairies of ND and MN - III (1)  Green Bay - Marquette Coastal (10)  Gum Cove (7)  Indianola WMA Wetland Habitat Enhancements (8)  James River Lowlands/Missouri Coteau Project - V (4)  Liner's Canal (17)  New Hampshire Great Bay Estuary, Phase VII (15)	GA  DE  MN,ND  WI  LA  MS  SD  LA  NH	NAWCA Request \$900,000 \$1,000,000 \$1,000,000 \$1,000,000 \$999,504 \$1,000,000 \$997,506 \$900,119	Partner Match \$1,804,067 \$3,366,000 \$1,026,892 \$2,052,971 \$2,155,025 \$3,719,159 \$1,043,425 \$2,058,910 \$2,117,625	Acres 2,134 1,303 5,590 3,108 8,532 1,528 3,991 16,239 974	for USFWS	Project Yes Yes No Partial Yes No No Yes
Boyles Island (16)  Delaware Bayshore Land Conservation Initiative - Phase I (12)  Glaciated Wetlands and Prairies of ND and MN - III (1)  Green Bay - Marquette Coastal (10)  Gum Cove (7)  Indianola WMA Wetland Habitat Enhancements (8)  James River Lowlands/Missouri Coteau Project - V (4)  Liner's Canal (17)  New Hampshire Great Bay Estuary, Phase VII (15)  North Dakota Northern Prairie Project II (3)	GA DE MN,ND WI LA MS SD LA NH ND	NAWCA Request \$900,000 \$1,000,000 \$1,000,000 \$1,000,000 \$999,504 \$1,000,000 \$997,506 \$900,119 \$1,000,000	Partner Match \$1,804,067 \$3,366,000 \$1,026,892 \$2,052,971 \$2,155,025 \$3,719,159 \$1,043,425 \$2,058,910 \$2,117,625 \$1,241,905	Acres 2,134 1,303 5,590 3,108 8,532 1,528 3,991 16,239 974 43,132		Project Yes Yes No Partial Yes No Ves No
Boyles Island (16)  Delaware Bayshore Land Conservation Initiative - Phase I (12)  Glaciated Wetlands and Prairies of ND and MN - III (1)  Green Bay - Marquette Coastal (10)  Gum Cove (7)  Indianola WMA Wetland Habitat Enhancements (8)  James River Lowlands/Missouri Coteau Project - V (4)  Liner's Canal (17)  New Hampshire Great Bay Estuary, Phase VII (15)  North Dakota Northern Prairie Project II (3)  San Luis Valley Rio Grande Initiative IV (9)	GA  DE  MN,ND  WI  LA  MS  SD  LA  NH  ND  CO	NAWCA Request \$900,000 \$1,000,000 \$1,000,000 \$1,000,000 \$999,504 \$1,000,000 \$997,506 \$900,119 \$1,000,000 \$1,000,000	Partner Match \$1,804,067 \$3,366,000 \$1,026,892 \$2,052,971 \$2,155,025 \$3,719,159 \$1,043,425 \$2,058,910 \$2,117,625 \$1,241,905 \$3,478,100	Acres 2,134 1,303 5,590 3,108 8,532 1,528 3,991 16,239 974 43,132 2,669	for USFWS	Project Yes Yes No Partial Yes No No No Yes Yes
Boyles Island (16)  Delaware Bayshore Land Conservation Initiative - Phase I (12)  Glaciated Wetlands and Prairies of ND and MN - III (1)  Green Bay - Marquette Coastal (10)  Gum Cove (7)  Indianola WMA Wetland Habitat Enhancements (8)  James River Lowlands/Missouri Coteau Project - V (4)  Liner's Canal (17)  New Hampshire Great Bay Estuary, Phase VII (15)  North Dakota Northern Prairie Project II (3)  San Luis Valley Rio Grande Initiative IV (9)  South Carolina Wetlands Landscape Initiative I (2)	GA DE MN,ND WI LA MS SD LA NH ND CO SC	NAWCA Request \$900,000 \$1,000,000 \$1,000,000 \$1,000,000 \$999,504 \$1,000,000 \$997,506 \$900,119 \$1,000,000 \$1,000,000	Partner Match \$1,804,067 \$3,366,000 \$1,026,892 \$2,052,971 \$2,155,025 \$3,719,159 \$1,043,425 \$2,058,910 \$2,117,625 \$1,241,905 \$3,478,100 \$2,825,925	Acres 2,134 1,303 5,590 3,108 8,532 1,528 3,991 16,239 974 43,132 2,669 6,900	for USFWS	Project Yes Yes No Partial Yes No Yes No Yes Yes
Boyles Island (16)  Delaware Bayshore Land Conservation Initiative - Phase I (12)  Glaciated Wetlands and Prairies of ND and MN - III (1)  Green Bay - Marquette Coastal (10)  Gum Cove (7)  Indianola WMA Wetland Habitat Enhancements (8)  James River Lowlands/Missouri Coteau Project - V (4)  Liner's Canal (17)  New Hampshire Great Bay Estuary, Phase VII (15)  North Dakota Northern Prairie Project II (3)  San Luis Valley Rio Grande Initiative IV (9)  South Carolina Wetlands Landscape Initiative I (2)  Southeastern North Carolina Wetlands Initiative III (14)	GA  DE  MN,ND  WI  LA  MS  SD  LA  NH  ND  CO  SC  NC	NAWCA Request \$900,000 \$1,000,000 \$1,000,000 \$1,000,000 \$999,504 \$1,000,000 \$997,506 \$900,119 \$1,000,000 \$1,000,000 \$1,000,000	Partner Match \$1,804,067 \$3,366,000 \$1,026,892 \$2,052,971 \$2,155,025 \$3,719,159 \$1,043,425 \$2,058,910 \$2,117,625 \$1,241,905 \$3,478,100 \$2,825,925 \$2,900,000	Acres 2,134 1,303 5,590 3,108 8,532 1,528 3,991 16,239 974 43,132 2,669 6,900 3,125	for USFWS	Project Yes Yes No Partial Yes No No Yes Yes Yes Yes Yes Yes Yes
Boyles Island (16)  Delaware Bayshore Land Conservation Initiative - Phase I (12)  Glaciated Wetlands and Prairies of ND and MN - III (1)  Green Bay - Marquette Coastal (10)  Gum Cove (7)  Indianola WMA Wetland Habitat Enhancements (8)  James River Lowlands/Missouri Coteau Project - V (4)  Liner's Canal (17)  New Hampshire Great Bay Estuary, Phase VII (15)  North Dakota Northern Prairie Project II (3)  San Luis Valley Rio Grande Initiative IV (9)  South Carolina Wetlands Landscape Initiative I (2)  Southeastern North Carolina Wetlands Initiative III (14)  Southern San Joaquin Valley Wetland Habitat Project, Phase II (5)	GA DE MN,ND WI LA MS SD LA NH ND CO SC NC CA	NAWCA Request \$900,000 \$1,000,000 \$1,000,000 \$1,000,000 \$999,504 \$1,000,000 \$997,506 \$900,119 \$1,000,000 \$1,000,000 \$1,000,000	Partner Match \$1,804,067 \$3,366,000 \$1,026,892 \$2,052,971 \$2,155,025 \$3,719,159 \$1,043,425 \$2,058,910 \$2,117,625 \$1,241,905 \$3,478,100 \$2,825,925 \$2,900,000 \$1,819,191	Acres 2,134 1,303 5,590 3,108 8,532 1,528 3,991 16,239 974 43,132 2,669 6,900 3,125 3,016	for USFWS	Project Yes Yes No Partial Yes No No Yes Yes No
Boyles Island (16)  Delaware Bayshore Land Conservation Initiative - Phase I (12)  Glaciated Wetlands and Prairies of ND and MN - III (1)  Green Bay - Marquette Coastal (10)  Gum Cove (7)  Indianola WMA Wetland Habitat Enhancements (8)  James River Lowlands/Missouri Coteau Project - V (4)  Liner's Canal (17)  New Hampshire Great Bay Estuary, Phase VII (15)  North Dakota Northern Prairie Project II (3)  San Luis Valley Rio Grande Initiative IV (9)  South Carolina Wetlands Landscape Initiative I (2)  Southeastern North Carolina Wetlands Initiative III (14)  Southwest Wetland Initiative of Minnesota (SWIM) (6)	GA DE MN,ND WI LA MS SD LA NH ND CO SC NC CA MN	NAWCA Request \$900,000 \$1,000,000 \$1,000,000 \$1,000,000 \$1,000,000 \$999,504 \$1,000,000 \$997,506 \$900,119 \$1,000,000 \$1,000,000 \$1,000,000 \$1,000,000 \$1,000,000 \$1,000,000	Partner Match \$1,804,067 \$3,366,000 \$1,026,892 \$2,052,971 \$2,155,025 \$3,719,159 \$1,043,425 \$2,058,910 \$2,117,625 \$1,241,905 \$3,478,100 \$2,825,925 \$2,900,000 \$1,819,191 \$7,144,000	Acres 2,134 1,303 5,590 3,108 8,532 1,528 3,991 16,239 974 43,132 2,669 6,900 3,125 3,016 3,377	\$1,000,000	Project Yes Yes No Partial Yes No No Yes Yes No No No No Yes No No No Yes No
Boyles Island (16)  Delaware Bayshore Land Conservation Initiative - Phase I (12)  Glaciated Wetlands and Prairies of ND and MN - III (1)  Green Bay - Marquette Coastal (10)  Gum Cove (7)  Indianola WMA Wetland Habitat Enhancements (8)  James River Lowlands/Missouri Coteau Project - V (4)  Liner's Canal (17)  New Hampshire Great Bay Estuary, Phase VII (15)  North Dakota Northern Prairie Project II (3)  San Luis Valley Rio Grande Initiative IV (9)  South Carolina Wetlands Landscape Initiative II (14)  Southern San Joaquin Valley Wetland Habitat Project, Phase II (5)  Southwest Wetland Initiative of Minnesota (SWIM) (6)  Upper Green River (11)	GA  DE  MN,ND  WI  LA  MS  SD  LA  NH  ND  CO  SC  NC  CA  MN  WY	NAWCA Request \$900,000 \$1,000,000 \$1,000,000 \$1,000,000 \$1,000,000 \$999,504 \$1,000,000 \$997,506 \$900,119 \$1,000,000 \$1,000,000 \$1,000,000 \$1,000,000 \$1,000,000 \$1,000,000 \$1,000,000	Partner Match \$1,804,067 \$3,366,000 \$1,026,892 \$2,052,971 \$2,155,025 \$3,719,159 \$1,043,425 \$2,058,910 \$2,117,625 \$1,241,905 \$3,478,100 \$2,825,925 \$2,900,000 \$1,819,191 \$7,144,000 \$2,918,223	Acres 2,134 1,303 5,590 3,108 8,532 1,528 3,991 16,239 974 43,132 2,669 6,900 3,125 3,016 3,377 40,071	for USFWS	Project Yes Yes No Partial Yes No No Yes Yes No No No No Yes No No No No No No No
Boyles Island (16)  Delaware Bayshore Land Conservation Initiative - Phase I (12)  Glaciated Wetlands and Prairies of ND and MN - III (1)  Green Bay - Marquette Coastal (10)  Gum Cove (7)  Indianola WMA Wetland Habitat Enhancements (8)  James River Lowlands/Missouri Coteau Project - V (4)  Liner's Canal (17)  New Hampshire Great Bay Estuary, Phase VII (15)  North Dakota Northern Prairie Project II (3)  San Luis Valley Rio Grande Initiative IV (9)  South Carolina Wetlands Landscape Initiative I (2)  Southeastern North Carolina Wetlands Initiative III (14)  Southern San Joaquin Valley Wetland Habitat Project, Phase II (5)  Southwest Wetland Initiative of Minnesota (SWIM) (6)  Upper Green River (11)  Willamette Valley Partnership, I (13)	GA  DE  MN,ND  WI  LA  MS  SD  LA  NH  ND  CO  SC  NC  CA  MN  WY  OR	NAWCA Request \$900,000 \$1,000,000 \$1,000,000 \$1,000,000 \$999,504 \$1,000,000 \$997,506 \$900,119 \$1,000,000 \$1,000,000 \$1,000,000 \$1,000,000 \$1,000,000 \$1,000,000 \$1,000,000 \$1,000,000	Partner Match \$1,804,067 \$3,366,000 \$1,026,892 \$2,052,971 \$2,155,025 \$3,719,159 \$1,043,425 \$2,058,910 \$2,117,625 \$1,241,905 \$3,478,100 \$2,825,925 \$2,900,000 \$1,819,191 \$7,144,000 \$2,918,223 \$2,300,652	Acres 2,134 1,303 5,590 3,108 8,532 1,528 3,991 16,239 974 43,132 2,669 6,900 3,125 3,016 3,377 40,071 950	\$1,000,000	Project Yes Yes No Partial Yes No No Yes Yes No No No Yes No
Boyles Island (16)  Delaware Bayshore Land Conservation Initiative - Phase I (12)  Glaciated Wetlands and Prairies of ND and MN - III (1)  Green Bay - Marquette Coastal (10)  Gum Cove (7)  Indianola WMA Wetland Habitat Enhancements (8)  James River Lowlands/Missouri Coteau Project - V (4)  Liner's Canal (17)  New Hampshire Great Bay Estuary, Phase VII (15)  North Dakota Northern Prairie Project II (3)  San Luis Valley Rio Grande Initiative IV (9)  South Carolina Wetlands Landscape Initiative II (14)  Southern San Joaquin Valley Wetland Habitat Project, Phase II (5)  Southwest Wetland Initiative of Minnesota (SWIM) (6)  Upper Green River (11)	GA  DE  MN,ND  WI  LA  MS  SD  LA  NH  ND  CO  SC  NC  CA  MN  WY	NAWCA Request \$900,000 \$1,000,000 \$1,000,000 \$1,000,000 \$1,000,000 \$999,504 \$1,000,000 \$997,506 \$900,119 \$1,000,000 \$1,000,000 \$1,000,000 \$1,000,000 \$1,000,000 \$1,000,000 \$1,000,000	Partner Match \$1,804,067 \$3,366,000 \$1,026,892 \$2,052,971 \$2,155,025 \$3,719,159 \$1,043,425 \$2,058,910 \$2,117,625 \$1,241,905 \$3,478,100 \$2,825,925 \$2,900,000 \$1,819,191 \$7,144,000 \$2,918,223	Acres 2,134 1,303 5,590 3,108 8,532 1,528 3,991 16,239 974 43,132 2,669 6,900 3,125 3,016 3,377 40,071	\$1,000,000	Project Yes Yes No Partial Yes No No Yes Yes No No No Yes No No No Yes

Table 4. U.S. Wetlands Conservation Small Grant Proposals

						Grant	
Project Title	Grantee Organization	State	Grant Roquest	Partner Match	Acres	Funds for USFWS	Coastal Project
Alamo Beach Wetland Restoration and Enhancement	USFWS, Corpus Christi Ecological Field	TX	**************************************	\$90,000	273	<i>USFVVS</i>	Y
	Office						
Appalachia Ohio Wetlands	Buckeye Hills RC and D	OH	\$75,000	\$108,884	438	N	N
Bare Marsh Wetland Restoration - Coeur d'Alene River WMA	Idaho Department of Fish and Game	ID	\$30,000	\$30,000	430	N	N
Bark Camp Barrens, TN	Tennessee Wildlife Resources Agency	TN	\$75,000	\$367,500	200	N	N
Belgrade Wetlands Restoration	Belgrade Regional Conservation Alliance, Inc.	ME	\$75,000	\$75,000	2,716	N	Υ
Big Rivers Corridor Project	The Nature Conservancy	KY	\$75,000	\$222,951	385	N	N
Broad Brook Habitat Preservation	City of Northampton	MA	\$75,000	\$473,128	80	N	Υ
Chippewa Bay - St. Lawrence River IBA	Thousand Island Land Trust	NY	\$75,000	\$147,750	188	N	Υ
Coastal Palmetto Bay Habitat Restoration Project	National Park Service, The Institute for Regional Conservation	FL	\$75,000	\$58,000	371	N	Υ
Cooke Restoration - Pickerel Creek	Ducks Unlimited	ОН	\$75,000	\$215,264	98	N	Υ
Country Meadows Acquisition	Natural Lands Trust, Inc.	NJ	\$75,000	\$275,906	102	N	Υ
Deep Fork NWR	USFWS Deep Fork National Wildlife Refuge	OK	\$75,000	\$75,000	141	Υ	N
Detroit Lakes WMD Wetland Restoration - 2012	USFWS - Detroit Lakes Wetland Management District	MN	\$75,000	\$237,960	24,748	Υ	N
ECOHIO Wetland Restoration	Zoological Society of Cincinnati, Cincinnati Zoo and Botanical Garden	ОН	\$33,050	\$35,875	24	N	N
GCJV Mottled Duck Conservation Plan - Phase 6	Texas R.I.C.E.	TX	\$8,000	\$8,000	200	N	Υ
Glacial Ridge NWR Wetland Enhancements - 2012	USFWS - Glacial Ridge National Wildlife Refuge	MN	\$75,000	\$267,650	1,995	Υ	N
Grand Forks Prairie Project	USFWS	ND	\$55,000	\$55,000	153	Υ	N
Greater Summerhill IBA (Maneri)	Finger Lakes Land Trust, Inc.	NY	\$49,450	\$79,125	83	N	N
Horizon Habitat Enhancement	California Waterfowl Association	CA	\$75,000	\$75,000	70	N	N
Hurds Pond Focus Area Phase I: Hauk-Fry Property	Coastal Mountains Land Trust	ME	\$19,540	\$132,600	163	N	Υ
Joel Marsh Renovation	Wisconsin Department of Natural Resources	WI	\$75,000	\$175,000	150	N	N
Kandiyohi County Wetlands	Ducks Unlimited	MN	\$75,000	\$166,722	66	N	N
Maher Farms Restoration	California Waterfowl Association	CA	\$40,188	\$40,188	56	N	N
Maidstone Bends Floodplains	The Nature Conservancy	NH,VT	\$75,000	\$195,055	583	N	N
Mollicy Farms Wetland Restoration	The Nature Conservancy	LA	\$75,000	\$163,500	4,030	N	N
Morris Wetland Management District Wetland Restorations	USFWS - Morris Wetland Management District	MN	\$40,000	\$127,298	1,253	Υ	N
Natchaug Marsh Restoration Part 2	Connecticut Department of Environmental Protection	СТ	\$66,000	\$90,000	66	N	N
North Shore Land Acquisition - Worm	Flathead Land Trust	MT	\$75,000	\$355,000	190	N	N
Northeastern Indiana Wetland/Grassland Restoration Program, Phase III	Ducks Unlimited	IN	\$75,000	\$199,382	324	N	N
Northern Lakes Habitat Program	Wisconsin Department of Natural Resources	WI	\$68,750	\$578,150	1,514	N	Υ
Northwest Wisconsin Phase III	Ducks Unlimited	WI	\$75,000	\$88,052	418	N	N
Perley Mills	Loon Echo Land Trust, Inc	ME	\$75,000	\$150,000	870	N	Y
Pershing SWA Habitat Program	Wisconsin Department of Natural Resources	WI	\$75,000	\$251,592	2,330	N	N
Pymatuning Wildlife Management Area Wetland Project	Ducks Unlimited	PA	\$75,000	\$257,671	433	N	N
Republican River Restoration	Rocky Mountain Bird Observatory	CO,KS	\$75,000	\$50,500	213	N	N
River Raisin - Trachet Easement	Ducks Unlimited	MI	\$52,500	\$53,332	84	N	Υ
Robinson Rock Chute Wetland Habitat Improvement	Taylor County Conservation Board	IA	\$60,000	\$155,000	31	N	N
Rockrimmon Road Conservation Area	Southeast Land Trust of New Hampshire	NH	\$55,000	\$55,000	82	N	Υ
Rocky Gutter	Buzzards Bay Coalition	MA	\$75,000	\$225,000	350	N	Υ
Save the Bay Tidal Marsh Transition Zone Restoration Project: Eden Landing	Save the Bay	CA	\$75,000	\$75,000	50	N	Υ
Scuppernong River - Phase IV	Wisconsin Department of Natural Resources	WI	\$75,000	\$91,793	2,235	N	N
South Fork, Forked Deer River, TN	Tennessee Wildlife Resources Agency	TN	\$75,000	\$112,500	309	N	N
Sullivan Gulch Restoration	Oregon Parks and Recreation Department	OR	\$60,000	\$62,082	130	N	Υ
TNC NC Clay-Based Bays Project	The Nature Conservancy	NC	\$75,000	\$75,000	455	N	N
Twelve Mile Lake Wetland Project	Iowa Department of Natural Resources	IA	\$75,000	\$633,200	150	N	N
Wetland Enhancement and Restoration at Deal Island WMA	Maryland Department of Natural Resources	MD	\$66,400	\$118,600	2,916	N	Υ
			\$3,028,878	\$7,575,209	52,145		

Table 5. Canadian Wetlands (	GUIISEI VALII	on Proposais						
Title (Rank)	Province	Recipient	NAWCA Request	Partner Match	Other Contributions*	Securement Acres	Enhancement Acres	Managemen Acre
British Columbia Pacific Coast and Canadian Intermountain Conservation Program (3)	AB,BC	Ducks Unlimited Canada	\$1,752,456	\$1,752,456	\$200,000	785	475	392,600
Canadian Prairie/Parkland and Western Boreal Habitat Program (1)	AB,BC,MB NT,SK,YT	, Ducks Unlimited Canada	\$12,729,955	\$12,729,955	\$3,000,000	14,164	6,693	4,788,76
Ducks Unlimited Canada/ Eastern Habitat JV Wetlands Conservation (2)	NB,NF,NS, ON,PE,QC	Ducks Unlimited Canada	\$2,979,175	\$2,979,175	\$4,283,000	2,266	2,476	1,034,21
NCC Atlantic: Protecting Wetland and Upland Habitat, Eastern Habitat JV (5)	NB,NF,NS, PE	Nature Conservancy of Canada	\$811,589	\$973,411	\$30,000	1,500		24,24
NCC British Columbia: Canadian Intermountain JV and Pacific Coast JV Wetland-Associated Migratory Bird Habitat Conservation (8)	BC	Nature Conservancy of Canada	\$371,012	\$400,000	\$837,184	15	78	4,83
NCC Ontario: Great Lakes Basin Wetland Habitat Conservation Project, Eastern Habitat JV (9)	ON	Nature Conservancy of Canada	\$92,753	\$100,000	\$40,000	254		1,69
NCC Prairies: Protecting Wetlands and Uplands, Prairie Habitat JV (7)	AB,MB,SK	Nature Conservancy of Canada	\$556,518	\$585,506	\$367,000	2,280	133	53,52
NCC Québec: Protecting Wetland and Upland Habitat, Eastern Habitat JV (4)	QB	Nature Conservancy of Canada	\$811,589	\$875,000	\$970,000	1,115		40,00
Potholes Plus Project (6)	MB	Manitoba Habitat Heritage Corporation	\$566,518	\$566,518	\$432,900	4,390	120	123,19
Number of Projects: 9			\$20,671,565	\$20,962,021	\$10,160,084	26,769	9,975	6,463,08
*These funds include funding contri AB Alberta BC British Columbia MB Manitoba	NB N NF N NS N	lew Brunswick Iewfoundland/Labrad Iova Scotia	NT	Northwest '	Territory	QB Q SK S	eatch funding Luebec Gaskatchewan ukon Territory	
Table 6. Mexican Wetlands C	onservatio	n Proposais	Applicant Organization	State	NAW Requ		rtner ution T	otal Acre
Conservation of the Pacific Brant W Wetlands, Baja California, Phase II		tat in the Vizcaino	Pronatura Northwest	Baja CA	<u>_</u>			
Habit Protection for Migratory Birds Almejas Wetland Complex, Phase II	s in the Bahia	Magdalena-	Pronatura Northwest	Baja CA	South \$470,4	29 \$1,021	,794 \$1,492,	223 1,23
Land Protection for Migratory Water Phase III (1)		Madre,	Pronatura Northwest	Tamaulip	as \$348,5	500 \$385	,938 \$734,	438 9,38
Multi-Institutional Initiative for the ( Management of Cuitzeo Lake, Mich			Ducks Unlimited of Mexico	Michoac	an \$478,8	367 <b>\$</b> 9,144	,174 \$9,623,	041 4,01
Protection and Sustainable Use of ( and Other Migratory Birds in North			Terra Peninsula	Baja CA Sonora	North, \$89,1	00 \$126	,900 \$216,	000 12
Protection, Ecological Enhancemer Santiaguillos, Phase II (7)	nt and Manage	ement of Laguna	Pronatura Northeast	Durango	\$198,1	00 \$234	,850 \$432,	950 4,94
Restoration of Freshwater Wetland Waterfowl in Tamaulipas (2)	s as Habitat fo	r Migratory	Ducks Unlimited of Mexico	Tamaulip	as \$232,2	99 \$242	,180 \$474,	479 1,710
Restoring Habitat for Migratory Wa	terhirds in the	Colorado	Pronatura	Baja CA	North, \$441,8	376 \$596	,018 \$1,037,	894 1,129

Totals:

\$2,463,084

\$12,115,987

27,489

\$14,579,071

# Membership of the Migratory Bird Conservation Commission

Secretary to the Commission	Rudolph Dieffenbach																			Arthur A. Riemer									Albert J. Rissman								F.G.Spoden Jr.				
rt of the House	Ernest R. Ackerman			August H. Andresen	Roy O. Woodruff	Chester C. Bolton			James Wolfenden							Walter E. Brehm								August H. Andresen						Leon H. Gavin						George A. Gooding	Silvio O. Conte				
Members on Part of the House	Sam D. McReynolds											John J. Cochran							Frank M. Karsten																						John D. Dingell
rt of the Senate	Peter Norbeck								Charles L. McNary							Vacant	C. Wayland Brooks				Raymond E. Baldwin	Vacant	John W. Bricker								Roman L. Hruska										Henry L. Bellman
Members on Part of the Senate	Harry B. Hawes				Key Pittman								George L. Radcliffe						A. Willis Robertson									Thomas C. Hennings, Jr.					Lee Metcalf								
Administrator of EPA <sup>5</sup>																																									
Secretary of Transportation⁴																																								Alan S. Boyd	John A. Volpe
Secretary of Commerce³	Robert P. Lamont				Daniel C. Roper						Harry L. Hopkins		Jessie H. Jones				Henry A. Wallace		W. Averell Harriman	Charles W. Sawyer					Sinclair Weeks						Lewis L. Strauss	Frederick H. Meuller	Luther H. Hodges				John T. Connor		Alexander B. Trowbridge		
Secretary of Agriculture²	Arthur M. Hyde				Henry A. Wallace								Claude R. Wickard				Clinton P. Anderson			Charles F. Brannon					Ezra Taft Benson								Orville L. Freeman								Clifford M. Hardin
Secretary of the Interior¹	Roy L. Wilbur				Harold L. Ickes													Julius A. Krug				Oscar L. Chapman			Douglas McKay			Fred A. Seaton					Stewart L. Udall								Walter J. Hickel
Fiscal Year	1929	1930	1931	1932	1933	1934	1935	1936	1937	1938	1939	1940	1941	1942	1943	1944	1945	1946	1947	1948	1949	1950	1951	1952	1953	1954	1955	1956	1957	1958	1959	1960	1961	1962	1963	1964	1965	1966	1967	1968	1969

Staniary   Earl L. Bintz   Canada S. Brinegar   Canada S. Burinegar   Canada S. Burinegar   Brook Adams   Brook Adams   Canada H. Pryor			Moltar B Ma Allastar
Stanley Hothe way   William T Coleman   Brook Adams   Floyd K Hasbell			
Stuniory Andreway         William T. Coloman         Brook Address         Floration           Cecil D. Aadrius         Bob Bergland         Brook Address         Floration           James B. Wart         James B. Block         David H. Pryor           William P. Durk         Brook Address         David H. Pryor           Donald Hodel         Richard Lyng         David H. Pryor           Manuel Ligian Jc         Clark         David H. Pryor           Manuel Ligian Jc         Clark         David H. Pryor           Broce Babbit         Manuel Ligian Jc         Clark Mission           Broce Babbit         Miles Browner         Libra B. Browner           Broce Babbit         Amm M. Verseman         Canol M. Browner           Broce Babbit         Amm M. Verseman         Canol M. Browner           British Morton         Miles Johannes J. Vilsack         Miles Johannes D. Librason           British Morton         Brownert L. Salacar         Miles Johannes J. Vilsack	Claude S. Brinegar		
Standary Hathway         William I Codeman         Quantity It Burdick           Cecil D. Andrius         Babe Bergland         Brook Adams         Frond IK Haskell           Cecil D. Andrius S. Kleppe         Neil Galdachmidt         Drowl H. Ryour           James G. Watt         James B. Rock         Drowl H. Bryour         Drowl H. Pryour           Drowald Hodel         Richard Lyng         James Barnley IV         Amount I. School           British D. Bark         Manuel Lisjan Jr.         Chrol M. Browner         John B. Browner           British B. British D. Daniel R. Gitchman         James Barnley IV         John B. Browner           British D. Daniel R. Gitchman         Ami M. Weneman         Ami M. Weneman         John B. Browner           British B. Salozar         Ami M. Weneman         Ami M. Weneman         Ami M. Weneman           British B. Salozar         British B. Jackson         British B. Jackson           British B. Salozar         British B. Jackson         British B. Lincoin           British B. Salozar         British B. Jackson         British B. Lincoin           British B. Jackson         British B. Jackson         British B. Jackson			
Thomas & Reippe         Brook Adons         FloydK Haskell           James B. Want         James R. Block         Drew Lewis         David H. Pryor           William P. Clark         Britabeth H. Dole         Britabeth H. Dole         Britabeth H. Pryor           William P. Clark         Britabeth H. Dole         Britabeth H. Dole         Britabeth H. Pryor           Manuel Ligin Jr.         Clayon Vourter         Samuel K. Skinner         William K. Reilly           Britabeth H. Bodel         Mile Espy         Carol M. Browner         John B. Breaux           Britabeth E. Saphiti         Amm M. Venerian         Carol M. Browner         John B. Breaux           Britabeth C. Salaser         Amm M. Venerian         Michael O. Levolt         Michael O. Levolt           Britabeth L. Salaser         Thomas J. Vilsack         Britabeth L. Johnson         Mink Pryor		ntin N. Burdick	
Cecil D Andrius         Bob Bergland         Brook Adams         Floyd K Haskell           James G. Watt         James R. Block         Drew Lewyls         Florabeth H. Dote           William P. Clark         Efficabeth H. Dote         Efficabeth H. Dote           Donald Hodel         Richard Lyng         James Burnley IV           Manuel Lujan Jr.         Clayforn Yeutter         Samuel K. Skinner           Bruce Babbitt         Mike Espy         Line Repair           Bruce Babbitt         Mike Espy         Line Repair           Bruce Babbitt         Mike Espy         Line Repair           Bruce Babbitt         Mike Clickman         Carol Mi Browner           Bruce Babbitt         Mike Clickman         Line Repair           Bruce Babbitt         Mike Johanns         Line Repair           Bruce Babbitt         Mike Johanns         Stephan L. Johnson           Bruce Babbitt         Michael O. Leavitt           Bruce Babbitt         Mike Johanns         Stephan L. Johnson           Bruce Babbitt         Michael O. Leavitt           Bruce Babbitt         Michael O. Leavitt           Bruce Babbitt         Michael O. Leavitt           Bruce Babbitt         Mike Johanns           Bruce Babbitt         Michael O. Leavit			
James C. Wat         James R. Block         Draw Lawis         Draw of H. Pyper           William P. Cark         Elizabeth H. Dole         Elizabeth H. Dole           William P. Cark         James Burnley IV         American June           Manuel Lujen Jt.         Claytor Veuter         Samuel K. Skriner           Bruce Babbitt         Wile Espy         Carol M. Browner           Bruce Babbitt         Mike Espy         Carol M. Browner           Bruce Babbitt         Adart M. Vereman         John B. Breaux           Bruce Babbitt         Adart M. Vereman         Carol M. Browner           Bruce Babbitt         Adart M. Vereman         John B. Breaux           Bruce Babbitt         Adart M. Vereman         John B. Breaux           Bruce Babbitt         Adart M. Vereman         Samuel K. Skriner           Bruce Babbitt         Adart M. Vereman         John B. Breaux           Bruce Babbitt         Adart M. Vereman         Samuel K. Skriner           Bruce Babbitt         Adart M. Vereman         John B. Breaux           Bruce Babbitt </td <td></td> <td>yd K. Haskell</td> <td></td>		yd K. Haskell	
James 6, Mart         James B Block         Drew Lawis         Drawd H, Pryor           Jumes 6, Mart         Septend Lymin         Elizabeth H, Dole         Drawd H, Pryor           William P, Click         Bricherd Lymin         James Burniey IV         American Lymin           Manuel Lujan Jr.         Clayon Yeuter         Samuel K, Skinner         American Lymin           Brice Babist         Mile Espy         Carol M, Browner         John B, Breaux           Brice Babist         American M, Veneman         Carol M, Browner         John B, Breaux           Gale Norton         American M, Veneman         Carol M, Browner         John B, Breaux           Dirk Kempthorne         Mile Johanns         Stephen L, Johnson         Blanche L, Lincelin           Brick Kemeth L, Salazar         Thomas J, Vilsack         Mank Pryor			
Manuel Lujan Jc Clayour Youter Samuel K. Skinner William K. Relity  Bruce Babbitt Mile Espy  Carol M. Browner  Cale Norton Ann M. Venenan Ohrishier D. Lisa P. Jahnson Blanche L. Licoln  Dirk Kempthorne Elevand Schafer  Kemmeth L. Salazar Thomas J. Vilsack  Mark Pryor  Mark Pryor  Mark Pryor  Mark Pryor  Mark Pryor		avid H. Pryor	
James G, Watt   James R, Block   Drow Lewis   Elizabeth H, Dole			
William P. Clark  Donald Hode  Richard Lyng  Manuel Lujan Jr.  Clayton Yeutter  Bruce Babbitt  Mike Espy  Daniel R. Glickman  Carol M. Browner  Carol M. Browner  Mike Johanns  Mike Johanns  Dirk Kempthorne  Edward Schaler  Edward Schaler  Labrics Babbitt  Mike Johanns  Wilsack  Lisa P. Jackson  Lisa P. Jackson	Drew Lewis	Thad Cochran	
William P. Clark  Donald Hodel Richard Lyng  Manuel Lujan Jr. Clayton Yeutter Samuel K. Skinner William K. Reilly  Edward R. Madigan  Bruce Babbitt Mike Espy  Daniel R. Glickman  Carol M. Browner  Mike Johanns  Dirk Kempthorne  Edward Schafer  Kenneth I. Salazar  Thomas J. Vilsack  Thomas J. Vilsack  Lisa P. Jackson			
William P. Clark  Donald Hodel Richard Lyng  Manuel Lujan Jr. Clayton Yeutter Samuel K. Skinner  Bruce Babbit Mike Espy  Bruce Babbit Mike Espy  Carol M. Browner  Christine Todd-Whitman  Christine Todd-Whitman  Michael O. Leavitt  Kenneth L. Salazar  Kenneth L. Salazar  Thomas J. Visack  Lisa P. Jackson	Elizabeth H. Dole		
Bruce Babit Mike Espy   Clayton Yeuter   Samuel K. Skinner   Wylliam K. Reilly			
Richard Lyng  Manuel Lujan Jr. Glayton Yeutter Samuel K. Skinner  Edward R. Madigan  Bruce Babbitt Mike Espy  Bruce Babbitt Mike Espy  Carol M. Browner  Carol M. Browner  Christine Todd-Whitman  Mike Johanns  Dirk Kempthorne  Kenneth L. Salazar Thomas J. Visack  Lisa P. Jackson			
Manuel Lujan Jr. Clayton Yeutter Samuel K. Skinner William K. Reilly Edward R. Madigan Bruce Babbitt Mike Espy Daniel R. Glickman Gale Norton Ann M. Veneman Christine Todd -Whitman Dirk Kempthorne Mike Johanns Stephen L. Johnson Dirk Kemeth L. Salazar Thomas J. Visack Lisa P. Jackson			William F. Hartwig
Manuel Lujan Jr. Clayton Yeutter Samuel K. Skinner Samuel K. Skinner William K. Reilly Etward R. Madigan  Bruce Babbitt Mike Espy  Bruce Babbitt Mike Espy  Carol M. Browner  Carol M. Browner  Carol M. Browner  Carol M. Browner  Mike Johanns  Mike Johanns  Dirk Kempthorne  Edward Schafer  Kenneth L. Salazar  Thomas J. Vilsack  Lisa P. Jackson  Lisa P. Jackson			
Manuel Lujan Jr. Clayton Yeuter Samuel K. Skinner Wriliam K. Reilly Edward R. Madigan  Bruce Babbitt Mike Espy Carol M. Browner Carol M. Brown	James Burnley IV		
Bruce Babbitt Mike Espy  Bruce Babbitt Mike Espy  Carol M. Browner  Gale Norton Ann M. Veneman  Gale Norton Ann M. Veneman  Christine ToddWhitman  Michael O. Leavitt  Michael O. Leavitt  Edward Schafer  Edward Schafer  Kenneth L. Salazar  Thomas J. Vilsack  Lisa P. Jackson	Samuel K. Skinner		
Edward R. Madigan  Bruce Babbitt Mike Espy  Daniel R. Glickman  Gale Norton Ann M. Veneman Christine Todd-Whitman  Gale Norton Mike Johanns Mike Johanns  Dirk Kempthorne Edward Schafer  Kenneth L. Salazar Thomas J. Vilsack L. Johnson  Christine Todd-Whitman  Lisa P. Jackson  Lisa P. Jackson	William K. Reilly		
Bruce Babbitt Mike Espy Carol M. Browner  Daniel R. Glickman  Gale Norton Ann M. Veneman Christine Todd-Whitman  Dirk Kempthorne Mike Johanns Stephen L. Johnson  Dirk Kempthorne Edward Schafer Stephen L. Johnson  Dirk Kenneth L. Salazar Thomas J. Vilsack Lisa P. Jackson		Rich	Richard T. Schulze
Bruce Babbitt Mike Espy Carol M. Browner  Gale Norton Ann M. Veneman Christine Todd-Whitman  Gale Norton Ann M. Veneman Mike Johanns  Dirk Kempthorne Mike Johanns  Edward Schafer Stephen L. Johnson  Dirk Kempthorne Stephen Chans  Kenneth L. Salazar Thomas J. Vilsack  Kenneth L. Salazar Thomas J. Vilsack  Carol M. Browner  Mike Johanns  Edward Schafer  Edward Schafer  Edward Schafer  Edward Schafer  Edward Schafer  Carol M. Browner  Christine Todd-Whitman  Mike Johanns  Stephen L. Johnson  Stephen L. Johnson  Orive Stephen L. Johnson  Carol M. Browner  Christine Todd-Whitman			Geoffrey L. Haskett
Gale Norton Ann M. Veneman Christine Todd-Whitman Mike Johanns Mike Johanns Stephen L. Johnson Dirk Kempthorne Edward Schafer Edward Schafer Lisa P. Jackson Lisa P. Jackson Christine Todd-Whitman Mike Johanns Stephen L. Johnson Stephen L. Johnson Stephen L. Johnson Christine Todd-Whitman Mike Johanns J. Vilsack Lisa P. Jackson L. Johnson Christine Todd-Whitman Mike Johanns J. Vilsack L. Salazar Thomas J. Vilsack Lisa P. Jackson L. Johnson L. Salazar Thomas J. Vilsack L. Salazar L. Johnson L	Carol M. Browner		Curt Weldon
Gale Norton Ann M. Veneman Christine Todd-Whitman  Mike Johanns Mike Johnson Stephen L. Johnson  Dirk Kempthorne Edward Schafer Edward Schafer  Kenneth L. Salazar Thomas J. Vilsack Lisa P. Jackson			
Gale Norton Ann M. Veneman Christine Todd-Whitman Mike Johanns Mike Johanns Stephen L. Johnson Dirk Kempthorne Edward Schafer Kenneth L. Salazar Thomas J. Vilsack Lisa P. Jackson			Jeffrey M. Donahoe
Gale Norton Ann M. Veneman Christine Todd-Whitman Michael O. Leavitt  Mike Johanns Mike Johnson Stephen L. Johnson  Dirk Kempthorne Edward Schafer Lisa P. Jackson  Kenneth L. Salazar Thomas J. Vilsack Lisa P. Jackson	0 P	hn B. Breaux	
Gale Norton Ann M. Veneman Christine Todd-Whitman Mike Johanns Mike Johanns Stephen L. Johnson Dirk Kempthorne Edward Schafer Kenneth L. Salazar Thomas J. Vilsack Lisa P. Jackson			
Gale Norton Ann M. Veneman Christine Todd-Whitman  Mike Johanns Mike Johanns Stephen L. Johnson  Dirk Kempthorne Edward Schafer  Kenneth L. Salazar Thomas J. Vilsack Lisa P. Jackson			
Gale Norton Ann M. Veneman Christine Todd-Whitman Mike Johanns Mike Johanns Stephen L. Johnson Dirk Kempthorne Edward Schafer Edward Schafer Lisa P. Jackson Lisa P. Jackson			
Gale Norton Ann M. Veneman Christine Todd-Whitman  Mike Johanns Mike Johanns Stephen L. Johnson  Dirk Kempthorne Edward Schafer Edward Schafer  Kenneth L. Salazar Thomas J. Vilsack Lisa P. Jackson			
Michael O. Leavitt  Dirk Kempthorne  Edward Schafer  Kenneth L. Salazar Thomas J. Vilsack  Lisa P. Jackson	Christine Todd-Whitman		
Michael O. Leavitt  Dirk Kempthorne  Dirk Kempthorne  Edward Schafer  Kenneth L. Salazar  Thomas J. Vilsack  Lisa P. Jackson			
Dirk Kempthorne  Dirk Kempthorne  Edward Schafer  Kenneth L. Salazar Thomas J. Vilsack  Lisa P. Jackson	Michael O. Leavitt		A. Eric Alvarez
Dirk Kempthorne  Dirk Kempthorne  Edward Schafer  Kenneth L. Salazar Thomas J. Vilsack  Lisa P. Jackson			
Dirk Kempthorne  Edward Schafer  Kenneth L. Salazar Thomas J. Vilsack  Lisa P. Jackson		ıche L. Lincoln	
Kenneth L. Salazar Thomas J. Vilsack Lisa P. Jackson			
Kenneth L. Salazar Thomas J. Vilsack Lisa P. Jackson		Way	Wayne T. Gilchrest
Kenneth L. Salazar Thomas J. Vilsack Lisa P. Jackson			
Il control of the Con	Lisa P. Jackson	Rob	Robert J. Wittman
0.1111			
D 11. 11		Mark Pryor	
1			
2013 Saliy Jewell	Gina McCarthy		

4. Member, March 2, 1968 to December 12, 1989 5. Member, December 13, 1989 to date

U.S. Department of the Interior U.S. Fish and Wildlife Service Division of Realty realty.fws.gov

### November 2014



