
U.S. Fish & Wildlife Service

# **FY 2015 Annual Report** *Migratory Bird Conservation Commission*





**On the Cover:** Pair of ruddy ducks. Painting by Jennifer Miller for the 2015–2016 Federal Duck Stamp.

Illustrations: Bob Hines

## **Table of Contents**

The Service's Legacy of Conserving Migratory Waterfowl Habitat2
The Migratory Bird Conservation Commission
The Migratory Bird Conservation Fund4
MBCF Collections and Obligations for Fiscal Year 2015
MBCF Land Acquisitions for Fiscal Year 2015
Migratory Bird Conservation Act: MBCC Approvals for Fiscal Year 20158
Migratory Bird Conservation Act: New Area Boundary and Boundary Addition Approvals for Fiscal Year 20159
New Area Boundary Approval and Map10
Boundary Addition Approvals and Maps12
Status of Wetlands Conservation Projects for Migratory Bird Conservation 24
Migratory Bird Refuges Map25
Table 1. Migratory Bird Refuges    26
Wetland Management Districts Map35
Table 2. Waterfowl Production Areas    36
The National Wildlife Refuge System: Public Hunting and Fishing         42
Lands Opened and Expanded for Public Hunting and Fishing for Fiscal Year $201543$
Table 3. National Wildlife Refuge Hunting Expansions    44
Table 4. Waterfowl Production Area Hunting Expansions.    45
Lands Closed for Public Hunting and Fishing for Fiscal Year 2015
Status of Public Hunting and Fishing on Lands Acquired in Fiscal Year 201547
North American Wetlands Conservation Act Grants: Summary of MBCC
Approvals for Fiscal Year 2015    48
Table 5. U.S. Wetlands Conservation Standard Grants    49
Table 6. U.S. Wetlands Conservation Small Grants    51
Table 7. Canadian Wetlands Conservation Standard Grants.    52
Table 8. Mexican Wetlands Conservation Standard Grants.    53

### 

## The Service's Legacy of Conserving Migratory Waterfowl Habitat

For more than 80 years, the Migratory Bird Conservation Program and the Federal Duck Stamp Program have helped secure key habitats to sustain migratory bird populations. These programs protect wetlands, which help dissipate storm water runoff, purify water supplies, and store flood water. As we look forward to the continuing conservation of these critical resources, we find inspiration in these programs' extraordinary history of success.

At the turn of the 20th century, overeager hunters and the commercial demand for meat and feathers had decimated waterfowl populations. At the same time, periodic droughts caused wetlands and other valuable waterfowl habitat to disappear. In the late 1920s, conservationists, hunters, and government officials worked together to create the Migratory Bird Conservation Act, which Congress passed in 1929. This landmark legislation authorized the Federal government to acquire and permanently protect wetlands for waterfowl. It also created the Migratory Bird Conservation Commission—composed of Federal and State officials—to consider and approve proposals for land acquisition to conserve migratory waterfowl habitat.

Although the Act gave the Federal Government authority to create migratory bird refuges, it did not provide a permanent source of acquisition funding. This problem was addressed in the 1930s when President Franklin D. Roosevelt appointed Jay N. "Ding" Darling, a nationally known wildlife conservationist and political cartoonist, to serve as the Chief of the Bureau of Biological Survey. Darling was instrumental in the creation of a stamp, to be purchased by all waterfowl hunters, that would generate funds to pay for the acquisition of waterfowl habitat. In 1934, Congress passed the Migratory Bird Hunting and Conservation Stamp Act, which requires all hunters older than 16 to purchase and possess a Federal Duck Stamp while hunting waterfowl.

Revenues from Duck Stamp sales are deposited into the Migratory Bird Conservation Fund. The Fund also includes import duties collected on arms and ammunition, and any appropriations from the Wetlands Loan Act, which Congress authorized in 1961 as an advance of funds against future revenues from the sale of Duck Stamps. The Fund is further supplemented by the proceeds from the sale of products and from rights-of-way granted across national wildlife refuges, disposals of refuge land, and reverted Federal Aid funds.

Since 1934, the Service has spent more than 1.3 billion Migratory Bird Conservation Fund dollars to permanently protect more than 5.7 million acres of important waterfowl habitat, including more than three million acres of Waterfowl Production Areas (WPAs) in the U.S. Prairie Pothole Region. In fiscal year 2015 alone, the Service used more than \$55 million from the Migratory Bird Conservation Fund to protect more than 7,000 acres of waterfowl habitat at migratory bird refuges and more than 41,000 acres in the Prairie Pothole Region, by fee purchase, lease, or easement.

Today, as in the past, the Migratory Bird **Conservation Program and the Federal** Duck Stamp Program depend on the support of people who understand and connect with our natural world-people who understand the importance of our wildlife resources and take action. What can you do? Buy a Federal Duck Stamp. Tell people how important Federal Duck Stamps are to ensuring healthy populations of all migratory birds and other wildlife. For more information, visit our Federal Duck Stamp Web site <www. fws.gov/duckstamps/> or our Division of Realty Web site <www.fws.gov/refuges/ realty>.

## The Migratory Bird Conservation Commission

## Section 2 of the Migratory Bird Conservation Act of 1929 established the Migratory Bird Conservation Commission. It reads as follows:

Section 2, as amended. A commission to be known as the Migratory Bird Conservation Commission, consisting of the Secretary of the Interior, as chairman, the Administrator of the Environmental Protection Agency, the Secretary of Agriculture, and two Members of the Senate, to be selected by the President of the Senate, and two Members of the House of Representatives to be selected by the Speaker, is created and authorized to consider and pass upon any area of land, water, or land and water that may be recommended by the Secretary of the Interior for purchase or rental under this subchapter, and to fix the price or prices at which such area may be purchased or rented; and no purchase or rental shall be made of any such area until it has been duly approved for purchase or rental by said commission. Any Member of the House of Representatives who is a

Additional Responsibility: In 1989, the Commission acquired the additional responsibility of approving project funding under the North American Wetlands Conservation Act. This Act provides Federal funding to encourage partnerships to protect, enhance, restore,

ees under this subchapter, of areas in his or State. For purposes of this subchapter, the purchase or rental of any area of land, water, or land and water includes the purchase or rental of any interest in any such area of land, water, or land and water. and manage wetlands and other habitats for migratory birds and other fish and wildlife. The North American Wetlands Conservation Council, which was created

by the legislation, submits project

recommendations to the Commission for

member of the commission, if reelected

to the succeeding Congress, may serve

on the commission notwithstanding the

expiration of a Congress. Any vacancy on

the commission shall be filled in the same manner as the original appointment.

committed the administration of its game

laws, or his authorized representative,

department, the governor thereof, or

and in a State having no such branch or

his authorized representative, shall be a

member ex officio of said commission for

the purpose of considering and voting on

all questions relating to the acquisition,

The ranking officer of the branch

or department of a State to which is

#### 2015 Membership

Hon. Sally Jewell Secretary of the Interior, Chair

Hon. Tom Vilsack Secretary of Agriculture

Hon. Gina McCarthy Administrator, Environmental Protection Agency

Hon. Thad Cochran Senator from Mississippi Hon. Martin Heinrich Senator from New Mexico

funding approval.

Hon. Robert J. Wittman Representative from Virginia

Hon. Mike Thompson Representative from California

A Eric Alvarez Secretary to the Commission Telephone: 703/358-1716

## **The Migratory Bird Conservation Fund**

The Migratory Bird Hunting and Conservation Stamp Act of March 18, 1934 (Duck Stamp Act), created the Migratory Bird Conservation Fund (MBCF) to provide the Department of the Interior with monies to acquire migratory bird habitat.

There are three major sources of funds deposited into the MBCF account. The most well-known source is the revenue received from the sale of Migratory Bird Hunting and Conservation Stamps, commonly known as Duck Stamps, as provided for under the Duck Stamp Act. The other two major sources include appropriations authorized by the Wetlands Loan Act of October 4, 1961, as amended, and import duties collected on arms and ammunition, as provided for under the Emergency Wetlands Resources Act of 1986. The MBCF is further supplemented by the proceeds from the sale of products and from rights-of-way granted across national wildlife refuges, disposals of refuge land, and reverted Federal Aid funds.

The MBCF finances two Fish and Wildlife Service land acquisition programs that are administered by the Division of Realty. The first program acquires waterfowl habitat in major migratory bird conservation areas under the authority of the Migratory Bird Conservation Act of 1929 (MBCA). The second program acquires small natural wetlands, grasslands, and interests in wetlands and grasslands, known as Waterfowl Production Areas (WPAs), under the authority of the Duck Stamp Act. WPAs are located primarily in the Prairie Pothole Region of the upper Midwest region of the United States.

In accordance with the Federal Duck Stamp Act of 2014 (Pub. L. 113-264), which amended the Duck Stamp Act, all amounts in excess of \$15 received from the sale of each Duck Stamp are deposited into a MBCF subaccount that can only be used for conservation easement acquisition. This Act also established reporting requirements for MBCF expenditures, and requires the Service to identify areas open and closed to hunting and fishing.

Fiscal year 2015 collections totaled \$75,299,617, including \$12,136,401 from fiscal year 2014 carryover and \$4,956,526 in returned fiscal year 2014 sequestration funding. Of the total, \$69,774,705 was available for obligation during fiscal year 2015, including \$69,163,990 from MBCF collections and \$610,715 in reverted Federal Aid Wildlife Restoration grant money. The remaining funds, deposited at the end of the fiscal year, will carry over for use in fiscal year 2016, along with other unobligated funds.

Fiscal year 2015 obligations for MBCF land acquisition totaled \$66,077,620. Obligations included \$15,667,245 to acquire lands at migratory bird refuges, and \$48,278,225 to acquire WPAs. Printing expenses for the Federal Duck Stamp and other overhead costs make up the remaining \$2,132,151. The unobligated balance of \$9,221,997, along with \$4,535,605 in returned sequestered fiscal year 2015 funding, will be available for obligation during fiscal year 2016.

Total Collections		\$75,299,617
Sequestered FY 2015 Funds***		(\$4,535,605)
End of FY Deposit: Federal Duck Stamps		\$20,765
End of FY Deposit: Import Duties		\$10,039,752
Funding Available for Obligation	\$69,774,705	\$69,774,705
Reverted Federal Aid Funds	\$610,715	\$610,715
MBCF Collections (as of 9/10/2015)	\$69,163,990	\$69,163,990
Proceeds from Land Sales	\$127,280	\$127,280
Proceeds from Right-of-Way Permits	\$1,369,239	\$1,369,239
Import Duties on Arms/Ammunition	\$25,684,154	\$25,684,154
Federal Duck Stamps	\$24,890,389	\$24,890,389
Return of Sequestered FY 2014 Funds***	\$4,956,526	\$4,956,526
Carryover from FY 2014	\$12,136,401	\$12,136,401
	Funding Available For Obligation (as of 9/10/2015)	<i>Total Funding</i> (as of 9/30/2015)
MBCF Collections for Fiscal Year 2015		

#### **MBCF Obligations for Fiscal Year 2015**

Funding Obligated

Land Acquisition Costs	
Refuge Land Costs*	(\$11,063,799)
Refuge Easement Costs*	(\$880,900)
Refuge Acquisition Costs**	(\$3,722,546)
WPA Land Costs*	(\$694,508)
WPA Easement Costs*	(\$41,503,623)
WPA Acquisition Costs**	(\$6,080,094)
Overhead Costs	
MBCC Meeting Expenses	(\$6,617)
U.S. Postal Service Duck Stamp Costs	(\$625,162)
National Realty Space Costs	(\$454,485)
Enterprise Shared Costs	(\$1,045,886)
Total Obligations	(\$66,077,620)

#### **MBCF Funding for Obligation in Fiscal Year 2016**

	Funding for FY 2016
FY 2015 Total Funding (Collections)	\$75,299,617
FY 2015 Total Obligations	(\$66,077,620)
Carryover into FY 2016	\$9,221,997
Return of Sequestered FY 2015 Funds***	\$4,535,605
Total Funding for Obligation in FY 2016	\$13,757,602

\* Payments to landowners for a real property interest.

\*\* Includes incidental costs for contracted appraisals, surveys, title work, etc., and salaries for Realty personnel (Realty Specialists, Legal Instruments Examiners, etc.) working on MBCF land acquisitions. \*\*\* Per the MBCA and section 251A of the Balanced Budget and Emergency Deficit Control Act, 2 U.S.C. 901a, a portion of the MBCF is sequestered each year and then returned the following year.

#### **Refuge Acquisition Program**

Fee Title Acquisitions			
Area	State	Acres	Cost
Bear River NWR	Utah	359	\$1,080,400
Black Bayou Lake NWR	Louisiana	804	\$2,010,350
Blackwater NWR	Maryland	510	\$1,275,000
Cache River NWR	Arkansas	909	\$2,000,000
Red River NWR	Louisiana	1,456	\$1,930,000
San Bernard NWR	Texas	408	\$1,197,280
Tensas River NWR	Louisiana	1,146	\$1,000,000
Trinity River NWR	Texas	710	\$769,200
Turnbull NWR	Washington	303	\$455,000
Upper Ouachita NWR	Louisiana	401	\$560,743
Total		7,006	\$12,277,973

Permanent Easement Acquisitions			
Area	State	Acres	Cost
Grasslands WMA	California	502	\$1,000,900
Total		502	\$1,000,900

Leases			
Area	State	Acres	Cost
Dahomey NWR	Mississippi	260	\$10,790
Lacassine NWR	Louisiana	640	\$25,600
Panther Swamp NWR	Mississippi	640	\$19,200
Red Rock Lakes NWR	Montana	6,314	\$24,100
St. Catherine Creek NWR	Mississippi	502	\$19,600
Total		8,356	\$99,290

#### Refuge Acquisition Program Net Total 15,864 \$13,378,163

Note: Through a land exchange with the State of North Dakota, the Service acquired 3.16 acres at the Barnes County WPA, and divested 6.66 acres at J. Clark Salyer NWR. Also, at Ouray NWR in the State of Utah, the Service did not renew a lease on 344.60 acres.

#### **Small Wetlands Acquisition Program**

Waterfowl Production Areas

Permanent Easement Acquisitions		
State	Acres	Cost
Minnesota	1,818	\$3,677,200
Montana	5,636	\$972,803
North Dakota	12,211	\$16,974,700
South Dakota	21,529	\$19,825,280
Total	41,194	\$41,449,983
Fee Title Acquisitions		
State	Acres	Cost
Minnesota	8	\$210,000
North Dakota	79	\$152,525
South Dakota	82	\$197,150
Total	169	\$559,675
Leases		
State	Acres	Cost
Montana	1,560	\$8,483
Total	1,560	\$8,483
Small Wetlands Acquisition Program Net Total	42,923	\$42,018,141
Grand Total	58,787	\$55,396,304

## Migratory Bird Conservation Act: MBCC Approvals for Fiscal Year 2015

The Migratory Bird Conservation Commission approved 14 Migratory Bird Conservation Act proposals recommended for funding by the Secretary of the Interior in fiscal year 2015. Commission approvals included a 96,561-acre area boundary approval, boundary addition approvals totaling 106,081 acres, and price approvals or re-approvals to purchase or lease 19,318 acres for \$15,302,179. All proposals were approved in writing by a Governor or the appropriate State agency in the State where the land is located.

New Area Boundary and Price Approval					
Area	State	Approval Date	Boundary Approval Acres	Price Approval Acres	Price Approval Cost
Felsenthal NWR	Arkansas	04/29/15	96,561	1,383	\$1,991,351
Boundary Addition and Price Approvals					
Area	State	Approval Date	Boundary Addition Acres	Price Approval Acres	Price Approval Cost
Brazoria NWR	Texas	09/09/15	+525	1,090	\$1,962,000
Cache River NWR	Arkansas	04/29/15	+102,000	909	\$2,000,000
Klamath Marsh NWR	Oregon	09/09/15	+60	400	\$400,000
Laguna Atascosa NWR	Texas	04/29/15	+1,778	1,778	\$1,000,000
Mackay Island NWR	North Carolina	04/29/15	+1,358	288	\$944,900
San Bernard NWR	Texas	04/29/15	+360	360	\$1,080,480
Total			+106,081	4,825	\$7,387,380

Price Approvals					
Area	State	Approval Date	Boundary Approval Acres	Price Approval Acres	Price Approval Cost
Blackwater NWR	Maryland	09/09/15		758	\$2,235,000
Cat Island NWR	Louisiana	04/29/15		383	\$728,600
Tulare Basin WMA (easement)	California	09/09/15		205	\$580,000
Turnbull NWR	Washington	09/09/15		821	\$1,298,000
Upper Ouachita NWR	Louisiana	04/29/15		861	\$1,008,686
Total				3,028	\$5,850,286

Total				10,082	\$73,162
St. Catherine Creek NWR (lease)	Mississippi	04/29/15		502	\$19,600
Red Rock Lakes NWR (lease)	Montana	04/29/15		9,580	\$53,562
Area	State	Approval Date	Boundary Approval Acres	Price Re-Approval Acres	Price Re-Approval Cost

Grand Total

202,642 19,318

\$15,302,179

8 Migratory Bird Conservation Commission Report Fiscal Year 2015

## Migratory Bird Conservation Act: New Area Boundary and Boundary Addition Approvals for Fiscal Year 2015

#### **New Area Boundary Approval**

Felsenthal National Wildlife Refuge Ashley, Bradley, and Union Counties, Arkansas

#### **Boundary Addition Approvals**

**Brazoria National Wildlife Refuge** *Brazoria County, Texas* 

Cache River National Wildlife Refuge Cross, Jackson, Monroe, Poinsett, Prairie, and Woodruff Counties, Arkansas

Klamath Marsh National Wildlife Refuge Klamath County, Oregon

Laguna Atascosa National Wildlife Refuge Cameron and Willacy Counties, Texas

Mackay Island National Wildlife Refuge Currituck County, North Carolina

**San Bernard National Wildlife Refuge** Fort Bend County, Texas

#### **Felsenthal National Wildlife Refuge**

Ashley, Bradley, and Union Counties, Arkansas

On April 29, 2015, the Migratory Bird Conservation Commission approved the 96,561-acre Felsenthal National Wildlife Refuge boundary, and granted price approval for the fee title acquisition of 1,383 acres.

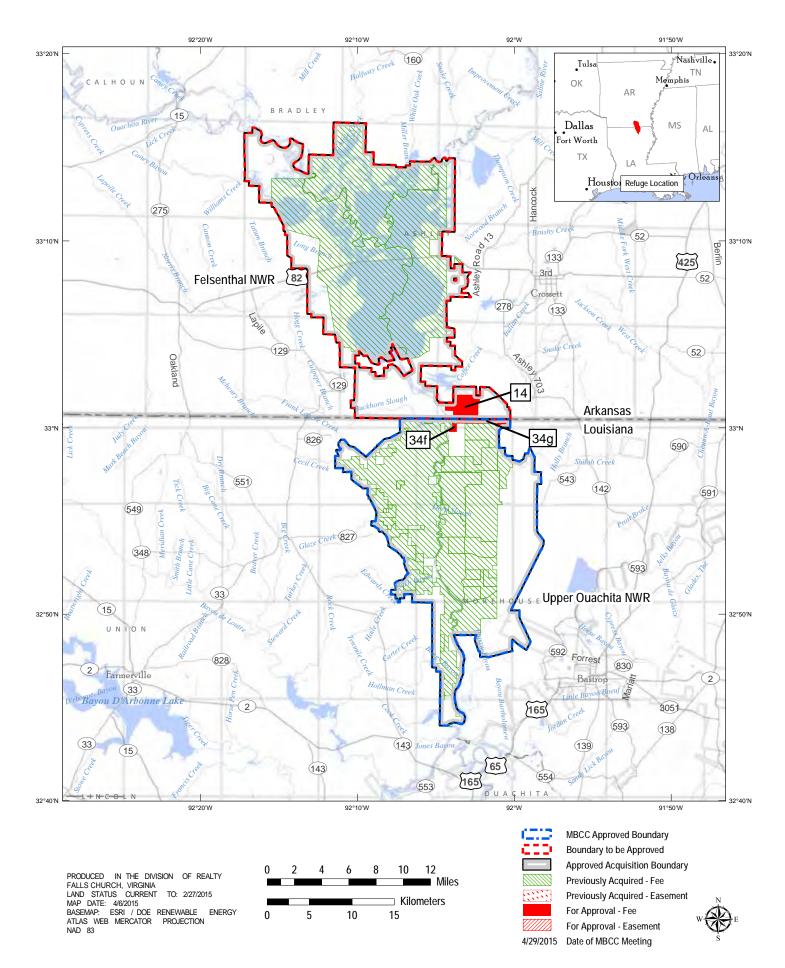
The Felsenthal NWR is located approximately 5 miles north of Huttig, Arkansas. The refuge encompasses bottomland hardwood forest, pine, and pine/hardwood mixed forests, shrubscrub habitats, moist soil areas, and open water. Thousands of waterfowl winter in the area, including mottled ducks, mallards, northern pintails, gadwalls, wigeons, northern shovelers, blue- and green-winged teals, and ruddy ducks.

The 1,383 acres approved for acquisition consist primarily of bottomland hardwoods. The property is part of a larger 9,256-acre ownership that straddles the Arkansas-Louisiana state line. The property spans the Felsenthal NWR acquisition boundary in Arkansas and the Upper Ouachita NWR acquisition boundary in Louisiana; acquisition connects these two refuges. Management of the property will focus on protecting habitats for waterfowl, wading birds, neo-tropical migrants, and other wildlife that depend on bottomland hardwood forests, and providing opportunities for compatible public uses, such as environmental education, interpretation, and wildlife-oriented recreation, including hunting and fishing.



10 Migratory Bird Conservation Commission Report Fiscal Year 2015

#### New Area Boundary Approval: Felsenthal National Wildlife Refuge



#### **Brazoria National Wildlife Refuge**

Brazoria County, Texas

On September 9, 2015, the Migratory Bird Conservation Commission granted boundary approval for 525 acres at the Brazoria National Wildlife Refuge, and price approval for the fee title acquisition of 1,090 acres.

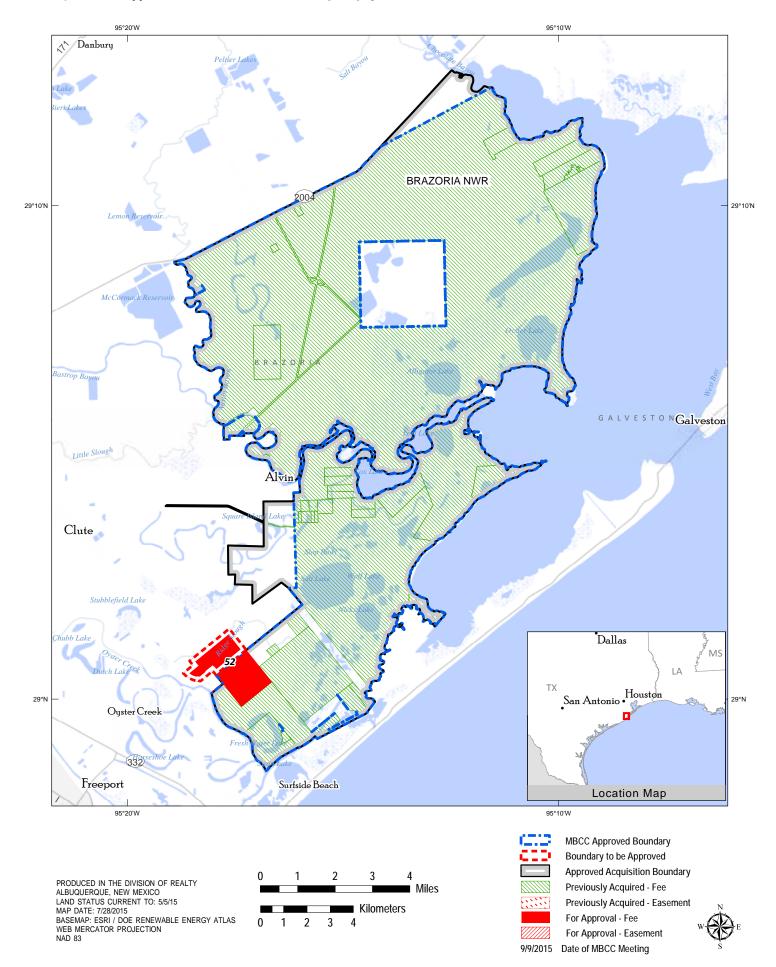
The Brazoria NWR is located in Brazoria County, Texas, northeast of Freeport. The 44,000-acre refuge includes a rich and productive Freshwater Lake and Slop Bowl tidal wetlands area, which supports thousands of wintering waterfowl, including northern pintails, gadwalls, widgeons, northern shovelers, blue- and green-winged teals, and ruddy ducks. In addition, the area provides breeding and molting habitat for mottled ducks, black-bellied whistling ducks, and fulvous whistling ducks.

The 1,090 acres approved for acquisition consist mainly of tidal wetlands. The Service plans to restore native marsh grasses and manage the tract as habitat for waterfowl, wading birds, neo-tropical migrants, and other wildlife that depend on cordgrass prairie and fresh and saltwater marsh. The Service also plans to offer compatible public uses such as hunting, fishing, wildlife observation, and environmental education and interpretation.



Brazoria NWR

#### Boundary Addition Approval: Brazoria National Wildlife Refuge



#### **Cache River National Wildlife Refuge**

Cross, Jackson, Monroe, Poinsett, Prairie, and Woodruff Counties, Arkansas

On April 29, 2015, the Migratory Bird Conservation Commission granted boundary approval for 102,000 acres at the Cache River National Wildlife Refuge, and price approval for the fee title acquisition of 909 acres.

The Cache River NWR is located in northeast Arkansas in the lower Cache River Basin, approximately 60 miles east-northeast of Little Rock. The refuge encompasses some of the largest remaining blocks of bottomland hardwood forest in the Lower Mississippi Valley, and some of the largest expanses of forested wetlands on any tributary within the Mississippi Alluvial Valley. Designated by the RAMSAR convention as a Wetland of International Importance, the refuge supports one of the largest concentrations of mallards anywhere in North America, and also supports northern pintails, teals, Canada geese, and other migratory waterfowl species.

The 909 acres approved for acquisition contain a mix of mature bottomland forest habitats that flood during the winter months, providing excellent waterfowl habitat. The property also includes large fields that were recently

restored to native bottomland hardwoods and will connect to existing forest blocks. Acquisition will enhance the Service's bottomland hardwood conservation and restoration efforts by enlarging the Cache River NWR and connecting habitat blocks within the important wetland corridor of Bayou DeView. The Service will restore this property to its full wildlife and public recreational potential, creating a larger block of contiguous forestland managed for waterfowl and other migratory birds, and allowing the Service to restore important hydrologic functions in the lower Cache River watershed.



Cache River NWR

91°50'W 91°40'W 91°30'W 91°20'W 91°10'W 91°W 90°50'W 90°40'W 35°50'N 35°50'N 71 Jonesboro CRAIGHEAD 63 TONE 63 49 EPENDENC N D 35°40'N 35°40'N 67 79 167 67 POINSET BURNE 35°30'N 35°30'N 167 35°20'N 35°20'N 49 64 WHITE CROSS 64 67 64 64 71 35°10'N 35°10'N 67 70 49 Ø 270 SΤ FRANCIS 35°N 35°N 40 See Detail "A 70 67 908 9080 34°50'N PRAIRIE 34°50'N 33 Kansas City 40 St. Louis IN KS Ш 67 908a MO Hazen KΥ 71 ROE Nashvill N Tuls 79 908b ΤN mphis ОК 79 AR 34°40'N 34°40'N ia (Biscoe) Dallas AL MS 70 Refuge Location ТΧ Detail "A' ANSAS alls A 91°50'W 91°40'W 91°30'W 91°20'W 91°10'W 91°W 90°50'W 90°40'W MBCC Approved Boundary Boundary to be Approved Approved Acquisition Boundary 25 PRODUCED IN THE DIVISION OF REALTY FALLS CHURCH, VIRGINIA LAND STATUS CURRENT TO: 2/27/2015 MAP DATE: 4/7/2015 BASEMAP: ESRI / DOE RENEWABLE ENERGY ATLAS WEB MERCATOR PROJECTION NAD 83 0 5 10 15 20 30 Previously Acquired - Fee Miles Previously Acquired - Easement □ Kilometers For Approval - Fee 0 10 20 30 For Approval - Easement

Boundary Addition Approval: Cache River National Wildlife Refuge

4/29/2015 Date of MBCC Meeting

#### Klamath Marsh National Wildlife Refuge

Klamath County, Oregon

On September 9, 2015, the Migratory Bird Conservation Commission granted boundary approval for 60 acres at the Klamath Marsh National Wildlife Refuge, and price approval for the fee title acquisition of 400 acres.

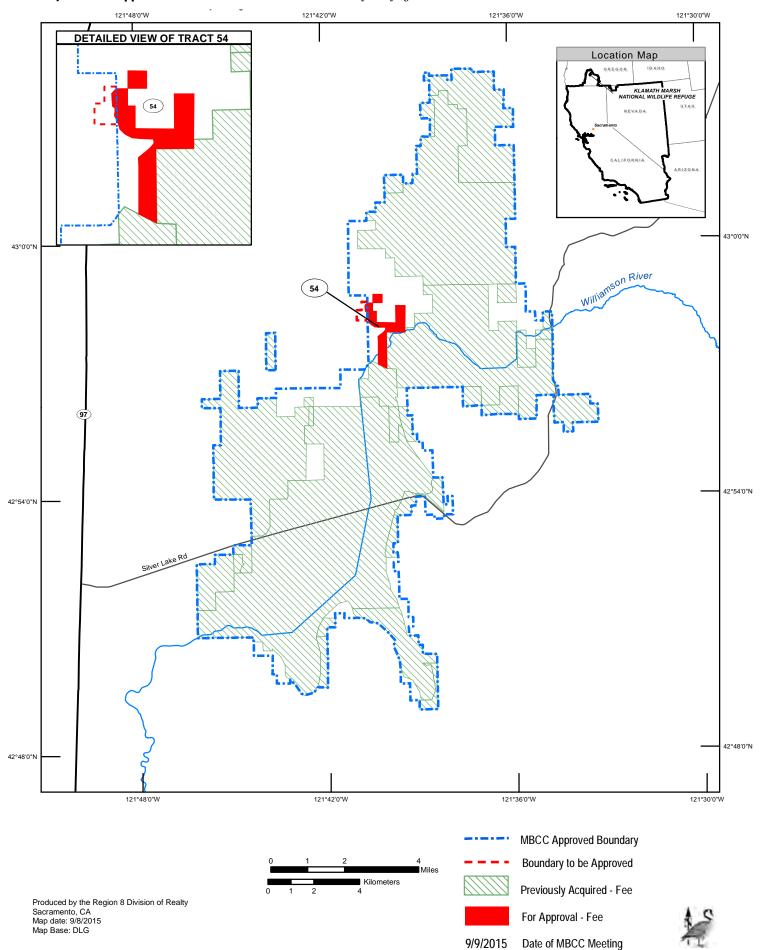
The Klamath Marsh NWR is located in the Klamath Basin of southern Oregon, approximately 60 miles north of Klamath Falls. The refuge provides migration and nesting habitat for many waterfowl species, including mallards, pintails, gadwalls, cinnamon teals, redheads, ruddys, Canada geese, and white-fronted geese. The refuge is also an important migration and nesting area for greater sandhill cranes and bald eagles.

The 400 acres approved for acquisition consist primarily of permanent marsh composed of cattail and hardstem bulrush. This large natural marsh provides important nesting, feeding, and resting habitat for waterfowl. The Service will continue to work with others to preserve, restore, and enhance the natural hydrology and biological integrity of Klamath Marsh and the associated uplands as habitat for migratory birds and other indigenous wildlife. The tract will also provide public access through abutting refuge lands.



Klamath Marsh NWR

Boundary Addition Approval: Klamath Marsh National Wildlife Refuge



Migratory Bird Conservation Commission Report Fiscal Year 2015 17

#### Laguna Atascosa National Wildlife Refuge

Cameron County, Texas

On April 29, 2015, the Migratory Bird Conservation Commission granted boundary and price approval for the fee title acquisition of 1,777.8 acres at the Laguna Atascosa National Wildlife Refuge.

Located in Cameron and Willacy counties, Texas, the Laguna Atascosa NWR is part of a highly productive and valuable hyper-saline wetland complex that provides wintering, migration, and resident habitat for waterfowl, shorebirds, wading birds, neo-tropical migratory birds, and other wetlanddependent wildlife species. The refuge supports thousands of redhead ducks, mottled ducks, northern pintails, Canada geese, American widgeons, and mallards. The redhead duck population that winters on the refuge is the largest single concentration of redhead ducks in the country.

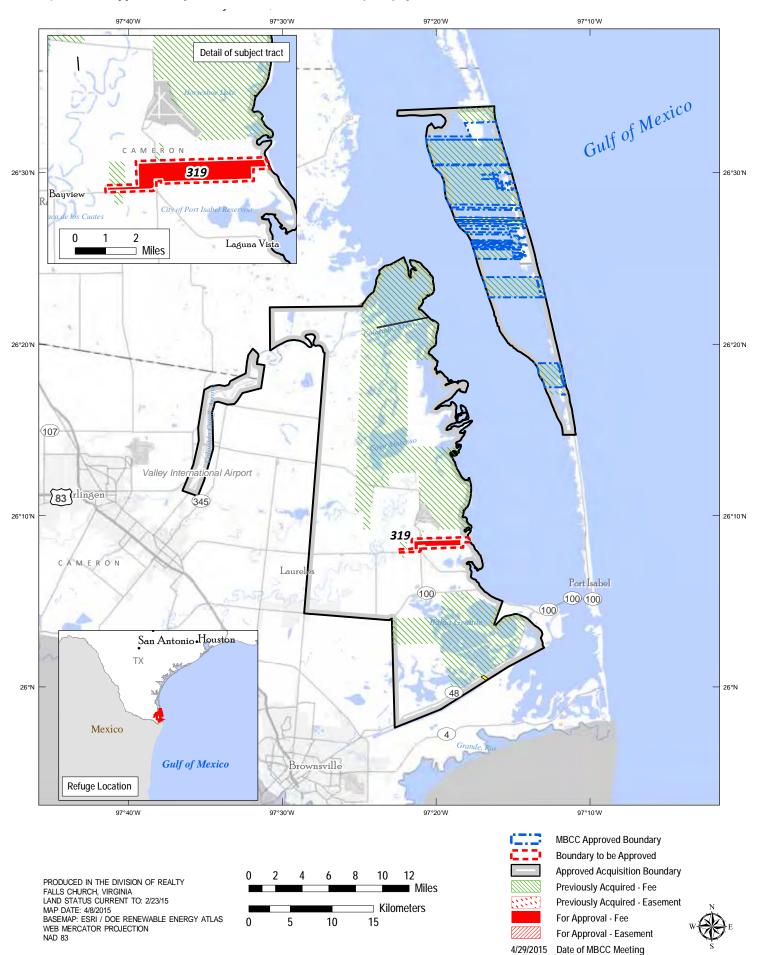
The 1,777.8 acres approved for acquisition include bay frontage along the Laguna Madre and coastal prairie wetlands. Acquisition will help create a corridor linking the Refuge's main unit with its Bahia Grande unit. The Conservation Fund agreed to purchase the \$4,500,000 property and then sell it to the Service in a bargain sale, for \$1,000,000. The property is former pasture with public recreational opportunities, and, without this acquisition, the risk of future development would be high. The Service plans to manage most of the property for compatible, wildlife-dependent public recreational activities such as hunting, fishing, wildlife observation, and environmental education.



18 Migratory Bird Conservation Commission Report Fiscal Year 2015

Laguna Atascosa NWR

 ${\bf Boundary\ Addition\ Approval:}\ Laguna\ Atascosa\ National\ Wildlife\ Refuge$ 



#### **Mackay Island National Wildlife Refuge**

Currituck County, North Carolina

On April 29, 2015, the Migratory Bird Conservation Commission granted boundary approval for 1,358 acres at the Mackay Island National Wildlife Refuge, and price approval for the fee title acquisition of 288 acres.

The Mackay Island NWR is located in the northern portion of Currituck Sound and the southern portion of Back Bay on a peninsula that juts into the Sound. Refuge habitats range from fresh and brackish marsh to upland and lowland Eastern pine hardwood forest. These habitats support a breeding population of wood ducks, and attract concentrations of wintering waterfowl, including black ducks, Canada geese, tundra swans, pintails, green- and blue-winged teals, shovelers, gadwalls, and wigeons, as well as migrating shorebirds and wading birds.

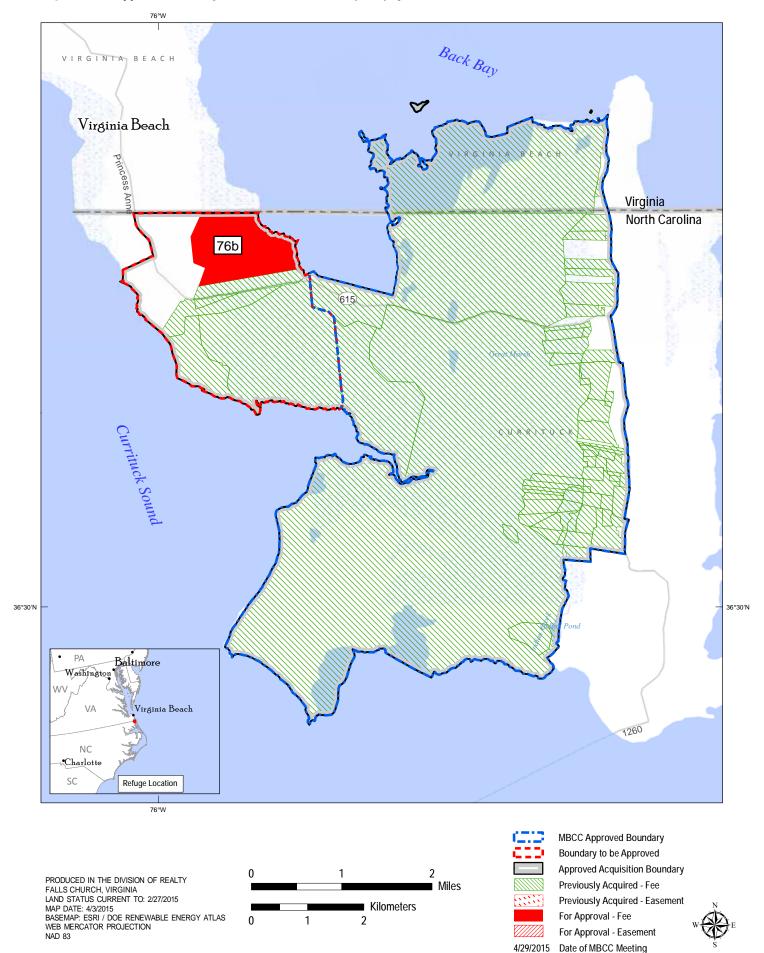
The 288 acres approved for acquisition consist primarily of marshland that was once part of a historical hunting lodge called "The Flyway." The tract will expand the area that is heavily used by migrating and wintering waterfowl for feeding, resting, and roosting.

Where compatible with refuge objectives, the refuge offers public recreational opportunities, including bird watching, nature photography, wildlife observation, and other wildlife-oriented recreation.



Mackay NWR

Boundary Addition Approval: Mackay Island National Wildlife Refuge




#### San Bernard National Wildlife Refuge

Fort Bend County, Texas

On April 29, 2015, the Migratory Bird Conservation Commission granted boundary and price approval for the fee title acquisition of 360.16 acres at the Austin's Woods Unit of the San Bernard National Wildlife Refuge.

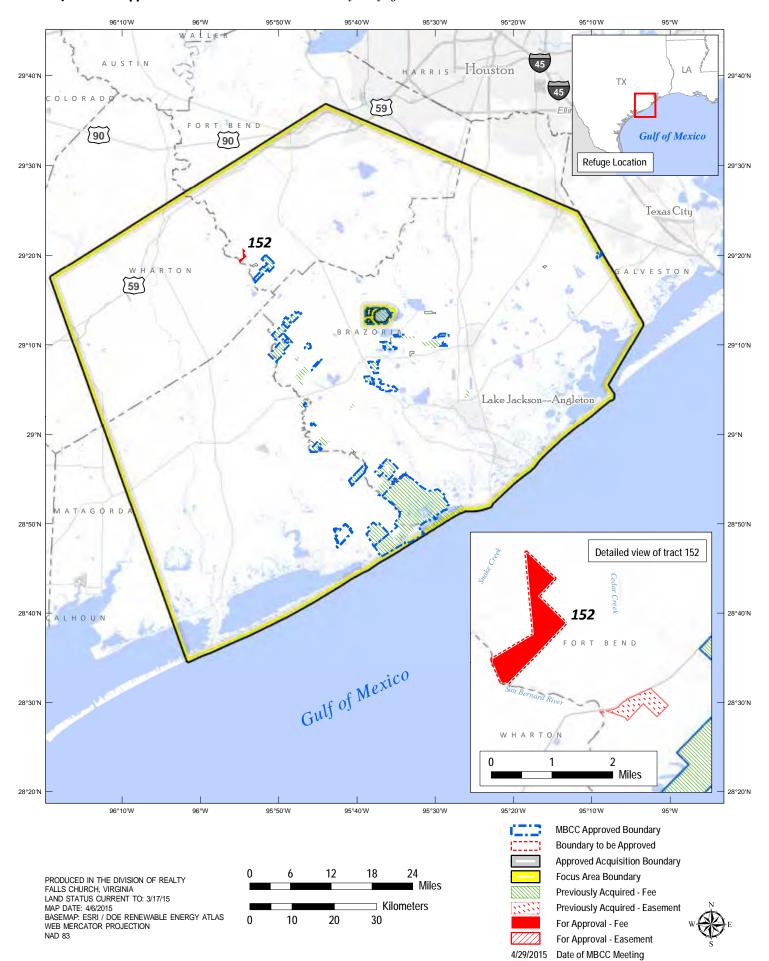
The Austin's Woods Unit is located 50 miles south of Houston, Texas. It is a productive and valuable wetland complex that provides habitat for migrating, wintering, and resident waterfowl, wading birds, neo-tropical migratory birds, and other wetland-dependent wildlife species. Thousands of waterfowl winter in the area, including mottled ducks, mallards, northern pintails, gadwalls, widgeons, northern shovelers, blue- and green-winged teals, blackbellied whistling ducks, and ruddy ducks.

The tract approved for acquisition has river frontage on the San Bernard River. River front tracts are in high demand for development, including subdivision, which fragments habitat. The Service will manage the tract as habitat for waterfowl, wading birds, neo-tropical migrants, and other wildlife. The Service also plans to offer compatible public uses such as hunting, fishing, wildlife observation, and environmental education and interpretation.



San Bernard NWR

22 Migratory Bird Conservation Commission Report Fiscal Year 2015



#### Boundary Addition Approval: San Bernard National Wildlife Refuge

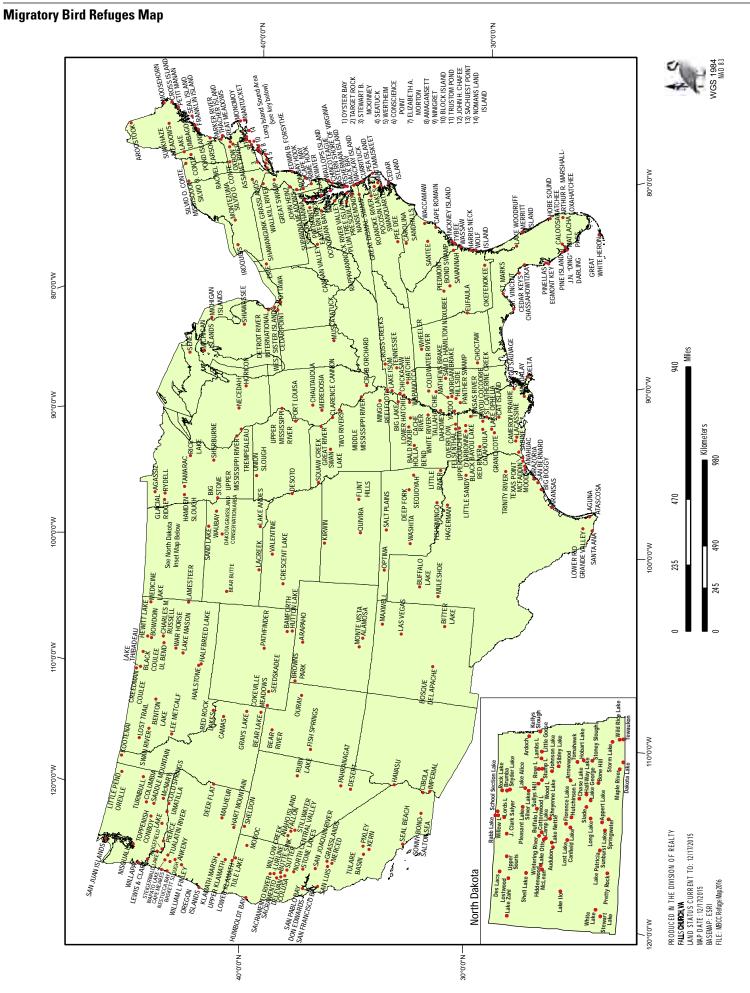
## Status of Wetlands Conservation Projects for Migratory Bird Conservation

The information contained in these tables reflect acquisitions and dispositions of land and interests in land that were purchased with Migratory Bird Conservation Fund monies or acquired under the authority of the Migratory Bird Conservation Act. The tables also include other migratory bird areas such as those that were transferred to the Fish and Wildlife Service under the authority of the Transfer of Certain Real Property for Wildlife Conservation Purposes Act of 1948 (Pub. L. 80-537) to carry out a migratory bird management program.

#### Notes on Tables 1 and 2

In an ongoing effort to improve data quality, the Service has revised slightly the figures in Tables 1 and 2 from previous reports. For example, the Service may acquire a fee interest in lands in which it previously held a lessthan-fee interest (lease or easement); accordingly, the number of lease or easement acres will decrease, and the number of fee acres will increase. The acreage appearing in the Approvals section of this report will not appear in Tables 1 or 2 until after the Service expends the funds and acquires the tracts. Also, a newly approved refuge will not appear on Table 1 until the Service acquires the first tract(s).

Refer to the Annual Report of Lands of the U.S. Fish and Wildlife Service for information on all lands and interests in land managed by the Service. This report is available from the U.S. Fish and Wildlife Service, Division of Realty at <www.fws.gov/refuges/realty>, or by calling 703/358-1713.



		FIS	CAL YEAR MBC	F ACQUISI	TION	CUMULATIVE TOTALS AT END OF FISCAL YEAR			L YEAR		
		Fee Title		Easement or Lease		For	MBCF Fee Title Ease		nt or Losco	All Other	Total
State and Unit	-	Acres	Cost	Acres	Cost	Acres	Cost	Acres	nt or Lease Cost	Acres	Acres
Alabama		710100	0001	710100	0001	710100	0001	710100	0001		
Choctaw		0.00	\$0.00	0.00	\$0.00	0.00	\$0.00	0.00	\$0.00	4,218.00	4,218.00
	(1)	0.00	\$0.00	0.00	\$0.00	0.00	\$0.00	0.00	\$0.00	7,953.19	7,953.19
	***	0.00	\$0.00	0.00	\$0.00	0.00	\$0.00	0.00	\$0.00	842.64	842.64
Wheeler		0.00	\$0.00	0.00	\$0.00	0.00	\$0.00	0.00	\$0.00	34,430.66	34,430.66
State Total	3	0.00	\$0.00	0.00	\$0.00	0.00	\$0.00	0.00	\$0.00	47,444.49	47,444.49
Arizona	-	0.00	ţ0.00	0.00	÷	0.00		0.00			
	(2)	0.00	\$0.00	0.00	\$0.00	0.00	\$0.00	0.00	\$0.00	13,199.34	13,199.34
	(2)	0.00	\$0.00	0.00	\$0.00	0.00	\$0.00	0.00	\$0.00	30,279.82	30,279.82
	(2)	0.00	\$0.00	0.00	\$0.00	0.00	\$0.00	0.00	\$0.00	17,809.76	17,809.76
State Total	3	0.00	\$0.00	0.00	\$0.00	0.00	\$0.00	0.00	\$0.00	61,288.92	61,288.92
Arkansas	-										
Bald Knob		0.00	\$0.00	0.00	\$0.00	4,748.40	\$3,427,000.00	0.00	\$0.00	10,273.95	15,022.35
Big Lake		0.00	\$0.00	0.00	\$0.00	562.91	\$31,854.69	0.25	\$3.00	10,483.79	11,046.95
Cache River		909.10	\$2,000,000.00	0.00	\$0.00	50,090.08	\$50,351,291.92	0.00	\$0.00	20,179.21	70,269.29
Dale Bumpers White River		0.00	\$0.00	0.00	\$0.00	10,684.67	\$5,923,070.37	252.87	\$22.00	149,220.71	160,158.25
Felsenthal		0.00	\$0.00	0.00	\$0.00	0.00	\$0.00	0.00	\$0.00	64,902.14	64,902.14
	***	0.00	\$0.00	0.00	\$0.00	0.00	\$0.00	0.00	\$0.00	3,461.90	3,461.90
Holla Bend		0.00	\$0.00	0.00	\$0.00	690.45	\$336,903.00	0.00	\$5,175.00	5,608.58	6,299.03
Overflow		0.00	\$0.00	0.00	\$0.00	13,416.75	\$10,943,020.50	9.60	\$0.00	0.00	13,426.35
Wapanocca		0.00	\$0.00	0.00	\$0.00	5,629.25	\$1,528,416.00	0.00	\$0.00	0.00	5,629.25
State Total	8	909.10	\$2,000,000.00	0.00	\$0.00	85,822.51	\$72,541,556.48	262.72	\$5,200.00	264,130.28	350,215.51
California											
Butte Sink		0.00	\$0.00	0.00	\$0.00	514.98	\$1,650,700.00	10,310.64	\$12,816,903.00	217.88	11,043.50
Cibola	(3)*	0.00	\$0.00	0.00	\$0.00	0.00	\$0.00	0.00	\$0.00	5,245.33	5,245.33
Colusa		0.00	\$0.00	0.00	\$0.00	2,384.74	\$107,313.30	0.00	\$0.00	1,655.24	4,039.98
Delevan		0.00	\$0.00	0.00	\$0.00	5,796.54	\$2,345,739.00	0.00	\$175,000.00	0.00	5,796.54
Don Edwards San Fran. Bay		0.00	\$0.00	0.00	\$0.00	0.00	\$0.00	0.00	\$0.00	29,371.43	29,371.43
FSA Interest CA	***	0.00	\$0.00	0.00	\$0.00	0.00	\$0.00	0.00	\$0.00	6,685.64	6,685.64
Grasslands		0.00	\$0.00	501.80	\$1,000,900.00	6,442.28	\$9,158,896.00	74,088.00	\$42,665,714.00	14,045.81	94,576.09
Havasu	(3)*	0.00	\$0.00	0.00	\$0.00	0.00	\$0.00	0.00	\$0.00	7,235.34	7,235.34
Humboldt Bay		0.00	\$0.00	0.00	\$0.00	2,884.34	\$6,492,650.00	0.00	\$0.00	667.55	3,551.89
Imperial	(3)*	0.00	\$0.00	0.00	\$0.00	0.00	\$0.00	0.00	\$0.00	8,198.19	8,198.19
Kern		0.00	\$0.00	0.00	\$0.00	10,543.86	\$579,912.00	0.00	\$0.00	705.31	11,249.17
	(4)	0.00	\$0.00	0.00	\$0.00	4,530.53	\$3,390,123.00	0.00	\$0.00	39,764.02	44,294.55
Merced		0.00	\$0.00	0.00	\$0.00	3,803.82	\$2,180,000.00	0.00	\$0.00	1.76	3,805.58
Modoc		0.00	\$0.00	0.00	\$0.00	5,359.58	\$1,077,634.19	0.00	\$0.00	1,731.65	7,091.23
North Central Valley		0.00	\$0.00	0.00	\$0.00	1,033.28	\$4,445,531.00	9,446.32	\$14,729,148.00	7,365.52	17,845.12
Pixley		0.00	\$0.00	0.00	\$0.00	0.00	\$0.00	0.00	\$0.00	7,285.00	7,285.00
Sacramento		0.00	\$0.00	0.00	\$0.00	10,775.61	\$150,498.00	0.00	\$0.00	43.39	10,819.00
Sacramento River		0.00	\$0.00	0.00	\$0.00	126.40	\$145,000.00	0.00	\$0.00	11,624.65	11,751.05
San Joaquin River		0.00	\$0.00 \$0.00	0.00	\$0.00	1,239.18	\$7,030,819.00 \$2,171,055,00	366.55	\$3,576,435.00	9,791.43	11,397.16
San Luis San Pablo Bay		0.00 0.00	\$0.00 \$0.00	0.00	\$0.00 \$0.00	7,422.41 248.00	\$2,171,055.00 \$243,400.00	703.00	\$2,284,000.00 \$0.00	10,337.00	18,462.41
Seal Beach		0.00	\$0.00	0.00 0.00	\$0.00	248.00	\$243,400.00	0.00	\$0.00 \$0.00	18,471.82 910.71	18,719.82 910.71
Sonny Bono Salton Sea		0.00	\$0.00	0.00	\$0.00	9,342.14	\$0.00	637.00	\$0.00	27,679.73	37,658.87
Stone Lakes		0.00	\$0.00	0.00	\$0.00	214.61	\$1,240,000.00	138.56	\$365,800.00	6,188.40	6,541.57
Sutter		0.00	\$0.00	0.00	\$0.00	2,590.16	\$291,281.80	0.00	\$3,850.00	0.00	2,590.16
Tulare Basin		0.00	\$0.00	0.00	\$0.00	0.00	\$0.00	3,905.30	\$7,502,518.00	169.44	4,074.74
Tule Lake		0.00	\$0.00	0.00	\$0.00	0.00	\$0.00	0.00	\$0.00	39,116.58	39,116.58
Willow Creek-Lurline		0.00	\$0.00	0.00	\$0.00	0.00	\$0.00	5,786.70	\$7,173,433.00	77.41	5,864.11
	24	0.00	\$0.00	501.80	\$1,000,900.00	75,252.46	\$42,995,014.09	105,382.07	\$91,293,890.27	254,586.23	435,220.76
Colorado											
Alamosa		0.00	\$0.00	0.00	\$0.00	10,904.78	\$2,377,463.16	0.00	\$24,035.90	1,121.59	12,026.37
Arapaho		0.00	\$0.00	0.00	\$0.00	17,811.33	\$4,798,286.00	23.23	\$35,358.66	7,686.84	25,521.40
Browns Park		0.00	\$0.00	0.00	\$0.00	5,275.63	\$614,976.00	0.00	\$68,118.76	6,874.25	12,149.88
	***	0.00	\$0.00	0.00	\$0.00	0.00	\$0.00	0.00	\$0.00	1,206.64	1,206.64
Monte Vista		0.00	\$0.00	0.00	\$0.00	13,950.66	\$2,241,750.00	0.00	\$0.00	883.33	14,833.99
State Total	4	0.00	\$0.00	0.00	\$0.00	47,942.40	\$10,032,475.16	23.23	\$127,513.32	17,772.65	65,738.28
Connecticut			+			,				,	,
Stewart B. McKinney		0.00	\$0.00	0.00	\$0.00	361.24	\$2,263,560.00	0.00	\$0.00	585.94	947.18
Stowart D. Wolling	1	0.00	\$0.00 \$0.00	0.00	\$0.00 \$0.00	301.24 361.24	\$2,263,560.00 \$2,263,560.00	0.00	\$0.00 \$0.00	505.34	JH1.10

	_	FISCA	L YEAR MBC	F ACQUISIT	ION		CUMULATIVE		END OF FISCA	L YEAR	
		Fee Ti	tle	Easemen	t or Lease	Fee	MBCI Title	- Easement	or Lease	All Other	Total
State and Unit	-	Acres	Cost	Acres	Cost	Acres	Cost	Acres	Cost	Acres	Acres
Delaware		710100	0000	710100		710100	0001	710100	CODE		
Bombay Hook		0.00	\$0.00	0.00	\$0.00	15,551.48	\$2,074,738.56	0.00	\$1.00	779.28	16,330.7
FSA Interest DE	***	0.00	\$0.00	0.00	\$0.00	0.00	\$0.00	0.00	\$0.00	2.60	2.6
Prime Hook		0.00	\$0.00	0.00	\$0.00	8,285.70	\$3,735,464.16	79.19	\$5,346.20	1,797.93	10,162.8
State Total	2	0.00	\$0.00 \$0.00	0.00	\$0.00 \$0.00	23,837.18	\$5,810,202.72	79.19	\$5,347.20	2,579.81	<b>26,496</b> .1
Florida	2	0.00	φ0.00	0.00	40.00	23,037.10	\$3,010,202.72	73.13	\$J,J47.20	2,373.01	20,430.
		0.00	\$0.00	0.00	¢0.00	2 5 40 77	¢110 E11 07	0.00	¢0.00	141 404 00	143,953.7
Arthur R. Marshall Loxahato Caloosahatchee	inee	0.00	\$0.00	0.00	\$0.00 \$0.00	2,549.77	\$118,511.97	0.00	\$0.00 \$0.00	141,404.00 40.00	40.0
		0.00	\$0.00	0.00	\$0.00	0.00	\$0.00 \$0.00	0.00			891.
Cedar Keys Chassahowitzka		0.00	\$0.00	0.00	\$0.00	0.00 22,556.82	\$267,529.26	0.00	\$0.00 \$0.00	891.15 8,286.09	30,842.9
Egmont Key		0.00	\$0.00	0.00	\$0.00	0.00	\$0.00	0.00	\$0.00	328.30	328.3
FSA Interest FL	***	0.00	\$0.00	0.00	\$0.00	0.00	\$0.00	0.00	\$0.00	3,165.18	3,165.
Great White Heron		0.00	\$0.00	0.00	\$0.00	1,326.54	\$906,195.00	0.00	\$0.00	116,395.99	117,722.
Hobe Sound		0.00	\$0.00	0.00	\$0.00	0.00	\$900,195.00	0.00	\$0.00	1,027.13	1,027.
J. N. Ding Darling		0.00	\$0.00	0.00	\$0.00	541.98	\$372,370.00	0.00	\$0.00	5,932.51	6,474.4
Lake Woodruff		0.00	\$0.00	0.00	\$0.00	18,413.39	\$1,340,310.75	0.00	\$0.00	2,745.63	21,159.0
Matlacha Pass		0.00	\$0.00	0.00	\$0.00	0.00	\$1,340,310.75	0.00	\$0.00	2,745.63	21,159.0
Matiacita Pass Merritt Island		0.00	\$0.00	0.00	\$0.00	0.00	\$0.00	0.00	\$0.00	139,196.47	139,196.4
Okefenokee	(1)	0.00	\$0.00	0.00	\$0.00	0.00	\$0.00	0.00	\$0.00	3,694.92	3,694.9
Pine Island	11	0.00	\$0.00	0.00	\$0.00	0.00	\$0.00	0.00	\$0.00	608.48	5,094.3 608.4
Pinellas		0.00	\$0.00	0.00	\$0.00	0.00	\$0.00	0.00	\$0.00	394.35	394.3
St. Marks		0.00	\$0.00	0.00	\$0.00	30,742.44	\$101,704.79	0.00	\$0.00	41,347.30	72,089.7
St. Vincent		0.00	\$0.00	0.00	\$0.00	12,358.20	\$2,035,000.00	0.00	\$0.00	135.66	12,493.8
State Total	16	0.00	\$0.00	0.00	\$0.00	88,489.14	\$5,141,621.77	0.00	\$0.00	466,157.89	554,647.0
Georgia		0.00	φ0.00	0.00	<i><b>Q</b></i> <b>Q</b>	00,100.11	¢0,111,021177	0.00	¢0.00	100,107.00	001,017.
Bond Swamp		0.00	\$0.00	0.00	\$0.00	256.41	\$1,000,000.00	0.00	\$0.00	6,625.90	6,882.3
Eufaula	(5)*	0.00	\$0.00	0.00	\$0.00	0.00	\$1,000,000.00	0.00	\$0.00	3,231.00	3,231.0
FSA Interest GA	(0)" ***	0.00	\$0.00				\$0.00		\$0.00	4,974.52	4,974.5
		0.00	\$0.00	0.00	\$0.00	0.00	\$0.00	0.00	\$0.00	2,822.68	2,822.0
Harris Neck	(c)*				\$0.00	0.00					-
Okefenokee Piedmont	(6)*	0.00	\$0.00 \$0.00	0.00	\$0.00 \$0.00	345,208.87 473.97	\$867,318.12 \$44,000.00	0.00	\$0.00 \$0.00	54,425.58 34,491.93	399,634.4 34,965.9
Savannah	(7)	0.00	\$0.00	0.00	\$0.00	8,013.39	\$1,705,352.40	0.00	\$0.00	6,150.09	14,163.4
Wassaw	(7)	0.00	\$0.00	0.00	\$0.00	0.00	\$0.00	0.00	\$0.00	10,053.30	
Wassaw Wolf Island		0.00	\$0.00	0.00	\$0.00	4,587.82	\$120,813.52	0.00	\$0.00	538.00	10,053.3 5,125.8
State Total	6	0.00	\$0.00 \$0.00	0.00	\$0.00 \$0.00	4,567.62 358,540.46	\$3,737,484.04	0.00	\$0.00 \$0.00	123,313.00	481,853.4
Idaho	U	0.00	.00 .00	0.00	<b>\$0.00</b>	330,340.40	JJ,/J/,404.04	0.00	<b>\$0.00</b>	123,313.00	401,033.4
		0.00	¢0.00	0.00	¢0.00	626 57	¢212 270 20	0.00	¢1.00	17 592 00	10 200 (
Bear Lake		0.00	\$0.00	0.00	\$0.00	626.57	\$212,279.30	0.00	\$1.00	17,582.09	18,208.
Camas Deer Flat	(4)	0.00	\$0.00	0.00	\$0.00	10,437.00	\$202,700.84	0.00	\$0.00	220.19	10,657.
Deer Flat FSA Interest ID	(4) ***	0.00	\$0.00	0.00	\$0.00	242.89	\$26,415.50	0.00	\$0.00	11,172.06	11,414.9
		0.00	\$0.00	0.00	\$0.00	0.00	\$0.00	0.00	\$0.00	1,324.40	1,324.4
Grays Lake		0.00	\$0.00	0.00	\$0.00	4,038.18	\$1,843,000.00	32.49	\$4,518.30	16,054.41	20,125.0
Kootenai State Total	E	0.00	\$0.00	0.00	\$0.00	2,774.15	\$708,100.00	0.00	\$0.00	0.14	2,774.2
	5	0.00	\$0.00	0.00	\$0.00	18,118.79	\$2,992,495.64	32.49	\$4,519.30	46,353.29	64,504.
Illinois		0.00	AC	0.00	AC 22		A0 505 00	0.00	<b>**</b> • • •	0.540.45	0
Chautauqua		0.00	\$0.00	0.00	\$0.00	44.54	\$2,525.38	0.00	\$0.00	6,543.45	6,587.9
Crab Orchard	***	0.00	\$0.00	0.00	\$0.00	651.07	\$0.00	0.00	\$0.00	43,324.46	43,975.5
FSA Interest IL		0.00	\$0.00	0.00	\$0.00	0.00	\$0.00	0.00	\$0.00	806.40	806.4
Great River	(8)	0.00	\$0.00	0.00	\$0.00	1,559.87	\$353,202.72	0.00	\$0.00	6,410.76	7,970.6
Meredosia	(0)	0.00	\$0.00	0.00	\$0.00	0.00	\$0.00	0.00	\$0.00	3,398.46	3,398.4
Middle Mississippi River	(8)	0.00	\$0.00	0.00	\$0.00	0.00	\$0.00	0.00	\$0.00	6,398.94	6,398.9
Port Louisa	(19)	0.00	\$0.00	0.00	\$0.00	0.00	\$0.00	0.00	\$0.00	1,470.89	1,470.8
Two Rivers	(8)	0.00	\$0.00	0.00	\$0.00	796.17	\$346,943.75	0.00	\$0.00	7,237.03	8,033.2
State Total	8	0.00	\$0.00	0.00	\$0.00	3,051.65	\$702,671.85	0.00	\$0.00	75,590.39	78,642.0
Indiana											
FSA Interest IN	***	0.00	\$0.00	0.00	\$0.00	0.00	\$0.00	0.00	\$0.00	689.20	689.2
Muscatatuck		0.00	\$0.00	0.00	\$0.00	7,713.53	\$3,582,837.72	0.00	\$0.00	88.69	7,802.3
State Total	1	0.00	\$0.00	0.00	\$0.00	7,713.53	\$3,582,837.72	0.00	\$0.00	777.89	8,491.4
lowa											
Desoto	(10)	0.00	\$0.00	0.00	\$0.00	3,444.79	\$639,117.53	0.00	\$0.00	57.98	3,502.7
FSA Interest IA	***	0.00	\$0.00	0.00	\$0.00	0.00	\$0.00	0.00	\$0.00	566.17	566.1
		0.00	\$0.00	0.00	\$0.00	47.50	\$16,000.00	0.00	\$0.00	22,596.86	22,644.3

	-	FIS	CAL YEAR MBC	F ACQUISI	TION				T END OF FISCA	L YEAR	
		Fee	e Title	Easeme	nt or Lease	Eng	MB( Title		nt or Lease	All Other	Total
State and Unit	-	Acres	Cost	Acres	Cost	Acres	Cost	Acres	Cost	Acres	Acres
Iowa (Continued)											
Union Slough		0.00	\$0.00	0.00	\$0.00	2,845.24	\$210,406.69	70.70	\$608.00	0.00	2,915.94
State Total	2	0.00	\$0.00	0.00	\$0.00	6,337.53	\$865,524.22	70.70	\$608.00	23,221.01	29,629.24
Kansas	-	0.00		0.00	çoloc	0,001.00	++++++++++++++++++++++++++++++++++++++				20,020.2
Flint Hills		0.00	\$0.00	0.00	\$0.00	0.00	\$0.00	0.00	\$0.00	18,463.36	18,463.36
FSA Interest KS	***	0.00	\$0.00	0.00	\$0.00	0.00	\$0.00	0.00	\$0.00	116.50	116.50
Kirwin		0.00	\$0.00	0.00	\$0.00	0.00	\$0.00	0.00	\$0.00	10,778.00	10,778.00
Quivira		0.00	\$0.00	0.00	\$0.00	21,820.10	\$2,059,238.00	0.00	\$0.00	199.20	22,019.30
State Total	3	0.00	\$0.00	0.00	\$0.00	21,820.10	\$2,059,238.00	0.00	\$0.00	29,557.06	51,377.10
Kentucky											
Reelfoot	(14)	0.00	\$0.00	0.00	\$0.00	2,039.64	\$418,450.15	0.00	\$0.00	0.00	2,039.64
State Total	1	0.00	\$0.00	0.00	\$0.00	2,039.64	\$418,450.15	0.00	\$0.00	0.00	2,039.64
Louisiana											
Bayou Cocodrie		0.00	\$0.00	0.00	\$0.00	4,913.60	\$3,697,578.00	0.00	\$0.00	9,804.91	14,718.5
Bayou Sauvage		0.00	\$0.00	0.00	\$0.00	2,027.40	\$1,112,500.00	0.00	\$0.00	22,623.33	24,650.73
Black Bayou Lake		804.14	\$2,010,350.00	0.00	\$0.00	892.74	\$2,160,350.00	0.00	\$0.00	4,433.71	5,326.4
Cameron Prairie		0.00	\$0.00	0.00	\$0.00	9,621.30	\$5,090,650.00	0.00	\$0.00	14,926.73	24,548.03
Cat Island		0.00	\$0.00	0.00	\$0.00	1,641.44	\$2,576,000.00	0.00	\$0.00	8,832.91	10,474.3
Catahoula		0.00	\$0.00	0.00	\$0.00	14,869.86	\$2,190,082.25	0.00	\$0.00	10,154.05	25,023.9
D'Arbonne		0.00	\$0.00	0.00	\$0.00	0.00	\$0.00	0.00	\$0.00	17,419.63	17,419.63
Delta		0.00	\$0.00	0.00	\$0.00	34,462.73	\$233,324.17	0.00	\$0.00	14,338.68	48,801.4
FSA Interest LA	***	0.00	\$0.00	0.00	\$0.00	0.00	\$0.00	0.00	\$0.00	10,882.39	10,882.39
Grand Cote		0.00	\$0.00	0.00	\$0.00	1,882.56	\$876,173.00	0.00	\$0.00	4,131.77	6,014.33
Lacassine		0.00	\$0.00	0.00	\$0.00	9,880.42	\$999,156.43	640.00	\$337,600.00	23,839.97	34,360.39
Lake Ophelia		0.00	\$0.00	0.00	\$0.00	3,064.90	\$1,451,930.00	0.00	\$0.00	14,496.56	17,561.4
Mandalay		0.00	\$0.00	0.00	\$0.00	0.00	\$0.00	0.00	\$0.00	4,619.73	4,619.73
Red River		1,455.96	\$1,930,000.00	0.00	\$0.00	5,045.92	\$4,922,901.00	0.00	\$0.00	9,752.59	14,798.51
Sabine Tensas River		0.00 1,146.05	\$0.00 \$1,000,000.00	0.00	\$0.00 \$0.00	566.66 2,657.94	\$14,000.51 \$2,220,227.00	0.00	\$0.00 \$0.00	125,223.42 74,785.99	125,790.08 77,443.93
Upper Ouachita		400.64	\$560,743.00	0.00 0.00	\$0.00 \$0.00	2,007.94 51,226.22	\$2,220,227.00	0.00 0.00	\$0.00 \$1,823,540.00	2,110.30	53,336.52
State Total	16	3,806.79	\$5,501,093.00	0.00	\$0.00 \$0.00	142,753.69	\$62,669,200.36	640.00	\$1,823,540.00 \$2,161,140.00	372,376.67	515,770.36
Maine	10	3,000.73	\$3,301,033.00	0.00	<b>40.00</b>	142,7 33.03	402,003,200.30	040.00	\$2,101,140.00	572,570.07	515,770.50
Aroostook		0.00	\$0.00	0.00	\$0.00	0.00	\$0.00	0.00	\$0.00	5,252.25	5,252.25
Cross Island		0.00	\$0.00	0.00	\$0.00	0.00	\$0.00	0.00	\$0.00	1,723.10	1,723.10
Franklin Island		0.00	\$0.00	0.00	\$0.00	0.00	\$0.00	0.00	\$0.00	11.94	11.94
FSA Interest ME	***	0.00	\$0.00	0.00	\$0.00	0.00	\$0.00	0.00	\$0.00	622.08	622.08
Moosehorn		0.00	\$0.00	0.00	\$0.00	19,782.52	\$2,023,308.59	0.00	\$0.00	9,836.22	29,618.74
Petit Manan		0.00	\$0.00	0.00	\$0.00	1,472.30	\$350,000.00	0.00	\$0.00	4,957.54	6,429.84
Pond Island		0.00	\$0.00	0.00	\$0.00	0.00	\$0.00	0.00	\$0.00	10.00	10.00
Rachel Carson		0.00	\$0.00	0.00	\$0.00	2,870.31	\$1,539,347.75	2.97	\$3,100.00	2,679.57	5,552.85
Seal Island		0.00	\$0.00	0.00	\$0.00	0.00	\$0.00	0.00	\$0.00	65.00	65.00
Sunkhaze Meadows		0.00	\$0.00	0.00	\$0.00	1,170.00	\$250,500.00	0.00	\$0.00	10,265.71	11,435.71
Umbagog	(36)*	0.00	\$0.00	0.00	\$0.00	3,993.24	\$1,926,119.70	0.00	\$0.00	3,983.17	7,976.41
State Total	9	0.00	\$0.00	0.00	\$0.00	29,288.37	\$6,089,276.04	2.97	\$3,100.00	39,406.58	68,697.92
Maryland											
Blackwater		509.55	\$1,275,000.00	0.00	\$0.00	21,163.28	\$14,521,496.86	0.00	\$0.00	7,731.07	28,894.35
Chincoteague	(16)*	0.00	\$0.00	0.00	\$0.00	417.81	\$13,780.42	0.00	\$0.00	0.00	417.81
Eastern Neck		0.00	\$0.00	0.00	\$0.00	2,286.27	\$1,606,145.09	0.00	\$0.00	0.00	2,286.27
FSA Interest MD	***	0.00	\$0.00	0.00	\$0.00	0.00	\$0.00	0.00	\$0.00	67.94	67.94
Martin	(16)	0.00	\$0.00	0.00	\$0.00	1,853.57	\$61,027.00	0.00	\$0.00	2,569.86	4,423.43
Patuxent		0.00	\$0.00	0.00	\$0.00	431.93	\$7,667.57	0.00	\$0.00	12,409.00	12,840.93
Susquehanna State Total	5	0.00 509.55	\$0.00 <b>\$1,275,000.00</b>	0.00 <b>0.00</b>	\$0.00 <b>\$0.00</b>	0.00 <b>26,152.86</b>	\$0.00 <b>\$16,210,116.94</b>	0.00 <b>0.00</b>	\$0.00 <b>\$0.00</b>	3.79 <b>22,781.66</b>	3.79 48,934.52
Massachusetts	J	303.33	φ1, <i>21</i> 3,000.00	0.00	φ <b>υ.</b> υΦ	20,132.00	φ10,210,110.34	0.00	<b>ŞU.UU</b>	22,101.00	40,334.32
Assabet River		0.00	\$0.00	0.00	¢0.00	102.20	\$125,273.00	0.00	¢0.00	2 220 20	2 222 50
Great Meadows		0.00	\$0.00 \$0.00	0.00 0.00	\$0.00 \$0.00	103.38 2,902.81	\$125,273.00 \$2,209,918.90	0.00	\$0.00 \$0.00	2,229.20 948.00	2,332.58
Monomoy		0.00	\$0.00	0.00	\$0.00 \$0.00	7,435.46	\$2,209,918.90 \$18,339.00	0.00	\$0.00	948.00	3,850.8
Nantucket		0.00	\$0.00	0.00	\$0.00	7,435.40	\$18,339.00	0.00	\$0.00	24.00	24.00
		0.00	\$0.00	0.00	\$0.00	0.00	\$0.00	0.00	\$0.00	628.00	628.0
Nomans Land Island											020.00
Nomans Land Island Oxbow											1 697 51
Nomans Land Island Oxbow Parker River		0.00	\$0.00 \$0.00 \$0.00	0.00	\$0.00 \$0.00 \$0.00	0.00 0.00 4,617.79	\$0.00 \$0.00 \$107,740.84	0.00	\$0.00 \$0.00	1,697.53 109.42	1,697.53 4,727.21

	_	FIS	CAL YEAR MBC	F ACQUISI	TION		CUMULATIV MB		T END OF FISCA	L YEAR	
		Fee	Title	Easeme	nt or Lease	Fee	Fee Title		nt or Lease	All Other	Total
State and Unit	-	Acres	Cost	Acres	Cost	Acres	Cost	Acres	Cost	Acres	Acres
Massachusetts (Continued)		ALICS	UUSI	Acies	0031	Acies	0031	ACIES	0031		
Thacher Island		0.00	¢0.00	0.00	¢0.00	0.00	\$0.00	0.00	¢0.00	22.00	22.00
State Total	8	0.00	\$0.00 <b>\$0.00</b>	0.00 <b>0.00</b>	\$0.00 <b>\$0.00</b>	0.00 <b>15,289.82</b>	\$0.00 \$2,832,632.74	0.00 <b>0.00</b>	\$0.00 <b>\$0.00</b>	22.00 6,545.87	22.00 21,835.69
Michigan	U	0.00	<b>\$0.00</b>	0.00	\$0.00	13,203.02	φ2,032,032.74	0.00	<b>30.00</b>	0,343.07	21,033.03
Detroit River		0.00	\$0.00	0.00	\$0.00	283.95	\$1,749,068.00	0.00	\$0.00	5,584.14	5,868.09
FSA Interest MI	***	0.00	\$0.00	0.00	\$0.00	263.95	\$1,749,068.00	0.00	\$0.00	5,364.14	5,868.09
Michigan Islands		0.00	\$0.00	0.00	\$0.00	0.00	\$0.00	0.00	\$0.00	744.39	744.39
Seney		0.00	\$0.00	0.00	\$0.00	44,201.80	\$127,726.66	0.00	\$0.00	51,062.86	95,264.66
Shiawassee		0.00	\$0.00	0.00	\$0.00	8,376.46	\$1,401,015.67	0.00	\$0.00	1,493.89	9,870.35
State Total	4	0.00	\$0.00	0.00	\$0.00	52,862.21	\$3,277,810.33	0.00	\$0.00	64,105.98	116,968.19
Minnesota	-						+++++++++++++++++++++++++++++++++++++++				
Agassiz		0.00	\$0.00	0.00	\$0.00	700.11	\$40,226.04	0.00	\$0.00	60,800.82	61,500.93
Big Stone		0.00	\$0.00	0.00	\$0.00	0.00	\$0.00	0.00	\$0.00	11,585.42	11,585.42
FSA Interest MN	***	0.00	\$0.00	0.00	\$0.00	0.00	\$0.00	0.00	\$0.00	8,906.20	8,906.20
Glacial Ridge		0.00	\$0.00	0.00	\$0.00	16,722.61	\$4,175,000.00	0.00	\$0.00	6,128.40	22,851.01
Hamden Slough		0.00	\$0.00	0.00	\$0.00	3,136.45	\$1,832,872.00	73.40	\$0.00	13.14	3,222.99
Rice Lake		0.00	\$0.00	0.00	\$0.00	6,435.60	\$197,329.77	0.00	\$0.00	7,991.32	14,426.92
Rydell		0.00	\$0.00	0.00	\$0.00	0.00	\$0.00	0.00	\$0.00	2,070.00	2,070.00
Sherburne		0.00	\$0.00	0.00	\$0.00	29,556.90	\$3,273,341.05	0.00	\$0.00	120.94	29,677.84
Tamarac		0.00	\$0.00	0.00	\$0.00	35,151.38	\$612,159.93	0.00	\$0.00	46.58	35,197.96
State Total	8	0.00	\$0.00	0.00	\$0.00	91,703.05	\$10,130,928.79	73.40	\$0.00	97,662.82	189,439.27
Mississippi											
Coldwater River		0.00	\$0.00	0.00	\$0.00	2,387.50	\$2,198,450.00	0.00	\$0.00	94.26	2,481.76
Dahomey		0.00	\$0.00	0.00	\$0.00	0.00	\$0.00	260.00	\$63,180.00	8,906.80	9,166.80
FSA Interest MS	***	0.00	\$0.00	0.00	\$0.00	0.00	\$0.00	0.00	\$0.00	17,388.64	17,388.64
Hillside		0.00	\$0.00	0.00	\$0.00	291.43	\$164,500.00	0.00	\$0.00	15,407.37	15,698.80
Mathews Brake		0.00	\$0.00	0.00	\$0.00	2,406.07	\$1,691,446.00	0.00	\$0.00	8.64	2,414.71
Morgan Brake		0.00	\$0.00	0.00	\$0.00	7,241.28	\$4,517,482.20	0.00	\$0.00	222.49	7,463.77
Panther Swamp		0.00	\$0.00	0.00	\$0.00	32,243.96	\$20,453,483.00	640.00	\$244,710.00	7,765.06	40,649.02
Sam D. Hamilton Noxubee		0.00	\$0.00	0.00	\$0.00	1,427.14	\$145,413.05	0.00	\$0.00	45,827.46	47,254.60
St. Catherine Creek		0.00	\$0.00	0.00	\$0.00	24,429.29	\$12,925,167.00	502.10	\$164,799.92	160.00	25,091.39
Tallahatchie		0.00	\$0.00 \$0.00	0.00 0.00	\$0.00	2,489.63 12,940.43	\$1,361,000.00 \$2,659,743.78	0.00	\$0.00 \$32,760.00	2,098.11 2.21	4,587.74 12,942.64
Yazoo State Total	10	0.00	\$0.00 \$0.00	0.00	\$0.00 <b>\$0.00</b>	85,856.73	\$46,116,685.03	1,402.10	\$505,449.92	97,881.04	185,139.87
Missouri	10	0.00	<i>40.00</i>	0.00	<b>\$0.00</b>	03,030.73	\$40,110,005.05	1,402.10	4JUJ,71J.JZ	57,001.04	103,133.07
Clarence Cannon		0.00	\$0.00	0.00	\$0.00	3,736.04	\$1,163,649.25	0.00	\$0.00	14.44	3,750.48
FSA Interest MO	***	0.00	\$0.00	0.00	\$0.00	0.00	\$1,103,043.23	0.00	\$0.00	6.343.75	6,343.75
Great River	(11)*	0.00		0.00				0.00			0,040.75
Middle Mississippi River		0.00	50.00	0.00	SO 00	1 119 78	\$460 000 00			988 15	2 107 93
	(11)**	0.00	\$0.00 \$0.00	0.00 0.00	\$0.00 \$0.00	1,119.78 0.00	\$460,000.00 \$0.00		\$0.00 \$0.00	988.15 1.704.17	2,107.93
IVIINGO	(11)*	0.00 0.00	\$0.00	0.00	\$0.00	0.00	\$0.00	0.00	\$0.00	1,704.17	1,704.17
Mingo Squaw Creek	(11)*	0.00 0.00 0.00				,					-
6	(11)*	0.00	\$0.00 \$0.00	0.00 0.00	\$0.00 \$0.00	0.00 21,535.95	\$0.00 \$298,615.82	0.00 11.86	\$0.00 \$27.00	1,704.17 113.24	1,704.17 21,661.05
Squaw Creek	(11)*	0.00 0.00	\$0.00 \$0.00 \$0.00	0.00 0.00 0.00	\$0.00 \$0.00 \$0.00	0.00 21,535.95 801.32	\$0.00 \$298,615.82 \$38,275.46	0.00 11.86 1.00	\$0.00 \$27.00 \$0.00	1,704.17 113.24 6,612.57	1,704.17 21,661.05 7,414.89
Squaw Creek Swan Lake		0.00 0.00 0.00	\$0.00 \$0.00 \$0.00 \$0.00	0.00 0.00 0.00 0.00	\$0.00 \$0.00 \$0.00 \$0.00	0.00 21,535.95 801.32 5,379.32	\$0.00 \$298,615.82 \$38,275.46 \$355,193.19	0.00 11.86 1.00 0.00	\$0.00 \$27.00 \$0.00 \$0.00	1,704.17 113.24 6,612.57 6,113.65	1,704.17 21,661.05 7,414.89 11,492.97
Squaw Creek Swan Lake Two Rivers	(11)*	0.00 0.00 0.00 0.00	\$0.00 \$0.00 \$0.00 \$0.00 \$0.00	0.00 0.00 0.00 0.00 0.00	\$0.00 \$0.00 \$0.00 \$0.00 \$0.00	0.00 21,535.95 801.32 5,379.32 0.00	\$0.00 \$298,615.82 \$38,275.46 \$355,193.19 \$0.00	0.00 11.86 1.00 0.00 0.00	\$0.00 \$27.00 \$0.00 \$0.00 \$0.00	1,704.17 113.24 6,612.57 6,113.65 232.00	1,704.17 21,661.05 7,414.89 11,492.97 232.00
Squaw Creek Swan Lake Two Rivers State Total	(11)*	0.00 0.00 0.00 0.00	\$0.00 \$0.00 \$0.00 \$0.00 \$0.00	0.00 0.00 0.00 0.00 0.00	\$0.00 \$0.00 \$0.00 \$0.00 \$0.00	0.00 21,535.95 801.32 5,379.32 0.00	\$0.00 \$298,615.82 \$38,275.46 \$355,193.19 \$0.00	0.00 11.86 1.00 0.00 0.00	\$0.00 \$27.00 \$0.00 \$0.00 \$0.00	1,704.17 113.24 6,612.57 6,113.65 232.00	1,704.17 21,661.05 7,414.89 11,492.97 232.00
Squaw Creek Swan Lake Two Rivers State Total Montana	(11)*	0.00 0.00 0.00 0.00 0.00	\$0.00 \$0.00 \$0.00 \$0.00 \$0.00 <b>\$0.00</b>	0.00 0.00 0.00 0.00 0.00 0.00	\$0.00 \$0.00 \$0.00 \$0.00 \$0.00 <b>\$0.00</b>	0.00 21,535.95 801.32 5,379.32 0.00 <b>32,572.41</b>	\$0.00 \$298,615.82 \$38,275.46 \$355,193.19 \$0.00 <b>\$2,315,733.72</b>	0.00 11.86 1.00 0.00 0.00 <b>12.86</b>	\$0.00 \$27.00 \$0.00 \$0.00 \$0.00 \$27.00	1,704.17 113.24 6,612.57 6,113.65 232.00 <b>22,121.97</b>	1,704.17 21,661.05 7,414.89 11,492.97 232.00 <b>54,707.24</b>
Squaw Creek Swan Lake Two Rivers State Total Montana Benton Lake Black Coulee Bowdoin	(11)*	0.00 0.00 0.00 0.00 0.00 0.00 0.00 0.0	\$0.00 \$0.00 \$0.00 \$0.00 \$0.00 \$0.00 \$0.00 \$0.00 \$0.00 \$0.00	0.00 0.00 0.00 0.00 0.00 0.00 0.00	\$0.00 \$0.00 \$0.00 \$0.00 <b>\$0.00</b> \$0.00 \$0.00 \$0.00 \$0.00	0.00 21,535.95 801.32 5,379.32 0.00 <b>32,572.41</b> 147.64 0.00 0.00	\$0.00 \$298,615.82 \$38,275.46 \$355,193.19 \$0.00 <b>\$2,315,733.72</b> \$5,315.00 \$0.00 \$0.00	0.00 11.86 1.00 0.00 0.00 <b>12.86</b> 60.94	\$0.00 \$27.00 \$0.00 \$0.00 \$27.00 \$8,763.00 \$0.00 \$0.00	1,704.17 113.24 6,612.57 6,113.65 232.00 <b>22,121.97</b> 12,292.94 1,308.88 15,551.97	1,704.17 21,661.05 7,414.89 11,492.97 232.00 <b>54,707.24</b> 12,501.52 1,308.88 15,551.97
Squaw Creek Swan Lake Two Rivers State Total Montana Benton Lake Black Coulee Bowdoin Charles M. Russell	(11)*	0.00 0.00 0.00 0.00 0.00 0.00 0.00 0.0	\$0.00 \$0.00 \$0.00 \$0.00 <b>\$0.00</b> \$0.00 \$0.00 \$0.00 \$0.00 \$0.00 \$0.00	0.00 0.00 0.00 0.00 0.00 0.00 0.00 0.0	\$0.00 \$0.00 \$0.00 \$0.00 <b>\$0.00</b> \$0.00 \$0.00 \$0.00 \$0.00 \$0.00	0.00 21,535.95 801.32 5,379.32 0.00 <b>32,572.41</b> 147.64 0.00 0.00 0.00	\$0.00 \$298,615.82 \$38,275.46 \$355,193.19 \$0.00 <b>\$2,315,733.72</b> \$5,315.00 \$0.00 \$0.00 \$0.00	0.00 11.86 0.00 0.00 <b>12.86</b> 60.94 0.00 0.00 0.00	\$0.00 \$27.00 \$0.00 \$0.00 \$27.00 \$27.00 \$8,763.00 \$0.00 \$0.00 \$0.00	1,704.17 113.24 6,612.57 6,113.65 232.00 <b>22,121.97</b> 12,292.94 1,308.88 15,551.97 933,630.88	1,704.17 21,661.05 7,414.89 11,492.97 232.00 <b>54,707.24</b> 12,501.52 1,308.88 15,551.97 933,630.88
Squaw Creek         Swan Lake         Two Rivers         State Total         Montana         Benton Lake         Black Coulee         Bowdoin         Charles M. Russell         Creedman Coulee	(11)* 4	0.00 0.00 0.00 0.00 0.00 0.00 0.00 0.0	\$0.00 \$0.00 \$0.00 \$0.00 <b>\$0.00</b> \$0.00 \$0.00 \$0.00 \$0.00 \$0.00 \$0.00 \$0.00	0.00 0.00 0.00 0.00 0.00 0.00 0.00 0.0	\$0.00 \$0.00 \$0.00 \$0.00 <b>\$0.00</b> \$0.00 \$0.00 \$0.00 \$0.00 \$0.00 \$0.00	0.00 21,535.95 801.32 5,379.32 0.00 <b>32,572.41</b> 147.64 0.00 0.00 0.00 0.00	\$0.00 \$298,615.82 \$38,275.46 \$355,193.19 \$0.00 <b>\$2,315,733.72</b> \$5,315.00 \$0.00 \$0.00 \$0.00 \$0.00	0.00 11.86 0.00 0.00 <b>12.86</b> 60.94 0.00 0.00 0.00 0.00	\$0.00 \$27.00 \$0.00 \$0.00 <b>\$27.00</b> \$8,763.00 \$0.00 \$0.00 \$0.00 \$0.00 \$0.00	1,704.17 113.24 6,612.57 6,113.65 232.00 <b>22,121.97</b> 12,292.94 1,308.88 15,551.97 933,630.88 2,728.00	1,704.17 21,661.05 7,414.89 11,492.97 232.00 <b>54,707.24</b> 12,501.52 1,308.88 15,551.97 933,630.88 2,728.00
Squaw Creek         Swan Lake         Two Rivers         State Total         Montana         Benton Lake         Black Coulee         Bowdoin         Charles M. Russell         Creedman Coulee         FSA Interest MT	(11)*	0.00 0.00 0.00 0.00 0.00 0.00 0.00 0.0	\$0.00 \$0.00 \$0.00 \$0.00 <b>\$0.00</b> \$0.00 \$0.00 \$0.00 \$0.00 \$0.00 \$0.00 \$0.00 \$0.00 \$0.00	0.00 0.00 0.00 0.00 0.00 0.00 0.00 0.0	\$0.00 \$0.00 \$0.00 \$0.00 <b>\$0.00</b> \$0.00 \$0.00 \$0.00 \$0.00 \$0.00 \$0.00 \$0.00	0.00 21,535.95 801.32 5,379.32 0.00 <b>32,572.41</b> 147.64 0.00 0.00 0.00 0.00 0.00	\$0.00 \$298,615.82 \$38,275.46 \$355,193.19 \$0.00 <b>\$2,315,733.72</b> \$5,315.00 \$0.00 \$0.00 \$0.00 \$0.00 \$0.00	0.00 11.86 1.00 0.00 <b>12.86</b> 60.94 0.00 0.00 0.00 0.00 0.00	\$0.00 \$27.00 \$0.00 \$0.00 <b>\$27.00</b> \$8,763.00 \$0.00 \$0.00 \$0.00 \$0.00 \$0.00 \$0.00	1,704.17 113.24 6,612.57 6,113.65 232.00 <b>22,121.97</b> 12,292.94 1,308.88 15,551.97 933,630.88 2,728.00 2,065.12	1,704.17 21,661.05 7,414.89 11,492.97 232.00 <b>54,707.24</b> 12,501.52 1,308.88 15,551.97 933,630.88 2,728.00 2,065.12
Squaw Creek         Swan Lake         Two Rivers         State Total         Montana         Benton Lake         Black Coulee         Bowdoin         Charles M. Russell         Creedman Coulee         FSA Interest MT         Hailstone	(11)* 4	0.00 0.00 0.00 0.00 0.00 0.00 0.00 0.0	\$0.00 \$0.00 \$0.00 \$0.00 \$0.00 \$0.00 \$0.00 \$0.00 \$0.00 \$0.00 \$0.00 \$0.00 \$0.00 \$0.00 \$0.00 \$0.00 \$0.00	0.00 0.00 0.00 0.00 0.00 0.00 0.00 0.0	\$0.00 \$0.00 \$0.00 \$0.00 <b>\$0.00</b> \$0.00 \$0.00 \$0.00 \$0.00 \$0.00 \$0.00 \$0.00 \$0.00	0.00 21,535.95 801.32 5,379.32 0.00 <b>32,572.41</b> 147.64 0.00 0.00 0.00 0.00 0.00 0.00	\$0.00 \$298,615.82 \$38,275.46 \$355,193.19 \$0.00 <b>\$2,315,733.72</b> \$5,315.00 \$0.00 \$0.00 \$0.00 \$0.00 \$0.00 \$0.00	0.00 11.86 0.00 0.00 <b>12.86</b> 60.94 0.00 0.00 0.00 0.00 0.00 0.00	\$0.00 \$27.00 \$0.00 \$0.00 \$27.00 \$27.00 \$8,763.00 \$0.00 \$0.00 \$0.00 \$0.00 \$0.00 \$0.00 \$0.00	1,704.17 113.24 6,612.57 6,113.65 232.00 <b>22,121.97</b> 12,292.94 1,308.88 15,551.97 933,630.88 2,728.00 2,065.12 920.00	1,704.17 21,661.05 7,414.89 11,492.97 232.00 <b>54,707.24</b> 12,501.52 1,308.88 15,551.97 933,630.88 2,728.00 2,065.12 920.00
Squaw Creek         Swan Lake         Two Rivers         State Total         Montana         Benton Lake         Black Coulee         Bowdoin         Charles M. Russell         Creedman Coulee         FSA Interest MT         Hailstone         Halfbreed Lake	(11)* 4	0.00 0.00 0.00 0.00 0.00 0.00 0.00 0.0	\$0.00 \$0.00 \$0.00 \$0.00 \$0.00 \$0.00 \$0.00 \$0.00 \$0.00 \$0.00 \$0.00 \$0.00 \$0.00 \$0.00 \$0.00 \$0.00 \$0.00 \$0.00 \$0.00	0.00 0.00 0.00 0.00 0.00 0.00 0.00 0.0	\$0.00 \$0.00 \$0.00 \$0.00 <b>\$0.00</b> \$0.00 \$0.00 \$0.00 \$0.00 \$0.00 \$0.00 \$0.00 \$0.00 \$0.00 \$0.00 \$0.00 \$0.00	0.00 21,535.95 801.32 5,379.32 0.00 <b>32,572.41</b> 147.64 0.00 0.00 0.00 0.00 0.00 0.00 0.00 0	\$0.00 \$298,615.82 \$38,275.46 \$355,193.19 \$0.00 <b>\$2,315,733.72</b> \$5,315.00 \$0.00 \$0.00 \$0.00 \$0.00 \$0.00 \$0.00 \$0.00 \$0.00 \$0.00 \$0.00	0.00 11.86 0.00 0.00 <b>12.86</b> 60.94 0.00 0.00 0.00 0.00 0.00 0.00 0.00	\$0.00 \$27.00 \$0.00 \$0.00 \$27.00 \$27.00 \$27.00 \$0.00 \$0.00 \$0.00 \$0.00 \$0.00 \$0.00 \$0.00 \$0.00 \$0.00 \$0.00 \$0.00	1,704.17 113.24 6,612.57 6,113.65 232.00 <b>22,121.97</b> 12,292.94 1,308.88 15,551.97 933,630.88 2,728.00 2,065.12 920.00 399.22	1,704.17 21,661.05 7,414.89 11,492.97 232.00 <b>54,707.24</b> 12,501.52 1,308.88 15,551.97 933,630.88 2,728.00 2,065.12 920.00 4,318.24
Squaw Creek         Swan Lake         Two Rivers         State Total         Montana         Benton Lake         Black Coulee         Bowdoin         Charles M. Russell         Creedman Coulee         FSA Interest MT         Hailstone         Halfbreed Lake         Hewitt Lake	(11)* 4	0.00 0.00 0.00 0.00 0.00 0.00 0.00 0.0	\$0.00 \$0.00 \$0.00 \$0.00 \$0.00 \$0.00 \$0.00 \$0.00 \$0.00 \$0.00 \$0.00 \$0.00 \$0.00 \$0.00 \$0.00 \$0.00 \$0.00 \$0.00 \$0.00 \$0.00	0.00 0.00 0.00 0.00 0.00 0.00 0.00 0.0	\$0.00 \$0.00 \$0.00 \$0.00 <b>\$0.00</b> \$0.00 \$0.00 \$0.00 \$0.00 \$0.00 \$0.00 \$0.00 \$0.00 \$0.00 \$0.00 \$0.00 \$0.00 \$0.00	0.00 21,535.95 801.32 5,379.32 0.00 <b>32,572.41</b> 147.64 0.00 0.00 0.00 0.00 0.00 0.00 0.00 0	\$0.00 \$298,615.82 \$38,275.46 \$355,193.19 \$0.00 <b>\$2,315,733.72</b> \$5,315.00 \$0.00 \$0.00 \$0.00 \$0.00 \$0.00 \$0.00 \$0.00 \$0.00 \$0.00 \$0.00 \$0.00 \$0.00 \$0.00	0.00 11.86 1.00 0.00 <b>12.86</b> 60.94 0.00 0.00 0.00 0.00 0.00 0.00 0.00	\$0.00 \$27.00 \$0.00 \$0.00 <b>\$27.00</b> \$27.00 \$0.00 \$0.00 \$0.00 \$0.00 \$0.00 \$0.00 \$0.00 \$0.00 \$0.00 \$0.00 \$0.00 \$0.00	1,704.17 113.24 6,612.57 6,113.65 232.00 <b>22,121.97</b> 12,292.94 1,308.88 15,551.97 933,630.88 2,728.00 2,065.12 920.00 399.22 1,360.92	1,704.17 21,661.05 7,414.89 11,492.97 232.00 <b>54,707.24</b> 12,501.52 1,308.88 15,551.97 933,630.88 2,728.00 2,065.12 920.00 4,318.24 1,360.92
Squaw Creek         Swan Lake         Two Rivers         State Total         Montana         Benton Lake         Black Coulee         Bowdoin         Charles M. Russell         Creedman Coulee         FSA Interest MT         Hailstone         Halfbreed Lake         Hewitt Lake         Lake Mason	(11)* 4	0.00 0.00 0.00 0.00 0.00 0.00 0.00 0.0	\$0.00 \$0.00	0.00 0.00 0.00 0.00 0.00 0.00 0.00 0.0	\$0.00 \$0.00 \$0.00 \$0.00 \$0.00 \$0.00 \$0.00 \$0.00 \$0.00 \$0.00 \$0.00 \$0.00 \$0.00 \$0.00 \$0.00 \$0.00 \$0.00 \$0.00 \$0.00 \$0.00	0.00 21,535.95 801.32 5,379.32 0.00 <b>32,572.41</b> 147.64 0.00 0.00 0.00 0.00 0.00 0.00 0.00 0	\$0.00 \$298,615.82 \$38,275.46 \$355,193.19 \$0.00 <b>\$2,315,733.72</b> \$5,315.00 \$0.00 \$0.00 \$0.00 \$0.00 \$0.00 \$0.00 \$0.00 \$0.00 \$0.00 \$0.00 \$291,000.00 \$0.00	0.00 11.86 0.00 0.00 <b>12.86</b> 60.94 0.00 0.00 0.00 0.00 0.00 0.00 640.00 0.00	\$0.00 \$27.00 \$0.00 \$0.00 <b>\$27.00</b> \$27.00 \$0.00 \$0.00 \$0.00 \$0.00 \$0.00 \$0.00 \$0.00 \$0.00 \$0.00 \$0.00 \$0.00 \$0.00 \$0.00 \$0.00 \$0.00 \$0.00 \$0.00 \$0.00	1,704.17 113.24 6,612.57 6,113.65 232.00 <b>22,121.97</b> 12,292.94 1,308.88 15,551.97 933,630.88 2,728.00 2,065.12 920.00 399.22 1,360.92 12,714.07	1,704.17 21,661.05 7,414.88 11,492.97 232.00 <b>54,707.24</b> 12,501.52 1,308.88 15,551.97 933,630.88 2,728.00 2,065.12 920.00 4,318.24 1,360.92 16,814.52
Squaw Creek         Swan Lake         Two Rivers         State Total         Montana         Benton Lake         Black Coulee         Bowdoin         Charles M. Russell         Creedman Coulee         FSA Interest MT         Hailstone         Halfbreed Lake         Hewitt Lake         Lake Mason         Lake Thibadeau	(11)* 4	0.00 0.00 0.00 0.00 0.00 0.00 0.00 0.0	\$0.00 \$0.000 \$0.000 \$0.000 \$0.000 \$0.000 \$0.000 \$0.000 \$0.000 \$0.000 \$0.000 \$0	0.00 0.00 0.00 0.00 0.00 0.00 0.00 0.0	\$0.00 \$0.00	0.00 21,535.95 801.32 5,379.32 0.00 <b>32,572.41</b> 147.64 0.00 0.00 0.00 0.00 0.00 0.00 0.00 0	\$0.00 \$298,615.82 \$38,275.46 \$355,193.19 \$0.00 <b>\$2,315,733.72</b> \$5,315.00 \$0.00	0.00 11.86 1.00 0.00 <b>12.86</b> 60.94 0.00 0.00 0.00 0.00 0.00 640.00 0.00 0	\$0.00 \$27.00 \$0.00 \$0.00 <b>\$27.00</b> \$27.00 \$0.00 \$0.00 \$0.00 \$0.00 \$0.00 \$0.00 \$35,328.86 \$0.00 \$0.00 \$0.00 \$0.00	1,704.17 113.24 6,612.57 6,113.65 232.00 <b>22,121.97</b> 12,292.94 1,308.88 15,551.97 933,630.88 2,728.00 2,065.12 920.00 399.22 1,360.92 12,714.07 3,868.48	1,704.17 21,661.05 7,414.89 11,492.97 232.00 <b>54,707.24</b> 12,501.52 1,308.88 15,551.97 933,630.88 2,728.00 2,065.12 920.00 4,318.24 1,360.92 16,814.52 3,868.48
Squaw Creek         Swan Lake         Two Rivers         State Total         Montana         Benton Lake         Black Coulee         Bowdoin         Charles M. Russell         Creedman Coulee         FSA Interest MT         Hailstone         Halfbreed Lake         Hewitt Lake         Lake Mason         Lake Thibadeau         Lamesteer	(11)* 4	0.00 0.00 0.00 0.00 0.00 0.00 0.00 0.0	\$0.00 \$0.000 \$0.000 \$0.000 \$0.000 \$0.000 \$0.000 \$0.000 \$0.000 \$0.000 \$0.000 \$0	0.00 0.00 0.00 0.00 0.00 0.00 0.00 0.0	\$0.00 \$0.00 \$0.00 \$0.00 <b>\$0.00</b> \$0.00	0.00 21,535.95 801.32 5,379.32 0.00 <b>32,572.41</b> 147.64 0.00 0.00 0.00 0.00 0.00 0.00 0.00 0	\$0.00 \$298,615.82 \$38,275.46 \$355,193.19 \$0.00 <b>\$2,315,733.72</b> \$5,315.00 \$0.00	0.00 11.86 1.00 0.00 <b>12.86</b> 60.94 0.00 0.00 0.00 0.00 0.00 640.00 0.00 0	\$0.00 \$27.00 \$0.00 \$0.00 \$27.00 \$27.00 \$27.00 \$0.00 \$0.00 \$0.00 \$0.00 \$0.00 \$35,328.86 \$0.00 \$35,328.86 \$0.00 \$0.00 \$0.00 \$0.00 \$0.00 \$0.00 \$0.00	1,704.17 113.24 6,612.57 6,113.65 232.00 <b>22,121.97</b> 12,292.94 1,308.88 15,551.97 933,630.88 2,728.00 2,065.12 920.00 399.22 1,360.92 12,714.07 3,868.48 800.00	1,704.17 21,661.05 7,414.89 11,492.97 232.00 <b>54,707.24</b> 12,501.52 1,308.88 15,551.97 933,630.88 2,728.00 2,065.12 920.00 4,318.24 1,360.92 16,814.52 3,868.48 800.00
Suaw Creek         Swan Lake         Two Rivers         State Total         Montana         Benton Lake         Black Coulee         Bowdoin         Charles M. Russell         Creedman Coulee         FSA Interest MT         Hailstone         Halfbreed Lake         Hewitt Lake         Lake Mason         Lake Thibadeau         Lamesteer         Lee Metcalf	(11)* 4	0.00 0.00 0.00 0.00 0.00 0.00 0.00 0.0	\$0.00 \$0.000 \$0.000 \$0.000 \$0.000 \$0.000 \$0.000 \$0.000 \$0.000 \$0.000 \$0.000 \$0	0.00 0.00 0.00 0.00 0.00 0.00 0.00 0.0	\$0.00 \$0.000 \$0.00 \$0.000 \$0.000 \$0.000 \$0.000 \$0.000 \$0.000 \$0.0000\$000 \$0.0000\$000\$	0.00 21,535.95 801.32 5,379.32 0.00 <b>32,572.41</b> 147.64 0.00 0.00 0.00 0.00 0.00 0.00 0.00 0	\$0.00 \$298,615.82 \$38,275.46 \$355,193.19 \$0.00 <b>\$2,315,733.72</b> \$5,315.00 \$0.00 \$0.00 \$0.00 \$0.00 \$0.00 \$0.00 \$291,000.00 \$291,000.00 \$0.00 \$0.00 \$0.00 \$0.00 \$0.00 \$0.00 \$0.00 \$0.00 \$0.00 \$0.00 \$0.00 \$0.00 \$0.00 \$0.00 \$0.00 \$0.00 \$0.00 \$0.00	0.00 11.86 1.00 0.00 <b>12.86</b> 60.94 0.00 0.00 0.00 0.00 0.00 640.00 0.00 0	\$0.00 \$27.00 \$0.00 \$0.00 \$27.00 \$27.00 \$0.00 \$0.00 \$0.00 \$0.00 \$0.00 \$35,328.86 \$0.00 \$35,328.86 \$0.00 \$0.00 \$0.00 \$0.00 \$0.00 \$0.00 \$0.00 \$0.00 \$0.00	1,704.17 113.24 6,612.57 6,113.65 232.00 <b>22,121.97</b> 12,292.94 1,308.88 15,551.97 933,630.88 2,728.00 2,065.12 920.00 399.22 1,360.92 12,714.07 3,868.48 800.00 103.23	1,704.17 21,661.05 7,414.82 11,492.97 232.00 <b>54,707.24</b> 12,501.52 1,308.88 15,551.97 933,630.88 2,728.00 2,065.12 920.00 4,318.24 1,360.92 16,814.52 3,868.48 800.00 2,799.52
Suaw Creek         Swan Lake         Two Rivers         State Total         Montana         Benton Lake         Black Coulee         Bowdoin         Charles M. Russell         Creedman Coulee         FSA Interest MT         Hailstone         Halfbreed Lake         Hewitt Lake         Lake Thibadeau         Lamesteer         Lee Metcalf         Lost Trail	(11)* 4	0.00 0.00 0.00 0.00 0.00 0.00 0.00 0.0	\$0.00 \$0.00	0.00 0.00 0.00 0.00 0.00 0.00 0.00 0.0	\$0.00 \$0.000\$00 \$0.000\$000\$	0.00 21,535.95 801.32 5,379.32 0.00 <b>32,572.41</b> 147.64 0.00 0.00 0.00 0.00 0.00 0.00 0.00 0	\$0.00 \$298,615.82 \$38,275.46 \$355,193.19 \$0.00 <b>\$2,315,733.72</b> \$5,315.00 \$0.00 \$0.00 \$0.00 \$0.00 \$0.00 \$291,000.00 \$291,000.00 \$291,000.00 \$0.00	0.00 11.86 0.00 0.00 <b>12.86</b> 0.00 0.00 0.00 0.00 0.00 0.00 0.00 0.	\$0.00 \$27.00 \$0.00 \$0.00 \$27.00 \$27.00 \$27.00 \$0.00 \$0.00 \$0.00 \$0.00 \$35,328.86 \$0.00 \$35,328.86 \$0.00 \$0.00 \$35,328.86 \$0.000 \$0.000 \$0.000\$000\$	1,704.17 113.24 6,612.57 6,113.65 232.00 <b>22,121.97</b> 12,292.94 1,308.88 15,551.97 933,630.88 2,728.00 2,065.12 920.00 399.22 1,360.92 12,714.07 3,868.48 800.00 103.23 3,182.87	1,704.17 21,661.05 7,414.89 11,492.97 232.00 54,707.24 12,501.52 1,308.88 15,551.97 933,630.88 2,728.00 2,065.12 920.00 4,318.24 1,360.92 16,814.52 3,868.48 800.00 2,799.52 8,905.11
Suaw Creek         Swan Lake         Two Rivers         State Total         Montana         Benton Lake         Black Coulee         Bowdoin         Charles M. Russell         Creedman Coulee         FSA Interest MT         Hailstone         Halfbreed Lake         Hewitt Lake         Lake Mason         Lake Thibadeau         Lamesteer         Lee Metcalf	(11)* 4	0.00 0.00 0.00 0.00 0.00 0.00 0.00 0.0	\$0.00 \$0.000 \$0.000 \$0.000 \$0.000 \$0.000 \$0.000 \$0.000 \$0.000 \$0.000 \$0.000 \$0	0.00 0.00 0.00 0.00 0.00 0.00 0.00 0.0	\$0.00 \$0.000 \$0.00 \$0.000 \$0.000 \$0.000 \$0.000 \$0.000 \$0.000 \$0.0000\$000 \$0.0000\$000\$	0.00 21,535.95 801.32 5,379.32 0.00 <b>32,572.41</b> 147.64 0.00 0.00 0.00 0.00 0.00 0.00 0.00 0	\$0.00 \$298,615.82 \$38,275.46 \$355,193.19 \$0.00 <b>\$2,315,733.72</b> \$5,315.00 \$0.00 \$0.00 \$0.00 \$0.00 \$0.00 \$0.00 \$291,000.00 \$291,000.00 \$0.00 \$0.00 \$0.00 \$0.00 \$0.00 \$0.00 \$0.00 \$0.00 \$0.00 \$0.00 \$0.00 \$0.00 \$0.00 \$0.00 \$0.00 \$0.00 \$0.00 \$0.00	0.00 11.86 1.00 0.00 <b>12.86</b> 60.94 0.00 0.00 0.00 0.00 0.00 640.00 0.00 0	\$0.00 \$27.00 \$0.00 \$0.00 \$27.00 \$27.00 \$0.00 \$0.00 \$0.00 \$0.00 \$0.00 \$35,328.86 \$0.00 \$35,328.86 \$0.00 \$0.00 \$0.00 \$0.00 \$0.00 \$0.00 \$0.00 \$0.00 \$0.00	1,704.17 113.24 6,612.57 6,113.65 232.00 <b>22,121.97</b> 12,292.94 1,308.88 15,551.97 933,630.88 2,728.00 2,065.12 920.00 399.22 1,360.92 12,714.07 3,868.48 800.00 103.23	1,704.17 21,661.05 7,414.82 11,492.97 232.00 <b>54,707.24</b> 12,501.52 1,308.88 15,551.97 933,630.88 2,728.00 2,065.12 920.00 4,318.24 1,360.92 16,814.52 3,868.48 800.00 2,799.52

	-	FISCA	L YEAR MBC	F ACQUISIT	ION		CUMULATIVE TOTALS AT END OF FISCAL YEAR           MBCF         All Other Acres           Acres         Cost         Acres         Cost         Acres         All Other Acres           9,688.19         \$577,280.00         0.00         \$0.00         46,401.37           0.00         \$507,280.00         0.00         \$0.00         46,401.37           0.00         \$507,280.00         0.00         \$0.00         3,392.87           32,302.14         \$8,872,776.00         4,836.30         \$151,716.72         1,147,792.14           3,710.00         \$31,048.00         31.49         \$3,3189.00         42,253.86           3,660.32         \$591,507.20         0.00         \$0.00         663.88           0.00         \$0.00         0.00         \$0.00         3,11.376           6,158.34         \$62,747.00         0.00         \$0.00         66,339.75           13,528.66         \$6853.302.20         31.49         \$3,189.00         112,971.25           0.00         \$0.00         \$0.00         \$0.00         247.73           320.00         \$5,600.00         0.00         \$0.00         1,614,993.49           0.00         \$500,000.00         0.75         \$0.00         1				
		Fee T	itle	Easemen	t or Lease	Fee			it or Lease	All Other	Total
State and Unit		Acres	Cost	Acres	Cost	Acres	Cost			Acres	Acres
Montana (Continued)											
UL Bend		0.00	\$0.00	0.00	\$0.00	9,688.19	\$577,280.00	0.00	\$0.00	46,401.37	56,089.56
War Horse		0.00	\$0.00	0.00	\$0.00						3,392.87
State Total	18	0.00	\$0.00	0.00	\$24,100.00	32,302.14	\$8,872,776.00	4,836.30	\$151,716.72	1,147,792.14	1,184,930.58
Nebraska											
Crescent Lake		0.00	\$0.00	0.00	\$0.00	3,710.00	\$31,048.00	31.49	\$3,189.00	42,253.86	45,995.35
Desoto	(19)*	0.00	\$0.00	0.00	\$0.00	3,660.32	\$591,507.20	0.00	\$0.00	663.88	4,324.20
FSA Interest NE	***	0.00	\$0.00	0.00	\$0.00	0.00	\$0.00	0.00	\$0.00	3,113.76	3,113.76
Valentine		0.00	\$0.00	0.00	\$0.00	6,158.34	\$62,747.00	0.00	\$0.00	66,939.75	73,098.09
State Total	2	0.00	\$0.00	0.00	\$0.00	13,528.66	\$685,302.20	31.49	\$3,189.00	112,971.25	126,531.40
Nevada											
Anaho Island		0.00	\$0.00	0.00	\$0.00	0.00	\$0.00	0.00	\$0.00	247.73	247.73
Desert		0.00	\$0.00	0.00	\$0.00	320.00	\$5,600.00	0.00		1,614,993.49	1,615,313.49
Fallon		0.00	\$0.00	0.00	\$0.00					17,901.94	17,901.94
Pahranagat		0.00	\$0.00	0.00	\$0.00						5,383.90
Ruby Lake		0.00	\$0.00	0.00	\$0.00	-					39,926.10
Sheldon	(4)	0.00	\$0.00	0.00	\$0.00						572,986.15
Stillwater		0.00	\$0.00	0.00	\$0.00						87,265.31
State Total	7	0.00	\$0.00	0.00	\$0.00	57,325.00	\$716,039.25	0.75	\$0.00	2,281,698.87	2,339,024.62
New Hampshire											
Silvio O. Conte	(42)*	0.00	\$0.00	0.00	\$0.00	2,690.09	\$2,733,645.50	3.40	\$2,054.50	5,687.89	8,381.38
Umbagog	(37)	0.00	\$0.00	0.00	\$0.00	10,656.39	\$6,135,246.58	0.00	\$1.00	13,971.62	24,628.01
State Total	1	0.00	\$0.00	0.00	\$0.00	13,346.48	\$8,868,892.08	3.40	\$2,055.50	19,659.51	33,009.39
New Jersey											
Cape May		0.00	\$0.00	0.00	\$0.00	4,564.56	\$5,038,193.00	0.00	\$0.00	7,568.11	12,132.67
Edwin B. Forsythe		0.00	\$0.00	0.00	\$0.00	40,002.73	\$17,903,592.97	0.00	\$1,300.00	7,434.44	47,437.17
Great Swamp		0.00	\$0.00	0.00	\$0.00	2,808.67	\$3,577,691.05	0.00	\$0.00	4,970.92	7,779.59
Supawna Meadows	(00) ×	0.00	\$0.00	0.00	\$0.00	2,526.83	\$968,744.00	0.00	\$0.00	746.52	3,273.35
Wallkill River State Total	(39)* <b>4</b>	0.00 <b>0.00</b>	\$0.00 <b>\$0.00</b>	0.00 <b>0.00</b>	\$0.00 <b>\$0.00</b>	1,382.51 <b>51,285.30</b>	\$3,001,912.50 \$30,490,133.52	2.08 <b>2.08</b>	\$1.00 <b>\$1,301.00</b>	4,266.08 <b>24,986.07</b>	5,650.67 76,273.45
New Mexico	4	0.00	\$U.UU	0.00	\$0.00	51,205.30	\$30,490,133.32	2.00	\$1,301.00	24,900.07	/0,2/3.43
		0.00	¢0.00	0.00	¢0.00	10 750 00	¢E0 204 00	0.00	¢0.00	10.054.00	24 000 04
Bitter Lake		0.00	\$0.00 \$0.00	0.00	\$0.00	10,753.66 56,850.31	\$52,304.00 \$125,311.00	0.00 0.00	\$0.00 \$0.00	13,854.98	24,608.64 57,331.18
Bosque del Apache Las Vegas		0.00	\$0.00	0.00	\$0.00 \$0.00	8,672.08	\$2,121,150.00	0.00	\$0.00	480.87 0.00	8,672.08
Maxwell		0.00	\$0.00	0.00	\$0.00	2,791.69	\$423,370.79	0.00	\$0.00	906.90	3,698.59
State Total	4	0.00	\$0.00	0.00	\$0.00	79,067.74	\$2,722,135.79	0.00	\$0.00	15,242.75	94,310.49
New York		0.00		0.00	\$0.00	10,001111	QL,7LL,100.70	0.00	\$0.00	10,212.70	0 1,0 10.10
Amagansett		0.00	\$0.00	0.00	\$0.00	0.00	\$0.00	0.00	\$0.00	35.84	35.84
Conscience Point		0.00	\$0.00	0.00	\$0.00	0.00	\$0.00	0.00	\$0.00	60.40	60.40
Elizabeth A. Morton		0.00	\$0.00	0.00	\$0.00	0.00	\$0.00	0.00	\$0.00	187.19	187.19
FSA Interest NY	***	0.00	\$0.00	0.00	\$0.00	0.00	\$0.00	0.00	\$0.00	2,706.76	2,706.76
Iroquois		0.00	\$0.00	0.00	\$0.00	10,757.81	\$1,279,615.46	0.00	\$0.00	70.25	10,828.06
Montezuma		0.00	\$0.00	0.00	\$0.00	8,612.60	\$5,027,718.56	0.00	\$0.00	1,391.98	10,004.58
Oyster Bay		0.00	\$0.00	0.00	\$0.00	0.00	\$0.00	0.00	\$0.00	3,204.08	3,204.08
Seatuck		0.00	\$0.00	0.00	\$0.00	0.00	\$0.00	0.00	\$0.00	209.23	209.23
Shawangunk Grasslands		0.00	\$0.00	0.00	\$0.00	0.00	\$0.00	0.00	\$0.00	597.54	597.54
Target Rock		0.00	\$0.00	0.00	\$0.00	0.00	\$0.00	0.00	\$0.00	80.09	80.09
Wallkill River	(40)	0.00	\$0.00	0.00	\$0.00	0.00	\$0.00	0.00	\$0.00	307.69	307.69
Wertheim		0.00	\$0.00	0.00	\$0.00	188.70	\$193,217.80	0.00	\$0.00	2,499.09	2,687.79
State Total	11	0.00	\$0.00	0.00	\$0.00	19,559.11	\$6,500,551.82	0.00	\$0.00	11,350.14	30,909.25
North Carolina											
Cedar Island		0.00	\$0.00	0.00	\$0.00	12,498.77	\$389,171.21	0.00	\$0.00	1,997.55	14,496.32
Currituck		0.00	\$0.00	0.00	\$0.00	3,762.61	\$8,689,434.00	225.76	\$120,000.00	4,335.52	8,323.89
FSA Interest NC	***	0.00	\$0.00	0.00	\$0.00	0.00	\$0.00	0.00	\$0.00	7,336.58	7,336.58
Great Dismal Swamp	(16)	0.00	\$0.00	0.00	\$0.00	2,790.60	\$3,155,540.00	0.00	\$1.00	24,811.80	27,602.40
Mackay Island	(16)	0.00	\$0.00	0.00	\$0.00	6,370.24	\$1,172,606.95	0.00	\$0.00	1,015.56	7,385.80
Mattamuskeet		0.00	\$0.00	0.00	\$0.00	252.04	\$1,285.35	0.00	\$0.00	49,921.89	50,173.93
Pea Island		0.00	\$0.00	0.00	\$0.00	5,787.97	\$40,401.86	0.00	\$0.00	46.40	5,834.37
Pee Dee Reason Lakas		0.00	\$0.00	0.00	\$0.00	8,438.19	\$2,561,694.76	0.75	\$157.00 \$0.00	27.66	8,466.60
Pocosin Lakes		0.00	\$0.00	0.00	\$0.00	12,350.35	\$1,682,157.99	0.00	\$0.00	97,756.29	110,106.64

	FIS	CAL YEAR MBC	F ACQUISI	TION				T END OF FISCA	L YEAR	
	Fee	e Title	Easeme	nt or Lease	For	MB Title	-	ent or Lease	All Other	Total
State and Unit	Acres	Cost	Acres	Cost	Acres	Cost	Acres	Cost	Acres	Acres
North Carolina (Continued)					710100					
Swanguarter	0.00	\$0.00	0.00	\$0.00	15,492.76	\$60,920.93	0.00	\$0.00	918.33	16,411.09
	10 0.00	\$0.00	0.00	\$0.00	83,435.96	\$26,091,471.05	226.51	\$120,158.00	193,037.58	276,700.05
North Dakota										
Appert Lake	0.00	\$0.00	0.00	\$0.00	0.00	\$0.00	0.00	\$0.00	907.75	907.75
Ardoch	0.00	\$0.00	0.00	\$0.00	288.13	\$2,739.00	0.00	\$0.00	2,408.00	2,696.13
Arrowwood	0.00	\$0.00	0.00	\$0.00	2,097.51	\$46,906.58	0.00	\$0.00	13,845.35	15,942.86
Audubon	0.00	\$0.00	0.00	\$0.00	0.00	\$0.00	0.00	\$0.00	14,739.19	14,739.19
Bone Hill	0.00	\$0.00	0.00	\$0.00	0.00	\$0.00	0.00	\$0.00	640.00	640.00
Brumba	0.00	\$0.00	0.00	\$0.00	0.00	\$0.00	0.00	\$0.00	1,977.48	1,977.48
Buffalo Lake	0.00	\$0.00	0.00	\$0.00	0.00	\$0.00	0.00	\$0.00	1,563.72	1,563.72
Camp Lake	0.00	\$0.00	0.00	\$0.00	0.00	\$0.00	0.00	\$0.00	584.70	584.70
Canfield Lake	0.00	\$0.00	0.00	\$0.00	3.10	\$100.00	0.00	\$0.00	310.13	313.23
Chase Lake Cottonwood Lake	0.00	\$0.00 \$0.00	0.00	\$0.00 \$0.00	4,449.47	\$25,611.00	0.00	\$0.00 \$0.00	0.00 1,013.47	4,449.47
Dakota Grassland	0.00	\$0.00	0.00	\$0.00	0.00	\$0.00 \$0.00	0.00	\$0.00	41,621.77	41,621.77
Dakota Lake	0.00	\$0.00	0.00	\$0.00	0.00	\$0.00	0.00	\$0.00	2,799.78	2,799.78
Des Lacs	0.00	\$0.00	0.00	\$0.00	631.63	\$6,893.60	2.70	\$0.00	18,912.81	19,547.14
Florence Lake	0.00	\$0.00	0.00	\$0.00	1,468.40	\$31,485.00	0.00	\$0.00	419.80	1,888.20
	*** 0.00	\$0.00	0.00	\$0.00	0.00	\$0.00	0.00	\$0.00	4,750.20	4,750.20
Half-way Lake	0.00	\$0.00	0.00	\$0.00	0.00	\$0.00	160.00	\$0.00	0.00	160.00
Hiddenwood	0.00	\$0.00	0.00	\$0.00	0.00	\$0.00	568.35	\$0.00	0.00	568.35
Hobart Lake	0.00	\$0.00	0.00	\$0.00	236.49	\$5,165.00	0.00	\$0.00	1,840.61	2,077.10
Hutchinson Lake	0.00	\$0.00	0.00	\$0.00	0.00	\$0.00	0.00	\$0.00	478.90	478.90
J. Clark Salyer	-6.66	\$0.00	0.00	\$0.00	21,643.29	\$306,352.60	50.52	\$0.00	37,660.65	59,354.46
Johnson Lake	0.00	\$0.00	0.00	\$0.00	0.00	\$0.00	0.00	\$0.00	2,007.91	2,007.91
Kellys Slough	0.00	\$0.00	0.00	\$0.00	0.00	\$0.00	0.00	\$0.00	1,269.50	1,269.50
Lake Alice	0.00	\$0.00	0.00	\$0.00	8,027.86	\$2,067,184.00	8.00	\$0.00	4,059.68	12,095.54
Lake George	0.00	\$0.00	0.00	\$0.00	0.00	\$0.00	0.00	\$0.00	3,118.81	3,118.81
Lake IIo Lake Nettie	0.00	\$0.00 \$0.00	0.00	\$0.00 \$0.00	3,178.30 2,420.60	\$78,582.98 \$148,245.00	0.00	\$0.00 \$0.00	854.82 634.30	4,033.12 3,054.90
Lake Otis	0.00	\$0.00	0.00	\$0.00	2,420.00	\$140,245.00	0.00	\$0.00	320.00	3,034.30
Lake Patricia	0.00	\$0.00	0.00	\$0.00	0.00	\$0.00	0.00	\$0.00	800.23	800.23
Lake Zahl	0.00	\$0.00	0.00	\$0.00	3,178.98	\$53,275.00	0.00	\$0.00	644.21	3,823.19
Lambs Lake	0.00	\$0.00	0.00	\$0.00	0.00	\$0.00	0.00	\$0.00	1,206.67	1,206.67
Little Goose	0.00	\$0.00	0.00	\$0.00	0.00	\$0.00	0.00	\$0.00	288.41	288.41
Long Lake	0.00	\$0.00	0.00	\$0.00	12,578.82	\$77,180.00	217.35	\$10.00	9,702.33	22,498.50
Lords Lake	0.00	\$0.00	0.00	\$0.00	0.00	\$0.00	0.00	\$0.00	1,915.29	1,915.29
Lost Lake	0.00	\$0.00	0.00	\$0.00	0.00	\$0.00	0.00	\$0.00	960.21	960.21
Lostwood	0.00	\$0.00	0.00	\$0.00	3,148.01	\$24,553.00	0.00	\$0.00	24,440.57	27,588.58
Maple River	0.00	\$0.00	0.00	\$0.00	0.00	\$0.00	0.00	\$0.00	712.00	712.00
McLean	0.00	\$0.00	0.00	\$0.00	344.00	\$12,516.00	0.00	\$0.00	416.00	760.00
Pleasant Lake	0.00	\$0.00	0.00	\$0.00	0.00	\$0.00	0.00	\$0.00	897.80	897.80
Pretty Rock	0.00	\$0.00	0.00	\$0.00	0.00	\$0.00	0.00	\$0.00	800.00	800.00
Rabb Lake Rock Lake	0.00	\$0.00 \$0.00	0.00	\$0.00 \$0.00	0.00	\$0.00 \$0.00	0.00	\$0.00 \$0.00	260.80 5,665.96	260.80 5,665.96
Rose Lake	0.00	\$0.00	0.00	\$0.00	0.00	\$0.00	0.00	\$0.00	836.30	836.30
School Section Lake	0.00	\$0.00	0.00	\$0.00	0.00	\$0.00	0.00	\$0.00	297.30	297.30
Shell Lake	0.00	\$0.00	0.00	\$0.00	710.20	\$17,902.00	0.00	\$0.00	1,124.90	1,835.10
Sheyenne Lake	0.00	\$0.00	0.00	\$0.00	0.00	\$0.00	0.00	\$0.00	797.30	797.30
Sibley Lake	0.00	\$0.00	0.00	\$0.00	0.00	\$0.00	0.00	\$0.00	1,077.40	1,077.40
Silver Lake	0.00	\$0.00	0.00	\$0.00	0.00	\$0.00	0.00	\$0.00	3,347.64	3,347.64
Slade	0.00	\$0.00	0.00	\$0.00	0.00	\$0.00	0.00	\$0.00	3,000.20	3,000.20
Snyder Lake	0.00	\$0.00	0.00	\$0.00	0.00	\$0.00	0.00	\$0.00	1,550.18	1,550.18
Springwater	0.00	\$0.00	0.00	\$0.00	0.00	\$0.00	0.00	\$0.00	640.00	640.00
Stewart Lake	0.00	\$0.00	0.00	\$0.00	0.00	\$0.00	0.00	\$0.00	2,230.40	2,230.40
Stoney Slough	0.00	\$0.00	0.00	\$0.00	0.00	\$0.00	0.00	\$0.00	880.00	880.00
Storm Lake	0.00	\$0.00	0.00	\$0.00	0.00	\$0.00	0.00	\$0.00	685.90	685.90
Stump Lake	0.00	\$0.00	0.00	\$0.00	0.00	\$0.00	0.00	\$0.00	27.39	27.39
Sunburst Lake	0.00	\$0.00	0.00	\$0.00	0.00	\$0.00	0.00	\$0.00	327.51	327.51
Tewaukon	0.00	\$0.00	0.00	\$0.00	6,790.23	\$460,122.00	0.00	\$0.00	1,573.39	8,363.62
Tomahawk	0.00	\$0.00	0.00	\$0.00	0.00	\$0.00	0.00	\$0.00	440.00	440.00

	_	FIS	CAL YEAR MBC	F ACQUISI	TION				END OF FISCA	L YEAR	
		Fee	e Title	Easeme	nt or Lease	Faa	MB	-	ar	All Other	Total
State and Unit	-	Acres	Cost	Acres	Cost	Fee Acres	Title Cost	Easement Acres	or Lease Cost	Acres	Acres
North Dakota (Continued)		710100	0001	710100	0000	710100	CODE	710100	0000		
Upper Souris		0.00	\$0.00	0.00	\$0.00	2,939.17	\$41,220.00	3.76	\$0.00	29,359.32	32,302.25
White Lake		0.00	\$0.00	0.00	\$0.00	1,040.00	\$28,800.00	0.00	\$0.00	0.00	1,040.00
Wild Rice Lake		0.00	\$0.00	0.00	\$0.00	0.00	\$0.00	0.00	\$0.00	778.80	778.80
Willow Lake		0.00	\$0.00	0.00	\$0.00	0.00	\$0.00	0.00	\$0.00	2,620.38	2,620.38
Wintering River		0.00	\$0.00	0.00	\$0.00	0.00	\$0.00	0.00	\$0.00	239.26	239.26
Wood Lake		0.00	\$0.00	0.00	\$0.00	0.00	\$0.00	0.00	\$0.00	280.00	280.00
State Total	63	-6.66	\$0.00	0.00	\$0.00	75,174.19	\$3,434,832.76	1,010.68	\$10.00	259,563.38	335,748.25
Ohio											
Cedar Point		0.00	\$0.00	0.00	\$0.00	0.00	\$0.00	0.00	\$0.00	2,449.77	2,449.77
FSA Interest OH	***	0.00	\$0.00	0.00	\$0.00	0.00	\$0.00	0.00	\$0.00	5.00	5.00
Ottawa		0.00	\$0.00	0.00	\$0.00	5,172.11	\$2,572,893.55	590.80	\$2.00	1,095.00	6,857.91
West Sister Island		0.00	\$0.00	0.00	\$0.00	0.00	\$0.00	0.00	\$0.00	80.13	80.13
State Total	3	0.00	\$0.00	0.00	\$0.00	5,172.11	\$2,572,893.55	590.80	\$2.00	3,629.90	9,392.81
Oklahoma											
Deep Fork		0.00	\$0.00	0.00	\$0.00	1,571.50	\$421,000.00	0.00	\$0.00	8,176.78	9,748.28
Little River		0.00	\$0.00	0.00	\$0.00	12,262.16	\$9,881,540.94	0.00	\$0.00	1,748.42	14,010.58
Optima		0.00	\$0.00	0.00	\$0.00	0.00	\$0.00	0.00	\$0.00	4,332.81	4,332.81
Salt Plains		0.00	\$0.00	0.00	\$0.00	1,117.39	\$50,837.00	0.00	\$0.00	31,079.92	32,197.31
Sequoyah		0.00	\$0.00	0.00	\$0.00	0.00	\$0.00	0.00	\$0.00	20,800.00	20,800.00
Tishomingo		0.00	\$0.00	0.00	\$0.00	0.00	\$0.00	0.00	\$0.00	16,464.18	16,464.18
Washita		0.00	\$0.00	0.00	\$0.00	0.00	\$0.00	0.00	\$1.00	8,075.37	8,075.37
State Total	7	0.00	\$0.00	0.00	\$0.00	14,951.05	\$10,353,377.94	0.00	\$1.00	90,677.48	105,628.53
Oregon											
Ankeny		0.00	\$0.00	0.00	\$0.00	2,796.33	\$893,600.00	0.00	\$0.00	0.00	2,796.33
Baskett Slough		0.00	\$0.00	0.00	\$0.00	2,492.33	\$941,985.00	0.00	\$0.00	0.00	2,492.33
Cape Meares		0.00	\$0.00	0.00	\$0.00	0.00	\$0.00	0.00	\$0.00	138.51	138.51
Cold Springs		0.00	\$0.00	0.00	\$0.00	386.88	\$2,760.00	0.00	\$0.00	2,729.95	3,116.83
Deer Flat	(21)*	0.00	\$0.00	0.00	\$0.00	0.00	\$0.00	0.00	\$0.00	220.57	220.57
FSA Interest OR	***	0.00	\$0.00	0.00	\$0.00	0.00	\$0.00	0.00	\$0.00	1,571.76	1,571.76
Hart Mountain		0.00	\$0.00	0.00	\$0.00	54,837.26	\$216,114.58	0.00	\$0.00	216,409.67	271,246.93
Klamath Marsh		0.00	\$0.00	0.00	\$0.00	18,288.86	\$2,070,694.00	0.00	\$0.00	22,756.32	41,045.18
Lewis and Clark		0.00	\$0.00	0.00	\$0.00	2,850.63	\$469,250.00	0.00	\$0.00	9,316.22	12,166.85
Lower Klamath	(2)*	0.00	\$0.00	0.00	\$0.00	0.00	\$0.00	0.00	\$0.00	6,618.13	6,618.13
Malheur		0.00	\$0.00	0.00	\$0.00	48,305.48	\$2,474,615.75	0.00	\$0.00	138,861.36	187,166.84
McNary	*	0.00	\$0.00	0.00	\$0.00	0.00	\$0.00	0.00	\$0.00	1,185.10	1,185.10
Nestucca Bay		0.00	\$0.00	0.00	\$0.00	20.81	\$105,000.00	0.00	\$0.00	1,171.69	1,192.50
Oregon Islands		0.00	\$0.00	0.00	\$0.00	0.00	\$0.00	0.00	\$0.00	759.42	759.42
Sheldon	(15)*	0.00	\$0.00	0.00	\$0.00	627.48	\$4,079.00	0.00	\$0.00	0.00	627.48
Umatilla	(26)	0.00	\$0.00	0.00	\$0.00	0.00	\$0.00	0.00	\$0.00	8,907.37	8,907.37
Upper Klamath		0.00	\$0.00	0.00	\$0.00	4,146.10	\$123,476.00	0.00	\$0.00	18,951.58	23,097.68
Wapato Lake		0.00	\$0.00	0.00	\$0.00	504.40	\$2,754,296.00	0.80	\$4,375.00	439.16	944.36
William L. Finley		0.00	\$0.00	0.00	\$0.00	5,697.06	\$2,600,006.00	8.94	\$6,797.00	0.00	5,706.00
State Total	14	0.00	\$0.00	0.00	\$0.00	140,953.62	\$12,655,876.33	9.74	\$11,172.00	430,036.81	571,000.17
Pennsylvania											
Erie		0.00	\$0.00	0.00	\$0.00	7,962.81	\$911,480.12	0.00	\$0.00	852.42	8,815.23
John Heinz		0.00	\$0.00	0.00	\$0.00	80.33	\$20,966.00	0.00	\$0.00	912.84	993.17
State Total	2	0.00	\$0.00	0.00	\$0.00	8,043.14	\$932,446.12	0.00	\$0.00	1,765.26	9,808.40
Rhode Island											
Block Island		0.00	\$0.00	0.00	\$0.00	0.00	\$0.00	0.00	\$0.00	132.72	132.72
John H. Chafee		0.00	\$0.00	0.00	\$0.00	0.00	\$0.00	0.00	\$0.00	550.42	550.42
Ninigret		0.00	\$0.00	0.00	\$0.00	0.00	\$0.00	0.00	\$0.00	868.40	868.40
Sachuest Point		0.00	\$0.00	0.00	\$0.00	0.00	\$0.00	0.00	\$0.00	241.90	241.90
Trustom Pond		0.00	\$0.00	0.00	\$0.00	0.00	\$0.00	0.00	\$0.00	777.30	777.30
State Total	5	0.00	\$0.00	0.00	\$0.00	0.00	\$0.00	0.00	\$0.00	2,570.74	2,570.74
South Carolina											
Cape Romain		0.00	\$0.00	0.00	\$0.00	22,204.29	\$17,218.18	0.00	\$0.00	44,058.45	66,262.74
Carolina Sandhills		0.00	\$0.00	0.00	\$0.00	580.20	\$38,352.75	0.00	\$0.00	45,346.09	45,926.29
FSA Interest SC	***	0.00	\$0.00	0.00	\$0.00	0.00	\$0.00	0.00	\$0.00	1,783.13	1,783.13
Pinckney Island		0.00	\$0.00	0.00	\$0.00	0.00	\$0.00	0.00	\$0.00	4,052.70	4,052.70
ļ		0.00	\$0.00	0.00	\$0.00	4,322.43	\$549,953.57	0.00	\$0.00	8,308.98	12,631.41
Santee	1	U.UU.									

	_	FIS	CAL YEAR MBC	F ACQUISI	TION				T END OF FISCA	L YEAR	
		Fee	e Title	Easeme	nt or Lease		MBC			All Other	Total
<b>a</b>							Title		nt or Lease	Arres	Acres
State and Unit		Acres	Cost	Acres	Cost	Acres	Cost	Acres	Cost		
South Carolina (Continued)											
Tybee		0.00	\$0.00	0.00	\$0.00	0.00	\$0.00	0.00	\$0.00	100.00	100.00
Waccamaw		0.00	\$0.00	0.00	\$0.00	2,642.47	\$3,429,000.00	0.00	\$0.00	26,006.92	28,649.39
State Total	6	0.00	\$0.00	0.00	\$0.00	37,740.79	\$5,588,967.80	0.00	\$0.00	136,784.19	174,524.98
South Dakota											
Bear Butte	*	0.00	\$0.00	0.00	\$0.00	0.00	\$0.00	0.00	\$0.00	374.20	374.20
Dakota Grassland	***	0.00	\$0.00	0.00	\$0.00	0.00	\$0.00	2,794.18	\$1,445,125.00	0.00	2,794.18
FSA Interest SD	***	0.00	\$0.00	0.00	\$0.00	0.00	\$0.00	0.00	\$0.00	151.00	151.00
Lacreek		0.00 0.00	\$0.00 \$0.00	0.00	\$0.00 \$0.00	9,379.75 617.64	\$768,491.00 \$92,322.00	80.00 0.00	\$35,933.00 \$0.00	7,395.58 5,021.79	16,855.33 5,639.43
Lake Andes Sand Lake		0.00	\$0.00	0.00	\$0.00	3,917.39	\$92,322.00	0.00	\$0.00	17,902.80	21,820.19
Waubay		0.00	\$0.00	0.00	\$0.00	683.77	\$90,822.00	90.53	\$0.00	3,965.92	4,740.22
State Total	5	0.00	\$0.00 \$0.00	0.00	\$0.00 \$0.00	14,598.55	\$23,838.00 \$975,273.00	2,964.71	\$0.00 \$1,481,058.00	34,811.29	52,374.55
Tennessee	3	0.00	\$0.00	0.00	\$0.00	14,330.33	\$575,273.00	2,304.71	\$1,401,030.00	34,011.25	JZ,374.JJ
		0.00	¢0.00	0.00	¢0.00	15 007 00	¢10 001 EC0 70	0.00	¢0.00	10,000,05	20 510 01
Chickasaw Croos Crooke		0.00	\$0.00	0.00	\$0.00	15,637.96	\$18,331,568.72	0.00	\$0.00	10,880.95	26,518.91
Cross Creeks	***	0.00	\$0.00 \$0.00	0.00	\$0.00	87.64	\$26,200.00	0.00	\$0.00 \$0.00	8,773.85	8,861.49
FSA Interest TN	~ * *	0.00	\$0.00 \$0.00	0.00	\$0.00	0.00	\$0.00	0.00	\$0.00 \$0.00	685.40 225.27	685.40
Hatchie Laka laam		0.00	\$0.00	0.00	\$0.00	11,220.73	\$1,862,329.25	0.00	\$0.00 \$0.00	335.37	11,556.10
Lake Isom		0.00 0.00	\$0.00 \$0.00	0.00 0.00	\$0.00 \$0.00	344.65 8,889.46	\$27,290.72 \$12,854,392.00	0.00 0.00	\$0.00 \$0.00	1,513.73 4,875.44	1,858.38 13,764.90
Lower Hatchie Reelfoot	(22)*	0.00	\$0.00	0.00	\$0.00	8,889.46 496.53	\$12,854,392.00 \$109,531.78	0.00	\$0.00	4,875.44	8,410.70
	(22)**	0.00	\$0.00	0.00	\$0.00	496.55		0.00	\$0.00	50,929.01	51,359.46
Tennessee State Total	6	0.00	\$0.00 \$0.00	0.00	\$0.00 \$0.00	430.45 37,107.42	\$72,151.10 \$33,283,463.57	0.00	\$0.00 \$0.00	50,929.01 85,907.92	123,015.34
	0	0.00	\$0.00	0.00	\$0.00	37,107.42	\$33,203,403.37	0.00	\$0.00	03,907.92	123,013.34
Texas		0.00	<u> </u>	0.00	<u> </u>	04 004 00	<u> </u>	00.00	<b>\$2.00</b>	7 704 70	00 000 74
Anahuac		0.00	\$0.00	0.00	\$0.00	31,081.83	\$14,014,754.08	63.09	\$0.00	7,721.79	38,866.71
Aransas		0.00	\$0.00	0.00	\$0.00	49,235.68	\$1,833,531.80	0.00	\$0.00	66,088.73	115,324.41
Big Boggy		0.00	\$0.00	0.00	\$0.00	4,113.41	\$2,374,594.19	258.23	\$58,112.00	154.53	4,526.17
Brazoria Buffalo Lake		0.00 0.00	\$0.00 \$0.00	0.00	\$0.00 \$0.00	42,641.23 0.00	\$13,822,482.26 \$0.00	0.00 0.00	\$0.00 \$0.00	1,772.65 7,664.16	44,413.88 7,664.16
FSA Interest TX	***	0.00	\$0.00	0.00	\$0.00	0.00	\$0.00	0.00	\$0.00	2,776.21	2,776.21
Hagerman		0.00	\$0.00	0.00	\$0.00	0.00	\$0.00	0.00	\$0.00	11,319.84	11,319.84
Laguna Atascosa		0.00	\$0.00	0.00	\$0.00	77,309.93	\$12,475,079.19	0.00	\$0.00	12,535.34	89,845.27
Little Sandy		0.00	\$0.00	0.00	\$0.00	0.00	\$0.00	3,802.00	\$0.00	0.00	3,802.00
Lower Rio Grande Valley		0.00	\$0.00	0.00	\$0.00	0.00	\$0.00	0.00	\$0.00	97,908.59	97,908.59
McFaddin		0.00	\$0.00	0.00	\$0.00	51,112.55	\$10,956,489.20	7,748.88	\$1,394,170.00	0.00	58,861.43
Moody		0.00	\$0.00	0.00	\$0.00	0.00	\$0.00	3,516.87	\$0.00	0.00	3,516.87
Muleshoe		0.00	\$0.00	0.00	\$0.00	2,154.80	\$25,740.00	0.00	\$0.00	4,294.30	6,449.10
San Bernard		408.14	\$1,197,280.00	0.00	\$0.00	46,982.77	\$34,783,627.07	2.32	\$1.00	15,624.83	62,609.92
Santa Ana		0.00	\$0.00	0.00	\$0.00	1,980.50	\$23,766.00	0.00	\$0.00	107.00	2,087.50
Texas Point		0.00	\$0.00	0.00	\$0.00	8,952.02	\$1,719,000.00	0.00	\$0.00	0.00	8,952.02
Trinity River		709.98	\$769,200.00	0.00	\$0.00	16,334.84	\$13,601,156.99	4.02	\$3,857.54	12,849.70	29,188.56
State Total	16	1,118.12	\$1,966,480.00	0.00	\$0.00	331,899.56	\$105,630,220.78	15,395.41	\$1,456,140.54	240,817.67	588,112.64
Utah											
Bear River		359.08	\$1,080,400.00	0.00	\$0.00	28,439.11	\$10,385,049.47	45.76	\$740.00	48,617.12	77,101.99
Fish Springs		0.00	\$0.00	0.00	\$0.00	3,774.82	\$93,325.00	0.00	\$73.00	14,217.42	17,992.24
FSA Interest UT	***	0.00	\$0.00	0.00	\$0.00	0.00	\$0.00	0.00	\$0.00	442.52	442.52
Ouray		0.00	\$0.00	-344.60	\$0.00	5,014.98	\$461,084.25	1,139.86	\$501,793.15	3,116.90	9,271.74
State Total	3	359.08	\$1,080,400.00	-344.60	\$0.00	37,228.91	\$10,939,458.72	1,185.62	\$502,606.15	66,393.96	104,808.49
Vermont											
FSA Interest VT	***	0.00	\$0.00	0.00	\$0.00	0.00	\$0.00	0.00	\$0.00	71.00	71.00
Missisquoi		0.00	\$0.00	0.00	\$0.00	6,324.65	\$582,134.27	0.00	\$0.00	905.04	7,229.69
Silvio O. Conte	(43)	0.00	\$0.00	0.00	\$0.00	17,189.21	\$4,337,574.00	0.00	\$0.00	9,697.37	26,886.58
State Total	2	0.00	\$0.00	0.00	\$0.00	23,513.86	\$4,919,708.27	0.00	\$0.00	10,673.41	34,187.27
Virginia											
Back Bay		0.00	\$0.00	0.00	\$0.00	7,482.09	\$5,160,662.00	0.00	\$0.00	1,693.62	9,175.71
Chincoteague	(23)	0.00	\$0.00	0.00	\$0.00	9,513.02	\$635,403.91	0.00	\$0.00	4,101.66	13,614.68
Eastern Shore of Virginia		0.00	\$0.00	0.00	\$0.00	522.50	\$1,844,370.00	0.00	\$0.00	920.03	1,442.53
Fisherman Island		0.00	\$0.00	0.00	\$0.00	825.00	\$1,600,000.00	0.00	\$0.00	1,071.30	1,896.30
FSA Interest VA	***	0.00	\$0.00	0.00	\$0.00	0.00	\$0.00	0.00	\$0.00	133.70	133.70
Great Dismal Swamp	(24)*	0.00	\$0.00	0.00	\$0.00	3,128.95	\$4,233,762.98	0.00	\$0.00	82,196.69	85,325.64
Mackay Island	(24)*	0.00	\$0.00	0.00	\$0.00	874.40	\$26,855.75	0.00	\$0.00	7.74	882.14
Martin	(23)*	0.00	\$0.00	0.00	\$0.00	0.00	\$0.00	0.00	\$0.00	145.62	145.62

		FIS	CAL YEAR MBC	CF ACQUIS	TION				T END OF FISCA	L YEAR	
		Fe	e Title	Easeme	nt or Lease	F.	MB	-		All Other	Total
State and Unit		Acres	Cost	Acres	Cost	Fee Acres	e Title Cost	Easeme Acres	nt or Lease Cost	Acres	Acres
Virginia (Continued)		Acies	0031	Acits	0031		0031	Acitos	0031		
Nansemond		0.00	\$0.00	0.00	\$0.00	0.00	\$0.00	0.00	\$0.00	422.99	422.99
Occoguan Bay		0.00	\$0.00	0.00	\$0.00	0.00	\$0.00	0.00	\$0.00	642.07	642.07
Plum Tree Island		0.00	\$0.00	0.00	\$0.00	0.00	\$0.00	0.00	\$0.00	3,501.68	3,501.68
		0.00	\$0.00	0.00	\$0.00	0.00	\$0.00	0.00	\$0.00	1,328.92	1,328.92
Presquile Rappahannock River Valley		0.00	\$0.00	0.00	\$0.00	1,287.30	\$0.00 \$2,270,200.00	123.40	\$0.00	7,308.72	8,719.42
Wallops Island		0.00	\$0.00	0.00	\$0.00	0.00	\$2,270,200.00	0.00	\$363,001.00	373.00	373.00
State Total	10	0.00	\$0.00 \$0.00	0.00	\$0.00 \$0.00	23,633.26	\$0.00 \$15,771,254.64	123.40	\$585,001.00	103,847.74	127,604.40
Washington	10	0.00	<b>\$0.00</b>	0.00	<b>\$0.00</b>	23,033.20	\$13,771,234.04	123.40	\$303,001.00	103,047.74	127,004.40
•		0.00	¢0.00	0.00	¢0.00	11 261 77	¢426.246.04	0.00	¢0.00	16 022 76	20 205 52
Columbia Conboy Lake		0.00	\$0.00 \$0.00	0.00	\$0.00 \$0.00	11,361.77 5,964.96	\$426,346.04 \$2,289,100.00	0.00 718.29	\$0.00 \$400,000.00	16,933.76 388.45	28,295.53 7,071.70
FSA Interest WA	***	0.00	\$0.00 \$0.00	0.00		5,964.96	\$2,289,100.00 \$0.00	0.00	\$400,000.00	388.45	1,497.86
Little Pend Oreille		0.00	\$0.00	0.00	\$0.00 \$0.00	4,216.65	\$0.00 \$27,414.00	0.00	\$0.00	38,376.92	42,593.57
McNary		0.00	\$0.00	0.00	\$0.00	4,216.65	\$27,414.00 \$865.00	0.00	\$0.00	14,481.23	42,593.57
Nisqually		0.00	\$0.00	0.00	\$0.00	2,494.24	\$805.00	0.00	\$0.00	2,080.05	4,574.84
Pierce		0.00	\$0.00	0.00	\$0.00	2,494.24	\$3,661,990.17 \$0.00	0.00	\$3,000.00 \$0.00	2,060.05	4,374.84
Ridgefield		0.00	\$0.00	0.00	\$0.00	4,670.16	\$0.00	1.74	\$0.00	556.34	5,228.24
Saddle Mountain		0.00	\$0.00	0.00	\$0.00	4,070.10	\$4,033,000.00	0.00	\$21.00	161,485.93	161,485.93
San Juan Islands		0.00	\$0.00	0.00	\$0.00	0.00	\$0.00	0.00	\$0.00	448.50	448.50
Steigerwald Lake		0.00	\$0.00	0.00	\$0.00	50.00	\$500,000.00	0.00	\$0.00	996.02	1,046.02
Toppenish		0.00	\$0.00	0.00	\$0.00	1,762.80	\$500,000.00	1.29	\$0.00	214.75	1,040.02
Turnbull		303.00	\$455,000.00	0.00	\$0.00	14,617.70	\$1,509,411.38	0.00	\$0.00	4,791.30	19,409.00
Umatilla	(4)*	0.00	\$0.00	0.00	\$0.00	0.00	\$1,505,411.58	0.00	\$0.00	14,875.83	14,875.83
Willapa	(4)	0.00	\$0.00	0.00	\$0.00	8,616.42	\$5,122,010.74	0.00	\$0.00	8,335.69	16,952.23
State Total	13	303.00	\$455,000.00	0.00	\$0.00	53,939.86	\$18,369,874.33	721.99	\$403,021.00	265,792.01	320,453.86
West Virginia		000.00	\$100,000.00	0.00	<b>Q0.00</b>	00,000.00	¢10,000,07 1.00	/21100	¢100,021.00	200,702.01	020,100.00
Canaan Valley		0.00	\$0.00	0.00	\$0.00	683.79	\$2,296,884.98	0.00	\$0.00	15,929.65	16,613.44
FSA Interest WV	***	0.00	\$0.00	0.00	\$0.00	0.00	\$2,230,004.30	0.00	\$0.00	8.37	8.37
State Total	1	0.00	\$0.00 \$0.00	0.00	\$0.00 \$0.00	683.79	\$2,296,884.98	0.00	\$0.00 \$0.00	15,938.02	16,621.81
Wisconsin	•	0.00	¢0.00	0.00	φ0.00	000.75	Ψ2,230,004.30	0.00	<b>\$0.00</b>	15,500.02	10,021.01
FSA Interest WI	***	0.00	\$0.00	0.00	\$0.00	0.00	\$0.00	0.00	\$0.00	6,126.70	6,126.70
Horicon		0.00	\$0.00	0.00	\$0.00	21,098.37	\$555,238.34	29.00	\$0.00	286.59	21,413.96
Necedah		0.00	\$0.00	0.00	\$0.00	21,098.37	\$3,194.26	0.00	\$350.00	43,470.94	43,715.86
Trempealeau		0.00	\$0.00	0.00	\$0.00	593.89	\$3,194.20	0.00	\$0.00	5,824.54	6,418.43
State Total	3	0.00	\$0.00 \$0.00	0.00	\$0.00 \$0.00	21,937.18	\$558,432.60	29.00	\$0.00 \$356.00	5,824.54 55,708.77	77,674.95
Wyoming	3	0.00	φ <b>0.0</b> 0	0.00	φ <b>0.0</b> 0	21,337.10	φ330,432.00	23.00	4000.00	33,700.77	77,074.33
Bamforth		0.00	\$0.00	0.00	\$0.00	964.80	\$6,368.00	0.00	\$0.00	201.23	1,166.03
Cokeville Meadows		0.00	\$0.00	0.00	\$0.00	4,738.89	\$0,368.00 \$2,101,412.61	320.00	\$0.00	4,200.43	9,259.32
FSA Interest WY	***	0.00	\$0.00	0.00	\$0.00	4,736.69	\$2,101,412.01 \$0.00	0.00	\$30,037.42	4,200.43	9,259.32 3,287.75
Hutton Lake		0.00	\$0.00	0.00	\$0.00	1,815.49	\$0.00 \$7,944.00	0.00	\$0.00	3,287.75	3,287.75
Pathfinder		0.00	\$0.00	0.00	\$0.00	1,815.49	\$7,944.00 \$0.00	0.00	\$0.00	16,806.90	1,968.34
Seedskadee		0.00	\$0.00	0.00	\$0.00	0.00	\$0.00 \$0.00	0.00	\$0.00	27,235.22	27,235.22
State Total	5	0.00	\$0.00 \$0.00	0.00	\$0.00 \$0.00	0.00 7,519.18	\$0.00 \$2,115,724.61	0.00 320.00	\$0.00 \$36,037.42	51,884.38	27,235.22 59,723.56
	-		• • • •								
Grand Total	372	6,998.98	\$12,277,973.00	157.20	\$1,025,000.00	2,399,752.63	\$618,131,507.50	135,433.61	\$98,860,620.34	7,799,782.68	10,334,968.92

(16) Also in Virginia (1)Also in Georgia (2)... ... California (17)New Mexico (37)" (38) ... (3)(18)Illinois, Iowa, and Wisconsin Arizona (4) Oregon (19)Iowa (39)... ... ... (5) (20)South Dakota (40)Alabama (6) ... ... Florida (21)... Idaho (41) " (42) " .. (7)South Carolina (22)Kentucky ... (23)(43)(8)Missouri Maryland .. (9) North Carolina Iowa, Minnesota, and Wisconsin (24)" " \* \_ (10)Nebraska (25)Illinois, Iowa, and Minnesota " " \*\* -... (11)Illinois (26)Washington (12).. FSA -(27)Texas Mississippi (13)" Illinois, Minnesota, and Wisconsin (28)Louisiana (34) " " " ... West Virginia and Kentucky (14)Tennessee " ... " Nevada (15)(35)" Pennsylvania and Kentucky

(50) Also in New Hampshire	(36)	Also in New Hampshire
----------------------------	------	-----------------------

· /	1100	***	11011	manp
)	"	"	Main	ie

"	"	West V	/irginia	and Pe	ennsvlva	nia

- " New York
- ... New Jersey

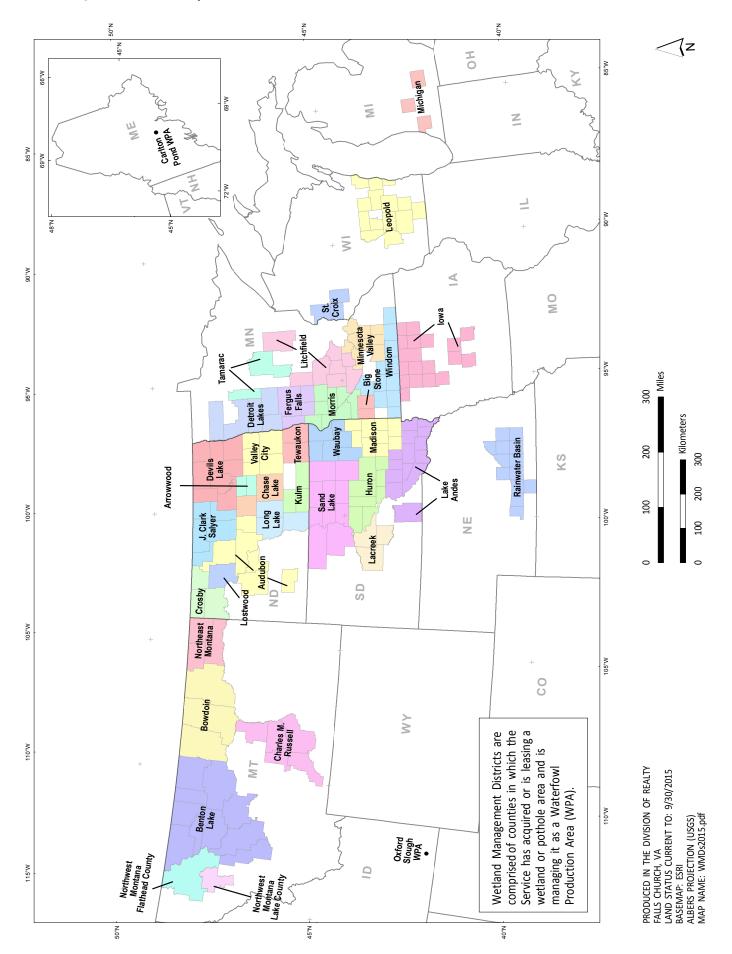
"

- ... New Hampshire and Vermont
- " Massachusetts and Vermont
- Massachusetts and New Hampshire "

Counted in another state Denotes interests transferred by the FSA Farm Service Agency (formerly Farmers Home Administration, Department of Agriculture)

Negative numbers in the Fiscal Year MBCF Acquisition acreage totals reflect acres disposed through land-for-land exchanges, where the Service exchanged previously acquired refuge lands for other lands with superior wildlife habitat values. Exchanges also help to consolidate land holdings and improve land management efficiency.

Wetland Management Districts Map



	-	FIS	CAL YEAR MBC	F ACQUISI	TION				T END OF FISCA	L YEAR	
		Fee Title Easem			nt or Lease	Faa	MBC			All Other	Total
State and Unit	-	Acres	Cost	Acres	Cost	Fee Acres	e Title Cost	Easemer	nt or Lease Cost	Acres	Acres
Idaho		Acies	0031	Acies	0031	Acies	CUSI		0031		
Oxford Slough WPA		0.00	\$0.00	0.00	\$0.00	1,878.41	\$530,000.00	0.00	\$0.00	0.00	1,878.41
WPA Total:	1	0.00	\$0.00	0.00	\$0.00 \$0.00	1,878.41	\$530,000.00	0.00	\$0.00 \$0.00	0.00	1,878.41
State Total	1	0.00	\$0.00	0.00	\$0.00 \$0.00	1,878.41	\$530,000.00	0.00	\$0.00 \$0.00	0.00	1,878.41
lowa		0.00	<b>40.00</b>	0.00	<b>30.00</b>	1,070.41	\$330,000.00	0.00	<b>40.00</b>	0.00	1,070.41
Iowa WMD											
Boone		0.00	\$0.00	0.00	\$0.00	391.33	\$599,600.00	0.00	\$0.00	0.00	391.33
Buena Vista		0.00	\$0.00	0.00	\$0.00	69.09	\$169,000.00	0.00	\$0.00	0.00	69.09
Cerro Gordo		0.00	\$0.00	0.00	\$0.00	2,720.25	\$3,284,677.82	5.70	\$10,200.00	0.00	2,725.95
Clay		0.00	\$0.00	0.00	\$0.00	989.98	\$1,759,306.85	0.00	\$0.00	0.00	989.98
Dickinson		0.00	\$0.00	0.00	\$0.00	5,717.48	\$10,542,966.00	84.00	\$37,725.00	649.29	6,450.77
Emmet		0.00	\$0.00	0.00	\$0.00	2,055.04	\$3,965,475.00	16.00	\$40,000.00	249.99	2,321.03
Greene		0.00	\$0.00	0.00	\$0.00	1,133.43	\$3,305,500.00	0.00	\$0.00	0.00	1,133.43
Guthrie		0.00	\$0.00	0.00	\$0.00	302.53	\$609,740.00	0.00	\$0.00	0.00	302.53
Hancock		0.00	\$0.00	0.00	\$0.00	802.70	\$545,480.26	7.00	\$2,250.00	27.80	837.50
Kossuth		0.00	\$0.00	0.00	\$0.00	3,586.05	\$345,480.20	23.00	\$2,250.00	27.80	3,635.92
Osceola		0.00	\$0.00	0.00	\$0.00	3,380.05	\$8,045,040.98	37.00	\$28,775.00	4.00	41.00
Palo Alto		0.00	\$0.00	0.00	\$0.00	731.81	\$0.00	176.00	\$17,250.00	4.00	965.81
Pocahontas		0.00	\$0.00	0.00	\$0.00	654.16	\$1,716,400.00	0.00	\$222,030.00	0.00	654.16
Polk		0.00	\$0.00	0.00	\$0.00	110.00	\$1,718,400.00	0.00	\$0.00	0.00	110.00
Sac		0.00	\$0.00	0.00	\$0.00	930.45	\$2,493,280.00	0.00	\$0.00	168.09	1,098.54
Winnebago		0.00	\$0.00	0.00	\$0.00	1,116.51	\$2,493,200.00	105.00	\$54,025.00	0.00	1,221.51
Worth		0.00	\$0.00	0.00	\$0.00	1,491.84	\$1,088,329.87	18.00	\$9,250.00	6.66	1,516.50
Wright		0.00	\$0.00	0.00	\$0.00	1,431.04	\$3,945,725.00	0.00	\$3,230.00	0.00	1,845.72
WMD Total:	18	0.00	\$0.00	0.00	\$0.00	24,648.37	\$45,558,320.74	471.70	\$422,325.00	1,190.70	26,310.77
State Total	18	0.00	\$0.00	0.00	\$0.00 \$0.00	24,648.37	\$45,558,320.74 \$45,558,320.74	471.70	\$422,325.00 \$422,325.00	1,190.70	26,310.77
Maine	10	0.00	<b>40.00</b>	0.00	<b>40.00</b>	24,040.37	¢+3,330,320.7+	11.70	φ <del>1</del> 22,323.00	1,130.70	20,310.77
Carlton Pond WPA		0.00	\$0.00	0.00	\$0.00	1,068.21	\$18,277.08	0.00	\$0.00	0.00	1,068.21
WPA Total:	1	0.00	\$0.00	0.00	\$0.00 \$0.00	1,008.21	\$18,277.08	0.00	\$0.00 \$0.00	0.00	1,068.21
State Total	1	0.00	\$0.00	0.00	\$0.00 \$0.00	1,068.21	\$18,277.08	0.00	\$0.00 \$0.00	0.00	1,068.21
Michigan		0.00	<b>40.00</b>	0.00	<b>30.00</b>	1,000.21	\$10,217.00	0.00	<b>40.00</b>	0.00	1,000.21
Michigan WMD											
Barry		0.00	\$0.00	0.00	\$0.00	110.00	\$550,000.00	0.00	\$0.00	271.30	381.30
Jackson		0.00	\$0.00	0.00	\$0.00	160.00	\$170,000.00	0.00	\$0.00	500.21	660.21
Van Buren		0.00	\$0.00	0.00	\$0.00	77.08	\$43,600.00	0.00	\$0.00	317.32	394.40
WMD Total:	3	0.00	\$0.00	0.00	\$0.00	347.08	\$763,600.00	0.00	\$0.00 \$0.00	1,088.83	1,435.91
State Total	3	0.00	\$0.00	0.00	\$0.00	347.08	\$763,600.00	0.00	\$0.00 \$0.00	1,088.83	1,435.91
Minnesota		0.00	<i><b>Q</b></i> 0.00	0.00	çuiuu	011.00	\$700,000.00	0.00	çoloo	1,000.00	1,100.01
Marshall WPA		0.00	\$0.00	0.00	\$0.00	510.00	\$400,400.00	0.00	\$0.00	0.00	510.00
WPA Total:	1	0.00	\$0.00	0.00	\$0.00	510.00	\$400,400.00	0.00	\$0.00	0.00	510.00
Big Stone WMD	,	0.00	<i>\$0.00</i>	0.00	\$0.00	510.00	<b>\$</b> +00,+00.00	0.00	<i>\$0.00</i>	0.00	570.00
Lincoln		0.00	\$0.00	0.00	\$0.00	1,254.01	\$1,218,200.00	1,841.12	\$1,473,971.04	226.25	3,321.38
Lyon		0.00	\$0.00	118.42	\$154,450.00	1,234.01	\$2,042,220.00	509.62	\$392,555.00	0.00	2,300.84
WMD Total:	2	0.00	\$0.00	118.42	\$154,450.00	3,045.23	\$3,260,420.00	2,350.74	\$1,866,526.04	226.25	5,622.22
Detroit Lakes WMD	2	0.00	φ0.00	110.72	ψ13 <del>7,<b>7</b>30.00</del>	0,070.20	ψ0,200,420.00	2,030.74	ψ1,000,020.0 <del>4</del>	220.23	5,022.22
Becker		0.00	\$0.00	11.43	\$23,925.00	13,213.33	\$5,379,470.56	2,878.36	\$1,399,485.00	47.33	16,139.02
Clay		7.50	\$210,000.00	0.00	\$0.00	10,795.44	\$3,874,545.18	3,726.98	\$1,030,622.15	1,746.96	16,269.38
Mahnomen		0.00	\$0.00	0.00	\$0.00	6,087.33	\$1,183,558.90	5,244.22	\$464,361.00	1,131.00	12,462.55
Norman		0.00	\$0.00	0.00	\$0.00	1,120.00	\$400,000.00	0.00	\$0.00	463.88	1,583.88
Polk		0.00	\$0.00	118.68	\$123,750.00	13,163.66	\$3,124,752.86	2,398.34	\$800,386.34	446.29	16,008.29
WMD Total:	5	7.50	\$210,000.00	130.11	\$147,675.00	44,379.76	\$13,962,327.50	14,247.90	\$3,694,854.49	3,835.46	62,463.12
Fergus Falls WMD	5	,	<i>q</i> _10,000.00	100.11	<i></i>	. 1,070.70	¢.0,002,021.00	,2	\$0,001,004.40	5,000.40	52,100.12
Douglas		0.00	\$0.00	0.00	\$0.00	9,913.86	\$3,486,143.20	6,140.95	\$1,036,205.98	710.01	16,764.82
Grant		0.00	\$0.00	0.00	\$0.00	10,498.09	\$3,992,838.12	3,735.80	\$1,486,029.00	599.46	14,833.35
Otter Tail		0.00	\$0.00	109.04	\$138,700.00	22,710.79	\$10,517,352.26	16,597.96	\$5,827,012.25	1,329.55	40,638.30
Wilkin		0.00	\$0.00	0.00	\$130,700.00	2,432.80	\$900,064.35	309.00	\$93,750.00	95.10	2,836.90
WMD Total:	4	0.00	\$0.00	109.04	\$138,700.00	45,555.54	\$900,004.33	26,783.71	\$93,750.00	2,734.12	75,073.37
Litchfield WMD	4	0.00	<i>\$</i> 0.00	103.04	φισο,700.00	+3,333.34	φ10,030,337.33	20,703.71	ψυ,ττζ,337.23	2,104.12	13,013.31
LICOTHIGIU VVIVID											

	-	FISC	AL YEAR MBC	F ACQUISI	TION				T END OF FISCA	L YEAR	
		Fee	Title	Easeme	nt or Lease	Faa	MB Title	-	nt av I acco	All Other	Total
State and Unit	_	Acres	Cost	Acres	Cost	Fee Acres	Cost	Easeme	nt or Lease Cost	Acres	Acres
Minnesota (Continued)		710100	0001	10100	0001	710100	0001		0001		
Litchfield WMD											
Kandiyohi		0.00	\$0.00	-5.53	\$153,975.00	13,901.67	\$6,566,593.93	5,027.76	\$2,145,051.80	382.08	19,311.5
McLeod		0.00	\$0.00	-5.55		1,720.79				0.00	2,832.25
		0.00	\$0.00		\$0.00 \$126,550.00	4,866.29	\$3,646,793.00	1,111.46	\$1,271,544.90 \$2,121,042,00		7,780.63
Meeker				40.31			\$4,157,389.10	2,873.73	\$2,121,942.00	40.61	
Renville		0.00	\$0.00	0.00	\$0.00	1,658.03	\$2,211,040.00	0.00	\$0.00	165.67	1,823.7
Stearns		0.00	\$0.00	0.00	\$0.00	9,175.07	\$3,127,833.87	1,602.81	\$734,660.70	354.61	11,132.4
Todd		0.00	\$0.00	0.00	\$0.00	802.85	\$385,672.20	42.58	\$17,480.00	0.00	845.43
Wright		0.00	\$0.00	7.37	\$22,925.00	3,044.57	\$6,276,520.90	444.87	\$246,500.00	142.80	3,632.2
WMD Total:	8	0.00	\$0.00	42.15	\$303,450.00	35,239.13	\$26,399,843.00	11,103.21	\$6,537,179.40	1,127.77	47,470.1
Minnesota Valley WMD											
Blue Earth		0.00	\$0.00	0.00	\$0.00	1,182.77	\$1,657,250.00	735.61	\$1,156,550.00	138.37	2,056.7
Carver		0.00	\$0.00	0.00	\$0.00	0.00	\$0.00	47.57	\$68,976.50	219.00	266.5
Dakota		0.00	\$0.00	0.00	\$0.00	73.90	\$201,747.00	0.00	\$0.00	11.05	84.9
Le Sueur		0.00	\$0.00	0.00	\$0.00	356.11	\$525,754.50	242.15	\$222,878.50	85.88	684.1
Rice		0.00	\$0.00	0.00	\$0.00	315.60	\$438,999.35	580.79	\$1,020,141.25	206.64	1,103.03
Scott		0.00	\$0.00	0.00	\$0.00	40.00	\$109,200.00	164.21	\$248,001.00	82.91	287.1
Sibley		0.00	\$0.00	0.00	\$0.00	793.52	\$1,007,681.32	267.01	\$234,415.00	159.36	1,219.8
Steele		0.00	\$0.00	0.00	\$0.00	650.11	\$833,744.00	0.00	\$0.00	16.59	666.70
Waseca		0.00	\$0.00	0.00	\$0.00	260.00	\$646,000.00	0.00	\$0.00	40.00	300.00
WMD Total:	9	0.00	\$0.00	0.00	\$0.00	3,672.01	\$5,420,376.17	2,037.34	\$2,950,962.25	959.80	6,669.1
Morris WMD								,			·
Big Stone		0.00	\$0.00	93.40	\$195,025.00	11,555.04	\$2,413,245.83	11,153.94	\$5,243,731.16	309.77	23,018.7
Chippewa		0.00	\$0.00	0.00	\$0.00	244.10	\$127,050.00	115.10	\$105,525.00	0.00	359.2
Lac Qui Parle		0.00	\$0.00	153.22	\$344,000.00	3,808.79	\$1,002,339.73	2,324.75	\$1,670,591.00	815.03	6,948.5
Pope		0.00	\$0.00	547.50	\$1,187,100.00	13,120.49	\$3,066,945.07	12,453.50	\$5,243,236.70	584.45	26,158.44
Stevens		0.00	\$0.00	0.00	\$0.00	9,552.66	\$3,463,001.64	1,242.87	\$386,515.00	338.93	11,134.4
Swift		0.00	\$0.00	0.00	\$0.00	7,635.58	\$1,860,080.17	2,194.97	\$1,028,119.40	320.00	10,150.5
Traverse		0.00	\$0.00	0.00	\$0.00	4,105.55	\$1,469,588.63	1,443.61	\$307,665.00	0.00	5,549.10
Yellow Medicine		0.00	\$0.00	0.00	\$0.00	1,082.68	\$879,683.30	1,273.77	\$963,152.40	332.00	2,688.4
	0										
WMD Total:	8	0.00	\$0.00	794.12	\$1,726,125.00	51,104.89	\$14,281,934.37	32,202.51	\$14,948,535.66	2,700.18	86,007.58
Tamarac WMD			<b>*</b> ****		<b>*</b> 2.22		40.00		<b>*</b> 2 <b>222 2</b> 2		
Cass		0.00	\$0.00	0.00	\$0.00	0.00	\$0.00	43.00	\$6,000.00	0.00	43.0
Clearwater		0.00	\$0.00	400.60	\$301,500.00	0.00	\$0.00	1,855.33	\$756,625.00	304.00	2,159.33
WMD Total:	2	0.00	\$0.00	400.60	\$301,500.00	0.00	\$0.00	1,898.33	\$762,625.00	304.00	2,202.33
Windom WMD											
Cottonwood		0.00	\$0.00	65.47	\$322,300.00	3,137.96	\$1,681,553.85	298.59	\$454,925.00	354.00	3,790.5
Faribault		0.00	\$0.00	0.00	\$0.00	830.06	\$800,991.80	129.37	\$110,775.00	80.00	1,039.43
Freeborn		0.00	\$0.00	0.00	\$0.00	2,139.90	\$3,289,117.25	132.99	\$161,650.00	290.61	2,563.50
Jackson		0.00	\$0.00	0.00	\$0.00	4,695.00	\$4,497,146.28	477.69	\$961,550.00	143.07	5,315.7
Martin		0.00	\$0.00	0.00	\$0.00	333.89	\$645,369.60	271.65	\$287,184.39	43.00	648.54
Mower		0.00	\$0.00	0.00	\$0.00	0.00	\$0.00	0.00	\$0.00	137.94	137.94
Murray		0.00	\$0.00	158.24	\$583,000.00	2,221.94	\$2,691,477.00	297.28	\$887,725.00	480.26	2,999.4
Nobles		0.00	\$0.00	0.00	\$0.00	643.40	\$1,098,202.00	26.00	\$15,600.00	0.00	669.4
Redwood		0.00	\$0.00	0.00	\$0.00	0.00	\$0.00	62.02	\$48,875.00	0.00	62.0
Rock		0.00	\$0.00	0.00	\$0.00	0.00	\$0.00	104.79	\$233,950.00	0.00	104.7
Watonwan		0.00	\$0.00	0.00	\$0.00	56.65	\$31,157.50	168.42	\$112,209.80	0.00	225.0
WMD Total:	11	0.00	\$0.00	223.71	\$905,300.00	14,058.80	\$14,735,015.28	1,968.80	\$3,274,444.19	1,528.88	17,556.48
State Total	50	7.50	\$210,000.00	1,818.15	\$3,677,200.00	197,565.36	\$97,356,714.25	92,592.54	\$42,478,124.26	13,416.46	303,574.3
Montana											
Benton Lake WMD											
Cascade		0.00	\$0.00	0.00	\$0.00	727.46	\$299,606.00	78.00	\$15,550.00	193.50	998.90
Chouteau		0.00	\$0.00	0.00	\$1,844.57	2,136.13	\$538,543.00	661.03	\$34,377.00	280.00	3,077.1
Glacier		0.00	\$0.00	0.00	\$1,644.57	2,130.13	\$538,543.00 \$17,898.00	10,146.83	\$953,495.00	96.50	10,337.5
Hill		0.00	\$0.00			94.20			\$953,495.00		
				0.00	\$2,800.00 \$0.00		\$0.00	918.00		378.93	1,296.9
Lewis and Clark		0.00	\$0.00	0.00	\$0.00	0.00	\$0.00	3,317.07	\$1,071,782.00	2,810.88	6,127.9
Liberty		0.00	\$0.00	0.00	\$0.00	0.00	\$0.00	428.00	\$14,100.00	0.00	428.0
Pondera		0.00	\$0.00	0.00	\$0.00	640.00	\$93,000.00	8,715.01	\$1,990,000.00	94.96	9,449.9
Powell		0.00	\$0.00	0.00	\$0.00	1,886.81	\$2,130,084.00	23,203.06	\$6,650,635.00	4,807.60	29,897.4

		FIS	CAL YEAR MBC	CF ACQUISI	TION		CUMULATIV	E TOTALS A	T END OF FISCA	L YEAR	
		Fee	e Title	Easeme	nt or Lease		MB			All Other	Total
State and Unit	-	Acres	Cost	Acres	Cost	Fee Acres	Title Cost	Laseme	nt or Lease Cost	Acres	Acres
		710100	0001	710100	0001	710100	0001		0001		
Montana (Continued) Benton Lake WMD											
Teton	*	0.00	\$0.00	0.00	\$0.00	1,486.05	\$376,253.00	5,413.13	\$241,818.00	921.64	7,820.82
Toole		0.00	\$0.00	0.00	\$0.00	4,610.48	\$370,253.00	12,161.09	\$241,818.00	5.28	16,776.85
	10				-						
WMD Total:	10	0.00	\$0.00	0.00	\$4,644.57	11,581.13	\$4,459,348.00	65,041.22	\$11,984,735.00	9,589.29	86,211.64
Bowdoin WMD		0.00	<b>#0.00</b>	1 000 00	¢147.000.00	0.405.00	<b>#107.040.00</b>	0.000.44	¢1.000.005.00	10.104.00	00.000.7/
Blaine	*	0.00	\$0.00	1,006.00	\$147,600.00	2,435.26	\$167,340.00	9,083.44	\$1,090,395.00	12,164.00	23,682.70
Phillips		0.00	\$0.00	1,933.96	\$338,288.08	7,739.96	\$2,034,063.00	62,748.48	\$7,679,633.26	13,780.68	84,269.12
Valley	0	0.00	\$0.00	1,879.00	\$322,100.00	0.00	\$0.00	2,080.00	\$350,260.00	30.00	2,110.00
WMD Total:	3	0.00	\$0.00	4,818.96	\$807,988.08	10,175.22	\$2,201,403.00	73,911.92	\$9,120,288.26	25,974.68	110,061.8
Charles M. Russell WMD			<u>.</u>		<b>*</b> ****		ATC 107 00		<b>*</b> ******		
Golden Valley		0.00	\$0.00	0.00	\$489.94	760.27	\$76,427.00	160.00	\$8,342.99	0.00	920.2
Musselshell		0.00	\$0.00	0.00	\$2,080.00	532.45	\$163,001.00	160.00	\$17,355.20	0.00	692.4
Petroleum		0.00	\$0.00	0.00	\$0.00	40.00	\$23,800.00	0.00	\$0.00	0.00	40.0
Stillwater		0.00	\$0.00	0.00	\$0.00	1,828.10	\$207,625.00	0.00	\$0.00	0.38	1,828.4
Yellowstone		0.00	\$0.00	0.00	\$0.00	486.42	\$55,600.00	0.00	\$0.00	0.00	486.4
WMD Total:	5	0.00	\$0.00	0.00	\$2,569.94	3,647.24	\$526,453.00	320.00	\$25,698.19	0.38	3,967.6
NE Montana WMD											
Daniels		0.00	\$0.00	0.00	\$0.00	1,080.58	\$97,669.00	472.65	\$41,125.00	546.52	2,099.75
Roosevelt		0.00	\$0.00	0.00	\$0.00	179.20	\$14,000.00	7,402.42	\$392,500.00	0.00	7,581.62
Sheridan		0.00	\$0.00	817.21	\$157,600.00	9,328.01	\$950,442.23	10,847.41	\$856,625.00	2,735.03	22,910.4
WMD Total:	3	0.00	\$0.00	817.21	\$157,600.00	10,587.79	\$1,062,111.23	18,722.48	\$1,290,250.00	3,281.55	32,591.82
NW Montana - Flathead WMD											
Flathead		0.00	\$0.00	0.00	\$0.00	4,410.31	\$2,246,518.00	0.00	\$0.00	996.51	5,406.8
WMD Total:	1	0.00	\$0.00	0.00	\$0.00	4,410.31	\$2,246,518.00	0.00	\$0.00	996.51	5,406.82
NW Montana - Lake WMD											
Lake	*	0.00	\$0.00	0.00	\$0.00	1,480.86	\$1,460,555.00	4,131.61	\$3,103,430.00	1,949.14	7,561.6
WMD Total:	1	0.00	\$0.00	0.00	\$0.00	1,480.86	\$1,460,555.00	4,131.61	\$3,103,430.00	1,949.14	7,561.61
State Total	23	0.00	\$0.00	5,636.17	\$972,802.59	41,882.55	\$11,956,388.23	162,127.23	\$25,524,401.45	41,791.55	245,801.33
Nebraska											
Rainwater Basin WMD											
Adams		0.00	\$0.00	0.00	\$0.00	160.00	\$110,000.00	0.00	\$11,316.89	234.56	394.56
Clay		0.00	\$0.00	0.00	\$0.00	4,216.27	\$1,622,444.00	0.80	\$0.00	2,988.34	7,205.4
Fillmore		0.00	\$0.00	0.00	\$0.00	2.937.60	\$1,142,453.00	6.60	\$24.00	638.90	3,583.10
Franklin		0.00	\$0.00	0.00	\$0.00	1,625.96	\$402,698.00	0.00	\$0.00	319.24	1,945.20
Gosper		0.00	\$0.00	0.00	\$0.00	1,451.50	\$233,923.00	0.00	\$0.00	0.00	1,451.50
Hall	*	0.00	\$0.00	0.00	\$0.00	328.77	\$433,000.00	0.00	\$0.00	320.70	649.4
Hamilton	×	0.00	\$0.00	0.00	\$0.00	400.00	\$407,450.00	0.00	\$5,899.02	785.17	1,185.17
Kearney	×	0.00	\$0.00	0.00	\$0.00	2,874.43	\$657,681.00	0.00	\$0.00	253.98	3,128.4
Phelps		0.00	\$0.00	0.00	\$0.00	4,195.14	\$3,052,111.00	0.00	\$0.00	626.39	4,821.53
Polk FSA	**	0.00	\$0.00	0.00	\$0.00 \$0.00	4,195.14	\$3,052,111.00 \$0.00	0.00	\$0.00	140.78	4,021.53
	**							0.00	\$0.00		
Saline FSA		0.00 0.00	\$0.00 \$0.00	0.00	\$0.00 \$0.00	0.00	\$0.00 \$101,746.45	0.00	\$0.00 \$0.00	104.35	104.35 620.98
Seward	*		\$0.00	0.00	\$0.00	278.67				342.31	
York		0.00	\$0.00	0.00	\$0.00	679.20	\$194,429.00	0.00	\$0.00	372.86	1,052.00
WMD Total:	11	0.00	\$0.00	0.00	\$0.00	<i>19,147.54</i>	\$8,357,935.45	7.40	\$17,239.91	7,127.58	26,282.52
State Total	11	0.00	\$0.00	0.00	\$0.00	19,147.54	\$8,357,935.45	7.40	\$17,239.91	7,127.58	26,282.52
North Dakota											
Arrowwood WMD	×						<b>A</b>	40.005.51	<b>A</b> COC 077 71		
Eddy	*	0.00	\$0.00	0.00	\$0.00	4,627.21	\$498,001.00	12,062.63	\$399,970.00	446.34	17,136.1
Foster		0.00	\$0.00	0.00	\$0.00	1,487.07	\$96,568.00	7,768.00	\$2,059,515.00	0.00	9,255.0
WMD Total:	2	0.00	\$0.00	0.00	\$0.00	6,114.28	\$594,569.00	19,830.63	\$2,459,485.00	446.34	26,391.2
Audubon WMD											
Dunn FSA	**	0.00	\$0.00	0.00	\$0.00	0.00	\$0.00	0.00	\$0.00	1,235.20	1,235.20
Hettinger		0.00	\$0.00	0.00	\$0.00	0.00	\$0.00	0.00	\$0.00	1,202.60	1,202.6
McLean		0.00	\$0.00	1,864.00	\$2,024,275.00	4,219.10	\$536,234.00	26,846.00	\$4,538,690.00	24,876.48	55,941.58
Mercer	*	0.00	\$0.00	0.00	\$0.00	0.00	\$0.00	0.00	\$0.00	1,046.00	1,046.0
Sheridan	*	0.00	\$0.00	447.00	\$298,025.00	7,661.50	\$468,427.00	36,542.34	\$3,228,670.00	34,968.27	79,172.1
Ward		0.00	\$0.00	-1.10	\$1,300.00	5,868.60	\$489,211.00	38,940.51	\$1,467,339.00	15,084.53	59,893.64
vvalu	1	0.00	ψ0.00	-1.10	φ1,000.00	5,000.00	\$100/L11100	00,010.01	φ1,101,000.00	15,004.50	00,000.0

	_	FIS	CAL YEAR MBC	F ACQUIS	ITION				T END OF FISCA	L YEAR	
		Fee	Title	Easeme	nt or Lease	Eaa	MB Title	-	nt or Longo	All Other	Total
State and Unit	-	Acres	Cost	Acres	Cost	Acres	Cost	Easeille	nt or Lease Cost	Acres	Acres
North Dakota (Continued)		10100	0001	710100	0001	710100	0001		0000		
Chase Lake Prairie Project											
Stutsman	*	0.00	\$0.00	1,644.00	\$2,299,050.00	23,403.35	\$1,308,016.00	52,352.44	\$9,098,403.00	41,781.06	117,536.85
Wells	*	0.00	\$0.00	51.00	\$18,500.00	7,471.61	\$1,153,059.00	13,894.00	\$774,127.00	6,882.34	28,247.95
WMD Total:	2	0.00	\$0.00	1,695.00	\$2,317,550.00	30,874.96	\$2,461,075.00	66,246.44	\$9,872,530.00	48,663.40	145,784.80
Crosby WMD											
Burke		0.00	\$0.00	0.00	\$0.00	3,545.96	\$180,068.00	27,018.00	\$799,705.00	20,797.95	51,361.91
Divide		30.00	\$24,750.00	86.00	\$42,350.00	9,474.62	\$499,540.00	35,871.69	\$854,835.00	11,694.16	57,040.47
Williams	*	0.00	\$0.00	43.00	\$17,400.00	4,163.17	\$278,057.00	8,585.00	\$275,475.00	1,985.86	14,734.03
WMD Total:	3	30.00	\$24,750.00	129.00	\$59,750.00	17,183.75	\$957,665.00	71,474.69	\$1,930,015.00	34,477.97	123,136.41
Devils Lake WMD											
Benson	*	0.00	\$0.00	521.00	\$467,675.00	7,296.77	\$607,908.00	37,231.81	\$2,143,880.00	9,525.39	54,053.97
Cavalier	*	0.00	\$0.00	0.00	\$0.00	10,129.12	\$1,354,471.00	14,521.00	\$1,277,315.00	1,273.71	25,923.83
Grand Forks	*	0.00	\$0.00	63.00	\$82,825.00	6,934.43	\$1,874,422.05	1,228.00	\$143,785.00	1,021.26	9,183.69
Nelson Pembina	*	0.00 0.00	\$0.00 \$0.00	0.00	\$0.00 \$0.00	3,203.23 2,258.56	\$174,341.00 \$218,677.00	37,856.70 139.00	\$1,336,445.00 \$1,900.00	3,943.12 293.90	45,003.05 2,691.46
Ramsey	*	0.00	\$0.00	108.00	\$91,600.00	8,183.04	\$218,077.00	29,991.00	\$1,319,660.00	2,820.27	40,994.31
Towner	*	0.00	\$0.00	772.96	\$867,750.00	3,837.02	\$494,146.00	25,556.36	\$1,553,540.00	7,451.35	36,844.73
Walsh	*	0.00	\$0.00	0.00	\$0.00	1,393.19	\$98,128.00	8,463.00	\$254,150.00	1,323.63	11,179.82
WMD Total:	8	0.00	\$0.00	1,464.96	\$1,509,850.00	43,235.36	\$5,966,345.05	154,986.87	\$8,030,675.00	27,652.63	225,874.86
J. Clark Salyer WMD				,	. ,,	-,		. ,		,	-,
Bottineau	*	0.00	\$0.00	644.00	\$801,400.00	2,334.06	\$200,763.00	31,020.69	\$2,573,755.00	1,393.13	34,747.88
McHenry	*	0.00	\$0.00	0.00	\$0.00	4,888.80	\$374,404.50	32,353.00	\$1,583,545.00	37,286.47	74,528.27
Pierce	*	0.00	\$0.00	46.00	\$72,650.00	8,403.66	\$936,855.00	37,915.00	\$1,713,760.00	13,485.57	59,804.23
Renville		0.00	\$0.00	0.00	\$0.00	311.09	\$23,523.00	17,028.00	\$1,890,140.00	54.60	17,393.69
Rolette		0.00	\$0.00	0.00	\$0.00	5,685.92	\$759,347.00	21,028.01	\$847,295.00	722.96	27,436.89
WMD Total:	5	0.00	\$0.00	690.00	\$874,050.00	21,623.53	\$2,294,892.50	139,344.70	\$8,608,495.00	52,942.73	213,910.96
Kulm WMD											
Dickey	*	0.00	\$0.00	962.00	\$2,450,900.00	9,735.40	\$1,150,816.00	32,471.02	\$7,458,025.00	20,520.72	62,727.14
La Moure	*	0.00	\$0.00	1,243.00	\$2,407,950.00	4,799.96	\$505,095.00	23,747.25	\$17,546,674.00	2,629.31	31,176.52
Logan	*	0.00	\$0.00	0.00	\$0.00 \$1,198,725.00	11,226.24	\$1,006,598.00 \$1,368,865.00	39,867.73	\$1,451,786.00	24,938.19	76,032.16
McIntosh WMD Total:	4	0.00 <i>0.00</i>	\$0.00 <i>\$0.00</i>	1,526.00 <i>3,731.00</i>	\$6,057,575.00	17,373.48 <i>43,135.08</i>	\$4,031,374.00	33,642.00 <i>129,728.00</i>	\$2,672,685.00 <i>\$29,129,170.00</i>	17,091.34 <i>65,179.56</i>	68,106.82 238,042.64
Long Lake WMD	4	0.00	<i>\$0.00</i>	5,751.00	<i>\$0,037,373.00</i>	43,133.00	\$4,031,374.00	123,720.00	\$23,123,170.00	03,173.30	230,042.04
Burleigh	*	0.00	\$0.00	149.00	\$209,575.00	9,451.44	\$1,899,164.00	28,822.10	\$1,553,150.00	39,825.79	78,099.33
Emmons	*	0.00	\$0.00	158.00	\$228,050.00	3,135.29	\$174,321.75	13,035.00	\$842,175.00	5,102.48	21,272.77
Kidder	*	0.00	\$0.00	541.00	\$453,125.00	5,547.52	\$438,439.00	65,787.02	\$1,681,305.00	51,823.32	123,157.86
WMD Total:	3	0.00	\$0.00	848.00	\$890,750.00	18,134.25	\$2,511,924.75	107,644.12	\$4,076,630.00	96,751.59	222,529.96
Lostwood WMD											
Mountrail	*	0.00	\$0.00	6.00	\$7,300.00	9,905.10	\$940,661.00	32,358.00	\$1,345,206.00	37,721.28	79,984.38
WMD Total:	1	0.00	\$0.00	6.00	\$7,300.00	9,905.10	\$940,661.00	32,358.00	\$1,345,206.00	37,721.28	79,984.38
Tewaukon WMD											
Ransom		0.00	\$0.00	153.00	\$379,200.00	4,315.02	\$617,357.00	21,427.08	\$2,792,025.00	3,959.58	29,701.68
Richland		0.00	\$0.00	112.00	\$179,250.00	6,523.60	\$2,085,181.00	2,744.80	\$1,232,420.00	4,886.32	14,154.72
Sargent	*	0.00	\$0.00	99.00	\$221,450.00	3,537.46	\$305,439.00	15,307.40	\$2,232,510.00	10,000.81	28,845.67
WMD Total:	3	0.00	\$0.00	364.00	\$779,900.00	14,376.08	\$3,007,977.00	39,479.28	\$6,256,955.00	18,846.71	72,702.07
Valley City WMD									<b>.</b>		
Barnes	*	49.04	\$127,775.00	726.45	\$1,810,200.00	6,710.72	\$1,085,862.00	22,545.45	\$6,878,860.00	2,350.67	31,606.84
Cass		0.00	\$0.00	0.00	\$0.00	3,439.89	\$628,344.00	1,709.00	\$133,825.00	50.90	5,199.79
Griggs Steele		0.00 0.00	\$0.00 \$0.00	247.00 0.00	\$344,175.00 \$0.00	3,069.46 3,249.25	\$373,990.00 \$538,345.00	17,617.00 4,045.00	\$1,398,550.00 \$274,320.00	260.25 359.30	20,946.71 7,653.55
Traill		0.00	\$0.00	0.00	\$0.00	3,249.25	\$538,345.00 \$75,109.00	4,045.00	\$274,320.00 \$4,830.00	359.30	953.36
WMD Total:	5	49.04	\$0.00 \$127,775.00	973.45		17,188.68	\$2,701,650.00	46,149.45	\$4,830.00	3,022.12	66,360.25
State Total	41	49.04 79.04	\$127,775.00 \$152,525.00		\$2,154,375.00 \$16,974,700.00	239,520.27	\$2,701,000.00 \$26,962,005.30	909,571.03	\$8,030,385.00 \$89,634,245.00	464,117.41	1,613,208.71
South Dakota				,				.,			,,
Huron WMD											
Beadle	×	0.00	\$0.00	754.40	\$912,575.00	7,419.36	\$1,855,212.69	55,008.01	\$15,667,450.00	4,005.34	66,432.71
Buffalo		0.00	\$0.00	3,022.67		0.00	\$0.00	7,721.47	\$4,196,678.00	6,472.23	14,193.70

	F	FIS	CAL YEAR MBC	F ACQUIS	TION				T END OF FISCA	L YEAR	
		Fee	Title	Easeme	nt or Lease	Eaa	MB Title		nt or Lease	All Other	Total
State and Unit	-	Acres	Cost	Acres	Cost	Acres	Cost	Easeille	Cost	Acres	Acres
South Dakota (Continued	)			10.00		10100					
Huron WMD	,										
Hand	*	0.00	\$0.00	2,556.08	\$2,257,925.00	3,700.56	\$616,260.35	73,113.71	\$15,143,299.00	6,966.72	83,780.9
Hughes		0.00	\$0.00	0.00	\$0.00	455.99	\$82,800.00	3,260.89	\$444,875.00	72.20	3,789.0
Hyde	*	0.00	\$0.00	41.00	\$18,525.00	0.00	\$0.00	36,969.79	\$5,842,135.00	14,476.14	51,445.9
Jerauld	*	0.00	\$0.00	0.00	\$0.00	1,430.40	\$217,041.00	28,456.83	\$5,088,640.00	894.70	30,781.9
Sanborn	*	0.00	\$0.00	0.00	\$0.00	93.00	\$5,250.00	46,098.13	\$9,348,345.00	738.15	46,929.2
Sully	*	0.00	\$0.00	0.00	\$0.00	266.48	\$9,993.00	4,072.73	\$626,590.00	1,983.48	6,322.6
WMD Total:	8	0.00	\$0.00	6,374.15	\$5,371,225.00	13,365.79	\$2,786,557.04	254,701.56	\$56,358,012.00	35,608.96	303,676.3
Lacreek WMD											
Haakon FSA	**	0.00	\$0.00	0.00	\$0.00	0.00	\$0.00	0.00	\$0.00	1,806.10	1,806.1
Jones FSA	**	0.00	\$0.00	0.00	\$0.00	0.00	\$0.00	0.00	\$0.00	221.97	221.9
Stanley FSA	**	0.00	\$0.00	0.00	\$0.00	0.00	\$0.00	0.00	\$0.00	1,430.30	1,430.3
WMD Total:	0	0.00	\$0.00	0.00	\$0.00	0.00	\$0.00	0.00	\$0.00	3,458.37	3,458.3
Lake Andes WMD											
Aurora	*	0.00	\$0.00	135.41	\$225,475.00	4,876.08	\$798,316.00	43,674.28	\$10,027,795.00	1,511.37	50,061.7
Bon Homme	*	0.00	\$0.00	0.00	\$0.00	1,174.17	\$323,624.90	403.00	\$217,130.00	323.54	1,900.7
Brule		0.00	\$0.00	1,933.50	\$2,392,950.00	1,074.13	\$89,404.00	25,711.11	\$8,143,330.00	2,501.77	29,287.0
Charles Mix	*	0.00	\$0.00	0.00	\$0.00	4,110.82	\$1,162,147.00	8,988.41	\$1,819,935.00	1,546.31	14,645.5
Clay	*	0.00	\$0.00	0.00	\$0.00	40.00	\$8,000.00	7.00	\$200.00	52.50	99.5
Davison	*	0.00	\$0.00	675.90	\$705,639.57	229.92	\$24,540.00	1,849.07	\$1,637,604.57	333.11	2,412.1
Douglas	*	0.00	\$0.00	0.00	\$0.00	3,852.05	\$647,691.00	4,438.64	\$895,250.00	619.27	8,909.9
Hanson	*	0.00	\$0.00	217.79	\$439,525.00	1,075.60	\$281,853.00	4,355.20	\$2,117,930.00	132.80	5,563.6
Hutchinson	*	0.00	\$0.00	0.00	\$0.00	789.51	\$227,646.25	1,057.00	\$151,075.00	172.50	2,019.0
Lincoln		0.00	\$0.00	0.00	\$0.00	177.22	\$39,925.00	300.50	\$112,645.00	0.00	477.7
Tripp FSA	**	0.00	\$0.00	0.00	\$0.00	0.00	\$0.00	0.00	\$0.00	5.90	5.9
Turner	*	0.00	\$0.00	0.00	\$0.00	991.73	\$727,444.90	353.00	\$106,090.00	126.90	1,471.6
Union		0.00	\$0.00	0.00	\$0.00	96.02	\$22,331.00	0.00	\$0.00	0.00	96.0
Yankton		0.00	\$0.00	0.00	\$0.00	294.63	\$128,562.00	123.00	\$5,375.00	365.60	783.23
WMD Total:	13	0.00	\$0.00	2,962.60	\$3,763,589.57	18,781.88	\$4,481,485.05	91,260.21	\$25,234,359.57	7,691.57	117,733.6
Madison WMD											
Brookings	*	0.00	\$0.00	0.00	\$0.00	6,159.47	\$1,650,276.70	7,976.05	\$2,188,866.00	4,303.31	18,438.8
Deuel	*	0.00	\$0.00	241.00	\$86,640.00	3,228.87	\$492,022.00	30,172.08	\$4,942,732.00	9,582.96	42,983.9
Hamlin	*	0.00	\$0.00	0.00	\$0.00	3,375.89	\$943,938.00	6,242.74	\$1,130,630.00	323.90	9,942.5
Kingsbury	*	0.00	\$0.00	39.43	\$103,638.00	5,256.36	\$1,258,255.50	26,369.04	\$5,274,219.00	6,523.06	38,148.4
Lake	*	-4.03	\$0.00	0.00	\$0.00	5,668.92	\$1,296,457.75	6,657.32	\$1,953,635.00	917.12	13,243.3
McCook	*	0.00	\$0.00	194.00	\$393,150.00	3,362.96	\$680,845.60	7,212.31	\$1,975,270.00	958.68	11,533.9
Miner	*	0.00	\$0.00	289.00	\$643,935.00	1,545.87	\$153,695.00 \$1,342,286.00	31,111.02	\$11,906,650.00	1,592.64	34,249.5
Minnehaha	*	-3.49	\$0.00	0.00	\$0.00	4,602.54		1,720.44	\$387,620.00	79.10	6,402.0
Moody WMD Total:	9	0.00 - <i>7.52</i>	\$0.00	0.00	\$0.00 <i>\$1,227,363.00</i>	2,903.78	\$927,478.85 \$9 745 255 40	1,959.02	\$645,930.00	828.37	5,691.1
WMD Total: Sand Lake WMD	9	-7.92	\$0.00	763.43	\$1,227,303.0U	36,104.66	\$8,745,255.40	119,420.02	\$30,405,552.00	25,109.14	180,633.8.
Brown		0.00	\$0.00	2,008.05	\$1,948,202.43	4,207.65	\$865,523.80	57,568.29	\$12,657,810.43	1,629.49	63,405.4
Campbell		0.00	\$0.00	3,686.11	\$2,765,450.00	4,207.03	\$185,541.00	37,256.15	\$8,101,555.00	3,355.27	42,531.1
Corson FSA	**	0.00	\$0.00	0.00	\$2,705,450.00	0.00	\$185,541.00	0.00	\$0,101,555.00	1,105.90	1,105.9
Dewey FSA	**	0.00	\$0.00	0.00	\$0.00	0.00	\$0.00	0.00	\$0.00	2,361.80	2,361.8
Edmunds	*	0.00	\$0.00	0.00	\$0.00	9,074.49	\$1,767,201.00	135,091.10	\$16,157,823.00	3,171.04	147,336.6
Faulk	*	0.00	\$0.00	0.00	\$0.00	2,726.88	\$712,995.00	140,136.27	\$12,932,840.00	3,721.51	146,584.6
McPherson	*	89.61	\$197,150.00	699.45	\$628,900.00	19,331.63	\$3,578,761.80	158,078.64	\$12,332,840.00	14,739.95	192,150.2
Potter	*	0.00	\$0.00	196.27	\$172,600.00	652.63	\$71,179.00	29,753.51	\$4,480,680.00	415.10	30,821.2
Spink	*	0.00	\$0.00	219.30	\$150,850.00	2,220.86	\$399,130.00	32,285.05	\$7,065,785.00	1,650.21	36,156.1
Walworth	*	0.00	\$0.00	389.12	\$326,950.00	1,270.54	\$191,800.00	23,359.84	\$2,779,515.00	853.30	25,483.6
WMD Total:	8	89.61	\$197,150.00	7,198.30	\$5,992,952.43	41,404.39	\$7,772,131.60	613,528.85	\$78,368,173.43	33,003.57	687,936.8
Waubay WMD	U	00.07	<i></i>	.,,,,,,,,,,,,,,,,,,,,,,,,,,,,,,,,,,,,,,	\$0,00L,00L.TU	11,104.00	<i>.,,,,,,</i> ,,,,,,,,,,,,,,,,,,,,,,,,,,,,,,	0.0,020.00	÷. 5,500,170.40	00,000.07	
Clark	*	0.00	\$0.00	1,530.62	\$1,571,925.00	5,819.05	\$814,503.90	49,336.64	\$5,678,800.00	1,186.43	56,342.1
Codington	*	0.00	\$0.00	478.19	\$410,300.00	4,915.24	\$882,837.70	13,150.86	\$2,447,715.00	1,546.65	19,612.7
Day		0.00	\$0.00	1,240.43	\$735,400.00	7,025.43	\$847,107.00	47,206.93	\$4,478,420.00	1,653.75	55,886.1
Grant		0.00	\$0.00	641.64	\$461,225.00	5,362.99	\$1,005,000.00	26,969.00	\$5,578,845.00	819.60	33,151.5
Marshall	*	0.00	\$0.00	339.41	\$291,300.00	10,841.65	\$1,923,929.00	59,633.84	\$5,431,756.00	767.26	71,242.7

		FIS	CAL YEAR MB	CF ACQUIS	ITION		CUMULATI	/E TOTALS A	T END OF FISCA	L YEAR	
		Foo	Title	Facomo	ent or Lease		MB	CF			<b>T</b>
		ree	THE	Laseille		Fee	Title	Easeme	ent or Lease	All Other	Total
State and Unit		Acres	Cost	Acres	Cost	Acres	Cost		Cost	Acres	Acres
South Dakota (Continued)											
Waubay WMD											
Roberts	*	0.00	\$0.00	0.00	\$0.00	4,908.32	\$823,410.80	52,251.10	\$4,078,900.00	2,728.08	59,887.50
WMD Total:	6	0.00	\$0.00	4,230.29	\$3,470,150.00	38,872.68	\$6,296,788.40	248,548.37	\$27,694,436.00	8,701.77	296,122.82
State Total	44	82.09	\$197,150.00	21,528.77	\$19,825,280.00	148,529.40	\$30,082,217.49	1,327,459.01	\$218,060,533.00	113,573.38	1,589,561.79
Wisconsin											
Leopold WMD											
Adams		0.00	\$0.00	0.00	\$0.00	344.00	\$172,500.00	0.00	\$0.00	0.00	344.00
Columbia		0.00	\$0.00	0.00	\$0.00	3,745.43	\$5,354,951.45	0.00	\$0.00	97.85	3,843.28
Dane		0.00	\$0.00	0.00	\$0.00	1,671.36	\$2,979,875.65	0.00	\$0.00	117.21	1,788.57
Dodge		0.00	\$0.00	0.00	\$0.00	698.98	\$1,079,141.16	0.43	\$1,000.00	154.81	854.22
Fond du Lac		0.00	\$0.00	0.00	\$0.00	881.06	\$1,699,888.00	0.00	\$0.00	373.84	1,254.90
Jefferson		0.00	\$0.00	0.00	\$0.00	249.79	\$241,239.00	0.00	\$0.00	62.00	311.79
Manitowoc		0.00	\$0.00	0.00	\$0.00	256.13	\$186,000.00	0.00	\$0.00	75.00	331.13
Marquette		0.00	\$0.00	0.00	\$0.00	259.97	\$119,480.00	0.00	\$0.00	0.00	259.97
Ozaukee		0.00	\$0.00	0.00	\$0.00	709.30	\$1,591,413.40	0.00	\$0.00	0.00	709.30
Rock		0.00	\$0.00	0.00	\$0.00	349.32	\$302,358.71	0.00	\$0.00	100.00	449.32
Sauk		0.00	\$0.00	0.00	\$0.00	26.87	\$191,000.00	0.00	\$0.00	210.88	237.75
Sheboygan		0.00	\$0.00	0.00	\$0.00	499.03	\$1,364,636.94	0.00	\$0.00	311.99	811.02
Waushara		0.00	\$0.00	0.00	\$0.00	232.30	\$243,000.00	0.00	\$6,000.00	0.00	232.30
Winnebago		0.00	\$0.00	0.00	\$0.00	1,870.13	\$1,348,651.00	0.00	\$0.00	318.45	2,188.58
WMD Total:	14	0.00	\$0.00	0.00	\$0.00	11,793.67	\$16,874,135.31	0.43	\$7,000.00	1,822.03	13,616.13
St. Croix WMD											
Dunn		0.00	\$0.00	0.00	\$0.00	726.45	\$1,043,700.00	0.00	\$0.00	150.80	877.25
Polk		0.00	\$0.00	0.00	\$0.00	935.09	\$875,424.00	0.00	\$0.00	221.98	1,157.07
St. Croix		0.00	\$0.00	0.00	\$0.00	5,773.55	\$9,059,904.56	0.64	\$1,500.00	433.84	6,208.03
WMD Total:	3	0.00	\$0.00	0.00	\$0.00	7,435.09	\$10,979,028.56	0.64	\$1,500.00	806.62	8,242.35
State Total	17	0.00	\$0.00	0.00	\$0.00	19,228.76	\$27,853,163.87	1.07	\$8,500.00	2,628.65	21,858.48
Grand Total	209	168.63	\$559,675.00	41,194,40	\$41,449,982.59	693,815.95	\$249,438,622,41	2,492,229,98	\$376,145,368.62	644,934,56	3,830,980.49

\* These counties include interests transferred by the FSA.

 $\ast\ast$  Denotes interests transferred by the FSA.

FSA - Farm Service Agency (formerly Farmers Home Administration, Department of Agriculture)

Negative numbers in the *Fiscal Year MBCF Acquisition* acreage totals reflect acres disposed through land-for-land exchanges, where the Service exchanged previously acquired WPA lands for other lands with superior wildlife habitat values. Exchanges also help to consolidate land holdings and improve land management efficiency.



# The National Wildlife Refuge System: Public Hunting and Fishing

The mission of the National Wildlife Refuge System is to administer a national network of lands and waters for the conservation, management, and, where appropriate, restoration of the fish, wildlife, and plant resources and their habitats within the United States for the benefit of present and future generations of Americans. The Service acquires lands for the Refuge System primarily to conserve important wildlife habitat; however, the overwhelming majority of the Service's fee and lease acquisitions also provide opportunities for public wildlife-dependent recreation, such as hunting and fishing.

The Refuge System Improvement Act of 1997 (Improvement Act) amended the Refuge System Administration Act of 1966, making hunting and fishing, along with wildlife observation, photography, and environmental education and interpretation, priority public uses of the Refuge System. However, the Act also requires the Secretary of the Interior, before allowing a use such as hunting or fishing, to determine that the use is compatible with the purpose for which the refuge was established and the mission of the Refuge System. This requirement ensures that the Service maintains the biological integrity, diversity, and environmental health of the Refuge System.

In consultation with State fish and wildlife agencies, the Service develops specific management plans for a refuge prior to opening it to public hunting or fishing. In many cases, the Service develops refuge-specific regulations to ensure the compatibility of the plans with the purpose(s) for which the refuge was established and the Refuge System mission.

In addition to increasing the number of acres available for public use, land acquisitions often enhance public recreational access to existing Refuge System lands. Since the passage of the Improvement Act, the Service has opened 109 refuges to public hunting and/ or fishing for the first time, and expanded hunting and fishing at 116 refuges. Expansions include adding new lands or waters, increasing the types of hunts, or increasing the kinds of species to be hunted on refuges previously open to hunting and/or fishing.

As of the end of fiscal year 2015, 336 national wildlife refuges were open for public hunting, including 85.5 million of these refuges' 89 million fee or lease acres. These refuges include 258 migratory bird refuges, in which 6.3 million of the 9.4 million fee or lease acres were open for public hunting. In waterfowl production areas, all 781,733 fee acres were open for public hunting. As of the end of fiscal year 2015, 275 national wildlife refuges were open for public fishing. Specific acreages for public fishing are not available because States often own the lakebed, i.e., the land beneath the lake water, within refuge boundaries; public fishing is subject to State law and Federal regulations.

The Refuge System also includes nearly four million acres of conservation easements, where private landowners retain fee ownership, and, in most cases, control over public access. Many of these acres are enrolled in State programs that provide public hunting opportunities; however, the Service does not track which lands private landowners have enrolled in these programs.

	Units Op	en to Public I	Hunting and H	Acres Open to Public Hunting				
	Fishing Authorized	Hunting Authorized	Migratory Bird Hunting	Upland Game Hunting	Big Game Hunting	Acres Open as of FY 2014	Change in FY 2015	Acres Open as of FY 2015
Refuges	275	336	261	223	264	85,488,994	+44,299	85,533,293
WMDs	34	37	37	37	37	780,655	+1,078	781,733
Total	309	373	298	260	301	86,269,649	+45,377	86,316,026

Notes: Wetland Management Districts (WMDs) are complexes that manage waterfowl production areas. Total refuge acreage includes over 54 million submerged acres in refuges in marine national monuments, as well as 4 million easement acres where landowners retain fee ownership including control over public access. For a full breakout by refuge, download the FY 2015 Report, Status of Hunting and Fishing on NWRS Lands, from http://www.fws.gov/refuges/realty/mbcc.html.

In accordance with the Improvement Act and Federal regulations (50 CFR 32.1 and 50 CFR 32.4), the Service must publish a rule, pursuant to the Administrative Procedure Act (5 U.S.C. 553), to open national wildlife refuge lands to hunting and fishing. The Service must also publish a rule to close refuge lands to hunting and fishing once they have been opened to those uses. In contrast, fee title lands acquired as WPAs are immediately open to hunting of migratory game birds, upland game, and big game, as well as fishing, subject to State law and Federal regulations.

### **Openings for Fiscal Year 2015**

On August 26, 2015, the Service published a rule in the *Federal Register* (80 FR 51877) that added one refuge to the list of national wildlife refuges open to public hunting, and added four refuges to the list of refuges open to public fishing.

### **Opened to Migratory Bird Hunting**

• Tualatin River National Wildlife Refuge (Oregon)

### **Opened** to Fishing

- Ardoch National Wildlife Refuge (North Dakota)
- Lake Alice National Wildlife Refuge (North Dakota)
- Rose Lake National Wildlife Refuge (North Dakota)

### Expansions for Fiscal Year 2015

The Service's August 26, 2015, rule expanded public hunting at 16 refuges, and expanded public fishing at one refuge (Patoka River NWR in Indiana).

Four of the expansions opened existing refuge lands to hunting for additional species, and the remaining 12 expansions opened additional lands to public hunting. In all, these expansions opened 44,249 more acres to public hunting, in addition to the 50 acres opened to public youth hunting at Tualatin River NWR. In waterfowl production areas, fee title acquisitions expanded the acres open to public hunting and fishing by 1,078 acres.

# Table 3. National Wildlife Refuge Hunting Expansions

Unit	State(s)	Acres Opened to Hunting in 2015	Description
Bayou Cocodrie	Louisiana	14,200	Opened additional acres for upland game hunting and big game hunting, and added species for big game hunting.
Great River	Illinois, Missouri	380	Opened additional acres for upland game hunting and big game hunting.
Merritt Island	Florida	0	Existing lands opened to big game hunting. No change in acres.
Missisquoi	Vermont	457	Opened additional acres and added species for migratory bird hunting upland game hunting, and big game hunting.
Mingo	Missouri	0	Added species for big game hunting. No change in acres.
Minnesota Valley	Minnesota	0	Added species for upland game hunting. No change in acres.
Northern Tallgrass Prairie	Iowa, Minnesota	849	Opened additional acres and added species for migratory bird hunting upland game hunting, and big game hunting.
Patoka River	Indiana	1,334	Opened additional acres for migratory bird hunting, upland game hunting, big game hunting, and fishing.
Prime Hook	Delaware	1,495	Opened additional acres for migratory bird hunting, upland game hunting, and big game hunting, and added species for upland game hunting.
Sacramento River	California	814	Opened additional acres and added species for big game hunting.
St. Marks	Florida	20,414	Opened additional acres for migratory bird hunting and upland game hunting.
Seney	Michigan	400	Opened additional acres for migratory bird hunting, upland game hunting, and big game hunting.
Swan Lake	Missouri	1,361	Opened additional acres and added species for migratory bird hunting upland game hunting, and big game hunting.
Two Rivers	Indiana	860	Opened additional acres for migratory bird hunting and big game hunting.
Wallkill River	New Jersey, New York	1,685	Opened refuge to upland game hunting, and opened additional acres and added species for big game hunting.
William L. Finley	Oregon	0	Added species for big game hunting. No change in acres.
Total		44,249	

# Table 4. Waterfowl Production Area Hunting Expansions

State	WMD	WPA County	Acres Opened to Hunting in 2015	Description
Minnesota	Detroit Lakes	Clay	8	Added acres for fishing, migratory bird hunting, upland game hunting, and big game hunting.
		Polk	162	"
	Litchfield	Kandiyohi	41	"
		Stearns	54	"
	Minnesota Valley	Rice	79	"
		Sibley	47	
	Morris	Lac qui Parle	36	"
	Windom	Jackson	83	"
		Murray	325	"
North Dakota	Crosby	Divide	30	"
	Valley City	Barnes	52	"
South Dakota	Sand Lake	McPherson	160	"
Wisconsin	St. Croix	St. Croix	1	"
Total			1,078	



A group of duck hunters looking for Black brant at the Izembek National Wildlife Refuge Migratory Bird Conservation Commission Report Fiscal Year 2015 **45** 

During fiscal year 2015, the Service did not close any lands or waters to public hunting or fishing that were already open to those uses.

Although no lands or waters were closed to public hunting or fishing, refuge managers have the authority to issue temporary closures, which may be for as little as one day and at most one season. Temporary closures may be necessary when unpredictable changes occur in wildlife populations, habitat conditions, or other factors affecting a refuge's wildlife resources. A refuge management action, conducted to meet a refugespecific purpose, may also warrant a temporary closure. For example, for public safety reasons, a refuge manager may temporarily close an area of a refuge to public hunting and fishing to conduct a prescribed burn. Below is the regulation related to temporary closures:

# 50 CFR Part 32.1, Opening of wildlife refuge areas to hunting.

...Provided, that all forms of hunting or entry on all or any part of individual areas may be temporarily suspended by posting [with a sign] upon occasions of unusual or critical conditions of, or affecting land, water, vegetation, or wildlife populations. There are several reasons why all or part of a refuge may not be open to public hunting or fishing. These reasons include, but are not limited to:

- The refuge is geographically inaccessible (e.g., Pacific island refuges).
- Hunting cannot be authorized due to public safety concerns (e.g., due to the proximity to development or a location within city limits where hunting is prohibited).
- The Service has limited conservation easement rights on the land; private landowners retain fee ownership and control public access.
- The refuge does not have potential hunting or fishing opportunities (e.g., Hobe Sound NWR in Florida is dedicated to sea turtle conservation and provides public fishing but no public hunting).
- The refuge is newly established, and the Service is still developing the public visitation plan. The refuge may be opened for public hunting and/or fishing once the Service completes the necessary planning.

- The refuge supports critically endangered or sensitive species that would be easily disturbed by visitation (e.g., Ozark Plateau NWR in Oklahoma is mostly a network of underground caves and tunnels for federally listed endangered and threatened Ozark cave species).
- The refuge is closed to the public for national security reasons (e.g., San Andres NWR in New Mexico is located within the boundary of the White Sands Missile Range).





U.S. Fish and Wildlife Service Officer checking the license of a trapper.

46 Migratory Bird Conservation Commission Report Fiscal Year 2015

Public hunting and fishing uses are evaluated on all land acquisitions for compatibility with refuge purposes, and, if found compatible, the lands are opened to those uses. Fee title lands acquired as waterfowl production areas are immediately open to hunting of migratory game birds, upland game, and big game, as well as fishing, subject to State law and Federal regulations.

The Service's most recent update to its hunting and fishing regulations, published in the *Federal Register* on, and effective as of, August 26, 2015 (80 FR 51877), did not cover any fee title lands acquired during fiscal year 2015; it only covered lands acquired in prior fiscal years. Thus, the only fee lands acquired during fiscal year 2015 that were open to hunting and fishing as of September 30, 2015, were the 1,078 fee acres acquired as waterfowl production areas, including 835 acres in Minnesota, 82 acres in North Dakota, 160 acres in South Dakota, and 1.43 acres in Wisconsin.



Duck hunting at Izembek National Wildlife Refuge

# North American Wetlands Conservation Act Grants: Summary of MBCC Approvals for Fiscal Year 2015

The Migratory Bird Conservation Commission approved 72 standard wetland conservation grant proposals recommended for funding in Fiscal Year 2015 by the North American Wetlands Conservation Council. A total of \$74,069,996 from the North American Wetlands Conservation Fund, together with \$139,897,067 in partner funds, support 48 standard grants in the United States, 12 in Canada, and 12 in Mexico. In addition, the Commission approved 45 United States small grant proposals, totaling \$3,012,348 from the Fund, supported by \$6,368,637 in total partner funds, affecting 38,848 acres. The following tables provide summary and detailed project information.

# Fiscal Year 2015

NAWCA grants approved by the Migratory Bird Conservation Commission

Country	Number of Proposals	Act Funds	Partner Funds	Acres Affected
U.S.	48	\$49,684,980	\$112,518,948	210,714
Canada	12	\$21,649,183	\$21,649,183	47,530
Mexico	12	\$2,735,833	\$5,728,936	58,383
Standard Grants	72	\$74,069,996	\$139,897,067	316,627
U.S. Small Grants	45	\$3.012.348	\$6,368,637	38.848

# Table 5. U.S. Wetlands Conservation Standard Grants

Project Title	State	NAWCA Request	Partner Match	Acres	Grant Funds for USFWS	Coastal Projec
Albemarle-Chowan-Currituck Wetlands Conservation Initiative	NC, VA	\$1,000,000	\$2,200,000	2,745		Yes
Arkansas MAV Protection, Restoration and Enhancement II	AR	\$1,000,000	\$2,589,049	2,147		No
Bayou L'Ours Marsh Terracing	LA	\$973,096	\$1,946,191	1,384		Yes
Bayou Sauvage Protection	LA	\$888,735	\$2,000,000	30,239	\$888,735	Yes
Central Flyway Migration Corridor	KS, NE	\$1,000,000	\$2,193,087	5,119		No
Central Platte River Partnership II	NE	\$939,062	\$1,414,194	2,686		No
Central South Dakota Wetlands and Prairies	SD	\$1,000,000	\$1,014,604	8,410	\$533,386	No
Coastal South Carolina Wetlands Partnership	SC	\$1,000,000	\$2,077,000	2,624		Yes
Coastal South Carolina Wetlands Partnership II	SC	\$1,000,000	\$2,045,000	1,847	\$200,000	Yes
Crown of the Continent East	MT	\$1,000,000	\$2,133,770	8,610	\$1,000,000	No
Freshwater Bayou	LA	\$800,000	\$1,603,924	5,650		Yes
Glaciated Valleys of Northwest Montana III	MT	\$993,700	\$2,906,667	1,557		No
Glaciated Wetlands and Prairies of North Dakota and Minnesota	ND/MN	\$2,000,000	\$2,069,897	7,717		No
Golden Meadow Marsh	LA	\$846,215	\$2,204,623	3,294		Yes
Great Marsh II	MA	\$720,002	\$2,094,934	1,142		Yes
Iowa Mississippi River Valley	IA	\$1,000,000	\$2,301,687	3,173		No
Iowa Prairie Lakes 7 Wetland Initiative	IA	\$2,000,000	\$5,068,472	3,675	\$250,000	No
Iowa/Minnesota Prairie Potholes	IA/MN	\$2,000,000	\$6,366,853	1,832		No
James River Lowlands/Missouri Coteau Project-Phase VII	SD	\$1,000,000	\$1,072,875	3,502		No
Jefferson County Wetlands Improvement Project	ТΧ	\$1,000,000	\$2,000,000	6,799		Yes
Kansas Prairie Wetlands	KS	\$1,000,000	\$2,389,847	11,201		No
Lake Ontario Watershed II	NY	\$990,012	\$2,009,988	3,528		Yes
Lowcountry Protection I	SC	\$1,000,000	\$2,060,116	2,445		Yes
Lower Obion River - Wetland Acquisition	TN	\$1,000,000	\$3,369,000	2,816		No
Mid-Valley Wetland Habitat Project III	CA	\$838,350	\$1,588,134	4,436		No
Missouri Coteau Habitat Conservation XIII	ND	\$2,000,000	\$2,017,604	10,074		No
Montana Hi-Line Prairie Wetland V	MT	\$1,000,000	\$2,012,000	1,557	\$1,000,000	No
North Dakota Great Plains Project - VIII	ND	\$448,396	\$448,397	13,390	\$448,396	No
Northeast Cape Fear River Corridor Project	NC	\$1,000,000	\$2,550,000	4,310		Yes
Northeast Morainal Wetlands	IN	\$1,000,000	\$2,022,361	1,600		Yes
Northeastern California Wetland Habitat Project, Phase III	CA	\$858,227	\$1,300,327	3,809		No
San Francisco Bay Multi-Habitat Enhancement	CA	\$500,000	\$1,006,000	230		Yes
South Carolina Coastal Refuges Partnership II	SC	\$1,000,000	\$1,506,000	2,254	\$1,000,000	Yes
South Carolina Lowcountry Wetlands VI	SC	\$1,000,000	\$1,796,536	2,783		Yes
South Carolina Wetlands Landscape III	SC	\$1,000,000	\$2,039,121	3,608		Yes
Southeast New Jersey Coastal Initiative II	NJ	\$1,000,000	\$4,971,634	1,673		Yes
Southeastern Lake Michigan Coastal Habitat II	MI	\$1,000,000	\$2,113,303	1,910	\$80,000	Yes
Southern Red River Valley Wetlands	MN	\$993,723	\$3,341,458	2,101		No
Southern San Joaquin Valley Wetland Habitat Project III	СА	\$900,000	\$2,284,461	5,463		No
Southwest Wetland Initiative of Minnesota (SWIM) II	MN	\$1,000,000	\$7,130,189	2,040		No

### Table 5. U.S. Wetlands Conservation Standard Grants

Project Title	State	NAWCA Request	Partner Match	Acres	Grant Funds for USFWS	Coastal Project
St. Lawrence River/Thousands Island	NY	\$1,000,000	\$2,136,773	2,133		Yes
Suisun Marsh Wetland Enhancement Project	CA	\$998,400	\$2,033,756	3,763		Yes
Texas Gulf Coast XII	ТХ	\$997,766	\$2,000,292	2,800		Yes
Texas Water Delivery I	ТХ	\$999,396	\$2,000,920	3,353		Yes
West Central Minnesota Wetlands	MN	\$1,000,000	\$2,477,698	1,266		No
West Tennessee Wetlands Enhancement Project	TN	\$999,900	\$2,263,507	2,441		No
Wham Brake Hydrology Enhancement	LA	\$1,000,000	\$2,100,000	8,547		No
Williamette Valley Partnership II	OR	\$1,000,000	\$2,246,699	1,031	\$18,632	No
Totals:		\$49,684,980	\$112,518,948	210,714	\$5,419,149	



### Table 6. U.S. Wetlands Conservation Small Grants

Project Title	Grantee Organization	State	NAWCA Request	Partner Match	Acres	Grant Funds for USFWS	Coastal Project
Austinburg Lowlands	Western Reserve Land Conservancy	OH	\$75,000	\$267,000	114	No	Yes
Beaver Dam Heath Wetlands I - Emack	Great Works Regional Land Trust	ME	\$45,000	\$207,000	32	No	Yes
Benton Lake NWR Watershed Restoration Phase II	Ducks Unlimited	MT	\$75,000	\$35,500	2,194	No	No
Bergstrom Waterfowl Complex	Ducks Unlimited	WI	\$75,000	\$75,000	2,134	No	Yes
Bonser Marsh	Oklahoma Department of Wildlife	0K	\$75,000	\$75,000	201	No	No
	Conservation			· ·			
Central MN WPA Enhancement	Pheasants Forever	MN	\$75,000	\$78,950	511	No	No
Cranberry Creek - St. Lawrence River / Thousand Islands	Thousand Island Land Trust	NY	\$75,000	\$176,500	270	No	No
Crenshaw Wetland Enhancement / Restoration Project	Ducks Unlimited	KY	\$75,000	\$115,000	109	No	No
Crystal Bog	The Nature Conservancy	ME	\$58,308	\$58,308	234	No	No
Cypress Is Wetland Acquisition	The Nature Conservancy	LA	\$75,000	\$128,868	146	No	No
Cypress Knee Ranch Land Bridge Project	Land Trust For Louisiana	LA	\$68,713	\$68,713	365	No	Yes
De Lorenzo Restoration	California Waterfowl Association	CA	\$75,000	\$75,000	40	No	No
Dolven WMA Addition	Pheasants Forever	MN	\$75,000	\$88,200	28	No	No
Eagle Reserve Recreation Area	Mount Grace Land Conservation Trust	MA	\$75,000	\$203,900	144	No	No
Flint River WMA Wetland Project	Ducks Unlimited	GA	\$75,000	\$113,708	215	No	Yes
Forked Deer River - Miller Tract Acquisition	Tennessee Wildlife Resources Agency	TN	\$75,000	\$134,500	124	No	No
Gardiner Pond Wetlands Project	Kennebec Estuary Land Trust	ME	\$75,000	\$142,750	301	No	Yes
Grand Forks Prairie Project II	U.S. Fish & Wildlife Service	ND	\$75,000	\$75,000	333	No	No
Gulf Coast Mottled Duck Conservation Plan - Phase 8	Texas R.IC.E	ТХ	\$75,000	\$176,750	300	No	Yes
Gulf Coast Mottled Duck Conservation Plan - Phase 9	Texas R.IC.E	ТХ	\$64,000	\$152,500	285	No	Yes
Gulf Coast Mottled Duck Conservation Plan - Phase 10	Texas R.IC.E	ΤХ	\$61,000	\$85,000	309	No	Yes
Island Park Wetland Restoration	U.S. Forest Service, Caribou-Targhee National Forest	ID	\$6,000	\$8,500	50	No	No
Knight's Pond & Blueberry Hill	The Trust For Public Land	ME	\$75,000	\$825,000	215	No	Yes
Lampson Lake Expansion	Western Reserve Land Conservancy	OH	\$75,000	\$100,000	70	No	No
Lindsay - Parsons Biodiversity Preserve (Allport)	Finger Lakes Land Trust	NY	\$25,000	\$29,780	30	No	No
Lower Angeline Brook	Buzzards Bay Coalition	MA	\$75,000	\$75,000	50	No	Yes
Mead Wetland Enhancement Phase I	Wisconsin Department of Natural	WI	\$75,000	\$82,732	1,025	No	No
Maadaw Vallay Elawaga Dhaaa IV	Resources	\A/I				Na	No
Meadow Valley Flowage - Phase IV	Ducks Unlimited	WI	\$75,000	\$75,000	305	No	No
Mud Lake WPA II	Pheasants Forever	MN	\$75,000	\$256,000	50	Yes	No
NW Minnesota Wetlands	Ducks Unlimited	MN	\$75,000	\$339,489	390	No	No
Ocean Lake Wetlands	Ducks Unlimited	WY	\$75,000	\$135,031	135	No	No
Paulinskill Wetland Restoration	Ducks Unlimited	NJ	\$66,427	\$90,553	76	No	No
Pelican Lake Enhancement	Ducks Unlimited	MN	\$75,000	\$627,099	3,765	No	No
Priority Area Restoration I	Wisconsin Waterfowl Association	WI	\$33,000	\$48,000	202	No	Yes
Republican River Restoration II	U.S. Fish and Wildlife Service	CO	\$40,000	\$40,000	135	No	No
Rolling Plains Wetland Ecosystem Enhancement	Texas Parks and Wildlife Department	ТХ	\$60,000	\$60,970	188	No	No
Sheep Island In Pleasant Bay	Downeast Coastal Conservancy	ME	\$75,000	\$84,700	18	No	Yes
South Central Indiana Wetlands	U.S. Forest Service, Hoosier National Forest	IN	\$60,900	\$66,610	513	No	No
South Central MN Wetlands	Pheasants Forever	MN	\$75,000	\$79,460	394	No	No
Spring Lake Area Habitat Project	Ducks Unlimited	SD	\$75,000	\$128,000	9,462	No	No
Upper Minnesota River Grasslands Enhancement	Pheasants Forever	MN	\$75,000	\$282,350	492	No	No
WB Pleasant River Gulf Hagas	Forest Society of Maine	ME	\$75,000	\$100,000	13,745	No	No
West Sloughs Enhancement Phase I	Idaho Department of Fish and Game	ID	\$75,000	\$75,000	177	No	No
Woodward Cove Wetlands Project	Brunswick-Topsham Land Trust	ME	\$68,000	\$68,500	25	No	Yes
Wright County Wetlands	Ducks Unlimited	MN	\$75,000	\$252,574	813	No	No
Totals:			\$3,012,348	\$6,368,637	38,848		

### **Table 7. Canadian Wetlands Conservation Standard Grants**

Project Title (Rank)*	Province**	Recipient	NAWCA Request	Partner Match	Securement Acres	Enhancement Acres	Management Acres
British Columbia PCJV and ClJV Conservation Program (3)	AB, BC	Ducks Unlimited Canada	\$1,438,273	\$1,438,273	642	325	420,467
EHJV Wetlands Conservation (2)	ON, NB, NL, NS, PEI, ΩB	Ducks Unlimited Canada	\$2,445,296	\$2,445,296	2,865	2,121	1,074,179
Killarney Landscape (9)	MB	Ducks Unlimited Canada	\$1,200,000	\$1,200,000	1,742	1,032	
Loyalist - St. Lawrence Wetland Restoration Initiative (8)	ΩB	Ducks Unlimited Canada	\$122,088	\$122,088		482	
Missouri Coteau, SK: Protecting Wetland and Upland Habitat (12)	SK	Nature Conservancy Canada	\$175,106	\$175,106	480	522	
Nicolet Marsh Restoration (10)	QB	Ducks Unlimited Canada	\$300,000	\$300,000		316	
Potholes Plus Project (6)	AB, MB, SK	Manitoba Habitat Heritage Corporation	\$500,000	\$500,000	16,670	300	77,579
Prairie/Parkland and Western Boreal Habitat (1)	AB, BC, MB, NT, SK, YT	Ducks Unlimited Canada	\$11,114,250	\$11,114,250	8,957	3,204	4,462,716
Prairies: Protecting Wetland and Upland Habitat (4)	AB, MB, SK	Nature Conservancy Canada	\$1,109,724	\$1,109,724	1,239	210	78,560
Quebec, and Atlantic: Protecting Wetland and Upland Habitat (5)	NB, NL, NS, PEI, QB	Nature Conservancy Canada	\$944,446	\$944,446	1,910	25	68,546
Quebec: Protecting Wetland and Upland Habitat (11)	ΩB	Nature Conservancy Canada	\$200,000	\$200,000	279		
Touchwood Hills/Conjuring Creek Landscape (7)	SK	Ducks Unlimited Canada	\$2,100,000	\$2,100,000	2,775	1,434	
Totals:			\$21,649,183	\$21,649,183	37,559	9,971	6,182,047

\* Funds include contributions from Canadian, U.S., and/or other international partners that are in addition to NAWCA and match funding.

\*CIJV: Canadian Intemountain Joint Venture EHJV: Eastern Habitat Joint Venture PCJV: Pacific Coast Joint Venture

- \*\*AB Alberta
- BC British Columbia
- MB Manitoba
- NB New Brunswick
- NL Newfoundland/Labrador
- NS Nova Scotia

- NT Northwest Territory
- ON Ontario
- PE Prince Edward Island
- QB Quebec
- SK Saskatchewan
- YT Yukon Territory



### Table 8. Mexican Wetlands Conservation Standard Grants

Applicant					
Organization**	State	NAWCA Request	Partner Contribution	Total	Acres
DUMAC	Yucatan	\$325,915	\$341,081	\$666,996	1,079
DUMAC	Yucatan	\$59,277	\$59,277	\$118,554	179
DUMAC	Sonora	\$118,964	\$127,502	\$246,466	1,043
WWF-Mex	Nayarit, Veracruz	\$230,000	\$407,049	\$637,049	
DUMAC	9 States	\$179,872	\$244,988	\$424,860	
PN-Vz	Veracruz	\$414,521	\$454,326	\$868,847	15,355
PN-Vz	Veracruz	\$184,353	\$552,851	\$737,204	3,233
PNO	Chihuahua	\$224,319	\$344,815	\$569,134	4,203
Terra Pen	Baja California North	\$126,811	\$188,773	\$315,584	5,506
DUMAC	Tamaulipas	\$280,109	\$1,203,340	\$1,483,449	4,670
DUMAC	Chihuahua	\$299,222	\$942,498	\$1,241,720	15,345
PNO	Tamaulipas	\$292,470	\$862,436	\$1,154,906	7,770
		\$2,735,833	\$5,728,936	\$8,464,769	58,383
	DUMAC DUMAC DUMAC WWF-Mex DUMAC PN-Vz PN-Vz PN-Vz PNO Terra Pen DUMAC DUMAC	DUMACYucatanDUMACYucatanDUMACSonoraWWF-MexNayarit, VeracruzDUMAC9 StatesPN-VzVeracruzPN-VzVeracruzPN-VzVeracruzPNOChihuahuaTerra PenBaja California NorthDUMACTamaulipasDUMACChihuahua	DUMACYucatan\$325,915DUMACYucatan\$59,277DUMACSonora\$118,964WWF-MexNayarit, Veracruz\$230,000DUMAC9 States\$179,872DUMAC9 States\$179,872PN-VzVeracruz\$414,521PN-VzVeracruz\$184,353PN0Chihuahua\$224,319Terra PenBaja California North\$126,811DUMACTamaulipas\$280,109DUMACChihuahua\$29,222PN0Tamaulipas\$292,470	DUMAC         Yucatan         \$325,915         \$341,081           DUMAC         Yucatan         \$59,277         \$59,277           DUMAC         Sonora         \$118,964         \$127,502           WWF-Mex         Nayarit, Veracruz         \$230,000         \$407,049           DUMAC         9 States         \$179,872         \$244,988           PN-Vz         Veracruz         \$414,521         \$454,326           PN-Vz         Veracruz         \$184,353         \$552,851           PNO         Chihuahua         \$224,319         \$344,815           Terra Pen         Baja California North         \$126,811         \$188,773           DUMAC         Tamaulipas         \$280,109         \$1,203,340           PNO         Tamaulipas         \$299,222         \$942,498	DUMAC         Yucatan         \$325,915         \$341,081         \$666,996           DUMAC         Yucatan         \$59,277         \$59,277         \$118,554           DUMAC         Sonora         \$118,964         \$127,502         \$246,466           WWF-Mex         Nayarit, Veracruz         \$230,000         \$407,049         \$637,049           DUMAC         9 States         \$179,872         \$244,988         \$424,860           PN-Vz         Veracruz         \$414,521         \$454,326         \$868,847           PN-Vz         Veracruz         \$184,353         \$552,851         \$737,204           PNO         Chihuahua         \$224,319         \$344,815         \$569,134           Terra Pen         Baja California North         \$126,811         \$188,773         \$315,584           DUMAC         Chihuahua         \$280,109         \$1,203,340         \$1,483,449           DUMAC         Chihuahua         \$299,222         \$942,498         \$1,241,720           PNO         Tamaulipas         \$292,470         \$862,436         \$1,154,906

\*\*DUMAC: Ducks Unlimited de Mexico, A.C. WWF-Mex: World Wildlife Fund, Inc. PN-Vz: Pronatura Mexcio, A.C. – Veracruz PNO: Pronatura Noroeste, A.C. Terra Pen: Terra Peninsular, A.C.



riscal Sec Year of the	Secretary of the Interior <sup>1</sup>	Secretary of Agriculture <sup>2</sup>	Secretary of Commerce <sup>3</sup>	Secretary Administrator of EPA <sup>5</sup> of Transportation <sup>4</sup>		Members on Part of the Senate	Members on F	Members on Part of the House	Secretary to the Commission
1929 Roy L	Roy L. Wilbur	Arthur M. Hyde	Robert P. Lamont		Harry B. Hawes	Peter Norbeck	Sam D. McReynolds	Ernest R. Ackerman	Rudolph Dieffenbach
1930									
1931									
1932								August H. Andresen	
1933 Harold	Harold L. Ickes	Henry A. Wallace	Daniel C. Roper		Key Pittman			Roy O. Woodruff	
1934								Chester C. Bolton	
1935									
1936									
1937						Charles L. McNary		James Wolfenden	
1938									
1939			Harry L. Hopkins						
1940							John J. Cochran		
1941		Claude R. Wickard	Jessie H. Jones		George L. Radcliffe				
1942									
1943									
1944						Vacant		Walter E. Brehm	
1945		Clinton P. Anderson	Henry A. Wallace			C. Wayland Brooks			
1946 Julius	Julius A. Krug								
1947			W. Averell Harriman		A. Willis Robertson		Frank M. Karsten		
1948		Charles F. Brannon	Charles W. Sawyer						Arthur A. Riemer
1949						Raymond E. Baldwin			
1950 Oscar L.	Oscar L. Chapman					Vacant			
1951						John W. Bricker			
1952								August H. Andresen	
	Douglas McKay	Ezra Taft Benson	Sinclair Weeks						
1954									
1955									
1956 Fred A	Fred A. Seaton				Thomas C. Hennings, Jr.				
1957									Albert J. Rissman
1958								Leon H. Gavin	
1959			Lewis L. Strauss			Roman L. Hruska			
			Frederick H. Meuller						
	Stewart L. Udall	Orville L. Freeman	Luther H. Hodges		Lee Metcalf				
1962									
1963									
1964								George A. Gooding	
1965			John T. Connor					Silvio 0. Conte	F.G.Spoden Jr.
1966									
1967			Alexander B. Trowbridge						
1968				Alan S. Boyd					
	Walter J. Hickel	Clifford M. Hardin		John A. Volpe		Henry L. Bellman	John D. Dingell		
1970					Joseph D. Tydings				

54 Migratory Bird Conservation Commission Report Fiscal Year 2015

# Membership of the Migratory Bird Conservation Commission

Image: state of the s	Image: static strain	Subsidie (with with with with with with with with			ub Bergland nes R. Block chard Lyng chard Lyng	Claude S. Brinegar William T. Coleman Brook Adams Neil Goldschmidt Drew Lewis Elizabeth H. Dole		Quentin N. Burdick Floyd K. Haskell						
Jundicing Indication 	Burking burking burking burking         Burking burking burking         Burking burking burking         Burking burking burking         Burking burking         Burking burking         Burking burking         Burking burking         Burking burking         Burking burking         Burking burking         Burking         Burking         Burking         Burking         Purking	Burbine Integrition (marking)         Integrition (marking)         Integrition (marking)         Integrition (marking) <thintegrition (marking)<="" th="">         Integrition (marking)</thintegrition>			b Bergjand mes R. Block char d Lyng char d Lyng	William T. Coleman Brook Adams Neil Goldschmidt Drew Lewis Elizabeth H. Dole		Quentin N. Burdick Floyd K. Haskell						
Building (b)         Mathem (b)         Mathmm (b)         Mathem (b)         Mathm	Definition         Outload	Submettion (100,100)         Montobial (100,100)			ub Bergland nes R. Block chard Lyng chard Lyng	William T. Coleman Brook Adams Neil Goldschmidt Drew Lewis Elizabeth H. Dole		Quentin N. Burdick Floyd K. Haskell						
Intentioned         Control         Contro         Control         Control	Duration         Endation	Drate time         model			b Bergland nes R. Block chard Lyng chard Lyng	Brook Adams Neil Goldschmidt Drew Lewis Elizabeth H. Dole		Floyd K. Haskell						
Boloution	Boltowic	OUDDAGE         Definition         OUDDAGE         Definition         OUDDAGE         Definition         OUDDAGE         Definition         OUDDAGE         OUDDAGE <td></td> <td></td> <td>b Bergland nes R. Block chard Lyng chard Lyng</td> <td>Brook Adams Neil Goldschmidt Drew Lewis Elizabeth H. Dole</td> <td></td> <td>Floyd K. Haskell</td> <td></td> <td></td> <td></td> <td></td>			b Bergland nes R. Block chard Lyng chard Lyng	Brook Adams Neil Goldschmidt Drew Lewis Elizabeth H. Dole		Floyd K. Haskell						
NumberNumbe	indicational       indicational <td< td=""><td>International         International         Internat         International         International</td><td></td><td></td><td>nes R. Block char d Lyng yton Yeutter</td><td>Neil Goldschmidt Drew Lewis Elizabeth H. Dole</td><td></td><td></td><td></td><td></td><td></td><td></td></td<>	International         Internat         International         International			nes R. Block char d Lyng yton Yeutter	Neil Goldschmidt Drew Lewis Elizabeth H. Dole								
Induction         Induction <th induction<="" th=""> <th induction<="" th=""> <t< td=""><td>Bit bit is a bit</td><td>Indication         Indication         Indicat</td><td></td><td></td><td>nes R. Block chard Lyng chard Lyng</td><td>Neil Goldschmidt Drew Lewis Elizabeth H. Dole</td><td></td><td></td><td></td><td></td><td></td><td></td></t<></th></th>	<th induction<="" th=""> <t< td=""><td>Bit bit is a bit</td><td>Indication         Indication         Indicat</td><td></td><td></td><td>nes R. Block chard Lyng chard Lyng</td><td>Neil Goldschmidt Drew Lewis Elizabeth H. Dole</td><td></td><td></td><td></td><td></td><td></td><td></td></t<></th>	<t< td=""><td>Bit bit is a bit</td><td>Indication         Indication         Indicat</td><td></td><td></td><td>nes R. Block chard Lyng chard Lyng</td><td>Neil Goldschmidt Drew Lewis Elizabeth H. Dole</td><td></td><td></td><td></td><td></td><td></td><td></td></t<>	Bit bit is a bit	Indication         Indicat			nes R. Block chard Lyng chard Lyng	Neil Goldschmidt Drew Lewis Elizabeth H. Dole						
Justice <t< td=""><td>Jundo         Jundo         <th< td=""><td>Junction         Junction         Junction</td><td></td><td></td><td>nes R. Block chard Lyng yton Yeutter</td><td>Drew Lewis Elizabeth H. Dole</td><td></td><td>David H. Pryor</td><td></td><td></td><td></td><td></td></th<></td></t<>	Jundo         Jundo <th< td=""><td>Junction         Junction         Junction</td><td></td><td></td><td>nes R. Block chard Lyng yton Yeutter</td><td>Drew Lewis Elizabeth H. Dole</td><td></td><td>David H. Pryor</td><td></td><td></td><td></td><td></td></th<>	Junction			nes R. Block chard Lyng yton Yeutter	Drew Lewis Elizabeth H. Dole		David H. Pryor						
Jubble Jubble JubbleJubble JubbleJubble JubbleJubble JubbleJubble JubbleJubble JubbleJubble Jubble Jubble	UndotIndotIndotIndotUndotIndotIndotIndotInduct	Justice<			nes R. Block chard Lyng yton Yeutter	Drew Lewis Elizabeth H. Dole								
Wile Using building         Fund         Fund <thfund< th="">         Fund         Fund<td>Witche building         Ford         Booting         Ford         Booting         Ford         Ford</td><td>With the second of th</td><td></td><td></td><td>chard Lyng yton Yeutter</td><td>Elizabeth H. Dole</td><td></td><td></td><td>Thad Cochran</td><td></td><td></td><td></td></thfund<>	Witche building         Ford         Booting         Ford         Booting         Ford	With the second of th			chard Lyng yton Yeutter	Elizabeth H. Dole			Thad Cochran					
With the function of th	Wurkbik         Example         Example <t< td=""><td>Undersity building         Important building         Important building         Important building         Importa</td><td></td><td></td><td>chard Lyng vton Yeutter</td><td>Elizabeth H. Dole</td><td></td><td></td><td></td><td></td><td></td><td></td></t<>	Undersity building         Important building         Important building         Important building         Importa			chard Lyng vton Yeutter	Elizabeth H. Dole								
With Circle         Minite Cir	Wun Clu,         ····································	Wine Circle			chard Lyng yton Yeutter									
Dubble         Number         Number<	Induction          Induction <t< td=""><td>Dubbit         Second Seco</td><td></td><td></td><td>chard Lyng Yton Yautter</td><td></td><td></td><td></td><td></td><td></td><td></td><td></td></t<>	Dubbit         Second Seco			chard Lyng Yton Yautter									
Induction          Induction <t< td=""><td>Induction         Induction          Induction           <t< td=""><td>Induction         Induction          Induction         <t< td=""><td></td><td></td><td>chard Lyng yton Yeutter</td><td></td><td></td><td></td><td></td><td></td><td></td><td></td></t<></td></t<></td></t<>	Induction          Induction <t< td=""><td>Induction         Induction          Induction         <t< td=""><td></td><td></td><td>chard Lyng yton Yeutter</td><td></td><td></td><td></td><td></td><td></td><td></td><td></td></t<></td></t<>	Induction          Induction <t< td=""><td></td><td></td><td>chard Lyng yton Yeutter</td><td></td><td></td><td></td><td></td><td></td><td></td><td></td></t<>			chard Lyng yton Yeutter									
Induction          Induction <t< td=""><td>Induction         Induction          Induction         <t< td=""><td>Number         Interfacione         Interfacione</td><td></td><td></td><td>yton Yeutter</td><td></td><td></td><td></td><td></td><td></td><td></td><td>William F. Hartwig</td></t<></td></t<>	Induction          Induction <t< td=""><td>Number         Interfacione         Interfacione</td><td></td><td></td><td>yton Yeutter</td><td></td><td></td><td></td><td></td><td></td><td></td><td>William F. Hartwig</td></t<>	Number         Interfacione			yton Yeutter							William F. Hartwig		
Induction          Induction <t< td=""><td>Image: Marrie for the state of the</td><td>Multicly in the state of the state</td><td></td><td></td><td>yton Yeutter</td><td></td><td></td><td></td><td></td><td></td><td></td><td></td></t<>	Image: Marrie for the state of the	Multicly in the state of the state			yton Yeutter									
	Induction.       Stantik Transmission.       Stantik Transmissin Transmission.       Stantik Transmis	Mouliny.         Derivation         Moutiny			yton Yeutter	James Burnley IV								
Ment (a)Ment (b)Ment (b)Ment (b)Ment (b)Ment (b)Ment (b) $evet (b)$ $wet (b)$ $wet (b)$ $evet (b)$ $evet (b)$ $evet (b)$ $evet (b)$ $evet (b)$ $evet (b)$ $wet (b)$ $evet (b)$ $wet (b)$ $evet (b)$ <	Image: Section of the section of th	Image: sector	8 5 6			Samuel K. Skinner								
Bound Mande         Bound Mande         Bound Mande         Bound Mande           Fourbal         Weight         Weight         Bound Mande	Lougi to the control of the control	Interfacione         Interfacione<	5				William K. Reilly							
Bues blut         Under the state         Could Bowe         Cou	Buedbath       Underweit       CanManer       CanManer       CanManer       CanManer         Buedbath       Underweit       CanManer       CanManer       CanManer       CanManer         Buedbath       Underweit       CanManer       CanManer       CanManer       CanManer       CanManer         Buedbath       Underweit       CanManer       CanManer       CanManer       CanManer       CanManer         Buedbath       Underweit       CanManer       CanManer       CanManer       CanManer       CanManer         Buedbath       Maner       Maner       Buedbath       Buedbath       CanAa       CanManer         Buedbath       Maner       Buedbath       Buedbath       Buedbath       CanAa       CanManer         Buedbath       Maner       Buedbath       Buedbath       Buedbath       Can       Can       Can         Buedbath       Mane	Image: sector	ę		rd R. Madigan					æ	lichard T. Schulze			
Industry	Buedbild       Metge       Lout Metor	Bote balance         Media         Lout Manual         Lout Manual <thlout manual<="" th="">         Lout Manual         <th< td=""><td>75</td><td></td><td></td><td></td><td></td><td></td><td></td><td></td><td></td><td>Geoffrey L. Haskett</td></th<></thlout>	75									Geoffrey L. Haskett		
InditicutionIn	Dublic condition         Dublic condition       Dublic condi	Index         Index <th< td=""><td></td><td></td><td>Vike Espy</td><td></td><td>Carol M. Browner</td><td></td><td></td><td></td><td>Curt Weldon</td><td></td></th<>			Vike Espy		Carol M. Browner				Curt Weldon			
Data Batteria       Data Batteria       Unde Batteria       UnderBatteria       UnderBatteria<	Dubbit	Delicit (c)         Delicit (c) <thdelicit (c)<="" th=""> <thdelicit (c)<="" th=""></thdelicit></thdelicit>	34											
Jub Baue       Jub Baue <td< td=""><td>Image: sector sector</td><td>integration       integration       integration</td><td>35</td><td>Danie</td><td>el R. Glickman</td><td></td><td></td><td></td><td></td><td></td><td></td><td>Jeffery M. Donahoe</td></td<>	Image: sector	integration	35	Danie	el R. Glickman							Jeffery M. Donahoe		
Image: selection biaseImage: selectio	Control         Control <t< td=""><td>Image: state state</td><td>96</td><td></td><td></td><td></td><td></td><td>John B. Breaux</td><td></td><td></td><td></td><td></td></t<>	Image: state	96					John B. Breaux						
Image: section	Bie Morton       And Women       Entitle Holder Minite       Entitle Holder Minit       Enti	Image: state	16											
Gale fortionAmil WeinericCitation (MinuteCitation (Mi	Bie Note       Mail Women       Define Tote Within	Interfact         Interfact <t< td=""><td>38</td><td></td><td></td><td></td><td></td><td></td><td></td><td></td><td></td><td></td></t<>	38											
Glat Water       Anti. Water       Distin Todd. Within       Disti Todd. Within       Disti Todd. Within       Dist	Gabura       Ann Veneme       Dista ford-When       Dista ford-Whe	Gale hours         Custom for the hours         Custom for for the hours         Custom for for the hours         Custom for	66											
Olde MontaneDerivationChriste Tode WhithanChriste Tode Whith	Gale Notion       Ann Woenean       Distin Tode Whitean       Disti Tode Whitean       Distin Tode Whitean       Di	Gate Nation         AnnWoman         Claip Indo White         Claip Indo         Claip Indo         Claip In	0											
Nichel (Later)Nichel	Nith of the state	Image: Norm of the state of the st			M. Veneman		Christine Todd-Whitman							
Michael LeaderMichael LeaderMicha	Michael Leavin       Micha	Mital 0. Lawid       Mital	12											
Mike JohansWike JohansStephen L. JohansBlanche L. LincolDirk KempthorieSephen L. JohansStephen L. JohansBlanche L. LincolDirk KempthorieEdward SchafeNNEdward SchafeEdward SchafeNNKemeth L. SalazarThomas J. VisackLisa P. JacksonLisa P. JacksonKemeth L. SalazarInomas J. VisackNNKemeth L. SalazarInomas J. VisackNNKemeth L. SalazarInomas J. VisackNNSalay LouelNNNSaly JowelNNNSaly JowelNNNSaly JowelNNNSaly JowelNNNNak PyorNNNNak PyorNNNNNN <td>Witch of the mining       Witch of the mining       Stepher Linden       Blacte Linden       Blacte Linden         Dirk Kemptione       Edward Schafer       Edward Schafe       Edward Schafer       Edward Sc</td> <td>Mike Johans       Mike Johans       Septen L. Johans       Banche L. Lincoln       Banche L. Lincoln       Mike Johans         Dirk Kampthure       Mike Johans       Banche L. Lincoln       Banche L. Lincoln       Banche L. Lincoln       Mise Johans         Dirk Kampthure       Edward Schafe       Mise Johans       Mise Johans</td> <td>33</td> <td></td> <td></td> <td></td> <td>Michael 0. Leavitt</td> <td></td> <td></td> <td></td> <td></td> <td>A. Eric Alvarez</td>	Witch of the mining       Witch of the mining       Stepher Linden       Blacte Linden       Blacte Linden         Dirk Kemptione       Edward Schafer       Edward Schafe       Edward Schafer       Edward Sc	Mike Johans       Mike Johans       Septen L. Johans       Banche L. Lincoln       Banche L. Lincoln       Mike Johans         Dirk Kampthure       Mike Johans       Banche L. Lincoln       Banche L. Lincoln       Banche L. Lincoln       Mise Johans         Dirk Kampthure       Edward Schafe       Mise Johans	33				Michael 0. Leavitt					A. Eric Alvarez		
Mike Johans       Mike Johans       Stephen L. Johnson       Blanche L. Lincoln       Blanche L. Lincoln         Dirk Kampture       Edward Schere	Mike Udnang       Stephen L Junson       Stephen L Junson       Blanche L Lincoh       Point         Dirk Kempthene       Edward Schaler       Provinsional	Mike Johans         Mike Johans         Stephen L Johnson         Blanche L Lincion           Dirk Kempthone         Edward Schaft         Propriet         Proprint         Propriet         Propriet	74											
Dirkkemptrone       Dirkkemptrone       Dirkkemptrone       Dirkkemptrone         Fedward Schafer       Edward Schafer       Edward Schafer       Edward Schafer         Kenneth L. Salaz       Thomas J. Visack       Lia P. Jackson       Lia P. Jackson         Kenneth L. Salaz       Thomas J. Visack       Lia P. Jackson       Lia P. Jackson         Kenneth L. Salaz       Thomas J. Visack       Lia P. Jackson       Lia P. Jackson         Kenneth L. Salaz       Thomas J. Visack       Lia P. Jackson       Lia P. Jackson         Kenneth L. Salaz       Thomas J. Visack       Lia P. Jackson       Lia P. Jackson       Lia P. Jackson         Kenneth L. Salaz       Thomas J. Visack       Lia P. Jackson       Lia P. Jackson       Lia P. Jackson       Lia P. Jackson         Kenneth L. Salaz       Thomas J. Visack       Lia P. Jackson       Lia P. J	Dirk Kempthone       Dirk Kempthone       Michology         Image: Selection of the state of the st	Dirk kemptone         Dirk kem			ke Johanns		Stephen L. Johnson	Blanche L. Lincoln						
Edward Schafe       Edward Schafe       Edward Schafe       Edward Schafe         Kenneth L. Salezer       Thomas J. Vilsack       Lisa P. Jackson       Lisa P. Jackson         Kenneth L. Salezer       Thomas J. Vilsack       Lisa P. Jackson       Lisa P. Jackson         Kenneth L. Salezer       Thomas J. Vilsack       Lisa P. Jackson       Lisa P. Jackson         Saley Jackson       Saley Saley       Mark Pryor       Mark Pryor         Saley Javeel       Saley Saley       Saley Saley       Saley Saley	Edward Schafer       Edwar	Edward Schafer       Edward Edward Schafer       Edward Edward Schafer       Edward Edward Schafer       Edward Edwar		Kempthorne										
Edward Schefe       Edward Schefe         Kenneth. Salazer       Thomas. Vilsack       Lia P. Jackson         Kenneth. Salazer       Thomas. Vilsack       Nank Pryor         Salay Javell       Salay Javell       Mark Pryor         Salay Javell       Edmand. Salazer       Mark Pryor	Edward Schefe       Edward Schefe<	Edward Schefe       Match Schefe <th< td=""><td>10</td><td></td><td></td><td></td><td></td><td></td><td></td><td>\$</td><td>Vayne T. Gilchrest</td><td></td></th<>	10							\$	Vayne T. Gilchrest			
Kenneth L. Salazer       Thomas J. Visack       Lisa P. Jackson         Kenneth L. Salazer       Mark Pryor       Mark Pryor         Saly Jevel       Mark Pryor       Mark Pryor         Saly Jevel       Mark Pryor       Mark Pryor	Kenneth L Salast       Thomas J. Visack       Lisa P. Jackson       Lisa P. Jackson         Mark Purper       Mark Purper       Mark Purper       Mark Purper         Saly Juevel       Mark Purper       Bin McCartyy       Mark Purper         Saly Juevel       Mark Purper       Bin McCartyy       Mark Purper	Kenneth.L. Salast       Thomas.U. Wlasck       Lisa P. Jackson       Lisa P. Jackson         Nemeth.L. Salast       Mask Pyor       Mark Pyor       Mark Pyor         Naly Juevell       Mark Pyor       Mark Pyor       Mark Pyor         Saly Juevell       Mark Pyor       Mark Pyor       Mark Pyor         Saly Juevell       Mark Pyor       Mark Pyor       Mark Pyor         Saly Juevell       Mark Pyor       Mark Pyor       Mark Pyor         Image: Saly Juevell       Mark Pyor       Mark Pyor       Mark Pyor         Image: Jue			vard Schafer									
Salty Jewell     Brink Pryor       Salty Jewell     Brink Pryor	Saly Jewell       Mark Pryor         Saly Jewell       Mark Pryor         Saly Jewell       Eine Microsoft         Saly Jewell       Mark Pryor         Mark Pryor       Mark Pryor	Image: Mark Pyon         Mark Pyon           Sally Jewell         Mark Pyon         Mark Pyon           Sally Jewell         Embed Sally Pyone         Embed Sally Pyone           Sally Jewell         Ember Sally Pyone         Ember Sally Pyone           Sally Jewell         Ember Sally Pyone         Ember Sally Pyone           Sally Jewell         Ember Sally Dyone         Ember Sally Dyone           Sally Jewell         Sally Dyone         Sally Dyone           Sally Jewell         Sally Dyone         Sally Dyone			nas J. Vilsack		Lisa P. Jackson			æ	tobert J. Wittman			
Sally Jewell     Brink Pryor       Sally Jewell     Brink Report	SalyJevel       Mark Pyor         SalyJevel       Mark Pyor         SalyJevel       Endemode         SalyJevel       Endemode         SalyJevel       Endemode         Mark Pyor       Endemode	Image: Saly Jawell         Mark Pryon         Mark Pryon           Saly Jawell         Embed Saly Jawell         Embed Saly Provided         Embed Saly Provided <t< td=""><td>0</td><td></td><td></td><td></td><td></td><td></td><td></td><td></td><td></td><td></td></t<>	0											
Sally Jewell Gina McCarthy Gina McCarthy	SalyJawell     Eina McCarthy       SalyJawell     Eina McCarthy       Martin Heinrich     Martin Heinrich	Sally Jewell         Sally Jewell         Gina McCarthy         Manual	E					Mark Pryor						
Salt Jewell Gina McCarthy Gina McCarthy	SalyJewell     Gina McCarthy       Bina McCarthy     Martin Heinrich       Martin Heinrich     Martin Heinrich	SalyJewell     Gina McCarthy       SalyJewell     Gina McCarthy       SalyJewell     March 2       Saly SalyJewell     March 2<	12											
	Martin Heinrich	rairman, 1940 to date 4. Member, March 2, 1968, to December 12, 1989 5. Member, December 12, 1989, to date		lly Jewell			Gina McCarthy							
	Martin Heinrich	airman, 1940 to date 4. Member, March 2, 1968, to December 12, 1989 5. Member, December 12, 1989, to date	14											
Martin Heinrich			15					Martin Heinrich	-	Vike Thompson				

U.S. Department of the Interior U.S. Fish and Wildlife Service Division of Realty realty.fws.gov

April 2016

