

Kimley »Horn

FIGURE B-24 Rosecrans Street: Tennyson Street to Voltaire Street

NEW PIPELINE CONSTRUCTION ACCESS IMPACTS



Kimley **»Horn**

095761003-Pipeline - ML\Illustrator

FIGURE B-25 Rosecrans Street: Voltaire Street to Whittier Street

2	DRIVEWAY CONFLICTS	BUILDING AFFECTEI
e	Single Family Buildings Property's Only Access Point Affected One or More of Property's Access Points Affected	4
•	Multi-Family Buildings Property's Only Access Point Affected One or More of Property's Access Points Affected	None
2	Commercial Buildings Property's Only Access Point Affected One or More of Property's Access Points Affected	None
		N



Kimley »Horn

FIGURE B-26 Rosecrans Street: Xenophon Street to Womble Road

NEW PIPELINE CONSTRUCTION ACCESS IMPACTS



Kimley »Horn

095761003-Pipeline - ML\Illustrator

FIGURE B-27 Rosecrans Street: Womble Road to Alcott Street



Kimley »Horn

095761003-Pipeline - ML\Illustrator

NEW PIPELINE CONSTRUCTION ACCESS IMPACTS

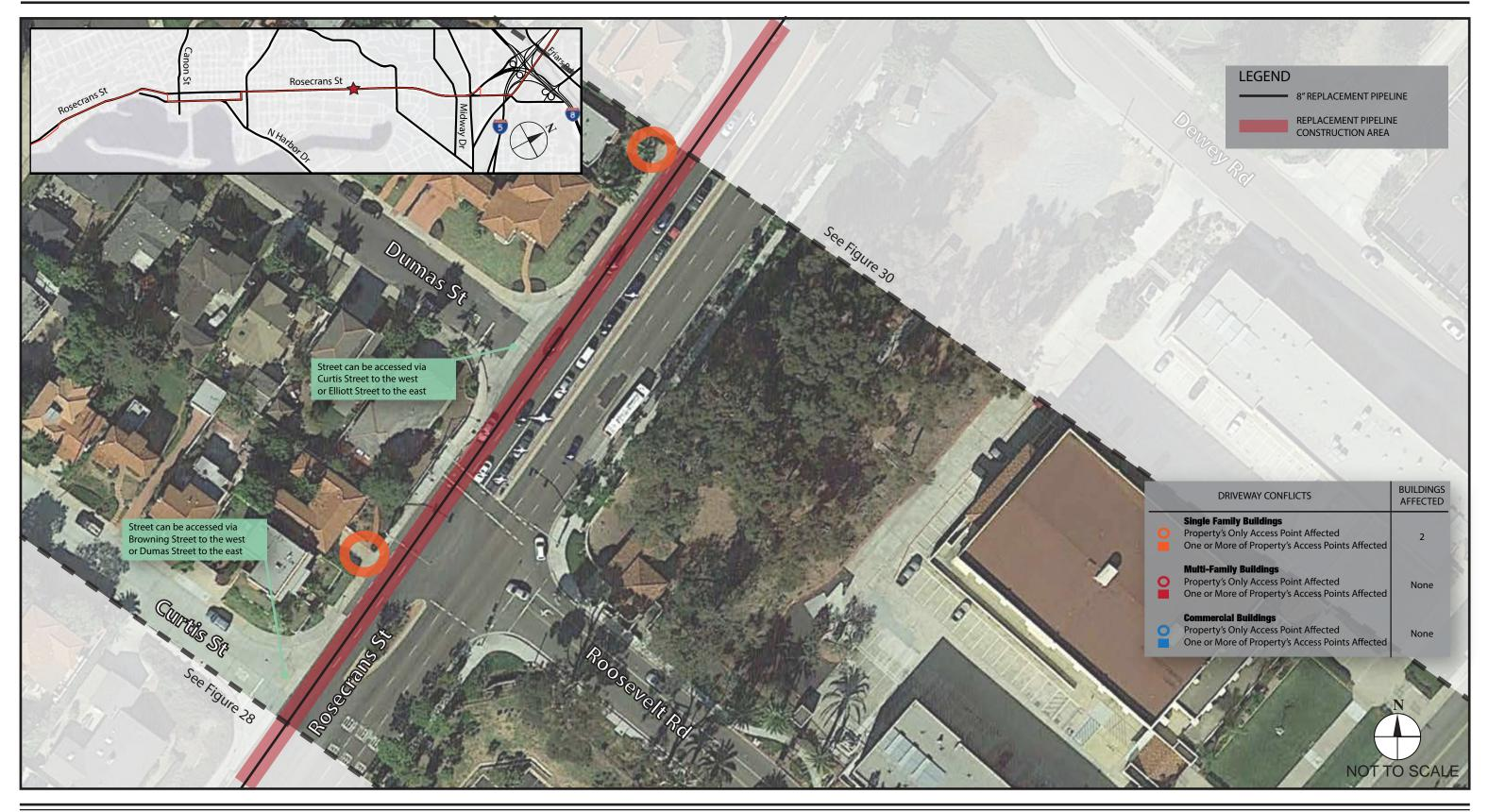
LEGEND

8" REPLACEMENT PIPELINE

REPLACEMENT PIPELINE CONSTRUCTION AREA

	DRIVEWAY CONFLICTS	BUILDINGS AFFECTED
	Single Family Buildings	News
	Property's Only Access Point Affected One or More of Property's Access Points Affected	None
2	Multi-Family Buildings	
2	Property's Only Access Point Affected One or More of Property's Access Points Affected	None
61	Commercial Buildings	
	Property's Only Access Point Affected One or More of Property's Access Points Affected	None
Er.		Co.
		1AV
X	As Man	
	Kell, I Change	COCAL

FIGURE B-28 Rosecrans Street: Alcott Street to Curtis Street



Kimley »Horn

095761003-Pipeline - ML\Illustrator

FIGURE B-29 Rosecrans Street: Curtis Street to Dumas Street



Kimley **»Horn**

FIGURE B-30 Rosecrans Street: Dumas Street to Freeman Street

095761003-Pipeline - ML\Illustrator

NEW PIPELINE CONSTRUCTION ACCESS IMPACTS

LEGEND

8" REPLACEMENT PIPELINE

REPLACEMENT PIPELINE CONSTRUCTION AREA

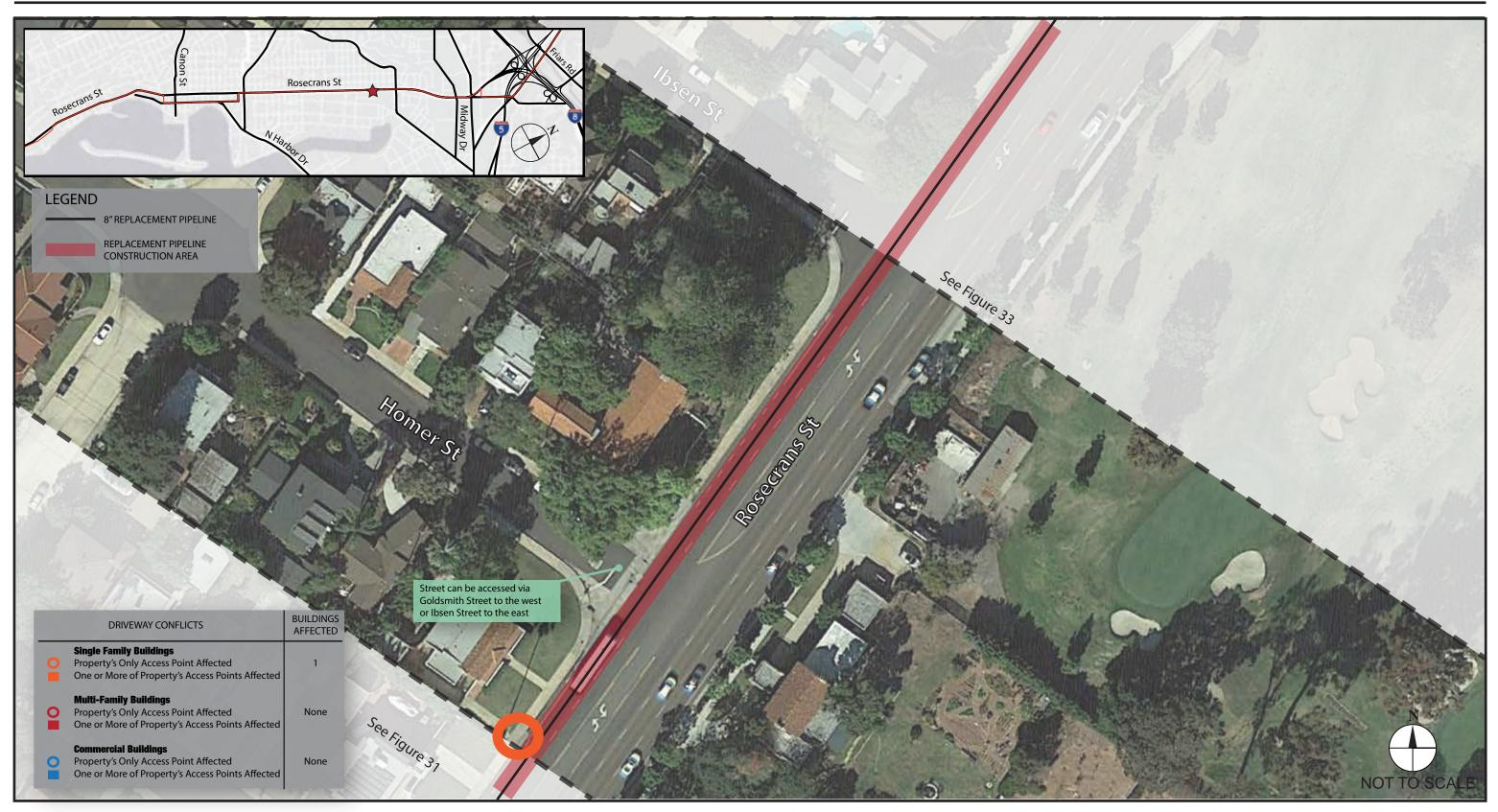
	DRIVEWAY CONFLICTS	BUILDINGS AFFECTED
C	Single Family BuildingsProperty's Only Access Point AffectedOne or More of Property's Access Points Affected	1
C	Multi-Family Buildings Property's Only Access Point Affected One or More of Property's Access Points Affected	None
	Commercial Buildings Property's Only Access Point Affected One or More of Property's Access Points Affected	None
1	Star 1	
1	NOT	O SCAL

NEW PIPELINE CONSTRUCTION ACCESS IMPACTS



Kimley »Horn

FIGURE B-31 Rosecrans Street: Freeman Street to Goldsmith Street



Kimley »Horn

FIGURE B-32 Rosecrans Street: Goldsmith Street to Ibsen Street

NEW PIPELINE CONSTRUCTION ACCESS IMPACTS



Kimley **»Horn**

095761003-Pipeline - ML\Illustrator

FIGURE B-33 Rosecrans Street: Ibsen Street to James Street

	DRIVEWAY CONFLICTS	BUILDINGS AFFECTED
	Single Family Buildings Property's Only Access Point Affected One or More of Property's Access Points Affected	1
	Multi-Family Buildings Property's Only Access Point Affected One or More of Property's Access Points Affected	None
in a	Commercial Buildings Property's Only Access Point Affected One or More of Property's Access Points Affected	None
10		
	NOTT	O SCALE

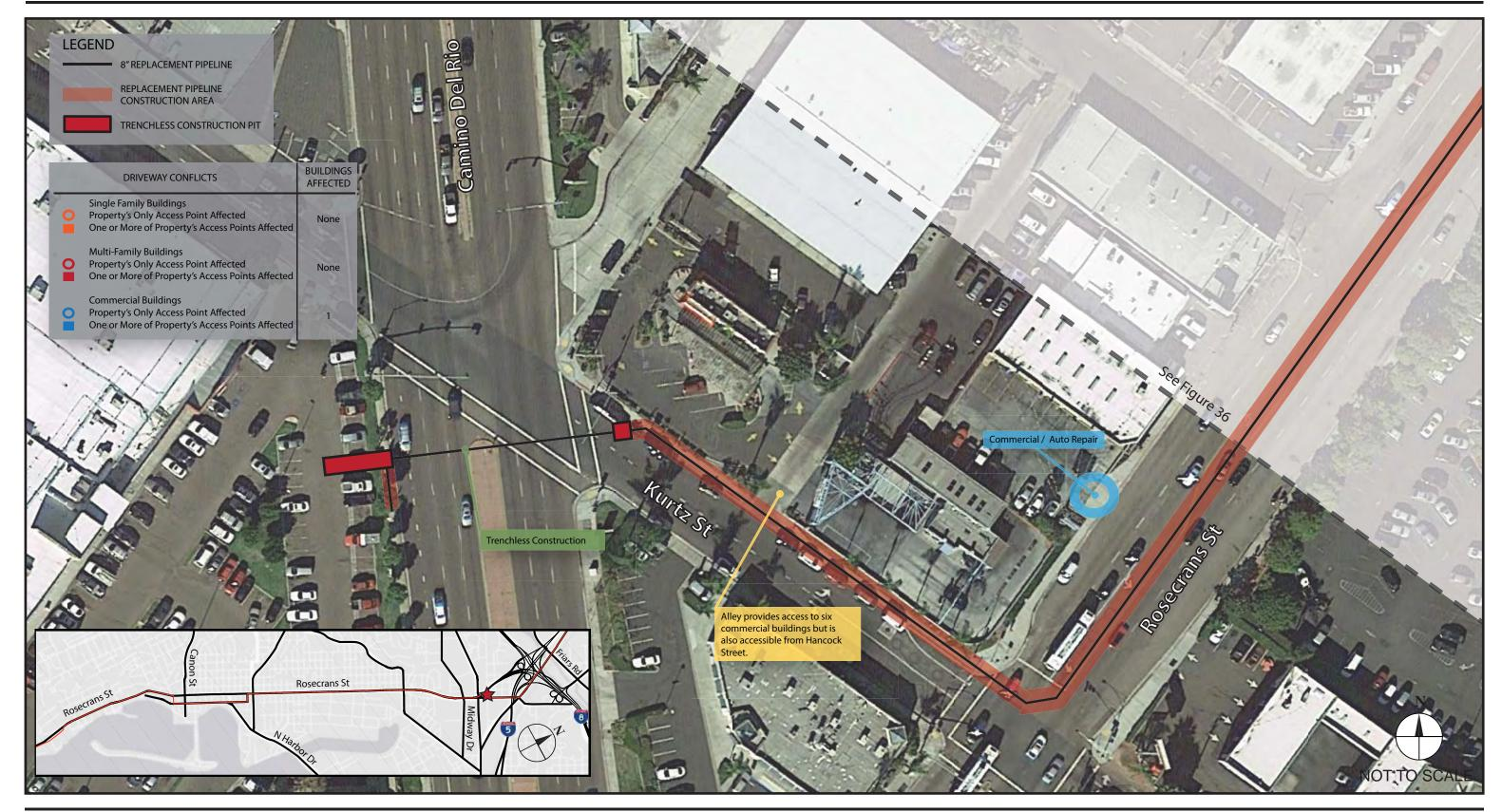


Kimley **»Horn**

095761003-Pipeline - ML\Illustrator

FIGURE B-34 Rosecrans Street: James Street to Lytton Street

NEW PIPELINE CONSTRUCTION ACCESS IMPACTS

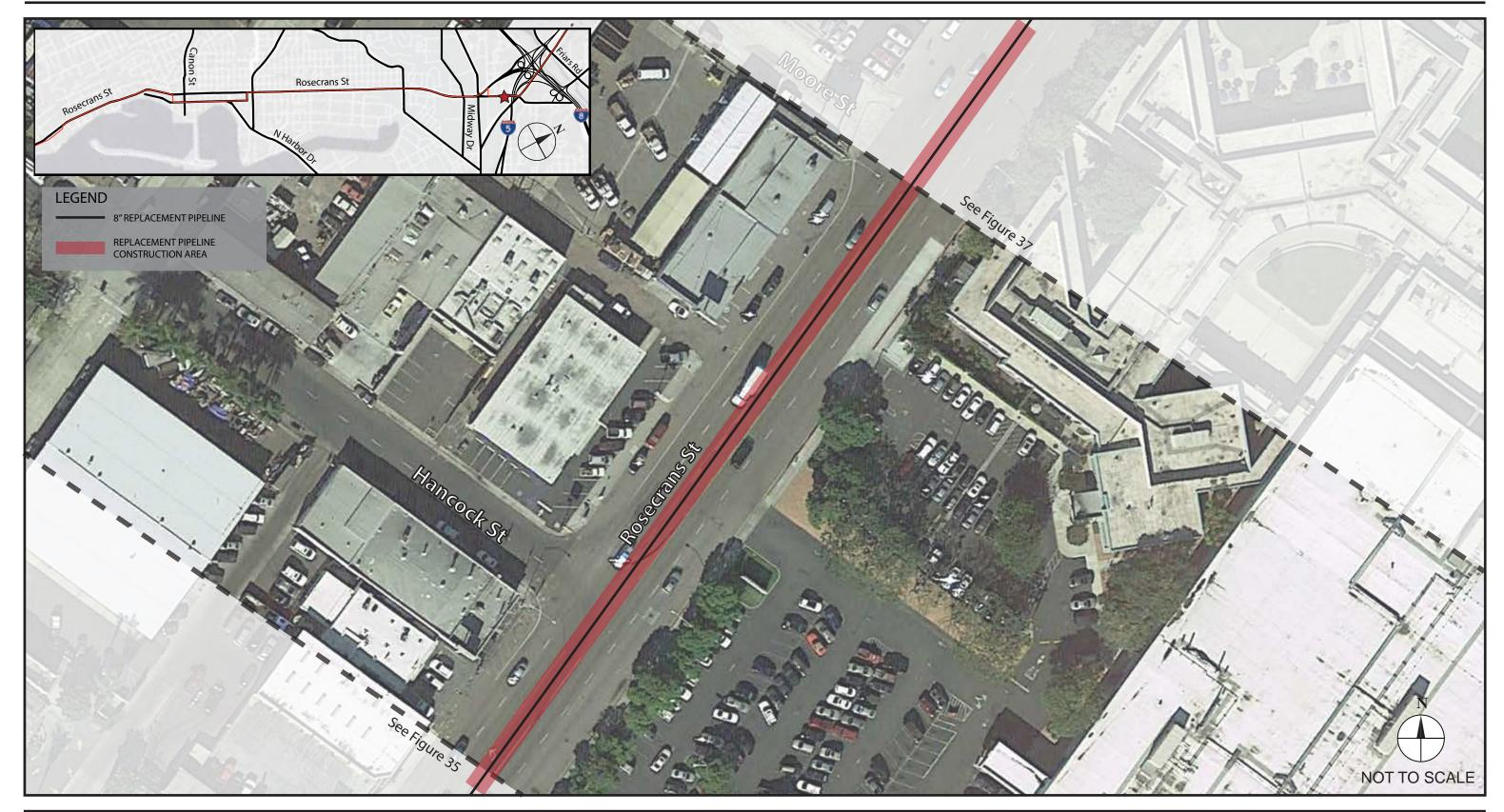


Kimley **»Horn**

FIGURE B-35 Kurtz Street at Camino Del Rio to Rosecrans Street at Hancock Street

095761003-Pipeline - ML\Illustrator

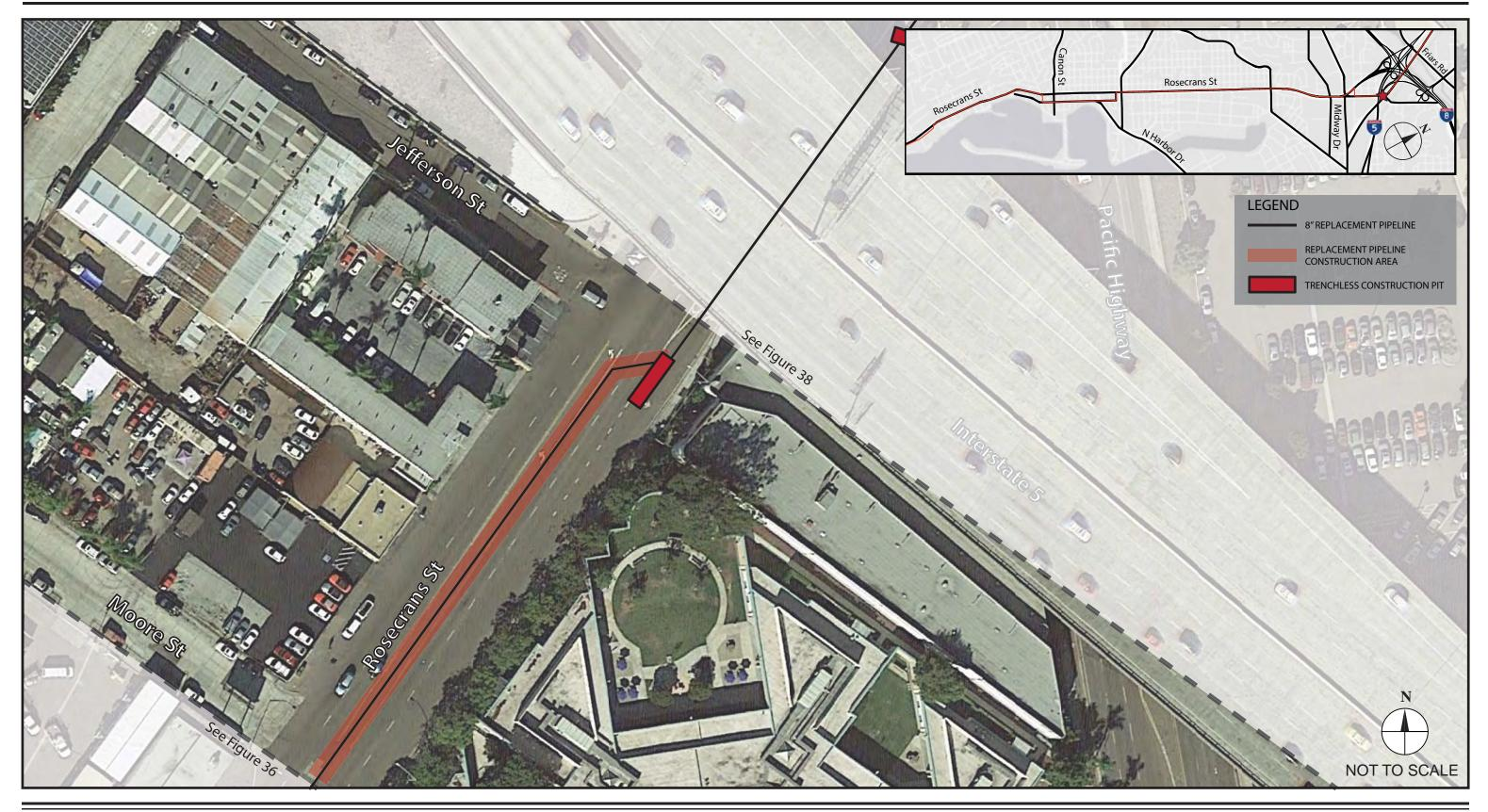
NEW PIPELINE CONSTRUCTION ACCESS IMPACTS



Kimley »Horn

095761003-Pipeline - ML\Illustrator

FIGURE B-36 Rosecrans Street: Hancock Street to Moore Street

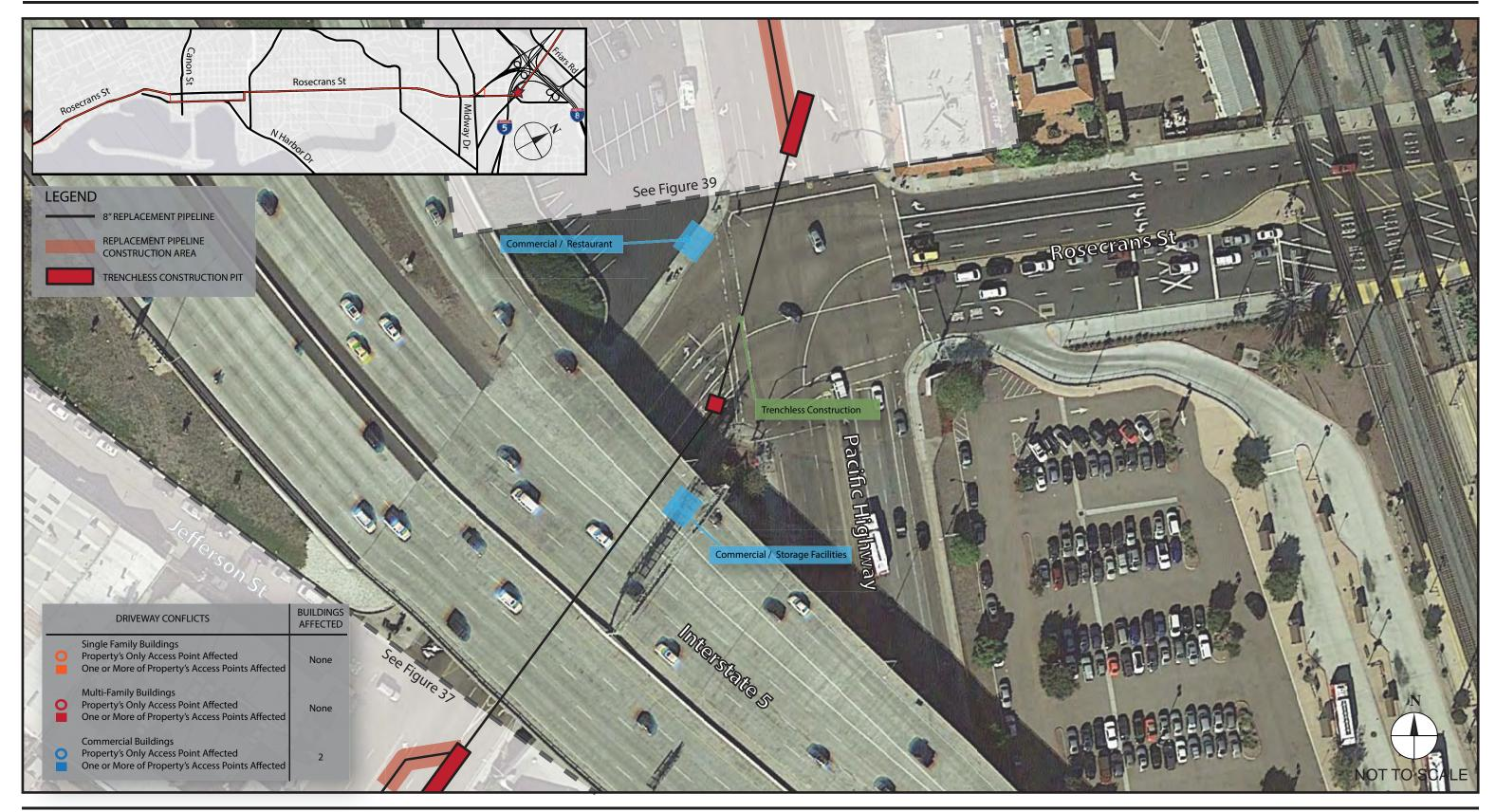


Kimley **»Horn**

FIGURE B-37 Rosecrans Street: Moore Street to Jefferson Street

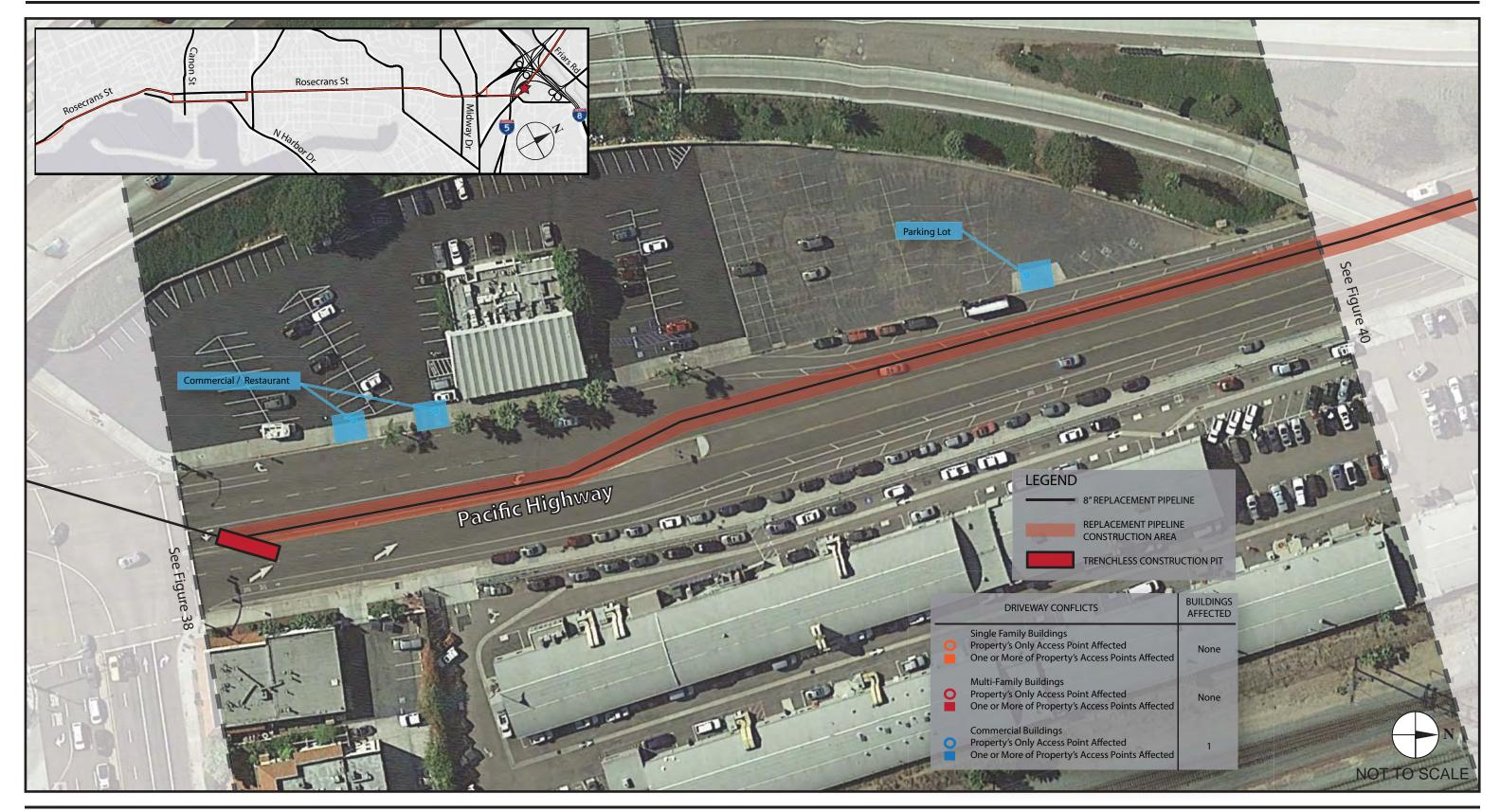
095761003-Pipeline - ML\Illustrator

NEW PIPELINE CONSTRUCTION ACCESS IMPACTS



Kimley **»Horn**

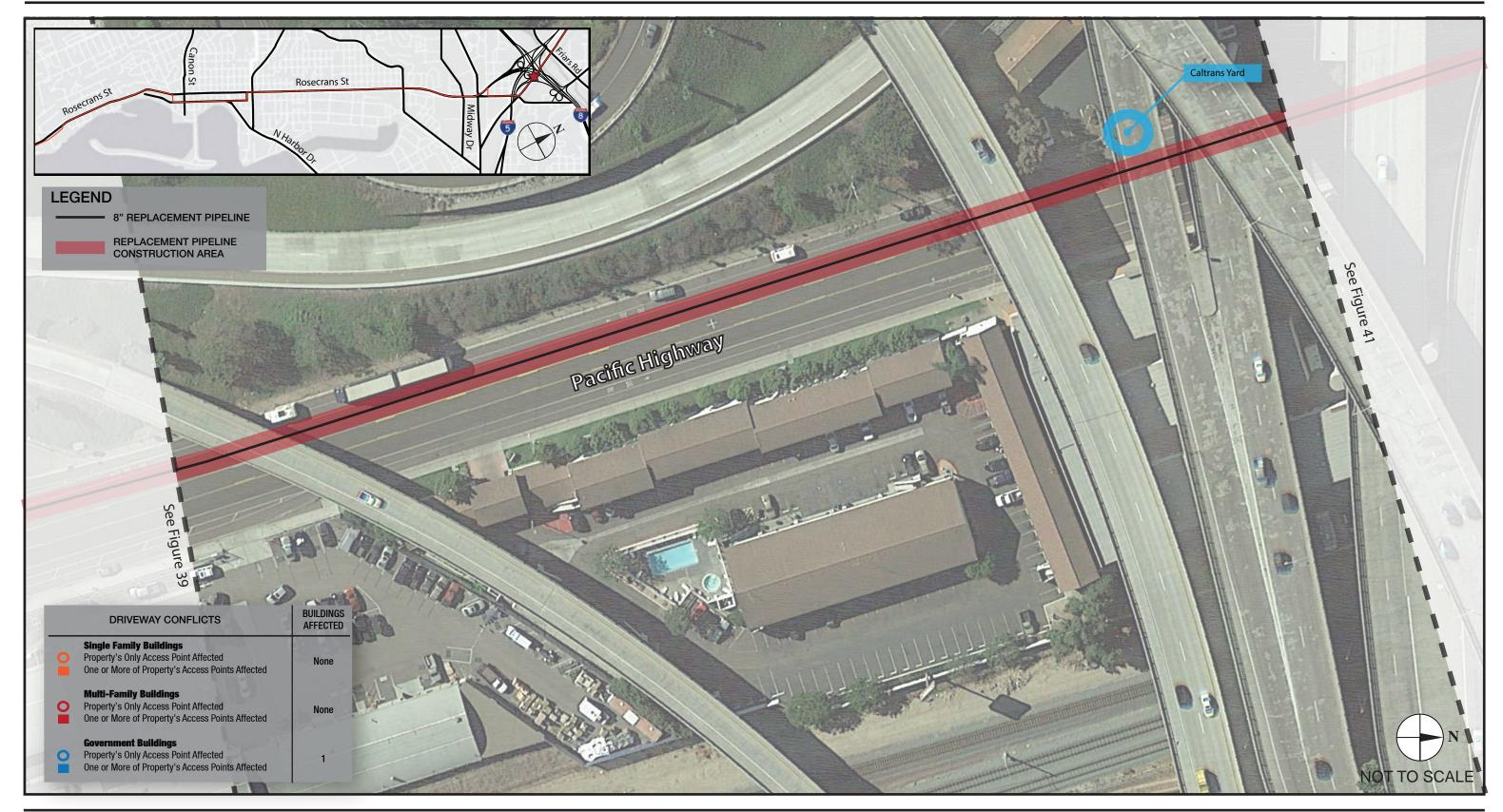
FIGURE B-38 Rosecrans Street: Jefferson Street to Pacific Highway



Kimley»**Horn**

FIGURE B-39 Pacific Highway: Rosecrans Street to Interstate 8 Flyover Ramp

095761003-Pipeline - ML\Illustrator

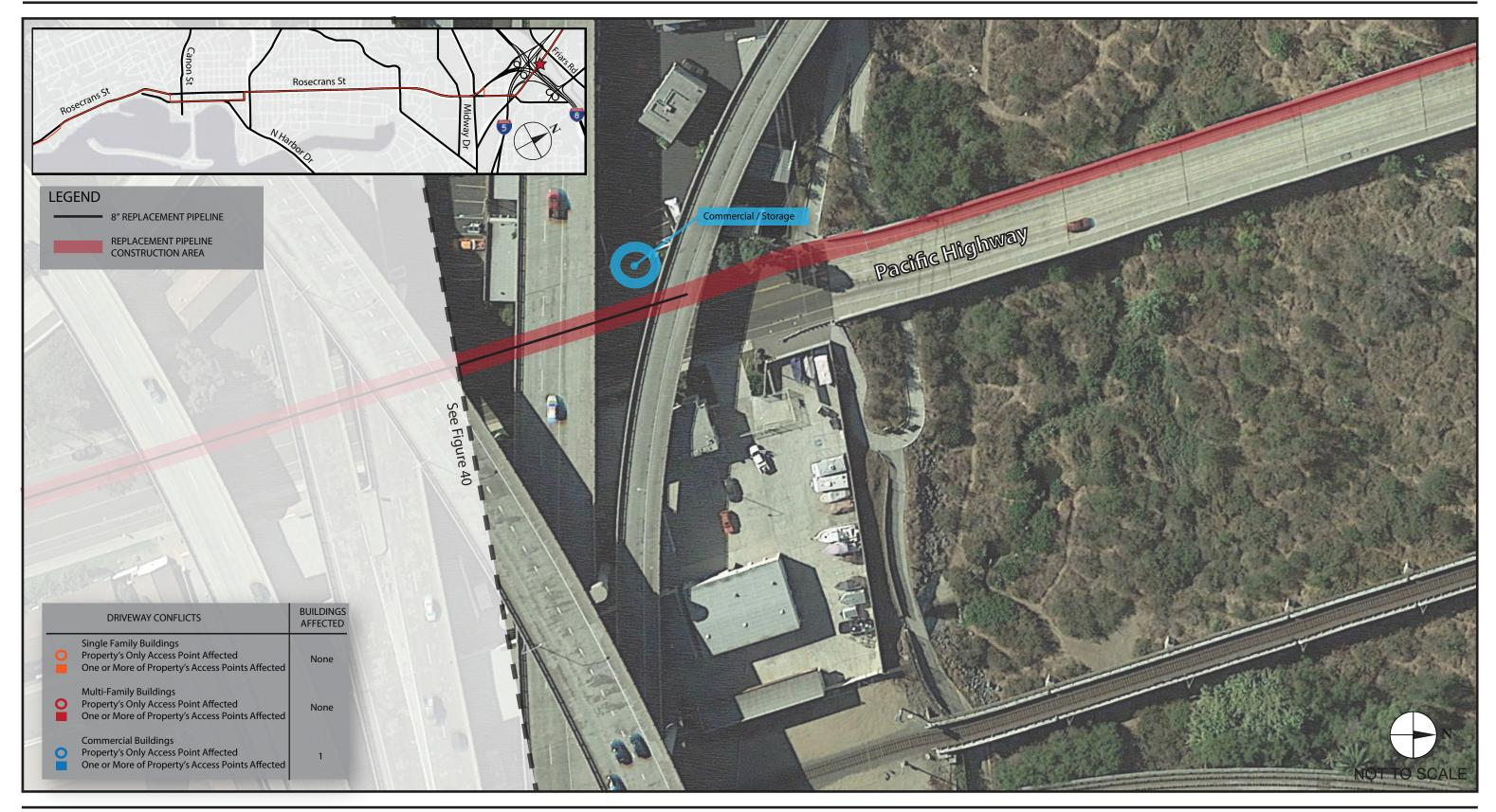


Kimley »Horn

095761003-Pipeline - ML\Illustrator

NEW PIPELINE CONSTRUCTION ACCESS IMPACTS

FIGURE B-40 Pacific Highway: Interstate 8 Flyover Ramp to Interstate 8 Overpass



Kimley »Horn

FIGURE B-41 Pacific Highway: Interstate 8 Overpass to San Diego River Bridge

095761003-Pipeline - ML\Illustrator



Kimley »Horn

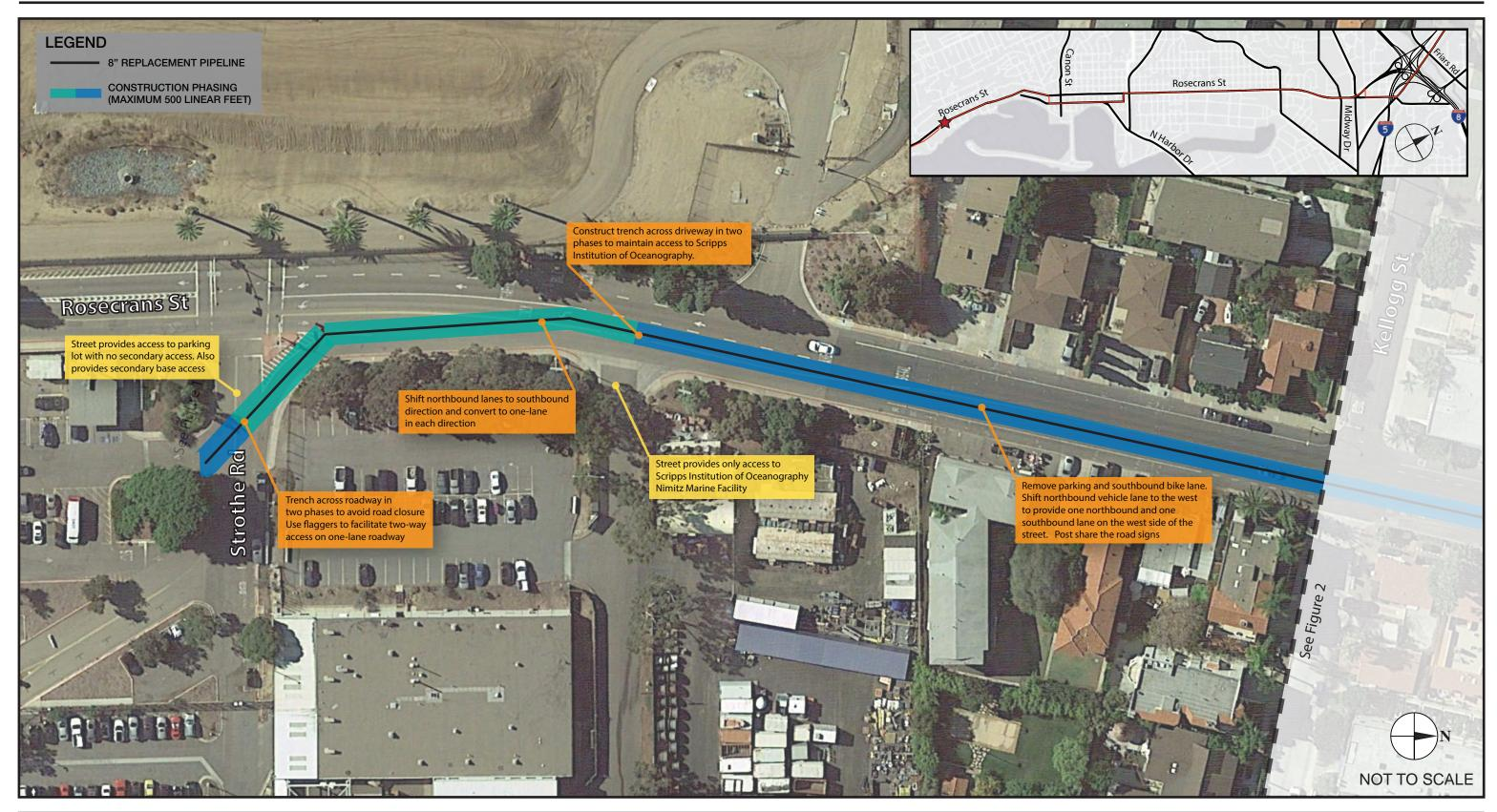
095761003-Pipeline - ML\Illustrator

NEW PIPELINE CONSTRUCTION ACCESS IMPACTS

FIGURE B-42 Pacific Highway: San Diego River Bridge

APPENDIX C: NEW PIPELINE CONSTRUCTION ROADWAY GEOMETRICS AND CIRCULATION MODIFICATIONS

NEW PIPELINE CONSTRUCTION ROADWAY GEOMETRICS AND CIRCULATION MODIFICATIONS

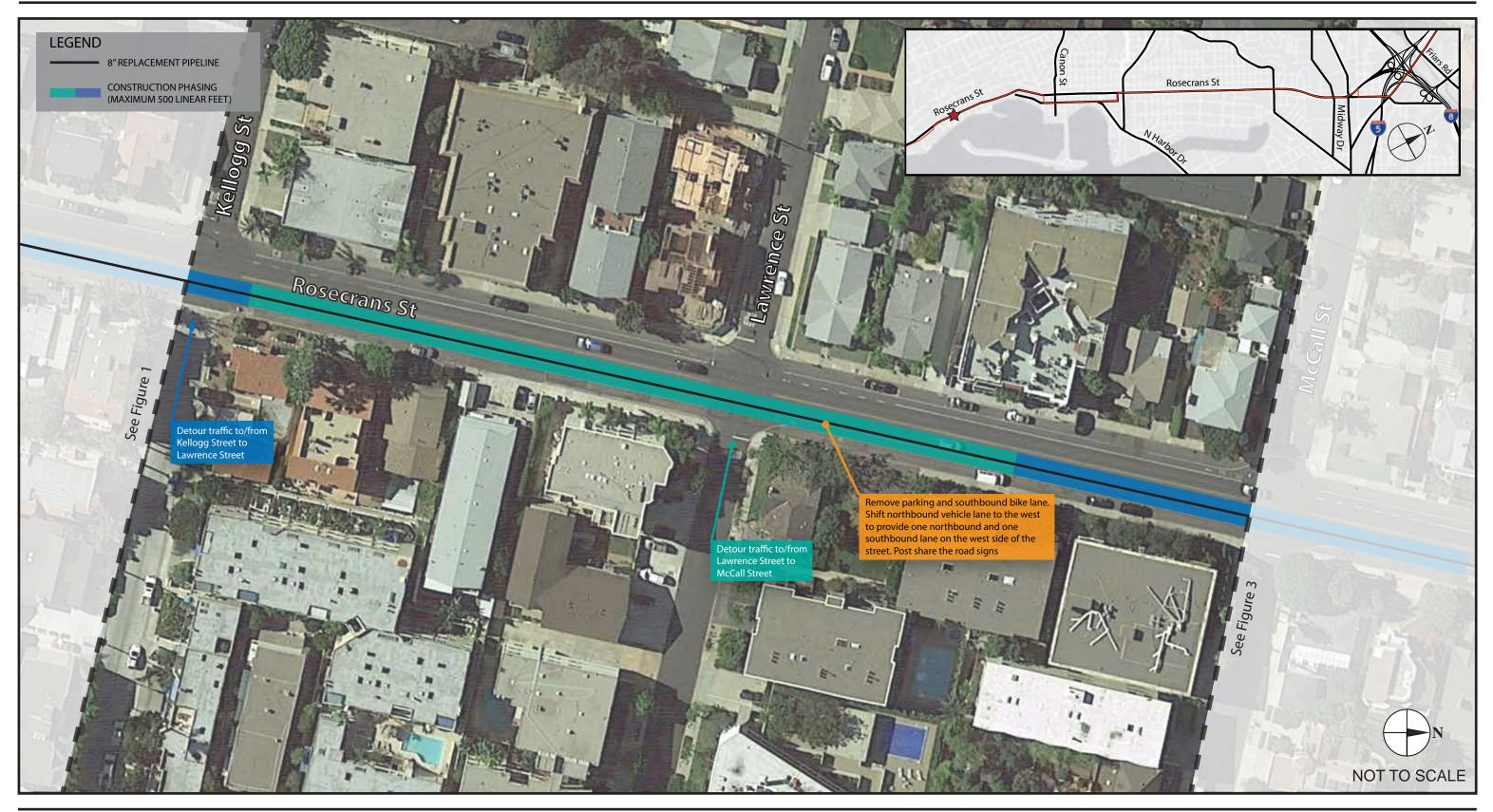


Kimley »Horn

095761003-Pipeline - ML\Illustrator

FIGURE C-1 Rosecrans Street: Strothe Road to Kellogg Street

NEW PIPELINE CONSTRUCTION ROADWAY GEOMETRICS AND CIRCULATION MODIFICATIONS

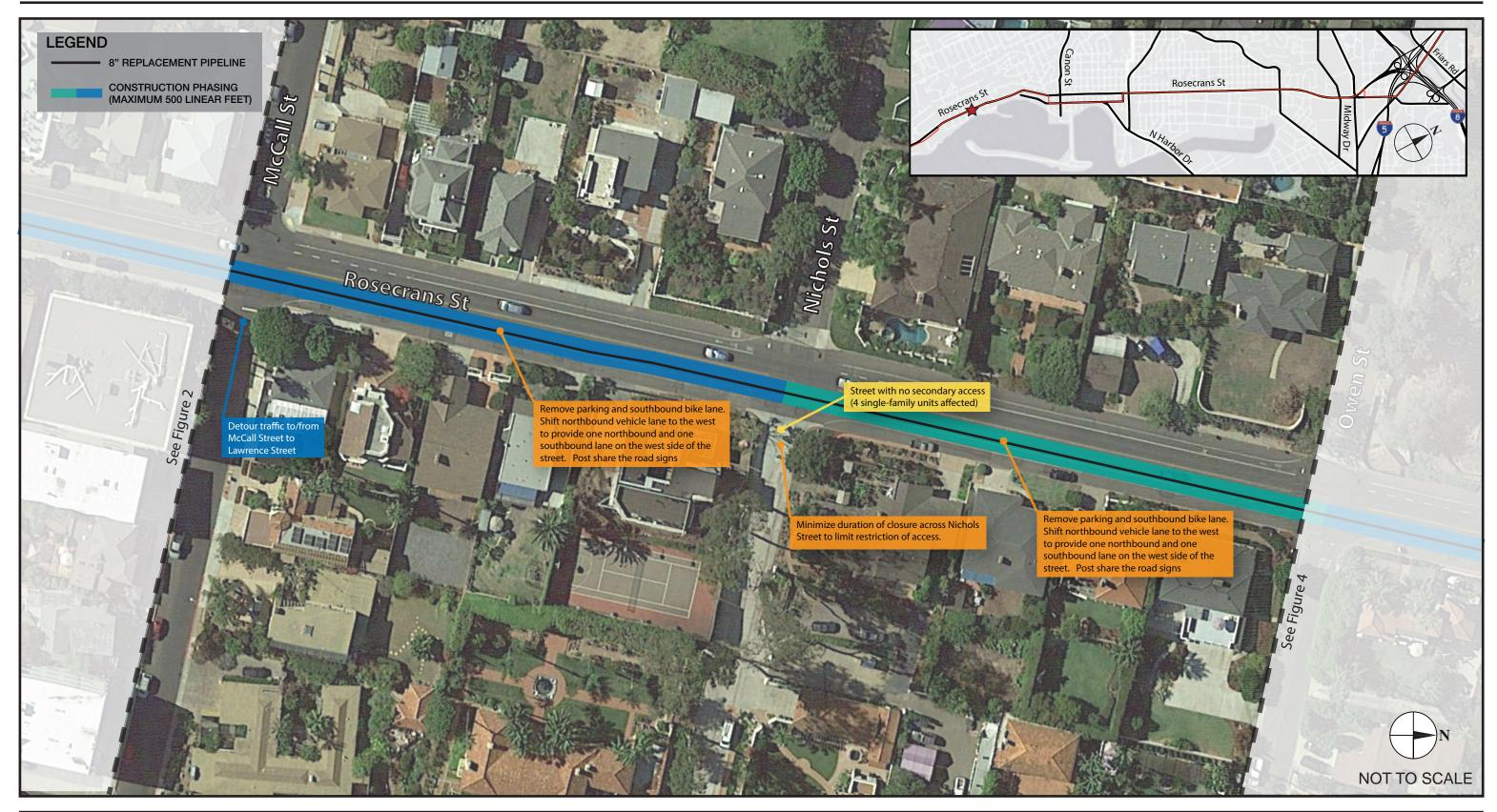


Kimley »Horn

095761003-Pipeline - ML\Illustrator

FIGURE C-2 Rosecrans Street: Kellogg Street to McCall Street

NEW PIPELINE CONSTRUCTION ROADWAY GEOMETRICS AND CIRCULATION MODIFICATIONS

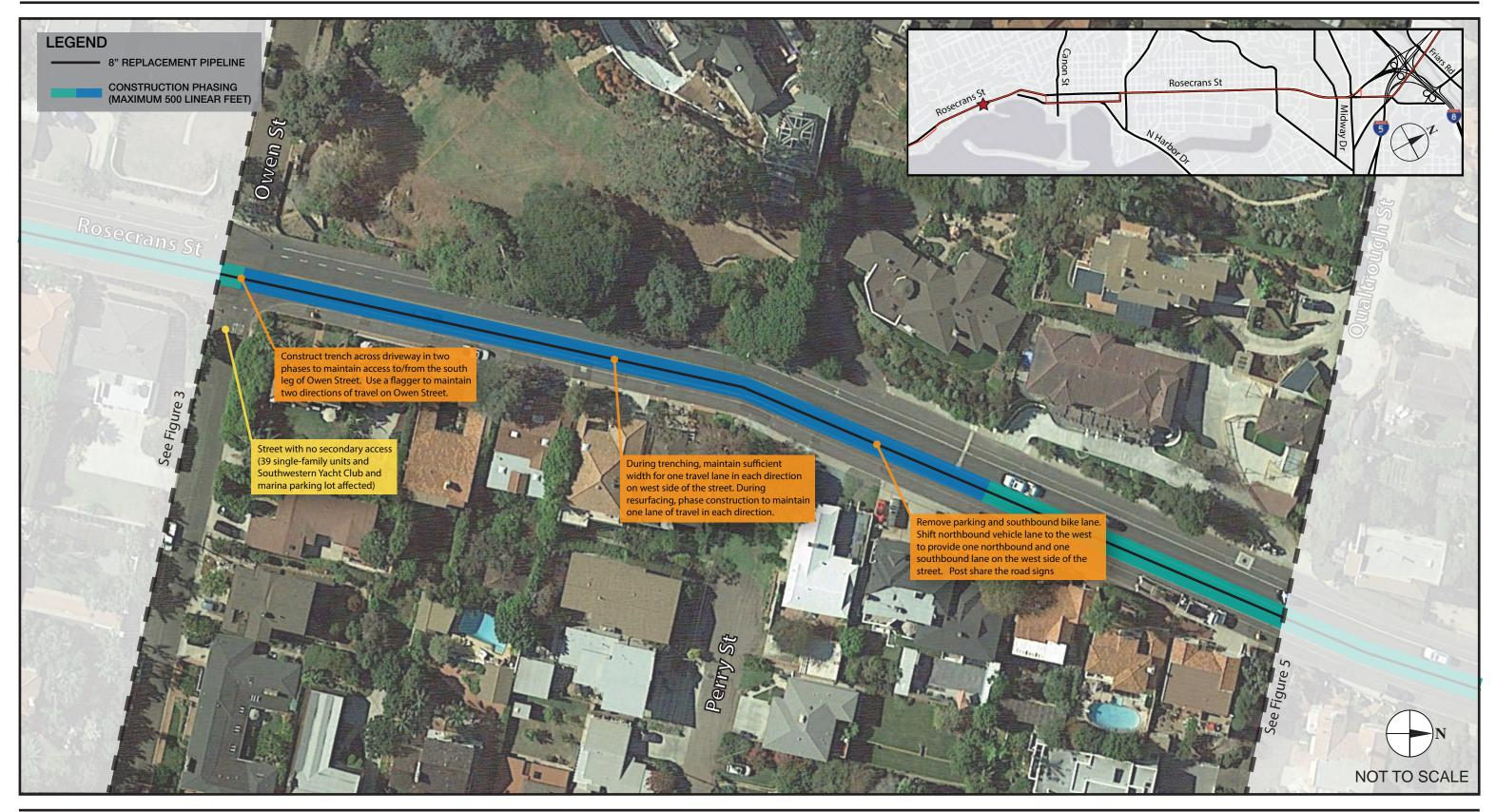


Kimley »Horn

095761003-Pipeline - ML\Illustrator

FIGURE C-3 Rosecrans Street: McCall Street to Owen Street

NEW PIPELINE CONSTRUCTION ROADWAY GEOMETRICS AND CIRCULATION MODIFICATIONS



Kimley **»Horn**

095761003-Pipeline - ML\Illustrator

FIGURE C-4 Rosecrans Street: Owen Street to Qualtrough Street