NATIONAL OCEANIC AND ATMOSPHERIC ADMINISTRATION

# special projects

HOME FOCUS AREAS FACES



Explore coastal population trends from 1970 to 2020 in NOAA's National Coastal Population Report.

000

Focus Areas







Contact Us

special.projects@noaa.gov

1305 East West Highway 9<sup>th</sup> Floor, N/MB7

Silver Spring, MD 20910



**Focus Areas** GIS Tools and Assessments Socioeconomic Information for Coastal Managers Planning, Facilitation, & Training

Extras The Faces Behind the Work

**Link Information** 

#### Welcome

NOS Special Projects provides information, assessments, and tools in support of the collaborative coastal stewardship mission of the National Ocean Service (NOS) and its partners.

## What's New

With the dissolution of Special Projects expected by the end of Fiscal Year 2013, certain products and tools once hosted on this site will now be hosted directly by the NOS program office affiliated with the product or tool. In turn, points of contact on this site have been updated where appropriate. For more information, contact Robby Wilson or Brent Ache.

#### NOS Special Projects



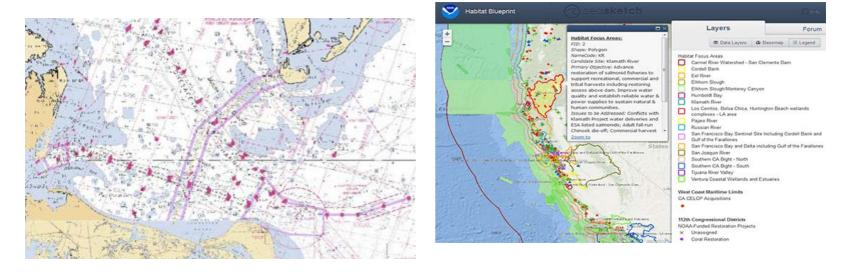
Web Site Owner: National Ocean Service National Oceanic and Atmospheric Administration U.S. Department of Commerce Page revised July 22, 2013 Privacy Policy Disclaimer Information Quality Freedom of Information Act User Survey 301-713-3000 (Phone) 301-713-4384 (Fax) specialprojects.nos.noaa.gov



## **GIS Tools & Assessments**

Special Projects provides a wide range of Geographic Information Systems (GIS)-based tools and services to support priority NOS issues, including: national- and state-level coastal and marine spatial planning (CMSP), and Integrated Ocean and Coastal Mapping (IOCM).

Sample tools and products, include:





#### NOS Special Projects - GIS Tools & Assessments



Show more



#### **Focus Areas**

GIS Tools and Assessments Socioeconomic Information for Coastal Managers Planning, Facilitation, & Training

NOAR	

Web Site Owner: National Ocean Service National Oceanic and Atmospheric Administration U.S. Department of Commerce Page revised July 22, 2013 Extras

The Faces Behind the Work

#### **Link Information**

Privacy Policy Disclaimer Information Quality Freedom of Information Act User Survey

#### **Contact Us**



# Socioeconomic Information for Coastal Managers

Special Projects provides coastal managers with coastal socioeconomic data from a variety of sources and at many different jurisdictional scales, and develops related tools and assessments to better inform coastal management decisions.

Sample projects and products, include:





#### **Focus Areas**

GIS Tools and Assessments Socioeconomic Information for Coastal Managers Planning, Facilitation, & Training



Web Site Owner: National Ocean Service National Oceanic and Atmospheric Administration U.S. Department of Commerce Page revised July 22, 2013 **Extras** The Faces Behind the Work

## Link Information

Privacy Policy Disclaimer Information Quality Freedom of Information Act User Survey


#### **Contact Us**



# Planning, Facilitation, & Training

Special Projects designs and facilitates multi-stakeholder workshops and events, coordinates programmatic integration, develops strategic action plans, and provides facilitation training. Read more about how to request SP facilitation services (PDF, 1 page, 92 kB).

Sample projects and products, include:



ເ

0

ଗତ

0



ලබ

୦

0.0

NOS Special Projects - Planning, Facilitation, & Training

#### **Focus Areas**

GIS Tools and Assessments Socioeconomic Information for Coastal Managers Planning, Facilitation, & Training



Web Site Owner: National Ocean Service National Oceanic and Atmospheric Administration U.S. Department of Commerce Page revised July 22, 2013 Extras

The Faces Behind the Work

#### **Link Information**

Privacy Policy Disclaimer Information Quality Freedom of Information Act User Survey

#### **Contact Us**

HOME FOCUS AREAS



FACES

NATIONAL OCEANIC AND ATMOSPHERIC ADMINISTRATION

## **The Faces of Special Projects**

Special Projects is a division in the Management and Budget Office, one of eleven program offices in the National Ocean Service. The division is organized into two branches: the Integrated Planning and Technical Services Branch, and the Coastal Resources Assessments Branch. Staff are listed here alphabetically.

## **Office Phone Number**

301-713-3000 (employee extensions listed below)

special projects



**Brent Ache Division** Chief

x111 SP Start Date: 8/11/2003 Knowledge, Skills, Abilities:

Strategic assessments of coastal and ocean resource management issues, spatial data analysis, performance measures, indicator-based science outreach, and human dimensions of coastal management

	Darlene Bennett Secretary x167 SP Start Date: 8/11/2003	Knowledge, Skills, Abilities: Writing, Sharepoint database management, and office management for Special Projects (travel, correspondence, time & attendance, safety & security)
6	<b>Chris Clement</b> <i>Physical Scientist</i> x147	Knowledge, Skills, Abilities: GIS, coastal spatial analysis, coastal data synthesis and assessments, environmental database design and data management, natural resources management, and technical writing

management, and technical writing

SP Start Date: 2/12/1990<sup>\*</sup>



Erick Difiore Geographer and Software Engineer

Knowledge, Skills, Abilities:

Software engineering, GIS, remote sensing, spatial data modeling and analysis, and database design

x159

SP Start Date: 7/7/2008

**John Hayes** 

Knowledge, Skills, Abilities:



Planning Project management and coordination, watershed-based and ecosystembased management, ecosystem services assessments, ocean and coastal science and policy, regional coordination, policy writing, water resources,

coastal oceanography, subtidal ecology, and GIS

SP Start Date: 7/6/2010

Specialist

x158



1	Stephanie Kavanaugh Certified Professional	Knowledge, Skills, Abilities:
	Facilitator	Facilitation, strategic planning, conflict resolution, public information,
area (	x146	stakeholder engagement, and natural resource policy
	SP Start Date: 8/18/2008	

2	Percy Pacheco Environmental Engineer	Knowledge, Skills, Abilities:
E	x155	Land-based sources of pollution, database and software engineering, modeling, GIS, project management, coastal resource analysis and
	SP Start Date: 2/28/1988*	asessments, and socioeconomic monitoring and analysis

1
1
13
11

Nipa Parikh Computer Specialist	Knowledge, Skills, Abilities:
x205	GIS, database and software engineering, ArcIMS development, and .NET Web applications
SP Start Date: 6/3/1991*	applications



Dianch Chici	
	GIS, database and software engineering, data visualization, bathymetry,
x120	Velatum criatical databases, and nautical charting
X120	Vdatum, spatial databases, and nautical charting

SP Start Date: 1/15/2003





Robb Wright Geographer

x118

Knowledge, Skills, Abilities: GIS, remote sensing, and modeling

SP Start Date: 1/12/2004

\* Includes time spent in SP predecessor office prior to the existence of Special Projects



#### **Focus Areas**

GIS Tools and Assessments Socioeconomic Information for Coastal Managers Planning, Facilitation, & Training



Web Site Owner: National Ocean Service National Oceanic and Atmospheric Administration U.S. Department of Commerce Page revised April 24, 2013 **Extras** The Faces Behind the Work

#### Link Information

Privacy Policy Disclaimer Information Quality Freedom of Information Act User Survey

#### **Contact Us**

NATIONAL OCEANIC AND ATMOSPHERIC ADMINISTRATION

# special projects

HOME FOCUS AREAS FACES



Explore coastal population trends from 1970 to 2020 in NOAA's National Coastal Population Report.

000

# Focus Areas







Contact Us

special.projects@noaa.gov

1305 East West Highway 9<sup>th</sup> Floor, N/MB7

Silver Spring, MD 20910

#### 

**Focus Areas** GIS Tools and Assessments Socioeconomic Information for Coastal Managers Planning, Facilitation, & Training **Extras** The Faces Behind the Work

**Link Information** 

## Welcome

NOS Special Projects provides information, assessments, and tools in support of the collaborative coastal stewardship mission of the National Ocean Service (NOS) and its partners.

## What's New

With the dissolution of Special Projects expected by the end of Fiscal Year 2013, certain products and tools once hosted on this site will now be hosted directly by the NOS program office affiliated with the product or tool. In turn, points of contact on this site have been updated where appropriate. For more information, contact Robby Wilson or Brent Ache.

#### NOS Special Projects



Web Site Owner: National Ocean Service National Oceanic and Atmospheric Administration U.S. Department of Commerce Page revised July 22, 2013 Privacy Policy Disclaimer Information Quality Freedom of Information Act User Survey 301-713-3000 (Phone) 301-713-4384 (Fax) specialprojects.nos.noaa.gov



Special Projects applies its skills and talents to three focus areas, listed below. To learn more about these focus areas, click on the following links:





#### **Focus Areas**

GIS Tools and Assessments Socioeconomic Information for Coastal Managers Planning, Facilitation, & Training



Web Site Owner: National Ocean Service National Oceanic and Atmospheric Administration U.S. Department of Commerce Page revised February 16, 2012 **Extras** The Faces Behind the Work

#### **Link Information**

Privacy Policy Disclaimer Information Quality Freedom of Information Act User Survey

#### **Contact Us**



# **Special Projects Privacy Policy**

## Index

- The Big Picture
- Information Protection
- Information That You Voluntarily Provide
- How Information is Used
- Sharing of Information
- Retention of Information
- Links to Other Sites
- Cookies
- Interaction with Children
- Third-Party Tools:
  - Google Analytics
  - Google Earth/Google Maps

## More information about the Privacy Act

## **NOAA Privacy Policy**

## **The Big Picture**

We are committed to the privacy of our visitors. We collect no personal information about you when you visit our website unless you choose to provide that information to us.

Here is how we handle information about your visit. When you browse through this website, read pages, or download information, we will gather and store certain information about your visit automatically. This information does not identify you personally. We automatically collect and store information such as the following concerning your visit:

- The Internet domain (for example, "xcompany.com" if you use a private Internet access account, or "yourschool.edu" if you connect from a university's domain);
- Your IP address (an IP address is a number that is automatically assigned to your computer whenever you are surfing the Web) from which you access our website;
- The type of browser and operating system used to access our site;
- The date and time you access our site;
- The pages you visit; and
- If you linked to our website from another website, the address of that website.

We use this information to help us make our site more useful to visitors—to learn about the number of visitors to our site and the types of technology our visitors use.

## **Information Protection**

For site security purposes and to ensure that this service remains available to all users, this government computer system employs software programs to monitor network traffic to identify unauthorized attempts to upload or change information, or otherwise cause damage. If such monitoring reveals evidence of possible abuse or criminal activity, such evidence may be provided to appropriate law enforcement officials. Unauthorized attempts to upload or change information on this server are strictly prohibited and may be punishable under the Computer Fraud and Abuse Act of 1986 and the National Information Infrastructure Protection Act or other law.

## Information That You Voluntarily Provide

We do not collect personally-identifiable information unless you choose to provide it to us. If you provide us with personally identifiable information, for example by sending an e-mail or by filling out a form and submitting it through our website, we use that information only to respond to your message and to help us provide you with the information and services that you request.

Submitting voluntary information constitutes your consent to the use of the information for the stated purpose. When a user clicks the "Submit" button on any of the Web forms found on our site they are indicating voluntary consent to use of the information they submit for the stated purpose. We do not collect or use information for commercial marketing.

(top)

#### How Information is Used

The information we collect is used for a variety of purposes (e.g., comments on proposed rules, license applications, to respond to requests for information about our regulations and policies and to fill orders). We make every effort to disclose clearly how information is used at the point where it is collected so that our users can determine for themselves whether they wish to provide the information.

## **Sharing of Information**

We may share the information you give us with another government agency if your inquiry relates to that agency. In other limited circumstances, such as responses to requests from Congress and private individuals, we may be required by law to disclose information you submit. Before you submit personally identifiable information, such as on an online form, you will be advised as to the purpose and how the information will be used.

(top)

## **Retention of Information**

We destroy the information we collect when the purpose for which it was provided has been fulfilled unless we are required to keep it longer by statute or official policy. Electronically submitted information is maintained and destroyed according to the principles of the Federal Records Act and the regulations and records schedules approved by the National Archives and Records Administration, and in some cases information submitted to us may become an agency record and therefore might be subject to a Freedom of Information Act request.

## Links to Other Sites

This site may have links to the websites of other federal agencies. There may be links to private organizations, with their permission. Once you go to another site, you are subject to the privacy and security policies of the new site. It is always a good idea to read the Privacy Policy of any website that you visit. Specialprojects.nos.noaa.gov does not control or guarantee the accuracy, relevance, timeliness, or completeness of information contained in a linked site. We also do not endorse the organizations or individuals maintaining sites that we link to, any views they express, or any products/services they offer.

## Cookies

"Cookies" are small bits of text that are either used for the duration of a session ("session cookies"), or saved on a user's hard drive in order to identify that user, or information about that user, the next time the user logs on to a website ("persistent cookies"). This website does not use persistent cookies or any other persistent tracking technology. However, this site does use Google Analytics, a tool that provides basic information about website visitors. Please note that this third party service will place a file on your computer so that it can recognize if you visit specialprojects.nos.noaa.gov in the future. See below for more information. Lastly, one or more of our component sites may use session cookies to provide streamlined navigation. These session cookies are deleted from the component's server after your session ends and information from them is not collected or saved.

## Interaction with Children

This website may offer educational content to children under 13. No personally identifiable information is collected from them unless voluntarily submitted as a request for information or services. The information collected is used to respond to user inquiries or to provide services requested by our users.

(top)

## **Third-party Tools**

Special Projects maintains official pages or accounts on some third-party websites in order to better engage with the American public and promote awareness of Special Projects activities, events, news, and information (a list of these tools is highlighted below). Your activity on those third-party sites is governed by the security and privacy policies of the third party sites. Users of third-party sites are often sharing information with the general public, user community, and/or the third-party operating the third-party site. You should review the privacy policies of third-party sites before using them and ensure that you understand how your information may be used. You should also adjust privacy settings on your account on any third-party site to match your preferences.

For more information on content that you voluntarily submit on Special Projects third-party tools, please see our comment policy.

#### **Google Analytics**

This site uses Google Analytics, a third-party web measurement and customization technology as defined and organized by the Office of Management and Budget (OMB), "Guidance for Online Use of Web Measurement and Customization Technologies" (OMB M-10-22). Google Analytics places a small file on your computer, commonly called a "cookie," so that it can recognize your computer if you visit specialprojects.nos.noaa.gov in the future. This cookie does not collect personal identifying information. This is considered a Tier 2 service in the OMB guidance.

Google Analytics does not collect personally identifiable information through their cookie and does not combine, match, or cross-reference specialprojects.nos.noaa.gov information with any other information. Please review Google's privacy policy for additional information.

Visitors who choose to disable this web measurement will still have full access to specialprojects.nos.noaa.gov. While the details vary from browser to browsers, most modern browsers can be set up to accept, reject, or request user intervention when a site asks to set a cookie. Google Analytics uses a cookie that begins with: \_utm

#### Google Earth/Google Maps

Google Maps and Google Earth map information and photographic imagery are used under license by Google. Special Projects data presented using Google Maps/Google Earth are in the public domain and made available in open standard KML/KMZ format. The map information and photographic imagery contain trade names, trademarks, service marks, logos, domain names, and other distinctive brand features. This does not imply an endorsement of Google, Google Maps, or Google Earth products or services by Special Projects. Under the terms of the license, you are permitted to copy or use the Google Maps/Google Earth images on your site so long as Google Maps/Google Earth trade names, trademarks, service marks, logos, domain names, and other distinctive brand features are not deleted or in any manner altered. Please note that you are subject to Google's privacy policy when using this service.



#### **Focus Areas**

GIS Tools and Assessments Socioeconomic Information for Coastal Managers Planning, Facilitation, & Training



Web Site Owner: National Ocean Service National Oceanic and Atmospheric Administration U.S. Department of Commerce Page revised January 23, 2013 **Extras** The Faces Behind the Work

#### Link Information

Privacy Policy Disclaimer Information Quality Freedom of Information Act User Survey

#### **Contact Us**



## **Special Projects Web Site Disclaimer**

Information presented on this Web site is considered public information and may be distributed or copied. This Web site is maintained by NOAA's National Ocean Service. Please note the following disclaimers:

The appearance of external links on this World Wide Web site does not constitute endorsement by the Department of Commerce (DOC)/(NOAA) of external Web sites or the information, products or services contained therein. For other than authorized activities, DOC/NOAA does not exercise any editorial control over the information found at these locations. These links are provided to be consistent with the stated purpose of this DOC/NOAA Web site.

Some products and manufacturers are mentioned in descriptive information or in metadata records. Mention of these products or manufacturers does not constitute an endorsement by NOAA or DOC.

The quality and completeness of both the metadata, data and information products are the responsibility of the individual contributor, and not NOAA or DOC. Individual contributors are identified in metadata records.



**Focus Areas** GIS Tools and Assessments Socioeconomic Information for Coastal Managers Planning, Facilitation, & Training



Web Site Owner: National Ocean Service National Oceanic and Atmospheric Administration U.S. Department of Commerce Page revised February 16, 2012 Extras The Faces Behind the Work

#### **Link Information**

Privacy Policy Disclaimer Information Quality Freedom of Information Act User Survey **Contact Us** 

# NOAA Historical Shoreline Survey Viewer

NATIONAL OCEANIC AND ATMOSPHERIC ADMINISTRATION

## What is a Shoreline Survey?

HOME FOCUS AREAS FACES

Shoreline surveys (also called coastal surveys, T-Sheets or TP-Sheets, and shoreline manuscripts) refer to topographic sheets compiled from maps derived in the field with a plane table, in the office from aerial photos, or a combination of the two methods. These shoreline surveys are the authoritative definition of the U.S. high-water line and may also include details such as roads, prominent buildings, and other features along the coast. The surveys were used as base maps to construct nautical charts primarily used for navigation.



special projects

View NOAA Historical Shoreline Surveys in Google Earth

## **The NOAA Historical Shoreline Survey Viewer**

The NOAA Historical Shoreline Survey Viewer provides access to a large number of historical shoreline surveys conducted by NOAA and its predecessor organizations. About 7,800 surveys—the earliest dating back to 1841 are available for viewing in Google Earth. In addition to overlaying a scanned image of the survey in Google Earth, the Viewer provides links to download: the original scan and metadata, the resulting extracted vector shoreline, and a descriptive report compiled by the survey team.

Note, many of the scanned surveys have large file sizes, which have been reduced to more manageable preview sizes for Google Earth. Also, some slight georeferencing issues may be noticed in the older shoreline surveys when viewed with the Google Earth imagery. If you have any questions about individual scans feel free to contact special.projects@noaa.gov.



Survey from 1885 for Dana Point, CA

## Using the Shoreline Survey Google Earth Tool

A time slider is available in the upper-left corner. To see a specific time period, slide the handles to define the range of surveys shown in the Viewer.

Click on the outline of a survey to view survey information and to access the preview overlay and source downloads.

Click on the **Preview** link to view the preview version of the scan overlaid within Google Earth.

The **Original Scan** and **World File** go together. The World File provides location information for GIS applications, while the Original Scan provides the scan in its original format and original resolution. (examples: scan, world file).

**Survey Scan Metadata** provides background information on how the scan was completed (example: metadata).

The purpose of the surveys was to create an accurate shoreline. Thus, the **Shoreline Extract** and **Extract Metadata** provide downloads of the vectors extracted from the scans, along with associated metadata. (example: vectors, metadata).

The Descriptive Report provides detailed information from the surveyors (example: T-4371).

The transparency of the overlaid scan can be changed by selecting the scan in the Places panel and adjusting the opacity slider. This allows the most current Google Earth imagery to be visible with the shoreline survey.

Your computer video card's specific capabilities will determine how well Google Earth overlays the preview images. If the Max Texture Size reported in the About Google Earth dialog box (available under the Help menu) is less than 8000 x 8000, you may experience incomplete image overlays. We are working to resolve this issue to ensure all users can view the full image overlays.

## **GIS File of the NOAA Historical Shoreline Survey Footprints**

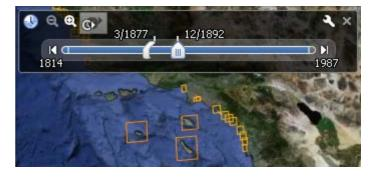
A GIS shapefile is available of the footprints for the georeferenced scans used in the Google Earth file. The GIS file contains full URLs to the georeferenced images, world files, descriptive reports, and metadata. Historical Shoreline Survey Footprints

## The Complete T- and TP-sheet Shoreline Survey Scan Archive

The complete archive, which contains 16,200 scans, is available through the Non-georeferenced NOAA Shoreline Survey Scans link listed below. The archive lists the original source scans and includes index map catalogs. Of the 16,200 scans, 7,800 were georeferenced and made available through the Google Earth tool. There are no plans to georeference the remaining 8,400 scans. Non-georeferenced NOAA Shoreline Survey Scans

## **Shoreline Survey Online References**

The NOAA Shoreline Website has detailed information about the various shoreline products NOAA offers: http://shoreline.noaa.gov







Many more surveys have been created than are scanned and available through this tool. For more information about the shoreline surveys, see <a href="http://beta.ngs.noaa.gov/shoreline\_raster">http://beta.ngs.noaa.gov/shoreline\_raster</a>

FGDC metadata record for the scanned shoreline surveys: http://www.ncddc.noaa.gov/approved\_recs/nos\_de/ngs/ngs/t\_sheet.html



#### **Focus Areas**

GIS Tools and Assessments Socioeconomic Information for Coastal Managers Planning, Facilitation, & Training



Web Site Owner: National Ocean Service National Oceanic and Atmospheric Administration U.S. Department of Commerce Page revised July 15, 2013 Extras The Faces Behind the Work

#### **Link Information**

Privacy Policy Disclaimer Information Quality Freedom of Information Act User Survey



# special project Facilitation Services

Organized within the National Ocean Service (NOS), the Special Projects division provides the NOS Assistant Administrator a technical staff resource to advance NOS Headquarters-level strategic priorities by coordinating across multiple Program Offices and developing innovative tools, products, and services. Special Projects works with NOS partners to design and facilitate multi-stakeholder collaborative processes including workshops and staff retreats, and to provide facilitation training.

What is Facilitation? Facilitation is the process of guiding groups through a collaborative process towards specific goals or outcomes.

What Does a Facilitator Do? A facilitator is a "content-neutral" professional who designs collaborative processes for effective meetings. This includes helping the meeting leader plan a detailed agenda prior to the meeting. During the meeting, a facilitator ensures that **meeting objectives are met and that all voices are heard.** 

#### Special Projects' Facilitation Services Include:

- Assisting with the identification of the purpose, scope, and deliverables of the meeting by working with a small planning team prior to the event.
- Guiding the group through processes designed to help them listen to each other and create shared solutions.
- Taking notes of main points on a flip chart during the meeting, and typing them up afterwards.
- Collaborating with you to develop a meeting summary report.
- Evaluating meeting success.

#### Special Projects' Facilitation Services Do NOT Include:

- Arranging meeting locations or participant travel.
- Purchasing meals, snacks, or coffee.
- Taking comprehensive, word-by-word meeting minutes.

#### Your Role as Meeting Leader:

- Identification of participants and preparation of background materials.
- Arrangement of and payment for all logistics (e.g. meeting location, food, and drinks).
- Meet regularly with Special Projects staff to develop the meeting agenda and objectives.
- Production of final report.

## For More Information or to Request Facilitation Support, Contact Us:

If you are interested in obtaining facilitation services from Special Projects, contact: <u>Alison.Hammer@noaa.gov</u> Depending on the size and complexity of your meeting, 2-3 months may be needed to plan a successful meeting. Please contact us as early as possible to ensure that we can give you the best support.

special projects.nos.noaa.gov



NOAA





#### Alison Hammer Weingast

Chief, Coastal Resources Assessment Branch alison.hammer@noaa.gov 301-713-3000 x110

GIS and Web Mapping Services 

Coastal and Socioeconomic Assessments

Planning, Facilitation and Training