

Welcome to The Planning Exchange



TRANSPORTATION PLANNING INFORMATION EXCHANGE



MPO COORDINATION NOTICE OF PROPOSED RULEMAKING

External Webinar for Transportation Stakeholders July 15, 2016





Today's Presenters

- Barbara McCann (OST)
- Sherry Riklin (FTA)
- Harlan Miller (FHWA)





Joint Planning Final Rule

"FHWA and FTA intend to initiate a rulemaking that will propose methods for improving MPO coordination in the transportation planning process, which recognizes the critical role that MPOs play in ensuring the economic well-being of a region and in identifying efficient improvements that serve its mobility needs...."

Preamble Page 34070





MPO Coordination NPRM



- Purpose
- Proposed Changes
- Impacts
- Benefits
- Comments to Docket
- Implementation Schedule
- Examples





MPO Coordination NPRM

- Docket No. FHWA-2016-0016
- FHWA RIN 2125-AF68
- FTA RIN 2132-AB28
- Published June 27, 2016



Docket closes August 26, 2016







MPO Coordination NRPM Purpose

To improve the transportation planning process

- Strengthen coordination of MPOs and States
- Promote use of regional approaches to planning and decisionmaking
- Emphasize importance of regional perspective





MPO Coordination NRPM Purpose

To improve the transportation planning process

- Ensure transportation investments reflect needs and priorities of entire region
- Recognize critical role of MPOs in providing for region's well-being
- Strengthen voice of MPOs in transportation planning process





Proposed Changes



Would align regulatory definition of MPA with statute



Retains provision that Governor and MPOs determine if planning area warrants multiple MPOs within a MPA



Would require unified planning products for MPAs



Would require States and MPOs to have a current planning agreement that includes a dispute resolution process



Would require States and MPOs to coordinate on information or analyses within MPA





Proposed Definition of Metropolitan Planning Area



Would require MPA to include entire urbanized area and contiguous area expected to become urbanized within a 20-year forecast period

- Better align regulation with statutory definition
- Ensure that planning activities consider the entire region of urbanized area consistently
- Would recognize MPA is dynamic

450.104 Definitions 450.312 Metropolitan planning area boundaries



MPA Size and Complexity Exception



Governor(s) and MPOs determine if size and complexity of planning area warrants multiple MPOs within a MPA



Where not warranted, would require MPOs in MPA to either

- adjust boundaries to eliminate overlap
- merge following re-designation procedures



450.310 MPO Designation and Re-designation





Unified Planning Products

Would require multiple MPOs in MPA to jointly develop unified planning products for the entire MPA

One metropolitan transportation plan

One transportation improvement program (TIP)

Jointly establish performance targets for the MPA

Requirement would also apply to UZAs that cross State lines

450.306 Scope of the metropolitan transportation planning process 450.324 Development and content of the metropolitan transportation plan 450.326 Development and content of the TIP





Dispute Resolution and Information Coordination

Would require
State and MPO
planning
agreements to
include

- Dispute resolution process
- Coordination on any information or analyses on areas within the MPA

450.314 Metropolitan Planning Agreements



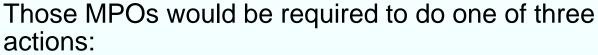


Anticipated Impact of NPRM



Anticipated to affect approximately 142 MPOs

- out of 409 total MPOs
- designated in same planning area as another MPO.



- adjust their boundaries if applicable so that they are only MPO in planning area
- merge with adjacent MPOs
- Coordinate with other MPOs in planning area to jointly develop unified planning products



Benefits of Proposed Rule



More efficient, comprehensible and focused planning processes



Improved regional coordination



Achieve regional scale envisioned by performance management framework



Economies of scale





Seeking Comments

Should rule address how States and MPOs should determine MPA boundaries where two or more MPAs are contiguous or can be expected to be contiguous in near future?

- should rule provide that such MPAs must merge?
- should rule allow States and MPOs to tailor MPA boundaries and 20-year urbanization forecast to take into account proximity of other MPAs?



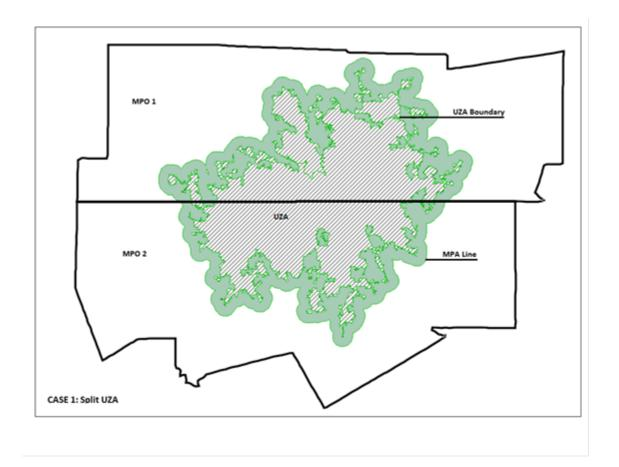


June 2016	USDOT Publishes NPRM on MPO Coordination
August 2016	• Docket Closes
FALL 2016	USDOT Publishes MPO Coordination Final Rule
2016-2018	MPOs and State review MPA boundaries and regulatory provisions
FALL 2018	MPOs comply with MPA boundary and MPO boundary agreement provisions
2020	• US Census
2022	US Bureau of the Census releases notice of Qualifying Urban Areas
180 days after US Census Bureau release	MPOs and State ensure that MPA boundaries comply with regulatory provisions





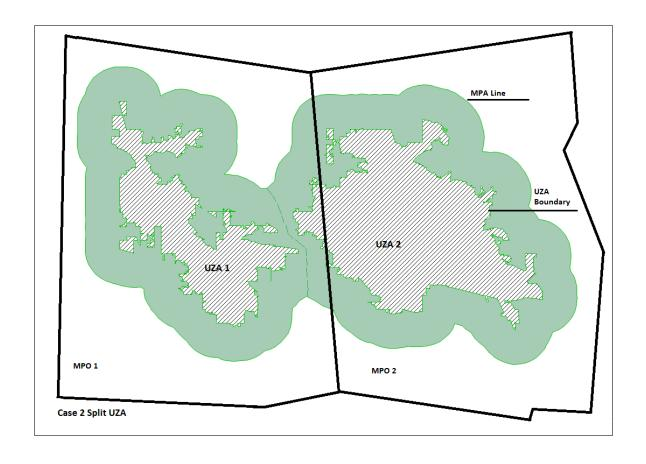
Example 1







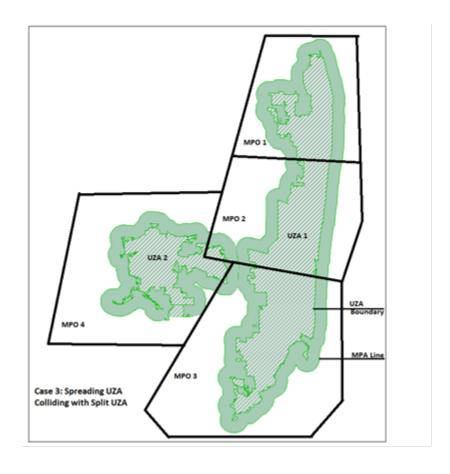
Example 2







Example 3







For more information

External Websites:

- FHWA/FTA Capacity Building Program http://www.planning.dot.gov/
- FHWA Transportation Performance Management http://www.fhwa.dot.gov/TPM/







Contact Information

Contact your FHWA Division Office or FTA Regional Office, or:

FHWA

Harlan Miller

FHWA, Office of Planning (202) 366-0847

harlan.miller@dot.gov

FTA

Sherry Riklin

FTA, Office of Planning & Environment (202) 366-5407

sherry.riklin@dot.gov

