# 4<sup>TH</sup> ANNUAL SOUTH DAKOTA TRIBAL TRANSPORTATION SAFETY SUMMIT, PICKSTOWN, SOUTH DAKOTA JANUARY 29–30, 2014

Revision 1



April 2014



# 4<sup>TH</sup> ANNUAL SOUTH DAKOTA TRIBAL TRANSPORTATION

# SAFETY SUMMIT, PICKSTOWN, SOUTH DAKOTA

# JANUARY 29-30, 2014

Topical Report RSI-2414 Revision 1

by

# RESPEC P.O. Box 725 Rapid City, South Dakota 57709

prepared for

Tribal Transportation Safety Summit Planning Committee

April2014

Cover Photograph: Summit Planning Committee

From Left to Right: Mr. Tom Croymans; Ms. Patricia Brown Bear; Mr. Louis Golus, Jr.; Ms. Casey Kills In Water; Mr. Wesley Hare, Jr.; Ms. Sharon Johnson; Ms. June Hansen; Mr. Terry Keller; and Mr. Mark Hoines. Not Pictured: Mr. Lee Axdahl, Ms. Leah Svendsen, Mr. Dennis Trusty, and Ms. Bonnie Neiss.

# TABLE OF CONTENTS

1.0	INTRODUCTION			
	1.1	SUMMIT OVERVIEW	1	
	1.2	SUMMIT GOALS AND RECOMMENDATIONS	2	
	1.3	SUMMIT TOPICS	2	
2.0	BES	BEST PRACTICES AND SUCCESS STORIES		
	2.1	CHEYENNE SIOUX RIVER TRIBE	4	
	2.2	CROW CREEK SIOUX TRIBE	5	
	2.3	FLANDREAU SANTEE SIOUX TRIBE	7	
	2.4	LOWER BRULE SIOUX TRIBE	7	
	2.5	OGLALA SIOUX TRIBE	7	
	2.6	ROSEBUD SIOUX TRIBE	8	
	2.7	SISSETON-WAHPETON OYATE	10	
	2.8	STANDING ROCK SIOUX TRIBE	11	
	2.9	YANKTON SIOUX TRIBE	12	
3.0	PRI	ESENTATIONS	14	
	1.5.	HONORING OF YANKTON SIOUX TRIBE CODE TALKERS	14	
		3.1.1 Remarks From Mr. Basil Heth	15	
		3.1.2 Remarks From Larry Zimmerman	16	
		3.1.3 Remarks From Don Daulin	16	
		3.1.4 Remarks From Mr. Dennis Rucker	18	
	3.2	TRANSIT SAFETY	18	
	3.3	TRIBAL TRANSPORTATION SAFETY PROGRAM	20	
	3.4	UPDATE ON TRIBAL CRASH REPORTING	21	
	3.5	WORK ZONE SAFETY AND MAINTENANCE PRACTICES	22	
	3.6	TRIBAL TOURISM	23	
	3.7	UPDATE COUNTY SIGNING PROJECTS	24	
	3.8	MOTOR CARRIER AND TRUCK TRAFFIC SAFETY	25	
	3.9	LUNCHEON REMARKS	26	
		3.9.1 Remarks From Congressional Delegation	27	
		3.9.2 FHWA Acting South Dakota Division Administrator	27	
		3.9.3 Secretary of Public Safety	28	
		3.9.4 Secretary of Transportation	28	
4.0	ME	ETING SUMMARY AND CONCLUSION	29	
5.0	REI	REFERENCES		

## TABLE OF CONTENTS (Continued)

APPENDIX A.	AGENDA	A-1
APPENDIX B.	SIGN-IN SHEETS	B-1
APPENDIX C.	PRESENTATIONS	C-1
APPENDIX D.	HANDOUTS	D-1
	REPRESENTATIVES FROM CONGRESSIONAL DELEGATION AND TRIBAL, FEDERAL, AND STATE LEADERS	E-1

### LIST OF FIGURES

#### FIGURE

#### PAGE

1-1	The Fort Randall Casino and Hotel Where the 4 <sup>th</sup> Annual Summit Was Held	1
1-2	Mr. Wesley Hare, Jr. Moderated the 4 <sup>th</sup> Annual Summit	3
2-1	Location of the Nine Indian Reservations in South Dakota	4
2-2	Mr. Zane Arpan Presented the Cheyenne River Sioux Tribe's Best Practices	5
2-3	Officer Scott Shields and Ms. Wanda Wells During the Crow Creek Sioux Tribe Presentation	6
2-4	Ms. Tonia Ecoffey Introduced Mr. Ron Williams	8
2-5	Mr. Sherman Wright and Ms. Lynda Douville Discussing the Rosebud Sioux Tribe's Transportation Projects	10
2-6	Mr. Cliff Eberhardt Presented on the Best Practices of the Sisseton-Wahpeton Oyate	11
2-7	Ms. Jacqueline Salway Speaks While Ms. Pauline McLaughlin Observes	12
2-8	Mr. Louis Golus, Jr. and Mr. Wesley Hare, Jr. Presented the Yankton Sioux Tribe's Best Practices and Successes	13
3-1	Honor Guard Featuring Yankton Sioux Tribe Veterans	14
3-2	Mr. Galen Drapeau, Jr. During the Wiping of the Tears Ceremony	15
3-3	Mr. Basil Heth Provides Remarks at the Honoring and Ceremony	16
3-4	Secretary Larry Zimmerman Provided Remarks During the Honoring and Ceremony	17
3-5	Mr. Don Daulin Provided Remarks During the Honoring and Ceremony	17
3-6	Mr. Dennis Rucker Provided Remarks During the Honoring and Ceremony	18
3-7	Ms. Jennifer Stewart Discussed Transit Safety	19
3-8	Mr. Tom Croymans and Mr. Bryan Bald Eagle During the Bureau of Indian Affairs' Presentation	21
3-9	Mr. Chuck Fergen Presented on Tribal Crash Reporting	22
3-10	Ms. Sharon Johnson Presented on Work Zone Safety	23
3-11	Mr. Sherwyn Zephier Presented on Tribal Tourism and Safety	24
3-12	Mr. Doug Kinniburgh Provided an Update on County Signing Projects	25
3-13	Ms. Anne Ferro Presented on Motor Carrier and Truck Traffic Safety	26
3-14	Ms. Vonnie Hare Introduced the Marty Indian School Poster Contest Winners	27
3-15	Ms. Virginia Tsu During the Luncheon	28

The 4<sup>th</sup> Annual South Dakota Tribal Transportation Safety Summit (Summit) was hosted by the Yankton Sioux Tribe on January 29–30, 2014, in Pickstown, South Dakota (Figure 1-1), and was an opportunity for Tribes, the state of South Dakota, and federal agencies to jointly address Tribal transportation safety, including fatalities and injuries on Tribal lands. The Summit supports the goal of Tribes to provide the safest transportation system possible for Tribal members and the traveling public. Participating in the Summit provides a way for Tribes to collaborate with each other, the state and federal agencies to improve transportation safety for their respective reservations. The 4<sup>th</sup> Annual Summit was a collaborative effort by representatives from the Bureau of Indian Affairs (BIA), Federal Highway Administration (FHWA), Northern Plains Tribal Technical Assistance Program (TTAP), South Dakota Department of Public Safety (DPS), South Dakota Department of Transportation (SDDOT), and Yankton Sioux Tribe (YST).

RSI-2330-14-001



Figure 1-1. The Fort Randall Casino and Hotel Where the 4<sup>th</sup> Annual Summit Was Held.

#### **1.1 SUMMIT OVERVIEW**

The purpose of the annual Summit is to allow Tribes and agencies to exchange information and ideas on transportation safety. The Summit organizers invited representatives from nine Tribes located throughout South Dakota to share ideas, resources, and concerns with each other and state and federal agencies. Together, Tribes and agencies identified opportunities for working together to reduce the severity and number of crashes on reservation roads. The goal of this collaboration was to improve safety, identify funding sources, enhance transportation networks, and provide maintenance for Tribal roads and transportation infrastructure.

#### **1.2 SUMMIT GOALS AND RECOMMENDATIONS**

Each year, goals and recommendations from the previous year's Summit are reviewed to measure progress. Goals and recommendations from the  $3^{rd}$  Annual (2012) Summit included the following:

- Provide a simulator, if feasible, to every Tribe who requests one
- Discuss the Rosebud Sioux Tribe's (RST) completed Safety Plan at the next Summit
- Continue to develop partnerships within each community and with the state and federal agencies or programs
- Consider making the annual Summit into a regional meeting with Tribes from other states
- Invite Emergency Management Services (EMS) personnel to provide Cardiopulmonary Resuscitation (CPR) training
- Increase the number of Tribes involved with the County Signing Program.

#### **1.3 SUMMIT TOPICS**

Building upon the recommendations from the 3<sup>rd</sup> Annual (2012) Summit, the agenda for the 4<sup>th</sup> Annual Summit was designed to increase awareness of specific Tribal transportation safety issues and to gain a better understanding of the needs of each South Dakota Tribe. Discussion topics for this year's Summit included the following:

- Transit Safety
- Tribal Transportation Program—Safety Program
- Update on Tribal Crash Reporting
- Work Zone Safety and Maintenance Practices
- Tribal Tourism and Safety
- Update on the Process for Tribal Involvement in County Signing Projects
- Motor Carrier and Truck Traffic Safety.

Opening remarks were provided by Chairman Robert Flying Hawk of the YST and Mr. David Earl said the opening prayer. Mr. Wesley Hare, Jr. moderated the Summit (Figure 1-2). The

agenda is provided in Appendix A, and a copy of the sign-in sheet and list of participants is provided in Appendix B.

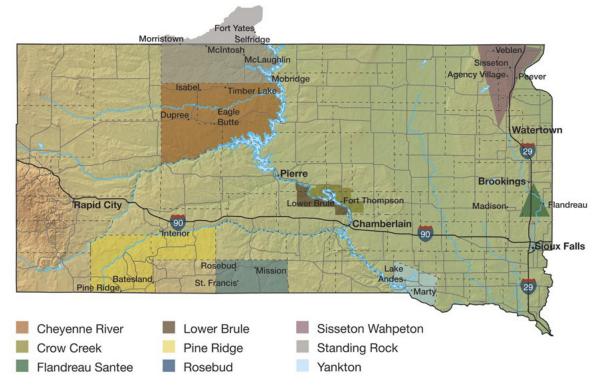
RSI-2330-14-002



**Figure 1-2.** Mr. Wesley Hare, Jr. Moderated the 4<sup>th</sup> Annual Summit.

Tribes attending the Summit were invited to speak on the knowledge gained, best practices, and success stories from traffic safety improvements. This chapter outlines each Tribe's discussion in regard to using resources, implementing improvements, and experiencing obstacles. Figure 2-1 illustrates the location of each American Indian reservation in South Dakota.

RSI-2330-14-003



**Figure 2-1.** Location of the Nine Indian Reservations in South Dakota [South Dakota Department of Tribal Relations, 2011].

#### 2.1 CHEYENNE SIOUX RIVER TRIBE

Mr. Zane Arpan, Department of Transportation Director for the Cheyenne River Sioux Tribe (CRST), discussed their current efforts (Figure 2-2). The CRST has spent approximately \$44 million on road improvements within the reservation since 2006. Recent transportation projects include the following:



- Widening Main Street in Eagle Butte, South Dakota, to a four-lane highway because of heavy traffic congestion off Highway 212.
- Paving and grading gravel roads (\$12 million project) surrounding the town of Eagle Butte, including Airport Road, Badger Park Road, and China Town Road.
- Building pedestrian pathways from the hospital to Highway 212 to provide safe access through town.

All of the projects involved coordination between other CRST departments and cooperation with the CRST Housing Authority. The CRST began operating a transit system that provides transportation across the reservation. Although the new system is in the early phases of operation, the CRST is hopeful that it can be continued successfully. The CRST plans to perform future work that will include resurfacing Main Street, widening Willow Street by the track and football fields, and building a new hospital and 120 adjacent homes.

RSI-2330-14-004



Figure 2-2. Mr. Zane Arpan Presented the Cheyenne River Sioux Tribe's Best Practices.

#### 2.2 CROW CREEK SIOUX TRIBE

Law Enforcement Officer Scott Shields and Ms. Wanda Wells, Tribal Historic Preservation Officer (THPO), spoke about the following collaborating efforts of the Crow Creek Sioux Tribe (CCST) (Figure 2-3):

• BIA Route 4: repairing and repaving work as well as repairing bridges



• BIA Route 10: drainage and culvert issues from stormwater buildup and loss of vehicles. Officer Shields stated that the vehicle loss is a preventable loss and warned everyone to pay attention to the culverts

- Highway 34: repaving between Fort Thompson and the BIA School
- Highway 47: installing street lights.

Another success in 2013 included signing a 5-year agreement with the state of South Dakota for assistance from the South Dakota Highway Patrol (SDHP). With high volumes of attendance and traffic anticipated for the 150<sup>th</sup> annual powwow celebration, the CCST Tribal Chairman requested assistance from troopers under the new agreement. The Highway Patrol were sworn in as Tribal police and aided Tribes through the entire week and a half of the powwow. With the assistance of the SDHP as additional law enforcement, zero crashes/fatalities and one driving under the influence (DUI) arrest were reported. The presence of Highway Patrol during the celebration also helped everyone feel safer. The experience was a shared success between the Tribe and the state. Officer Shields would like to encourage other Tribes to collaborate with the state to promote and ensure safety. A video of the SDHP was presented during the Summit.

Ms. Wells discussed the lack of developed roads on their reservation from the density of cultural resources. Long-range development planning in areas with cultural resources is difficult because the State Historic Preservation Office must approve the development plan. Based on these needed road improvements, the CCST is developing a long-range transportation plan. Ms. Wells encouraged everyone in attendance to work with their THPO. The THPOs are knowledgeable on the locations of grave sites and cultural resources on reservations. Ms. Wells also commented that safety concerns with DUIs need to include the use of drugs such as methamphetamine (meth).

RSI-2330-14-005



Figure 2-3. Officer Scott Shields and Ms. Wanda Wells During the Crow Creek Sioux Tribe Presentation.

#### 2.3 FLANDREAU SANTEE SIOUX TRIBE

A representative from the Flandreau Santee Sioux Tribe (FSST) was unable to attend.

#### 2.4 LOWER BRULE SIOUX TRIBE

A representative from the Lower Brule Sioux Tribe (LBST) was unable to attend.

#### 2.5 OGLALA SIOUX TRIBE

Ms. Tonia Ecoffey, Oglala Sioux Tribe (OST) DOT Office, introduced Mr. Ron Williams, the transportation engineer with Kadrmas Lee & Jackson (KLJ), to discuss various OST projects on the Pine Ridge Reservation (Figure 2-4). These projects include the following:

• BIA Route 2: BIA Route 2 is a widely used gravel road that accesses the Southern Unit of the Badlands National Park. Two miles of road surrounding the

Visitor Center have been paved and rumble strips have been installed.

- Oglala-Loneman and SuAnne Big Crow Trail Lighting: are highly used pedestrian trails in need of lighting. Construction was accomplished through cooperation between South Dakota Department of Transportation (SDDOT) and the OST.
- Wakpamni Housing Chip Seal: the road leading into the Wakpamni Housing area was regraded and chip sealed. The drainage for this area was also improved to mitigate safety issues for residents.
- BIA Route 25: BIA Route 25 was a steep-shouldered and winding road. Almost \$1 million was put into culvert materials and rebuilding the gravel road. The OST may pave this road in the future.
- OST DOT Office Building: Construction on a new office building for the OST DOT program began in the fall of 2013.



INDIAN RE



The successes for the OST this past year include the following:

- Tribal Transportation Program (TTP) Safety Funds Grant: OST received two grants for safety plan development (\$12,500) and an engineering project (\$109,500). Striping painted along BIA Route 27 and the Wounded Knee Visitor Center will receive safety upgrades.
- TIGER V Grant-OST won a highly competitive grant and was awarded \$8.7 million for the BIA Route 2 project.

RSI-2330-14-006



Figure 2-4. Ms. Tonia Ecoffey Introduced Mr. Ron Williams.

#### 2.6 ROSEBUD SIOUX TRIBE

The Rosebud Sioux Tribe's (RST) Best Practices and Success stories were presented by Mr. Wayne Boyd, Acting Director of the FHWA Program; Ms. Lynda Douville, Planner; Mr. Richard Whipple, Road Construction Inspector; and Mr. Sherman Wright, Senior Planner (Figure 2-8). Mr. Richard Bracha of the RST Tribal Motor Vehicle Injury Prevention Program (TMVIPP) also presented the goal and strategies of the TMVIPP.



Mr. Boyd shared his experience and learning process in coordinating transportation planning. Originally, the Tribes worked with the BIA following specific instructions; today, the RST's transportation program works directly with the FHWA and has more responsibility in project planning. The RST transportation program coordinates with various Tribal departments, counties, law enforcement, and the state. Before-and-after posters of the RST transportation projects were on display during the presentation. Mr. Wright provided the following summaries for each project:

- Rosebud Old Town II and IV: The Rosebud Old Town was a four-phase project that included surfacing, curb and gutter work, grading and drainage, and adding sidewalks throughout the community. An important safety component to this project was providing safe access into the community for emergency responders.
- Swift Bear Housing Street: The Swift Bear Housing community is currently divided into upper and lower sections and filled with large pot holes throughout. The transportation program repaired 2.1 miles of road within the community. This project was one of the first projects that the RST worked on directly with the FHWA and was a good learning experience.
- White River Health Care Center (nursing home): The RST constructed a new asphalt parking lot with striping, sidewalks, and signage. This project was funded with remaining funds from the Swift Bear Housing Project.
- South Dakota Highway 63: The RST partnered on four grants on this project and lowered the overall cost to the Tribe. The highway is a County Road that serves three school districts. Traffic signs did not exist and at least one motorcyclist was injured and one fatality occurred along Highway 63. The RST constructed 6.02 miles of asphalt surfacing, rumble strips, and the highway pavement striping.
- Two Strike Bridge: The Two Strike Bridge will require approximately \$9 million to fix. The bridge was built in 1965 and poses a safety concern for school buses who frequently use it. If the bridge were closed, the buses would have to travel an additional 30 miles one way to their destinations. Ms. Douville stated that their program has applied for funding through the FHWA and are now awaiting approval for the bridge design.

The RST TMVIPP, as presented by Mr. Bracha, works to increase the use of seat belts and child safety seats and reduce DUIs. To accomplish these goals, the TMVIPP uses the following strategies:

- Public announcements through local media (radio and television stations)
- Posters throughout the community
- Planned activities with the schools, such as impaired vision goggles and speakers
- Child Safety Seat Fitting Station that offers free verification on the correct use of child safety seats
- Hosting a National Child Passenger Safety Certification Training
- Collected data and statistics to show progress and areas of need.



**Figure 2-5.** Mr. Sherman Wright and Ms. Lynda Douville Discussing the Rosebud Sioux Tribe's Transportation Projects.

#### 2.7 SISSETON-WAHPETON OYATE

Mr. Cliff Eberhardt, Sisseton-Wahpeton Oyate (SWO) Transportation Program Coordinator (Figure 2-6), discussed the Tribe's vision and goals for their Tribal Safety Plan funded by a \$12,500 grant. The Safety Plan is currently in the first stage of the process and focused on the four "E's of Safety" (Engineering, Enforcement, Education, and Emergency Response) while trying to think outside the "Tribal box." The program's core is focused on safety.



Other projects completed by the SWO Transportation Program include the following:

- Striping approximately 40 miles across the entire reservation.
- Convert BIA Route 7 to three lanes and now has crosswalks and sidewalks on both sides of the road.
- Inventoried the signage on BIA Routes 2, 3, and 5, and the existing signage across the reservation. Existing signs are put into global positioning system (GPS) and categorized to determine if they need to be replaced or updated.
- Standardizing speed limits have been throughout housing communities.

- Completing a preliminary design of walking paths and sidewalks to connect the communities to the Agency Village, school, colleges, and the Tribal Administration building.
- Presenting the housing communities project to the SDDOT Transportation Alternatives Program for funding in February 2014.

RSI-2330-14-008



**Figure 2-6.** Mr. Cliff Eberhardt Presented on the Best Practices of the Sisseton-Wahpeton Oyate.

#### 2.8 STANDING ROCK SIOUX TRIBE

Ms. Pauline McLaughlin, Transportation Planning and Development Director, presented information on the following projects/grants (Figure 2-7):

• Bear Soldier South Community and McLaughlin School: A grant project from the Transportation Alternatives Program, SDDOT, and the Standing Rock Sioux Tribe (SRST). This project will install lighting along the pedestrian walking path.



- Highway 24 into Fort Yates, North Dakota: This four-phase project includes developing turning lanes for the SRST school and causeway, installing lights along the walking paths, and providing alternate exit routes from Fort Yates Community. The project is currently in Phase 3.
- Transportation Safety Plan: The SRST was awarded \$8,000 for developing a Transportation Safety Plan.

Ms. Jacqueline Salway, National Environmental Policy Act (NEPA) Program Coordinator, discussed her work on integrating Geographic Information System (GIS) and GPS into the Tribe's NEPA and Transportation Planning Programs. Building NEPA capabilities can open up more funding opportunities for Tribes and all agencies are held accountable to NEPA. The SRST's NEPA program is incorporating Native American Graves Protection and Repatriation Act (NAGPRA) and performing an inventory of native and medicinal plant along highways. Overall, the Tribe is integrating technology to document existing needs for future funding opportunities. One of the Tribe's strengths is the ability to incorporate and use technology, especially mapping. The successes/best practices of the SRST's NEPA program include the following:

- Using the "Carol M. White Physical Education Program" for digging trenches and involving other Tribal departments.
- Updating the SRST airport for review by the Federal Aviation Administration (FAA) in the fall of 2014.



RSI-2330-14-009

Figure 2-7. Ms. Jacqueline Salway Speaks While Ms. Pauline McLaughlin Observes.

#### 2.9 YANKTON SIOUX TRIBE

Mr. Louis Golus Jr., Roads Maintenance Supervisor, and Mr. Wesley Hare, Jr., Transportation Planning, discussed the Transportation Planning and Accident Prevention Program, as follows (Figure 2-8):



- A turn lane was added at the intersection of BIA Route 29 and Highway 46. The YST determined the curve to be potentially dangerous and requested the state to review this area of the road. The state found the intersection to be unsafe and worked with the Tribe on reconstructing a turn lane along this curve. The Tribe's Road Maintenance Department worked diligently to properly barricade and sign the work zone during construction.
- Approximately 1 mile of the Lake Andes Walkway bridge was repaired.
- The state recently approved funding for the Tribe to build pedestrian walkways; the state is funding 80 percent and the Tribe will fund the remaining 20 percent.

As part of networking, the Tribe worked with the late Mr. Matt SeeWalker of the Northern Plains TTAP. Mr. SeeWalker provided Commercial Driver's License (CDL) training and donated delineators for the Tribe's roads. In 2012, the YST Transportation Planning presented their goal to design a Safety Program. This was accomplished, and next year's goal is to hire a Safety Director to run the program. Outreach to Marty Indian School has continued by sponsoring a safety poster contest during the school's red ribbon week. The safety program continues to work on keeping the roads safe and passable.

RSI-2330-14-010



**Figure 2-8.** Mr. Louis Golus, Jr. and Mr. Wesley Hare, Jr. Presented the Yankton Sioux Tribe's Best Practices and Successes.

State, federal, and nonprofit agencies and organizations presented information and resources available to Tribes based on recommendations from the 3<sup>rd</sup> Annual (2012) Summit. Copies of the presentation and handouts are included in Appendix C and Appendix D respectively. In addition to honoring the YST Code Talkers, this chapter describes the presentations by the Federal Transit Administration (FTA), BIA, DPS, FHWA, YST, SDDOT, and Federal Motor Carrier Safety Administration (FMCSA). It also includes luncheon remarks from Congressional Delegation, FHWA Acting South Dakota Division Administrator, Secretary of Public Safety, and Secretary of Transportation.

RSI-2330-14-011



Figure 3-1. Honor Guard Featuring Yankton Sioux Tribe Veterans.

#### **1.5. HONORING OF YANKTON SIOUX TRIBE CODE TALKERS**

Mr. Hare welcomed and thanked anyone who attended for honoring the YST code talkers and the Wiping of the Tears Ceremony. Three drum groups participated during the event and ceremony. The purpose of the Wiping of the Tears Ceremony is to help war veterans return to their lives and move on from the memories of battle. Mr. Elmo Eddie is the last surviving World War II veteran on the Yankton Reservation and was being honored. In addition to Mr. Eddie, two deceased YST code talkers, Mr. Rufus Ross and Mr. Daniel Ross, were also honored. All veterans at the Summit were invited to participate in the ceremony. The drum groups played a grand entry song, the flag song, and then a veteran victory song. The songs were followed by a prayer by Mr. Louie Moves Camp. Chairman Flying Hawk shared a few words of encouragement before the start of the ceremony. The families of Rufus and Daniel Ross were asked to come forward, and Mr. Hare introduced Mr. Galen Drapeau, Jr. to perform the Wiping of the Tears Ceremony (Figure 3-2). Mr. Drapeau said a welcome, recognized the seven council fires, and thanked Mr. Hare for asking him to perform the ceremony. The four directions were honored and the tears of the veterans were wiped away, and the medals were presented to the families.

Mr. Hare introduced special guests Mr. Basil Heth, YST Veteran; Mr. Larry Zimmerman, South Dakota Secretary of Veteran Affairs; Mr. Tom Hoffner, Veterans of Foreign Wars (VFW) Commander; Mr. Don Daulin, State Senior Vice VFW Commander; and Mr. Dennis Rucker to provide remarks during the ceremony. Their remarks are in the following subsections.



RSI-2330-14-012

Figure 3-2. Mr. Galen Drapeau, Jr. During the Wiping of the Tears Ceremony.

#### 3.1.1 Remarks From Mr. Basil Heth

Mr. Heth was one of the Tribal members who went to Washington, DC to receive the Medal of Honor for the deceased code talkers, Mr. Rufus and Mr. Daniel Ross. Mr. Heth asked the families of Rufus and Daniel Ross to attend this ceremony and accept the medals on the behalf of their ancestors. Mr. Heth told how Rufus and Daniel were brothers who went to war together, and that they were two of 166 men from the YST. He explained that this honoring starts with the native language. When the United States called on the nation for soldiers during the World War, the native people went and freely gave their language. The United States used other codes but they were always broken by the enemy. In the words of the speakers from Washington, DC, the words spoken by the native people were never broken, and many lives were saved. Mr. Heth talked about watching Mr. Eddie receive his Medal of Honor at the Capitol on behalf of the YST. In a separate ceremony, Mr. Heth signed for the silver medals for individuals designated by the Tribe. Mr. Heth reminisced about the camaraderie between fellow veterans and how that connection is unforgettable (Figure 3-3).

RSI-2330-14-013



Figure 3-3. Mr. Basil Heth Provides Remarks at the Honoring and Ceremony.

#### 3.1.2 Remarks From Larry Zimmerman

Secretary. Zimmerman shared a few words in celebration of the YST code talkers who were a part of WWI and WWII. He said it is exciting to be among heroes and wished everyone well. He thanked the YST for inviting him to the ceremony and thanked the veterans for their service (Figure 3-4).

#### 3.1.3 Remarks From Don Daulin

Mr. Daulin stated that the VFW representatives were honored to attend this event and ceremony for the code talkers who served in WWII and the memories of those who served in WWI (Figure 3-5). The first record available on the use of Native American code talkers is from October 17, 1918. The Native American code talkers fundamentally helped to win WWII. Their contribution to the military was a secret to the general public for more than 50 years. Until Public Law 110-20 was passed, Native American code talkers would not be recognized. In a ceremony at the United States Capitol, the Medal of Honor was presented to the YST and now at this Summit, we celebrated the lives and contribution of the YST code talkers.



**Figure 3-4.** Secretary Larry Zimmerman Provided Remarks During the Honoring and Ceremony.

RSI-2330-14-015



**Figure 3-5.** Mr. Don Daulin Provided Remarks During the Honoring and Ceremony.

#### 3.1.4 Remarks From Mr. Dennis Rucker

Mr. Dennis Rucker, Veteran and VFW Commander, described his journey in searching for code talkers from his Tribe (Figure 3-6). In 2003, Mr. Rucker received a call from a United States General asking if there were any code talkers from the YST. After 8 years of searching for this information, Mr. Rucker found only six members, although he believes that there were probably others who are deceased. Mr. Rucker is determined to continue researching and stated, "it is a privilege and honor to work for the veterans." Both his mother and father were native speakers at the time when the government restricted the use of the native language. Fortunately, our people were able to hold on to the language and help the United States defeat their enemies.

#### RSI-2330-14-016



Figure 3-6. Mr. Dennis Rucker Provided Remarks During the Honoring and Ceremony.

#### **3.2 TRANSIT SAFETY**

Ms. Jennifer Stewart, State and Tribal Administrator for the FTA, discussed transit safety and the FTA program (Figure 3-7). Since implementing the Moving Ahead for Progress in the twenty-first century (MAP-21) in July 2012, safety procedures have been integrated throughout the FTA's programs. The Bus Program is a volunteer run system, which works in collaboration with industry partners. The program has been expanded to include more areas (such as large urban bus transit systems) in addition to more rural areas. The program's website (*http://bussafety.fta.dot.gov*) enables individual programs to review their transit systems with a self-assessment tool. A voluntary on-site review by the FTA can be requested for individual programs who have safety concerns. Because the FTA is limited by its budget, they take advantage of opportunities to present at events such as this Summit to spread information about their programs.

MAP-21 includes Section 5329–Public Transportation Safety Program, which creates a national safety program. The following four components are included:

- National Safety Plan
- Transit Agency Safety Plan
- Safety Certification
- Rail Systems.

The specific requirements of a Transit Agency Safety Plan is being finalized. The program is funded with FTA dollars and will demonstrate compliance with the National Safety Plan and implement scalable and flexible Safety Management Systems (SMS). SMS is used for tracking performance and identifying risks. A significant amount of information and resources are available at their website (*http://bussafety.fta.dot.gov*) and FTA is always willing to help.

RSI-2330-14-017



Figure 3-7. Ms. Jennifer Stewart Discussed Transit Safety.

#### 3.3 TRIBAL TRANSPORTATION SAFETY PROGRAM

Mr. Tom Croymans, BIA Road Engineer, outlined the mission, vision, goal, background, and emphasis areas of the Strategic Highway Safety Plan for Indian Lands (Figure 3-8). The plan began in 2011 and aims to implement effective transportation safety programs to save lives while respecting Native American cultural and tradition by fostering communication, coordination, collaboration, and cooperation. In the Safe, Accountable, Flexible, Efficient Transportation Equity Act: A Legacy for Users (SAFETEA-LU), a coordination committee was formed to oversee implementation of the Strategic Highway Safety Plan. The implementation of this plan focused on developing Tribal-specific safety plans and aided in identifying issues in Indian Country. Data collection and analyses is a critical component in developing safety plans and showing needs and positive/negative effects. Out of \$450 million, 2 percent was set aside and made available each year for Tribal Transportation Safety Management systems/programs. Any Tribe can apply for funding for the safety program; once a plan is in place, they can begin to implement their programs. The areas of emphasis for Strategic Highway Safety Plan for Indian lands include the following:

- Decision-making process
- Data collection
- Run-off-the-road crashes (striping projects)
- Occupant protection/child restraint
- Alcohol/drug-impaired driving
- Other driver behavior and awareness.

Mr. Croymans stated that although he did not have the most current data, he shared the following statistics relating to Indian Country:

- The percent of fatal crashes on reservations that involved a single vehicle was almost 26 percent higher than represented nationally.
- In 2002, 83 percent of the fatally injured occupants on Indian reservations were not restrained at the time of the crash, as compared to 62 percent nationally.
- In 2002, approximately 57 percent of fatal crashes were alcohol-related on Indian reservations, as compared to 41 percent nationally.
- From 1975 to 2002, 63 percent of the fatalities in crashes on reservations were under 35 years old compared to 57 percent of the nation's crash fatalities.

Mr. Bryan Bald Eagle of the Great Plains Regional BIA Office expanded on the eligibility of funds and application requirements to receive the safety funds. Mr. Bald Eagle emphasized the importance of data collection and how sharing data is beneficial to both the state and the

Tribes. Those eligible for funds include Indian entities recognized and eligible to receive services from the BIA, and projects are awarded under the following four categories:

- Safety Planning Activities
- Engineering Improvements
- Enforcement and Emergency Services
- Education Programs.

RSI-2330-14-018



**Figure 3-8.** Mr. Tom Croymans and Mr. Bryan Bald Eagle During the Bureau of Indian Affairs' Presentation.

#### 3.4 UPDATE ON TRIBAL CRASH REPORTING

Mr. Chuck Fergen of the South Dakota DPS provided an update on Tribal Crash Reporting (Figure 3-9). Collecting and reporting crash data can be essential in qualifying for federal funds. Mr. Fergen's presentation displayed several statewide maps with information on crashes across South Dakota. All data shown on the maps are preliminary because information is gathered from a live database. A fatality can be logged within 30 days of each crash. Mr. Fergen noted that crashes happen everywhere, not just heavily populated areas. Overall, everyone is working in the right direction and the percentages of fatalities and crashes have shown a reduction, but there is always room to improve. The SD DPS office has worked with the OST DPS to update their Traffic and Criminal Software (TraCS) reporting system. The SD DPS pays the licensing fee for this tool, and it is provided free to any agency that wishes to use it. Currently, the SD DPS collects 65 percent of its data electronically via TraCS.



Figure 3-9. Mr. Chuck Fergen Presented on Tribal Crash Reporting.

#### 3.5 WORK ZONE SAFETY AND MAINTENANCE PRACTICES

Ms. Sharon Johnson, FHWA Engineer, presented information from the Manual on Uniform Traffic Control Devices (MUTCD), specifically Part 6 Temporary Traffic Control (Figure 3-10). The manual can be found online (*http://mutcd.fhwa.dot.gov*). The manual was developed to provide uniformity in maintenance practices to improve safety in work zones. It is a minimum guidance document and not a strict regulatory document. The latest version of the manual is from 2009, and all amendments can be found on the website. Traffic control is required by federal law and provides safety for bicyclist, pedestrians, and all other modes of transportation. If workers feel safe in work zones by using proper signage, they can perform their work more quickly. All modes of transportation must be considered in the work zone; for example, if a sidewalk is blocked, a pedestrian detour must be provided. Components to be considered for a work zone include an advance warning area, a transition area, activity area, and a termination area. A good way to test the work zone when it has been put together is to have someone else drive it and ensure they follow the intended route.

The manual provides information on mounting signs (specific to rural versus urban areas), the different types of barricades, and the categories of work duration for the work zone. Traffic control devices must be maintained and checked daily while in use. Tribes should ensure that crashworthy devices meet the manuals criteria established in National Cooperative Highway Research Program (NCHRP) Report 350. Flaggers need to be alert, knowledgeable, and certified. As a contractor or employer, flaggers are the public's first contact; therefore, they need to be knowledgeable and competent. While in the work zone high-visibility apparel is

required and should have American National Standards Institute (ANSI) labels. The top ten list for work zone safety includes the following:

- Obey the MUTCD-it applies to all roadways
- Use crashworthy traffic control devices
- Americans with Disabilities Act (ADA) applies in work zones also
- Ensure the clear zone is free from obstruction
- Do not allow personal vehicles to be parked where the traveling public has access
- Follow agency-approved traffic control plans
- Document your traffic control set-up and maintain it once it is active
- Be sure to secure the work zone when you leave
- Perform night reviews to ensure that signs are visible and devices and markings provide positive guidance
- Be seen! Make sure you are visible to traffic, work vehicles, and construction equipment.

RSI-2330-14-020



Figure 3-10. Ms. Sharon Johnson Presented on Work Zone Safety.

#### 3.6 TRIBAL TOURISM

Mr. Hare introduced Mr. Sherwyn Zephier, the YST Tourism Director, to discuss tribal tourism and safety. Mr. Hare states that Tribal Tourism is a fairly new concept that many Tribes are working to promote (Figure 3-11). Mr. Zephier began working in Tribal Tourism in

2002, at the time the Louis and Clark Bicentennial was implemented. Before this, the government performed a study on historic highways. In 1996, the LBST worked hard to establish what is now the Native American Scenic Byway. Maps of the Native American Scenic Byway were provided during the Summit. The maps display information about the Byway, interest areas, Tribes, and annual events. The Native American Scenic Byway provided Tribes an opportunity to bring more education to the general public about the history of the people, land, and culture. The Byway follows the Missouri River runs through most reservations in South Dakota (except RST, OST, and SWO). Safety concerns for the byway, such as signage, are coordinated with the counties and the state. Additionally, Tribes are coordinating to ensure the protection of cultural sites that are along the byway. Tours are scheduled during times when elder groups can be present to advise on sacred sites, such as Sundance grounds. Tribes need to prioritize safety while providing bus tours by possibly keeping a trained medical professional on the tour. In 2004, the YST established their own Tribal Tourism Association, since tourism has not been as accepted as gaming on the reservation; reservation residents do not like the idea of tourists disturbing areas on the reservation. Connecting with other Tribes and exchanging ideas (e.g. interpretative centers, recreating traditional log homes, or maintaining a Tribal website) is important for tourism. The purpose behind tourism is economic development. Tribes can identify areas of interest on each of their reservations and market them internationally, as well as to the United States. The world wants to know what happened to the American Indian in the last 200 years.

RSI-2330-14-021



Figure 3-11. Mr. Sherwyn Zephier Presented on Tribal Tourism and Safety.

#### 3.7 UPDATE COUNTY SIGNING PROJECTS

Mr. Doug Kinniburgh of the South Dakota DOT began his presentation by describing the "Everyday Counts" Initiative (Figure 3-12). The initiative is a council of key players in the area of highway transportation who will determine which innovations work best and advise the SDDOT and FHWA. The initiative is currently looking for volunteers to serve on this council. If anyone is interested, please contact Ms. Laurie Schultz, SDDOT Administration Program Manager, or use your normal contacts to express interest. The goal is to have the council together by mid-February and then determine individual member's length of service and topics to study. Mr. Kinniburgh then continued his presentation on County Wide Signing projects, and stated that currently four reservations in South Dakota are signed up for participation. In addition to new reflectivity guidelines for signage, there are new methods on managing and accessing signs. The DOT signing projects are funded by what is commonly known as "Penalty Funds" and are at no cost to local governments. Once initiated, the projects begin by communicating with all involved entities (Tribes and townships) to make sure all agreements are in order and then perform an inventory of existing signs to determine what signing needs exist. Open communication is a key component to a successful project. Things that will be considered in all signing projects include retro-reflectivity, age of existing signs, breakaway or crashworthy devices, eliminating unnecessary or improper signage, and the correct use of object markers.

RSI-2330-14-022



Figure 3-12. Mr. Doug Kinniburgh Provided an Update on County Signing Projects.

#### 3.8 MOTOR CARRIER AND TRUCK TRAFFIC SAFETY

Ms. Anne Ferro, FMCSA Administrator, began her presentation by recognizing that everyone in attendance at the Summit is working to save lives (Figure 3-13). Her program is focused on operating motor carriers and traffic safety. The FMCSA's job is to ensure that commercial vehicles are operating safely and responsibly. The three principles that the FMCSA works toward are as follows:

- Raising the standards and expectations to get into this business
- Holding operators accountable for safe operations at all times
- Using data to identify high-risk companies and removing bad operators from the road.

Using rules and programs, the FMCSA takes action against companies that are the least safe. For the past 80 years, log books have been used to check the compliance of operators on the road, this system will soon be automated. An electronic logging device will be required on all vehicles to ensure that operators are abiding laws, set by DOT and FMCSA, which state that drivers cannot be driving for more than 60 hours in a week or 11 hours in a day, and that all drivers are required to take at least one 30-minute break in a day. The general public is able to go to the FMCSA website (*www.fmcsa.dot.gov*) and look up a company by their name and get a history of violations, safety rating, and compliance with federal and state rules. Another updated requirements of commercial drivers is that all physicals must be performed by a medical examiner that is validated in the FMCSA's registry. This information can be found on the website as well. Approximately 4,000 motor coach companies travel between states. The FMCSA wants to identify all companies that put passengers at risk. Lastly, Ms. Ferro reinforces that if there is a company is not operating safely, the FMCSA can be contacted to work directly with a Tribal program to enforce regulations.

RSI-2330-14-023



Figure 3-13. Ms. Anne Ferro Presented on Motor Carrier and Truck Traffic Safety.

#### **3.9 LUNCHEON REMARKS**

At the beginning of the luncheon, Mr. Hare introduced students from Marty Indian School, along with their escort, Ms. Vonnie Hare (Figure 3-14). The YST Transportation Department

hosts an annual poster contest during red ribbon week at Marty Indian School; the winners were invited to have lunch at the Summit. Mrs. Hare read the names of all those students, as follows:

- Sixth Grade: 3<sup>rd</sup> Place, Tia Gunhammer; 2<sup>nd</sup> Place, Audra Iron Elk; 1<sup>st</sup> Place, Audree Iron Elk
- Seventh Grade: 3<sup>rd</sup> Place, Stella LaPointe; 2<sup>nd</sup> Place, Aaron McBride; 1<sup>st</sup> Place, Jacqueline St. Pierre
- Eighth Grade: 3<sup>rd</sup> Place, Ayanna Gwin; 2<sup>nd</sup> Place, Apollonia Zephier; 1<sup>st</sup> Place, Antoine Cournoyer.

Mr. McBride, Seventh Grade, 2<sup>nd</sup> Place winner, thanked everyone at the Summit for all their hard work in keeping transportation safe. Mr. Hare then introduced each of the luncheon speakers; the following subsections summarize their remarks.

RSI-2330-14-024



Figure 3-14. Ms. Vonnie Hare Introduced the Marty Indian School Poster Contest Winners.

#### 3.9.1 Remarks From Congressional Delegation

Senators Tim Johnson and John Thune and Congresswoman Kristie Noem were invited to give remarks at the 4<sup>th</sup> Annual Summit. Mr. Shad Christman read a letter from Senator Tim Johnson and Mr. Andrew Curley read a letter from Congresswoman Kristie Noem. Senator John Thune provided a video, which was played at the Summit. These letters and the transcription of the video are attached in Appendix E.

#### 3.9.2 FHWA Acting South Dakota Division Administrator

Ms. Virginia Tsu states that the FHWA is responsible for providing guidance and coordinating transportation with the states (Figure 3-15). Based on everything that she has

seen at the Summit, Ms. Tsu feels that we are "hitting the mark" on communication and collaboration. Presenters are able to discuss sensitive matters to share their successes. Change is difficult but everyone has shown that they are adapting and meeting the needs of transportation safety. Ms. Tsu shared a video with the Summit which displayed the importance of working together and understanding where each other is coming from. We all share a dedication to providing safe travel for our communities and school. The FHWA is committed to working with Tribes in the area of transportation safety.

RSI-2330-14-025



Figure 3-15. Ms. Virginia Tsu During the Luncheon.

#### 3.9.3 Secretary of Public Safety

Mr. Lee Axdahl delivered remarks from the Secretary of Public Safety Trevor Jones. Although Secretary Jones could not be at the Summit because of the legislation session, he appreciates the hard work that all the Tribal representatives perform year to year. He offers Summit attendees to please contact the Department of Public Safety for questions regarding their program.

#### 3.9.4 Secretary of Transportation

A letter by Secretary of Transportation Darin P. Bergquist was read by Ms. June Hansen at the Summit. A copy of this letter is attached in Appendix E.

Participants in the Summit were encouraged to continue to collaborate and create partnerships as a means to grow and strengthen their programs and to look for other opportunities to share, be creative, and to be advocates of transportation safety on American Indian reservations by taking advantages of the resources available to them.

The first Tribal Transportation Safety Summit was held in 2010 in Lower Brule, South Dakota, and had 30 participants. Major issues that year included funding and using American Recovery and Reinvestment Act (ARRA) funds for roadway improvements. Several Tribes shared the current conditions of their roads. In 2011, the Summit was held in Flandreau, South Dakota, and had approximately 50 participants. Major issues that year were construction, maintenance, and safer driving behaviors. The 3<sup>rd</sup> Annual (2012) Summit was held in Rosebud, South Dakota, and had 80 participants. The issues focused on technology, the tools available to Tribes, and effective traffic safety programs. This year, the Summit grew to nearly 100 participants. Presentation topics included transit safety, collecting and using crash data, work zone safety and maintenance practices, tribal tourism and safety, and motor carrier and truck traffic safety. Ms. Hansen, SDDOT, emailed a survey to participants of the 4<sup>th</sup> Annual Summit and asked for recommendations of discussion topics and goals to accomplish by the 5<sup>th</sup> Annual Summit or in coming years. Discussion topics for the 5<sup>th</sup> Annual Summit include the following recommendations and goals:

- Child/Infant Safety Awareness
- SDDOT/Tribal Partnership for Safety Funding for Education or Awareness
- Enhancement/Alternatives Project and State Grant Projects
- All Transit-Related Topics
- Work Zone Safety and Authority
- Transportation Crash Data and Reporting (SDCL 32-34-10)
- Heavy Equipment Safety and Training
- Proper Signage and Other Safety Measures (Such as Rumble Stripes and Stripes)
- Education Efforts on the Dangers of Texting and Driving
- GIS use in Transportation Safety
- Funding Opportunities for Safety and Construction in Indian Country
- Types and Methods of Advertising for Transportation Safety
- Alcohol and Seatbelt enforcement and education (Methods and Objectives)

- Safety Concerns From Individual Tribes and Tribe Advocates
- Updates on Safety Audits/Studies Between Tribes and State
- Presentations From Each Tribe's Law Enforcement.

Goals to work toward include the following:

- Identify Programs That Will Aid in Reducing Fatalities and Injury From Crashes
- Reduce Fatalities and Injury From Crashes in Indian Country
- Continue Developing Unity, Trust, and Understanding Between the State and Tribes
- Improve Attendance for the Summit; 100 Percent Tribal Participation
- Invite Other Tribal Programs, such as the Environmental Protection Agency (EPA), Natural Resources, Water Quality, Land Management, and Brownfields Program.

According to the survey results the next Summit should be held annually, with the next Summit in October 2014, and continue to be a 1½-day event (starting at 9 a.m. on the first day and ending at noon the second day). Sisseton-Wahpeton Oyate volunteered to host the 2014 Summit and Standing Rock Sioux Tribe expressed interest in hosting the following summit. All Summit reports can be downloaded from the SDDOT website (*www.sddot.com/services/civil/tero.aspx*).

**South Dakota Department of Tribal Relations, 2012.** "Map of Tribes in South Dakota," *sdtribalrelations.com*, retrieved October 16, 2012, from *http://www.sdTribalrelations.com/ mapTribes.aspx*.

#### **APPENDIX A**

#### AGENDA

# 2014 Tribal Transportation Safety Summit Agenda

	Wednesday, January 29, 2014
7:30 am to 3:30 pm	REGISTRATION
9:00 am to 9:30 am	Welcome, Opening Prayer & Introductions Summit Moderator: Wesley A. Hare, Jr. (YST)
9:30 am to 9:50 am	Presentation: Yankton Sioux Tribe (Best Practices/Success Stories) Speaker: Louis Golus, Jr. & Wesley A. Hare, Jr. (YST)
9:50 am to 10:35 am	Presentation: <b>Transit Safety</b> Speaker: Jennifer Stewart (FTA)
10:35 am to 10:55 am	BREAK
10:55 am to 11:15 am	Presentation: <b>Rosebud Sioux Tribe (Best Practices/Success Stories)</b> Speakers: Wayne Boyd, Lynda Douville, Richard Whipple & Sherman Wright (RST)
11:15 am to 12:00 pm	Presentation: Tribal Transportation Program – Safety Program Speaker: Tom Croymans (BIA)
12:00 pm to 1:30 pm	LUNCH Hosted by the Yankton Sioux Tribe Luncheon Remarks by: Representatives from Congressional Delegation & Tribal, Federal and State Leaders
1:30 pm to 1:50 pm	Presentation: Sisseton-Wahpeton Oyate (Best Practices/Success Stories) Speaker: Cliff Eberhardt (SWO)
1:50 pm to 2:35 pm	Presentation: Update on Tribal Crash Reporting Speaker: Chuck Fergen (SDDPS)
2:35 pm to 2:55 pm	Presentation: Crow Creek Sioux Tribe (Best Practices/Success Stories) Speaker: Scott Shields (BIA – CCST)
2:55 pm to 3:15 pm	BREAK
3:15 pm to 3:35 pm	Presentation: <b>Standing Rock Sioux Tribe (Best Practices/Success</b> <b>Stories)</b> <i>Speaker: Pauline McLaughlin (SRST)</i>

	January 29th Continued
3:35 pm to 4:20 pm	Presentation: Work Zone Safety & Maintenance Practices Speaker: Sharon Johnson (FHWA)
4:20 pm to 4:40 pm	Presentation: Oglala Sioux Tribe (Best Practices/Success Stories) Speaker: Tonia Ecoffey (OST)
4:40 pm to 5:30 pm	Announcements & Honoring of YST Code Talkers
6:00 pm – 7:00 pm	DINNER Hosted by the Yankton Sioux Tribe
7:00 pm – 9:00 pm	Northern Plains TTAP Advisory Board Meeting
	Thursday, January 30, 2014
8:00 am to 11:00 am	REGISTRATION continues
8:00 am to 8:30 am	CONTINENTAL BREAKFAST Hosted by the Yankton Sioux Tribe
8:30 am to 8:50 am	Presentation: Cheyenne River Sioux Tribe (Best Practices/Success Stories) Speaker: Zane Arpan (CRST)
8:50 am to 9:35 am	Presentation: Tribal Tourism & Safety Speaker: Sherwyn Zephier (YST)
9:35 am to 9:55 am	Presentation: Flandreau Santee Sioux Tribe (Best Practices/Success Stories) Speaker: Carol Robertson (FSST)
9:55 am to 10:15 am	BREAK
10:15 am to 10:25 pm	Presentation: Update on Process for Tribal Involvement in County Signing Projects Speakers: Doug Kinniburgh (SDDOT)
10:25 am to 10:45 am	Presentation: Lower Brule Sioux Tribe (Best Practices/Success Stories) Speaker:
10:45 am to 11:30 am	Keynote Address: Motor Carrier & Truck Traffic Safety Speaker: Anna Ferro (FMCSA Administrator)
11:30 am to 11:50 am	Group Discussion: <b>Debrief on Presentations, Goal Setting for the</b> Future & Recommendations for next summit
11:50 am to 12:00 pm	Summit Wrap-Up, Closing Comments & Closing Prayer

#### **APPENDIX B**

#### **SIGN-IN SHEETS**

FIRST	LAST	TITLE	TRIBE/AGENCY	EMAIL	PHONE
Terry	Abernathy	Tribal Council Member	Crow Creek Sioux Tribe	terrylee92170@yahoo.com	605.730.0386
Zane	Arpan	Director—Department of Transportation	Cheyenne River Sioux Tribe	prhill@lakotanetwork.com	605.964.8660
David	Arron, Sr.	Yankton Sioux Tribe Member	Yankton Sioux Tribe		605.491.1618
Lee	Axdahl	Director—Highway Safety	South Dakota Department of Public Safety	lee.axdahl@state.sd.us	605.773.6426
Bryan	Bald Eagle	Bureau of Indian Affairs Great Plains Regional Office/ Department of Transportation	Bureau of Indian Affairs Great Plains Regional Office	bryan.baldeagle@bia.gov	605.226.7645
Philip	Beck	Mechanic-Supervisor	Rosebud Sioux Tribe		605.747.2718
Kim	Beck	Committee Secretary	Rosebud Sioux Tribe	rstsec@gwtc.net	605.747.2381
Eric	Big Eagle	Crow Creek Sioux Tribe Council Member	Crow Creek Sioux Tribe	walilama73@hotmail.com	605.730.3617
Wayne	Boyd	Director	Rosebud Sioux Tribe	wayneboyd@hotmail.com	605.836.2944
Richard	Bracha	Coordinator Tribal Motor Vehicle Injury Prevention Program	Rosebud Sioux Tribe	richardwayneb@hotmail.com	605.828.3500
Patricia	Brown Bear	Transit Dispatcher	Yankton Sioux Tribe	pbrownbear2@yahoo.com	605.469.5398
Quentin	Bruguier	Business & Claims Committee	Yankton Sioux Tribe	qbruguier@yahoo.com	605.469.5347
Adam	Bruscher	Associate Engineer/Technician	Interstate Engineering, Inc.	adam.bruscher@interstateeng.com	605.770.6215
Dustin	Burroughs	Road Maintenance	Yankton Sioux Tribe	burroughs_oo@msn.com	605.981.8010
Shad	Christman	Staff Assistant	Office of Senator Tim Johnson	shad_christman@johnson.senate.go v	605.332.8896
Florence	Clairmont	Economic Development Director	Yankton Sioux Tribe	flohare@yahoo.com	605.216.7671
Gary	Coe	Law enforcement Liaison	National Highway Traffic Safety Administration	gary.coe.ctr@ddt.gov	303.809.5944
Jason	Cooke	Business & Claims Committee	Yankton Sioux Tribe	jwcooke69@gmail.com	605.469.5143
Tom	Croymans	Regional Roads Engineer	BIA	thomas.croymans@bia.gov	605.226.7645
Andrew	Curley	Southeast Area Director	Office of Congresswoman Kristi Noem	andrew.curley@mail.house.gov	605.275.2868

FIRST	LAST	TITLE	TRIBE/AGENCY	EMAIL	PHONE
Lynda	Douville	Tribal Planner	Rosebud Sioux Tribe	ldouville@gwtc.net	605.856.2944
Cliff	Eberhardt	Transportation Coordinator	Sisseton Wahpeton Oyate	clifforde@swo-nsn.gov	605.742.0432
Tonia	Ecoffey	GIS Analyst	Oglala Sioux Tribe Department of Transportation	ostdotgis@oglala.org	605.454.0632
Bart	Evans	Safety Analyst	University of Wyoming LTAP	mevans2@uwyo.edu	307.321.1705
Chuck	Fergen	Accounts Records—Department of Public Safety	Office of Highway Safety	chuck.fergen@state.sd.us	605.773.4156
Anne	Ferro	Administrator	Federal Motor Carrier Safety Administration		800.832.5660
Korey	Fischer- Vrooman	Administrative Assistant/Safety Officer	Cheyenne River Sioux Tribe Department of Transportation	koreyleefischer@yahoo.com	605.964.6960
Robert	Flying Hawk	Yankton Sioux Tribal Council Chairman	Yankton Sioux Tribe	robert.flyinghawk@outlook.com	605.384.3641
Leah	Fool Bear	Administration	Standing Rock Sioux Tribe	lfoolbear@standingrock.org	701.854.8611
Ken	Franks	Sgt. Highway Safety	Oglala Sioux Tribe Department of Public Safety	kfranks@ostdps.org	605.867.8135
Jennifer	Franks	Sanitarian	Indian Health Services/Pine Ridge	Jennifer.franks@ihs.gov	605.867.5131
Gary	Gaikowski	Captain of Police	Sisseton Wahpeton Oyate Tribe	gaikowski@hotmail.com	605.698.7661
Mark	Gilmore	South Dakota Division	Federal Motor Carrier Safety Administration		605.224.8202
Louis	Golus, III	Operator	Yankton Sioux Tribe	lgolus@rocketmail.com	605.481.8684
Louis	Golus, Jr.	Maintenance Supervisor	Yankton Sioux Tribe	ystroads@yahoo.com	605.384.5003
George	Guerue, Sr.	Manager	Rosebud Sioux Tribe Department of Roads	ystroads@hotmail.com	605.743.2251
June	Hansen	Tribal	South Dakota Department of Transportation	june.hansen@state.sd.us	605.773.3540
Wesley	Hare, Jr.	Planner	Yankton Sioux Tribe	wesleyaharej@yahoo.com	605.384.5003
Brett	Hoffman	Staff Member	Office of Senator Tim Johnson	brett.hoffman@johnson.senate.gov	605.372.8896
Mark	Hoines	Planning/Civil Right Specialist	Federal Highway Administration	mark.loines@dot.gov	605.776.1010

FIRST	LAST	TITLE	TRIBE/AGENCY	EMAIL	PHONE
Greg	Ingemunson	Highway Safety—Law Enforcement Liaison	Department of Public Safety	greg.ingemunson@state.sd.us	605.484.8132
Sharon	Johnson	Safety, Traffic & ROW Engineering	Federal Highway Administration	sharon.johnson@dot.gov	605.776.1011
Terry	Keller	Environmental Manager	South Dakota Department of Transportation	terry.keller@state.sd.us	605.773.3721
Casey	Kills In Water		Yankton Sioux Tribe		
Doug	Kinniburgh	Local Government Assistance Engineer	South Dakota Department of Transportation	doug.kinniburgh@state.sd.us	605.773.4284
Karlita	Knight	Technical Specialist	Northern Plains Tribal Technical Assistance Program	kknight@uttc.edu	701.255.3285
Scott	Kuznicki	President/Engineer	Modern Traffic Consultants	sk@midwestroads.com	847.769.1098
Robert	Long	Administration, Motor Fuel Tax	Rosebud Sioux Tribe	mftp2004@gwtc.net	605.856.2589
Eric	Majeres	Highway Safety Program	Volunteers of Americas, Dakotas	e.majeres@voa-dakotas.org	605.444.6301
Bob	Marler	Law Enforcement Liaison	South Dakota Public Safety	bob.marler@state.sd.us	605.626.2286
Wayne	McGhee	Tribal Council Member	Crow Creek Sioux Tribe		605.730.0311
Pauline	McLaughlin	Tribal	Standing Rock Sioux Tribe	paulinemclaughlin@standingrock.o rg	701.854.6808
Lyle	Miller	Tribal Historic Preservation Officer	Yankton Sioux Tribe	yst.thpo@gmail.com	605.384.3641
Jessica	Muxen	Engineer	RESPEC	jjmuxen@gmail.com	605.863.0928
Bonnie	Neiss	Yankton Sioux Tribe Planning	Yankton Sioux Tribe	bonnieneiss@ymail.com	605.469.5624
Mark	Nelson	Deputy Director	North Dakota Department of Transportation	mnelson@nd.gov	701.328.2727
John	Norberg	Law Enforcement Liaison	South Dakota Highway Safety	john.norberg@state.sd.us	605.941.8477
Leo	O'Connor	Yankton Sioux Tribe Council Treasurer	Yankton Sioux Tribe	leo.oconnor@yanktonsiouxtribe.com	605.487.6274
Brandon	Parker	Environmental Health Officer	Indian Health Services	brandon.parker@ihs.gov	605.584.3621
Leonard	Pease, Jr.	Tribal Council Member	Crow Creek Sioux Tribe		605.730.0717
Bobbi Jo	Peltier	Injury Prevention Specialist	Indian Health Services	bobbi.peltier@ihs.gov	605.226.7589

FIRST	LAST	TITLE	TRIBE/AGENCY	EMAIL	PHONE
Sanjay	Pokharel	University of Wyoming Local/Tribal Assistance Program	University of Wyoming	spokharel@uwyo.edu	307.701.1218
Brace	Prouty	Engineering Supervisor	South Dakota Department of Transportation	brace.prouty@state.sd.us	605.773.5961
Pete	Red Tomahawk	Northern Plains Tribal Technical Assistance Program	United Tribes Technical College	predtomahawk@westriv.com	701.255.3285
Cliff	Reuer	Technical Assistance Provider	South Dakota Local Transportation Assistance Program	cliff.reuer@state.sd.us	605.773.5108
Floyd	Reynolds	Rosebud Sioux Tribe Transportation Committee Member	Rosebud Sioux Tribe		605.856.2589
Dennis	Rouse	Subcontractor		siouxperwolf@gmail.com	605.481.8041
Jackie	Salway	National Environmental Policy Act Coordinator	Standing Rock Sioux Tribe Transportation Planning & Development	jsalway@standingrock.org	701.854.8622
Brandon	Sazue, Sr.	Crow Creek Chairman	Crow Creek Sioux Tribe	brandonsazue@hotmail.com	605.245.2221
Scott	Shields	Chief of Police	Crow Creek BIA	scottshield@bia.gov	605.245.2351
Jason	Shields	Tribal Employment Rights Office Director	Crow Creek Sioux Tribe	ccst_tero@hotmail.com	605.469.5440
Debbie	Shinstine	Research Engineer	University of Wyoming	dshinsti@uwyo.edu	
Everdale	Songhawk	Yankton Sioux Tribe Council Member	Yankton Sioux Tribe		605.384.3641
Travis	Sparks	Highway Maintenance Supervisor	South Dakota Department of Transportation	travis.sparks@state.sd.us	605.730.1334
David	Spider	Construction Manager	Sisseton Wahpeton Oyate	davids@swo-nsn.gov	605.742.0432
Glenford	Sully	Yankton Sioux Tribe Council Secretary	Yankton Sioux Tribe	gsully52@gmail.com	605.468.5752
Leah	Svendsen	Management Analyst	Department of Public Safety/Office of Homeland Safety	leah.svendsen@state.sd.us	605.222.3227
Dana	Svendsen	Major	South Dakota Highway Patrol	dana.svendsen@state.sd.us	605.773.3105

FIRST	LAST	TITLE	TRIBE/AGENCY	EMAIL	PHONE
Dennis	Trusty	Director	Northern Plains Tribal Technical Assistance Program	dtrusty@uutc.edu	701.255.3285 x 1262
Virginia	Tsu	Division Administration	Federal Highway Administration	virginia.tsu@dot.gov	605.776.1001
Wanda	Wells	Tribal Historic Preservation Officer	Crow Creek Sioux Tribe	wandawells@midstatesd.net	605.682.9217
Alan	Welsh	Captain	South Dakota Highway Patrol	alan.welsh@state.sd.us	605.941.1609
Richard	Whipple	Rosebud Sioux Tribe Inspector	Rosebud Sioux Tribe	rwhipple@gwtc.net	605.828.0846
Jenny	Williams	Adolescent Health Coordinator	South Dakota Department of Health	jenny.williams@state.sd.us	605.773.6286
Ron	Williams	Consultant	Kadrmas, Lee & Jackson	ron.williams@kljeng.com	605.721.5553
Sherman	Wright	Transportation Planning Program	Rosebud Sioux Tribe	swright@gwtac.net	605.828.0027
Gina	Yellow Eagle	Injury Prevention Coordinator	Oglala Sioux Tribe – Great Plains Tribal Chairman's Health Board	gina.yelloweagle@gptchb.org	605.721.1922
Glen	Yellow Eagle	Sargent-at-Arms	Rosebud Sioux Tribe		605.828.1273
Georgiana	Zephier		Yankton Sioux Tribe		
Sherwyn	Zephier	Yankton Sioux Tribe Tourism	Yankton Sioux Tribe	sakowin7sakowin@yahoo.com	605.384.3997

2014

NAME	TITLE	TRIBE/AGENCY	EMAIL	PHONE NUMBER
June Hansen	Tribal	SDPOT	June honsen C stale solu	607 773-3546
BAYAN BAKE Eagle	GPRO/DOT	GPRO	BryAn, Bald EuleOB	226/164
Leah Svendsen	Managenet Analy	# DPS/OHS	Hah. Svenderne State Sam	5 22203221
Sanjay Porchard	UW/LTAP	UW	sprichar 1@ uwy 0. edu	307.761.121
Pauline Uldaughlin	Tribal	SRST	Paulinemelaughting Staudingrock org	701 854-6808
Lynda Douville	Planner	RST	Idouville@ quite net	856-2944
Letricia BrounBear	Transit Dispatcher	IST	Phrown bear afociations.com	403 469- 5398
asey Kills In Water	1	VST		
Leonarana Zentier		ter er elsen i sen i ser else si a an		
Wang Bogd	Diretur FALA	Rulebud	Waynebaydy QLo-Trail. Con	856-2944
KAZZA	Set Huy Solet	OGLALA	Kfranks Qostdps, org	605-867-8135
David Arrow Sr.	Member YST	YST		191-1618
TOM CROYMANS	Regronal Roads Olg	BIA	thomas. croymas Chiq. gov	226-7645
Peter Tunkent	NPTTAP	UTTE		701-255-328
GLENTIN BRYGUIGN	Bacc	YST	gbruguier @ YAHOO. La	469-5347
Jenny Milliams	adol Boorden	SDDOH	jenny, william costote.sd,	773-6286
			ing .	
Janu	uary 29-30, 2014	Pickstown, SI	D Page 1	

## 2014

NAME	TITLE	TRIBE/AGENCY	EMAIL	PHONE NUMBER
Sharon Johnson	Safety, Truffic + ROW Engineer		sharon. jours one dot.gov	605 -776-1011
Terry Keller	Environmentel Manager	SDDOT	terry, Keller @ state.sd.u	
Korey Fischer-Vrooman	Admin Assistant / Sefety officer	Cest Dot	Koreylectischer@yahoo.com	
Alan Welsh	Captain	SDHP	alon.welsh@state.sd.us	
Irginia Tsu	Division Admin.	FHWA	Virginia. tsu & dot. gov	605-776-1001
Florence Clairmont	Con. Dev. Dir	YST	Flohare eyahw.con	6052167671
Dana Swendsen	Major SDHP	SDHP	Jana. Svendsen @ state. sd. us	605.773-3105
Richard Whipple	RST Inspector	Rosebudsioux	rwhipple@gwtc.net	605-828.0846
Sherwyn Zephier	YSTTOURISM	YST so	Kowin7sakowin @ygho	584-5791 6 (0M
Travis Sparts SHGRMAN D.WTRIGHT	SP DOT HMS	SD DOT	Travis Sparks O State st. US	730-1334
SHERMAN D. WRIGHT	TRANS, PLAN	RST	Savight@gutc.net	828.0027
GARY L. COE	LAW ENFARCEMA LIAISON	NHTSA	GARY. CDE. CTR @ DUT. GOV	303-809-5944
LEE AXISAAL	PIR-HS	DPS	lee. axanhl Cotata sd.us	605-773 -6826
Babbi Jo PULINY	Inj. Pill. Spic Inj. Pill. Spic	IHS AND	bubbi. peldudiks.gov	6052247589
Lyk Millon	THPO YST	Thanktunuag		384-3641
Cliff Rever	SDLTAP	- , , ,	CLIFF. RELIER @ 50-115	773-5108

January 29-30, 2014 Pickstown, SD

Page 2

### 2014

NAME	TITLE	TRIBE/AGENCY	EMAIL	PHONE NUMBER
MarkHoines	Planning/civil Rights	FAWA	Mark. hoinesedet.gov	776-1010
Jessica Muxen	Engineer	RESPEC	jimuxen Ognail.com	863-0928
Denin Truste	Director	NPTTAP	Strusty & utteredy	701 255-3285×121
BART ELANS	SAFETY ANY.	WYO LTAP	meuansz Quwyo.edo	307 321-1705
Scott Shields	Chiefoffolice	Crow Craek/B#A	scott Shield Callsia, goz	605-245 2351
Karlita Knight		NATTAP	KKnight BUTTC, edy	70/2553285
RICHARD BRACHA	Tech. Specialist Coordinator Tribal Noter Vehicle Insury pronter Pigm	Resebud Sin x	richard wayne behotmail. com	Catx.828.3500
Dustin Burroughs	TSt Road mainting	tst	Burrough S_00@msn-Com	605 981-8010
Andre	DET Dive	CRST	t de la constante de	505-904 Etter
Wesley Hare Jr.	Planner	YST	wesleyaharej @ yahas. a	
Louis / Golas In	Maint Super.	YST	YSTROADS @ K. Yahoo, com	384-5003
Leah fool Bear	Admin	SRST	Hoolpeas Defundingrout, org	101
Mongo & Marien Sie	Manager	R \$7.	YST YOA'S @ 40 Francisco	
Loward lese Sv	Consecil	CCST		
Brandon Parker	Environmental Health officer Transportation Coordinator	THS	Sr Peare 25 Q H Mar. Com Brandon Parker @ 145.600	605-584-3621
Cliff Eberhavdt	Transportation Coordinator	Sigeton Wanpermoxate	Clifford & OSWO-USH.god	6057420432

January 29-30, 2014 Pickstown, SD

Page 3

#### 2014

NAME	TITLE	TRIBE/AGENCY	EMAIL	PHONE NUMBER
Chud Fergen	Acc. Records - DPS -	0HS	Chuck . Fergen @ state . St. US	773-4156
Rop Williams	0	KLJ	RON. WILLIAMS @KLJENGLO	
Home Ryndde	Consultant Meinter Ast trans Com	RST	Ŭ	85(-289
Mark Nelson	Deputy Director		morelson al. gov	70)328,2727
Terry Abernathy	Tribul coursil	225t	terry leeg21 70 at yaboo.com	
Stagne Mr Shee	Tribal Council	Cest	· .	730-0311
Debbie Shinstine	Research Engineer	U. Wyoming	dshinsti@unyo.cdu	
Louis Golus our	0		Lasluse vecketarail in	481-8684
GinaYellow Eagle	VST operater Injury Prevention Coordinator	OST/GPTCHB	<u>jing. yelloweagle@gpichb.org</u>	605-721-1922
Glen Yellow Eagle	RST Sevg-At Arm			605 828 1273
Brandon Sazue.S.	Claw (Veek Chairman		brandon Sazue abotmail. com	
Jackie Salway	SRST NEPA loord.		Jalway a Stending rock org	
Bob MARler	LEZ		Bob. Marlen State. Solus	
Adam Bruscher	Inter State Eng.	v	adam. Druscher () inter Stakeng. com	
110	mechanic-Sepervisor	0		605-749-2718
Cary Gaikartei	Captan of Police	SUOLES	Sa, Karski Chotmil, can	Coscio-7601

January 29-30, 2014 Pickstown, SD

Page 4

B-10

#### 2014

NAME	TITLE	TRIBE/AGENCY	EMAIL	PHONE NUMBER
Rabert N. Jong	Adm, MFT	Rosebud	MATP 2004 @ GWIC. Not	405
Jennifer Frails	Sanitarian	145/PineRidge		605 867-5131
GREG INGEMUNSON	LEL	Hury SFTY	gres. Inse munsen@ State, Si),	US
DAVID STIDER	CONST MGR	SISS-WAHP	DAVIDS OSWO-NSN, GOU	1005
Jason Cooke	B3CC	Youn Kton Sioux		-11-9-51-5
Tonia Ecoffeey	GIS Analyst	Oglala Sicur	ost botg = seoglala.org	454-0632
Glentard Som Selly	Secretary VST Bte	Youktow	GSully 528 Smail.com	454-0630 468-5752
Eric Majeres	GIS Analyst Secretary VST Dife Any Safety Program	Vol. & Am.	e. majeres @ voa-dakotas.org	444-6301
Brett Hoffman	Statt	Sen. Tim Johnson	brett-hotting @ johnson spirate. jou	, 372-2296
Tennis Rouse	5 b contractor		SIDOXPERNOIF & Gmail	451-8041
Danda Wees	THPO	Crow Creek	upudawe lise mid state sd, not	682 9217
Doug Kinnibuzh	LEA Engineer	SDDOT	doug. Kinniburgh@ stole.sd.us	773-4284
Andrew Curley	SE Director	Rep. Noem	and RW. Curley Email house so	275-2868
5 COTT KVENICKI	PRES./ENGINGER	MODERN TRAFFIC CONSULTANTS	sk@midwestroads.com	847- 769-109B
Pobert-Flying House	Chaiman	YST		
Amne Ferro	Administration	FMCSA		

January 29-30, 2014 Pickstown, SD

Page 5

### 2014

NAME	TITLE	TRIBE/AGENCY	EMAIL	PHONE NUMBER
Brace Prowty	Eng. Seperison	SDDOT		773-5961
John Northan	LE Liarson	SDHS	phy no berge state sol, us	941-8471
Bonnie Peiss	Planning	A 57	bornieneiss Exmail.com	4695624
de OCONNOR	Reassnan	VET	Les. O Converse Office	
EVerder Song H-K	BAC May	VST	384-3641	
Shad Christman	Sen. Tim Tolmson		shad_christman@johnson.serake	N 605-352-889
KimBeck	Trans Comment	RST	vstsecequite.net	1855-145
Eri Big Eagl	Conneil Member	CCST		
Jason Shields	TEPS Divedor	CEST	COST-TERO Phot-mail. com	469-5440
Marc Gilmon	SPDIVISION	FMCSA		
		×		

January 29-30, 2014 Pickstown, SD

Page 6

B-12

#### **APPENDIX C**

#### PRESENTATIONS

#### **APPENDIX C**

#### PRESENTATIONS

#### APPENDIX C PRESENTATIONS

CROW CREEK SIOUX TRIBE	C-3
OGLALA SIOUX TRIBE	C-35
ROSEBUD SIOUX TRIBE	C-49
SISSETON-WAHPETON OYATE	C-60
STANDING ROCK SIOUX TRIBE	C-66
YANKTON SIOUX TRIBE	C-74
TRANSIT SAFETY	C-79
STRATEGIC HIGHWAY SAFETY PLAN FOR INDIAN LANDS	C-93
TRIBAL TRANSPORTATION PROGRAM—SAFETY PROGRAM	C-100
WORK ZONE SAFETY AND MAINTENANCE PRACTICES	C-111
UPDATE ON TRIBAL CRASH REPORTING	C-140
UPDATE ON PROCESS FOR TRIBAL INVOLVEMENT IN COUNTY SIGNING PROJECTS	C-147

#### **CROW CREEK SIOUX TRIBE**

You have to look deeper, way below the anger, the hurt, the hate, the jealousy, the self-pity, way down deeper where the dreams lie, son. Find your dream. It's the pursuit of the dream that heals you.



4

- Billy Mills (father), Oglala Lakota (1938-)

# A War Within A War

During the Civil War, settlers and traders came to live in Minnesota.

The government promised payment for the land.

The Dakota used the promised money to trade for supplies.

As all resources were going to support the Union Army, payment never came and the Dakota could not pay their debt.

# **Road to War**

Fur traders competed with the Native Americans, hunting wild game.

Some traders exaggerated or completely made up acts of violence committed by the Native Americans.

This was done to gain public support, and give the government reason to push the Native Americans West.

The land was taken from them, but some refused to leave.

# **Road to War**

In August of 1862 the Dakota-U.S. War began and lasted six weeks. At the conclusion, the Dakota were banished from Southwest Minnesota. They were forced south down the Mississippi River to St. Louis and then north up the Missouri River to Crow Creek.

# **Road to War**

Fort Thompson, where most of the 3,000member tribe lives today, was originally a prison camp. Most tribal members are descended from Dakota's exiled there from Minnesota following the Dakota–U.S. War of 1862. The journey was so grueling that many, including hundreds of children, died of starvation and disease.

# <section-header>

# 38 Plus 2

After the war was over, on December 26, 1862, 300 Dakota Warriors were sentenced to death by hanging.

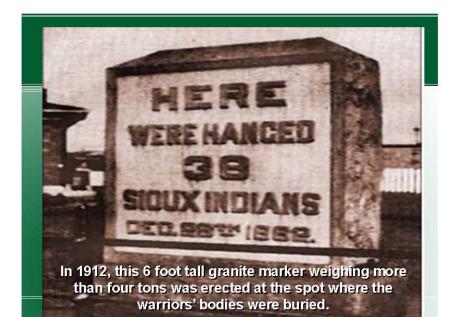
President Lincoln agreed to hang 40. Two escaped to Canada and 38 were hanged in the largest mass hanging in U.S. history.

The two escapees were captured, returned to Minnesota and hanged.

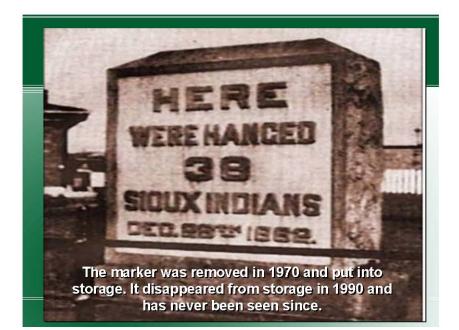
Today a buffalo statue stands at the 38 Plus 2 memorial site in Mankato, MN.

Richard Dion with students at the 38 Plus 2 memorial in Mankato, Minnesota









Dakota riders who came from South Dakota arrive in downtown Mankato on December 26, 2012 to commemorate those who were executed nearly 150 years ago.



# MN Representative and historian of the Dakota-U.S. War; Dean Urdahl



"One hundred and fifty years ago, Minnesota's greatest tragedy played out here in the Minnesota River Valley. The war, which occurred during the middle of the Civil War, has never received the attention it should, and it is important that people remember the atrocities and horrors of that war (because) through education comes understanding, and through understanding comes a healing, and that healing is still needed today."

# The Powwow

Families were separated as they were forced onto different reservations; even children were separated from parents.

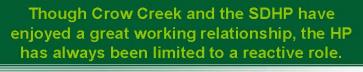
The Powwow originated in the 1880's as a time and place for families to unite.

It was also an important way for Native Americans to stay connected to their tribal cultures and identities.

# The Powwow Today

Today, the Powwow is still a chance for family and friends to unite, but also to celebrate native traditions and pass them on to their children. Those traditions include Native American dance, drumming, singing, art and the native language.

While participating in Powwow events it is common to wear their Regalia.





Anticipating a large crowd and a safety concern for its members and visitors, the tribal council invited state troopers to join forces with Crow Creek Agency.



# How It Happened and What We Learned:

This historic decision did more than keep officers and the public safe, more than deter criminal behavior; it allowed troopers to see and understand a culture from a different perspective. It allowed tribal members to see troopers as people; compassionate and real, not just enforcers of the law.

This four-day team effort proved to be much more than two agencies coming together; it was two cultures communicating and learning.

# **How It Happened**



A memorandum of understanding was established between the State of South Dakota and Crow Creek Sioux Tribe.

# **How It Happened**



**Troopers were sworn-in and given authority to enforce tribal laws for the four-day event.** 

# **How It Happened**

# 

CROW CREEK SIOUX TRIBE Law Enforcement Services Fort Thompson. South Dakota This is to CERTIFY THAT LT. ALAN WELSH is DULY APPOINTED AS

POLICE OFFICER Issued on: 8/15/13 Expires on: 8/19/13

an, Crock Slour Tribe

he bearer of this Commission has the Power and sutherity vested by the Commission of the Crow Creek ioux Tribe and is under the authority of the Crow Creek ribel Law and Ordur Code and is further authorized by ribel Resolution OC-1347-26-65 to enforce all Tribel odes and Ordinances within the estaterior boundaries of a Crow Creek New Basewatin

Troopers were issued badges confirming their authority to enforce tribal laws.

# **How It Happened**



A well-planned team effort.

# In addition to enforcing laws, troopers also gave safety presentations.



# **Teamwork Among Agencies**



# **Teamwork Among Agencies**

Providing traffic control, the road was closed while walkers brought attention to suicide and bullying.



Though there was a twenty minute wait, not one person complained. All were respectful of the event.

Troopers requested and were granted permission to help pick up trash at the Powwow grounds.



# Troopers volunteered to serve coffee and pancakes (at 6 am).



Troopers attended important ceremonies to show respect. On days 3 and 4 they were asked to participate in these traditional events.



#### On day one, troopers were met with looks of curiosity and doubt, to put it politely. But by day four the following had happened:

No vehicle or pedestrian crashes had occurred.

We received several compliments thanking us for being there.

Tribal members anonymously paid for troopers' lunch on Saturday and Sunday at Lode Star Casino.

Our host, Crow Creek Agency, grilled burgers one day and made Indian Tacos with home made salsa the next day (thanks!)

Friendships and partnerships developed. Chief Shields constantly provided lessons on the culture and history.

# Lessons We Learned at Crow Creek

# Lessons We Learned at Crow Creek



# Lessons We Learned at Crow Creek

The Native American culture is steeped in respect for faith, tradition, elders, forgiveness, patriotism and nature.

# Lessons We Learned at Crow Creek



Dance, singing and drumming competitions help pass the Native American culture on to the next generation.

# Lessons We Learned at Crow Creek

The elderly (grandparents) are given great respect. This was observed firsthand, when stolen property was returned and amends were made after the grandparents of the victim and the violator met to resolve the issue.

### Lessons We Learned at Crow Creek



# Forgiveness - a demonstrated quality in the Native American culture.

Earlier this year, troopers worked courtroom security in Lyman County as sentencing took place for a young Native American girl convicted of killing five people in an alcohol related crash.

With emotions high, law enforcement anticipated disruption and maybe even violence from the victims' family and friends, but it was quite the opposite.


Though the hurt and anger was obvious as they testified at the sentencing hearing, every person that took the stand told the young driver they wanted her to pay for the damage she had caused, but they forgive her and would pray for her.

# Flag Ceremony













Trooper Chamberlain and fans






**Crime Fighters-Attorney General Prosecutors** 

# <section-header>

# Working Trucks



### Demonstrating the Scales and How to Weigh Trucks



# That's Definitely a Violation



# The Teacher (left) and his Student



# **State and Tribal Representatives**



# **Participating in Closing Ceremonies**





Native Americans cultivated and developed many plants that are very important in the world today, including white and sweet potatoes, beans, tobacco, chocolate, peanuts, cotton, rubber and gum. They were also the first to make popcorn.

Native Americans often served as guides in the exploration of America. Many of their trails became emigrant roads, which were later followed by the railroads.

### **Did You Know?**

Modern youth groups such as Boy Scouts, Girl Scouts, Campfire Girls and the YMCA Indian Guides all include programs based largely on Native American lore, arts and crafts, character building and outdoor living.

Native Americans were some of the first developers of anesthetics, using coca, peyote, datura and other plants for partial or total loss of sensation or consciousness during surgery. Immigrant doctors who came to America were unaware of these techniques until the mid-19th century. Before this, they performed surgery with no more anesthetic than alcohol or knocked the patient out.

### **Did You Know?**

In 1850, there were an estimated 20,000,000 buffalo on the plains between Montana and Texas, for which the Plains tribes depended upon. Fifteen years later, they had been almost exterminated by sports and hide hunters.

Native Americans were the first people to make maple syrup, in much the same way it is made today.

# **Did You Know?**

Native Americans were not given citizenship until 1924.

# More than 50% of state names are based on Native American words.

Alabama Connecticut Iowa Michigan Nebraska Oklahoma Texas

Alaska
Idaho
Kansas
Minnesota
New Mexic
Oregon
Utah

Arizona Illinois Kentucky Mississippi North Dakota South Dakota Wisconsin Arkansas Indiana Massachusetts Missouri Ohio Tennessee Wyoming

I see a time of Seven Generations when all the colors of mankind will gather under the Sacred Tree of Life and the whole Earth will become one circle again.

In that day, there will be those among the Lakota who will carry knowledge and understanding of unity among all living things and the young white ones will come to those of my people and ask for this wisdom.

I salute the light within your eyes where the whole Universe dwells. For when you are at that center within you and I am that place within me, we shall be one.

- Crazy Horse, Oglala Lakota Sioux (circa 1840-1877) Crazy Horse stated as he sat smoking the Sacred Pipe with Sitting Bull for the last time — he was assassinated four days later.

### **OGLALA SIOUX TRIBE**





2014 SOUTH DAKOTA TRIBAL TRANSPORTATION SAFETY SUMMIT

- Approximately 2 Miles in Length
- Approximately \$3 Million in Construction Costs
- Included \$2 Million in PLHD Grant Funding
- Completed Summer 2013

# Projects: BIA 2





# Projects: BIA 2





### Projects: Oglala - Loneman & SuAnne Big Crow Trail Lighting

Approximately 3.8 Miles in Length

Approximately \$486,00 in Construction Costs

Completed Summer 2013

Projects: Oglala - Loneman & SuAnne Big Crow Trail Lighting




### Projects: Oglala - Loneman & SuAnne Big Crow Trail Lighting



### Projects: Wakpamni Housing Chip Seal

- Approximately 4.3 Miles in Length
- Reshaping and Grading Existing Gravel
- Double Chip Seal Surfacing
- Approximately \$800,00 in Construction Costs
- Scheduled for Completion Summer 2014

### Projects: Wakpamni Housing Chip Seal



# Projects: Wakpamni Housing Chip Seal



### Projects: Wakpamni Housing Chip Seal



- Approximately 5.5 Miles in Length
- 400,000 CY of Unclassified Excavation
- Approximately \$8 Million in Construction Costs
- Approximately \$1 Million worth of Box Culverts
- Completion Scheduled for Early Summer 2014

# Projects: BIA 25





# Projects: BIA 25





### Projects: BIA 25



### Projects: OST DOT Office Building

- Approximately 4,750 SF Building
- Approximately \$1.2 Million in Construction Costs
- Completion Scheduled for Early Summer 2014

### Projects: OST DOT Office Building

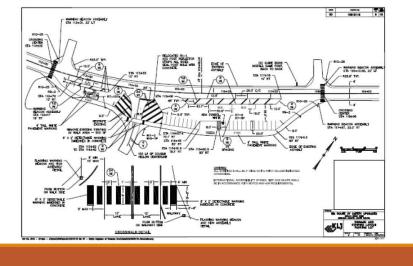


### Successes: TTP Safety Funds Grant

\$12,500 Awarded for Safety Plan Development

\$109,500 Awarded for Engineering Project
 Wounded Knee Visitor Center Safety Upgrades

### Successes: TTP Safety Funds Grant



### Successes: TIGER V Grant Winner

- \$8.77 Million Awarded for BIA 2 Project
- Highly Competitive Grant Application Process
- Approximately 5 Miles of Complete Reconstruction
- Approximately 12.5 Miles of Double Chip Seal Surfacing
- Project will connect BIA 27 and BIA 41 along the South Unit of the Bad Lands National Park.

<u>http://www.ostdot.org/</u>



pert will rectain a designated bicycle law, which will prove instein solutions and fingularies to share the rund. This grap is docude of planning studies and efforts to impose the multility for the area.





### QUESTIONS??

### **ROSEBUD SIOUX TRIBE**



# Rosebud Sioux Tribe Tribal Motor Vehicle Injury Prevention Program



### **RST TMVIPP GOALS**

Increase seat belt use

Increase child safety seat use


**Reduce D.U.I.** 





### Child Safety Seat Strategies





3











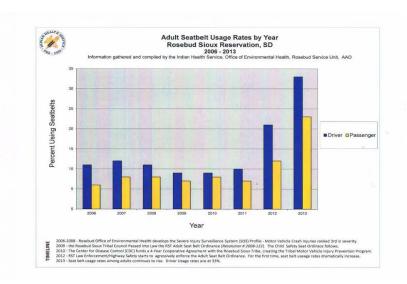
5



### Seat Belt Use Strategies







### **RST Seat Belt Use Rates**





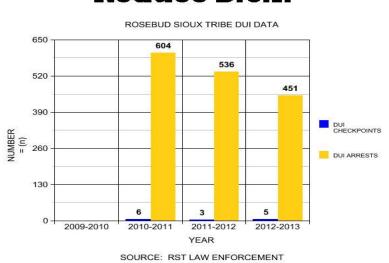
#### **Reduce D.U.I.**





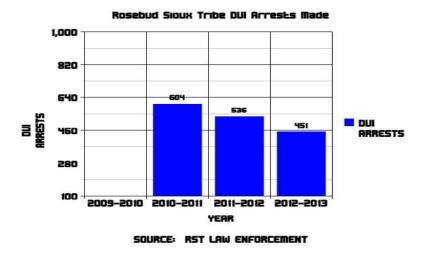
#### **Reduce D.U.I.**

The tribal motor vehicle injury prevention program wants you to be informed about motor vehicle safety. The Rosebud Sioux Tribe Police Department and Highway Safety Program will be conducting an increased number of patrols to enhance seat belt and child safety seat use and to crack down on the number drivers driving under the influence. **Please consider this your** warning when you take the wheel of the car.

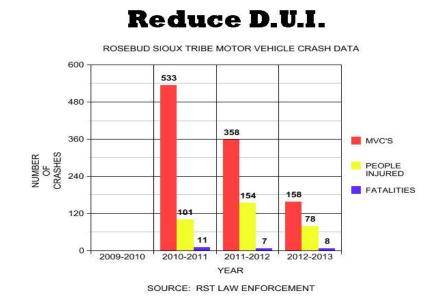


#### **Reduce D.U.I.**

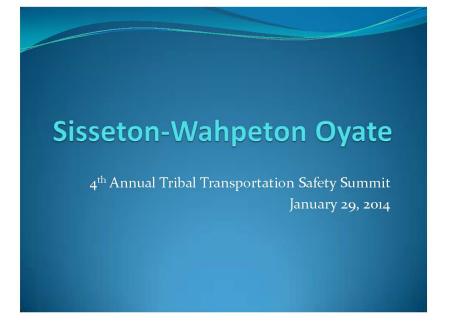
## **Reduce D.U.I.**



2/4/2014



SISSETON-WAHPETON OYATE











#### Pathways/Sidewalk Planning & Construction

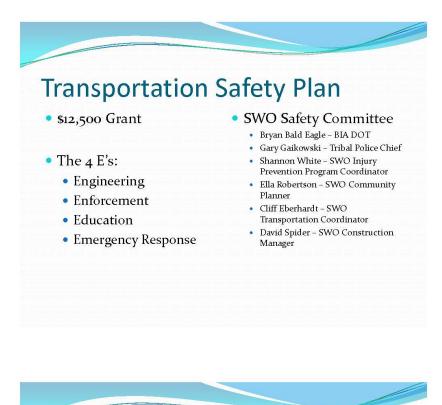
Developing pathways or sidewalks to connect all housing sites with the Agency Village Community, Schools, College and Tribal Administration Building

Safer environment to keep kids and adults from walking on the roads and streets

Applying for grant funding through the SDDOT Transportation Alternatives Program – Presentation on February 12, 2014







#### **Contact Information**

- Cliff Eberhardt (605) 698-8355
- clifforde@swo-nsn.gov
- David Spider (605) 698-8232
- davids@swo-nsn.gov
- SWO Construction Management
- P.O. Box 509
- 12554 BIA Hwy 711
- Agency Village, SD 57262

STANDING ROCK SIOUX TRIBE

2/4/2014



Transportation Planning & Development

Pauline McLaughlin, Director

Bear Solder Community Walking Path

1

This is a Grant from Transportation Alternatives Program and the South Dakota Department of Transportation (SDDOT) and Standing Rock Sioux Tribe





This is a Tribal Transportation Alternative Program with South Dakota DOT

2/4/2014

# Currently the walking path from Bear Soldier South is not Illuminated, making pedestrian travel during low light hours dangerous

The main users of the path are children commuting to and from school, adults commuting to work or visiting local businesses





2/4/2014

# Hwy 24/Causeway Walking path lighting Fort Yates

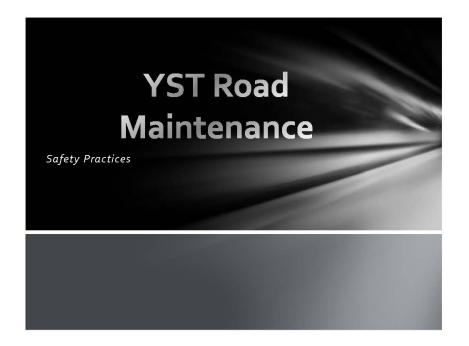


path in Fort Yates





#### YANKTON SIOUX TRIBE



# **Accident Prevention**

We are proud to present our newest addition to BIA Rt29. This turn lane was constructed on a potentially dangerous intersection connecting our BIA Rt 29 to HWY 46. Our Transportation Department has had many

positive comments on this turn lane proving this new addition is a success in preventing potential accidents.



# Public Safety & Work Zones

During Construction season our Road Maintenance Department works diligently to ensure the safety of our construction works and community by setting up proper signage and barricades.

- Recent striping
- Bright Protective wear







# Pedestrian Safety

Walkway Bridges and walkways are a vital part of Road safety.

 Future site of addition to the Lake Andes Walkway.







#### TRANSIT SAFETY SPEAKER: JENNIFER STEWART



### Transit Bus Safety Oversight **Program Presentation** Federal Transit Administration

South Dakota



January 29, 2013





Federal Transit Administration **Bus Safety Oversight Program** 



#### What we will discuss in this presentation

- Bus Program background
- Bus Program elements
- Accessing the Bus Program website
- MAP-21 and Safety Management Systems (SMS)



Federal Transit Administration Bus Safety Oversight Program

#### **Bus Program Background**

- Voluntary oversight program
- Developed in collaboration with industry partners
- Objective improve safety for passengers, employees, and all that share roadways with transit buses
- Initial focus on small urban and rural bus transit systems
- Now includes large urban bus transit systems and bus rapid transit (BRT)

Federal Transit Administration
Bus Safety Oversight Program

Slide 3

Roadmap to Excellence

#### Who is involved in the program?

- · Transit bus agencies
- MOU Partners
- State Departments of Transportation
- Other Federal Agencies (FHWA, FMCSA, DHS/TSA)

C-81

- Educational institutions
- National Rural Technical Assistance Program (RTAP)
- FTA Regional Offices and Headquarters

Federal Transit Administration Bus Safety Oversight Program

Slide 4

2

#### **Bus Program MOU Partners**

- MOU signed by Bus Program Partners in 2003
  - Federal Transit Administration (FTA)
  - American Assoc. of State Highway and Transportation Officials (AASHTO)
  - American Public Transportation Assoc. (APTA)
  - Community Transportation Assoc. of America (CTAA)



Bus Safety Oversight Program

Federal Transit Administration



#### **Major Bus Program Elements**

- Resource website
- Voluntary onsite reviews
- Orientation seminars
- Ongoing outreach



Federal Transit Administration Bus Safety Oversight Program

#### **Resource Website**

- Library of resources
- Self-assessment tool
  - Helps transit agencies identify safety gaps
- Case studies
  - Support safety planning and decisionmaking
- Safety news and events
- · Registering gets you more
- Currently in redesign

Federal Transit Administration
Bus Safety Oversight Program



http://bussafety.fta.dot.gov/

Slide 7



#### **Voluntary Onsite Reviews**

- Scheduled by requests from agencies, state DOTs, FTA regions
- Onsite for 1 3 days
- Help identify gaps and provide recommendations
- Post site visit report and technical assistance safety materials
- In South Dakota, we've conducted 2 reviews (in 2008) – ROCS Transit and Palace Transit

Federal Transit Administration Bus Safety Oversight Program



#### **Orientation Seminars**

- Work with state DOTs / state transit associations
- Provide safety training and technical assistance
- Demonstrate Bus Program website
- Allows dialogue on transit safety needs
- South Dakota Orientation Seminar held in August 2009

Federal Transit Administration
Bus Safety Oversight Program



Slide 9

Roadmap to Excellence

#### **Program Outreach**

- Initiatives include:
  - Presentations
    - CTAA EXPOs
    - FTA regional conferences
    - National Rural Conferences
    - MTAP/SCOPT annual meetings
    - $\circ$  Tribal transit conferences
    - State transit association conferences

Federal Transit Administration Bus Safety Oversight Program If you would like to receive emails, please register on FTA's Bus Safety Website!

- Blast emails
- Panels at conferences
- Outreach to transit associations



FTA's Bus Safety Website:

# http://bussafety.fta.dot.gov/

Federal Transit Administration
Bus Safety Oversight Program

Roadmap to Excellence

#### MAP-21 and Safety Management Systems (SMS)



Federal Transit Administration Bus Safety Oversight Program

Slide 12

6

#### **MAP-21**

- Moving Ahead for Progress in the 21<sup>st</sup> Century Act signed into law July 2012
- Includes Section 5329 Public Transportation Safety Program
- Creates a national safety program
  - National Safety Plan
  - Transit Agency Safety Plan
  - Safety Certification Training Program
  - State Safety Oversight (SSO) Program (rail)

Federal Transit Administration **Bus Safety Oversight Program** 

Slide 13



#### The National Safety Program

The National Safety Program includes four\* distinct components, three of which are:

National Safety Plan 49 U.S.C. 5329(b)	Transit Agency Safety Plan 49 U.S.C 5329(d)	Safety Certification Training Program 49 U.S.C. 5329(c)
<ul> <li>Establishes SMS as foundation for FTA's safety regulatory framework</li> <li>Includes the definition of State of Good Repair and safety performance criteria</li> </ul>	<ul> <li>Introduces SMS into practice</li> <li>Provides agencies with authority to set performance targets for safety and SGR based on requirements set out in the National Safety Plan</li> </ul>	<ul> <li>Introduces SMS concepts</li> <li>Improves technical competencies of safety oversight professionals</li> </ul>

The fourth component addresses Rail systems

Federal Transit Administration **Bus Safety Oversight Program** 

#### National Safety Plan

- At a minimum, the National Safety Plan will include:
  - · Safety performance criteria
  - Definition of State of Good Repair (SGR)
  - A public transportation safety certification program
  - Minimum vehicle standards
- Data analysis will be used to identify national trends that suggest:
  - gaps in safety performance
  - common hazards
  - leading practices for risk control

Federal Transit Administration
Bus Safety Oversight Program

Slide 15



#### Safety Performance Criteria

- FTA will set safety performance criteria for all modes
- · Criteria will support analysis and risk evaluation
- As a result, transit agencies will become more proactive in safety risk management

Federal Transit Administration Bus Safety Oversight Program

# Knimum Vehicle Safety Standards FTA's priority is to issue a proposed rule to establish a bus testing pass/fail standard Rule will determine usage of FTA funds for bus purchase Performance standards define an end result, but allow flexibility on how that result is achieved Congress did not intend FTA to replicate a regulatory model, with highly prescriptive regulations FTA will consider leading industry practices and National Transit Safety Board (NTSB) recommendations

Federal Transit Administration
Bus Safety Oversight Program

Slide 17

#### Roadmap to Excellence

#### Transit Agency Safety Plan

- The Transit Agency Safety Plan will demonstrate:
  - Compliance with the National Safety Plan
  - Implementation of SMS; scalable and flexible
- Agencies must establish and certify this comprehensive plan within a year of the final rule
- States may draft and certify Agency Safety Plans for rural areas and for small public transportation providers in urban areas

Federal Transit Administration
Bus Safety Oversight Program

Slide 18

9

#### Safety Certification Training Program

- The Safety Certification Training Program focuses on:
  - Competencies and training outcomes
  - Certification training for those responsible for the safety oversight of rail transit, as an initial effort
- Interim Provisions will soon be published in a Federal Register

Federal Transit Administration
Bus Safety Oversight Program

Slide 19

Roadmap to Excellence

# Safety Management Systems (SMS)

- FTA published policy to adopt SMS in May 2013
  - Essential building blocks of a successful SMS already exist
  - Each transit agency to develop processes to implement SMS
- Safety Management System is:
  - Scalable and flexible to support transit systems of all sizes
  - Proactive method for managing system safety
  - A way to ensure data-driven safety decision making
  - Focused on the overall safety performance, not compliance with regulation and requirements

Federal Transit Administration Bus Safety Oversight Program

#### Safety Management System (SMS)

FTA proposes adoption of SMS approach to guide National Safety Program implementation.

SMS is built on four pillars:





#### **SMS Summary**

- SMS is scalable and flexible and recognizes that one size does not fit all
- All transit agencies, regardless of mode, size or operating characteristics will be required to develop Transit Agency Safety Plans
- States may help develop and certify Transit Agency Safety Plans for Small Providers
- FTA is developing bus testing pass/fail standards

Federal Transit Administration Bus Safety Oversight Program

# 4 questions that SMS will facilitate Roadmap to Excellence answering

- What is most likely to be the cause of your next accident or serious incident?
- How do you know that?
- What are you doing about it?
- Is it working?

Federal Transit Administration
Bus Safety Oversight Program

Slide 23

# Roadmap to Excellence

#### The Bus Program and MAP-21

- Bus Program enters into transition period
- From completely voluntary program to an oversight program – this will take time, however
- CTAA is a great partner in this transition
- Continue orientation seminars / presentations
- Continue onsite safety reviews
- · We are also looking at SMS pilots
- Redesigned website will provide additional information and guidance over time

Federal Transit Administration Bus Safety Oversight Program



For more information on MAP-21 and SMS, please see FTA's webpage:

#### http://www.fta.dot.gov/

• Connect with FTA and "Sign Up for Updates" to receive automatic emails when FTA posts new information.

Federal Transit Administration
Bus Safety Oversight Program

Slide 25

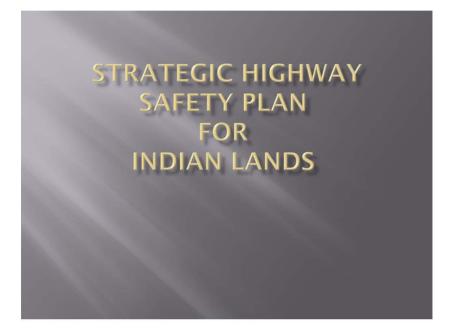
Roadmap to Excellence

Thank You Very Much and Keep Up the Great Work!

Federal Transit Administration Bus Safety Oversight Program

### STRATEGIC HIGHWAY SAFETY PLAN FOR INDIAN LANDS SPEAKER: TOM CROYMANS

2/4/2014



## Introduction

- Tribal Transportation Management System (SMS)
- Strategic Highway Safety Plan for Indian Lands
  - Mission
  - Visio
  - Goal
  - Background
  - Emphasis Areas

### Tribal Transportation Management System (SMS) Mission Statement

 The Tribal Transportation Safety Management System (SMS) aims to implement effective transportation safety programs to save lives while respecting Native American culture and tradition by fostering communication, coordination, collaboration, and cooperation.

### Tribal Transportation Management System (SMS) Vision Statement

All transportation users arrive safely at their destinations.

### Tribal Transportation Management System (SMS) Goal

 To prevent and reduce the number of people killed and injured in transportation related crashes.

### TRIBAL TRANSPORTATION SAFETY MANAGEMENT SYSTEM

- Establishment of a Steering Committee
- Implementation Activities
  - Development of Tribal Specific Safety Plans
  - Safety Data Collection and Analysis
  - Education and Training

### TRIBAL TRANSPORTATION SAFETY MANAGEMENT SYSTEM

- Establishment of a Steering Committee
- Implementation Activities (Cont)
  - Development of Safety Programs and Funding Source List
  - Establishing Tribal Safety Program
  - Measuring Success
  - Safety Summits

### Strategic Highway Safety Plan for Indian Lands

- Emphasis Areas
  - Decision Making Process
    - Goal Develop a system that will support the decision making process for safety policies and project selections
  - Data Collection
  - Goal Develop data collection procedures that will encourage coordination with other entities and establish a data collection process and storage to be used in project decision-making.

## Strategic Highway Safety Plan for Indian Lands

- Emphasis Areas
  - Run Off The Road Crashes
    - Goal Identify cost effective strategies that reduce unintentional lane departure and alert driver should a departure occur.
  - Occupant Protection / Child Restraint
    - Goal Increase the use of Occupant Protection to the National Standard

## Strategic Highway Safety Plan for Indian Lands

- Emphasis Areas (Cont)
  - Alcohol/Drug Impaired Driving
    - Goal Decrease alcohol related crashes to the National Standard.
  - Other Driver Behavior and Awareness
    - Goal Develop and implement programs to curb hazardous driving behavior.

## Strategic Highway Safety Plan for Indian Lands

- Emphasis Areas (Cont)
  - Drivers Under the Age of 35
    - Goal Reduce fatalities of drivers under the age of 35 to national standard.
  - Pedestrian Safety
    - Goal Reduce pedestrian fatalities



### TRIBAL TRANSPORTATION PROGRAM—SAFETY PROGRAM SPEAKER: BRYAN BALD EAGLE

2/4/2014

I



### Tribal Transportation Program Safety Funds Bryan Bald Eagle

C

### Introduction

- Federal Register Notice of Funding Availability for the TTPSF.
- Review proposed criteria for funding and application procedures
- Newly proposed regulations (first look)

### **Training Outline**

- Eligibility and Eligible use of funds
  - Who can apply and what the funds can be used for
- Selection Criteria and Policy Considerations
  - Safety Planning
  - Engineering
  - Enforcement and Emergency services
  - Education programs



- Evaluation Process
  - Highly Qualified, Qualified, Not Qualified
  - Determined for each of the four areas
- Application Process
  - Standard Form 424
  - Narrative
    - Project Abstract
    - Project Description
    - Applicant Information
    - Uses of Project Funds
    - Description of how Proposal meets Selection Criteria



### Eligibility and Eligible use of funds

- Who is Eligible
  - Indian Entities Recognized and Eligible to Receive services from the Bureau of Indian Affairs
- Projects eligible for funding include
  - Strategies, activities or projects on a public road
  - Correct or improve a hazardous road location , feature or address a highway safety problem consistent with State Strategic Highway Safety Plan (SHSP)
  - Data driven or address priority in TTSP that considers priority in State SHSP



## Selection Criteria and Policy

### Considerations

- Projects awarded under four categories in the following priority
  - (1) Safety Planning Activities
  - (2) Engineering Improvements
  - (3) Enforcement and Emergency services
  - (4) Education Programs
- Categories determined in consultation with the TTPCC and are consistent with the FHWA SHSP for Indian Lands.

### Selection Criteria and Policy Considerations

- Funding allocation in priority
  - (40%) Safety Planning Activities
  - (30%) Engineering Improvements
  - (20%) Enforcement and Emergency services
  - (10%) Education Programs
- Categories determined in consultation with the TTPCC and are consistent with the FHWA SHSP for Indian Lands.



### Selection Criteria and Policy Considerations

- Safety Planning Activities(40%)
  - Data Driven Safety Plan
  - Coordinated with State SHSP
  - Includes all 4 Es
    - Engineering, Education, Enforcement, Emergency
       Services
  - Activities include
    - Development of tribal safety plan where none exists.
    - Age and status of existing safety plans



- Engineering Improvements (30%)
  - Inclusion of a project in a State SHSP or Tribal TSP no more than 5 years old
  - Inclusion of an activity in a:
    - Road Safety Audit, Engineering Study, Impact Assessment, Other Engineering Document
  - Supporting Data
  - Ownership
  - Funding sources
  - $^\circ$  Years since last received TTSF & Applicability to the 4 Es



# Selection Criteria and Policy

### Considerations

- Enforcement and Emergency Services (20%)
  - Inclusion of a project in a State SHSP or Tribal TSP no more than 5 years old
  - Supporting Data that clearly demonstrates a need
  - Leveraging of Funding sources
  - Extent to which the project compliments the 4 Es



- Education Programs (10%)
  - Inclusion of a project in a State SHSP or Tribal TSP no more than 5 years old
  - Supporting Data that clearly demonstrates a need
  - Leveraging of Funding sources
  - Extent to which the project compliments the 4 Es



### Evaluation Process Safety Planning Activities (40%)

- Highly Qualified
  - Development of new Tribal Safety Plans (\$10,000 max)
  - Update to incomplete Tribal Safety Plans (\$10,000 max)
  - Update existing TSPs more than 3 years old (\$5,000 max)
- Qualified
  - Other safety planning efforts in a current State or Tribal Safety Plan
- Not Qualified
  - Update to Safety Plans less than 3 years old
  - Projects not included in a State or Tribal Safety Plan

### Evaluation Process Engineering Improvements(30%)

- Highly Qualified
  - Projects included in a State or Tribal Safety Plan, Road Safety Audit or other Engineering studies
  - Located on a BIA or Tribal facility
  - More than 10 years since Tribe received funding for safety construction project
- Qualified
  - Efforts in a current State or Tribal Safety Plan more than 5 years old
  - Some supporting data, Highway Safety Audits, Engineering Studies more than 5 years old
- Not Qualified
  - Not included in a State or Tribal Safety Plan, no data, no comprehensive plan
- C

### Evaluation Process Enforcement and Emergency Services (20%)

- Highly Qualified
  - Projects included in a State or Tribal Safety Plan
  - Data that directly supports requested project
  - Significant Leverage of other funding
  - Comprehensive approach including 3 or more other Safety efforts
- Qualified
  - Efforts in a current State or Tribal Safety Plan more than 5 years old
  - Some supporting data, included in 1 or 2 other Safety efforts
- Not Qualified
  - Not included in a State or Tribal Safety Plan, no data, no comprehensive plan

### Evaluation Process Education Programs (10%)

- Highly Qualified
  - Projects included in a State or Tribal Safety Plan
  - Data that directly supports requested project
  - Significant Leverage of other funding
  - · Comprehensive approach including 3 or more other Safety efforts
- Qualified
  - Efforts in a current State or Tribal Safety Plan more than 5 years old
  - Some supporting data, included in 1 or 2 other Safety efforts
- Not Qualified
  - Not included in a State or Tribal Safety Plan, no data, no comprehensive plan



### **Common Themes**


- Integration with other Safety entities
  - Projects included in a State or Tribal Safety Plan
  - · Significant leverage with other funding.
- Data, Data, Data
  - Data included in the application that directly supports the requested project
- Comprehensiveness
  - Part of a comprehensive approach to safety including three or more other safety projects.



### Common Themes Cont.

#### • Funding tie breakers

 If the number of applications rated as "highly qualified" exceed the amount of available funding FHWA intends to give priority funding consideration to those applicants that have provided sufficient data that supports the project and shown the project is included in an existing transportation safety plan.





## Program Funding and Award

#### TTPSF

- Limited to 2% of authorized TTP funding
- Maximum funding estimated at \$9,000,000 for FY 2013 and 2014



## Opportunity to comment


- May I at 1:00 pm Eastern Time
- May 8 at 4:00 pm Eastern Time
- Participants can pre-register online at
  - https://www.nhi.fhwa.dot.gov/resources/webc onference/web\_conf\_learner\_reg.aspx?webco nfid=26059
  - <u>https://www.nhi.fhwa.dot.gov/resources/webc</u> onference/web\_conf\_learner\_reg.aspx?webco nfid=26060

### WORK ZONE SAFETY AND MAINTENANCES PRACTICES SPEAKER: SHARON JOHNSON

# Work Zone & Maintenance Practices

Sharon Johnson Safety, Traffic, & ROW Engineer 605-776-1011

Sharon.Johnson@dot.gov



## Manual on Uniform Traffic Control Devices (MUTCD)

Website: http://mutcd.fhwa.dot.gov



### Part 6 MUTCD Temporary Traffic Control (TTC)

The positive guidance of all road users through a work zone on all roadways open to public travel shall be an essential part of highway construction, utility work, maintenance operations, and the management of traffic incidents.

## Why Traffic Control

- A. Required by Federal Law (Section 1A.07 of MUTCD)
- B. Public Safety & Worker Safety
- C. Maintenance of Traffic during construction
- D. Reduce crash potential in work zones

## Why Traffic Control

#### Public and Worker Safety

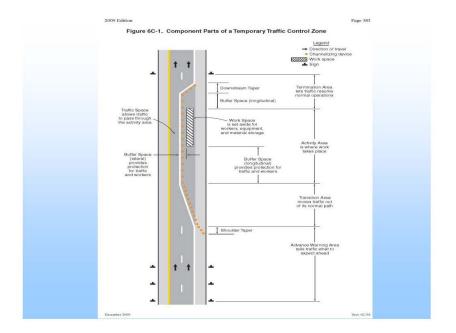
The most important reason for adequate and proper traffic control is to ensure safety to the traveling public as they pass the work zones and for the safety of the workers within the work zones. Keeping the passing vehicles out of the designated work zone and directing them efficiently past the construction provides this protection to both groups.

## **Pedestrian Safety**

If the TTC zone affects the movement of pedestrians, adequate pedestrian access and walkways shall be provided. If the TTC zone affects an accessible and detectable pedestrian facility, the accessibility and detectability shall be maintained along the alternate pedestrian route

# **Components of a Work Zone**

- 1. Advance Warning Area
- 2. Transition Area
- 3. Activity Area
- 4. Termination Area



## **Advance Area**

Table 6C-1. Recommended Advance Warning Sign Minimum Spacing

Road Type	Distance Between Signs**		
	Α	В	С
Urban (low speed)*	100 feet	100 feet	100 feet
Urban (high speed)*	350 feet	350 feet	350 feet
Rural	500 feet	500 feet	500 feet
Expressway / Freeway	1,000 feet	1,500 feet	2,640 feet

Speed category to be determined by the highway agency
 The column headings A, B, and C are the dimensions shown in Figures 6H-1 through 6H-46. The A dimension is the distance from the transition or point of restriction to the first sign. The B dimension is the distance between the first and second signs. The C dimension is the distance between the second and third signs. (The "first sign" is the sign in a three-sign series that is closest to the TTC zone.)

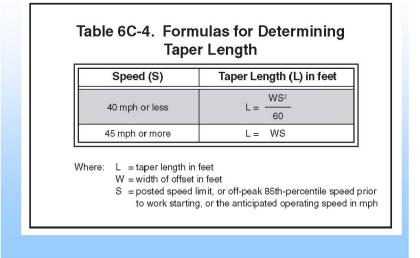
## Tapers

Table 6C-3. Taper Length Criteria for Temporary Traffic Control Zones				
Type of Taper	Taper Length			
Merging Taper	at least L			
Shifting Taper	at least 0.5 L			
	2 8 8 8 9 1			

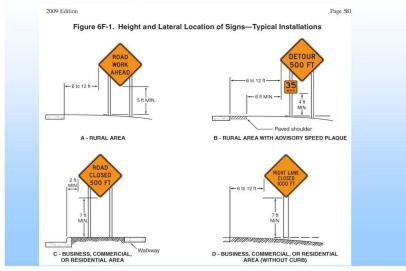
Shifting Taper	at least 0.5 L	
Shoulder Taper	at least 0.33 L	
One-Lane, Two-Way Traffic Taper	50 feet minimum, 100 feet maximum	
Downstream Taper	50 feet minimum, 100 feet maximum	

Note: Use Table 6C-4 to calculate L

## Tapers



## Sign Height & Lateral Location



## Type 1, 2, or 3 Barricades

Slope of Stripes:

Where barricades extend entirely across a roadway, the stripes should slope downward in the direction toward which road users must turn.

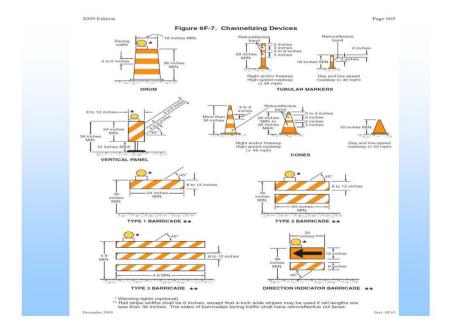
Where both right and left turns are provided, the barricade stripes should slope downward in both directions from the center of the barricade or barricades.

## Type 1, 2, or 3 Barricades

Where no turns are intended, the stripes should be positioned to slope downward toward the center of the barricade or barricades.

## Sign Placement on Type 3 Barricades

Signs mounted on Type 3 Barricades should not cover more than 50 percent of the top two rails or 33 percent of the total area of the three rails.



## **Work Duration**

The five categories of work duration are:

- Long-term stationary is work that occupies a location more than 3 days.
- Intermediate-term stationary is work that occupies a location more than one daylight period up to 3 days, or nighttime work lasting more than 1 hour.

## **Work Duration**

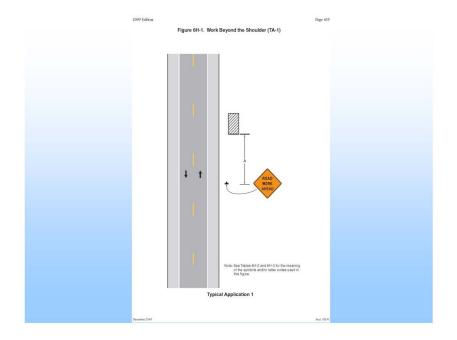
- Short-term stationary is daytime work that occupies a location for more than 1 hour within a single daylight period.
- Short duration is work that occupies a location up to 1 hour.
- Mobile is work that moves intermittently or continuously.

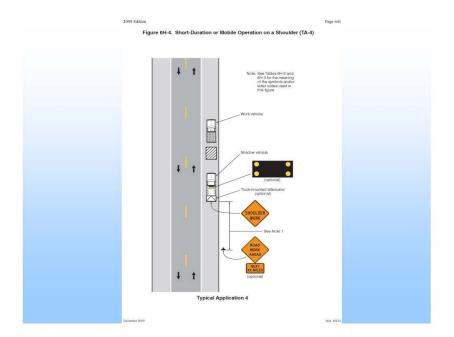
07/09/2012

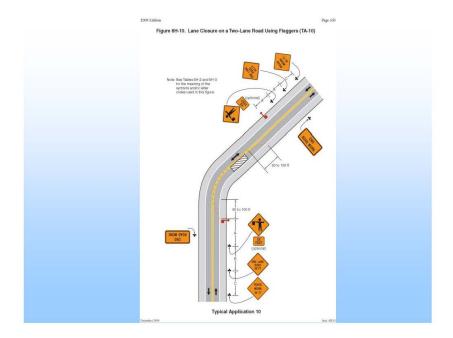
## Typical Applications in the MUTCD

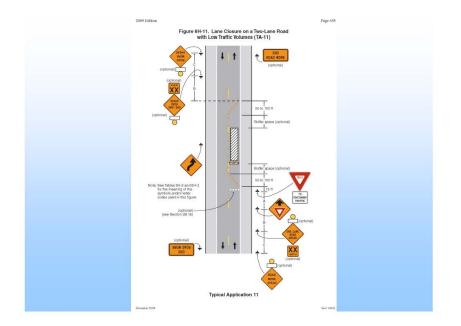
46 layouts for typical work zone operations

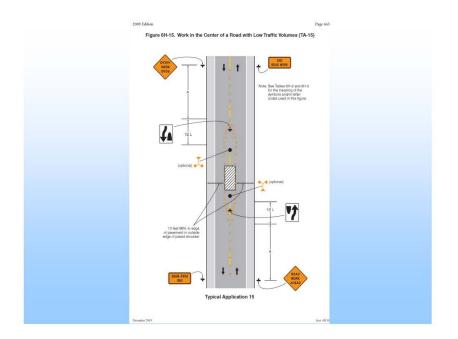
Explanation of layout on opposite page




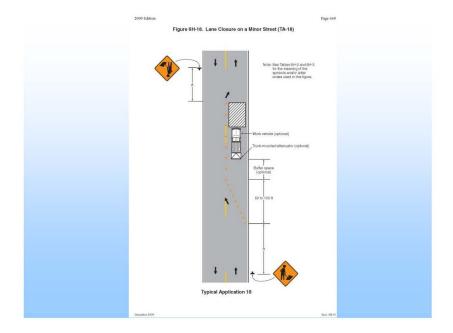


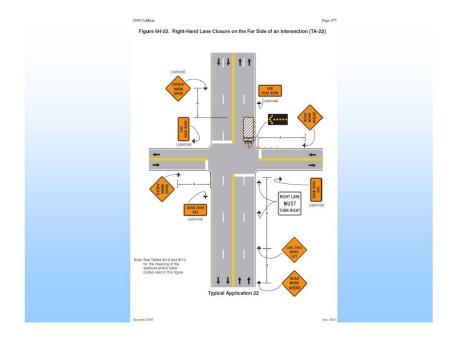


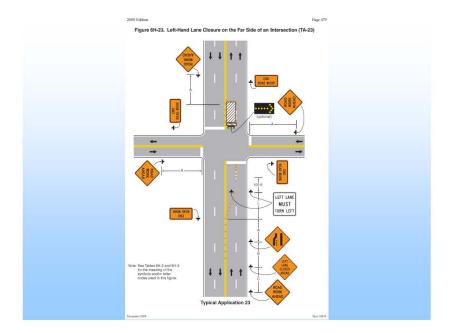


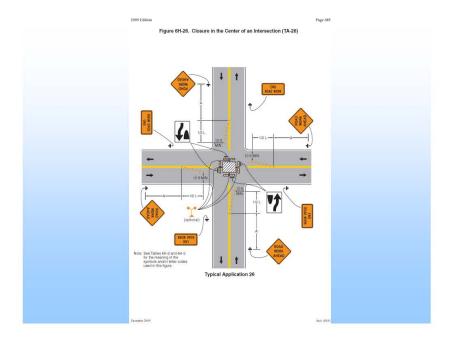


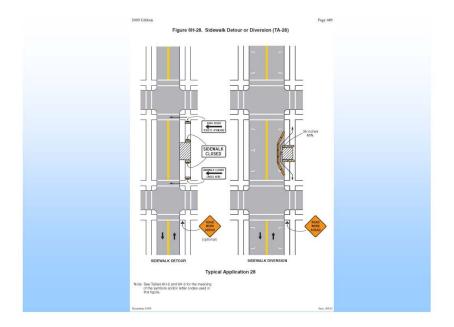




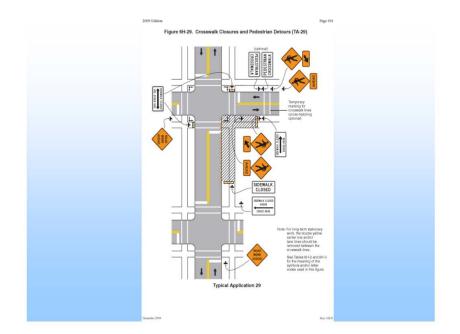


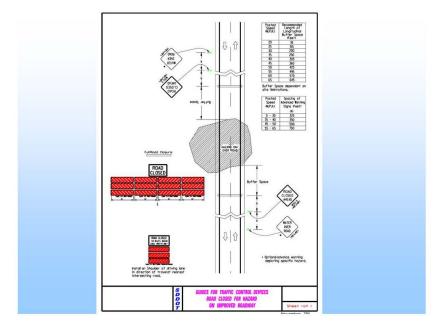


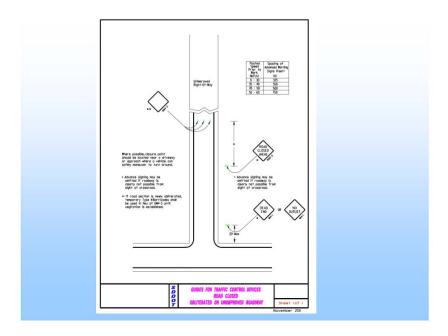




07/09/2012







## **Maintain Traffic Control Devices**



### Maintain Traffic Control Devices



#### **TTC must conform to MUTCD**



#### **Maintain Traffic Control Devices**



### Maintain Traffic Control Devices



#### **Pavement Markings**



Pavement markings shall be maintained along paved roadways in all work zones that are in place for three or more days.

Temporary pavement markings should not be in place for more than 2 weeks unless justified by an engineering study.

### Remove or properly cover signs



### Crashworthy devices required



### Crashworthy devices required



# Flaggers need to be alert



# Flagger Stations



#### Mitigate edge drop-off



#### **ROAD CLOSED TO THRU TRAFFIC**



The ROAD CLOSED TO THRU TRAFFIC sign should be used where traffic detours to avoid a closure some distance beyond the sign, but where local road users can use the roadway to the point of closure. These signs should be accompanied by appropriate warning and detour signing.

#### ROAD CLOSED



The ROAD CLOSED sign shall not be used where road user flow is maintained through the TTC zone or where the actual closure is some distance beyond the sign.

### Button up safety closures



### These people are out there!



#### Provide Access & Information to Pedestrians



#### **Perform Night Reviews**



### **High-Visibility Apparel Required**

Section 6D.03

Standard:

Standard: All workers, including emergency responders, within the right-of-way who are exposed either to traffic (vehicles using the highway for purposes of travel) or to work vehicles and construction equipment within the TTC zone shall wear high-visibility safety apparel that meets the Performance Class 2 or 3 requirements of the ANSI/ISEA 107-2004 publication entitled "American National Standard for High-Visibility Safety Apparel and Headwear" (see Section 1A.11), or equivalent revisions, and labeled as meeting the ANSI 107-2004 standard performance for Class 2 or 3 risk exposure, except as provided in Paragraph 5. A person designated by the employer to be responsible for worker safety shall make the selection of the appropriate class of garment.



#### **High-Visibility Apparel Required**



#### Top Ten List for WZ Safety

- 1. Obey the MUTCD it applies to ALL roadways
- 2. Use crashworthy traffic control devices (NCHRP-350/MASH)
- 3. ADA applies in work zones also
- 4. Make sure the clear zone is clear!
- 5. Don't allow personal vehicles to be parked where the traveling public has the ability to get to
- 6. Follow agency approved traffic control plans

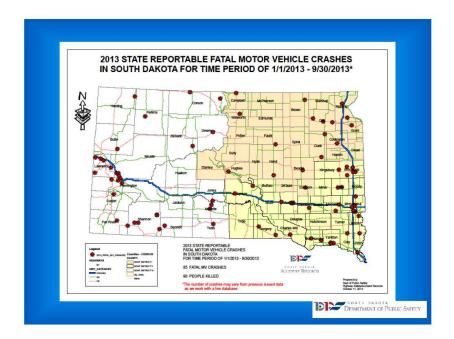
#### Top Ten List for WZ Safety

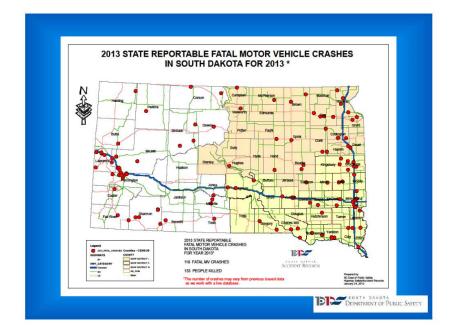
- 7. Document your traffic control set-up and maintain it once its up
- 8. Be sure to "Button Up" the work zone when you leave
- 9. Perform night reviews to ensure that signs are visible and devices and markings provide positive guidance
- 10. Be Seen! Make sure you're visible to traffic, work vehicles, and construction equipment

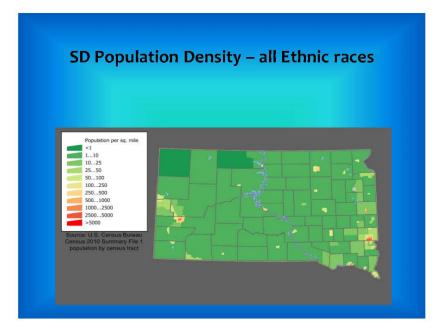



#### UPDATE ON TRIBAL CRASH REPORTING SPEAKER: CHUCK FERGEN

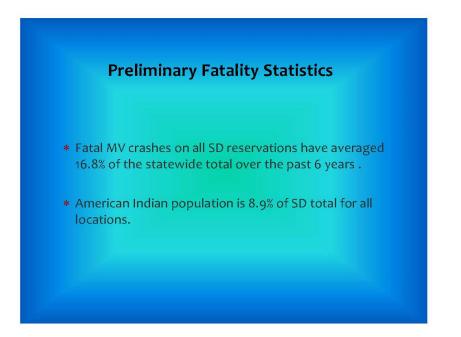




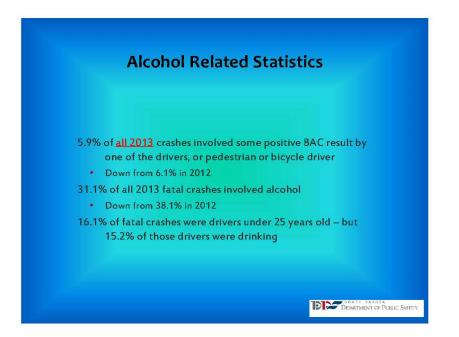


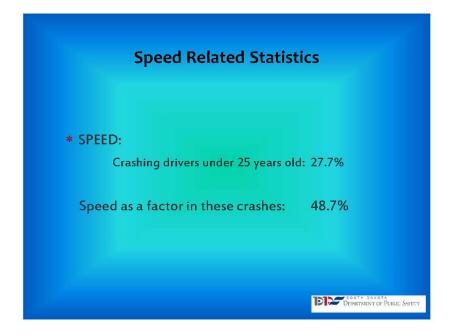













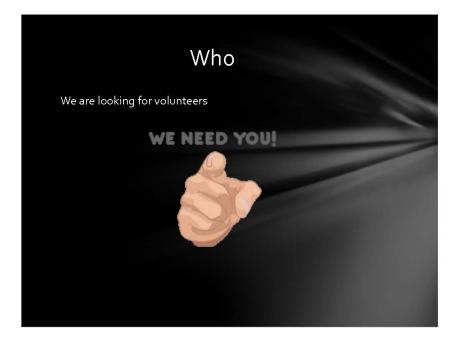




UPDATE ON PROCESS FOR TRIBAL INVOLVEMENT IN COUNTY SIGNING PROJECTS SPEAKER: DOUG KINNIBURGH







	What
Т	ransportation Advisory Council (TAC)
Co	omprised of representation from:
	Federal Highway Administration
	SDDOT (2 members)
	Metropolitan Planning Organizations (MPO)
	Class 1 Cities
	Class 2 & 3 Cities
	Counties (3 members)
	Townships
	American Council of Engineering Companies (ACEC)
	Tribes
	Local Transportation Assistance Program (LTAP)
	Association of General Contractors (AGC)
	Planning Districts
	Legislature/Transportation Commission

#### When

Goal is to have council put together by middle of February and hold an organizational meeting to develop bylaws and determine top priorities.

Council would determine the frequency of future meetings, length of service on the council, and selection process for new members.





# **County Wide Signing Projects**

Doug Kinniburgh Local Government Engineer SD Department of Transportation



Federal Highway Administration Adopted New Reflectivity Guidelines Outlined in the Manual for Uniform Traffic Control Devices (MUTCD)



#### **MUTCD** Compliance Dates

January 17, 2013 – All sign posts located in the clear zone must be crashworthy

June 13, 2014 – All government entities must implement and use a sign assessment method

December 31, 2019 – Use of required horizontal alignment warning signs






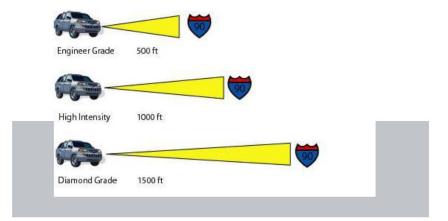
## **DOT Signing Projects**

• Signs not allowed by state law or local ordinance will be removed

- SDDOT Review of delineation and object markers
  - Delineators at Outside radius of curves
  - Delineators at Non-recoverable slopes
  - Delineators at intersections along approach radii
  - Object markers for any hazard within 10' of shoulder (12' of white stripe?)



#### **Retroreflectivity?**







#### Management Method

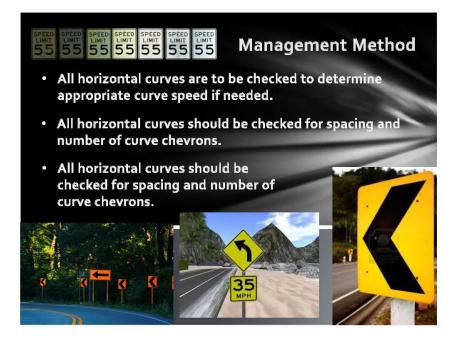
 Signs are to be checked for proper break away/crashworthy devices. If there are none the sign post shall be replaced.



• All longitudinal and horizontal locations of existing signs will be checked and if warranted moved to correct location.









2/4/2014





2/4/2014










# **DOT Signing Projects**

 Local Ordinances/Resolutions may be needed for non-MUTCD compliant signs – ie., MINIMUM MAINTENANCE ROAD – TRAVEL ATYOUR OWN RISK" or "NO FISHING AT BRIDGE"

- Signs not allowed by state law or local ordinance will be removed
- SDDOT Review of delineation and object markers
  - Delineators at Outside radius of curves

Delineators at Non-recoverable slopes

- Delineators at intersections along approach radii
- Object markers for any hazard within 10' of shoulder (12' of white stripe?)













#### DOT Signing Projects <u>What is considered a "hazard"?</u>

- pipe equal to or larger than 30" in diameter
- steep slopes (steeper than 4:1)
- trees
- drainage devices
- boulders
- any other fixed object that is not easily removed from the clear zone.







2/4/2014





19





2/4/2014







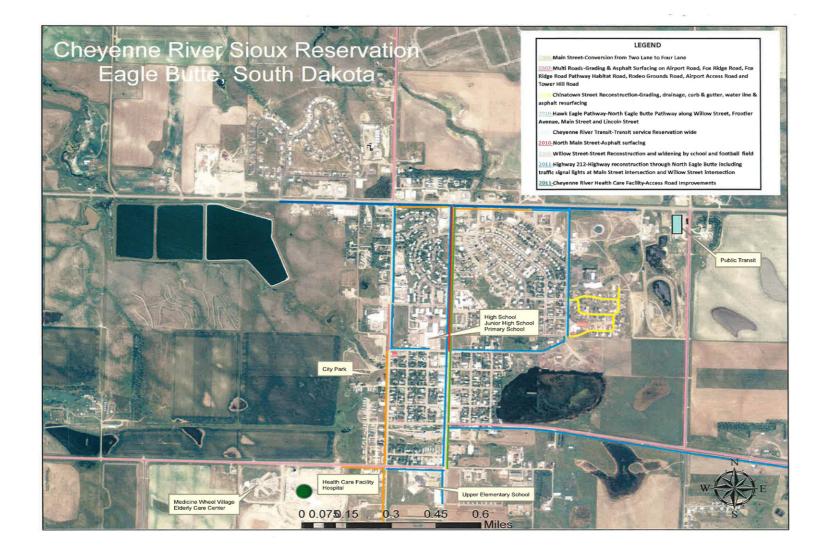


# **APPENDIX D**

# HANDOUTS

# APPENDIX D HANDOUTS

MAP OF CHEYENNE RIVER SIOUX RESERVATION	D-3
NARRATIVE—ROSEBUD OLD TOWN II AND IV	D-4
OFFICE OF FEDERAL LANDS HIGHWAY—STRATEGIC TRANSPORTATION SAFETY PLAN TOOLKIT FOR TRIBAL GOVERNMENTS	D-6
STRATEGIC HIGHWAY SAFETY PLAN FOR INDIAN LANDS	D-8
FEDERAL HIGHWAY ADMINISTRATION—CIVIL RIGHTS: GLOSSARY OF TERMS FOR DOJ/FHWA A JOINT TECHNICAL ASSISTANCE ON THE ADA TITLE II REQUIREMENTS TO PROVIDE CURB RAMPS WHEN STREES RPADS OR HIGHWATERS ARE ALTERED THROUGH RESURFACING	D-12
FEDERAL HIGHWAY ADMINISTRATION—CIVIL RIGHTS: DEPARTMENT OF JUSTICE/DEPARTMENT OF TRANSPORTATION JOINT TECHNICAL ASSISTANCE ON THE TITLE II OF THE AMERICANS WITH DISABILITIES ACT REQUIREMENTS TO PROVIDE CURB RAMPS WHEN STREETS, ROADS, OR HIGHWAYS ARE ALTERED THROUGH RESURFACING	D-15
NATIVE AMERICAN SCENIC BYWAY	D-18



# SDDOT 2014 TRIBAL SAFETY SUMMIT Ft. Randall Casino January 29-30, 2014

## NARRATIVE

### ROSEBUD OLD TOWN II & IV

Phase I was the Rosebud Community Streets Project was funded as a High Priority Project in Sec. 1934 of Subtitle G with the passage of P.L. 109-59, SAFETEA-LU in Aug 21, 2005. Phase I was completed in 2011.

Phase II & IV Rosebud Old Town started in 2012 for CC Curb & Gutter, Surfacing, & Miscellaneous. It removed the existing surface and recycled the base by crushing and mixing material blends; did grading and drainage; poured sidewalks and driveway pads; installed adjusted manholes to be compatible with leverage; and laid two lifts of asphalt paving material.

The Safety component included installing some drop inlets for better drainage; sidewalks to keep pedestrians off the road.

Interstate Engineering, Inc.; drafted the design and provided construction monitoring; Rosebud Concrete, Inc. was the construction subcontractor. This consisted of 2.1 miles in the community of Rosebud, SD.

### SWIFT BEAR HOUSING STREETS

This routine construction project of surface renovation of: some sidewalks, drainage, drop inlets, and manholes. New construction of some sidewalks and complete street construction of asphalt surfacing material.

The Safety component included installing new sidewalks to match with old existing ones. .

June 2010 was the signing of the Agreement with the FHWA as a direct funded Tribe. This was the first construction Project contracted with the FHWA.

Some new tasks was for the Tribe to research and complete the: environmentals, right of ways, THOP, culturals, etc,

Interstate Engineering, Inc. drafted the design; Rosebud Concrete, Inc. was the construction subcontractor; and Aaron Swan & Associates, Inc. provided the construction monitoring

This consisted of 2.1 miles in the tribal community of Swift Bear and around White River, SD.

### White River (nursing home) Health Care Center.

The total Project consisted of new Safety construction and construction compliance for State facility certification.

New Safety construct consisted of a new asphalt parking lot with stripping, sidewalks, and installing signs. Trees were removed for better night illumination around the sidewalk. New signs erected to display disability parking.

Facility certification consisted of pouring concrete parking pads for the vendors to unload their supplies; and also install a new sidewalk exit into the facility.

Aaron Swan & Associates, Inc. drafted the design and provided construction monitoring. Rosebud Concrete, Inc. was the construction subcontractor.

This nursing home construction Project is located in White River, SD.

### **SD HIGHWAY 63**

This is a County road belonging to the Mellette County Commissioners and serves: three school districts,

The tribal Road Maintenance Program patched 250 pot holes in three years along this six mile highway. The Tribe submitted two discretionary applications on behalf of the County, and two as Partnership applications for construction.

Previously this Highway had a base blotter that once had 250 deep pot holes and deteriorated shoulders, no traffic signs, and deep sloping shoulders.

The Tribe constructed 6.02 asphalt surfacing, rumble strips, highway pavement stripping, new

Traffic signs, extended drainage for piping, an 3-inch asphalt pavement surface. Also changed the approaches from a 3-1 slope to a 5-1 slope to a less steeper slope.

Aaron Swan & Associates, Inc. drafted the design and provided construction monitoring. Duininick Inc. was the construction subcontractor. This highway Project is located in NW Mellette County.

### **TWO STRIKE BRIDGE**

Originally built in 1965. April 2010 this bridge had a Sufficiency Rating of 48.4%, September 2013 was 29.1%. Renovations rate 50 – 80%, and Replacement rate below 50%. October 7, 2013 the GPRO, BIA Area Director temporarily closed this bridge to the traveling public as a Safety precaution. Aaron Swan & Associates, Inc. drafted a Quick Fix design and Rosebud Concrete, Inc. was the construction contractor. December15, 2013 Aaron Swan & Associates, Inc. wrote the Tribe that this bridge is structurally sound and recommends to open up for passage. January 23, 2014 the Tribe sent an electronic Application into the National Bridge Program for Replacement. Safety for the traveling public and mostly the school buses was the number priority to get this Bridge constructed. Today, waiting approval for the Tribe's FHWA application.

END

# **Office of Federal Lands Highway**

# Location: <u>Home > Programs > MAP-21 > TTP > Safety Funds</u> > STSP Toolkit

# Strategic Transportation Safety Plan Toolkit for Tribal Governments

## Introduction

A Strategic Transportation Safety Plan is a document that communicates the story of transportation safety in your communities and how you will address transportation safety needs in these communities. A plan should cover all relevant travel modes (roads, trails, marine, air) and should not be focused on the requirements of funding sources, but on a comprehensive strategy that will address your Tribe's transportation safety goals.

There are many different ways to approach the development of a Strategic Transportation Safety Plan; this toolkit is just one example. Its use is optional and intended as an aid in the planning process. We believe with these tools, you can develop your own plan in many cases, but realize you may want to hire a consultant to help. We'll update this toolkit later in the year, especially as we begin to receive examples of completed plans.

To help you develop a Strategic Transportation Safety Plan, we've developed a toolkit that includes several resources:

- <u>Strategic Transportation Safety Plan Template</u>
- <u>Roadway Safety Contacts and Data sources</u>
- Additional Safety Resources
- <u>Request for Proposal Template (RFP)</u>

## **Strategic Transportation Safety Plan Template**

This template includes 8 elements that should to be identified during the planning process: an Introduction; your Tribe's Vision; Safety Partners; your Process; your Existing Efforts; a Data Summary; Emphasis Areas; and finally, Evaluation and Implementation. By completing these elements, you will describe how to strategically save lives and prevent serious injuries on your transportation networks. <u>Download the attachment</u> if you'd like to use this template as the basis for your planning document.

## **Roadway Safety Contacts and Data Sources**

flh.fnwa.dot.g ov/programs/ttp/safety/stsp-toolkit.htm

This list will aid you in contacting external partners for their participation and/or access to the data they manage. The participation of partners is critical in the development of a strategic transportation safety plan. Elected officials can be your champion; getting their support early in the process will help ensure that you have the means to have a successful plan, and engage their support in its implementation. It is also important to identify an individual or group that will be compelled to improve transportation safety and take ownership of the plan itself; your champion will ensure plan development and work towards implementation. Equally important is the formation of partnerships across disciplines and organizations. Partners to consider include: leadership, legal departments, law enforcement, fire departments, emergency medical services, search & rescue, planning departments, transportation departments, and schools. Your safety partners should be able to assist in acquiring data, analyzing data, selecting emphasis areas, developing safety strategies, and/or implementing the final plan.

## **Additional Safety Resources**

This page contains a number of useful publications, websites, and a recorded webinar on the development of Tribal Transportation Safety Plans are available to provide information on transportation safety planning processes and strategies. A link to Strategic Highway Safety Plans developed by every State Government is also found here.

For more information on Tribal Transportation Safety Plans, please contact Adam Larsen at 360-619-7751.

For information on the Tribal Transportation Program Safety Funds, please contact Russell Garcia at 202-366-9815.

## **Request for Proposals (RFP) Template**

Strategic Transportation Safety Plans are most effective when developed by the agency that will be charged with its implementation. However, this template includes standard language to use if requesting consultant services. It identifies the essential work elements to be included in the plan so that your final product meets or exceeds federal requirements. In addition, it identifies a scoring system that includes items you may want to look for when evaluating proposals and that should be monitored during the planning process, including costs, timelines and deliverables, through the plan's completion.

Web Policies: Privacy Policy | Accessibility

Page last updated: January 10, 2014. Last certified: July 2013. Questions or Comments? <u>Contact the Web Team</u>

flh.fhwa.dot.gov/programs/ttp/safety/stsp-toolkit.htm

### 1/28/2014


STRATEGIC HIGHWAY SAFETY PLAN FOR INDIAN LANDS


# Introduction

Tribal Transportation Management System Fribal Transportation Management System (SMS)
Strategic Highway Safety Plan for Indian Lands
Mission
Vision
Goal
Background
Emphasis Areas

### Tribal Transportation Management System (SMS) **Mission Statement**

The Tribal Transportation Safety Management System (SMS) aims to implement effective transportation safety programs to save lives while respecting Native American culture and badition by fostering communication, coordination, collaboration, and cooperation.





# TRIBAL TRANSPORTATION SAFETY MANAGEMENT SYSTEM

Establishment of a Steering Committee
 Implementation Activities
 Development of Tribal Specific Safety Plans
 Safety Data Collection and Analysis
 Education and Training

2

### 1/28/2014

### TRIBAL TRANSPORTATION **SAFETY MANAGEMENT SYSTEM**

Bistablishment of a Steering Committee
Implementation Activities (Cont)
Development of Safety Programs and Funding Source Jast
Establishing Tribal Safety Program
Measuring Success
Safety Summits

# Strategic Highway Safety Plan for Indian Lands

Emphasis Areas
 Decision Making Process
 Goal - Develop a system that will support the decision making process for safety policies and project selections

Goal - Develop data collection procedures that will encourage coordination with other entities and establish a data collection process and storage to be used in project decision-making.

## Strategic Highway Safety Plan for Indian Lands

Emphasis Areas
 Run Off The Road Crashes
 Goal - Identify cost effective strategies that reduce unintentional lane departure and alert driver should a departure occur.


Goupart Protection / Child Restraint
 Goal - Increase the use of Occupant Protection to
 the National Standard

### 1/28/2014

# Strategic Highway Safety Plan for Indian Lands Finphasis Areas (Cont) Alcohol/Drug impaired Driving Goal - Decrease alcohol related crashes to the National Standard. Other Driver Behavior and Awareness Goal - Develop and implement programs to curb hazardous driving behavior.

# Strategic Highway Safety Plan for Indian Lands Emphasis Areas (Cont) Drivers Under the Age of 35 Coal Reduce tablics of drivers under the age of 35 to national standard.

Pedestrian Safety
 Coal - Reduce pedestrian fatalities



### U.S. Department of Transportation **Federal Highway Administration** 1200 New Jersey Avenue, SE Washington, DC 20590 202-366-4000

# **Civil Rights**

## **Civil Rights**

## Glossary of Terms for DOJ/FHWA Joint Technical Assistance on the ADA Title II Requirements to Provide Curb Ramps When Streets Roads or Highways are Altered Through Resurfacing

This glossary is intended to help readers understand certain road treatments referenced on page 2 of the DOJ/FHWA Joint Technical Assistance on the ADA Title II Requirements to Provide Curb Ramps When Streets Roads or Highways are Altered Through Resurfacing. The definitions explain the meaning of these terms from an engineering perspective and are provided in the order in which they appear in the Technical Assistance document.

### Treatments that are considered alterations of the road surface

**Reconstruction** – Reconstruction refers to removing all or a significant portion of the pavement material and replacing it with new or recycled materials. This may include full-depth reclamation, where the pavement surface is demolished in place and new pavement surface is applied. In addition, reconstruction may also include grinding up a portion of the pavement surface, recycling it and placing it back, and then adding a wearing surface, such as in cold in-place asphalt recycling. Reconstruction often includes widening or geometrical changes to the roadway profile.

**Rehabilitation** – Rehabilitation refers to significant repairs made to a road or highway surface, including activities such as full slab replacement, filling voids under slabs (slabjacking), widening, and adding additional structural capacity.

**Open-graded surface course** – Open-graded surface course, also known as "open-graded friction course," involves a pavement surface course that consists of a high-void, asphalt concrete mix that permits rapid drainage of rainwater through the course and off the shoulder of the road. The mixture consists of either Polymer-modified or rubber-modified asphalt binder, a large percentage of one-sized coarse aggregate, and a small amount of fibers. This treatment prevents tires from hydroplaning and provides a skid-resistant pavement surface with significant noise reduction.

**Microsurfacing** – Microsurfacing involves spreading a properly proportioned mixture of polymer modified asphalt emulsion, mineral aggregate, mineral filler, water, and other additives, on a paved surface. Microsurfacing differs from slurry seal in that it can be used on high volume roadways to correct wheel path rutting and provide a skid resistant pavement surface.

http://www.fhwa.dot.gov/civilrights/programs/doj fhwa ta glossary.cfm

Thin lift overlays – Thin lift overlays are thin applications of mixtures of hot mix asphalt. Thin lift overlays may also require some milling along curbs, manholes, existing curb cuts, or other road structures to assure proper drainage and cross slopes.

**Cape seal** – A cape seal is a thin surface treatment constructed by applying a slurry seal or microsurfacing to a newly constructed chip seal. It is designed to be an integrated system where the primary purpose of the slurry is to fill voids in the chip seal.

**In-place asphalt recycling** – In-place asphalt recycling is a process of heating and removing around 1-2 inches of existing asphalt and remixing the asphalt with the addition of a binder additive and possible aggregate to restore the wearing surface for placement and compaction. All of this is performed in a train of equipment.

### Treatments that are considered maintenance of the road surface

Crack filling and sealing – Crack filling and sealing involves placing elastomeric material directly into cracks in pavement.

**Surface sealing** – Surface sealing involves applying liquid sealant to pavement surface in order to stop water penetration and/or reduce oxidation of asphalt products. Sand is sometimes spread over liquid to absorb excess material.

Chip seals – Chip Seals involve placing graded stone (chips) on liquid emulsified asphalt sprayed on pavement surface. The surface is rolled to enable seating of chips.

**Slurry seal** – Slurry seals involve spraying a mixture of slow setting emulsified asphalt, well graded fine aggregate, mineral filler, and water on the pavement surface. It is used to fill cracks and seal areas of old pavements, to restore a uniform surface texture, to seal the surface to prevent moisture and air intrusion into the pavement, and to improve skid resistance.

Fog seals - Fog seals are a type of surface sealing.

Scrub sealing – Scrub sealing is type of surface sealing

**Joint crack seals** – Joint crack seals are usually associated with concrete pavement. This work consists of routing and cleaning existing cracks and joints and resealing to prevent water and non-compressibles from entering into the pavement joints and subgrade materials.

**Joint repairs** – Joint repairs are usually associated with concrete pavement. This work consists of selectively repairing portions of the pavement where the slabs are generally in good condition, but corners or joints are broken. The depth of the patch could be full depth or partial depth.

**Dowel retrofit** – Dowel retrofits are usually associated with concrete pavement. This work involves the installation of dowel bars connecting slabs in existing pavements. Pavement with dowel bar retrofits can have life extensions of as much as 20 years. Its application is almost exclusively on high-speed Interstate highways.

**Spot high-friction treatments** – Spot high-friction treatments involve using epoxy based resin liquids as a binder for an aggregate with high-friction properties. These are used in locations where drivers are frequently braking and the pavement surface has less resistance to slipping.

http://www.fhwa.dot.gov/civilrights/programs/doj fhwa ta glossary.cfm

**Diamond grinding** – Diamond grinding involves using a gang saw to cut grooves in the pavement surface to restore smoothness and eliminate any joint faulting.

**Pavement patching** – Pavement patching involves selectively repairing portions of the pavement where the slabs are generally in good condition, but corners or joints are broken. The depth of the patch could be full depth or partial depth.

Page last modified on February 3, 2013.

http://www.fhwa.dot.gov/civilrights/programs/doj\_fhwa\_ta\_glossary.cfm

U.S. Department of Transportation **Federal Highway Administration** 1200 New Jersey Avenue, SE Washington, DC 20590 202-366-4000

# **Civil Rights**

# **Civil Rights**



**U.S. Department of Justice** Civil Rights Division Disability Rights Section



U.S. Department of Transportation Federal Highway Administration

# Department of Justice/Department of Transportation Joint Technical Assistance<sup>1</sup> on the Title II of the Americans with Disabilities Act Requirements to Provide Curb Ramps when Streets, Roads, or Highways are Altered through Resurfacing

Title II of the Americans with Disabilities Act (ADA) requires that state and local governments ensure that persons with disabilities have access to the pedestrian routes in the public right of way. An important part of this requirement is the obligation whenever streets, roadways, or highways are *altered* to provide curb ramps where street level pedestrian walkways cross curbs.<sup>2</sup> This requirement is intended to ensure the accessibility and usability of the pedestrian walkway for persons with disabilities.

An alteration is a change that affects or could affect the usability of all or part of a building or facility.<sup>3</sup> Alterations of streets, roads, or highways include activities such as reconstruction, rehabilitation, *resurfacing*, widening, and projects of similar scale and effect.<sup>4</sup> Maintenance activities on streets, roads, or highways, such as filling potholes, are not alterations.

Without curb ramps, sidewalk travel in urban areas can be dangerous, difficult, or even impossible for people who use wheelchairs, scooters, and other mobility devices. Curb ramps allow people with mobility disabilities to gain access to the sidewalks and to pass through center islands in streets. Otherwise, these individuals are forced to travel in streets and roadways and are put in danger or are prevented from reaching their destination; some people with disabilities may simply choose not to take this risk and will not venture out of their homes or communities.

Because resurfacing of streets constitutes an alteration under the ADA, it triggers the obligation to provide curb ramps where pedestrian walkways intersect the resurfaced streets. See *Kinney v. Yerusalim*, 9 F 3d 1067 (3rd Cir. 1993). This obligation has been discussed in a variety of technical assistance materials published by the Department of Justice beginning in 1994.<sup>5</sup> Over the past few

http://www.fhwa.dot.gov/civilrights/programs/doj fhwa ta.cfm

years, state and local governments have sought further guidance on the scope of the alterations requirement with respect to the provision of curb ramps when streets, roads or highways are being resurfaced. These questions have arisen largely due to the development of a variety of road surface treatments other than traditional road resurfacing, which generally involved the addition of a new layer of asphalt. Public entities have asked the Department of Transportation and the Department of Justice to clarify whether particular road surface treatments fall within the ADA definition of alterations, or whether they should be considered maintenance that would not trigger the obligation to provide curb ramps. This Joint Technical Assistance addresses some of those questions.

### Where must curb ramps be provided?

Generally, curb ramps are needed wherever a sidewalk or other pedestrian walkway crosses a curb. Curb ramps must be located to ensure a person with a mobility disability can travel from a sidewalk on one side of the street, over or through any curbs or traffic islands, to the sidewalk on the other side of the street. However, the ADA does not require installation of ramps or curb ramps in the absence of a pedestrian walkway with a prepared surface for pedestrian use. Nor are curb ramps required in the absence of a curb, elevation, or other barrier between the street and the walkway.

### When is resurfacing considered to be an alteration?

Resurfacing is an alteration that triggers the requirement to add curb ramps if it involves work on a street or roadway spanning from one intersection to another, and includes overlays of additional material to the road surface, with or without milling. Examples include, but are not limited to the following treatments or their equivalents: addition of a new layer of asphalt, reconstruction, concrete pavement rehabilitation and reconstruction, open-graded surface course, micro-surfacing and thin lift overlays, cape seals, and in-place asphalt recycling.

### What kinds of treatments constitute maintenance rather than an alteration?

Treatments that serve solely to seal and protect the road surface, improve friction, and control splash and spray are considered to be maintenance because they do not significantly affect the public's access to or usability of the road. Some examples of the types of treatments that would normally be considered maintenance are: painting or striping lanes, crack filling and sealing, surface sealing, chip seals, slurry seals, fog seals, scrub sealing, joint crack seals, joint repairs, dowel bar retrofit, spot high -friction treatments, diamond grinding, and pavement patching. In some cases, the combination of several maintenance treatments occurring at or near the same time may qualify as an alteration and would trigger the obligation to provide curb ramps.

### What if a locality is not resurfacing an entire block, but is resurfacing a crosswalk by itself?

Crosswalks constitute distinct elements of the right-of-way intended to facilitate pedestrian traffic. Regardless of whether there is curb-to-curb resurfacing of the street or roadway in general, resurfacing of a crosswalk also requires the provision of curb ramps at that crosswalk.

http://www.fhwa.dot.gov/civilrights/programs/doj fhwa ta.cfm

 $<sup>\</sup>underline{1}$  The Department of Justice is the federal agency with responsibility for issuing regulations implementing the requirements of title II of the ADA and for coordinating federal agency compliance activities with respect to those requirements. Title II applies to the programs and activities of state and local governmental entities. The Department of Justice and the Department of Transportation share responsibility for enforcing the requirements of title II of the ADA with respect to the public right of way, including streets, roads, and highways.

<u>2</u> See 28 CFR 35.151(i)(1) (Newly constructed or altered streets, roads, and highways must contain curb ramps or other sloped areas at any intersection having curbs or other barriers to entry from a street level pedestrian walkway) and 35.151(i)(2) (Newly constructed or altered street level pedestrian walkways must contain curb ramps or other sloped areas at intersections to streets, roads, or highways).

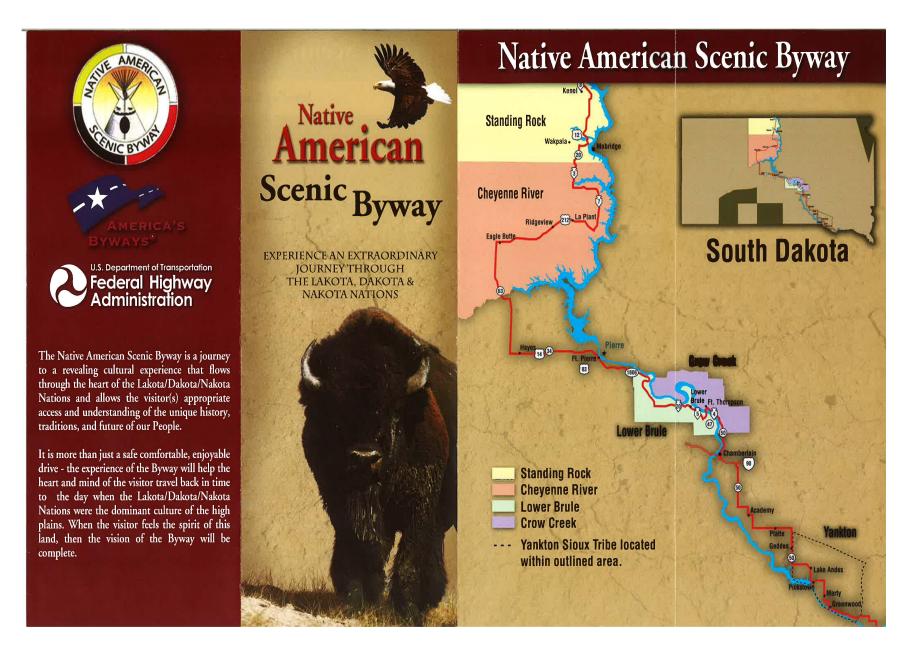
3 28 CFR 35.151(b)(1).

4 2010 ADA Accessibility Standards, section 106.5.

5 See 1994 Title II Technical Assistance Manual Supplement, Title II TA Guidance: The ADA and City Governments: Common Problems; and ADA Best Practices Tool Kit for State and Local Governments: Chapter 6, Curb Ramps and Pedestrian Crossings under Title II of the ADA, available at <u>ada.gov</u>.

Page last modified on June 28, 2013.

http://www.fhwa.dot.gov/civilrights/programs/doj\_fhwa\_ta.cfm



#### Tribes on the Native American Scenic Byway **Crow Creek Sioux Tribe Standing Rock Sioux Tribe** Visitors are welcome to travel the 86 mile route through the Standing Rock Reservation. Grand vista's present the Missouri River and Lake Oahe along the same routes traveled by Lewis and Clark, Sakakawea, and Chief Sitting Bull. The route gives access to authentic cultural The Crow Creek Indian Reservation is rich in history and natural impressive beanty, homeland to the Hunkpati Dakota Oyate. Today, Crow Creek Sioux Tribal members are descendants and relatives of all bands of the Great Sioux Nation. experiences and history of the Dakota, Lakota, and Nakota people along with casino entertainment, excellent food and lodging, and outdoor The reservation was established by executive order following what was activities known as the Dakota Minnesota Uprising in 1862. Fort Thompson Points of interest: was established as a prison camp for exiled Dakota and Winnebago, · Grand River Casino and Standing Rock Monument those who survived the largest mass execution in America's history, Indian Police Memorial Bay Marina when 38 Dakota men were hung at Mankato. Make the Spirit of the Sitting Bull Monument Sitting Bull's Burial Site Circle Monument a stop on your tour; it was dedicated June 1, 2002, · Jedediah Smith Monument · Fort Yates Military Guardhouse in memory of the Dakota whose lives were taken at Fort Thompson St. Elizabeth Mission & Standing Rock Buffalo Pasture from 1863-1866. Hare Monument · Lewis & Clark Interpretive Wakpala School Botanical Hiking and Biking Trail Visit our lands and see areas noted in the Lewis and Clark journals, · Prairie Knights Casino, (Tribal School System) such as the "Sioux Crossing of the Three Rivers," a neutral territory Resort and Marina Fort Manuel Lisa Historic near Crow Creek, Wolf Creek and Campbell Creek, where enemy Trading Post Replica Holy Hills of the Mandan Indians tribes would not attack one another while crossing. Another natural feature noted in the journals, is the largest naturally occurring total Standing Rock Scenic Byway Program bend in any river system in the U.S. 1341 92nd Street • Fort Yates, ND 58538 • Ph: 701-854-8033 • Fax: 701-854-3061 www.standingrockbyway.org Two lakes are within the reservation, Lake Sharpe noted for its clean, clear swimming water and Lake Francis Case known for its excellent fishing. See the Big Bend Dam, take a buffalo tour, see historic sites, observe wildlife and nature at its finest. Visitors are welcome to public **Cheyenne River Sioux Tribe** places on the reservation. Camping and motel accommodations are available. **Crow Creek Sioux Tribe** PO Box 50 • Fort Thompson, SD 57339 • Ph: 605-245-2221 • Fax: 605-245-2470 • brandonsazue@hotmail.com The people of the Cheyenne River Sioux Tribe welcome you to our Reservation; we are home to four of the seven bands of the Teton Sioux of the Seven Council Fires (Oceti Sakowin): namely the Mnicoujou, O'ohenumpa, Itazipco and Siha Sapa. Our 2.8 million acre reservation is blessed with an abundant and diverse array of wildlife, including the sacred buffalo, elk, white-tail and mule deer, pronghorn antelope, prairie dogs, wild turkey, black-footed ferret, with the golden and bald eagles (being our connection to the Creator - Wakan Tanka). The Lower Brule Sioux Tribe Spirit of a Nation Tours is also available from May through September. The Native American Scenic Byway and the Lewis Clark Trail draws the visitor to our reservations, but to better understand our culture and rich history, please stop and visit with our people. It is impossible to learn about our culture in 15 minutes. If you have any questions all you We are the Kul Wicasa Oyate (Lower Brule Sioux Tribe), a band of the Lakota Nation. We warmly welcome visitors to our homeland along have to do is ask (please do so respectfully). Mni Sose, the Missouri River, a place of endless recreational and educational opportunities and unforgettable experiences Chevenne River Sioux Tribe Game, Fish and Parks - Tourism Division The Native American Scenic Byway winds through the valley breaks and broad river terraces of the Reservation, now and then rising to the East Hwy 212 • PO Box 590 • Eagle Butte, SD 57625 • Ph: 605-964-7812 • Fax: 605-964-7811 • crstgfp@lakotanetwork.com river bluffs, with their spectacular views of the Missouri reservoirs and the vast grasslands that extend west over the horizon to the Black Hills. Join us here for education and adventure: hiking trails, wildlife and cultural tours, buffalo and elk preserves, traditional arts and crafts, fishing, Yankton Sioux Tribe hunting, boating, the Golden Buffalo Casino, and miles of stunning scenery.

Stay in a tipi in our Lakota camp, visit an Arikara earthlodge, and walk in the steps of Lewis and Clark at the Narrows Historical Interpretive Area in the Big Bend of the Missouri River. The Buffalo Interpretive Center, on one of the Tribe's buffalo pastures along the Byway just seven miles southeast of Ft. Pierre, offers visitors a glimpse into the life and traditions of the Lakota people, past and present. The gift shop offers craft items made by local artisans. For more information, visit us on our website at www.lbst.org.

> Lower Brule Sioux Tribe Tourism Office 187 Oyate Circle • Lower Brule, SD 57548 • Ph: 605-473-0561 • Fax: 605-473-0563 tourism@brule.bia.edu

The Yankton Sioux Indian reservation is located in the Southeast corner of the State of South Dakota on the Native American Scenic Byway.

To enter the Native American Scenic Byway (NASB) from the south or east one will begin at the Standing Bear Bridge on the Missouri River. The NASB travels from Niobrara, NE through the Yankton Sioux reservation and takes you to the "Doorway of the Great Sioux Nation" along the Lewis & Clark Trail in South Dakota.

Tours can be arranged by phone and range from attending Annual Dakota Song & Dance events, trails, historical sites, buffalo herds, music festivals, pageants, nature, cultural, tipi camping, river rides and more.

The tourism season begins in late Spring and continues until early Fall. For tours and lists of annual events, contact the Yankton Sioux Tribal Tourism Association at (605) 384-5200 or 384-3275.

Yankton Sioux Tribal Tourism Association

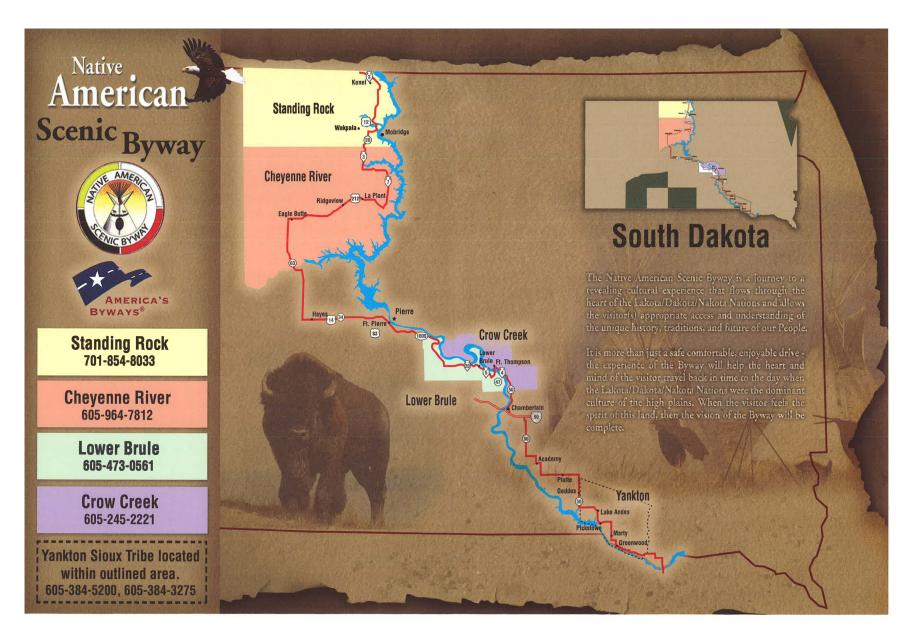
Ģ

<u>i</u>9

	TENCE AN EXTRAORDINARY J The Lakota, Dakota & Nak	
Areas o	f Interest	Pow-Wow Events
<ul> <li>Holy Hills of the Mandan Indians - Cannonball, ND</li> <li>Prairie Knights Casino &amp; Resort - Fort Yates, ND</li> <li>Standing Rock Lewis &amp; Clark Nature Trail - Fort Yates, ND</li> <li>Sitting Bull Burial Site - Fort Yates, ND</li> <li>Standing Rock Monument - Fort Yates, ND</li> <li>Standing Rock Tourism - Fort Yates, ND</li> <li>Sitting Bull Visitor Information Center - Fort Yates, ND</li> <li>Fort Manual Lisa - Kenel, SD</li> <li>Indian Memorial &amp; Jedediah Smith Historical Monument</li> <li>The Bay Marina &amp; Campground Jed's Landing / Monument - West Mobridge, SD</li> <li>Sitting Bull Monument - West Mobridge, SD</li> <li>Grand River Casino - West Mobridge, SD</li> <li>Grand River Casino - Spirit of a Nation Tours</li> <li>Swiftbird Day School</li> <li>LaPlante</li> <li>Mossman Church</li> <li>Mossman Corrals</li> <li>CRST Game, Fish and Parks Building</li> </ul>	<ul> <li>HVJ Cultural Center</li> <li>Eagle Butte</li> <li>Fort Pierre - Deadwood Trail</li> <li>Verendrye Museum / Fort Pierre Development</li> <li>Fort Bennett (first CRST agency)</li> <li>Fort Pierre Choteau (first fur trading post)</li> <li>Lilly Park (first Lakota encounter w/ Lewis &amp; Clark)</li> <li>Wakpa Sica Reconciliation Place</li> <li>Oahe Pow-wow Grounds</li> <li>Cedar Hill Cemetery</li> <li>Gasey Tibbs Facility</li> <li>Buffalo Interpretive Center</li> <li>Golden Buffalo Casino</li> <li>Lode Star Casino</li> <li>Atta Lakota Museum and Cultural Center</li> <li>St. Joseph's Indian School • Chamberlain, SD 57325</li> <li>Toll Free: (800) 798-3452 • Website: www.aktalakota.org</li> <li>Fort Randall Casino</li> <li>Interpretive Center-Historic Greenwood, SD</li> <li>1858 Treaty Monument-Greenwood, SD</li> <li>Struck By The Ree Monument-Greenwood, SD</li> <li>Lempira Restaurant-Indigenous Foods, Lake Andes, SD.</li> </ul>	<ul> <li>May 31, Memorial Day Powwow - Kenel, SD</li> <li>June 4-5, White Horse Wacipi</li> <li>June 12, Presentation College / Lakota Campus 30th Anniversary Powwow, Tribal Powwow Grounds - Eagle Butte, SD</li> <li>June 14, Flag Day Powwow - Cannonball, ND</li> <li>June 25-27, All Chiefs Powwow - Cherry Creek, SD</li> <li>3rd weekend June - Paha Yamini Powwow - Porcupine, ND</li> <li>June Ihanktonwan Oyate Powwow, Marty, SD</li> <li>July 4 Powwow - Greenwood, SD</li> <li>July 4 Bear Soldier Powwow - McLaughlin, SD July 4 Bear Soldier Powwow - McLaughlin, SD July 9-11, Dupree Community Powwow</li> <li>3rd weekend July - Running Antelope Powwow - Little Eagle, SD</li> <li>August 6-8, 2010 - Annual Fort Randall Traditional Pow-wow, Lake Andes, SD</li> <li>Ist weekend Aug Long Soldier Powwow - Fort Yates, ND</li> <li>2nd weekend Aug Rock Creek Powwow - Bullhead, SD</li> <li>August 20-22, Red Scaffold Community Powwow</li> <li>August 27-29, Cherry Creek Community Powwow</li> <li>Sept. 10-12, Bridger Community Powwow</li> <li>Sept. 17, Running Strong Powwow, Cokata Wiconi Teen Center Sept. 25, Bear Creek Community Powwow</li> </ul>
<ul> <li>CRST Elk Reserve - Spirit of a Nation Tours</li> <li>*Color codes indica</li> </ul>	tte location on map.	US. Department of Hansportation Federal Highway Administration

\*Color codes indicate location on map.

D-20



# **APPENDIX E**

# REPRESENTATIVES FROM CONGRESSIONAL DELEGATION AND TRIBAL, FEDERAL, AND STATE LEADERS

TIM JOHNSON SOUTH DAKOTA

RAPID CITY OFFICE: (605) 341–3990 PO BOX 1098, RAPID CITY, SD 57709 ABERDEEN OFFICE: (605) 226–3440

PO BOX 1554, ABERDEEN, SD 57402 SIOUX FALLS OFFICE: (605) 332-8896 PO BOX 1424, SIOUX FALLS, SD 57101

# United States Senate WASHINGTON, DC 20510-4104

January 29, 2014

WASHINGTON OFFICE: 136 HART SENATE OFFICE BUILDING WASHINGTON, DC 20510–4104 (202) 224–5842 TDD: (202) 224–8279

TOLL FREE 1–800–537–0025 E-MAIL: tim@johnson.senate.gov WEB SITE: http://johnson.senate.gov

Dear friends,

Welcome to the South Dakota Tribal Transportation Safety Summit! I regret that my Senate schedule prevents me from attending today's event in person with you, but I certainly join you in spirit.

Transportation safety is an especially great concern in rural areas like Indian Country and throughout South Dakota. As we all know, motor vehicle accidents are the number one cause of death for too many of our Indian communities. The roads on our reservations are lined with too many of the THINK signs. We must do everything that we can to reverse this horrible trend.

This year, just over \$169,000 of the Federal Highway Administration's Tribal Transportation Program Safety Fund was awarded to five of South Dakota's tribes. These funds will aid the Cheyenne River Sioux, Oglala Sioux, Rosebud Sioux, Sisseton-Wahpeton Oyate, and Yankton Sioux tribes' safety improvements in their efforts to strengthen their tribal transit programs. Additionally, a Transportation Investment Generating Economic Recovery, or TIGER Grant was awarded to the Oglala Sioux Tribe to make improvements along BIA Route 2. I am pleased to see this project progress, as it will ultimately provide better access to the South Unit of the proposed Badlands Tribal National Park.

While much progress has been made in tribal transportation safety, there is still work to be done. Many roads on our reservations still need to be replaced or repaired, for the safety of tribal members and all that use those roads. As Chairman of the Senate Banking Committee and as a member of the Senate Committee on Indian Affairs, I will continue to advocate for Indian Country programs and fight to fulfill the federal government's treaty and trust responsibilities. Thank you again and I hope that everyone has a great conference. I look forward to continuing our work to improve transportation safety in Indian Country.

Thanks again for allowing me to share my thoughts and best wishes for a productive conference!

Sincerely. Tim Johnson

United States Senate

COMMITTEES: APPROPRIATIONS; BANKING, HOUSING, AND URBAN AFFAIRS; ENERGY AND NATURAL RESOURCES; INDIAN AFFAIRS

### SOUTH DAKOTA TRIBAL TRANSPORTATION SAFETY SUMMIT SENATOR JOHN THUNE VIDEO PRESENTATION

Welcome to the 2014 South Dakota Tribal Transportation Safety Summit. I apologize that I am not able to be here in person, but I appreciate the opportunity to address you through this video message.

I know that many of you here today have spent years advocating to improve both transportation infrastructure and safety on our roadways. Your efforts have included promoting important lifesaving measures such as wearing safety belts, the use of child seats, and discouraging distracted and drunk driving. The work you have done and continue to do underscores why this summit is so important.

As a United States Senator, I understand the importance of fulfilling the federal government's treaty and trust responsibilities. In states like South Dakota, with several large land-based tribes located in rural areas, travel to the nearest hospital or school can be a significant distance and often a matter of life and death. Ensuring there is adequate infrastructure in and around our tribal communities is a priority and I am committed to working with you on these important issues.

After being involved in crafting the last three transportation bills, I fully understand the importance these authorizations have for South Dakota's nine tribes and the state of South Dakota. While the last highway reauthorization, MAP -21, sought to increase flexibility and transparency in federal transportation programs while maintaining transportation investment and safety, more still needs to be done.

As Ranking Member of the Senate Commerce Committee and a member of the Senate Finance Committee, I will have the opportunity to work on a significant portion of the next surface transportation reauthorization bill, particularly portions related to safety and financing. I am committed to ensuring our state continues to have a top quality transportation network that connects all areas of South Dakota while keeping all our families safe.

Thank you again for inviting me to be there today. I look forward to hearing the positive results that come from this summit. Keep up the great work.

KRISTI NOEM South Dakota, At-Large 1323 Longworth Building Washington, DC 20515 (202) 225–2801 1–855–225–2801 Email via Website: Noem, House, Gov



COMMITTEE ON AGRICULTURE

COMMITTEE ON ARMED SERVICES

# **Congress of the United States** House of Representatives Washington, DC 20515–4100

January 29th, 2014

Dear Friends,

Thank you for inviting me to attend the 2014 Tribal Transportation Safety Summit. Unfortunately, the House of Representatives is currently in session, leaving me unable to attend. I appreciate to you allowing me to share a few words with you in writing.

I've heard from many of our tribes about the challenges that remain in finding adequate funding to improve on our road conditions and enhancing our rural transit programs. Many communities have cited the lack of adequate road infrastructure as a contributor to lost economic development opportunities as businesses have chosen other locations with better distribution routes. Roads need to be improved to handle the expanded truck traffic brought by the energy boom around us, and extra maintenance for all routes will need to be addressed. Tourism also suffers as visitors can't move easily from one place to another, further limiting opportunities for our communities to become more self-sufficient. For these reasons and more, I agree that transportation issues need attention.

As many of you may know, Congress passed Moving Ahead for Progress in the 21<sup>st</sup> Century (MAP-21) in late 2012. MAP-21 is an eighteen month highway transportation bill that is set to expire in September. I am already working with members of the Transportation Committee to ensure South Dakota priorities are included in the next highway bill. I am hopeful that there will be a long term bill that will address the pressing needs of our highway system.

I commend you for holding this conference to share your concerns and show what has worked in other areas. I look forward to receiving the conference's recommendations and I will keep your thoughts in mind as Congress works to address needed improvements to our nation's infrastructure.

Thank you again for inviting me to attend this important event. I look forward to continuing to work with you in our common goal to improve and expand on quality transportation infrastructure in Indian Country.

Sincerely,

intil rem

Kristi Noem Member of Congress

2310 West 41st Street Suite 101 Sioux Falls, SD 57105 (605) 275–2868

343 QUINCY STREET RAPID CITY, SD 5770 (605) 791–4673 505 12TH STREET, SE WATERTOWN, SD 57201 (605) 878–2868 415 South Main Street Suite 203 Aberdeen, SD 57401 (605) 262–2862

PRINTED ON RECYCLED PAPER

# **Remarks -- 2014 Tribal Transportation Safety Summit**

I want to take this opportunity to thank you for taking time out of your busy schedules to attend this summit and continuing the important discussions on improving transportation safety. Also I want to thank Chairman Flying Hawk and the Yankton Sioux Tribe for hosting this year's summit.

I regret due to the legislative session that I am unable to be with you today. I will especially miss hearing the best practices and success stories from each of the Tribes. That is probably the highlight of the summit for me each year.

There is an old saying that goes "safety doesn't happen by accident" and that's especially true in improving highway safety. Things will not miraculously get better unless we all continue to work together. I know this summit will be an excellent opportunity for sharing new ideas and discussing the on-going issues that we all face.

Best wishes for a successful summit.

DP Biginit

Darin P. Bergquist, Secretary SD Department of Transportation