

DMA Webinar Series

Research Data Exchange (RDE) Open Source Application Development Portal (OSADP)

Gene McHale, PhD, P.E. and Jon Obenberger, PhD, P.E. FHWA Office of Operations Research and Development

February 12, 2015

TODAY'S OVERVIEW

- DMA Program Overview
- Research Data Exchange (RDE)
 - Overview and Demonstration
 - Connected Vehicle (CV) Data Sets
 - Adding Data to the RDE
- Open Source Application Development Portal (OSADP)
 - Overview and Demonstration
 - Submitting Software to the OSADP
- Stakeholder Q&A
 - We can only answer questions related to the ITS DMA program
 - We cannot answer any questions related to the ITS Connected Vehicle Pilot Program



DMA Program Overview

Gene McHale, PhD, P.E. Team Leader, Enabling Technologies FHWA Office of Operations Research and Development



DYNAMIC MOBILITY APPLICATIONS PROGRAM

Vision

- Expedite development, testing, commercialization, and deployment of innovative mobility applications to:
 - maximize transportation system productivity
 - enhance mobility of individuals within the surface transportation system

Objectives

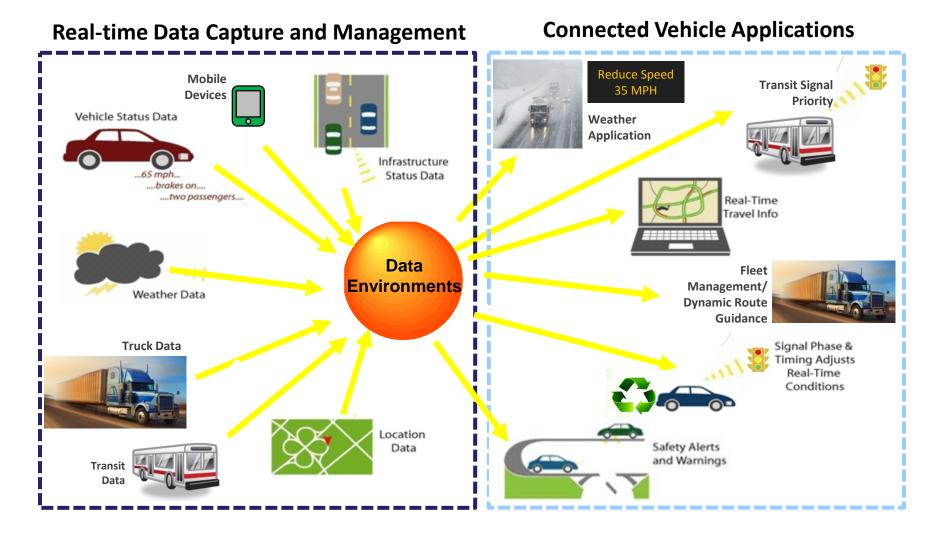
- Create applications using frequently collected and rapidly disseminated multi-source data from connected travelers, vehicles (automobiles, transit, freight) and the infrastructure
- Develop and assess applications showing potential to improve the nature, accuracy, precision and/or speed of dynamic decisions
- Demonstrate promising applications predicted to significantly improve capability of the transportation system
- Determine required infrastructure for transformative applications implementation, along with associated costs and benefits



Research Data Exchange (RDE) Overview

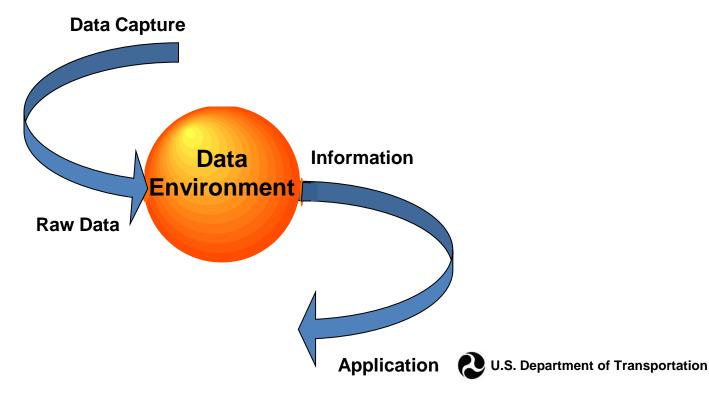


MULTI-SOURCE, MULTI-MODAL DATA FOR CV APPLICATIONS





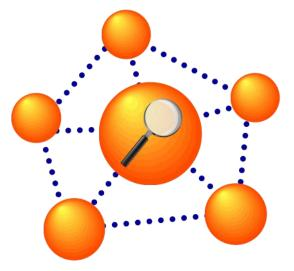
- Data Environment:
 - well-organized collection of data of specific type and quality
 - captured and stored at regular intervals from one or more sources
 - systematically shared in support of one or more applications



7

PURPOSE AND OBJECTIVES OF THE RDE

- Purpose
 - To provide a variety of data-related services that support the development, testing, and demonstration of multi-modal transportation mobility, weather, and environmental applications.
- Objectives
 - Enables systematic data capture from connected vehicles, mobile devices, and infrastructure
 - Performs data quality checks and provides clean, welldocumented data sets
 - Integrates data from multiple sources into data environments



Research Data Exchange (RDE)



DATA HIERARCHY IN THE RDE

- A data environment is a logical collection or grouping of data sets that were obtained under the same contract or agreement. e.g., the "Safety Pilot Model Deployment - One Day Sample" Data Environment
- A data set is collection of data files containing a certain type of data, such as highway detector data or traffic signal timing data or collected message data. e.g., the "Basic Safety Message" Data Set in the "Safety Pilot Model Deployment - One Day Sample" Data Environment
- A data file is an single archived collection of data. It can be text, zip, binary, or other file type. All data files can be downloaded by registered users. e.g., Data File "BsmP1 01" in the "Basic Safety Message" Data Set in the "Safety Pilot Model Deployment One Day Sample" Data Environment



FOR EXAMPLE ...

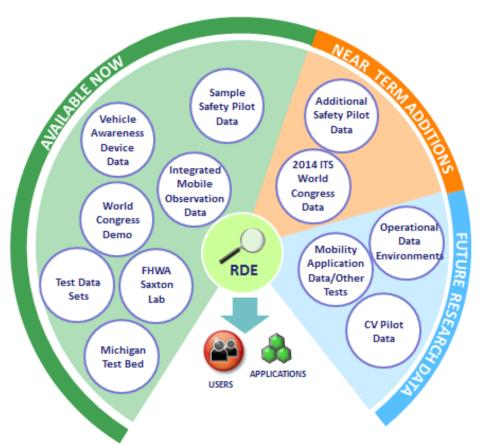
- Data Environment: "Safety Pilot Model Deployment One Day Sample"
- Data Sets in the "Safety Pilot Model Deployment One Day Sample" Data Environment:
 - Basic Safety Message
 - Data Acquisition System 1
 - Data Acquisition System 2
 - Roadside Equipment
 - Weather
- Data Files in the "Basic Safety Message" Data Set:
 - BsmP1 01
 - BsmP1 02
 - BsmP1 03 …
- Plus metadata (documentation) files



Data Environments in the RDE



RDE CONTENT: DATA ENVIRONMENTS



- What data is included in the RDE
 - Real-time and Archived Data
 - Probe Data from Field Tests
 - Data from Research Projects including simulations



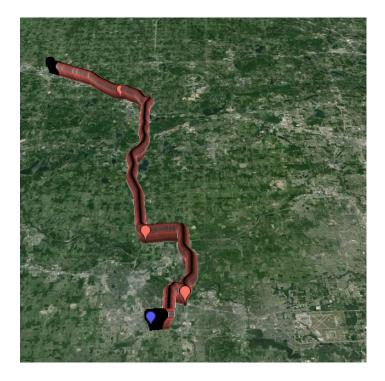
- Probe Message Data. Actual and simulated vehicle trajectories and probe snapshot messages in SAE J2735 format from tests conducted at the Connected Vehicle Test Bed in Novi, MI in 2008, 2009, and 2010.
- Vehicle and Roadside Device Data. Integrated multimodal data from vehicles and roadside sensors from four sites (Seattle, Portland, Pasadena, and San Diego). Data includes light and transit vehicles, incidents, weather, freeway and arterial travel times, and traffic signal data.
- * Connected Maintenance Vehicles. Real-time and archived onboard (GPS/AVL) data from wirelessly-connected snowplows and maintenance trucks operated by Minnesota DOT.
- Basic Safety Messages (BSM) Orlando. BSM data collected every 0.1 second from transit vehicles at the 2011 World Congress Demonstration in Orlando FL.
- BSM Data Leesburg. BSM data collected every 0.1 second from a device in a vehicle in the vicinity of Leesburg, VA.
- * Connected Vehicles and Roadside Device Data. One day of connected vehicle, Roadside Equipment, and contextual weather data from the Safety Pilot Model Deployment in Ann Arbor, MI.



SAFETY PILOT MODEL DEPLOYMENT DATA

Connected Vehicle Data (One-Day Sample) from Ann Arbor, MI

- Data from vehicles with vehicle awareness devices, aftermarket safety devices, retrofit safety devices, and integrated safety devices
- Messages sent and received by Roadside Equipment (RSEs)
- Basic Safety Messages (BSM) defined in the SAE J2735 standard.
- The primary contents of BSM files include:
 - Position (latitude, longitude, elevation)
 - Transmission status
 - Speed and heading
 - Lateral, longitudinal, and vertical acceleration
 - Brake system status, ABS status, traction control status





ARCHIVED AND REAL-TIME MAINTENANCE VEHICLE DATA

- Minnesota DOT maintenance vehicles
- Location, road weather, and engine data via:
 - Archived downloadable files for specified time intervals.
 - Real-time feed from the RDE using a downloadable file that enables the user to receive the data records as they arrive.
- Example data elements:
 - Vehicle latitude and longitude
 - vehicle direction and speed
 - External vehicle lights on or off
 - Windshield wipers on or off
 - Surface and air temperature
 - Precipitation status
 - Type of granular or liquid material being spread



FUTURE DATA ADDITIONS

- Additional Data from Safety Pilot Deployment
- * Data from 2014 ITS World Congress
 - Queue Length Data and CV Data
 - Weather Data Demonstration
- Additional Mobility Projects:
 - DMA Program Prototype deployments (e.g. IDTO, INFLO, FRATIS)
 - Prototype Operational Data Environment (ODE)
- Links to additional connected vehicle related data
 - e.g. Weather Data Environment (WxDE)



New Data Scheduled for Release 2.2

- Connected Vehicle and Queuing Data from the ITS World Congress in Detroit in September 2014
 - Nine connected vehicles circled the convention hall
 - Basic Safety Messages (BSMs) from the instrumented vehicles
 - Queue counts (including CVs) collected manually by lane at one approach to a signalized intersection
 - Signal Phase and Timing (SPaT) messages from 17 instrumented intersections around the convention center
 - Traveler Information Messages broadcast by Roadside Units



New Data Scheduled for Release 2.2

- Road Weather Data from Belle Isle Demo at the 2014 ITS World Congress
 - Slippery conditions created artificially on road surface
 - Road weather-related observation data from vehicles such as wiper status, temperature, and humidity
 - Anti-lock brake system (ABS) and Traction Control System (TCS) activations
 - Advisory warnings issued in vehicles



RDE'S DATA FILES



U.S. Department of Transportation 19

RDE CONTENT: FEATURES

- Advanced Search Capabilities
- Multiple File Download Capability
- FAQs
- External Links
- Contact Information
- Standard Metadata documentation
- Map of Data Location
- Registered Research Projects
- Sample Data Files

U.S. Department of Transportation Federal Highway Administratio	n				
RESEARCH DATA EXCHANGE					
Home Data	About	-			
SEARCH DATA	<u>Search Data</u> >>				
Start Date:		eters			
Please Select Tags:	Tags: N/A [Explore tags]				
Dota Type Facility Frequency		i c: No tags are curre l e: OR (<u>What's this?</u>)	ntly selected;	tag search lo	gic cannot be constructed for your view.
▶ Location	Data Set				
Search Clear	108 items found,	displaying 1 to 10. [F	irst/Prev] 1,	<u>2,3,4</u> ,	<u>5 , 6 , 7 , 8 [Next / Last]</u>
Tag Usage Mode: © OR © OR_AND © AND What's this? Explore tags	Title	Data Environment	Start Date	End Date	Description
Winds & Unix Explore tags	efinition	Pasadena	2011-09-01	2011-10-31	The 01Network data set includes the Pasadena Highway Network file and Highway detector location file in ArcGIS format. The Highway Network is based on a NAVTEQ Q4/2010 sourced network for the City of Pasadena, California.

	Research Projects 0 10 10 items pu					
Title	Project Owner	Date Created	Description	Keywords		
Scott's Pasadena test project	Scott Smith	2012-10-31	A test project. A test project. A test project. A test project. A test project. A test project. A test project. A test project. A test project. A test project. A test project. http://www	highway gis network		
C Test Project	Jim Larkin	2012-10-22	Lorem ipsum dolor sit amet, consectetur adipiscing elit. Nulla metus justo, cursus et viverra eu, consectetur vel tellus. Fusce vel neque vel neque conque rhoncus et at ligula. Nam tempus faucibus odi	test data travel_information		
C RDE ProjectRDE ProjectRDE Project	oneOfMany1 user last name	2013-08-14	RDE ProjectRDE ProjectRDE ProjectRDE ProjectRDE ProjectRDE ProjectRDE ProjectRDE ProjectRDE ProjectRDE Project	test2		
osaman research test 10	Saman Yahoo	2012-11-14	resolve the width issue on "Change Password" make it consistent with other pages hide Project Team Project member information will be here. Project Subscribers Project subscriber information	test1 test2		
ORESEARCH - Regression Testing	testing testing	2014-01-09	Weather and maintenance vehicle engine status data from Minnesota * One-day of performance data for over 2700 connected vehicles from Safety Pilot Model Deployment in Ann Arbor, MI New RDE Features:	rde research		

- Data Privacy
 - RDE data sets are free of any private or sensitive data
- Data Ownership
 - USDOT owns the distribution rights for the data:
 - Signed agreements from data providers
 - Public domain
- Evaluation
 - Established systematic evaluation of RDE
 - Data quality and conformance to policy
 - Usefulness



How to Use the Research Data Exchange

(A Demonstration)



RDE WEBSITE





The data sent from the Integrated Mobile Observation (IMO) project provided by MnDOT is saved as archive files. The registered users can download the RDE API client application and receive the real-time data.

WELCOME TO THE RESEARCH DATA EXCHANGE

The Research Data Exchange (RDE) is developed as a transportation data sharing system that promotes sharing of both archived and real-time data from multiple sources (including vehicle probes) and multiple modes. This new data sharing capability will better support the needs of ITS researchers and developers while reducing costs and encouraging innovation.

The primary purpose of the DCM (Data Capture and Management) Research Data Exchange is to provide a variety of data-related services that support the development, testing, and demonstration of multi-modal transportation mobility applications being pursued under the USDOT ITS Dynamic Mobility Applications (DMA) Program and other connected vehicle research activities. Data accessible through the Research Data Exchange will be well-documented and freely available to the public. The vision of the DCM Program is to enhance current operational practices and transform future transportation systems management through the active acquisition and systematic provision of integrated data from infrastructure, vehicles, and travelers. This data is available to researchers, application developers, and others.

www.its-rde.net/

- RDE is the connected system of data environments supporting application research and development for connected vehicle applications
- Currently all data is archived at USDOT within the RDE; in the future other data will be archived outside of USDOT and federated with the RDE
- RDE website has been built and hosted by IndraSoft



Adding Data to the RDE

Jon Obenberger, PhD, P.E. Senior Transportation Research Engineer FHWA Office of Operations Research and Development



IDENTIFYING AND ADDING DATA TO THE RDE

- New data sets are added to the RDE as they become available:
 - From other USDOT projects
 - From outside submissions

RESEARCH DATA EXCHANC	3E	Home	Data	About 🛛 純 (0) cburnie
Contact Us				Feedback
Name:	Gene McHale]		Contact Us
Email:	gene.mchale@dot.gov]		External Links
Subject:]		FAQ
Description:	A			

Data Submission Process

- ITS researchers are invited to submit data sets to the RDE Data Administrator
 - using the "Contact Us" link under the "About" pull-down menu.
- USDOT assesses potential data:
 - Value
 - Quality
- When a data environment passes these criteria, RDE management adds the data to the RDE.



WHAT DATA SHOULD BE ADDED?

- The RDE program is exploring making data available from:
 - Traditional and non-traditional sources
 - Probe data integrated with traditional data sources
 - Connected vehicle application testing
- Potential Data sources include:
 - connected vehicles (e.g., automobiles, buses, trucks, fleets)
 - mobile devices (e.g., cell phones, nomadic data loggers)
 - infrastructure-based sensors (e.g., loop detector, traffic cameras)

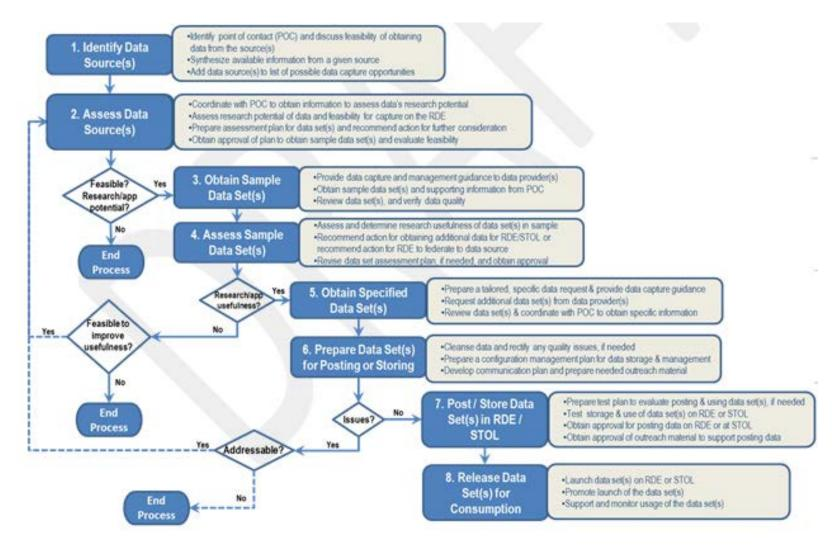


EXPECTATIONS WHEN DATA IS POSTED?

- Data should be of sufficient:
 - Quantity (e.g., data types to support analysis)
 - Value
 - Quality
- Data made available should be:
 - Easy to find (logical data organization and naming conventions)
 - Accessible
 - Well-documented (Provision of metadata and other documents)
 - Reliable (elimination of quality or privacy issues)



PROCESS FOR EVALUATING AND PREPARING NEW DATA FOR INCLUSION IN THE RDE





Key Aspects of Each Phase of Process

- Engage data providers to identify data sources and assess the data source's content. Decide if data source(s) have research/application potential.
- Explore the data by obtaining a sample, and assess the sample for its research value. Decide if data sample will be of sufficient value to continue capture effort.
- Obtain complete data sets. Decide on structure for the data. Prepare the data for public posting or secure storage.
- Post the data and release for public access.



Dale Thompson ITS Joint Program Office Dale.Thompson@dot.gov

Gene McHale, PhD, P.E. FHWA Office of Operations Research and Development Gene.McHale@dot.gov

Jon Obenberger, PhD, P.E. FHWA Office of Operations Research and Development Jon.Obenberger@dot.gov



Open Source Application Development Portal (OSADP) Overview

www.itsforge.net

Jon Obenberger, PhD, P.E. Senior Transportation Research Engineer FHWA Office of Operations Research and Development



WHAT IS THE OSADP?

 Purpose: To develop, operate and maintain an open source portal the will enable stakeholders to collaborate on application development

Objectives:

- Collaborative development cultivates and promotes a friendly and collaborative community
- Transparency mechanism to ensure that application development is transparent and broadly available
- Reusability promote the reusing of software wherever possible
- Provide complete application package



OSADP FEATURES

- Application download page
- Information on new applications
- Forums for community discussions
- Resources to use applications & OSADP
 - Developer uploader guide
 - FAQ's
- Platform to test (GitHub) applications before posting
- Application Submittal (e.g., upload, collaboration, proposal)



CURRENTLY AVAILABLE TOOLS & APPLICATIONS

- LA-FRATIS 1.0: LA-Gateway FRATIS project application
- DFW-FRATIS 1.0: Dallas-Fort Worth FRATIS project application
- Cross-Town Improvement Project Drayage Optimizing 1.0: Optimization algorithm to improve drayage operations
- Trajectory Converter Analysis (TCA) 2.3: Processes trajectory data from flat file or simulation (VISSIM, PARAMICS) to create Basic Safety Messages (BSM), Probe Data Messages (PDM), Japanese ITS-Spot Messages or European Cooperative Awareness Message (CAM) Messages
- Performance Measurement Application 1.0: Processes trip-based trajectory data into performance measures



APPLICATION EXAMPLE: THE TCA

- Trajectory Converter Analysis (TCA) 2.3:
 - User Guide (over 30 pages long)
 - Source code (Python) for the program
 - Readme.txt file (e.g., Description, System Requirements, Documents)
 - Release-notes.txt file detailed description of each version of the TCA
 - License.txt Apache License notification with description and website
 - Attribution.txt List of all key contributors to the software
 - Sample Data Files:
 - TCAinput.xml Sample input control file for program
 - Strategy.xml Sample strategy file for the program
 - Regions.xml Sample regions file
 - RSE_location.csv Sample RSE placement file.



OSADP – TOOLS TERMS OF USE

- All OSADP applications are required to have an Open Source License
- Required terms of use for applications on OSADP are captured in Apache 2.0 Open Source License
- Other Open Source Licenses will be considered on a case-by case basis and will consider restrictions unique to each application and expected users
- All OSADP users must adhere to the terms and conditions in license specific to each application



OSADP – TOOLS TERMS OF USE

- Required open source terms and conditions captured within recommended Apache 2.0 Open Source License:
- Allows:
 - Download and use for free
 - Incorporate software in proprietary package you create
 - Make changes without having to resubmit as open source
- Limits:
 - May not redistribute without proper attribution
 - Must include License in any redistribution including software/tool
 - Must document which files were modified in any new distribution
 - Must not use any Trademarks or Logos stating or implying FHWA or any organization endorses software/tool



OSADP – FUTURE TOOLS AND APPLICATIONS

- Currently Under Review:
 - CV Retrofit Safety Device (RSD) kits
 - Pikalert 4.0 check and report road weather conditions
 - Response, Emergency Staging, Communications, Uniform Management and Evacuation (R.E.S.C.U.M.E.)
 - Integrated Dynamic Transit Operations (IDTO)
 - Intelligent Network Flow Operations (INFLO)
 - Signal Phase and Timing (SPaT)
- Future Additions:
 - DMA Applications:
 - Enable Advanced Traveler Information Systems (ATIS)
 - Multi-Modal Intelligent Traffic Signal Systems (MMITSS)
 - Mobile Devices



OSADP – WHO CAN SUBMIT TOOLS?

- Anyone can submit software, tools or applications for consideration (e.g., testing, license, documentation)
- Priority on first posting software and tools developed on ITS Program sponsored projects
- Other software, tools or applications are encouraged to be submitted and will be evaluated on case-by-case basis



OSADP – TOOL SUBMISSION GUIDELINES

- Required:
 - Source code
 - Web ready documentation (e.g, 508 compliant files)
 - README file (e.g., version number, description, install instructions)
 - License open source license file
 - Notes files features to release, description of data inputs & outputs
 - Documentation or links to (e.g., ConOps, architecture, configuration management plan, installation and users instructions)
- Optional:
 - Test or sample files to run with the software
 - Attribution file



OSADP DEMO WALKTHROUGH

- Registration and Login
- Downloading Applications
- Submitting Applications
- Resources and Tools
- Community Forums
- Getting Help



OSADP Demo



Stakeholder Q&A

DMA Program

Kate Hartman, Program Manager, ITS Joint Program Office (202) 366-2742, Kate.Hartman@dot.gov

Webinar Speakers

Jon Obenberger <u>Jon.Obenberger@dot.gov</u> Gene McHale <u>Gene.McHale@dot.gov</u>

DMA Website

http://www.its.dot.gov/dma/

