Navigation Data Integration Framework

Teresa Parks

Mobile Spatial Data Branch, GIS Coordinator

Clint Padgett

Mobile Spatial Data Branch, Chief

Jeff Lillycrop

ERDC, Civil Works Technical Director


Navigation RARG - Mobile, AL

March 27, 2013



US Army Corps of Engineers
BUILDING STRONG

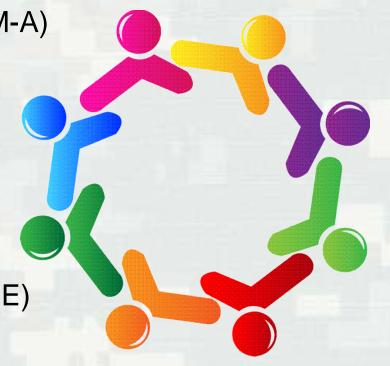




NDIF Steering Committee

Jessica Burton-Evans (CESPN-PM-A)

- Allen Churchill (CEPOA-CO-O)
- Dylan Davis (CESAD-PDO)
- Chris Frabotta (CESWG-OD-N)
- Karen Garmire (CENWP-EC-C)
- Steve Jones (CEMVD-PD-KM)
- Jeff Lillycrop (CEERD-HV-T)
- Rich Lockwood (CELRP/HQUSACE)
- Doug McDonald (CEIWR-NDC)
- Clint Padgett (CESAM-OP-J)
- Teresa Parks (CESAM-OP-J)
- Rich Thorsen (CENAD-PD-OR)





Presentation Outline

1. NDIF: What is the need and what is it?

2. Phases: What's included?

3. Benefits: How will this help you and what impacts will it have?



Coastal Working Group Survey

26 Data Use Questions

	Office Symbol	Division	District	What types of coastal projects do you have? (i.e. shoreline protection, beach nourishment, shallow draft harbors, deep draft harbors, recreation, environmental restoration. etc.)	
	LRC, LRB	Great Lakes and Ohio River Division	Buffalo, Chicago	shoreline protection, beach nourishment, shallow draft harbors, deep draft harbors, recreation, environmental restoration, confined disposal facilities, navigation channels dredging projects	
	LRE		Detroit	Shore protection, Re-hab of Navigation Structures (Shallow and Deep Draft, Sediment Transport Studies, Dredged Sediment Placement Studies, Inner Harbor Wave Analyses, FEMA Flood Elevation Determination, Lawsuit Defense Studies	
I	NAE	North Atlantic Division	New England	Shoreline protection and inundation prevention, coastal structure repair, beach nourishment, shallow draft harbors, deep draft harbors, recreation, environmental restoration, confined disposal facilities, navigation channels dredging projects	
	NAN		New York	shoreline protection (storm damage reduction), beach nourishment, shallow draft harbors, deep draft harbors, ecosystem restoration, intrscoastal waterways, breakwaters, coastal inlets	
I	NAP		Philadelphia	Hurricane and Storm Damage Reduction projects (including 10 beach nourishment projects), coastal structures (seawalls, jetties, revetments), shallow draft navigation, submerged breakwaters, environmental restoration	
I	NAB		Baltimore	Shoreline Protection; Beach Nourishment; Shallow draft navigation, environmental restoration, Sand bypassing	
l	NAO		Norfolk	Storm damage reduction, ecosystem restoration, beach renourishment, shallow and deep draft navigation projects	
	SAW	South Atlantic Division	Wilmington	Shoreline protection, beach nourishment, deep draft harbors, shallow draft channels, and environmental restoration.	
	SAW		Charleston	Shoreline protection, beach nourishment, deep draft harbors, shallow draft channels, and environmental restoration.	
	SAS		Savannah	Deep Draft Navigation Harbors, Beach Renourishment, Environmental Mitigation/Restoration, Dredged Material Disposal Areas, Shallow Draft Waterways, Flood Damage Reduction	
I	SAJ-EN		Jacksonville	All of the above.	
	SAJ-PD		Jacksonville	all of the above, mainly shore protection with beach nounshment. hard structures used to a lesser extent. current construction of hard structures is to maintain beach fill in place. Navigation projects include both deep and shallow draft navigation and Intat Coastal Waterway. Navigation: deep draft harboat 5 major cities and various shallow draft projects as well as the Gulf and Atlantic lutar Coastal Waterways.	
	SAM		Mobile	Shoreline protection, beach nourishment, deep draft navigation harbor, restoration.	
	MVN	Mississippi Valley Division	New Orleans	Beneficial Use, Marsh restoration and protection, shoreline protection, Freshwater and sediment diversions, deep draft navigation channels, locks, gates, barrier island restoration, hydrologic restoration, sediment trapping, sand mining, sand management	
	swg	Southwestern Division	Galveston	Coastal projects in SWG include coastal storm damage reduction, ecosyste restoration, deep-draft and shallow-draft navigation, and flood risk management. The coastal storm damage reduction project also takes into consideration a recreation aspect.	
I	SPL	South Pacific Division	Los Angeles	All of the above including shoreline protection, storm damage reduction, navigation, recreation, ecosystem restoration.	
	SPN		San Francisco	Shore Protection, Flood Control, Shallow Draft Harbor, Deep Draft Harbors, Environmental Restoration	
	NWP	Northwestern Division	Portland	ep draft and shallow draft navigation channels, rubblemound jetty navigati rances, small boat harbors, riverine and estuary pile dike systems, shoreli sion and protection, open water dredged material disposal sites, vironmental restoration, shoreline/coastal flooding	
l	NWS		Seattle	Shallow draft harbors, deep draft harbors, environmental restoration, beach nourishment	
	POA	Pacific Ocean Division	Alaska	shore protection, deep draft navigation, shallow draft harbor, flood damage reduction	
I	РОН		Hawaii	shoreline protection, beach nourishment, shallow draft harbors, deep draft harbors	
£					

2 Summary
Spreadsheets
Compiling Input
from
21 Coastal
Districts

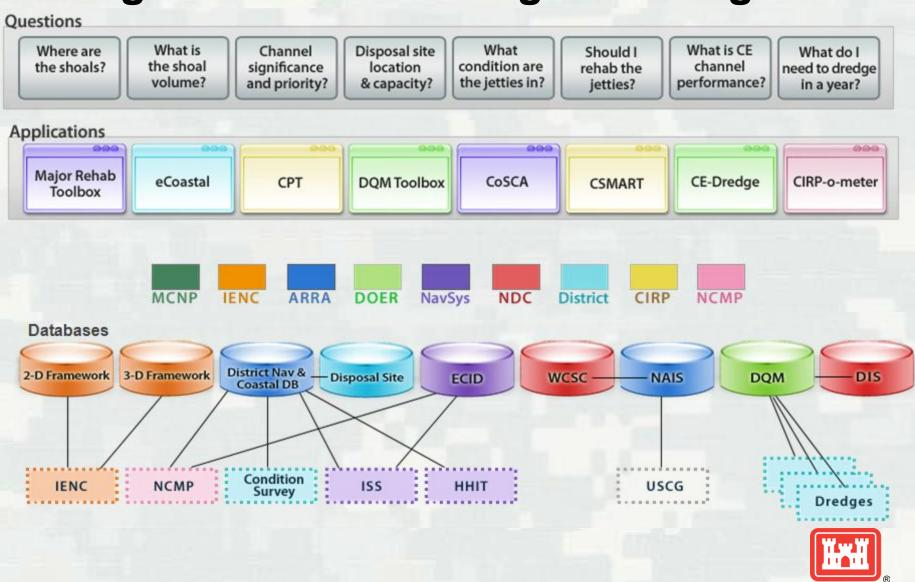
				Beach Profiles		
Office Symbol	Division	District	Sources of Data	Problems Encountered	Related Data Needs	
LRC, LRB	Great Lakes and Ohio River Division		SHOALS	SHOALS - inconsistent coverage due to turbidity and breaking waves		
		Buffalo, Chicago	in-house surveys contract Contractors.	Inconsistent datum		
LRE		Detroit	D&M	Inconsistent datum	Denser coverage around harbor	
NAE North Atlantic			SHOALS/CHARTS	SHOALS/Charts - inconsistent coverage due to turbidity and breaking waves		
		New England	in-house surveys contract			
NAN			In house (survey Branch)	timeliness of data collection		
		New York	Contract Engineering Staff	increasing costs difficulty in getting immediate post-storm profiles (for model calibration)		
		New York	Local University	profiles (for model calibration)	LIDAR vs. short profiles	
				environmental windows (not completing profiles)		
			Contractor, in-house	accuracy in surf zone	technologies that develop accuracy surveying the surf zone	
NAP		Philadelphia	non-Federal sponsor (DE)			
NAB		Baltimore	University (Stockton) A-E	Control issues on occasion		
NAO		Norfolk	Local sponsor, Local Universities			
SAW	South Atlantic Division	Wilmington	Annual monitoring 2 projects.			
	DIVISION		University	incorrect equipment setup		
SAW		Charleston	State of South Carolina contractor			
SAS		Savannah	Construction Contractor Surveys	Reliability due to potential conflict of interest		
			In-House Survey Crews	Due to the large tidal range, it is difficult to get both hydrographic and topographic surveys during a reasonable time frame.		
SAJ-EN		Jacksonville	AE's, In-house	none		
SAJ-PD		Jacksonville				
SAM		Mobile	Lidar, In-house Bathymetric Survey, State databases	Inconsistent vertical datums. Issues with post processing.		
MVN	Mississippi Valley Division	New Orleans				
SWG	Southwestern Division	Galveston				
SPL	South Pacific Division		hydrographic and nearshore surveys	datum conversions, accuracy	Data to Produce Accurate Beach Profiles,	
			Old Corps and BEB records	not geo-referenced	long-term records that are geo-referenced	
		Los Angeles	Old County records	ambiguous alignment and zero location	need frequent enough capture seasonal and long-term trend	
			BEACON/SANDAG Organization of Local GoVt	inconsistent datums (vertical) and local datums	Comparing historic beach profiles with current profiles and LIDAR	
			Survey Contractors	Datums	Datums; transect reference point	
SPN		San Francisco	NOAA Coast & Geodetic Survey	Variability in survey techniques or assumptions	Risk and Uncertainty	
			USGS Surveys	Poor understanding of the true accuracy of various survey techniques	Lidar capable software and computer power	
	Northwestern		In-house staff			
NWP	Northwestern Division	Portland	in-house crew, contractor State governments, local agencies	some datum and control issues	more regional coverage needed after storms	
		Portland	State governments, local agencies photogrammetric methods, lidar	ground control setup expensive		
			District		Post-storm monitoring surveys of erosional	
NWS		Seattle	WA Dept. Ecology	Data is unavailable without requesting	hotspots	
			Contract surveyor	survey control.	new monuments and tide gaging to update old monuments	
POA		Alaska		vertical datum changed relative to survey due glacial rebound/and or sea level rise	one manufalls	
	Pacific Ocean Division		A/E Contracts	Cost is extremely high in remote locations.	In-house resources and tools would be beneficial.	
РОН		Hawaii		Datum issues.		

Summary of Needs

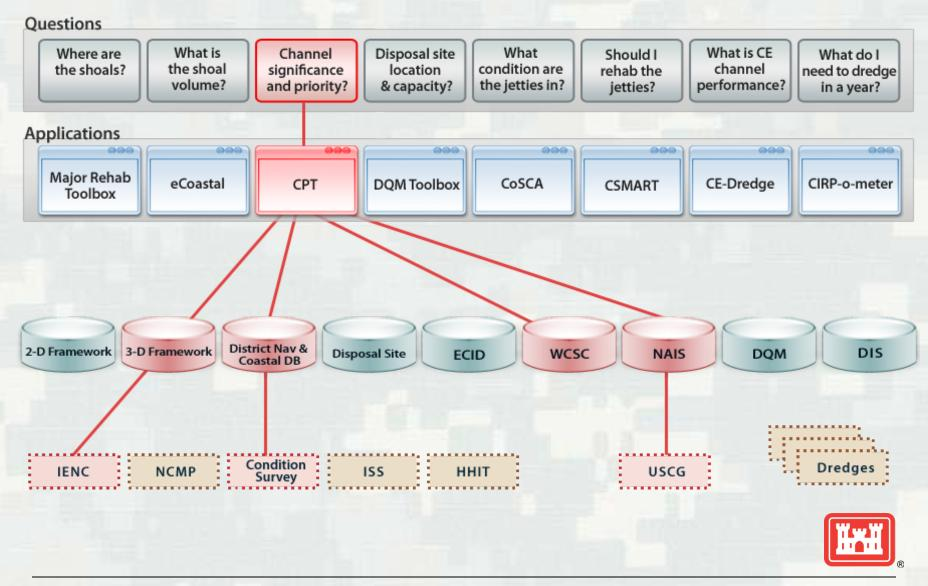
- Data is required to execute our missions
- We have requirements for a wide range of data types temporal, spatial, financial, real-time, legacy, biological, chemical, physical, environmental, economic...
- Corps collects / produces a lot of data that is indispensable to us, our stakeholders, and the public
- Corps relies on other agencies for much data: other Fed (USGS, NOAA, others), coastal States (TX, LA, MS, AL, FL, CA, OR, WA, all), NGO's, and Universities
- There are national & regional issues that require data partnerships to adequately address
- Corps spends \$200M/yr Need a sustainable framework to discover, access, and use data



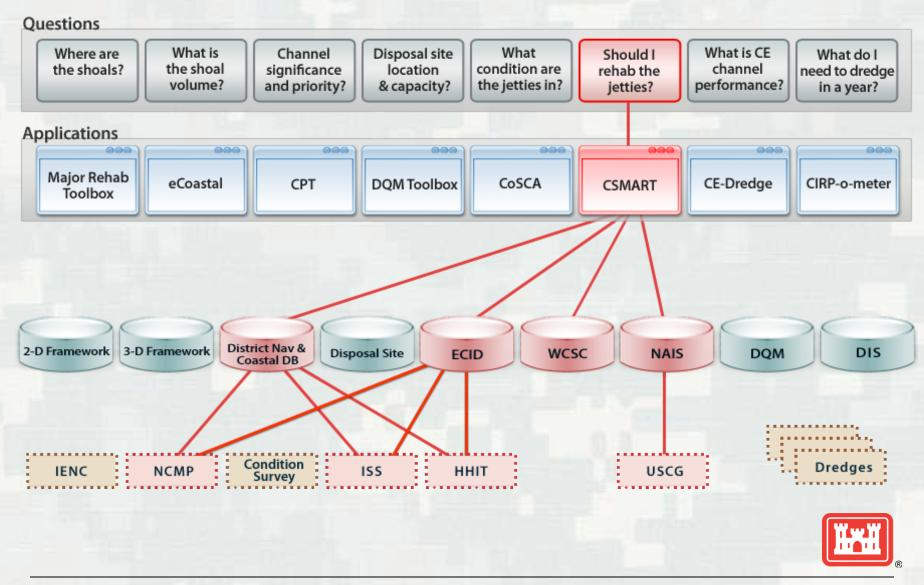
Integrated Coastal Navigation Programs



Integrated Coastal Navigation Programs



Integrated Coastal Navigation Programs



Challenges

- Multiple, disconnected navigation databases
- Data format
- Data inconsistency
- User time and effort
- User participation
- Data availability
- Data timeliness





Data Integration Framework (DIF)

- A combination of processes, standards, people, and tools used to transform disconnected enterprise data into useful, easily accessible information for strategic analysis and reporting
- A blueprint identifying how all of its pieces interact and establishing a set of standards and best business practices
- Turns data scattered among different databases and locations into data that is consistent across databases, that can be easily discovered, accessed, and used



NDIF Architecture

- Source Databases (data)
- Data Hub (catalog)
- Web Service Layer (access)
- Tools (analysis)
- Portal (discovery)





US Army Corps of Engineers

Data Integration Framework Dredging Portal

Data Explorer

Data Map Viewer

Resource Discovery

Workflow Questions

Resource Discovery

Filter Settings (click to include):

Dredging Phase: Planning Contracting Operations/QA Closeout Analysis All Resource Type: Tool Map Graph/Report Export Map Svc Web Svc All

Dredge Type: Hopper Pipeline Mechanical Scow All

Resources matching filter settings Operations/QA + Tool + Hopper:

DQM Online Data Viewer v.2.5.5

http://sam-db01mob.sam.ds.usace.army.mil/applications/opj/A067_DQM/viewer/

View dredge tracks by contractor-reported load numbers or calculated cycle numbers; export raw track data; create and export disposal plots

Tags: Operations/QA, Tool, Map, Graph/Report, Export, Hopper, Scow

DQM Multi-Load Export and Disposal Plot

http://sam-db01mob.sam.ds.usace.army.mil/applications/opj/A067_DQM/multiLoad/Main.aspx

Request exports and disposal plots of multiple loads at once; export Excel spreadsheets, shape files, or PDF Tags: Operations/QA, Tool, Export, Hopper, Scow



NDIF Phases


1. Dredging

- ▶ Development of a Dredging Portal "front end" to the dredging databases—DM, DIS, DQM, and RMS their connection to the each other, and the portal's connection to the District's Navigation and Coastal Data Banks
- 2. River Information Services (RIS)
- 3. Surveying and Mapping
- 4. Navigation Infrastructure
- 5. Engineering with Nature
- 6. Marine Transportation



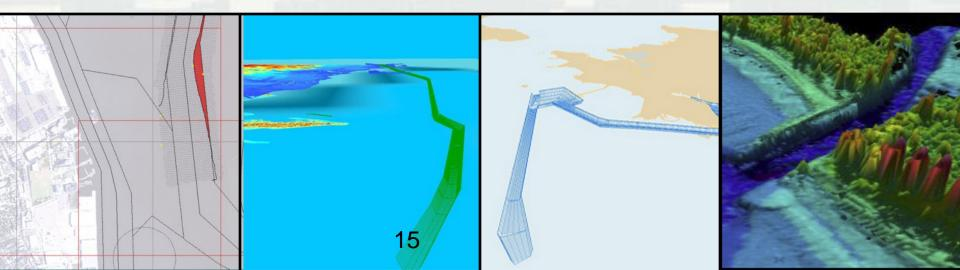
River Information Services (RIS)

- Consolidated US Coast Guard (USCG) Web Service
- Inland Electronic Navigation Charts (IENC)
- Lock Operations Management Application (LOMA)
- Lock Performance Monitoring System (LPMS)
- Master Docks Plus (MDP)
- Nationwide Automatic Identification System (NAIS)



Surveying and Mapping

- eHydro Hydrographic Survey
- National Channel Framework (NCF)
- National Coastal Mapping Program (NCMP)/
 Joint Airborne Lidar Bathymetry Technical Center of
 Expertise (JALBTCX)
- Navigation and Coastal Data Bank (NCDB)



Navigation Infrastructure

- Channel Portfolio Tool (CPT)
- Coastal Structures Management, Analysis, and Ranking Tool (CSMART)
- Enterprise Coastal Inventory Database (ECID)
- Lock Characteristics
- Master Docks Plus (MDP)
- National Coastal Mapping Program (NCMP)/
 Joint Airborne Lidar Bathymetry Technical Center of
 Expertise (JALBTCX)
- Navigation and Coastal Data Bank (NCDB)
- Port and Waterways Facilities

Engineering with Nature

- Engineering With Nature (EWN)
- Ecosystem Restoration Database
- Civil Works Project Mitigation Database (CWPMD)



Marine Transportation

- Commodity Code Cross Reference File
- Flag Master File
- Foreign Cargo (Inbound/Outbound)
- Foreign Traffic Vessel Entrances and Clearances
- Hazardous Commodity Code Cross Reference File
- International Classification of Ships by Type (ICST)
- Master Docks Plus
- Principal Ports of the United States
- Schedule K Classification of Foreign Ports
- Waterborne Commerce of the United States (WCUS)

NDIF Impact on USACE Navigation Staff

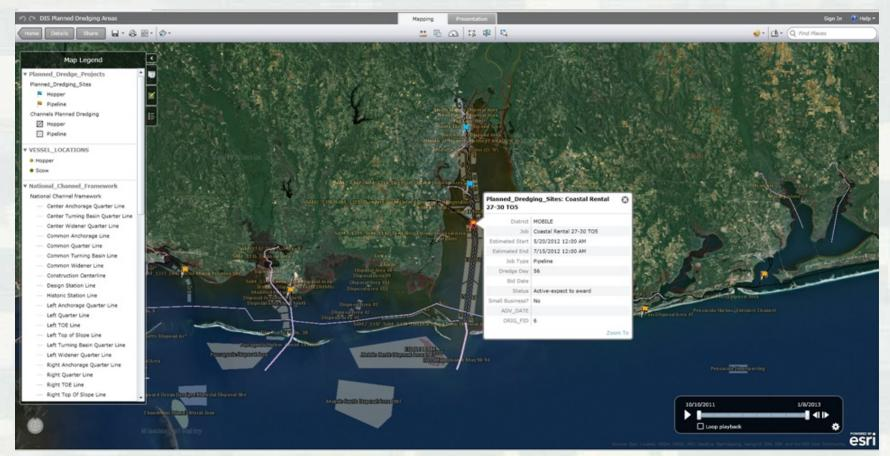
- Designed to assist those who collect, enter, distribute, and use navigation data
- Removes data insularity
- Helps users find answers more easily
- Reduces data entry, time, and effort
- Enhances staff participation, data consistency, and data timeliness
- Standardizes data format
- Provides geospatial data



NDIF Integration into USACE's Enterprise Geospatial Program

- Promotes geospatial data sharing across the USACE Navigation Business Line
- Exposes and makes discoverable decentralized data through a centralized Portal
- In the process of linking disparate databases, provides a geospatial component to those that previously had none

DIS Planned Dredging Areas





Impact on USACE as a Whole

 The ultimate goal of the NDIF is to develop an integrated data system across the Navigation Business Line, which will serve as a model of what ultimately might be accomplished across the entire USACE



Question/Comments?

- Upcoming Milestones
 - ► Dredging Portal Prototype (May 2013)
 - ► Paper NDIF: The Concept and the Vision (June 2013)

Teresa.C.Parks@us.army.mil

http://spatialdata.sam.usace.army.mil

