# ATTERBURY-MUSCATATUCK 2014

Atterbury-Muscatatuck § Camp Atterbury § Muscatatuck Range δ LTA Panther § Jefferson Range ş **Driving Directions** § Surrounding Areas δ **General Information** § **Post Facilities** ξ Garrison

## **Atterbury-Muscatatuck**

Atterbury-Muscatatuck enterprise is a State of Indiana and Department of Defense collaborative enterprise whose efforts are focused on creating and operating a highly realistic, fiscally responsible, contemporary training and developmental testing environment in which joint, interagency, intergov¬ernmental, multi-national and non-governmental capabilities can prepare as a team for deployment in support of national requirements both in the homeland and overseas.

The enterprise is comprised of the Atterbury-Muscatatuck Center for Complex Operations (AMCCO), Camp Atterbury Maneuver Training Center, Muscatatuck Urban Training Center, a globally-recognized urban training range of Atterbury-Muscatatuck, designated as an Advanced Urban Training Facility, and Jefferson Proving Ground Air-Ground Range Complex.

Capability-specific venues have been established and enhanced across the facilities, and making use of existent restricted air space and Certificates of Authority, enable military, governmental and commercial entities to experience the most complete combination of interactive, live and virtual scenarios available in the country. Layered exercises allow for real-world interaction between participating organizations, leveraging assets and increasing efficiencies, thereby lowering costs.

#### **Atterbury-Muscatatuck Center for Complex Operations**

AMCCO is a Military Department of Indiana activity tasked with the responsibility to guide the development and operation of the enterprise in support if the emerging national security requirements of the 21st Century. AMCCO operates as the strategic planning and business arm of the Atterbury-Muscatatuck enterprise

MG Omer C. Tooley was designated as the Senior Mission Commander of the enterprise. Contact infomation - (812) 526-1499 ex 62231 Office in building 4A.











## **Camp Atterbury**

Camp Atterbury is an enduring Army National Guard regional training facility located in central Indiana. Its mission is managed through garrison operations supported by the Installation Support Unit, Indiana National Guard.

Camp Atterbury commands, operates, manages and administers the use of resources as a Maneuver Training Center – Heavy, Power Support Platform (MTC-H (PSP) with a Regional Collective Training Capability (RCTC) to accomplish all assigned missions. It also serves as a multi-purpose Installation providing year-round customer service to transient units, tenant organizations and joint forces activities for two brigade size elements. It offers a full suite of ranges; maneuver training areas; facilities; and a joint simulation, training, and exercise complex to train for 21st Century warfare and home¬land defense exercises.

At the close of fiscal year 2013, Atterbury transitioned from military-mobilization centric activity back to the enduring mission as an Army National Guard training center. Growth is anticipated in emerging core initiatives – homeland defense, unmanned aerial systems and cyber activities.



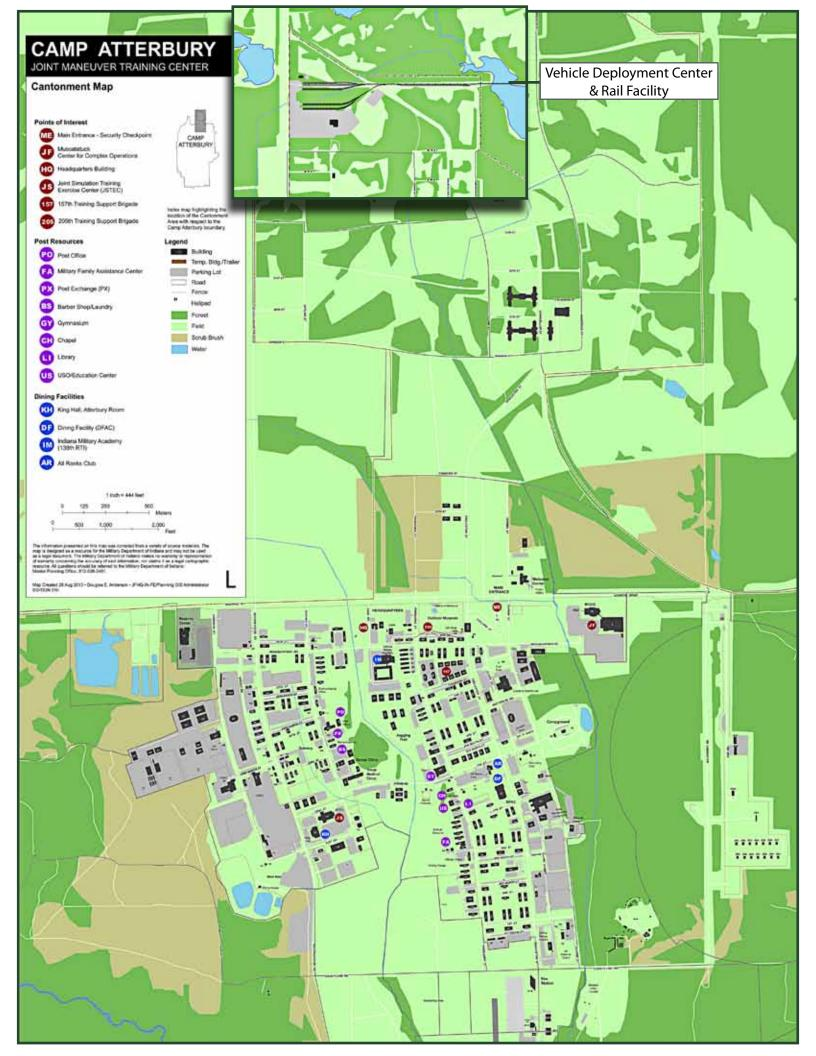


Headquaters located in Bldg 1, Headquaters Rd. (812) 526-1304

## Camp Atterbury is over 35,000 acres in size. Within its boundaries are:

- IED defeat lane
- Urban assault courses
- IED Battle Drill Simulator
- Engagement Skills Trainer
- Call For Fire Trainer (CFFT)
- Small Arms Live-fire shoot house
- Virtual Battle Space 2 (VBS2)
- Atterbury-Jefferson Air to Ground Range
- MRAP Virtual Vehicle Trainer (MRAP VVT)
- Virtual medical simulation training center
- Convoy live-fire range
  Airfield operations

- MRAP Common Driver Training (MRAP CDT)
- Dismounted Soldier Training Simulator
- Vehicle Convoy Operations Trainer (VCOT)
- Reconfigurable Vehicle Tactical Trainer (RVTT)
- Joint Training Enterprise Network 2.0 (JTEN 2.0)
- Reconfigurable Vehicle Tactical Trainer (RVTT)
- Multiple small arms, sniper, and demo ranges
- Reception, staging and personnel processing (RSOI)
- Humvee and MRAP Egress Assistance Trainer (HEAT/MET)
- 25-acre Joint Simulations, Training and Exercise Center (JSTEC)



## <u>MUTC</u>

Located in Jennings County, South Central Indiana near North Vernon, the Muscatatuck Urban Training Complex is a secluded, self contained community, once home to the Muscatatuck State Developmental Center. In 2005 the 1,000 acre site was leased to the Army and licensed to the Indiana National Guard in order to create a muchneeded urban training site.

## **Training**

Because of its unusual origins, Muscatatuck offers real buildings, real urban environment, and real training in a full-immersion contemporary urban training environment. . From the second participants drive onto the facility, they realize that this will be training unlike anything they've ever experienced.

## **Facilities**

Those utilizing MUTC have access to a 180 acre reservoir and urban infrastructure consisting of more than 100 training structures including a school, hospital, dormitories, light industrial structures, single family type dwellings, a dining facility and various administrative buildings. Additionally the training area includes an extensive underground utility tunnel system and more than nine miles of roads and streets.







## **Muscatatuck Venues**









- Flooded community
- Derailed train venue
- Governor's residence
- Collapsed structures
- Searchable/Maneuverable and instrumented tunnels
- After Action Review Facility
- Confined space areas for emergency rescues
- Culture-specific farm
- Authentic marketplace
- Range Operations Center Communication
- Walled community
- Cyber capabilities
- Business zones
- Subway station
- Soccer stadium
- Religious center
- Walled-Embassy
- 5 Story Hospital
- Train & Rail yard
- Bus station
- Oil refinery
- Radio station
- Data outlets
- Cave system
- Cameras

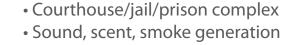
- 7 Story High rescue trainer
- Electromagnetic environment
- Courthouse/jail/prison complex
- (Fiber optical cabling to zoned, electrical/ communication rooms)
- Power and data that distributes power
- Plus more



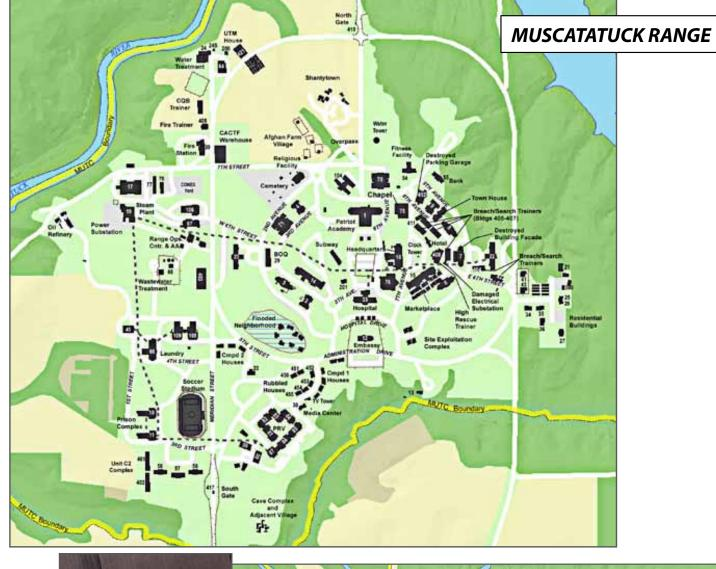
www.atterburymuscatatuck.in.ng.mil

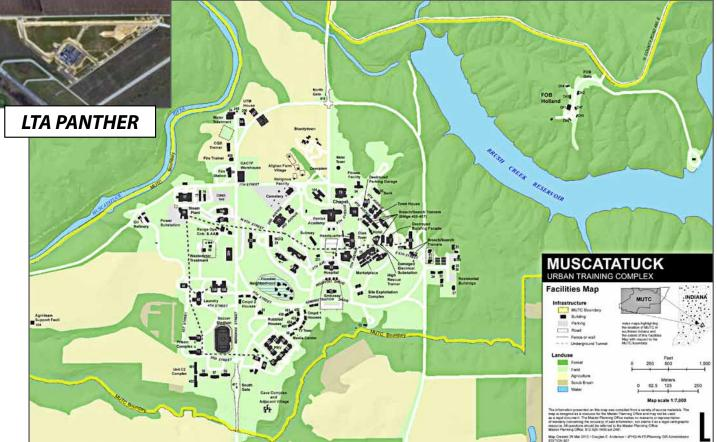


Instrumentation Technology









## **LTA Panther**

#### Capabilities

- Two gated entrances are present with entry control measures in place
- 50 buildings capable of housing 1000 personnel, with heating and air conditioners
- Three shower facilities with 48 shower heads
- Dining facility with a seating capacity of 145 personnel, with five individual classrooms, cable television and internet drops
- Other dining options include a pizza shop, with free internet access
- Shopette that sells drinks, snacks and basic toiletries

- Pay as you go WIFI (30GB)
- Additional facilities include three conference/ classrooms of varying sizes
- A double wide trailer, a triple wide trailer and a five-wide trailer containing, one large room and two smaller breakout rooms; Internet connections are available in each conference/classroom
- A Landing Zone(LZ) for helicopters is located within COB Panther and additional LZ's can be utilized with coordination with the
- North Vernon Airport
- Parking capacity on site is 100 vehicles



www.atterburymuscatatuck.in.ng.mil

Small fitness center

## **Jefferson Range**

The 55,265-acre Jefferson Proving Ground, established in 1940, was operated until 1995 when portions of it fell to closure processes.

Thereafter, memoranda of agreement were signed with The Army Test and Evaluation Command and the US Fish and Wildlife Service for management of 51,000 of those acres.

In 1998, an MOU ceded use of the Jefferson Range air-toground training area, a 1033-acre portion of the Proving Ground, to the Air National Guard.

Since that time the Jefferson Range has played a significant role in many aspects of Air and Army training, most recently UAS/UAV operator and equipment training. Because of restricted air space, COAs, and proximity to Muscatatuck Urban Training Center, Jefferson Range has become an important adjunct training and testing destination, including those exercises scheduled for military special operations units.

The overall profile is momentous to the UAS/UAV community because of the potential for launch and recovery, and for pursuit of payloads which require testing in air-to-ground-strikes.

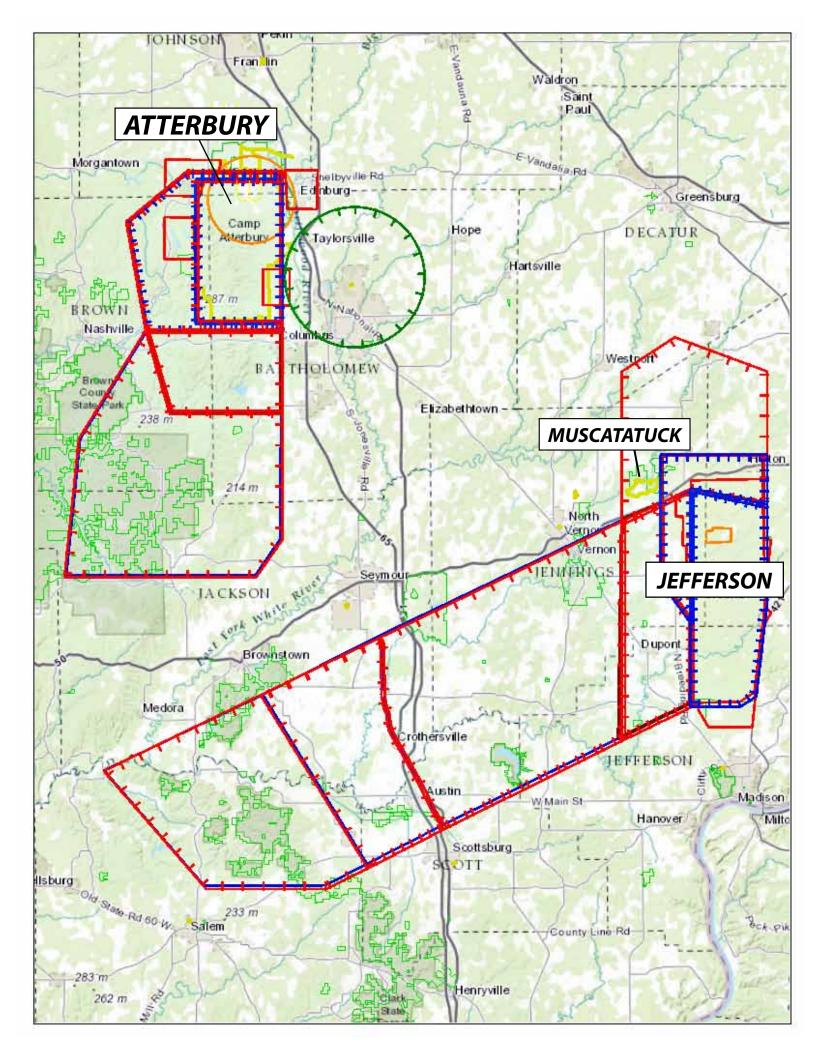
Detailed information on the Range and the special use airspace availability can be found on the Atterbury-Muscatatuck Website under 'Capabilities - Special Use Airspace.'



## The Jefferson Range offers:

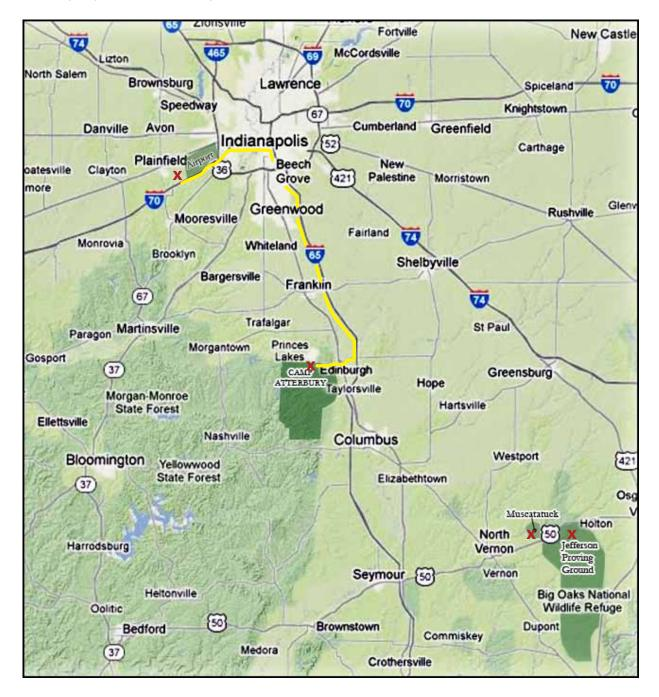
- Air-scored targets
- Strafe targets
- Rocket targets
- Laser capabilities
- Day and night operations for manned and unmanned activity
- Restricted airspace for unmanned flight training and testing

Range Office and Tower: DSN: 873-5116 Com: (812) 689-7295 Fax: (812) 689-3519



## DIRECTIONS

- From airport terminal, head southwest on Col. H. Weir Cook Memorial Dr toward I-70 for 2 miles.
- Use left ramp for I-70 (East) toward Indianapolis and continue 11 miles on I-70.
- From I-70 East, exit I-65 (South) toward Louisville and continue 35 mileson I-65.
- From I-65 South, exit 76B on US 31.
- At third stop light turn left onto County Road 800 S/ Hospital Rd.
- Follow Hospital Road for 2 miles to Camp Atterbury Main Gate on left.
- Be prepared to show photo ID.



## DIRECTIONS

#### Driving Directions from CA to MUTC

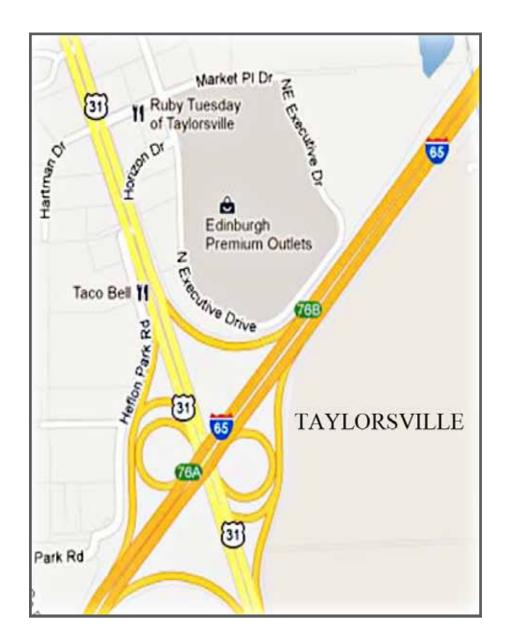
- Leave Camp Atterbury in the direction of US Hwy 31.
- Turn right at the light and continue on US 31 until you reach l65.
- Take I65 South. Stay on I65 exiting at 50A (Seymour/North Vernon).
- This will put you on Hwy 50 East.
- Stay on Hwy 50 East to North Vernon (about 12 miles).
- Hwy 50 will travel through the downtown area of North Vernon, crossing over Hwy 3 & 7.
  Stay on Hwy 50 East out of North Vernon for about 5 miles.
- There will be a sign for Muscatatuck and Purdue Southeast Agriculture Center, and a
- flashing light. A school will be to your right (Brush Creek Elementary).
- Turn left here crossing the RR tracks, and stay on this road to Muscatatuck (about 1 mile).



## SURROUNDING AREAS

Camp Atterbury is located between the two communities of Franklin, 13 miles north, and Columbus, 15 miles south; and adjacent to Nineveh, Edinburgh, and Taylorsville. All of these neighboring communities offer a variety of fast food options and family dining. Most of these communities offer lodging. Please browse the following websites or call their visitors centers for more information.

www.columbus.in.us	800-468-6564
www.franklincoc.com	317-736-6334
www.browncounty.com	800-753-3255



## Main Numbers

Camp Atterbury (812) 526-1499 Muscatatuck (812) 458-8780 **Military Police** 

(CA) Non-Emergency (812) 526-1234 (CA) Emergency (812) 526-1109

## **Security Information**

Reflective gear is expected to be worn from dusk to dawn when walking or running on post.

## **Computer Access**

Personal Computers shall not be connected to Internet networks. Hardline internet access is provided in some housing.

## Wireless Devices

Portable Computing Devices and Wireless devices are not allowed in classified areas. These devices are not permitted to be connected to military computers at anytime.

## Vehicle Registration or Rental Agreement & Driver's License

Vehicle Registration and rental agreements (if applicable) should be present in vehicles at all times. Visitors driving on Atterbury-Muscatatuck should be licensed, with auto insurance. In the state of Indiana, the minimum liability coverage is \$25,000 per injured person up to \$50,000 per accident, and \$10,000 of property damage insurance. www.in.gov/bmv

## Driving on Post

Vehicle drivers will not use hand-held or hands-free communication devices such as cell phones, two-way radios or electronic devices such as personal data assistants while driving a vehicle. Vehicle drivers will operate these devices once the vehicle has been safely stopped and parked. This policy applies to all military and civilian personnel who operate a privately owned vehicle or government service administration vehicle on Camp Atterbury or Muscatatuck.

## <u>Seatbelts</u>

You and your passengers, including children ages 8 and up, must always wear seatbelts while the vehicle is in motion.

## **POST FACILITIES**

#### **PX-AAFES**

Bldg 611 Gatling St Mon-Th: 0900-1800 Friday: 0900-1700 Sat-Sun: 1000-1700 (812) 526-1140

#### **Military Lodging**

Bldg 402 Clark St Mon-Sat: 0700 -1600 (812) 526-1128

*Troop Medical Center* Bldg 2 Evans Rd Mon-Fri: 0700-1500 (812) 526-1120

#### **ID Card Section**

Bldg 343 Eggleston St Mon-Sat: 0800-1600 (812) 526-1676

#### USO

Bldg 347 Mon-Fri: 0800-2200 Sat: 0900-2200 Sun: 0900-2100 (812) 526-1499 x62687

#### **ATMs**

Building 330, All Ranks Club - 24 Hours Building 613, Laundromat - 24 Hours Building 230, USO - Business Hours

#### **Fitness Center**

Bldg 329 Mon-Th: 0630-2100 Friday: 0630-1730 Sat-Sun: 0800-1600 (812) 526-1499 ext. 2309

#### Bank

Bldg 502 Headquarters Rd. Mon & Wed: 0900-1630 Friday: 0830-1630

#### Post Office

Bldg: 647 Gatling St Mon, Tue, Fri: 0800-1530 Wed & Thur: 0800-1600 (812) 526-1111

**Red Cross Office** Bldg 127 - IOC 812) 526-1499 ext. 1310

#### Barbershop & Laundry

Bldg: 613 Gatling St (812) 526-1163

Dining facilities Bldg 350 P#61809

Breakfast:0530-0700Lunch:1100-1300Dinner:1700-1830

#### Chick-fil-A

On Gatling in front of the PX Mon-Fri: 1100-1315

#### The House- All Ranks Club

Bldg 330, 5th Street & Eggleston Sun-Thur: 0600-2200 Fri-Sat: 0600-2300 Delivery Daily: 1100-1900 (812) 526-1143

#### Subway

Bldg 646 Gatling St Mon-Fri: 0700-2100 Sat: 0800-2100 Sun: 0900-2100 (812) 526-4162

#### **MUTC FACILITIES**

#### **Dining Facility**

Breakfast: 0600 - 0730 Lunch: 1100 - 1300 Dinner: 1700 - 1830 (812) 458-8780 ext.1438

#### Fresh Market

Mon-Sat: 0800-1400 Willing to stay open till 1600 (812) 458-8780 ext.1383

#### **Coffee Shop** Mon-Sun: 0800-1600 (812) 458-8780 ext.1052



#### GARRISON

Air Field Operations Division Himsel Airfield, Eggleston St. Mon-Fri: 0800-2300 Sat-Sun: 0800-1600 (812) 526-1355

#### Chaplin

Bldg 327 Fairbanks St. Mon-Fri: 0730-1600 (812) 526-1151 **SERVICES:** Contemporary Protestant Sunday: 1900 General Protestant Sunday: 1800 Roman Catholic Bused to Holy Trinity Catholic Church in Edinburgh, IN Sat: Bus departs at 1800 Sun: Bus departs at 0900

Directorate of Human Resources (DHR) Bldg 332 Fairbanks St. Mon-Sun: 0730-1630 (812) 526-1789

Directorate of Information Management (DOIM) Bldg. 426 Headquarters Rd. (812) 526-1608

Directorate of Logistics (DOL) Bldg 3 Clarke St. (812) 526-1499 x62645

Directorate of Public Work (DPW) 232 Eggleston St. (812) 526-1443



Directorate of Resource Management (DRM) Bldg 82 Fairbanks St. Mon-Fri: 0730-1630 (812) 526-1499 ext. 2360

Integrated Training Area Management (ITAM) Bldg 4032 Mon-Fri 0730-1600 812-526-1499 x61291

*Range Training Land Program* Bldg 4032 Mon-Fri 7:30-4:00 812-526-1499 x62011

Protocol Office Bldg 1 Headquarters Rd (812) 526-1276

*Simulation Division* 725 22nd St. Mon-Fri: 0730-1630 (812) 526-1400 Public Affairs Office (PAO) Welcome Center & Museum, Hospital Rd. (812) 526-1433

Grizzly Operations (317) 247-3300 ext 41777

*Range Control Division* Bldg 127, Eggleston St. (812) 526-1499 ext. 3992

Inspector General Bldg 1 Headquarters Rd Mon-Fri: 0800-1600 (812) 526-1338

*State Resourced Programs* Bldg 1 Headquarters Rd (812) 526-1295

*Sustainable Range Program* Bldg 127 Mon-Fri: 0730-1600 (812) 526-1499 ext. 2237

