

CLAY

MISSISSIPP

TP

Memohis

CRITTEND

GREENE

POINSETT AR

CRAIGHEAD

CROSS

LEE

T FRANCIS

St. Francis

GIRARDEAU

SCOT

155

DYER

BOLLINGE

STODDARD

MO

NEW MAD

IL

OBION

BENTON

CCRACK

GRAVE

NEAKLEY

HENRY

CARROL

HEND

CHESTER

MCNAIRY

ALCORN

PRENTI

BALLARD

GIBSO

MADISON

MS

MEMPHIS DISTRICT

ACKBO

WOODRUF

40

MONROE

RKANSAS

LONOKE

PRAIRIE

ILLINOIS PROJECTS



TABLE OF CONTENTS

BUILDING STRONG®

Memphis District Overview	
Mississippi Valley Division Map	
Memphis District Congressional Map	

PROJECTS

Cairo, Illinois Area

IV V

II

1



MEMPHIS DISTRICT OVERVIEW

BUILDING STRONG®



The Memphis District was established in 1882, and is one of six districts in U.S. Army Corps of Engineers' Mississippi Valley Division. Encompassing almost 25,000 square miles, the Memphis District is responsible for federal civil works projects in portions of six states --Arkansas, Kentucky, Illinois, Mississippi, Missouri and Tennessee.

Memphis District



District Employees



Ensley Engineer Yard

Commanded by Col. Jeffery A. Anderson, the district employs about 500 federal civil service workers. These professionals and craftsmen provide a broad range of technical capabilities to address the Mid-South region's water resource needs. The Memphis District team includes civil, electrical, structural and mechanical engineers, as well as biologists, economists, clerical workers and many skilled laborers.

In addition to our downtown Memphis headquarters located in the Clifford Davis/Odell Horton Federal Building, we also have river engineering and marine mooring facilities at Ensley Engineer Yard in south Memphis at McKellar Lake. Field offices are located in Wynne, Arkansas, and Caruthersville and East Prairie, Missouri.

The district has three major mission areas – flood risk management, navigation and environmental stewardship – with our total civil works program averaging more than \$100 million a year.



MEMPHIS DISTRICT OVERVIEW

(Continued)

BUILDING STRONG®



Dredging for Navigation

On the Mississippi River, the Memphis District maintains a minimum 9-foot-deep, 300-foot-wide navigation channel. The Mississippi River is the heart of a vast inland navigable waterway system that extends for 12,350 miles. Channel improvements and maintenance dredging are primary tools for keeping the Mississippi open. More than 250 million tons of river-borne commodities pass through the district's reach of the river each year.



Emergency Management



Students in the STEM Program meet with Memphis District biologists

In addition to our main channel navigation and flood risk reduction work, we also provide Emergency Operations planning and response services through our Readiness Branch for natural disasters like floods, hurricanes, earthquakes, tornadoes, and man-made disasters.

Overall, the Memphis District is a multi-talented public engineering agency that can solve a variety of civil works problems. We assist other government agencies with their engineering challenges through our "Support for Others Program," and we contribute volunteer community services to the people of the Mid-South. We are also active participants in the Science, Technology, Engineering and Math (STEM) program. The District is a valuable resource, and we will help the people of the six states we serve meet the civil works challenges they face.

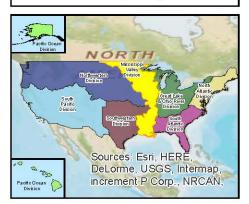
Public safety is the Corps' number one priority. Our pledge is to meet the public engineering needs of your constituents with dedication and professionalism.



MISSISSIPPI VALLEY DIVISION

Winnipeg DAKOTA Bismarck St. Paul District St. Paul apolis SOUTH DAKOTA Pierre Saint Pau NSIN Mississippi Siou Ealls Valley MICHIG, N Madison Milwaukee 0 District Northwestern rand Rapids Lansing District Des Chicago Moinestoines NEBRASKA Rock Island Great Lake & Cheyenne Lincoln Ohio River District District OH INDIANA Springfield Denver Sprin gfield Columbus anapolis Kansas ORACO ouis Cincinnati Topeka KANSAS 🔊 👝 🚾 St. Louis Louisville^O Frankfort District Wichita MISSOU S S E Δ KENTUCKY Tulsa Nashville Knoxv Memphis Santa Fe ESSEE Oklahoma City ARKANSAS Amarillo District is uquerque Ch OKLAHOMA OF EW. Greenville (ICO Atlanta Lubbock Birmingham outhwestern Vicksburg ALABAMA District allas District Jackson Paso South Pacific Montgomery Atlantic GEORGIA District District TEXAS Bo New Orleans Tallah assee Austin District Baton Houst San Antonio Rouge Sources: Esri, HERE, DeLorme, USGS, Intermap, increment P Corp., NRCAN, Esri Japan, METI, Esri China (Hong Kong), Esri (Thailand), 500 0 125 250 hihu Miles TomTom, MapmyIndia, © OpenStreetMap contributors, and the GIS User USACE: Memphis District, Technical Services Support Branch Community

Vicinity Map



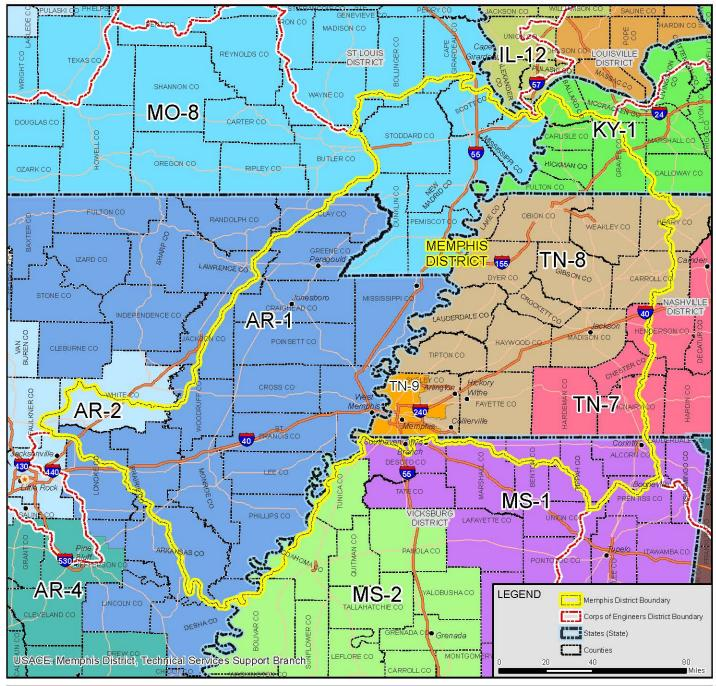
Mississippi Valley Division St. Paul District Rock Island District St. Louis District Memphis District Vicksburg District New Orleans District

Legend

Location in the Division



CONGRESSIONAL DISTRICTS WITHIN MEMPHIS DISTRICT AREA OF RESPONSIBILITY BUILDING STRONG®



ARKANSAS

US Army Corr

GOV. Mike Beebe (D) SEN. Mark Pryor (D) SEN. John Boozman (R) REP. Rick Crawford (R AR - 1) REP. Tim Griffin (R AR - 2)

ILLINOIS

GOV. Pat Quinn (D) SEN. Richard J. Durbin (D) SEN. Mark S. Kirk (R) REP. William Enyart (D IL - 12)

KENTUCKY

GOV. Steven L. Beshear (D) SEN. Mitch McConnell (R) SEN. Randal Howard "Rand" Paul (R) REP. Edward Whitfield (R KY - 1)

MISSISSIPPI

GOV. Phil Bryant (R) SEN. Thad Cochran (R) SEN. Roger Wicker (R) REP. Alan Nunnelee (R MS - 1) REP. Bennie Thompson (D MS - 2)

MISSOURI

GOV. Jay Nixon (D) SEN. Claire McCaskill (D) SEN. Roy Blunt (R) REP. Jason Smith (R MO - 8)

TENNESSEE

GOV. Bill Haslam (R) SEN. Lamar Alexander (R) SEN. Bob Corker (R) REP. Marsha Blackburn (R TN - 7) REP. Stephen Fincher (R TN - 8) REP. Steve Cohen (D TN - 9)



CAIRO, ILLINOIS AREA

BUILDING STRONG®

Point of Contact

Jason E. Dickard, Senior Project Manager, Ph. (901) 544-0730 Jason.E.Dickard@usace.army.mil

Memphis District's area of responsibility includes portions of Alexander and Pulaski Counties in Southern Illinois. Memphis District has completed construction for the Above Cairo, IL Relief Wells and Slurry Trench Projects; City of Cairo, IL Relief Wells Project and Cairo-Mound City, IL Slurry Trench Parcel 4 Project. The construction of the Cairo-Mound City, IL Parcel 5 Slurry Trench and Berms Project is 70% complete. The project is in non-work status through 31 May 2014. Upon completion of this project, the underseepage issues for System1 will have been addressed.

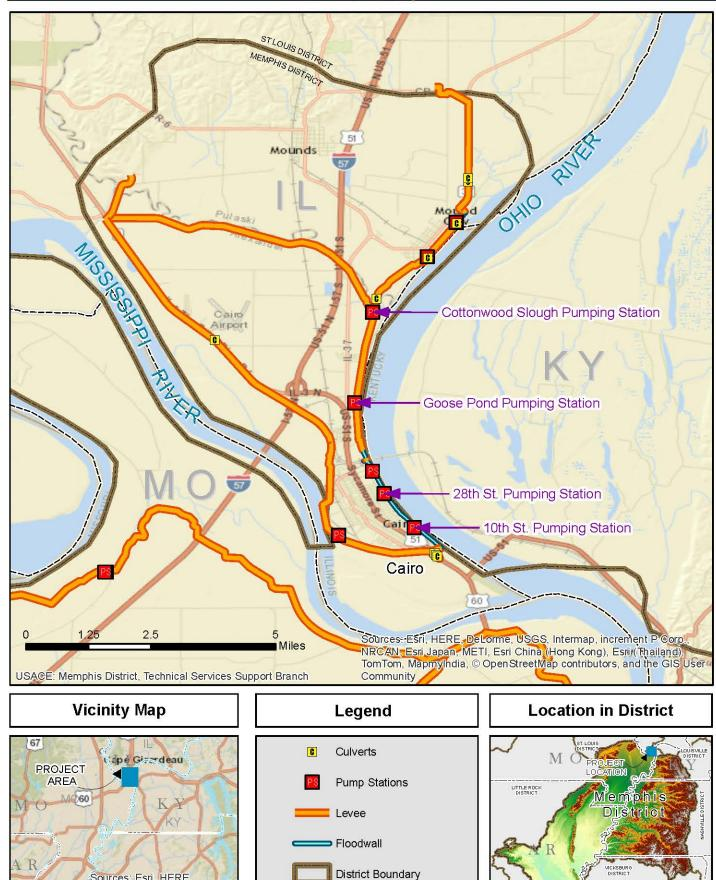


Aerial Photo of Cairo, IL and Surrounding Area Around.



CAIRO, ILLINOIS

BUILDING STRONG®



^{8/20/2014 10:59:44} AM

M

50

MOBILE

00 Miles

State Boundaries

Sources: Esri, HERE,

esboro

DeLorme, USGS, Intermap,

increment P Corp., NRCAN