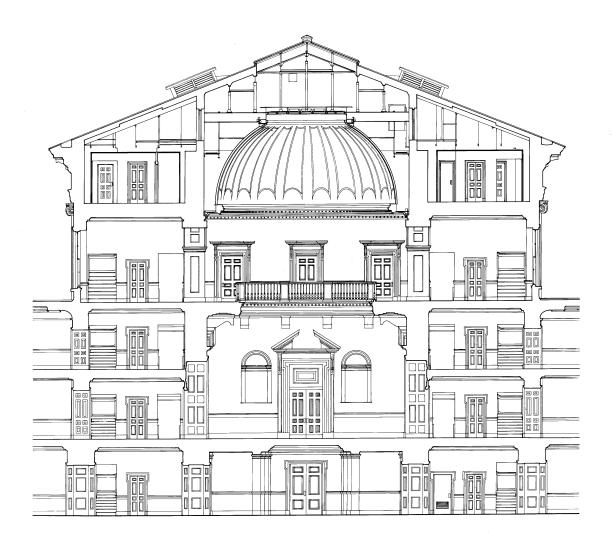
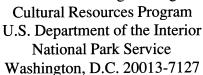
## HABS/HAER STANDARDS



Historic American Buildings Survey/ Historic American Engineering Record



On the cover: Virginia State Capitol section drawing, drawn by Gerhard Pfundner, 1989. Back Cover: Troy Gas Light Co. Gasholder House, in Troy, New York, drawn by Eric DeLony.
Acknowledgements: These standards were compiled and reissued in 1990, by Caroline H. Russell and the staff of the HABS/HAER Division. Thanks to Ronald M. Greenberg who reviewed the manuscript and to all the staff involved in the production.

## SECRETARY OF THE INTERIOR'S STANDARDS AND GUIDELINES

#### **FOR**

# ARCHITECTURAL AND ENGINEERING DOCUMENTATION:

#### HABS/HAER STANDARDS

Originally published in the **Federal Register**, Vol. 48, No. 190, (Thursday, September 29, 1983), pp. 44730-34.

Historic American Buildings Survey/
Historic American Engineering Record
Cultural Resources Program
National Park Service
U.S. Department of the Interior
Washington, D.C. 20013-7127

Secretary of the Interior
Asst. Secretary, Fish & Wildlife & Parks
Director of the National Park Service
Deputy Director
Assoc. Director for Cultural Resources
Deputy Assoc. Director for Cultural Resources
Chief, HABS/HAER Division
Acting Deputy Chief, HABS/HAER Division
Chief, HAER
Principal Architect, HABS
Senior Historian, HABS

Manuel Lujan, Jr.
Constance Harriman
James M. Ridenour
Herbert S. Cables, Jr.
Jerry L. Rogers
Rowland T. Bowers
Robert J. Kapsch
John A. Burns
Eric N. DeLony
Paul D. Dolinsky
Allison K. Hoagland

The Historic American Buildings Survey/Historic American Engineering Record (HABS/HAER) a division of the National Park Service is responsible for documenting the historic buildings, sites, structures, and objects of this country by producing measured drawings, large format photographs, and written histories. The Library of Congress, Prints and Photographs Division is the repository for these documents. The American Institute of Architects, the American Society of Civil Engineers, and the other founding engineering societies provide technical guidance. The regional offices of the National Park Service in Philadelphia, Atlanta, Denver, San Francisco, and Anchorage administer the mitigation documentation program.

#### **Preface**

This booklet contains the Secretary of the Interior's Standards for Architectural and Engineering Documentation as published in the *Federal Register* on September 29, 1983 - commonly known as the HABS/HAER Standards for the Historic American Buildings Survey/Historic American Engineering Record (HABS/HAER) program of the National Park Service.

These performance standards are intended to define the products acceptable for inclusion in the HABS/HAER collections within the Library of Congress.

Those products include:

- Measured Drawings
- Large Format Photographs
- Written Data

These standards are as originally published in the *Federal Register* on September 29, 1983 except that the Recommended Sources of Technical Information and Annotated Bibliography contained in the notice of 1983 have been updated to reflect current availability of publications and other printed materials. These standards are not intended to be used alone but in conjunction with guidelines and other publications listed in the bibliography included here.

These standards will be used to produce for the following reasons, documentation that meets HABS/HAER standards:

- In preparing mitigation documentation in accordance with the National Historic Preservation Act of 1966, as amended (16 U.S.C. 470 et seq.).
- In preparing documentation to be donated to the HABS/HAER collection.
- In preparing documentation as part of a HABS/HAER recording project.

Additional information concerning the HABS/HAER program is available by writing the Chief, HABS/HAER Division, National Park Service, P.O. Box 37127, Washington, D.C. 20013-7127.

Robert J. Kapsch Chief Historic American Buildings Survey/ Historic American Engineering Record National Park Service

#### SECRETARY OF THE INTERIOR'S STANDARDS for ARCHITECTURAL AND ENGINEERING DOCUMENTATION<sup>1</sup>

These standards concern the development of documentation for historic buildings, sites, structures, and objects. This documentation, which usually consists of measured drawings, photographs, and written data, provides important information on a property's significance for use by scholars, researchers, preservationists, architects, engineers, and others interested in preserving and understanding historic properties. Documentation permits accurate repair or reconstruction of parts of a property, records existing conditions for easements, or may preserve information about a property that is to be demolished.

These standards are intended for use in developing documentation to be included in the Historic American Building Survey (HABS) and the Historic American Engineering Record (HAER) Collections in the Library of Congress. HABS/HAER in the National Park Service, have defined specific requirements for meeting these Standards for their collections. The HABS/HAER requirements include information important to development of documentation for other purposes such as State or local archives.

## <u>Standard I. Documentation Shall Adequately Explicate and Illustrate What is Significant or Valuable About the Historic Building, Site, Structure or Object Being Documented.</u>

The historic significance of the building, site, structure or object identified in the evaluation process should be conveyed by the drawings, photographs and other materials that comprise documentation. The historical, architectural, engineering or cultural values of the property together with the purpose of the documentation activity determine the level and methods of documentation. Documentation prepared for submission to the Library of Congress must meet the HABS/HAER Guidelines.

### <u>Standard II. Documentation Shall be Prepared Accurately From Reliable Sources With</u> Limitations Clearly Stated to Permit Independent Verification of the Information.

The purpose of documentation is to preserve an accurate record of historic properties that can be used in research and other preservation activities. To serve these purposes, the documentation must include information that permits assessment of its reliability.

## <u>Standard III.</u> <u>Documentation Shall be Prepared on Materials That are Readily Reproducible, Durable and in Standard Sizes.</u>

The size and quality of documentation materials are important factors in the preservation of information for future use. Selection of materials should be based on the length of time expected for storage, the anticipated frequency of use and a size convenient for storage.

#### Standard IV. Documentation Shall be Clearly and Concisely Produced.

In order for documentation to be useful for future research, written materials must be legible and understandable, and graphic materials must contain scale information and location references.

<sup>&</sup>lt;sup>1</sup> Federal Register, Vol. 48, No. 190, Thursday, September 29, 1983, pp. 44730-44731.

#### SECRETARY OF THE INTERIOR'S GUIDELINES for ARCHITECTURAL AND ENGINEERING DOCUMENTATION<sup>2</sup>

#### Introduction

These Guidelines link the Standards for Architectural and Engineering Documentation with more specific guidance and technical information. They describe one approach to meeting the Standards for Architectural Engineering Documentation. Agencies, organizations or individuals proposing to approach documentation differently may wish to review their approaches with the National Park Service.

The Guidelines are organized as follows:

Definitions

Goal of Documentation

The HABS/HAER Collections

Standard I: Content Standard II: Quality Standard III: Materials Standard IV: Presentation

Architectural and Engineering Documentation

Prepared for Other Purposes

Recommended Sources of Technical Information

and Annotated Bibliography

#### **Definitions**

These definitions are used in conjunction with these Guidelines:

- Architectural Data Form-a one page HABS form intended to provide identifying information for accompanying HABS documentation.
- Documentation-measured drawings, photographs, histories, inventory cards or other media that depict historic buildings, sites, structures or objects.
- Field Photography-photography other than large-format photography, intended for the purpose of producing documentation, usually 35mm.
- Field Records-notes of measurements taken, field photographs and other recorded information intended for the purpose of producing documentation.

<sup>&</sup>lt;sup>2</sup> Federal Register, Vol. 48, No. 190, Thursday, September 29, 1983, pp.44731-34.

- Inventory Card-a one page form which includes written data, a sketched site plan and a 35mm contact print drymounted on the form. The negative with a separate contact sheet and index should be included with the inventory card.
- Large Format Photographs-photographs taken of historic buildings, sites, structures or objects where the negative is a 4 X 5", 5 X 7" or 8 X 10" size and where the photograph is taken with appropriate means to correct perspective distortion.
- Measured Drawings-drawings produced on HABS or HAER formats depicting existing conditions or other relevant features of historic buildings, sites, structures or objects.
   Measured drawings are usually produced in ink on archivally stable material, such as mylar.
- o Photocopy-A photograph, with large-format negative, of a photograph or drawing.
- Select Existing Drawings-drawings of historic buildings, sites, structures or objects, whether original construction or later alteration drawings that portray or depict the historic value or significance.
- Sketch Plan-a floor plan, generally not to exact scale although often drawn from measurements, where the features are shown in proper relation and proportion to one another.

#### **Goal of Documentation**

The Historic American Buildings Survey (HABS) and Historic American Engineering Record (HAER) are the national historical architectural and engineering documentation programs of the National Park Service that promote documentation incorporated into the HABS/HAER collections in the Library of Congress. The goal of the collections is to provide architects, engineers, scholars, and interested members of the public with comprehensive documentation of buildings, sites, structures and objects significant in American history and the growth and development of the built environment.

The HABS/HAER Collections: HABS/HAER documentation usually consists of measured drawings, photographs and written data that provide a detailed record which reflects a property's significance. Measured drawings and properly executed photographs act as a form of insurance against fires and natural disasters by permitting the repair and, if necessary, reconstruction of historic structures damaged by such disasters. Documentation is used to provide the basis for enforcing preservation easement. In addition, documentation is often the last means of preservation of a property; when a property is to be demolished, its documentation provides future researchers access to valuable information that otherwise would be lost.

HABS/HAER documentation is developed in a number of ways. First and most usually, the National Park Service employs summer teams of student architects, engineers, historians, and architectural historians to develop HABS/HAER documentation, under the supervision of National Park Service professionals. Second, the National Park Service produces HABS/HAER documentation in conjunction with restoration or other preservation treatment, of historic buildings managed by the National Park Service. Third, Federal agencies, pursuant to Section 110(b) of the National Historic Preservation Act, as amended, record those historic

properties to be demolished or substantially altered as a result of agency action or assisted action (referred to as mitigation projects). Fourth, individuals and organizations prepare documentation to HABS/HAER standards and donate that documentation to the HABS/HAER collections. For each of these programs, different Documentation Levels will be set.

The standards describe the fundamental principals of HABS/HAER documentation. They are supplemented by other material describing more specific guidelines, such as line weights for drawings, preferred techniques for architectural photography, and formats for written data. This technical information is found in the HABS/HAER Procedures Manual.

These guidelines include important information about developing documentation for State or local archives. The State Historic Preservation Officer or the State library should be consulted regarding archival requirements if the documentation will become part of their collections. In establishing archives, the important questions of durability and reproducibility should be considered in relation to the purposes of the collection.

Documentation prepared for the purpose of inclusion in the HABS/HAER collections must meet the requirements below. The HABS/HAER office of the National Park Service retains the right to refuse to accept documentation for inclusion in the HABS/HAER collections when that documentation does not meet HABS/HAER requirements, as specified below.

#### Standard I: Content

- 1. Requirement: Documentation shall adequately explicate and illustrate what is significant or valuable about the historic building, site, structure or object being documented.
- 2. Criteria: Documentation shall meet one of the following documentation levels to be considered adequate for inclusion in the HABS/HAER collections.
  - a. Documentation Level I;
    - (1) Drawings: a full set of measured drawings depicting existing or historic conditions.
    - (2) Photographs: photographs with large-format negatives of exterior and interior views; photocopies with large-format negatives of select existing drawings or historic views where available.
    - (3) Written data: History and description.
  - b. Documentation Level II;
    - (1) Drawings: select existing drawings, where available, should be photographed with large-format negatives or photographically reproduced on mylar.
    - (2) Photographs: photographs with large-format negatives of exterior and interior views, or historic views, where available.
    - (3) Written data: history and description.
  - c. Documentation Level III:
    - (1) Drawings: sketch plan.
    - (2) Photographs: photographs with large-format negatives of exterior and interior views.
    - (3) Written data: architectural data form.

- d. Documentation Level IV: HABS/HAER inventory card.
- 3. Test: Inspection of the documentation by HABS/HAER staff.
- 4. Commentary: The HABS/HAER office retains the right to refuse to accept any documentation on buildings, sites, structures or objects lacking historical significance. Generally, buildings, sites, structures or objects must be listed in, or eligible for listing in the National Register of Historic Places to be considered for inclusion in the HABS/HAER collections.

The kind and amount of documentation should be appropriate to the nature and significance of the buildings, site, structure or object being documented. For example, Documentation Level I would be inappropriate for a building that is a minor element of a historic district, notable only for streetscape context and scale. A full set of measured drawings for such a minor building would be expensive and would add little, if any, information to the HABS/HAER collections. Large format photography [Documentation Level III] would usually be adequate to record the significance of this type of building.

Similarly, the aspect of the property that is being documented should reflect the nature and significance of the building, site, structure or object being documented. For example, measured drawings of Dankmar Adler and Louis Sullivan's Auditorium Building in Chicago should indicate not only facades, floor plans and sections, but also the innovative structural and mechanical systems that were incorporated in that building. Large format photography of Gunston Hall in Fairfax County, Virginia, to take another example, should clearly show William Buckland's hand-carved moldings in the Palladian Room, as well as other views.

HABS/HAER documentation is usually in the form of measured drawings, photographs, written data. While the criteria in this section have addressed only these media, documentation need not be limited to them. Other media, such as films of industrial processes, can and have been used to document historic buildings, sites, structures or objects. If other media are to be used, the HABS/HAER office should be contacted before recording.

The actual selection of the appropriate documentation level will vary, as discussed above. For mitigation documentation projects, this level will be selected by the National Park Service Regional Office and communicated to the agency responsible for completing the documentation. Generally, Level I documentation is required for nationally significant buildings and structures, defined as National Historic Landmarks and the primary historic units of the National Park Service.

On occasion, factors other than significance will dictate the selection of another level of documentation. For example, if a rehabilitation of a property is planned, the owner may wish to have a full set of as-built drawings, even though the significance may indicate Level II documentation.

HABS Level I measured drawings usually depict existing conditions through the use of a site plan, floor plans, elevations, sections and construction details. HAER Level I measured drawings will frequently depict original conditions where adequate historical material exists, so as to illustrate manufacturing or engineering processes.

Level II documentation differs from Level I by substituting copies of existing drawings, either original or alteration drawings, for recently executed measured drawings. If this is done, the drawings must meet HABS/HAER requirements outlined below. While existing drawings are rarely as suitable as-built drawings, they are adequate in many cases for documentation purposes. Only when the desirability of having as-built drawings is clear are Level I measured drawings required in addition to existing drawings. If existing drawings are housed in an accessible collection and cared for archivally, their reproduction for HABS/HAER may not be necessary. In other cases, Level I measured drawings are required in the absence of existing drawings.

Level III documentation requires a sketch plan if it helps to explain the structure. The architectural data form should supplement the photographs by explaining what is not readily visible.

Level IV documentation consists of completed HABS/HAER inventory cards. This level of documentation, unlike the other three levels, is rarely considered adequate documentation for the HABS/HAER collections but is undertaken to identify historic resources in a given area prior to additional, more comprehensive documentation.

#### **Standard II: Quality**

- 1. Requirement: HABS and HAER documentation shall be prepared accurately from reliable sources with limitations clearly stated to permit independent verification of information.
- 2. Criteria: For all levels of documentation, the following quality standards shall be met:
  - a. Measured drawings: Measured drawings shall be produced from recorded, accurate measurements. Portions of the building that were not accessible for measurement should not be drawn on the measured drawings but clearly labeled as not accessible or drawn from available construction drawings and other sources and so identified. No part of the measured drawings shall be produced from hypothesis or non-measurement related activities. Documentation Level I measured drawings shall be accompanied by a set of field notebooks in which the measurements were first recorded. Other drawings prepared for Documentation Levels II and III, shall include a statement describing where the original drawings are located.
  - b. Large format photographs: Large format photographs shall clearly depict the appearance of the property and areas of significance of the recorded building, site, structure or object. Each view shall be perspective-corrected and fully captioned.
  - c. Written history: Written history and description for Documentation Levels I and II shall be based on primary sources to the greatest extent possible. For Levels III and IV, secondary sources may provide adequate information; if not, primary research will be necessary. A frank assessment of the reliability and limitations of sources shall be included. Within the written history, statements shall be footnoted as to their sources, where appropriate. The written data shall include a methodology section specifying name of researcher, date of research, sources searched, and limitations of the project.

- 3. Test: Inspection of the documentation by HABS/HAER staff.
- 4. Commentary: The reliability of the HABS/HAER collections depends on documentation of high quality. Quality is not something that can be easily prescribed or quantified, but it derives from a process in which thoroughness and accuracy play a large part. The principle of independent verification of HABS/HAER documentation is critical to the HABS/HAER collections.

#### **Standard III: Materials**

- 1. Requirement: HABS and HAER documentation shall be prepared on materials that are readily reproducible for ease of access; durable for long storage; and in standard sizes for ease of handling.
- 2. Criteria: For all levels of documentation, the following material standards shall be met:
  - a. Measured Drawings:

Readily Reproducible: Ink on translucent material.

Durable: Ink on archivally stable materials.

Standard Sizes: Two sizes: 19 X 24" or 24 X 36".

b. Large Format Photographs:

Readily Reproducible: Prints shall accompany all negatives.

Durable: Photography must be archivally processed and stored. Negatives are required on safety film only. Resin-coated paper is not accepted. Color photography is not acceptable.

Standard Sizes: Three sizes: 4 X 5", 5 X 7", 8 X 10".

c. Written History and Description:

Readily Reproducible: Clean copy for xeroxing.

Durable: Archival bond required.

Standard Sizes: 81/2 X 11".

d. Field Records:

Readily Reproducible: Field notebooks may be xeroxed. Photo identification

sheet will accompany 35 mm negatives and contact sheets.

Durable: No requirement

Standard Sizes: Only requirement is that they can be made to fit into a 9½ X

12" archival folding file.

- 3. Test: Inspection of the documentation by HABS/HAER staff.
- 4. Commentary: All HABS/HAER records are intended for reproduction; some 20,000 HABS/HAER records are reproduced each year by the Library of Congress. Although field records are not intended for quality reproduction, it is intended that they be used to supplement the formal documentation. The basic durability performance standard for HABS/HAER records is 500 years. Ink on mylar is believed to meet this standard, while color photography, for example, does not. Field records do not meet this archival standard, but are maintain in the HABS/HAER collections as a courtesy to the collection user.

#### **Standard IV: Preservation**

- 1. Requirement: HABS and HAER documentation shall be clearly and concisely produced.
- 2. Criteria: For levels of documentation as indicated below, the following standards for presentation will be used:
  - a. Measured Drawings: Level I measured drawings will be lettered mechanically (i.e., Leroy or similar) or in a handprinted equivalent style. Adequate dimensions shall be included on all sheets. Level III sketch plans should be neat and orderly.
  - b. Large format photographs: Level I photographs shall include duplicate photographs that include a scale. Level II and III photographs shall include, at a minimum, at least one photograph with a scale, usually of the principal facade.
  - c. Written history and description: Data shall be typewritten on bond, following accepted rules of grammar.
  - 3. Test: Inspection of the documentation by HABS/HAER staff.

#### <u>Architectural and Engineering Documentation Prepared for Other Purposes</u>

Where a preservation planning process is in use, architectural and engineering documentation, like other treatment activities, are undertaken to achieve the goals identified by the preservation planning process. Documentation is deliberately selected as a treatment for properties evaluated as a significant, and the development of the documentation program for a property follows from the planning objectives.

Documentation efforts focus on the significant characteristics of the property, as defined in the previously completed evaluation. The selection of a level of documentation and the documentation techniques (measured drawings, photography, etc.) is based on the significance of the property and the management needs for which the documentation is being performed. For example, the kind and level of documentation required to record a historic property for easement purposes may be less detailed than that required as mitigation prior to destruction of the property. In the former case, essential documentation might be limited to the portions of the property controlled by the easement, for example, exterior facades; while in the latter case, significant interior architectural features and non-visible structural details would also be documented.

The principles and content of the HABS/HAER criteria may be used for guidance in creating documentation requirements for other archives. Levels of documentation and the durability and sizes of documentation may vary depending on the intended use and the repository. Accuracy of documentation should be controlled by assessing the reliability of all sources and making that assessment available in the archival record; by describing the limitations of the information available from research and physical examination of the property and by retaining the primary data (field measurements and notebooks) from which the archival record was produced. Usefulness of the documentation products depends on preparing the documentation on durable materials that are able to withstand handling and reproduction, and in sizes that can be stored and reproduced without damage.

#### Recommended Sources of Technical Information and Annotated Bibliography<sup>3</sup>

Recording Historic Structures is available through AIA Press, request publication #ISBN 1-55835-018-7 (hardcover - \$26.95) or #ISBN 1-55835-021-7 (softcover - \$19.95), plus \$3.00 shipping charge, and D.C. or Maryland sales tax, if applicable. AIA Order Department, 9 Jay Gould Court, P.O. Box 753, Waldorf, Maryland 20601.

Recording Historic Structures. John A. Burns, editor. Washington, D.C.: The AIA Press, 1989.

With over 200 photographs, drawings, illustrations, a bibliography, and an index, this handbook discusses each aspect of the documentation of historic structures, using examples from the HABS/HAER collection.

The following printed materials are available by writing to: HABS/HAER - National Park Service, P.O. Box 37127, Washington, D.C. 20013-7127. Please send check or money order made out to the U.S. Treasury, to cover the cost of reproduction and handling. Availability and price accurate as of June 1, 1990.

Guidelines for Recording Historic Ships. Richard K. Anderson, Jr. Washington, D.C.: Historic American Buildings Survey/Historic American Engineering Record, National Park Service, 1988. Free, limited quantity.

This document marks the revival of the 1930's Historic American Merchant Marine Survey and provides the definitive guide to maritime recording.

HABS Field Instructions for Measured Drawings. Washington, D.C.: Historic American Buildings Survey/Historic American Engineering Record, National Park Service, 1981. \$5.00 Gives procedures for producing measured drawings of historic buildings to HABS/HAER standards.

HABS Historian's Procedures Manual. Washington, D.C.: Historic American Buildings Survey/Historic American Engineering Record, National Park Service, 1983. \$2.00 Provides guidelines for producing written data on historic buildings to HABS/HAER standards.

HAER Field Instructions. Washington, D.C.: Historic American Buildings Survey/ Historic American Engineering Record, National Park Service, 1981. \$5.00

Provides guidelines for documenting to HABS/HAER standards, historic engineering and industrial sites and structures with measured drawings and written data.

<sup>&</sup>lt;sup>3</sup>The original recommended sources of technical information contained in the *Federal Register* notice of September 29, 1983 have been omitted since most are out of print and/or superceded. The above recommended sources of technical information represent information available and current as of 1990.

Specifications for the Production of Photographs. Washington, D.C.: Historic American Buildings Survey/Historic American Engineering Record, National Park Service, 1984. \$2.00 Provides criteria for the production of large format photographs for acceptance to the HABS/HAER collection.

Transmitting Documentation to HABS/HAER WASO. Washington, D.C.: Historic American Buildings Survey/Historic American Engineering Record, National Park Service, 1985. \$2.00

Provides transmittal procedures and archival requirements of documentation for acceptance to the HABS/HAER collection.

Industrial Eye is available from (request publication #ISBN 0-89133-124-7): Decatur House Museum Shop, 1600 H Street, NW, Washington, D.C. 20006. Please enclose a check or money order made out to the National Trust for \$34.95 plus \$3.00 for postage and handling.

Industrial Eye. Photographs by Jet Lowe from the Historic American Engineering Record. Washington, D.C.: National Trust for Historic Preservation, 1987.

Photographs of the county's engineering and industrial landmarks, illustrating the use of large format photography to document historic engineering works and interpret industrial processes. All photographs meet HABS/HAER standards.

A Record in Detail is available for \$34.95 plus \$2.50 postage and handling from: University of Missouri Press, 200 Lewis Hall, Columbia, Missouri 65211.

A Record in Detail: The Architectural Photographs of Jack E. Boucher. Columbia: University of Missouri Press, 1988.

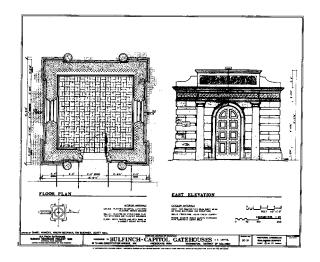
A selection of the works of HABS photographer Jack E. Boucher, demonstrating the effective use of large format photography to record historic buildings. All photographs meet HABS/HAER standards.


Architectural Graphic Standards, Eighth Edition. American Institute of Architects. New York: John Wiley & Sons, Inc., 1988.

The standard reference for architectural information, this edition is the first to have a chapter on historic preservation, including four pages on HABS.

For further information about HABS/HAER contact:


Historic American Buildings Survey/ Historic American Engineering Record National Park Service P.O. Box 37127 Washington, D.C. 20013-7127






#### Measured Drawings:

Measured drawings shall be produced from recorded, accurate measurements. Portions of the building that were not accessible for measurement should not be drawn on the measured drawing but clearly labeled as not accessible or drawn from available construction drawings and other sources and so identified. Since measured drawings must be readily reproducible and durable, HABS/HAER standards call for ink on translucent and archivally stable materials, such as mylar. As illustrated in the reductions above, drawings are produced in two standard sizes, 19 X 24" and 24 X 36".



#### Large Format Photographs:

HABS/HAER standards require that large format (cameras that produce 4 X 5", 5 X 7", or 8 X 10" negatives) photographic documentation be done with black and white film. A print must accompany each negative. The negatives and contact prints are archivally treated and the contact paper is fiber-based instead of resin-coated (RC). The paper and negatives must have had sufficiently long washings in water in order to remove all processing chemicals.

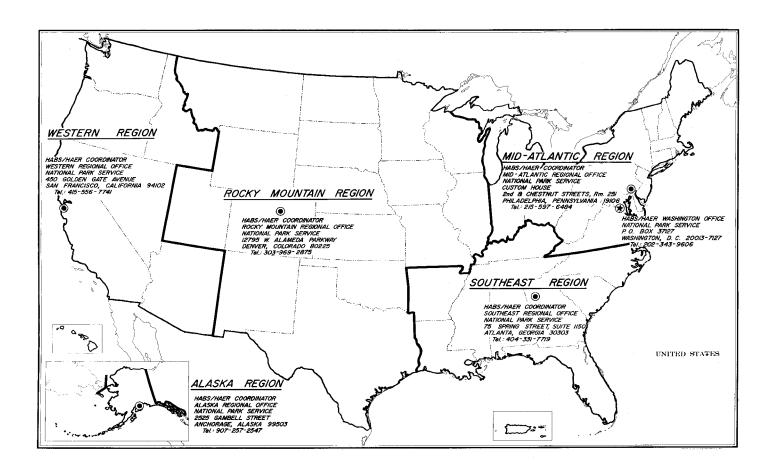


#### Written History and Description:

Written history and description are based on primary sources to the greatest extent possible and should include an assessment of the reliability and limitations of the sources. Within the written history, statements shall be footnoted as to their sources, where appropriate. The written data shall include a methodology section specifying the name of the researcher, date of research, sources researched, and limitations of the project. The histories will be submitted on 8½ X 11" archival bond.

#### MITIGATIVE DOCUMENTATION PROGRAM

Under the provisions of the amended National Historic Preservation Act, Federal agencies are required to produce documentation to HABS/HAER standards on buildings, structures, sites, and objects that are listed in or eligible for listing in the National Register of Historic Places and that are threatened with demolition or substantial alteration by projects with Federal involvement. The five National Park Service regional offices charged with external historic preservation responsibilities administer the HABS/HAER mitigative documentation program. The actual work is usually conducted by contractors and supervised by the responsible Federal agency. The documentation produced is reviewed by the regional coordinator and transmitted to the HABS/HAER Washington office for inclusion in the HABS/HAER collections at the Library of Congress.



SUMMARY  PERFORMANCE STANDARDS OF THE HISTORIC AMERICAN BUILDINGS SURVEY/HISTORIC AMERICAN ENGINEERING RECORD (HABS/HAER)  (SECRETARY OF THE INTERIOR'S STANDARDS FOR ARCHITECTURAL AND ENGINEERING DOCUMENTATION, FEDERAL REGISTER, SEPTEMBER 29, 1983, PP. 44730-4734)	ICE STAND THE INTERI	ARDS C	NF THE HI	ISTORIC OR ARCHI	AMERICA! TECTURAL	SU N BUILDIII AND ENGIN	SUMMARY DINGS SURY IGINEERING DO	VEY/HIST	ORIC AMI TION, FEDE	ERICAN E	<b>'NGINEER</b> <i>Ter</i> , septe	ING REC(	SUMMARY THE HISTORIC AMERICAN BUILDINGS SURVEY/HISTORIC AMERICAN ENGINEERING RECORD (HABS/HAER) DARDS FOR ARCHITECTURAL AND ENGINEERING DOCUMENTATION, <i>FEDERAL REGISTER</i> , SEPTEMBER 29, 1983, PP. 44730-44734)	<b>S/HAER)</b> 1730-44734)		
STANDARDS	I. CONTENT	TENT			II. QU	QUALITY			III. MA	MATERIALS	s		IV. PRI	PRESENTATION	VIION	
REQUIREMENTS	"DOCUMENTATION SHALL EXPLICATE AND ILLUSTRA SIGNIFICANT ON YALUABL HISTORIC BUILDING, SITE OR OBJECT BEING DOCUM	ATION SHAI AND ILLUSTI OR VALUAI ILDING, SIT BEING DOCU	"DOCUMENTATION SHALL ADEQUATELY EXPLICATE AND ILLUSTRATE WHAT IS SIGNIFICANT ON VALUABLE ABOUT THE HISTORIC BUILDING, SITE STRUCTURE OR OBJECT BEING DOCUMENTED."	ELY IS IN IN I	"HABS AN BE PREPAI SOURCES V TO PERMIT INFORMATI	"Habs and haer documentation shall be prepared accurately, from reliable souces with limitations clearly stated to permit independent verhigation of information."	UMENTATION TELY, FROM I 10NS CLEARL NT VERIFICAT	) SHALL RELIABLE Y STATED ION OF	"HABS AN PREPARED REPRODUC FOR LONG FOR EASE	"Hars and harr documentation shall be Prepared on materials that are readily Reproducible for ease of access; durable For long storage; and in standard sizes For ease of handling."	IMENTATION : LS THAT ARE E OF ACCESS; ID IN STANDA	SHALL BE READILY DURABLE RD SIZES	"HABS ANI Be Clearl	D HAER DOCL Y AND CONC	BE CLEARLY AND CONCISELY PRODUCED."	SHALL CED."
CRITERIA	-	=	=	2	1	-	Ш	2	-	=	=	2	-	=	■	≥
A. MEASURED DRAWING					MEASURED	DRAWINGS ARE TO FROM RECORDED	ARE TO BE RDED.		INK ON TRANS- LUCENT MATERIAL	8×10" PHOTO- COPY	INK ON BOND PAPER	INK ON INVENTORY CARD	ADEQUATE	E DIMENSION	adequate dimensions on all sheets	EETS
	SET OF MEAS.	SEE PHOTOS BELOW	SKETCH PLAN	INVEN- TORY CARD	ACCURATE THOSE POF	ACCURATE MEASUREMENTS THOSE PORTIONS DRAWN F	ENTS.	STING	INK ON /	ARCHIVALLY STABLE MATERIAL	STABLE MATE	RIAL	MECH. LETTER- ING		SKETCH PLANS SHALL	
	DWGS.				SO IDENTIF	DHAWINGS OR OTHER SOURCES SHOULD BE SO IDENTIFIED AND SOURCES LISTED.	SOURCES SHI URCES LISTEI	).	19×24" 0R 24×36"	8×10" PHOTO- COPY	8½×11″	INVEN- TORY CARD	OR EQUIVA- LENT		BE NEAT AND ORDERLY	
B. PHOTOGRAPHS	Large format photographs exterior & interior	AAT PHOTO( INTERIOR	SRAPHS		PHOTOGRA	PHS SHALL (	LEARLY		PRINTS SI	PRINTS SHALL ACCOMPANY ALL NEGATIVES	ANY ALL NE	GATIVES	DUPLI	MIN. OF ONE PHOTO WITH A SCALE (PRINCIPAL FACADE)	VE PHOTO ALE FACADE)	
	LARGE FORMAT			35mm B&W	PROPERTY SIGNIFICAN	DEPIOL LINE APPERANCE OF THE PROPERTY AND AREAS OF SIGNIFICANCE.	9.9 5.		MUST	MUST BE ARCHIVALLY PROCESSED NO R/C PAPER	LY PROCESSI APER		CATE PHOTOS WITH A SCALE			1
	— SELECT EXISTING DWGS — SELECT HISTORIC VIEWS	TING DWGS ORIC VIEWS			ALL VIEWS CORRECTEI	all views are to be perspective. Corrected and fully captioned.	PERSPECTIVE CAPTIONED.		4×5" (	4×5" OR 5×7" OR 8×10"	8×10"	35mm FILM	STICK		. , <u>, , , , , , , , , , , , , , , , , ,</u>	
C. WRITTEN DATA	HISTORY AND	AND			BASED ON PRIMARY SOURCES	PRIMARY	Secondary Sources May provide Adequate Information	SOURCES E ADEQUATE	,	CLEAN COPY FOR XEROXING	OR XEROXING					TYPED
	DESCRIPTION IN NARRATIVE OR OUTLINE	ION TIVE	ONE PAGE SUM- MARY	INVEN- TORY CARD	INCLUDE: - METHOU - NAME 0	LUDE: METHODOLOGY NAME OF RESEARCH & DATE OF RESEARCH	& DATE OF R	TESEARCH		ARCHIVAL BOND REQUIRED	ND REQUIRED		TY.	TYPEWRITTEN ON BOND	z	NVEN-
	Z A					sources Frank assessment of sources and Their Limitations	T OF SOURCE	S AND		8½×11″	:11"				-	
D. OTHER	OTHER MEDIA CAN AND HA	A CAN AND	HAVE BEEN	USED. CONT	ve been used. Contact habs/haer office before employing a media other than those specified above.	ER OFFICE BE	FORE EMPLC	YING A MEDI	4 ОТНЕВ ТНА	AN THOSE SPI	ECIFIED ABOV					
TESTS	INSPECTION	INSPECTION BY HABS/HAER		STAFF. DOCL	OFFICE STAFF. DOCUMENTATION NOT MEETING HABS/HAER STANDARDS WILL	JOT MEETING	HABS/HAER	STANDARDS V	MILL BE REFUSED	USED.						
COMMENTARIES	KIND AND A SHOULD BE AND SIGNIFI STRUCTURE	MOUNT OF APPROPRIA CANCE OF T OR OBJECT	KIND AND AMOUNT OF DOCUMENTATION SHOULD BE APPROPRIATE TO THE NATURE, AND SIGNIFICANCE OF THE BUILDING, SITE, STRUCTURE OR OBJECT BEING DOCUMENTED.	TION VATURE, 3, SITE, JMENTED.	The Princ Tion is cr Of Habs/H	THE PRINCIPLE OF INDEPENDENT VERIFICA- TION IS PRITICAL IN ASSURING HIGH QUALITY OF HABS/MAER MATERIALS.	PENDENT VE Suring High ALS.	rifica- I quality	BASIC DUF IS 500 YEA	BASIC DURABILITY PERFORMANCE STANDARD IS 500 YEARS.	FORMANCE S	FANDARD	Habs/Haeh Special C( Of Congre	A ARE MOST DILECTIONS , SS.	Habs/Haer are most widely used of Special collections at the Library of congress.	O OF ARY
<b>'</b>	1000	lo														

Robert J. Kapsch - from the Association for Preservation Technology Bulletin Vol. XXII No. 1/2 1990, p.32.

