


FY 16 Southwest Pass - West Bay - Cutterhead Dredge (EW ELLEFSEN) Placement Sites



FY 16 Southwest Pass - West Bay - Cutterhead Dredge Placement Sites



FY 16 Southwest Pass - West Bay - Cutterhead Dredge Placement Sites



FY 16 Southwest Pass - West Bay - Cutterhead Dredge Placement Sites



FY 16 Southwest Pass - West Bay - Cutterhead Dredge (GD MORGAN) Placement Sites



FY 16 Southwest Pass - Mile 1.2R BHP - Cutterhead Dredge (CAPTAIN FRANK) Placement Site



Southwest Pass - Mile 14.2L BHP (Burrwood Bayou) - GD MORGAN Placement Site



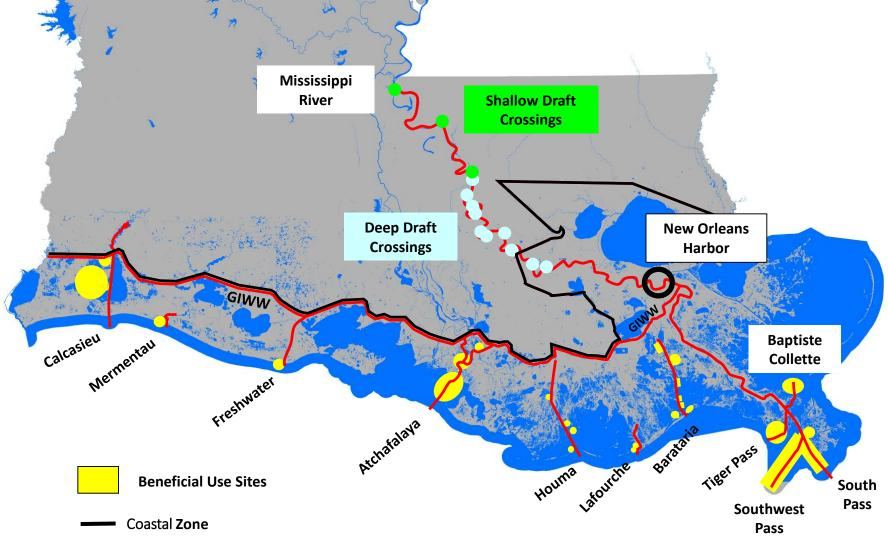
FY 16 Atchafalaya River - Bay Channel - Big Island Placement Site



FY 16 Atchafalaya River - Bay Channel - Big Island Placement Site







### Beneficial Use of Dredged Material



# MVN Beneficial Use of Dredged Material

## **Average Annual Totals**

Maintenance Dredging = 74,440,564 CY

Fluff = 16,319,069 CY

Unavailable = 18,689,262 CY

Suitable & Available for BU = 39,432,233 CY

BENEFICIAL USE = 16,438,861 CY

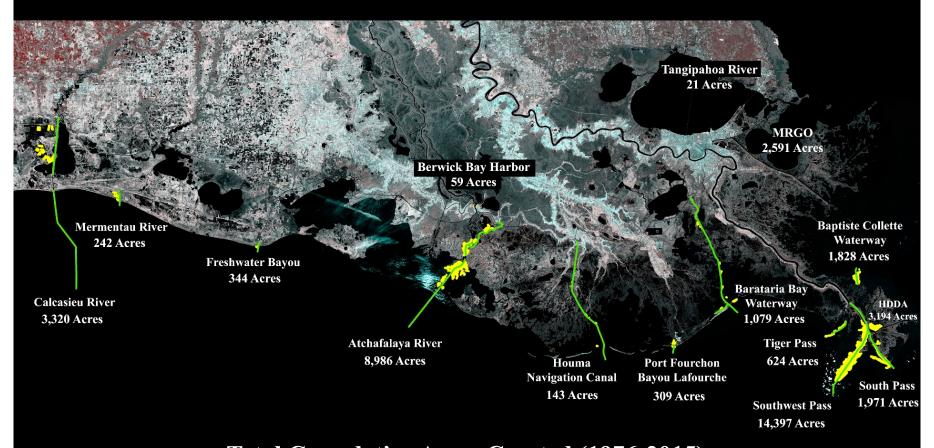


# NEW ORLEANS DISTRICT Beneficial Use of Dredged material 1976-2015

- ~ 32,623 acres wetlands
- ~ 3,485 acres other habitats
- ~ 3,000 acres uplands (Southwest Pass)

1976- 2015 ~39,108 acres of created land (~61 square miles of land)

#### Louisiana Coast Beneficial Use Placement



### Total Cumulative Acres Created (1976-2015) 39,108 Acres

(~61.1 square miles of land)



Federal Authorized
Navigation Channels

32,623 Acres - Marsh Habitat 3,485 Acres - Other Coastal Habitat 3,000 Acres - Miss River Delta Upland Habitat

