EXHIBIT XII

COMMUNITY DOCK AGREEMENT EXAMPLE

		DATE.
TO:	ADDRESS:	
LOCATION:		
PERMIT NO:		
of, h	nave been appointed design (Incorporated club or hom	nated agent to act on behalme owners association).
I,, rof members of the communit	nave been appointed design cy dock.	nated agent to act on behal
I understand that Perm Designated Representative, upon the following conditi	I agree that issuance of	for a community dock. As the permit is dependent

- a. Users of community docks must own an undivided interest proportionate to use in the dock and each member will be obligated to bear a proportional share of construction, maintenance and upkeep expenses. Community dock members are encouraged to form a legal association.
- b. The Resource Management Office will be provided with list of all individuals having interest in the community dock. Individuals may not hold interest in more than one dock slip in one or more community docks. When a share of a community dock is sold, the name and address of the new owner and previous owner will be furnished to the Resource Management Office.
- c. No boats or slips may be rented at community docks, and guests may not moor their boats at community docks except for temporary use, not to exceed the length of stay of the guest. No commercial activities will be permitted on the dock or on public lands adjacent to it.
- d. A permit for a community dock does not give the members any exclusive rights with regard to the use of public lands for access, parking, or utilities to serve the dock nor to remove vegetation or trees, to construct breakwaters to protect the dock from wave damage, or to install buoys to restrict speeds of passing boats.
- e. The permit will be reassigned with the permission of the Resource Manager.
- f. The shoreline adjacent to a community dock will be kept clean by dock members and maintained free of litter and debris, including building materials.
- g. It will be the responsibility of all community dock members to provide for general safety of other members and/or guests on and around the community dock.

- h. Members of the community dock, their guests and others shall save and hold the U.S. Government and its authorized representatives harmless from all claims for damages.
- i. Community dock members shall not discriminate against any person or persons because of race, religion, color, creed, or national origin in conduct of operations on premises. Community dock members must allow other applicants to add on to the dock, if natural physical conditions permit, provided the maximum number of ten slips is not exceeded.
- j. The community dock must be constructed in accordance with the West Point Lake Shoreline Management Plan. Enclosed docks or slips will not be permitted. The facility shall be designed as a whole, but individual units may be built as needed and authorized by modification of the permit. The Designated Representative, on behalf of the members, may request expansion of the community dock. However, no expansion or alteration may be accomplished until detailed plans and specifications have been approved by the Resource Manager.
- k. All conditions of the West Point Lake Shoreline Management Plan will be adhered to.

I agree to discuss the above conditions with all members of the community dock association and act as Designated Representative until such time as another agent is appointed. Such appointment must be furnished in writing and approved by the Resource Manager. As agent, I will ensure the above conditions are adhered to and that the community dock facility is maintained in a safe, structurally sound and attractive manner at all times. I understand that I may be required to appear before a U.S. Magistrate for noncompliance with terms and conditions of this permit.

	(SEAL)
DATE	

Resource Manager West Point Lake

PROPERTY OWNERS ASSOCIATION COMMUNITY FLOATION FACILITY Permit/License List of lot owners assigned to facility

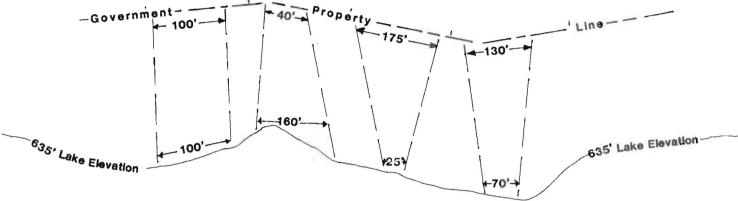
Slip#1. Slip#2. Slip#3. Slip#4. Slip#5. Slip#6. Slip#7. Slip#8. Slip#9. Slip#10. EXHIBIT XIII



Conditions for Limited, Minor Underbrushing

on West Point Lake

Underbrushing permits will be limited to a strip averaging 100 feet in width, extending from the government property line to the shoreline (635' M.S.L. elevation.) The width at the government property line plus the width at the shoreline may not exceed a sum of 200 linear feet.



CONDITIONS:

- 1. Permittee may cut and remove only undesirable trees and underbrush five (5) inches or less in diameter at ground level, leaving trees no more than eight (8) feet apart or less. (Eight-by-eight spacing)
- 2. Permittee may not cut a tree or trees larger than five (5) inches in diameter at ground level unless approved and marked by the Ranger. Dead trees must also be approved and marked by Ranger before removal.
- 3. Permittee <u>may not</u> cut or remove any native ornamental plants or trees (such as dogwoods, magnolias, azaleas, etc.) regardless of spacing, unless specifically authorized and marked by the Ranger.
- 4. Permittee may prune low limbs on large trees from ground up to a height of ten (10) feet, or 1/3 the height of the tree, whichever is less. Limbs will be trimmed close to the trunk.
- 5. Permittee may use only hand tools (power or manual). No equipment larger than small riding mowers may be used. Mowers may not be used on slopes where the removal of grass and leaf mulch will contribute to soil erosion. No heavy equipment may be left or operated on public land. When questions arise about a specific kind of equipment, permittee should contact the Ranger.
- 6. Permittee will not use herbicides, insecticides, or any kind of biological control chemicals on public land. If unusual conditions exist, such as a kudzu infestation, the permittee should contact the Resource Management Office to determine if a Specified Acts Permit may be obtained.
- 7. Permittee may pile and burn underbrush authorized for cutting by this permit. If underbrush is burned on public property, all burning must take place below the 635' M.S.L. elevation. All burning must comply with state regulation; permittee must contact the county office of the state forestry commission prior to burning and get permission to burn. No controlled or prescribed burning is permitted.
- 8. Permittee may plant up to four (4) <u>native</u> trees or shrubs (dogwood, redbud, wax myrtle, etc.) without prior approval, provided they are located in a random fashion and do not displace existing vegetation. Larger scale projects require prior approval of a planting plan.



Conditions for Grandfathered Limited, Minor Underbrushing

on West Point Lake

Underbrushing permits will be limited to area identified on the Shoreline Use Permit Site Sheet Plan and in the Special Conditions portion of the Shoreline Use Permit form SAD 3185-R. Underbrushing will be permitted under these guidelines until the adjacent private property fronting the underbrushing area is sold or changes ownership.

CONDITIONS:

- 1. Permittee may cut and remove only undesirable trees and underbrush five (5) inches or less in diameter at ground level, leaving trees no more than eight (8) feet apart or less. (Eight-by-eight spacing)
- 2. Permittee may not cut a tree or trees larger than five (5) inches in diameter at ground level unless approved and marked by the Ranger. Dead trees must also be approved and marked by Ranger before removal.
- 3. Permittee <u>may not</u> cut or remove any native ornamental plants or trees (such as dogwoods, magnolias, azaleas, etc.) regardless of spacing, unless specifically authorized and marked by the Ranger.
- 4. Permittee may prune low limbs on large trees from ground up to a height of ten (10) feet, or 1/3 the height of the tree, whichever is less. Limbs will be trimmed close to the trunk.
- 5. Permittee may use only hand tools (power or manual). No equipment larger than small riding mowers may be used. Mowers may not be used on slopes where the removal of grass and leaf mulch will contribute to soil erosion. No heavy equipment may be left or operated on public land. When questions arise about a specific kind of equipment, permittee should contact the Ranger.
- 6. Permittee will not use herbicides, insecticides, or any kind of biological control chemicals on public land. If unusual conditions exist, such as a kudzu infestation, the permittee should contact the Resource Management Office to determine if a Specified Acts Permit may be obtained.
- 7. Permittee may pile and burn underbrush authorized for cutting by this permit. If underbrush is burned on public property, all burning must take place below the 635' M.S.L. elevation. All burning must comply with state regulation; permittee must contact the county office of the state forestry commission prior to burning and get permission to burn. No controlled or prescribed burning is permitted.
- 3. Permittee may plant up to four (4) <u>native</u> trees or shrubs (dogwood, redbud, wax myrtle, etc.) without prior approval, provided they are located in a random fashion and do not displace existing vegetation. Larger scale projects require prior approval of a planting plan.




Conditions for a Five Foot Wide Meandering Pathway

on West Point Lake

Permits for vegetation removal on public lands allocated as "Protected" will be limited to a five (5) foot wide meandering pathway extending from the public property line to the shoreline. No underbrushing or other vegetative removal is permitted in these areas.

CONDITIONS:

- 1. The five foot wide pathway will meander (twist; turn; wander; wind; ramble) following the contour or the lay of the land as closely as possible.
- 2. Permittee may cut and remove only undesirable trees and underbrush five (5) inches or less in diameter at ground level within the bounds of the five foot wide pathway.
- 3. Permittee may not cut a tree or trees larger than five (5) inches in diameter at ground level unless approved and marked by the Ranger. Dead trees must also be approved and marked by Ranger before removal.
- 4. Permittee <u>may not</u> cut or remove any native ornamental plants or trees (such as dogwoods, magnolias, azaleas, etc.) unless specifically authorized and marked by the Ranger.
- 5. Permittee may prune low limbs on large trees from ground up to a height of ten (10) feet or 1/3 the height of the tree, whichever is less if the limbs hang over the five foot wide pathway. Limbs will be trimmed close to the trunk.
- 6. Permittee may use only hand tools (power or manual). No equipment larger than small riding mowers may be used. Mowers may not be used on slopes where the removal of grass and leaf mulch will contribute to soil erosion. No heavy equipment may be left or operated on public land. When questions arise about a specific kind of equipment, permittee should contact the Ranger.
- 7. Permittee will not use herbicides, insecticides, or any kind of biological control chemicals on public land. If unusual conditions exist, such as a kudzu infestation, the permittee should contact the Resource Management Office to determine if a Specified Acts Permit may be obtained.
- 8. Permittee may pile and burn underbrush authorized for cutting by this permit. If underbrush is burned on public property, all burning must take place below the 635' M.S.L. elevation. All burning must comply with state regulation; permittee must contact the county office of the state forestry commission prior to burning and get permission to burn. No controlled or prescribed burning is permitted.
- 9. Permittee may plant up to four (4) <u>native</u> trees or shrubs (dogwood, redbud, wax myrtle, etc.) without prior approval, provided they are located in a random fashion and do not displace existing vegetation. Larger scale projects require prior approval of a planting plan.



WEST POINT LAKE NATIVE PLANT LIST

NATIVE TREES (* Denotes value for wildlife)

Acer barbatum				
Acer negundo				
Acer rubrum				
Betula nigra				
Carpinus caroliniana				
Carya cordiformis				
Carya glabra				
Carya ovata				
<u>Carya pillada</u>				
Carya tomentosa				
Castanea pumila				
Celtis laevigata				
Cercis canadensis Cornus florida				
Cornus florida				
Crataegus spp.				
Diospyros virginiana				
Fagus grandifolia				
Fraxinus pennsylvanica				
Ilex opaca				
Juglans nigra L.				
Juniperus virginiana L.				
Liquidambar styraciflua				
Liriodendron tulipfera				
Magnolia virginiana				
Nyssa sylvatica				
Ostrya virginiana				
Pinus echinata Mill.				
Pinus taeda L.				
Platanus occidentalis				
Populus deltoides				
Prunus serotina				
Quercus alba				
Quercus coccinea				
Quercus falcata Quercus lyrata Quercus michauxii				
Quercus lyrata				
Quercus michauxii				
Quercus nigra				
Quercus rubra				
Quercus rubra Quercus shumardii Quercus stellata				
Quercus stellata				
Salix nigra				
Tilia heterophylla				
<u>Ulmus alata</u>				
Salix nigra Tilia heterophylla Ulmus alata Ulmus americana				

*Florida Maple
Boxelder
*Red Maple
*River Birch
*American Hornbeam
*Bitternut Hickory
Pignut Hickory
*Shagbark Hickory
*Sand Hickory
*Mockernut Hickory
*Allegheny Chinkapin
*Sugarberry
Eastern Redbud
*Flowering Dogwood
*Hawthorne
*Persimmon
*American Beech
Green Ash
*American Holly
*Black Walnut
Red Cedar
*Sweetgum
Yellow Poplar
Sweetbay
Blackgum
Eastern Hophornbeam
Shortleaf Pine
*Loblolly Pine *American Sycamore
*American Sycamore
*Eastern Cottonwood
*Black Cherry
*White Oak
*Scarlet Oak
*Southern Red Oak
*Overcup Oak
*Swamp Chestnut Oak
*Water Oak
*Northern Red Oak
*Shumard Oak
*Post Oak
Black Willow
White Basswood
*Winged Elm
American Elm

NATIVE SHRUBS AND VINES (* Denotes value for wildlife)

Alnus serrulata Asimina parviflora Asimina triloba Berberis canadensis Bignonia capreolata Callicarpa americana Calycanthus floridus Campsis radicans Chionanthus virginicus Cocculus carolinus Gelsemium sempervirens Hydrangea quercifolia Hypericum prolificum Ilex laevigata Kalmia latifolia Lonicera sempervirens Malus angustifolia Morus rubra Myrica asplenifolia Myrica cerifera Parthenocissus quinquefolia Persea borbonia Philadelphus hirsutus Philadelphus inodorus Rhododendron carolinianum Rhododendron catawbiense Rhododendron minus Rhus Copallina Rubus betulifolius Rubus flagellaris Rubus trivialis Salix sericea Sassafras albidum Schisandra coccinea Smilax glauca

Smilax laurifolia

Smilax rotundifolia

Styrax grandifolius

Viburnum acerifolium

Viburnum prunifolium

Vaccinium arboreum

Viburnum dentatum

Vitis rotundifolia

Smilax pumila

*Tag Alder Dwarf Pawpaw Pawpaw American Barberry Cross Vine *Beauty Berry Sweet Shrub *Trumpet Creeper Grancy Graybeard Coral Bean Yellow Jessamine Oak Leaf Hydrangea St. John's Wort Smooth Winterberry *Mountain Laurel *Red Trumpet Honeysuckle Southern Crab Apple Red Mulberry *Sweet Fern *Wax Myrtle *Virginia Creeper Swamp Red Bay Mock Orange Philadelphus Carolina Rhododendron Catawba Rhododendron Piedmont Rhododendron Shining sumac *Blackberry *Dewberry *Southern Dewberry Silky Willow Sassafras Star Vine *Sawbrier Smilax *Smilax *Dwarf Smilax *Greenbrier *Snowbell *Sparkleberry *Maple Leaved Arrowwood *Southern Arrowwood *Blackhaw

*Muscadine



PERMIT				
TO PERFORM SPECIFIED ACTS				
RESERVOIR		NO.		
Pursuant to authority delegated by the District Engineer, U. S. Army Engineer District,, the individual hereinafter named, his agents, servants, or employees, for his				
convenience, is nereb	y granted a permit for the s	ole and express purpose to: (Describe & Locate)		
THIS DEPOSIT IS SENTE				
	D SUBJECT TO THE FOLLOWING C			
	herein authorized is not com f not previously revoked, sh	pleted on or before, all cease and be null and void.		
		s made to or upon the Government property under		
the authority of this	permit shall not thereafter	be removed or modified except upon the written		
Consent of the Reserv				
United States, under	the general supervision and	anted shall be without cost or expense to the subject to the approval of the Reservoir Manager escribed by the District Engineer.		
	nature whatsoever arising f	officers, agents and employees harmless from any rom or out of the performance of the acts		
no rights of supervis		l estate is conveyed hereby. The permittee has the Government-owned lands, and the free use of the public.		
a sign displaying the	following number	prior to the above date and thereafter to maintain The number shall be not less than three inches in d readily visible from both the water and land side.		
that area between ele control pool when rea		level of the reservoir may rise into the flood control and may draw down below the top of the power		
DATE	tirea by other project needs.	RESERVOIR MANAGER		
		of		
(Permittee)				
		(Address)		

EXHIBIT XVI

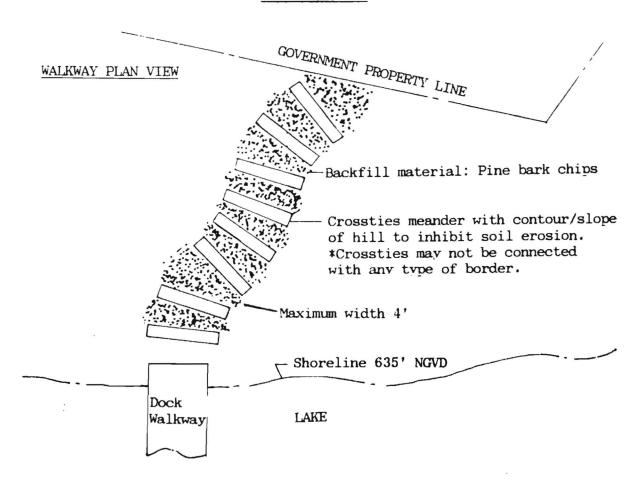


Guidelines for Planning an Improved Walkway

on West Point Lake

Plans must be submitted showing proposed dimensions and construction materials. The walkway should follow the topography and be of simple design.

SAMPLE DESIGN



WALKWAY CONSTRUCTION CROSS-SECTION

