

LAKE OF THE SKY JOURNAL


LAKE TAHOE OUTDOOR RECREATION GUIDE

MAPS . TRAILS . CAMPING . HIKING . VISITOR CENTERS . TOURS

VOLUME XXXVII

FREE

SPRING 2012- SPRING 2013




EXPLORE THE LAKE TAHOE BASIN

Walk on trails to many of the basin's peaceful vista points, enjoy miles of picturesque shoreline, hike to stunning mountaintop views, or adventure into Desolation Wilderness for the day or overnight.

Here's your guide to exploring the Lake Tahoe Basin!





Please look inside for additional recreation information or visit the USFS Lake Tahoe Basin Management Unit online.

Taylor Creek Visitor Center

Lake of the Sky Ampitheater . Easy Trails . Tours . Stream Profile Chamber . Lake Access . Information Directions:

VISITOR CENTER PHONE: (530) 543 - 2674

Located on Hwy 89: 3 miles north of South Lake Tahoe

6 miles south of Emerald Bay

(See Map on Page 12)

GPS Coordinates: Latitude: 38.9356 Longitude: -120.0530

Weekends Only: May 26^{th} - June 15^{th} 9 a.m. to 4:30 p.m. Open Daily: June 9^{th} - Sept. 3^{rd} 9 a.m. to 5:30 p.m.

Sept. 4th - Oct. 31st 9 a.m. to 4:30 p.m.

*Stream Profile Chamber closes 30 minutes before Visitor Center.

EXPLORE TAYLOR CREEK TRAILS

The Rainbow Trail is our most popular trail, winding through the meadow on its way to Taylor Creek and the Stream Profile Chamber.

Smokey's Trail teaches children about campfire safety and they will find Smokey at the end of the trail waiting for a photo.

The Forest Tree Trail introduces you to the Jeffrey pine and the animals that live beneath its branches.

The Lake of the Sky Trail recounts early visitors' impressions of Lake Tahoe as it leads to the edge of the lake.








LAKE OF THE SKY AMPHITHEATER

presents the

SUMMER 2012 KEYNOTE SPEAKER SERIES

Thursday nights in July and August
Complete schedule available at Taylor Creek Visitor Center
*Suggested donations help the Tahoe Heritage Foundation support programs
such as these. \$5



Wild Things: July 5th & August 30th

An Evening with Mark Twain: July 12th & August 2nd

Winged Flight at Night: July 19th & August 16th

Climate Change, Forests and Fire: July 26th

Leave No Trace: August 9th

Stargazing with Richard Combs: August 23rd

July and August Ranger Programs

All programs are accesible except "Kids in the Creek".

*Suggested donations help the Tahoe Heritage Foundation support programs such as these.

SUNDAY, TUESDAY, & FRIDAY

RAINBOW WALK

10:30 a.m.

Explore the Rainbow Trail at Taylor Creek and the underground stream profile chamber.

<u>TUESDAY</u>

NIGHT WALK

July 8:30 p.m./ August 8:00 p.m. Discover Taylor Creek's nightlife. Remember to bring a flashlight.

WEDNESDAY

JR. FOREST RANGER

10:00 a.m.

Become a Jr. Forest Ranger and have fun while earning your ranger badge.

THURSDAY

KIDS IN THE CREEK

10:00 a.m.

What's that? A caddisfly!? Explore the creek with a forest naturalist. Wear sturdy water shoes.

Ages 6 -12

SUMMER KEYNOTE SPEAKER SERIES

Refer to schedule at left for scheduled dates.

* \$5

SATURDAY

ONLY YOU!

10:00 a.m.

Smokey Bear says "Only you can prevent wildfires." Meet him LIVE!

WILD OUTDOOR MOVIE NIGHT

July 8:30 p.m./ August 8:00 p.m. Films vary each week at the amphitheater.

*\$1

DAILY

ROVING RANGERS

All season long, rangers are available daily for conversation on other topics.

Please see weekly schedule posted at Taylor Creek Visitor Center.



2012 KOKANEE SALMON FESTIVAL

OCTOBER 6TH & 7TH FROM 10 AM TO 4 PM

A free family event that includes fish viewing, family activities, and fun facts with food vendors available on site.

TALLAC HISTORIC SITE

Baldwin Museum . Pope House . Valhalla . Boathouses . Picnic Area . Beaches . Easy Trails . Lake Access Directions:

BALDWIN MUSEUM PHONE: (530) 541 - 5227

Located on Hwy 89: 2.5 miles north of South Lake Tahoe

6.5 miles southeast of Emerald Bay

(See Map on Page 12)

GPS Coordinates: Latitude: 38.9378 Longitude: -120.0471

Museum Hours:

Weekends: May 26th to June 10th 12 to 4 p.m.

Open Daily: June 16th - Sept. 8th 10 a.m. to 4:00 p.m.

Sept. 9th - Oct. 7th 12 to 4 p.m.

(Thursday-Friday)

October 6th/7th





Join the Tallac Team and take part in the historic preservation and intepretation of the Tallac Historic Site. For details email Jackie Dumin at jdumin@fs.fed.us

SPECIAL PROGRAMS

*Suggested donations help the Tahoe Heritage Foundation support these programs.

WEDNESDAY

August 1st, August 15th, & August 29th

AFTERNOON WITH ANITA

1:00 p.m.

Join Anita Baldwin for some light refreshments while she tells you stories of the Tallac Casino and Resort, and her life.

*****\$7.50

WEDNESDAY

June 27th, July 11th, & July 18th

TEA WITH TEVIS

1:00 p.m.

Join Mrs. Tevis on the porch of the Tevis-Pope estate to hear about her life, the estate, and explore her arboretum while enjoying light refreshments.

*****\$7.50

SATURDAY

June 30th, July 21st, & September 1st VINTAGE VATICAN

4:00 p.m.

Step back in time and tour the Pope House with Mrs. Pope. Enjoy the view, sip bubbly, and sample appetizers.

*\$12.50

Summer Programs

All program tickets can be obtained at the Baldwin Museum.
*Suggested donations help the Tahoe Heritage Foundation
support programs such as these.

DAILY

(Except Wednesdays)

POPE HOUSE TOUR

May 26th- June 10th (weekends) tours at 1:00 p.m. & 2:30 p.m. June 16th- September 8th tours at 11 a.m., 1:00 p.m. & 2:30 p.m. Take a guided tour through the Pope House.

*\$5

LUCKY'S LEGACY SELF GUIDED CELL PHONE TOUR!

Available on demand.

Ask for the tour phone number and guide booklet in the Baldwin museum. \$\$2

WEDNESDAY AND FRIDAY

KITCHEN KIDS

Wednesdays June 27th- August 29th Fridays July 6th-August 31st

1:00 p.m.

Cook up a storm in the Pope Estate kitchen using old fashioned recipes.

*\$10.00 (Ages 6-12)

(RESERVATIONS STRONGLY ENCOURAGED)

SERVANT'S TOUR

June 20th- September 7th

Wednesday ONLY

11 a.m. and 2:30 p.m.

Join a Pope Family Servant for a tour around the Pope Estate to explore how servants lived and worked while summering on Lake Tahoe.

*****\$5

SATURDAY AND SUNDAY

TALLAC SITE AFTERNOON TOUR

June 16th - September 8th

3:00 p.m.

Stroll across all three estates of the Tallac Site while hearing stories of the buildings, and the families whom lived there.

*\$5

SPECIALTY TOURS

All programs can be specially arranged for groups of 6 or more. Great for larger families, child or adult birthdays, or when your group can't make a specified time.

Contact the Baldwin Museum for more information.

*****\$10

THE 27TH GREAT GATSBY FESTIVAL

The roaring twenties come to life with music, food, fun, and costume.





LAKE TAHOE BASIN CAMPGROUNDS

National Recreation Passes . Tent . Recreational Vehicles . Primitive . Developed . Campground Safety

CAMPGROUND	Number of Sites	Dump Station	Group Site	RV/Trailer Hook Up	Swimming	Showers	Toilets	Potable Water	Fees	Max RV Length	Information	Reservations
SOUTH SHORE												
1) Bayview (7day limit) (USFS)	13						X		\$15	20'	(530) 544 - 5994	No Reservations
2) Campground By The Lake (City)	170	X	X	X	X	X	X	X	\$25 - \$40	42'	(530) 542 - 6096	(530) 542 - 6096
3) Camp Richardson (USFS)	332	X		X	X	X	X	X	\$35 - \$45	35'	(530) 541 - 1801	(800) 541 - 1801
4) Eagle Point (CA St Pk) ***Closed Sur	nme	er 2	01	2**	**							
5) Fallen Leaf (USFS) 🜟	206				X	X	X	X	\$30+	40'	(530) 544 - 0426	(877) 444 - 6777
6) Luther Pass (USFS) 👲	13						X		FREE	NA	(530) 543 - 2600	No Reservations
7) KOA (Private)	60	X	X	X	X	X	X	X	\$45 - \$82	40'	(800) 562 - 3477	(800) 562 - 3477
8) Tahoe Valley (Private) 🔻	413	X	X	X	X	X	X	X	\$38 - \$58	60'	(530) 541 - 2222	(530) 541 - 2222
WEST SHORE												
9) Blackwood (USFS)	6						X		FREE	NA	(530) 543 - 2600	No Reservations
10) D.L. Bliss (CA St Pk)	168	X	X		X	X	X	X	\$35 - \$45	18'	(530) 525 - 7277	(800) 444 - 7275
11) Kaspian (USFS)	9				X		X	X	\$17	20'	(530) 583 - 3642	(877) 444 - 6777
12) Meeks Bay (USFS) 🗙	40				X		X	X	\$25	20'	(530) 583 - 3642	(877) 444 - 6777
13) Meeks Bay Resort (USFS)	28	X		X	X	X	X	X	\$25 - \$45	60'	(530) 525 - 6946	(877) 326 - 3357
14) Sugar Pine Point (CA St Pk)*	175	X	X	X	X	X	X	X	\$35	32'	(530) 525 - 7982	(800) 444 - 7275
15) William Kent (USFS) 🗙	95	X			X		X	X	\$25	40'	(530) 583 - 3642	(800) 444 - 6777
NORTH SHORE												
16) Lake Forest (City)	20				X		X	X	\$15	20'	(530) 583 - 3440	No Reservations
17) Sandy Beach (Private) ***Closed Sum	mei	· 20	12	**	*							
18) Watson Campground (USFS) 💆	6								FREE	NA	(530) 543 - 2600	No Reservations
19) Tahoe State Rec Area (CA St Pk)	38				X	X	X	X	\$35	21'	(530) 583 - 3074	(800) 444 - 7275
EAST SHORE												
20) Nevada Beach (USFS) 🜟	54				X		X	X	\$30 - \$34	45'	(775) 588 - 5562	(877) 444 - 6777
21) Zephyr Cove (USFS) 🗍 **	150	X	X	X	X	X	X	X	\$29 - \$69	40'	(775) 589 - 4907	(775) 589 - 4907
Check with Campground for pet restrictions and fees. All fees subject to change. USFS Reservations: www.recreation.gov												

Senior and Access Pass holders receive 50% discounts

Ca State Park: www.ReserveAmerica.com

Indicates year round availability California fire permit required.

NATIONAL

RECREATION PASSES

Available for purchase at Forest Service Offices.



Annual Pass

\$80 for 1 year entry to federal recreation areas.



Access Pass

Free to permanently disabled U.S. Citizens, documentation required. Lifetime discounts and entry to federal recreation areas.



SENIOR PASS

\$10 for U.S. Citizens, ages 62 and older, Lifetime discounts and entry to federal recreation areas.

Your Campfire, Your Responsibility!

NEVER LEAVE ANY CAMPFIRE UNATTENDED, EVEN WHILE AT A DEVELOPED CAMPGROUND!



BE BEAR AWARE!

EVERY YEAR, ON AVERAGE, 50 BLACK BEARS ARE KILLED IN LAKE TAHOE BASIN DUE TO AUTOMOTIVE ACCIDENTS OR BECAUSE THEY BECAME TOO COMFORTABLE AROUND PEOPLE.

PLEASE REMEMBER TO:

- Maintain your distance.
- If threatened: Get loud and large, never run from a bear.
 - Throw trash away in bear proof trash cans.
- Lock up food and toiletries in food boxes in campgrounds.
- Drive cautiously while traveling throughout Lake Tahoe Basin.

LAKE TAHOE BASIN MAP

Campgrounds . Trailheads . Visitor Centers . Historic Sites . Museums

VISITOR CENTERS

D.L. Bliss State Park

West Shore (530) 525 - 7277

Explore Tahoe: An Urban Trailhead

(@ Heavenly Village) South Shore (530) 542 - 2908

U.C. Davis Tahoe Environmental Education Center

Incline Village Lab (775) 881 - 7560 Tahoe City Field Station (530) 583 - 3279

Meyers Interagency Visitor Center

South Shore (530) 573 - 1804

Sand Harbor Visitor Center

East Shore (775) 831 - 0494

Taylor Creek Visitor Center

South Shore (530) 543 - 2674

HISTORIC SITES & MUSEUMS

Ehrman Mansion

West Shore (tours \$5 adult/ \$3 child) (530) 525 - 7232

Gatekeeper's Museum

West Shore (\$5 adult/\$4 senior) (530) 583 - 1762

U.C. Davis Erikson Education Center

Tahoe City (775) 881 - 7562

Lake Tahoe Historical Society Museum

South Shore (free) (530) 541 - 5458

Tahoe Maritime Museum

West Shore (\$5.00) (530) 525 - 9253

Tallac Historic Site

South Shore (free, tours suggested donation of: \$5 adult/ \$3 child) (530) 541 - 5227

Thunderbird Lodge

East Shore (tours \$39 adult, \$19 child, reservations required) (800) 468 - 2463

Vikingsholm Castle

West Shore (tours \$5 adult/ \$3 child) (530) 525 - 3345

Watson Cabin

North Shore (\$3 adult/ \$1 child/\$2 senior) (530) 583 - 8717



South and West Shore Hiking



DESTINATION/TRAIL	DIFFICULTY	ELEVATION	ROUNDTRIP MILEAGE	TRAILHEAD
1. Grass Lake*	Moderate	6560'/7240'	4 mi	Glen Alpine Trailhead
2. Lake Aloha*	Moderate	7420'/8430'	12 mi	Echo Lakes Trailhead
3. Mt. Tallac via Glen Alpine Trail*	Strenuous	6560'/9735'	12 mi	Glen Alpine Trailhead
4. Mt. Tallac via Mt. Tallac Trail*	Strenuous	6480'/9735'	10 mi	Mt. Tallac Trailhead
5. Cascade Falls	Moderate	6800'/6910'	1.5 mi	Bayview Trailhead
6. Eagle Falls to Eagle Lake*	Moderate	6600'/7000'	2 mi	Eagle Falls Trailhead
7. Lake Genevieve*	Moderate	6240'/8880'	9 mi	Meeks Bay Trailhead
8. Rubicon Point Trail	Moderate	6230'/6580'	6 mi	D.L. Bliss State Park
9. Vikingsholm Trail	Moderate	6230'/6630'	2 mi	Vikingsholm Parking Lot
10. Granite Lake	Strenuous	6800'/7650'	2 mi	Bayview Trailhead
11. Lam Watah Trail	Easy	Flat	2 mi	Lam Watah Trailhead

^{*} Desolation Wilderness Day Use permit required and are available at trailheads.

^{*} Desolation Wilderness Overnight Use permit required and are available at Forest Service Offices. See page 12.

North and East Shore Hiking



DESTINATION/TRAIL	DIFFICULTY	ELEVATION	ROUNDTRIP MILEAGE	TRAILHEAD
12. Tahoe Meadows Trail**	Moderate	Level -8705'	2 mi	Tahoe Mdws Parking Lot
13. Mt. Rose Summit**	Strenuous	8700'/10,7786	12 mi	Mt. Rose Trailhead
14. Chimney Beach	Moderate	6300'/7823'	1.2 mi	Chimney Beach Trailhead
15. Brockway Summit to Martis Peak**	Moderate	6950' / 8960'	10 mi	TRT Trailhead Hwy 267
16. Secret Cove	Moderate	6423'/6223'	.5 mi	Secret Harbor Parking Lot
17. Marlette Lake**	Moderate	7823'	10 mi	Spooner Lake State Park
18. Spooner Lake	Easy	Level	2 mi	Spooner Lake State Park
19. Stateline Lookout	Easy	7017'	1 mi	Lakeshore Ave USFS Gate
20. Prey Meadows - Skunk Harbor	Moderate	6200'/6800'	3 mi	Skunk Harbor Trailhead
21. TRT - North from Spooner Lake**	Moderate	7000'/7823'	10 mi	Spooner Summit North
22. TRT - South to Genoa Peak**	Moderate	7000'/9150'	8 mi	Spooner Summit Rest Area

^{**} Part of the Tahoe Rim Trail (TRT) system. No permit required for Mt. Rose Wilderness.

BASIN BACKCOUNTRY


Tahoe Rim Trail . Walk . Hike . Photograph . Backpack . Pacific Crest Trail

The Lake Tahoe backcountry offers a variety of adventures, from the shoreline to a quiet mountain pools, walk in the woods or hike mountain switchbacks, you could find yourself in a wildflower meadow or touring the big trees.

While there, you may hear the roar of a waterfall or the gurgle of a stream.

Wherever you travel, you're sure to enjoy sweeping vistas and moments of solitude.







BACKCOUNTRY INFORMATION CENTER

Open Daily: May 26th through October 31st

Summer: (530) 543 - 2736 Winter: (530) 543 - 2694

Speak with a ranger at the Taylor Creek Visitor Center about current conditions, to obtain permits and maps, and to learn about staying safe and how you can protect your backcountry

DESOLATION WILDERNESS PERMITS REQUIRED

Maximum group size is 12 people.

NO CAMPFIRES!

DAY USE: FREE and unlimited. **OVERNIGHT USE:** \$5 per person for 1 night.

\$10 per person for 2 or more nights.

Quota season Memorial Day through September.

RESERVATIONS: www.recreation.gov

(877) 444 - 6777

(Fee: \$6 per permit/visit)

These fees support the Desolation Wilder-

BE WILDERNESS PREPARED

- Use a water filter and carry plenty of water.
- Bring a map and GPS. Know how to use them.
- Leave travel plans with a responsible party.
- Know your physical limitations.
- Pack for all conditions, weather can change rapidly.
- Be Bear Aware. Protect your food from wild animals. (Bear canisters are available on loan, FREE of charge, at Taylor Creek Visitor Center, LTBMU Supervisor's, and North Shore Offices.)



leave no trace

- Travel and camp on durable surfaces.
- Camp 200 feet from water & trails.
- Dispose of waste properly. Bury dog and human waste six inches deep.
- Use camp stoves.
- Pack it in. Pack it out.
- Stay on trails. Do not cut across switchbacks.
- Leave what you find (unless it's litter)
- Respect wildlife (plants too)
- Be considerate of other visitors

BE A FOREST SERVICE VOLUNTEER

The "Trees and Trails" program offers many opportunities to help your National Forests. Volunteers are needed not only in the backcountry but throughout the recreation program and beyond. Conservation education programs, visitor information, historic preservation, tour guides, trails work, gardening, winter programs for adults and children, are but a few of the possibilities.

Contact: (530) 543 - 2600

Visit our website: www.fs.usda.gov/ltbmu



Additional Recreation Opportunities

Programs . Annual Events . Keynote Speakers . OHVs . Bikes



LEAVE THE PAVED ROAD BEHIND...

The Lake Tahoe Basin offers several scenic OHV routes for 4x4s, quads, or dirt bikes. Ask for our new Motor Vehicle Use Map.



RIDE THE GONDOLA...

Heavenly Resort boasts of eightpassenger cabin gondolas, that take riders 2.4 miles up the mountain in 12 minutes.



CAST A LINE...

Enjoy the region's many great fishing "holes" or cast your fly rod on many of the basin's quiet streams Please refer to Nevada and California



GO ONBOARD THE M.S. DIXIE II...

The 520-passenger, award-winning M.S. Dixie II is the

largest cruising vessel in South Lake Tahoe, and a local favorite.



RIDE THE TRAILS...

For the non-motorized enthusiast, the Lake Tahoe Basin has miles of paved and dirt trails, for both mountain bikes and road bikes.



TAHOE HERITAGE FOUNDATION

Tahoe Heritage Foundation (THF) proudly supports the publication of the **Lake of the Sky Journal.** The mission of the THF is to preserve and protect the cultural heritage and natural history resources of the Lake Tahoe Basin through restoration, interpretation, and education. THF was founded in 1996 to enable a public/private partnership with the US Department of Agriculture that manages Forest Service restoration projects and interpretive activities at the Tallac Historic Site and the Visitor Center adjacent to the southern shore of Lake Tahoe. THF sponsors the programs and special events at Tallac Historic Site and Taylor Creek Visitor Center by providing many recreational, educational, and restoration opportunities in co-operation with the USDA Forest Service - Lake Tahoe Basin Management Unit, including the college internship positions at Taylor Creek Visitor Center.

> If these efforts are important to you, we need your help. Call or go online to join our mailing list. Phone: (530) 544 - 7383 Fax: (530) 544 - 7778

E-mail: info@tahoeheritage.org





Lake Tahoe Bird Festival Saturday, June 2nd, 2012

10 am to 4 pm

Native Species Festival Sunday, June 3rd, 2012

10 am to 4 pm

Free Admission . Free Educational Booths . Multiple Agencies Naturalist Guided Walks . Community Involvement Food Vendors on Site

> For More Information: Taylor Creek Visitor Center (530) 543 - 2674

WATERCRAFT INFORMATION

Mandatory Watercraft Inspections . Clean, Drain, Dry . Tahoe Keepers


HELP STOP THE SPREAD OF AQUATIC INVASIVE SPECIES

- Aquatic Invasive Species (AIS) are a serious threat to the recreational and natural resources of Lake Tahoe and surrounding waters.
- AIS compete with native species and increase algae growth that contribute to the decline of Lake Tahoe's famous water clarity.
- AIS cause extensive damage to boats, other watercraft and gear by building up on rudders, hulls, and paddles.
- Proper decontamination of all watercraft, both motorized and non-motorized, is essential in the prevention of the spread of these invasive species withinth Lake Tahoe watershed and surrounding waters.
- Please CLEAN, DRAIN, and DRY your equipment prior to leaving any body of water.
- Visit **TahoeBoatInspections.com** for information on inspections, fees, and requirements before you arrive at a launch site.









BECOME PART OF THE TAHOE KEEPERS STEWARDSHIP COMMUNITY

- AIS can be transported between waterbodies by kayaks, canoes, paddling equipment and other gear.
- As Tahoe Keepers, paddlers and other non-motorized watercraft operators in the Lake Tahoe basin are trained to Clean, Drain, and Dry their own boats and gear before moving between lakes, rivers, or streams.

For more information on how YOU can become a Tahoe Keeper Steward please visit:

Online: tahoekeepers.org Facebook: Tahoe Keepers Phone: (888) 824 - 6267



LAKE TAHOE BASIN, YOUR BACKYARD

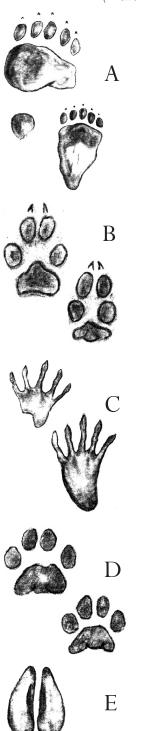
Flowers . Mammals . Birds . Amphibians . Trees . Shrubs . Invertebrates . Reptiles . Fish

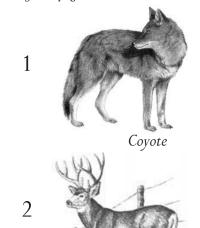
CAN YOU FOLLOW MY LEAD?

Large mammals frequent our trails and wander our forests.

Match the track to the mammal that left them for you to find.

(Answers key located at the bottom of this page)








Mule Deer



Black Bear



WHO AM I?

Lake Tahoe is home to several threatened species. Yet three stand out through history as our most culturally valuable...

can you guess who is who?


(Answers key located at the bottom of this page)







Sierra Nevada Yellow-legged Frog



Lahontan Cutthroat Trout

1.) I am a one-of-a-kind species to the Sierra Nevada mountain range.

I am endangered due to increasing non-native fish populations, toxins, and diseases.

I am know for having greenish-black markings and a light stripe on my upper lip, and my belly and hindlegs are yellow...

Who am I? _____

I am a symbol of the State of Nevada.I am known to live in cold water like that of Lake Tahoe,Pyramid Lake, and their contributing streams.I am named after a large lake that existed during thePleistocene, and covered much of Northwestern Nevada.


Who am I?_

3.) I am only found along the sandy shoreline of Lake Tahoe. I am yellow in color, and I grow very close to the ground in small clusters.

I am a member of the mustard family.

I am actively conserved because I am threatened by human activities on and along the shoreline of the lake.

Who am I?_____



EMERALD BAY AREA



Public Transportation

Blue Go-South Shore

(530) 541-7149 www.bluego.org \$5.00/ day pass

Blue Go's-Nifty 50 Trolley

Scenic connection between North and South, along the West Shore. From South Lake Tahoe "Y" to Tahoma.

\$5.00/day pass (Blue Go Pass)

Blue Go's-Valley and Lake Express

From South Lake Tahoe to Carson City \$4.00/ day pass

<u>Tahoe Area Regional Transit (TART)</u>

West Shore- North Shore (530) 550-1212 OR (800) 736-6365 \$3.50/ day pass

*Bus services to area airports available.

ROAD INFORMATION

Nevada: NDOT www.nevadadot.com

(877) 687-6237

California: CALTRANS www.dot.ca.gov

(800) 427-7623

Emergencies: Police, Fire, Sheriff, Medical

- Dial 911



Lake Tahoe Basin Management Unit Supervisor's Office 35 College Dr South Lake Tahoe, CA 96150 (530) 543-2600 (530) 543-0956 TTY www.fs.fed.us/r5/ltbmu

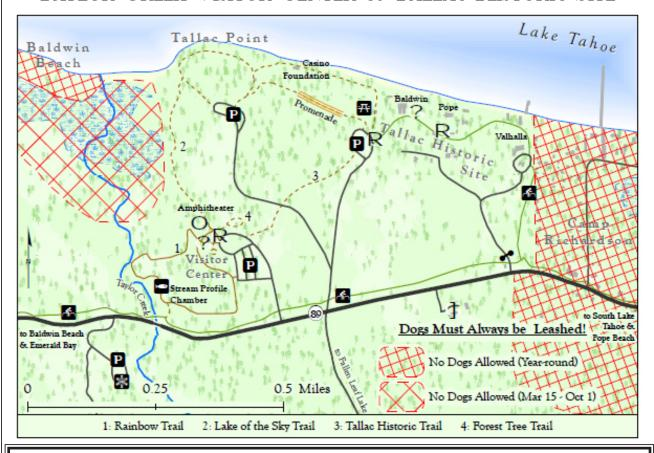
Lake Tahoe Basin Management Unit North Shore Office 855 Alder Ave Incline Village, NV 89542 (775) 831-0914

> Pacific Ranger District Eldorado National Forest 7887 Highway 50 Pollock Pines, CA 95726 (530) 647-5415

Truckee Ranger District Tahoe National Forest 10811 Stockrest Springs Road Truckee, CA 96161 (530) 587-3558

Carson Ranger District Humboldt-Toiyabe National Forest 1536 South Carson St Carson City, NV 89701 (775) 882-2766

TAYLOR CREEK VISITOR CENTER & TALLAC HISTORIC SITE





NOTICE BICYCLISTS AND PEDESTRIANS:

(MAY - JUNE) EXPECT DELAYS AND/OR CLOSURES ALONG BICYCLE PATH BETWEEN POPE BEACH AND BALDWIN BEACH.

The U.S. Department of Agriculture (USDA) prohibits discrimination in all its programs and activities on the basis of race, color, national origin, age, disability, and where applicable, sex, marital status, familial status, parental status, religion, sexual orientation, genetic information, political beliefs, reprisal, or because all or part of an individual's income is derived from any public assistance program. (Not all prohibited bases apply to all programs.) Persons with disabilities who require alternative means for communication of program information (Braille, arge print, audiotape, etc.) should contact USDA's TARGET Center at (202) 720-2600 (voice and TDD). To file a complaint of discrimination, write to USDA, Director, Office of Civil Rights, 1400 Independence Avenue, S.W. Washington, D.C. 20250-9410, or call (800)759-3272 (voice) or (202) 720-6382 (TDD). USDA is an equal opportunity provider and employer.