This document was too large to scan as a single document. It has been divided into smaller sections.

Section 1

	Document I	nformation	
Document #	FOI 2011-00105	Revision	
Title	Freedom of Informa 00105)	tion Act Request	(FOI 2011-
Date	12/16/2010		
Originator	Riehle D	Originator Co.	DOE-RL
Recipient	Hackett S	Recipient Co.	Other
References	10-CFR-1004.8, HG-1		
Keywords	OCE, FOIA, Sensitiv	e, Gonzaga Univer	sity
Projects			
Other Information			



Department of Energy

Richland Operations Office P.O. Box 550 Richland. Washington 99352

December 16, 2010

CERTIFIED MAIL

Mr. Sean Hackett Gonzaga University P.O. Box 3528 Spokane, Washington 99220-3528

Dear Mr. Hackett:

FREEDOM OF INFORMATION ACT REQUEST (FOI 2011-00105)

You requested, pursuant to the Freedom of Information Act (FOIA), the following records on behalf of Heart of America Northwest relating to the U.S. Department of Energy's (DOE) 2004 Final Hanford Solid Waste Environmental Impact Statement (EIS):

- 1) The adequacy of DOE's 2004 EIS including:
- a. All correspondence between DOE and Battelle (the primary contractor for the Final EIS) in 2004 and 2005 relating to the adequacy of analysis, quality assurance, monitoring, and/or compliance with NEPA in preparing the final EIS.
- b. All correspondence between DOE and the State of Washington between 2004 and 2005 relating to the above-referenced conclusion including any records relating to the adequacy of analysis, quality assurance, monitoring, and/or compliance with NEPA in preparing the EIS.
- c. Information pertaining to DOE's July 2005 conclusion that the information in the groundwater cumulative impact analysis published in Appendix L of DOE's 2004 EIS was different than certain input parameters employed in the System Assessment Capability (SAC) computer model files that were used to prepare that analysis.
- d. Any correspondence or analysis during the 2004 to August 2005 time period between Battelle/Pacific Northwest National Laboratory for information (PNNL) pertaining to any inadequacies of the final EIS (not just on groundwater analysis i.e. quality assurance issues including but not limited to groundwater analysis).

A partial response was provided to you on December 2, 2010. Included as Enclosure I are documents responsive to item 1c of your request. Included as Enclosure II are documents responsive to item 1d of your request.

In a letter to you dated November 3, 2010, we notified you that requests for records generated or in the possession of the Pacific Northwest National Laboratory and/or Battelle fall under the jurisdiction of DOE's Pacific Northwest Site Office (PNSO). Therefore, a copy of your request was forwarded to the DOE Oakridge Office (PNSO's FOIA Service Center) by this office on October 21, 2010, and its FOIA Officer will respond directly to you.

We have conducted a thorough search and no other documents were located. This search was conducted by those within the agency who are most familiar with the subject matter of your request, in locations where documents would most likely be found including the RL's Office of Chief Counsel, administrative record for the HSW EIS, Waste Management Project, Groundwater Project, Assistant Manager for the Central Plateau, River Corridor Closure Project, Environmental Management Division and the Office of River Protection's Environmental Compliance Division, Office of the Manager, Office of the Deputy Manager, Chief of Staff, Tank Farms Project, Waste Treatment and Immobilization Plant Project, Acquisition Management, Project Administration, Public, Internal, and Intergovernmental Affairs, and Environmental Safety and Quality. During our search was used the following keywords: HSW EIS, Hanford Site Solid Waste Program Environmental Impact Statement, U.S. DOE and Battelle, Quality Assurance, National Environmental Policy Act (NEPA), U.S. DOE and the State of Washington, and Groundwater Cumulative Impact Analysis.

In addition, you requested any and all information related to your request. The FOIA requires that an agency conduct a thorough search for documents responsive to a request, not an exhaustive search. We cannot guarantee that you have been provided all information related to your request, as we did not conduct an exhaustive search. A search was conducted, however, by representatives of the agency who are familiar with the subject areas of your request, in locations where responsive documents would most likely be found.

The undersigned individual is responsible for this determination. You have the right to appeal to the Office of Hearings and Appeals, as provided in 10 CFR 1004.8, for the adequacy of our search. Any such appeal shall be made in writing to the following address: Director, Office of Hearings and Appeals (HG-1), U.S. Department of Energy, L'Enfant Plaza Building, 1000 Independence Avenue SW, Washington, D.C. 20585-1615, and shall be filed within 30 days after receipt of this letter. Should you choose to appeal, please provide this office with a copy of your letter.

This letter completes your response dated October 8, 2010. If you have any questions regarding your request, please contact me at our address or on (509) 376-6288.

Sincerely,

Dorothy Riehle

Freedom of Information Act Officer

Office of Communications

and External Affairs

OCE:DCR

Enclosures

Environmental Impact Statement for Retrieval, Treatment, and Disposal of Tank Waste and Closure of Single-Shell Tanks at the Hanford Site, Richland, WA

NEW OR CHANGED, DATA FORM 139

Relevant document, section, and page number:

Final Hanford Site Solid (Radioactive and Hazardous) Waste Program Environmental Impact Statement, Benton County, Washington (DOE/EIS-286F)

New data request or notice of change to data submitted by:

Submittal date:

Mary Burandt (DOE-ORP)

May 5, 2004

Description of new data request or data change notice:

Ms Burandt verbally requested an analysis of public comments received on the Hanford Solid Waste EIS to identify those that may be relevant to the TC EIS.

Response from CH2M HILL:

A team led by Dee Willis of CEES reviewed the public comments documented in Volume III, "Comment Response Document," against five criteria to identify comments relevant to the Tank Closure EIS. The five criteria were: (1) Cumulative Impacts (shared by both EIS's), (2) Groundwater Impacts, (3) Acceptance of Tank Farm Waste Forms, (4) Long-Term Mitigation, and (5) Other Comments Expected to Be Received Again. Based on the judgment of the team, a listing of 41 "representative" comments were identified.

Submitted by: Dee Willis representing	Submittal date:
CH2M HILL	June 8, 2004

Distribution:

Danny Parker, CH2M HILL

Greg McLellan, CH2M HILL

Mary Burandt, ORP

Charlotte Johnson (2), SAIC

Diane Stock, Administrative Record

Administrative Record Filing Number:

TBD

HSW EIS COMMENTS RELEVANT TO THE TC EIS

BACKGROUND

0286D2) to identify those comments that may have some relevance to the Draft Tank Closure EIS. This document provides the results of Closure of Single-Shell Tanks at the Hanford Site, Richland, Washington, DOE/EIS-0356D) is scheduled to be published and ready for public comment on October 7, 2004. In preparation for receiving and responding to public comments on the Draft Tank Closure EIS, Hanford Site Solid (Radioactive and Hazardous) Waste Program Environmental Impact Statement, Richland, Washington DOE/EIS-DOE-ORP requested a review of the public comment and response record of the Revised Hanford Solid Waste EIS (Revised Draft DOE's Draft Tank Closure EIS (*Draft Environmental Impact Statement for Retrieval, Treatment, and Disposal of Tank Waste and* that review.

Volume III, "Comment Response Document", of Final Hanford Site Solid (Radioactive and Hazardous) Waste Program Environmental Impact Statement, Benton County, Washington (DOE/EIS -286F). Next, the review team developed five criteria for selecting comments The first step in the review was to read all the public comments offered on the Solid Waste E1S. Those comments are compiled in relevant to the Draft Tank Closure EIS:

Criterion 1: Cumulative Impacts (shared by both EIS's)

Criterion 2: Groundwater Impacts

Criterion 3: Acceptance of Tank Farm Waste Forms

Criterion 4: Long-Term Mitigation

Criterion 5: Other Comments Expected to Be Received Again

Using these criteria, the reviewers identified 41 "representative" comments. Almost all of the 41 comments represent numerous other comments that addressed the same theme and contained similar substantive remarks.

This document summarizes the major themes, by criterion, of the 41 representative comments, and provides a verbatim listing of the 41 comments and DOE-RL's responses to each of those comments. Only the portions of the comments and responses that directly addressed the issues were included. Significant background and explanatory material was omitted

HSW EIS COMMENTS RELEVANT TO THE TC EIS

Major Themes by Criterion

Cumulative Impacts

- Groundwater impacts are unknown.
- All existing waste is unaccounted for; an inventory of existing waste is needed.
- Characterization and monitoring needs are not described in the HSW EIS.
 - Quantitative analysis of air and noise impacts is needed.
- The HSW EIS does not include all relevant contaminants of concern.

Groundwater Impacts

- The Nez Perce will not sacrifice the groundwater resource.
- Irretrievable and irreversible commitment of the groundwater is unacceptable.
- DOE must remove the sources of groundwater contamination, monitor for releases, and implement mitigation measures.
- The groundwater flows in different directions depending on which model is used.
- The SAC model is unable to integrate contaminants of concern other than uranium and Tc-99 into the modeling analysis.
 - A 1-km point of analysis down gradient is not conservative enough; the impact at facility boundaries needs to be modeled.
 - WTP salt waste from the LETF is not included in the analysis and is the largest single contributor to contamination.
 - The HSW EIS should include plans to retrieve or mitigate the impacts of pre-1970 transuranic waste.

Tank Farm Waste Forms

- We assume that DOE is committed to waste forms "as good as glass."
- Grout is not a recommended process for immobilizing waste.
- Do not assume that WIR assumptions in Order 435.1 will be upheld.
- If tech-99 is not removed from the waste, ILAW disposal in 200-W is not viable.
 - We will want to revisit the HSW EIS if ILAW is not vitrified.
- WTP's HLW melters may not meet RCRA requirements.

Long-Term Mitigation

- EIS says very little about resolving cumulative impacts.
- No adequate plan for prevention or mitigation of long-term risks.
- Disagreement with DOE contention that tank residuals will contribute small amounts to drinking water dose.
- 1&1 claim is not a basis for avoiding mitigation.

HSW EIS COMMENTS RELEVANT TO THE TC EIS Major Themes by Criterion

Other Comments That May Be Received Again

- The HSW EIS does not evaluate the impacts of a terrorist strike.
- It is not certain that Yucca and WIPP will be able to take all the waste planned for shipment there; what are the contingency
- There should be a long-term stewardship plan that extends beyond 100 years. All scenarios in the HSW EIS show unacceptable future risk to Native Americans.
 - DOE's non-responsiveness has endangered tribal treaty rights.
- The piece-meal approach to Hanford EIS's and decisions raises NEPA concerns about segmentation and connected actions. The complexity and lack of clarity of the HSW EIS preclude ease of review.

H	HSW EIS CON	COMMENTS/RESPONSES THAT ARE RELEVANT TO THE TC EIS	LEVANT TO THE TC EIS
Number/Author	Comment Category	Representative Comment	RL Response
J. Cunningham	Cumulative Impacts	 The wastes will go through the groundwater into the river, and effects are unknown. 	In all cases the water quality of the Columbia will be virtually indistinguishable from the current river background levels.
L-0041/009 P. Sobotta (NPT)		 DOE's own best case scenarios show unacceptable future risk. 	
E-0050/005 L. Vigue	Cumulative Impacts	Cumulative analysis does not take into account all existing waste at the site. Create	The HSW EIS uses the definition of cumulative impacts as defined by the CEQ regulationsFor
(WDF&W)		an inventory of all nuclear waste stored at Hanford, including leakage into the groundwater and soils.	most resource and potential impact areas, the combined effects from the alternative groups, when added to the impacts of other activities, are small.
L-0052/004 K. Niles (ODOE)	Cumulative Impacts	It remains unclear how truly comprehensive these analyses of cumulative affects are, in spite of the monumental effort by DOE to deal with impacts across the site.	Same as above.
L-0044/114 T. Fitzsimmons	Cumulative Impacts	The discussion of cumulative impacts does not provide sufficient analyses of all wastes and	Same as above.
(Ecology)		total risks.	The HSW EIS, as a NEPA document, is not intended to function as, or contain the same information as, a compliance agreement, a permit application, or a management plan
E-0043/021 et al T. Carpenter (GAP)	Cumulative Impacts	the necessary precursor to an accurate cumulative impact analysis is an understanding of what waste already exists at Hanford. However, there is no such inventory of existing waste at Hanford.	The HSW EIS uses the definition of cumulative impacts as defined by the CEQ regulationsFor most resource and potential impact areas, the combined effects from the alternative groups, when added to the impacts of other activities, are small.
			Hazardous chemicals in MLLW have been characterized and documented since the implementation of RCRA at DOE facilities beginning in 1987Inventories of hazardous chemicals in radioactive waste were not required
			עווטוווועוס זוו זממוסמסווזס עומים יוסו זיסו זיסו יוסו יו

to be determined or documented beforelate 1987	Waste sites and residual soil contamination remaining at Hanford over the long term, and which are not specifically evaluated as part of the HSW EIS alternatives, have been evaluated previously as part of NEPA and CERCLA reviews	DOE plans to characterize pre-1970 inactive burial grounds and contaminated soil sites, as well as the active LLBGs considered in the HSW EIS alternatives, under the RCRA past practice or CERCLA processes to determine whether further remedial action would be required	DOE believes this HSW EIS complies with applicable NEPA requirements.		
				While the SAC seems to be the right tool for the cumulative impacts analysis, the analysis failed to provide the desired results of total cum impacts from the current and future waste of these burial grounds under different alternative scenarios. We request that DOE make the following revisionsthat will make the results more understandable. The EIS must include all of the radionuclides and chemicals that are potential COC's. The current approach is limited to technetium and uranium. Contaminants such as I-129, Pu, and Cs should be addressedEcology strongly disagrees with the approach and finds the	current evaluation to be grossly inadequate.
			-	Cumulative	
				L-0044/120 T. Fitzsimmons (Ecology)	

d)	
풏	
ᇴ	
ũ	
Q	
뽀	
포	
Ë	
Ε	
o	
-	

	The HSW EIS, as a NEPA document, is not intended to function as, or contain the same information as, a compliance agreement, a permit application, or a management plan under other Hanford regulatory programs	t a	DOE is cognizant of the concerns of Native Americans and others that operations at Hanford, including those discussed in this HSW EIS, could potentially adversely impact Native Americans and their lifestyle. This EIS includes discussion of potential impacts to cultural resources in Volume I Section 5.7, aesthetic and scenic resources in Volume I Section 5.12, and environmental justice in Volume I Section 5.13None of the activities involved in the HSW EIS would occur on other and unclaimed lands
The scenarios evaluated do not address other measures that terrorist might take (e.g., dirty bombs) that would have significant adverse effects to public health and psyche, the environment, and the economy	The EIS fails to describe the characterization and monitoring needs to meet regulatory compliance, characterization, assessment, and other pertinent data gaps for the assessment and associated implications.	It is very difficult to understand this decision without knowledge of the total volume of waste nation wide: how much existing capacity is at the EIPP in New Mexico, Yucca Mountain and the Nevada Test Site and what the limits may beWill WIPP be able to receive all of Hanford TRU waste including remote handled and oversized containers?	DOE's non-responsiveness has denied Tribal policy makers from ensuring that Treaty rights and resources are protected as part of the action. DOE's actions are inappropriate given the significance of impacts associated with the proposed action that include: tribal human health, cultural and ecological resources, direct and indirect cumulative impacts, and environmental justice.
Comments that will be repeated	Comments that will be repeated	Comments that will be repeated	Comments that will be repeated
L-0044/130 T. Fitzsimmons (Ecology)	E-0054/001 R. Jim (YN)	L-0055/037 R. C. Gay (CTUIR)	L-0054/004 R. Jim (YN)

			Bound waste volumes, when added to the impacts of these other activities, are small.
			Groundwater contamination beneath the Hanford site is being studied and remediated by the
			ongoing CERCLA program in accordance the TPAAny decisions reached by DOE on the
			basis of analysis in the HSW EIS would be
			implemented in accordance with applicable Federal, State, and local laws and regulations
L-0041/007		We are concerned about a piecemeal approach	The HSW EIS evaluates the consequences of
. Sobotta	that will be	to decision-making on Hanford cleanup	various site-specific alternatives to the ongoing
(J.J.)	repeated	issues. We asked DOE to address CEQ regulations on "connected actions" to prevent	waste management program at Hanford
		minimizing potential environmental	DOE believes this HSW EIS complies with
		consequences by segmenting actions. The draft HSW EIS fails to do that.	applicable NEPA requirements.
-0055/010	Comments	Under the current plan Hanford will send its	DOE is responsible for the cleanup of dozens of
R. C. Gay	that will be	HLW and SNF to a national geologic	sites around the country. DOE's approach is to
CTUIR)	repeated	repository at Yucca Mountain. What if this repository is already filled? Does Hanford	consolidate and dispose of radioactive waste from all its cleanup efforts in the safest and most cost-
		have contingency plans?	effective manner possible
E-0049/010, L-	Comments	The Board believes that the revised EIS is	The HSW EIS uses the best available data,
048/010 . Cimon	that will be repeated	based on incomplete and inadequate data. We are concerned that, lacking this data, DOE's	computer modeling, assumptions, and related methods to produce estimates of reasonably
M. Pirzadeh		proposed actions could result in devastating	foreseeable environmental impacts. The
:PA)		environmental damage to the area, and in particular, to the Columbia River. As a result,	modeling approach was consistently applied to each alternative, and it provided information that
		we urge DOE to hold off on issuing a final	allowed comparison of the alternatives.
		NOD WILL LIVE alialyses vall or completed.	

L-0044/134 Comments T. Fitzsimmons that will be repeated (Ecology) repeated L-0052/015 Comments K. Niles that will be repeated	repeated Comments that will be repeated Comments that will be repeated	its sensitivity (both in terms of risk and environmental justice issues) A provision in WAC requires that EIS's be "concise, clear, and to the point". The complexity of the RHSW EIS and its supporting Appendices preclude ease of review by the public and the agencies. The ERWM staff recently toured WIPP and Yucca and after hearing the various presentations we are under the impression that	solid waste management activities: industrial and resident gardener (agricultural)These scenarios are based on the concept of reasonable maximum exposure as recommended by EPA for which the most conservative parameter is not always used The HSW EIS summarizes its analyses in seven section in a first volumeThe summary has been substantially revised in response to commentsand presents the major conclusions, areas of controversy, including issues raised by the public and highlights of the analyses of the EIS. DOE believes this HSW EIS complies with applicable NEPA requirements. EPA authorization to dispose of RH-TRU waste at WIPP is pending. Approval of the permit by New Mexico Environment Department is expected in
900	lwater S Iwater	there is still a large degree of uncertainty associated with licensing and whether or not these sites will be accepted for their intended purposes. It would be prudent to inform people about this situation in the EIS. This document continues to assume that TRU wastes will be exported. Water is a sacred resource for the NPT. The tribe is not interested in sacrificing such a resource. Groundwater and the VZ under the Hanford Site are declared irretrievably and irreversibly committed due to long-lived radionuclides in existing disposal areas.	the FY 2006 timeframe. The impact of the proposed action at the 1-km line of analysis would be below benchmark drinking water standards. As a result of additional mitigation measures incorporated into the action alternatives, the impact of the proposed action on groundwater at the 1-km line of analysis would be below

<u>o</u>
3
Ē
Hed
rma,
ŭ

L-0044/016 T. Fitzsimmons	Groundwater Impacts	Ecology will insist that DOE remove the waste that are sources of contamination in the	Same as above
(Ecology)		groundwater, monitor for the releases, and implement short- and long-term mitigation measures.	
L-0055/046 R. C. Gay (CTUIR)	Groundwater	DOE's groundwater flow directions do not match some of the historical groundwater flow directions. It is possible that there are different flow directions depending on the time scale used in the analysis. The regional flow has traditionally been to the southeast	Given the expected long delay of contaminants reaching the water from the LLBGs, the hydrologic framework of all groundwater transport calculations was based on postulated post-Hanford steady-state water table as estimated with the three-dimensional model
L-0055/049 R. C. Gay (CTUIR)	Groundwater Impacts	The long-lived radionuclides selected with which to make these estimates were tech-99 and uranium isotopes using the SAC. Other long-lived radionuclides occur in sufficient quantityto also be of interest (such as iodine 129). However, the SAC program had not completed the inventory and classification of waste forms in time to integrate these other radionuclides into the analysis	The SAC, as a groundwater modeling capability, is being continuously refined. The initial SAC assessment demonstrated that a relatively small number of input parameters could determine most of the variability in calculated performance measures. SAC has been updated since the initial assessment and, for the purposes of this EIS, an additional 25 runs were made using the more refined model
E-0055/022 G. Pollett (HANW)	Groundwater Impacts	DOE lacks basic knowledge about subsurface fate and transport. DOE has repeatedly been embarrassed by the failure of models to withstand the tests of time. The Board has little confidence that DOE can predict the future impacts or risks from its proposed actions with any certainty.	The impact evaluation models are discussed in Volume I Section 5 and the Volume II appendices
L-0044/061 T. Fitzsimmons (Ecology)	Groundwater Impacts	Use of points of analysis located along lines approximately 1 km down gradient from waste management units results in dilution of impact concentrations. This approach is not conservative.	To model the groundwater impacts from multiple and widely dispersed disposal units over long periods of time, a 1-km point of analysis location was deemed to be more appropriate and representative than a regulatory point of compliance well location, got purposes of NEPA analysis. The point of analysis approach is considered technically appropriate for NEPA evaluation of groundwater impacts over the longterm (10,000 years) time period analyzed

WDOE and EPA, for instance, have concurred The maximum point of impact from multiple and
WDOE and EFA, for instance, have concurred with the analysis that this revised draft fails to provide the legally required miniming analysis
provide the legally required minimum analysis of the impacts of proposed landfill sites, size,
disposal quantities and design. Hundreds of commenters, the HABall urged DOE to
clearly disclose and consider the impact of the proposed landfill alternatives on groundwater
meeting the standards in Sec. 3004 and 3005 of RCRArequiring that the impact on
groundwater be analyzed under the facility
and at the proposed facility boundaries.
Without analysis of the impacts on
facilities' boundaries it is impossible to
The draft HSW EIS has failed to include as a
waste source the largest single contributor to
groundwater contamination. The excluded
source term is the packaged WTP salt waste
from the Liquid Effluent Treatment Facility
(LETF). WTP process condensates containing
technetium and lodine are treated in LEIF and
soluble salts removed as a solid salt and
packaged for disposal. All the WTP processes
produce process condensate and scrubber
solutions treated by the LETFSome of the
processes may result in exceeding the
regulatory limit for groundwater radiation

L-0052/005	Groundwater	There appear to be no plans to retrieve or	Waste in inactive burial grounds closed before
K. Niles	Impacts	mitigate impacts from pre-1970 TRU. We	1970, tank waste residuals, and other
(ODOE)		submit that the level of risk associated with	contaminated soil sites are not within the scope of
		these burials remains significantly uncertain.	alternatives considered in the HSW EIS. Wastes
		DOE may be confident that contamination	placed in the LLBGs before 1970 consist of a
		from alternative actions presented in this EIS	relatively small volume (less than 10,000 m3) and
		will not compound already existing	the radionuclide inventories have been included in
		contamination because the existing plumes	the HSW EIS alternatives analysis. Wastes
		should have moved by the time the new	placed in the LLBGs before late 1987 have not
		contamination would reach those areas.	been specifically characterized for hazardous
_		However, we content that the overall	chemical content, but they have been evaluated in
		uncertainties of inventory and its status	the EIS alternatives relative to their radionuclide
		already in the vadose zone and/or groundwater	inventories. In addition, preliminary estimates of
		at Hanford do not leave room for such	chemical inventories in this waste have been
		sweeping confidence the zones will be	developed for analysis in the HSW EIS, and a
		relatively clean when new contaminants enter	summary of their potential impacts on
		them.	groundwater is presented in Volume I Section
			5.3
L-0039/017	Tank Farm	This draft EIS assumes all ILAW will be in	The HSW EIS evaluates disposal of ILAW in a
T. Martin	Waste Forms	the borosilicate glass form. Should DOE	form that has performance characteristics
(HAB)		proceed with decisions based on this draft of	equivalent to borosilicate glassIt is expected
		the HSW EIS, the Board believes DOE is	that potential environmental impacts associated
		committing to a performance standard	with any changes from this waste form will be
		equivalent to glass, regardless of the waste	evaluated in (the Tank Closure EIS).
		form.	
1,-0055/057	Tank Farm	Grouting is not a recommended process for	Same as above
R. C. Gav	Waste Forms	immobilizing waste. The grout will	
(CTUIR)		eventually break down and this waste will	
		once again be mobilized into the environment.	

Formatted Table		
Same as above	The HSW EIS evaluatesa maximum inventory of Tc-99 in ILAW that assumes the Tc-99 is not removed prior to vitrification. For comparison, the preferred alternative evaluates both the maximum inventory of Tc-99 and a lower inventory of Tc-99 in ILAW that assumes the Tc-99 is removed prior to vitrification.	ILAW disposal has been evaluated in the HSW EIS based on the expectation that it will be a borosilicate waste form. Outside the scope of the HSW EIS, DOE has been considering adjustments to the ILAW waste form and its chemical and radionuclide composition. It is expected that potential environmental impacts associated with such changes in the ILAW waste form will be evaluated in the EIS for Tank Closure.
The HSW EIS makes two assumptions regarding the analysis of tank waste disposal that are vulnerable to invalidationThe first of these assumptions is that the WIR provisions of 435.1 will be upheld in the current litigation. The second assumption is that all the low activity tanks waste will be immobilized as borosilicate glassDOE needs to explicitly acknowledge the vulnerability of both assumptions and discuss the actions that will be taken if either is invalidated.	If the Tc-99 is not removed from the waste, picking an ILAW disposal location in 200-W is not viable.	Adding ILAW to this draft EIS is a highly significant change from the prior version. We are aware that the analyses in this EIS assume all ILAW will be vitrified, but that Tc-99 is not removed. As supplemental technologies are currently being tested, we have concerns about the form the ILAW will take, and how this EIS will be revisited if ILAW is not vitrified.
Tank Farm Waste Forms	Tank Farm Waste Forms	Tank Farm Waste Forms
L-0041/010 P. Sobotta (NPT)	L-0044/014 T. Fitzsimmons (Ecology)	L-0052/012 K. Niles (ODOE)

P. Sobotta (NPT)	Tank Farm Waste Forms	The EIS discusses the disposition of failed low-activity waste melters but does not include any information on the fate of the high-level waste (HLW) melters. This discussion should include the proposed waste classification of the HLW melters, how this classification was arrived at, and where the HLW melters will be disposed.	For purposes of analysis, this HSW EIS analyzed- the disposal of 6,825 cubic meters of Hanford WTP melters that would meet applicable requirements, such as those under the HSSWAC for onsite disposal of MLLW. The disposition of all melters from vitrification at Hanford will be addressed in DOE's TC EIS. In addition, the Yucca Mountain Repository EIS evaluated transportation and disposal of melters from Hanford as part of the cumulative impacts analysis
L. C. Davenport	Tank Farm Waste Forms	The HLW melters removed from the WTP will not necessarily meet the requirements for disposal in a RCRA-compliant facility at Hanford. This is particularly true if the outlet of the melter plugs and HLW solidifies inside the melter. I understand that this subject is to be addressed in the TC EIS.	Same as above
TSE-0031/011 T. Takaro	Long-Term Mitigation	The document does note that there is a lot of uncertainty about the cumulative impacts, but it does very little towards resolving those uncertainties.	Several mitigation measures have been built into the alternativesincluding installation of barriers, liners, and leachate collection systemstreatment of MLLWand in-trench grouting or use of HIC's for Cat 3 LLW and MLLW. Revised analysesindicate that such measures would reduce the estimated releases and levels of groundwater contaminationconstituent concentrations in groundwater at 1 km from the disposal facilities are expected to be below the benchmark drinking water standards. Water quality in the Columbia River would be virtually indistinguishable from the current background levels.
TPO-0013/004 H. Clawson	Long-Term Mitigation	We have no adequate plan for prevention or mitigation of the risks involved, the ones of which we're already aware. And we will continue to discover, in the future, many additional risks of which we're not now aware.	Same as above An expanded discussion of potential mitigation measures is in Volume I Section 5.18.

L-0044/119 T. Fitzsimmons (Ecology)	Long-Term Mitigation	Ecology does not support the USDOE's contention that tank residuals will contribute less than 1 mrem to the drinking water dose 7,000 years onward.	Drinking water doses reported in Volume I Section 5.11 are reported as CEDE for comparison with the DOE standard dose to members of the public in DOE Order 5400.5. The 4 mrem/y DOE drinking water standard is intended to provide a level of protection comparable to the 4 mrem/y total body standard in 40 CFR 141
L-0044/113 T. Fitzsimmons (Ecology)	Long-Term Mitigation	It appears to us that USDOE is asserting that the groundwater under Hanford is irretrievable and irreversible committed due to long-lived mobile radionuclides in existing disposal areas. If this is DOE's assertion, it is not supported by data, and more importantly, such a claim is not a basis to avoid mitigation.	Several mitigation measures have been built into the alternativesincluding installation of barriers, liners, and leachate collection systemstreatment of MLLWand in-trench grouting or use of HIC's for Cat 3 LLW and MLLW. Revised analysesindicate that such measures would reduce the estimated releases and levels of groundwater contaminationconstituent concentrations in groundwater at 1 km from the disposal facilities are expected to be below the benchmark drinking water standards. Water quality in the Columbia River would be virtually indistinguishable from the current background levels. At disposal boundary facilities, benchmark drinking water standards would not be exceeded as a result of future disposal of waste. However, these standards could potentially be exceeded due to previously disposed of waste. Previously disposed of waste will be addressed by CERCLA or RCRA past-practice remedial action processes prior to closure of the LLBGs.
			Commitments of Resources in Volume I Section 5.15 has been revised in this EIS.

PNNL-14760, Rev. 0, Release Data Package for the 2004 Composite Analysis

PNNL-14824, River Data Package for the 2004 Composite Analysis

PNNL-14753, Rev. 0, Groundwater Data Package for the 2004 Composite Analysis

PNNL-14725, Rev. 0, Geographic and Operational Site Parameters List (GOSPL) for the 2004 Composite Analysis

PNNL-14702, Rev. 0, Vadose Zone Hydrogeology Data Package for the 2004 Composite Analysis

PNNL-14618, Rev. 0, A Geostatistical Analysis of Historical Field Data on Tritium, Technetium-99, Iodine-129, and Uranium

PNNL-14599, Rev. 0, Atmospheric Data Package for the 2004 Composite Analysis

Pacific Northwest National Laboratory Operated by Battelle for the U.S. Department of Energy

A Geostatistical Analysis of Historical Field Data on Tritium, Technetium-99, Iodine-129, and Uranium

C. J. Murray

Y.-J. Chien

P. D. Thorne

April 2004



Prepared for the U.S. Department of Energy under Contract DE-AC06-76RL01830

DISCLAIMER

This report was prepared as an account of work sponsored by an agency of the United States Government. Neither the United States Government nor any agency thereof, nor Battelle Memorial Institute, nor any of their employees, makes any warranty, express or implied, or assumes any legal liability or responsibility for the accuracy, completeness, or usefulness of any information, apparatus, product, or process disclosed, or represents that its use would not infringe privately owned rights. Reference herein to any specific commercial product, process, or service by trade name, trademark, manufacturer, or otherwise does not necessarily constitute or imply its endorsement, recommendation, or favoring by the United States Government or any agency thereof, or Battelle Memorial Institute. The views and opinions of authors expressed herein do not necessarily state or reflect those of the United States Government or any agency thereof.

> PACIFIC NORTHWEST NATIONAL LABORATORY operated by **BATTELLE** for the UNITED STATES DEPARTMENT OF ENERGY under Contract DE-AC06-76RL01830

> > Printed in the United States of America

Available to DOE and DOE contractors from the Office of Scientific and Technical Information, P.O. Box 62, Oak Ridge, TN 37831-0062; ph: (865) 576-8401

fax: (865) 576-5728 email: reports@adonis.osti.gov

Available to the public from the National Technical Information Service, U.S. Department of Commerce, 5285 Port Royal Rd., Springfield, VA 22161

ph: (800) 553-6847 fax: (703) 605-6900 email: orders@ntis.fedworld.gov online ordering: http://www.ntis.gov/ordering.htm



A Geostatistical Analysis of Historical Field Data on Tritium, Technetium-99, Iodine-129, and Uranium

C. J. Murray

Y.-J. Chien

P. D. Thorne

April 2004

Prepared for the U.S. Department of Energy under Contract DE-AC06-76RL01830

Pacific Northwest National Laboratory Richland, Washington 99352

Executive Summary

Pacific Northwest National Laboratory performed a geostatistical study for the Groundwater Remediation Project (formerly the Groundwater Protection Program) managed by Fluor Hanford, Inc., and the U.S. Department of Energy (DOE). The objective of the study was to generate history matching data needed to test the performance of the System Assessment Capability (SAC) model that forms the basis for the Hanford Site 2004 Composite Analysis for low-level radioactive waste disposal in the Central Plateau at the Hanford Site. The SAC model is a stochastic model that uses probabilistic descriptions of inventory and transport parameters from the Hanford Site to generate predictions of the expected movement of contaminant plumes at the site. The history matching data generated by the study are based on geostatistical analysis of historical measurement of radionuclide concentrations in groundwater samples at Hanford.

The history matching study focused on concentration data for two points in time, fiscal year (FY) 1992 and FY 2001, and considered four radionuclides: tritium, technetium-99, iodine-129, and uranium. Geostatistical methods were used to analyze and model the spatial distribution of each radionuclide and then use that model to generate a suite of stochastic simulations of the concentrations. The simulations covered the entire Hanford Site in a series of regional grids that had similar properties in aquifer geology and contaminant transport. Each simulation would reproduce the data at the known measuring points; between those points the simulated values would reproduce the global probability distribution and the spatial correlation of the radionuclide data identified in the geostatistical model. The simulated concentrations were used together with estimates of the subsurface geology and the probability distributions for the porosity of each geologic unit to generate Monte Carlo realizations of the mass or activity of each contaminant. The suite of Monte Carlo realizations were used to estimate several metrics for the radionuclides that could be tested against the SAC model. Those metrics included the total mass or activity, the location of the center of mass, the area above the drinking water standard (DWS) for each contaminant, and, where relevant, the length of the Columbia River shoreline above the DWS. These metrics were calculated for several individual plume areas at the Hanford Site for FY 1992 and FY 2001. Each metric was calculated over the suite of realizations so that the average value for the metric could be provided along with a measure of uncertainty for the metric.

The history matching data generated by this study can be used to evaluate the ability of the SAC Rev. 1 model to produce simulated concentration histories over time that match the historical data. In addition, the study provides measures of the uncertainty in each of those metrics that can be used to determine if the predictions from the SAC model fall within the uncertainty bands expected due to spatial uncertainty in the historical contaminant concentration data.

This report also discusses several areas of uncertainty in the data and the modeling process that were not addressed by the current study. Several possible improvements or extensions of the approach are recommended for future study. These include:

 Generate results for additional time points beyond the two points in time considered in the present study. History matching data should be generated for earlier points in time, although the areas covered might need to be restricted due to the sparse distribution of data for earlier time periods.

- Examine the effect of vertical contaminant distribution assumptions on uncertainty bounds for history matching data.
- Perform an uncertainty analysis to examine the effect on uncertainty bounds for the various metrics
 that might arise from uncertainty in geologic structure. This should be done by using the results of
 work being performed in FY 2004 for the sitewide Groundwater Modeling task to develop stochastic
 alternative conceptual models of the geologic structure.
- Examine the sensitivity of history matching metrics to variation in parameters of the variogram models fit to the experimental variograms.
- Produce a set of metrics based on the SAC model runs that accounts for the sparseness of the concentration data available for geostatistical modeling. The suggested approach includes sampling concentration fields from the SAC model runs at historical well locations and over screened intervals that were used to sample groundwater. Geostatistical analysis of the sampled model runs would then be used to generate a set of metrics using the same methods described in this report. The metrics calculated from historical groundwater data and sampled SAC model runs would then be compared to evaluate the ability of the SAC model to reproduce historical groundwater concentration data.

Contents

Exec	utive	Summary	111
1.0	Intr	oduction	1.1
2.0	App	proach	2.1
	2.1	Data Compilation	2.1
	2.2	Geostatistical Simulation Method for Concentration Distributions	2.2
		2.2.1 Post-Processing of Contaminant Concentration Simulations	2.7
	2.3	Monte Carlo Simulation Method for Mass and Activity	2.8
		2.3.1 Plume Thickness Scenarios	2.8
		2.3.2 Probability Distributions of the Porosity of Sedimentary Units	2.10
		2.3.3 Monte Carlo Calculations of Contaminant Mass	2.11
		2.3.4 Calculation of Metrics	2.11
3.0	His	tory Matching Data for SAC/CA	3.1
	3.1	Definition of Grid Areas for Tritium Analysis	3.1
	3.2	Variogram Analysis and Geostatistical Simulations of Tritium Concentration Data	3.2
	3.3	Metrics for Tritium Concentration and Activity in Grid 1	3.5
	3.4	Metrics for Tritium Concentration and Activity in Grid 2	3.12
	3.5	Metrics for Tritium Concentration and Activity in Grid 3	3.15
	3.6	Discussion of Additional Results	3.21
4.0	Par	ameter Uncertainties and Data Gaps	4.1
	4.1	Concentration Uncertainty	4.1
	4.2	Vertical Distribution of Contaminants	4.2
	4.3	Geologic Structure Uncertainty	4.3
	4.4	Uncertainty in Porosity Distributions	4.4

	4.5 Uncertainty in Geostatistical Modeling	4.4
5.0	Summary and Recommendations	5.1
6.0	References	6.1
Appe	endix A – Sub-Area Boundary Coordinates for FY 2001 Tritium	. A .1
Appe	endix B – Figures and Data Tables for FY 1992 Tritium	. B.1
Appe	endix C – Figures and Data Tables for FY 2001 Technetium-99	. C.1
Appe	endix D – Figures and Data Tables for FY 1992 Technetium-99	. D. 1
Appe	endix E – Figures and Data Tables for FY 2001 Iodine-129	E.1
Appe	endix F – Figures and Data Tables for FY 1992 Iodine-129	F.1
Appe	endix G – Figures and Data Tables for FY 2001 Uranium	. G.1
Appe	endix H – Figures and Data Tables for FY 1992 Uranium	. H.1

Figures

1.1	Major Areas at the Hanford Site	1.2
2.1	Number of Wells in Each Fiscal Year for Each Contaminant for Which An Annual Average is Available	2.2
2.2	The Variogram is a Geostatistical Tool to Measures Average Squared Difference Between Pairs of Data Values Separated by a Given Lag Distance	2.3
2.3	Subcrop Formation Units at FY 2001 Water Table	2.4
2.4	Diagram of Basic Elements of the Sequential Simulation Algorithm	2.6
2.5	Plot of the Average Area Above the Tritium Drinking Water Standard as a Function of the Number of Simulations Generated for One of the FY 2001 Tritium Simulation Grids	2.7
2.6	FY 2001 Tritium Distribution by Hydrogeological Zones	2.9
2.7	Median of Simulations of FY 2001 Tritium in Grid 1 and Contour of Number of Centers of Mass within the Sub-Areas with the Average Centers of Mass Denoted by Black Stars	2.12
3.1	Subsets of FY 2001 Tritium Data and the Subcrop Formation Units at the FY 2001 Water Table	3.1
3.2	Subsets of FY 1992 Tritium Data and the Subcrop Formation Units at the FY 1992 Water Table	3.3
3.3	Variograms and Models of Normal Scores of the Subsets of FY 2001 Tritium Data in the Local Grids 1, 2, and 3	3.4
3.4	Median of Simulations of FY 2001 Tritium Concentrations for Grids 1, 2, and 3	3.5
3.5	Median of Simulations of FY 1992 Tritium for Grids 1, 2, and 3	3.6
3.6	Median of Simulated FY 2001 Tritium Concentrations in Grid 1	3.7
3.7	Probability of Exceeding 20,000 pCi/L Based on Simulations of FY 2001 Tritium in Grid 1	3.8
3.8	Histograms of Total Activity in Simulations of FY 2001 Tritium Within Sub-Area 1 of Grid 1, Four Thickness Assumptions	3.9
3.9	Histograms of Mass of Simulations of FY 2001 Tritium Within Sub-Area 2 of Grid 1, Four Depth Assumptions	3.10

3.10	and 2 of Grid 1
3.11	Median of Simulated FY 2001 Tritium Concentrations in Grid 2
3.12	Probability of Exceeding 20,000 pCi/L Based on Simulations of FY 2001 Tritium in Grid 2 3.13
3.13	Histogram of the Average Length of Columbia River Shoreline Exceeding 20,000 pCi/L for FY 2001 Tritium in Grid 2
3.14	Histograms of Total Activity in Simulations of FY 2001 Tritium Within Grid 2, Four Thickness Assumptions
3.15	Median of Simulated FY 2001 Tritium Concentrations in Grid 3
3.16	Probability of Exceeding 20,000 pCi/L Based on Simulations of FY 2001 Tritium in Grid 3 3.17
3.17	Histogram of the Average Length of Columbia River Shoreline Exceeding 20,000 pCi/L for FY 2001 Tritium in Grid 3
3.18	Histograms of Total Activity in Simulations of FY 2001 Tritium Within Sub-Area 1 of Grid 3, Four Thickness Assumptions
3.19	Histograms of Total Activity in Simulations of FY 2001 Tritium Within Sub-Area 2 of Grid, Four Thickness Assumptions

Tables

2.1	Definitions of Aquifer Hydrogeological Zones	2.8
2.2	Probability Distributions Assumed for Each Unit in the Unconfined Aquifer	2.11
2.3	Drinking Water Standards Used for Radionuclides	2.13
3.1	Statistics of Locations of Centers of Mass of Individual Simulations of FY 2001 Tritium Calculated for a Depth of 5 m for Each Sub-Area of Grid 1	3.7
3.2	Area Exceeding 20,000 pCi/L for FY 2001 Tritium for Each Simulation Within Two Sub-Areas of Grid 1	3.8
3.3	Statistics of Total Activity of Simulations of FY 2001 Tritium Within Sub-Area 1 of Grid 1, Four Thickness Assumptions	3.9
3.4	Mass of Simulations of FY 2001 Tritium Within the Sub-Area 2 of Grid 1, Four Depth Assumptions	3.10
3.5	Statistics of the Area Exceeding 20,000 pCi/L and Locations of Centers of Mass for Simulations of FY 2001 Tritium Within Grid 2	3.13
3.6	Statistics of Total Activity of Simulations of FY 2001 Tritium Within Grid 2, Four Thickness Assumptions	3.15
3.7	Statistics of Locations of Center of Mass for Simulations of FY 2001 Tritium Calculated for a Depth of 5 m for Each Sub-Area of Grid 3	3.18
3.8	Area Exceeding 20,000 pCi/L for FY 2001 Tritium for Each Simulation Within Two Sub-Areas of Grid 3	3.18
3.9	Statistics of Total Activity of Simulations of FY 2001 Tritium Within Sub-Area 1 of Grid 3, Four Thickness Assumptions	3.20
3.10	Statistics of Total Activity of Simulations of FY 2001 Tritium Within Sub-Area 2 of Grid 3, Four Thickness Assumptions	3.21
3.11	Appendices and Content for Additional Contaminants	3.22

1.0 Introduction

A composite analysis is required by U.S. Department of Energy (DOE) to ensure public health and safety through the management of low-level radioactive waste disposal facilities associated with the Hanford Site (DOE Order 435.1). A major component of the Hanford Site 2004 Composite Analysis (Kincaid et al. 2004) will be the use of the System Assessment Capability (SAC). The SAC is a stochastic risk assessment program consisting of several modules that address contaminant inventory, contaminant release, atmospheric transport, vadose zone flow and transport, groundwater flow and transport, the Columbia River shore environment, Columbia River flow and transport, and risk and impact assessment. During application of SAC to the composite analysis, predictions of the concentrations of radioactive contaminants in groundwater will be generated as a function of time. These predictions are based on an assumed release of inventory, and then simulates the migration of contaminants through the various transport modules. The results of these predictions will be evaluated by matching (comparing) them against historical groundwater contaminant data.

There is a large amount of historical data on the concentration of contaminants in groundwater at the Hanford Site. The most recent annual report, summarizing the groundwater data collected in 2002, can be found in Hartman et al. (2004) with background information on the purposes and methods for the groundwater monitoring effort given in Hartman (2000).

The purpose of the study described in this report was to generate maps and statistics that quantify contamination in groundwater, based on historical groundwater concentration data for multiple points in time. The maps and statistics could then be compared to predictions from the SAC model, and used for verification of SAC results that will be incorporated in the 2004 Composite Analysis. The results generated from this study include several quantitative summaries of contaminant distributions (e.g., the location of the center of mass of contaminant plumes and the total mass of contaminants in the plume) and are collectively referred to as history matching data. A primary goal of this study was to use geostatistical and Monte Carlo methods that allow one to provide an estimate of uncertainty in the history matching data generated.

This work was conducted as part of the Characterization of Systems Task of the Groundwater Remediation Project (formerly the Groundwater Protection Program) managed by Fluor Hanford, Inc. The scope of the study focused on four radioactive contaminants with a wide distribution at Hanford: tritium, technetium-99, iodine-129, and uranium. All four are current contaminants of concern at Hanford that will be examined in detail by the 2004 Composite Analysis (Kincaid et al. 2004, Table A.4). Results were generated for two time periods, fiscal year (FY) 2001 and FY 1992. To support the geographic scope of the 2004 Composite Analysis, the scope of this study covered the entire Hanford Site including the 200 West and East Areas in the Central Plateau, and the 100 Areas and 300 Area in the Columbia River corridor. Figure 1.1 shows the major features at the Hanford Site.

The purpose of this report is to document the source of the groundwater concentration data employed in the history matching data analysis, the geostatistical approach used for analyzing the spatial distribution of the contaminants, the Monte Carlo methods used to convert stochastic simulations of concentration to mass or activity, the approach used to calculate the metrics reported by the study, and the results generated for each of the four contaminants.

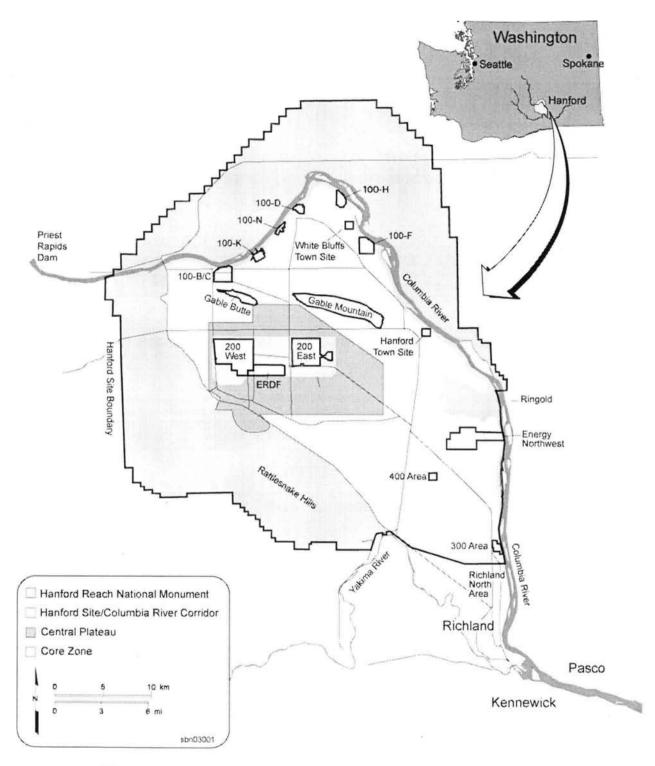


Figure 1.1. Major Areas at the Hanford Site (from Kincaid et al. 2004)

2.0 Approach

This study used a Monte Carlo approach to generate suites of realizations of mass or activity for four radioactive contaminants at the Hanford Site. These realizations were generated on a series of regular grids covering the Hanford Site. The foundation for the approach was geostatistical modeling and simulation of the spatial distribution of the concentrations of contaminants. Mass or activity estimates based on the geostatistical simulations were generated for several plume thickness assumptions using Monte Carlo sampling of porosity distributions for each hydrogeologic unit present in a grid cell. Aggregate metrics were computed for a series of sub-areas of the Hanford Site associated with major contaminant plumes. This section of the report provides detail on the data used in the study and the methods employed.

2.1 Data Compilation

Data for each contaminant were retrieved from the Hanford Environmental Information System (HEIS). All measurements of tritium, technetium-99, and iodine-129 data available at the Hanford Site were retrieved from the database (in pCi/L), along with all measurements of uranium concentration (µg/L). Data were included in this study in accordance with selection criteria generally employed for the Hanford Site Groundwater Monitoring Reports (e.g., Hartman et al. 2004). The data were reviewed for data quality, and only data meeting the qualifications generally accepted for inclusion in the annual monitoring reports^(a) were included. This involved exclusion of data with "Y" or "R" review qualifiers, which indicate that the data quality review indicated that the data were invalid, or that the results were suspect with insufficient evidence to show if the results were valid or invalid, respectively. The hydrogeologic zone from which the samples were taken was also examined, and samples were retained that were from the upper portions of the unconfined aquifer, again in accord with criteria used to select groundwater concentration data for inclusion in the annual monitoring reports. (a) The selection criteria for the well zone included samples designated "TU" (Top Unconfined), "UU" (Upper Unconfined), and "U" (Undifferentiated Unconfined), together with samples for which the zone was not recorded on the assumption that wells that test the lower portions of the unconfined aguifer and/or the confined aguifers have been identified by scientists working for the Groundwater Performance Assessment Project. (a) This selection provides a two-dimensional dataset for the concentrations in the upper portion of the unconfined aquifer. While it would be preferable to map the concentrations in three dimensions, there is insufficient data available with discrete measurements of concentration with depth in the aguifer to make that feasible. As discussed in the following sections, the amount of three dimensional data in the aquifer are insufficient to determine the total thickness of the contaminant plumes, let alone to map the plumes in three dimensions.

Data for each contaminant were summarized on a fiscal year basis, averaging all observations for each well for each fiscal year for which data were available. Because a number of wells at the Hanford Site are not sampled on an annual basis, an algorithm was used to select data from the most recent year in order to represent the concentration at a well for a given fiscal year. The algorithm selects the annual average for a given fiscal year, or if this is not available, the most recent of the annual averages from the

⁽a) Personal communication from J Rieger to the authors, 2002.

two preceding fiscal years. This algorithm is also used to select the annual fiscal year average data for inclusion in the annual groundwater monitoring reports. (a)

Once the fiscal year annual average concentration data were calculated for each contaminant, the distribution of the number of data points with time was examined to select years for which history matching data would be generated. Figure 2.1 plots the number of wells for which an annual average is available for each fiscal year for the four contaminants. Two years were selected to generate history matching data, FY 1992 and FY 2001, which are highlighted in Figure 2.1. At the time this study was initiated, FY 2002 data were not yet available, and FY 2001 was the most recent year with available data. FY 1992 was selected because it represented the earliest date for which a high number of tritium observations (~700) were available. In addition, that year has among the highest number of observations ever recorded for both technetium-99 and uranium (Figure 2.1).

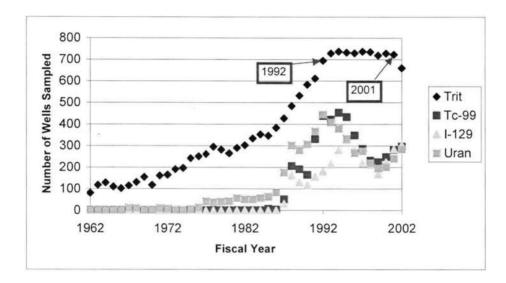


Figure 2.1. Number of Wells in Each Fiscal Year for Each Contaminant for Which An Annual Average is Available

2.2 Geostatistical Simulation Method for Concentration Distributions

The geostatistical analysis of the contaminant plume included variogram analysis and modeling to define a mathematical model of the spatial continuity of the contaminant concentration data. The most commonly used tool for describing the spatial continuity of geologic properties is the experimental variogram (Isaaks and Srivastava 1989; Davis 1986; Goovaerts 1997), which is a measure of the average dissimilarity between pairs of points separated by a given vector distance, as a function of that distance. The variogram is calculated as:

$$\gamma(h) = \frac{1}{2N(h)} \sum_{\alpha=1}^{N(h)} \left[z(\mathbf{u}_{\alpha}) - z(\mathbf{u}_{\alpha} + h) \right]^{2}$$
(2.1)

⁽a) Personal communication from J Rieger to the authors, 2002.

where $\gamma(h)$ is the variogram value for a lag distance of h, and N(h) is the number of pairs of concentration values (z) separated by a lag distance of h. Variables that result from the operation of geologic processes that vary spatially (e.g., contaminant transport by groundwater) often display spatial continuity that can be identified by variogram analysis. If a variable exhibits spatial continuity, then points that are close to one another will have smaller differences, and, therefore, lower variogram values than pairs of points that are separated by greater distances. In variogram analysis, models are fit to the experimental variograms that quantify the spatial continuity of the variable. Variogram models are required for geostatistical estimation (i.e., kriging) or simulation algorithms because it is rare that experimental variogram values will be available for all lag distances for which estimates or simulations may be desired (Isaaks and Srivastava 1989). Figure 2.2 explains some of the important features of a variogram model. All but one of the variograms in this study were fit using a spherical model (Isaaks and Srivastava 1989), which is defined as follows:

$$\gamma(h) = \begin{cases} 1.5 \frac{h}{a} - 0.5 \left(\frac{h}{a}\right)^3 & \text{if } h \le a \\ 1 & \text{otherwise} \end{cases}$$
 (2.2)

where h is the lag distance and a is the range of the spherical variogram model. The other model used was the Gaussian variogram (Isaaks and Srivastava 1989), which has the following form:

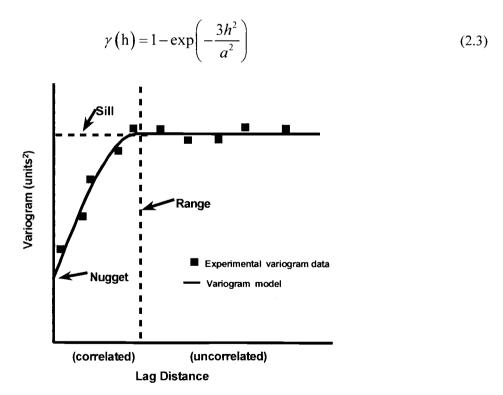


Figure 2.2. The Variogram is a Geostatistical Tool to Measures Average Squared Difference Between Pairs of Data Values Separated by a Given Lag Distance. At distances less than the range, the variogram is a function of distance related to the degree of spatial correlation. Points separated by distances greater than the range are uncorrelated.

The variogram analysis for each contaminant at the Hanford Site was performed for three separate areas. The three areas were 200 West Area (designated Grid 1), 100 Areas (Grid 2), and 200 East Area and the plumes that traveled northwest and southeast from it (Grid 3). Figure 2.3 shows the three grid areas for tritium in 2001. These areas were chosen because of differences in their hydrogeological properties. For example, Figure 2.3 is a map of the geological units exposed at the water table. The map shows that the area of Grid 1, which includes 200 West Area, is predominantly Ringold Formation at the

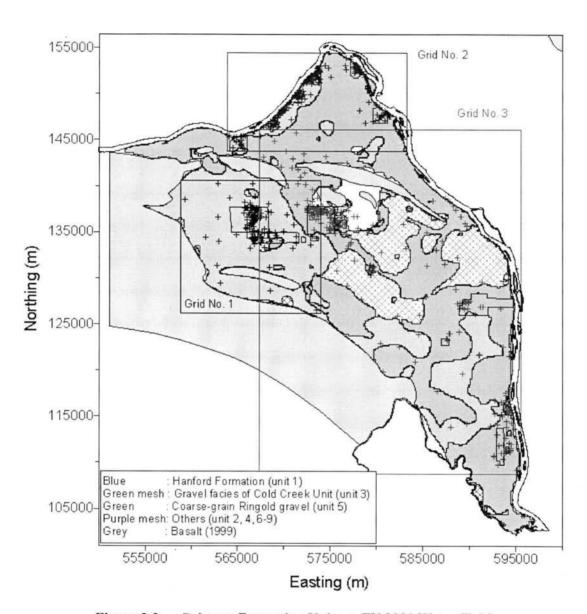


Figure 2.3. Subcrop Formation Units at FY 2001 Water Table

water table, while Grid 3 is predominantly Hanford formation. The hydraulic conductivity of the Ringold Formation is much lower than that of the Hanford formation, so the plumes in 200 West Area tend to be smaller and move more slowly than those emanating from 200 East Area. This difference in the plumes was expected to be reflected in the spatial continuity of the plumes measured by variogram analysis.

A multi-Gaussian sequential simulation (Gomez-Hernandez and Journel 1993; Goovaerts 1997) approach was used to simulate the distribution of contaminants at the Hanford Site. Because of the large number of separate geostatistical studies and large numbers of simulations generated for each study, Gaussian simulation was used as the default modeling approach because of the simplicity of the modeling approach and computational speed of the simulation algorithm relative to indicator geostatistical methods. All simulations were performed on square grids with a grid resolution of 50 meters. The multi-Gaussian simulation approach requires that the data exhibit a Gaussian distribution. Because the contaminant data are not normally distributed, the variogram modeling described above and the subsequent simulations were performed on a normal-score transformation of the contaminant data (Goovaerts 1997, p. 268), which transforms the variable so that it fits a univariate normal distribution. The normal score transform is a more general transformation than the lognormal transform often used in hydrogeologic studies and it has the advantage that it avoids most problems associated with back-transformation from the logarithmic space to the original data space (see Goovaerts 1997, p. 17, for a discussion of those problems).

Sequential Gaussian simulation is a stochastic simulation method that allows one to generate equally probable realizations of the spatial distribution of a variable that honor both the data and the variogram model fit to the data. The simulations are generated by taking a random path through the grid cells that are to be simulated (Figure 2.4). At each grid cell in the simulation domain, the surrounding data and the variogram model are used to estimate the conditional cumulative distribution function (CDF) of the variable at that cell (Figure 2.4) by estimating the conditional mean and variance of the distribution. The estimation of the conditional mean and variance are performed by kriging. Although simple kriging is theoretically the preferred form of kriging to estimate the conditional mean and variance, ordinary kriging can be used when sufficient data are available for local re-estimation of the mean (Deutsch and Journel 1998, p. 174). Ordinary kriging can be used to re-estimate the local mean when a spatial trend is present in the data (Journel and Rossi 1989), rather than using a single unchanging mean as occurs in simple kriging. In the simulations generated for this study, the mean and variance of the conditional distribution at each grid cell was estimated by ordinary kriging, with the conditional mean equal to

$$Z_{OK}^{*}\left(u\right) = \sum_{\alpha=1}^{n(u)} \lambda_{\alpha}^{OK}\left(u\right) Z\left(u_{\alpha}\right) \text{ with } \sum_{\alpha=1}^{n(u)} \lambda_{\alpha}^{OK}\left(u\right) = 1$$
(2.4)

where Z_{OK}^* is the ordinary kriging mean at location u. Thus, the ordinary kriging mean at each location u is a weighted linear combination of the nearby data $(Z(u_\alpha))$, with the ordinary kriging weights $(\lambda_\alpha^{OK}(u))$ constrained to sum to 1 and found by minimization of the error variance. The variance of the conditional distribution of the simulated cell was estimated by the ordinary kriging variance σ_{OK}^2 :

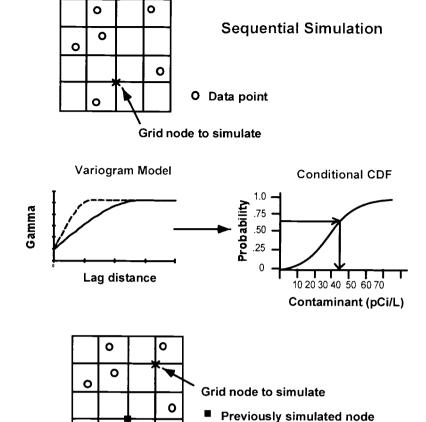


Figure 2.4. Diagram of Basic Elements of the Sequential Simulation Algorithm

O Data point

$$\sigma_{OK}^{2} = C(0) - \sum_{\alpha=1}^{n(u)} \lambda_{\alpha}^{OK}(u) C(u_{\alpha} - u) - \mu_{OK}(u)$$
 (2.5)

where C(0) is the covariance at zero separation distance, $C\left(u_{\alpha}-u\right)$ is the covariance between the data point at location α and the cell being simulated and $\mu_{OK}\left(u\right)$ is a Lagrange parameter that accounts for the constraint on the weights in ordinary kriging (see Goovaerts 1997, p. 133 for further detail on ordinary kriging). A uniform random number between 0 and 1 is then used to draw a value from the conditional distribution, which has been estimated by the ordinary kriging mean and variance (Figure 2.4). The simulated value then becomes a data point for the simulation of the remaining grid cells, and the process is repeated, moving to each cell in the domain until all cells in the grid have been evaluated. The sequential algorithm ensures reproduction of the variogram and histogram of the data through a recursive application of Bayes theorem. Additional simulations can be generated by taking different random paths through the simulation grid. A more detailed discussion of the sequential Gaussian simulation algorithm can be found in Goovaerts (1997, p. 376).

During the geostatistical modeling of the contaminant distributions, the results for the Gaussian simulations of technetium-99 in 200 East Area for FY 2001 did not agree with those provided by previous geostatistical modeling of that plume. Previous study of the technetium-99 distribution in that area for FY 2001 had been performed using sequential indicator simulation rather than sequential Gaussian simulation (DOE 2003). To be consistent with the results, which were felt to be more representative of the concentrations in the plume, sequential indicator simulation (Goovaerts 1997) was used for geostatistical simulations of technetium-99 in 200 East Area for FY 2001.

2.2.1 Post-Processing of Contaminant Concentration Simulations

The set of simulated values of the contaminant concentration for each 50 meters by 50 meters grid cell can be used as a model of the conditional probability distribution of the concentration in that cell (Journel 1987, 1989). The conditional probability distributions can be summarized in several ways. For example, they can be used to estimate the mean or median concentration at each grid cell and the uncertainty in that estimate, e.g., by calculating the variance of the simulated values or the 5th and 95th percentiles of the simulated concentration values. The suite of simulations can also be used to estimate the probability that the concentration exceeds some cutoff value, e.g., the drinking water standard (DWS) for a contaminant, by calculating the frequency with which the simulated values at each location exceed that cutoff. Each of these statistics of the local conditional distributions can be mapped, and they provide valuable information about the spatial distribution of the contaminant plume.

A large number of simulations, at least several hundred, were generated for each contaminant/grid/ year combination. The number of realizations generated for each variable/year combination was determined by plotting the results for one of the metrics as a function of the number of simulations generated to determine if there was an obvious break in the curve that would indicate that the space of uncertainty was well-sampled. For example, Figure 2.5 shows a plot of the average of one of the metrics calculated

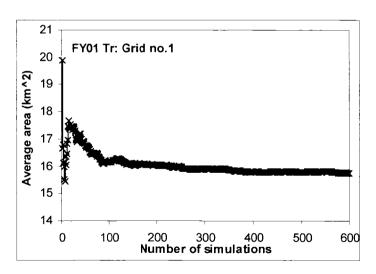


Figure 2.5. Plot of the Average Area Above the Tritium Drinking Water Standard as a Function of the Number of Simulations Generated for One of the FY 2001 Tritium Simulation Grids

for FY 2001 tritium (the area above the drinking water standard, see Section 2.2.3 for information on the procedure used to calculate that metric). The average area is relatively unstable early in the process with a large amount of variability, especially for less than 100 simulations, but appears to have stabilized after about 300 simulations have been generated.

2.3 Monte Carlo Simulation Method for Mass and Activity

The simulations of contaminant concentration generated using sequential Gaussian simulation were used as the basis to develop simulations of the mass and activity of contaminants in the study areas for FY 1992 and FY 2001.

To convert concentration values to mass or activity estimates, several factors need to be determined, including the thickness of the plume, vertical distribution of contaminant concentration within the plume, and porosity of the sediment.

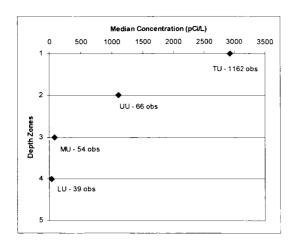
2.3.1 Plume Thickness Scenarios

Information on the thickness of contaminant plumes at the Hanford Site is limited. One relatively simple way to address both the plume thickness and vertical distribution of contaminants is to examine the distribution of contaminant concentrations for samples taken from different hydrogeological zones. The hydrogeological zones used in this study were those identified by scientists working for the Groundwater Performance Assessment Project. Table 2.1 gives the definitions of the hydrogeological zone in the unconfined aquifer that are plotted in Figure 2.6. Figure 2.6 is a plot of the median and average tritium concentration during FY 2001 for all samples at the Hanford Site taken within four hydrogeological zones in the unconfined aquifer. Thus, Figure 2.6 gives a rough idea of the distribution of tritium with depth in the unconfined aquifer for FY 2001. The median concentration falls off rapidly with depth in the aquifer, with median UU concentrations that are about one-third of those in the TU. However, the high average concentration for MU samples indicates that there are still some high concentration samples that occur at depths greater than 15.2 meters below the water table.

Table 2.1. Definitions of Aquifer Hydrogeological Zones

Zone	Definition
TU (Top Unconfined)	Screened across the water table with less than 9.1 m of the open interval extending below the water table.
UU (Upper	Screened across the water table for which the open interval is between 9.1 and 15.2 m below the water table.
Unconfined)	Screened below the water table for which the open interval extends less than 15.2 m below the water table.
MU (Middle Unconfined)	Open interval begins at greater than 15.2 m below the water table and does not extend below the middle coarse of the Ringold Formation (unit 7) or to within 15.2 m of the top of basalt.
LU (Lower Unconfined)	Open interval begins at greater than 15.2 m below the water table and below the middle coarse unit of the Ringold Formation (unit 7) or within 15.2 m of the top of basalt and does not extend more than 3 m below the top of basalt.

⁽a) Personal communication from J Rieger to the authors, 2002.



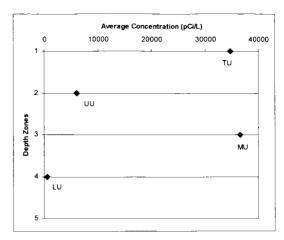


Figure 2.6. FY 2001 Tritium Distribution by Hydrogeological Zones

Other data compiled for this study provided insight into the thickness and concentration variations with depth of the contaminant plumes. Data from the tritium plume near the PUREX facility indicate the thickness of the tritium plume is at least 8 meters, but concentrations tend to be low for samples more than 10 meters below the water table:

- Data from well 299-E25-28 indicate some tritium at 18 meters, but the concentration is low at that depth and also at the water table.
- Data from well 299-E25-29 show the plume is more than 8 meters thick.
- Data from wells 699-24-1S and 699-24-1T show concentration at 10 meters below the water table of 15 to 30% of concentration at water table and none at 30 meters below the water table (note that well 699-24-1P, Q and R go to basalt).
- Data from well 699-28-40 P show a few sporadic high results, but generally does not show any peak
 in the late 1980s corresponding to that in the earlier well 699-28-40 data. It appears that plume
 thickness at that location is less than 50 meters.
- Data from well 699-26-34B show the plume thickness is greater than 8 meters.

Indications from discrete depth sampling conducted in FY 1999 at Waste Management Area S-SX suggest that the maximum concentrations of contaminants occur within the upper 2.5 to 7 meters of the aquifer (Johnson and Chou 2000). Some contaminants were found up to 30 meters deep and even below the Ringold lower mud unit (an aquitard deep in the unconfined aquifer); however, concentrations at these greater depths were low.

However, data from well 699-48-77C show that the tritium plume from the State-Approved Land Disposal Site (SALDS, north of 200 West) has gone to depths greater than 25 meters with peak concentrations at depth of about 1 million pCi/L compared to 2 million pCi/L near the water table. There is a large downward driving force from the discharge at the disposal site and the Ringold mud units are

missing in this location, which may contribute to the high concentrations with depth. Williams et al. (2002) discuss additional evidence from 200 West Area suggesting that significant concentrations of contaminants may be present at depth within the aquifer, with greater concentrations found at depth than occur at the water table in some locations.

The following approach was adopted for this study, based on the available data and the approach used in the history matching study performed for SAC Rev. 0 (Bryce et al. 2002). The concentration within a contaminant plume was assumed to be constant with depth over a finite plume thickness. In mass calculations, the mass of a contaminant within a plume was calculated for four different plume thickness scenarios of 5, 10, 15, and 20 meters. Although all four cases will be presented, the major focus will be on the results generated for the 5 meters plume thickness, because the limited data that are available tend to suggest the majority of contaminant mass is within 5 meters of the top of the aquifer (e.g., Eddy et al. 1978; Johnson and Chou 2000), although Williams et al. (2002) make a case for a deeper distribution of contaminants in the aquifer. Work will be performed within the characterization of systems groundwater task during FY 2004 to examine the vertical contaminant distribution in more detail; the assumptions about the distribution used to generate the history matching data should be revisited when the results of the characterization of systems study are available.

2.3.2 Probability Distributions of the Porosity of Sedimentary Units

The major factors that control the mass of contaminants present within the contaminant plume are contaminant concentrations, which were simulated using the methods discussed in Section 2.1 (and then assumed to be constant with depth over a specified plume thickness), and sediment porosity. The sediment porosity varies between the different geological units and also varies within each unit. The identification of the unit thicknesses that are present in the aquifer were taken from the current sitewide groundwater model (Vermeul et al. 2003). A grid of the thickness of each unit at each grid location was generated from the model using EarthVision and then downloaded as a text table. The table identified the thickness of each hydrogeologic unit below the elevation of the water table that was present in FY 1992 and FY 2001.

Using information from several sources, including data from Freeman et al. (2002) and Thorne and Newcomer (2002), a probability distribution was developed for the porosity of each hydrogeologic unit. Table 2.2 shows the probability distributions for each unit, which were assumed to be normal for each unit, with mean and standard deviation as specified. The data on which each probability distribution is based are provided in the last column of the table. No data were available for Unit 3, and the assumption was that the pre-Missoula gravels in that unit (now part of the Cold Creek unit) would have a porosity distribution similar to that of the coarse-grained units of the Ringold Formation (5, 7, and 9). No porosity or specific yield data were available for the fine-grained units of the Ringold Formation (4, 6, and 8), and the porosity of those units was assumed to be similar to that of the fine-grained portions of Unit 2.

Although porosity occurs in the fine-grained units of the sequence, the majority of that porosity was assumed to not be effective porosity. That implies only small amounts of contaminants would be transported into and out of the mud units. Therefore, for this study, it was assumed that there would be no mass or activity of contaminants contained within the mud units, so that the thickness of the mud units in

Table 2.2. Probability Distributions Assumed for Each Unit in the Unconfined Aquifer

Unit	Mean	Std Dev	Source	
1	0.27	0.087	Pump tests (3)	
2	0.42	0.081	Khaleel and Freeman (1995)	
3	0.13	0.033	Assume Ringold porosity	
4	0.42	0.081	Assume similar to Unit 2	
5	0.13	0.033	Pump tests (10)	
6	0.42	0.081	Assume similar to Unit 2	
7	0.13	0.033	Pump tests (10)	
8	0.42	0.081	Assume similar to Unit 2	
9	0.13	0.033	Pump tests (10)	

a grid cell would have zero concentration. This approach follows that developed for the earlier history matching studies that supported SAC Rev. 0 (Bryce et al. 2002).

2.3.3 Monte Carlo Calculations of Contaminant Mass

Monte Carlo simulations of contaminant mass or activity were produced as follows for each simulation of the concentration of a contaminant generated by the stochastic sequential algorithm described in Section 2.1. For each concentration simulation, porosity values were drawn from the porosity distributions for each of the non-mud sedimentary units present in the sitewide Groundwater Model (see Section 2.2.2) and were assumed to be constant for that sedimentary unit for all cells in that simulation. For each cell in the grid, the thickness of each unit present below the water table would be retrieved from the table of unit thicknesses described in Section 2.2.2. The total volume of pores within the cell would be determined by adding the products of the unit porosity times the unit thickness for each non-mud unit below the water table and above the base of the assumed plume thickness, then multiplying that sum by the area of the cell (2500 m²). The total mass or activity in the cell would then be the product of the simulated concentration in the cell and the total porous volume. For each cell, four estimates of the mass or activity would be generated, one for each assumed plume thickness (i.e., 5, 10, 15, or 20 meters). This procedure was followed for each cell in each simulation, yielding a suite of simulated contaminant mass or activity values for each cell.

2.3.4 Calculation of Metrics

Several metrics were identified for use in the history matching effort, each of which would allow a quantitative assessment of the agreement between the SAC model and historical groundwater contamination data. The metrics included:

- 1. Total mass/activity
- 2. Location of center of mass
- 3. Area above DWS
- 4. Length of shoreline above DWS

The metrics were calculated for specific plume areas within the individual simulation grids. For example, Figure 2.7 shows the location of two plume-areas for which separate calculations were made within Grid 1, which covers 200 West Area.

An estimate of the spatial moments of a concentration field is found by numerical approximations to integral equations of the form (Rajaram and Gelhar 1991):

$$M_{ijk} = \iiint_{-\infty}^{-\infty} nC(x, y, z) x^{i} y^{j} z^{k} dx dy dz$$
(2.6)

where

 M_{ijk} = the ijk^{th} moment

n = the porosity

C(x,y,z) = the concentration for the cell with coordinates x, y, and z

The moments calculated for the current study were the zero order moment, which is the total mass and first order moments, which corresponds to the center of mass. The total mass or activity was calculated as the sum of the mass in each cell in the grid area for a given simulation, with the mass calculated according to the scheme discussed in Section 2.2.3. By calculating the total mass for each simulation of contaminant concentration, a range of total mass values were calculated that provided information on the uncertainty in the total mass. Standard univariate statistics were then reported on that distribution,




Figure 2.7. Median of Simulations of FY 2001 Tritium in Grid 1 (200 West Area) and Contour of Number of Centers of Mass within the Sub-Areas with the Average Centers of Mass Denoted by Black Stars

including the mean and median of the total mass and several uncertainty measures, including the standard deviation and 2.5th and 95th percentiles of the distribution.

The center of mass calculations were based on the cell mass estimates calculated assuming that the plume thickness is 5 meters. Given the two dimensional nature of the grid of mass values calculated in Section 2.2.3, the location of the center of mass of each simulation was calculated using the following approximation to equation 1:

$$xcmass = \sum_{i} x_{i} M_{i} / \sum_{i} M_{i}$$

$$ycmass = \sum_{i} y_{i} M_{i} / \sum_{i} M_{i}$$
(2.7)

where xcmass and ycmass = the x and y coordinates of the center of mass, respectively

I =the cell number

 x_i = the x coordinate of cell i

 y_i = the y coordinate of cell i

 M_i = the mass of cell i

Similar to the approach used for the total mass, the center of mass was calculated for each simulation in the suite of geostatistical simulations that were generated, providing a measure of the uncertainty in the location of the center of mass. This uncertainty was captured in two forms, graphically and in tabular form. Graphically, the mean center of mass was represented by a star, and the uncertainty is captured by contouring the number of times the center of mass occurred in each cell of a coarser grid covering the area of interest. The coarse grid for Grid 1 (200 West Area) and Grid 2 (100 Areas) was 200 meters by 200 meters, and for Grid 3 (200 East Area) the coarse grid was 400 meters by 400 meters. Figure 2.7 shows the average center of mass and the contours of the center of mass for two sub-areas of 200 West Area. In addition to the graphical display, the tabular information included the average x and y coordinates of the center of mass and confidence intervals for the location of those coordinates.

The remaining two metrics addressed the probability that the concentration within local areas exceeded the DWS. The DWS values used for this study are listed in Table 2.3, which is based on information listed in Hartman et al. (2004). One metric was the area above the DWS for each simulation, calculated by summing the area of the cells within each realization that exceeded the DWS, with each grid cell having an area of 2,500 m². This calculation was performed separately for each sub-area of a grid,

Table 2.3. Drinking Water Standards Used for Radionuclides

Constituent	Drinking Water Standard
Tritium	20,000 pCi/L
Technetium-99	900 pCi/L
Iodine-129	1 pCi/L
Uranium	30 μg/L

where sub-areas were defined. Statistical summaries of the mean and variability of the area above the DWS were reported for the suite of stochastic simulations. Another metric reported for Grid 2 (100 Areas) and Grid 3 (200 East Area plume) was the length of the Columbia River shoreline that exceeded the DWS. For each simulation of a grid that was bounded by the Columbia River, the number of grid cells intersecting the river that had concentrations exceeding the DWS were counted and multiplied by the average length of a cell intersected by the river. The average cell length is assumed to be the average of the edge (50 meters) and diagonal (70.7 meters) lengths of a cell, or 60.4 meters. As with the other metrics, the statistics for the distribution of shoreline lengths above the DWS were reported for the suite of simulations that were generated, providing an estimate of the most likely value as well as a measure of the uncertainty in the length.

The procedures used to compare the metrics generated in this study from the historical data and the predictions from the SAC model, as well as the results of the comparison, will be reported by the SAC project in the 2004 Composite Analysis.

3.0 History Matching Data for SAC/CA

A large number of maps, figures, and tables were prepared for this history matching data package. This chapter presents the results for tritium concentrations as an example of the results provided, focusing in particular on the results obtained for FY 2001. Section 3.6 identifies the appendices containing the results for other years and contaminants.

3.1 Definition of Grid Areas for Tritium Analysis

The Hanford Site was divided into three grids for the geostatistical analysis, with the primary basis for the grids being the differences in the type of sediment present at the top of the water table (Figure 3.1). Grid 1 occupied the area in the western portion of the Hanford Site where Ringold Formation sediment occurs at the FY 2001 water table, and the grid includes 200 West Area. Because the Ringold Formation

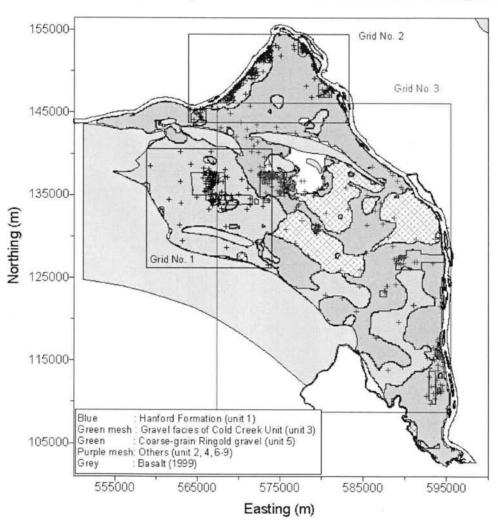


Figure 3.1. Subsets of FY 2001 Tritium Data and the Subcrop Formation Units at the FY 2001 Water Table

has relatively low hydraulic conductivity, plumes that occur within Grid 1 are spreading relatively slowly and tend to remain small. Grid 2 contains the contaminated areas along the Columbia River associated with the former nuclear reactors in the 100 Areas. Grid 2 has both Ringold and Hanford formations present at the water table. The plumes in this grid also tend to be small, in large part because they are constrained by their proximity to the Columbia River. In contrast to the first two grids, Grid 3 is dominated by high hydraulic conductivity sediment of the Hanford formation, which allows relatively rapid migration of contaminants and the development of larger plumes. For example the tritium plume in Grid 3 has migrated from its source in 200 East Area to the Columbia River. The differences in plume size in the three grid areas lead to differences in the ranges of the variograms, so the areas were treated separately for the geostatistical analysis. Figure 3.1 shows that there was overlap between the three grids. However, the boundary between Grids 1 and 3 was irregular, so that the areas on the eastern portion of Grid 1 where Hanford formation sediment was present were excluded from Grid 1, and the area at the western edge of Grid 3 where Ringold Formation sediment was present was excluded from Grid 3.

Similar decisions were made for analysis of FY 1992 tritium concentrations. Figure 3.2 shows the subcrop of different geologic units for the FY 1992 water table, which was at a higher elevation than the FY 2001 water table used to construct the subcrop map in Figure 3.1. The grid areas that were used for geostatistical analysis of the 1992 concentration data are shown in Figure 3.2. The three grid areas that were used for analysis in FY 1992 are similar to those used in FY 2001, but they are not identical, principally because of differences between the elevation of the water table in the two different years.

3.2 Variogram Analysis and Geostatistical Simulations of Tritium Concentration Data

The results of the variogram analysis of tritium concentrations for each of the three grid areas in FY 2001 are shown in Figure 3.3. As expected from the previous discussion, the variogram models fit to the experimental variograms are very different for the three areas. The total sill of the models fit to all three variograms are constrained to equal 1.0, as required for the sequential Gaussian simulation algorithm (Deutsch and Journel 1998). The variogram fit to the tritium concentration in Grid 2 has the shortest range, less than 1,000 meters. Grid 1, which contains the 200 West Area plumes, has a longer range of 2,000 meters but also has a short range structure of 200 meters that accounts for 40% of the total variance, indicating significant patchiness or variability of the plume at short distances. The variogram model fit to the data from Grid 3 is more continuous at short distances and has a longer total range of 6,000 meters. Although not explicitly modeled, a hole effect can be seen in Figures 3.3a and 3.3c, which results in lower variogram values for intermediate distances (e.g., at distances of about 2,500 meters in Figure 3.3a). This occurs in part because most variogram pairs for those distances tend to match low values on either side of the large central plumes emanating from facilities in 200 West and 200 East Areas. The hole effect and other differences between the long- and short-range variogram structure may also be caused by different variogram structures close to the source versus farther away from the source. This may have occurred because many local recharge areas associated with discrete waste facilities in the source area probably create complex local groundwater flow directions that affect the short-range variogram structure, whereas farther away from the source, the contaminant distribution and variogram structure associated with it was affected only by the regional groundwater flow.

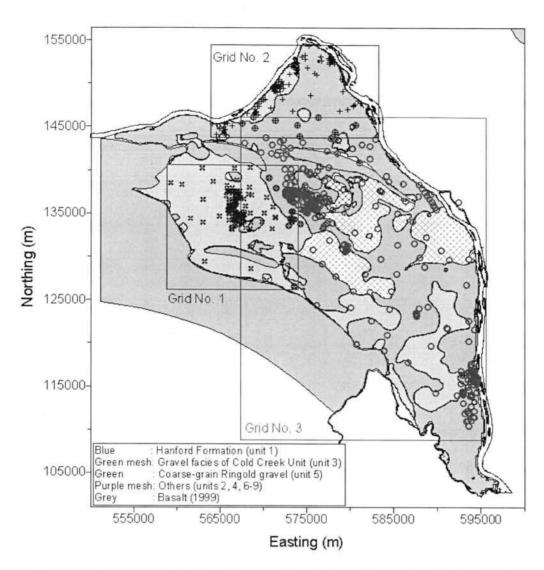


Figure 3.2. Subsets of FY 1992 Tritium Data and the Subcrop Formation Units at the FY 1992 Water Table

The variogram models shown in Figure 3.3 were used as input to sequential Gaussian simulations of the FY 2001 tritium concentrations. Figure 3.4 shows the median simulated values for all three grids, which were based on 300 simulations for Grid 1, and 400 simulations each for Grids 2 and 3. For comparison, Figure 3.5 shows the map of median simulated tritium concentration for FY 1992. Note the higher median tritium concentrations found in that map, especially in the plume emanating from 200 East Area in Grid 3. The decrease in tritium concentrations from FY 1992 to FY 2001 is primarily caused by radioactive decay of the tritium, which has a half-life of 12.35 years (Hartman et al. 2004).

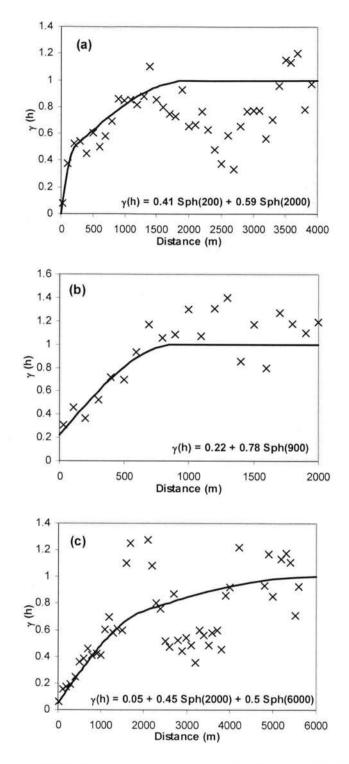


Figure 3.3. Variograms and Models of Normal Scores of the Subsets of FY 2001 Tritium Data in the Local Grids 1 (a), 2 (b), and 3 (c). Experimental variogram values designated by x, with the models fit to data denoted by solid black lines.

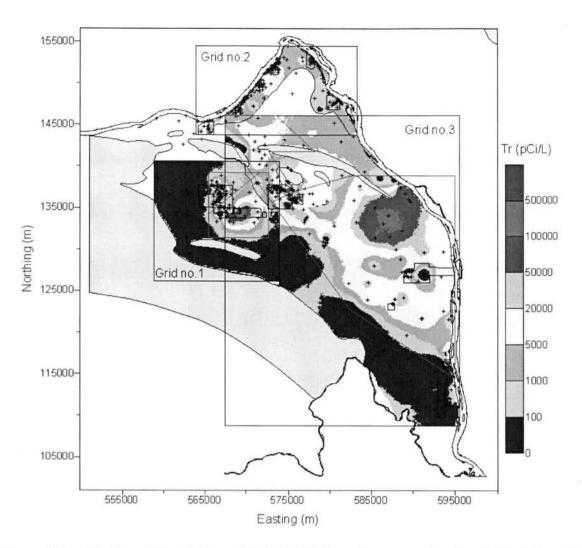


Figure 3.4. Median of Simulations of FY 2001 Tritium Concentrations for Grids 1, 2, and 3

3.3 Metrics for Tritium Concentration and Activity in Grid 1

Three hundred simulations of the FY 2001 tritium concentration were used as the basis for calculation of metrics for Grid 1. Grid 1 contains two distinct tritium plumes associated with 200 West Area (Figure 3.6), one to the southeast located near the REDOX plant and associated facilities and one to the northwest in the area of Waste Management Areas T-TX-TY. The areas containing those plumes are labeled sub-areas 1 and 2, respectively (Figure 3.6), and metrics were calculated separately for each sub-area. The XY coordinates of the digitized outlines of sub-areas 1 and 2 are contained as tables in Appendix A. All XY coordinates are Washington State Plane Coordinates (South, UTM Zone 11), in meters.

Figure 3.6 contains a map of the median simulated value for each grid cell, while Table 3.1 presents detailed statistics about the locations of the centers of mass that are contoured in Figure 3.6 for the 300 simulations of tritium for FY 2001. The statistics in Table 3.1 assume that the thickness of the tritium

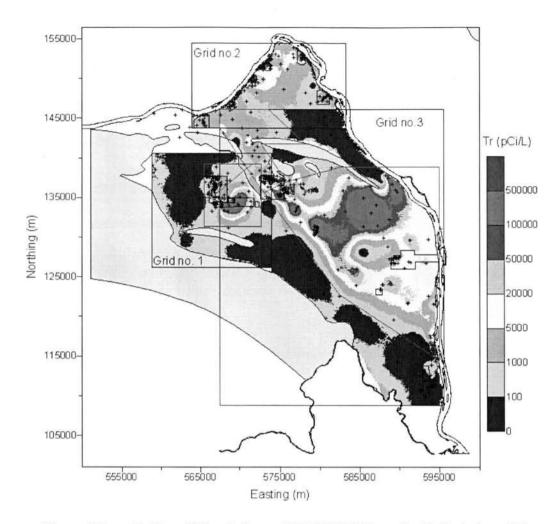


Figure 3.5. Median of Simulations of FY 1992 Tritium for Grids 1, 2, and 3

plume is 5 meters. Figure 3.7 shows a map of the probability that the tritium concentration exceeds the DWS within the grid area, based on the proportion of simulated values that exceeded the DWS for each grid cell. Table 3.2 shows statistics for the area exceeding the DWS of 20,000 pCi/L for FY 2001 tritium for each simulation within the two sub-areas of Grid 1 (200 West Area).

Figures 3.8 and 3.9 present histograms that show the total activity of tritium in FY 2001 for each simulation in sub-areas 1 and 2, respectively. There are four histograms for each sub-area, showing the results for each of four different depth assumptions, with thickness varying from 5 to 20 meters. Tables 3.3 and 3.4 show the corresponding statistics for the total activity for the four thickness assumptions for the two sub-areas of Grid 1. For example, Table 3.3 indicates that a 95 percent probability interval for the total activity of tritium in sub-area 1 of Grid 1 for FY 2001 is 1,104.6 Ci to 4,720.7 Ci, assuming that the tritium plume is 5 meters thick. Predicted total activity from the SAC model, either a single estimate or a range of values from a series of realizations, will be compared with the probability interval based on geostatistical modeling of the historical concentration data to determine if the simulated

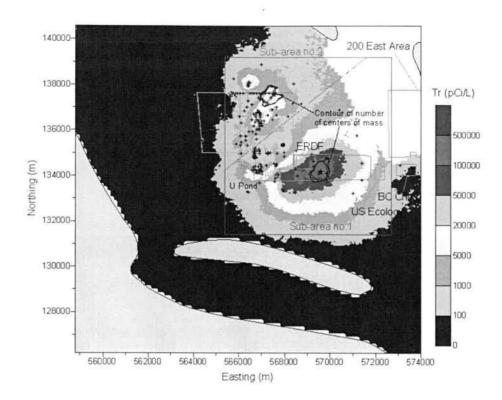


Figure 3.6. Median of Simulated FY 2001 Tritium Concentrations in Grid 1 (200 West Area). Contours of the number of times that the center of mass within the sub-areas occurred within each cell of a coarser grid are shown. The average centers of mass are shown by black stars in each sub-area.

Table 3.1. Statistics of Locations of Centers of Mass of Individual Simulations of FY 2001
Tritium Calculated for a Depth of 5 m for Each Sub-Area of Grid 1 (200 West Area)

	Sub-Area 1		Sub-A	Area 2
Coordinate (m)	Easting	Northing	Easting	Northing
Mean	569569.5	134151.3	567542.4	137594.2
Standard Error	17.0	19.7	29.3	18.6
Median	569575.0	134137.5	567424.4	137555.8
Standard Deviation	294.0	340.4	507.8	322.4
Kurtosis	0.31	0.12	0.58	-0.28
Skewness	-0.37	0.10	0.97	0.12
Range	1776.3	1967.1	2590.7	1724.7
Minimum	568533.4	133216.6	566662.4	136752.1
Maximum	570309.6	135183.7	569253.1	138476.8
Count	300	300	300	300
97.5 th Percentile	570079.0	134815.7	568741.2	138207.9
2.5 th Percentile	568917.6	133430.9	566812.3	136980.6
Confidence Level of Mean (95.0%)	33.4	38.7	57.7	36.6

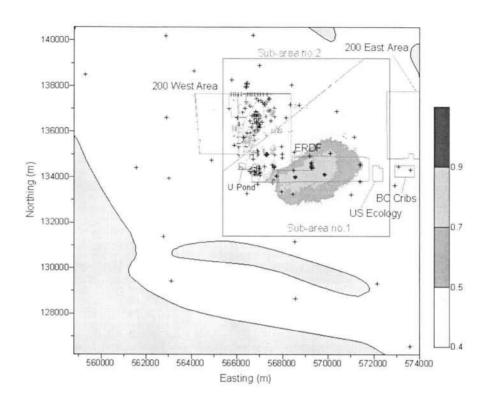
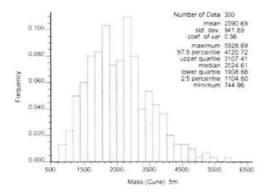
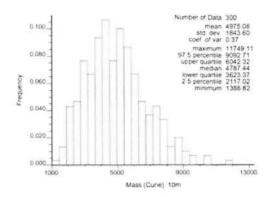


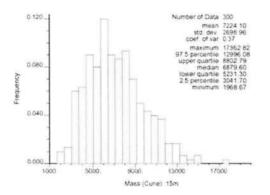
Figure 3.7. Probability of Exceeding 20,000 pCi/L Based on Simulations of FY 2001 Tritium in Grid 1 (200 West Area)

Table 3.2. Area Exceeding 20,000 pCi/L for FY 2001 Tritium for Each Simulation Within Two Sub-Areas of Grid 1 (200 West Area)

Area (km²)	Sub-Area I	Sub-Area 2	Grid 1
Mean	10.62	2.13	15.91
Standard Error	0.11	0.03	0.15
Median	10.62	2.01	15.87
Standard Deviation	1.94	0.60	2.67
Kurtosis	-0.04	1.12	0.39
Skewness	0.25	1.01	0.41
Range	10.39	3.14	16.50
Minimum	6.20	1.06	9.75
Maximum	16.59	4.21	26.25
Count	300	300	300
97.5 th Percentile	14.42	3.58	21.60
2.5 th Percentile	7.07	1.26	11.05
Confidence Level of Mean (95.0%)	0.22	0.07	0.30







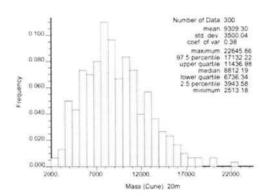
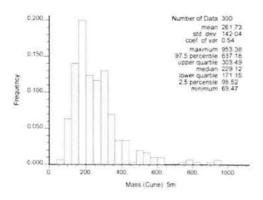
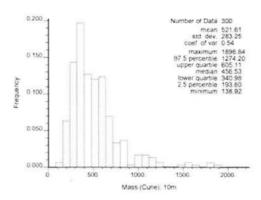


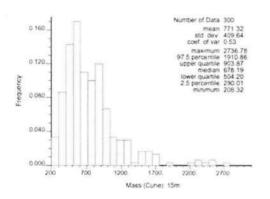
Figure 3.8. Histograms of Total Activity in Simulations of FY 2001 Tritium Within Sub-Area 1 of Grid 1 (200 West Area), Four Thickness Assumptions

Table 3.3. Statistics of Total Activity of Simulations of FY 2001 Tritium Within Sub-Area 1 of Grid 1 (200 West Area), Four Thickness Assumptions

Mass (Ci) in Depth	5 m	10 m	15 m	20 m
Mean	2,590.69	4,975.09	7,224.10	9,309.30
Standard Error	54.47	106.62	156.08	202.41
Median	2,524.61	4,787.44	6,879.59	8,812.19
Standard Deviation	943.46	1,846.68	2,703.47	3,505.88
Kurtosis	0.18	0.18	0.24	0.33
Skewness	0.57	0.57	0.59	0.61
Range	5,183.72	10,360.29	15,394.15	20,132.69
Minimum	744.96	1,388.82	1,968.67	2,513.18
Maximum	5,928.69	11,749.11	17,362.82	22,645.86
Count	300	300	300	300
97.5 th Percentile	4,720.72	9,092.70	12,996.05	17,132.18
2.5 th Percentile	1,104.60	2,117.02	3,041.70	3,943.58
Confidence Level of Mean (95.0%)	107.19	209.82	307.16	398.33







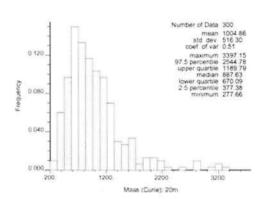


Figure 3.9. Histograms of Mass of Simulations of FY 2001 Tritium Within Sub-Area 2 of Grid 1 (200 West Area), Four Depth Assumptions

Table 3.4. Mass of Simulations of FY 2001 Tritium Within the Sub-Area 2 of Grid 1 (200 West Area), Four Depth Assumptions

Mass (Ci) in Depth	5 m	10, m	15 m	20 m
Mean	261.73	521.61	771.32	1,004.86
Standard Error	8.21	16.38	23.69	29.86
Median	229.11	456.53	678.19	887.63
Standard Deviation	142.28	283.72	410.33	517.16
Kurtosis	5.81	5.78	5.15	4.58
Skewness	2.05	2.05	1.94	1.83
Range	883.91	1,759.92	2,528.46	3,119.49
Minimum	69.47	138.92	208.32	277.66
Maximum	953.38	1,898.84	2,736.78	3,397.15
Count	300	300	300	300
97.5 th Percentile	637.15	1,274.15	1,910.79	2,544.70
2.5 th Percentile	98.52	193.80	290.01	377.38
Confidence Level of Mean (95.0%)	16.17	32.24	46.62	58.76

values from the SAC model fall within the 95 percent probability interval from the geostatistical study. Comparison of Tables 3.3 and 3.4 indicates that there is approximately an order of magnitude more tritium in sub-area 1 than there is in sub-area 2.

Figure 3.10 shows smooth curves fit to the histograms for the four thickness assumptions for each sub-area of Grid 1. The figure shows that in addition to the increase in mean total activity for greater thickness, there is also a large increase in the variability in the simulated total activity for increasing thickness assumptions of the plume.

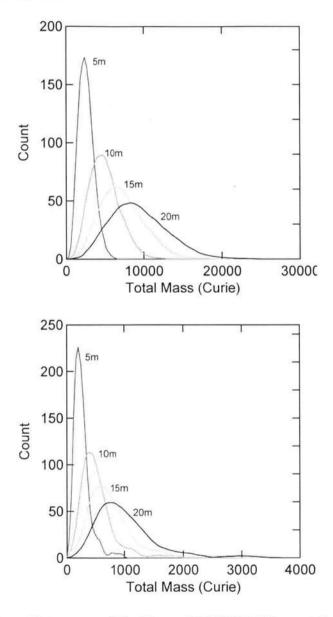


Figure 3.10. Curves Fit to Histograms of the Mass of FY 2001 Tritium at Four Depths within Sub-Areas 1 (upper) and 2 (lower) of Grid 1 (200 West Area)

3.4 Metrics for Tritium Concentration and Activity in Grid 2

The tritium concentration and activity were also simulated for Grid 2, and metrics were calculated for the entire area together. Sub-areas within Grid 2 were not identified during the study; however, if those areas are identified in the future it would be possible to calculate metrics for them (e.g., the area around one of the reactors). Figure 3.11 shows the median simulated tritium value within the simulation grid based on 400 simulations of the tritium concentration. The central portion of the grid was blanked after simulation because of the sparse data coverage in that area. Figure 3.12 shows the probability that tritium concentration in FY 2001 exceeded the DWS. Table 3.5 contains the statistics for the area exceeding the DWS and the locations of the center of mass based on the suite of simulations generated in Grid 2. Because the simulation grid is bounded on one side by the Columbia River, an additional metric was generated for Grid 2 that was not relevant for Grid 1. That metric is the length of the shoreline for which the tritium concentration exceeded the DWS for each simulation; a histogram and statistics of the distribution of results is given in Figure 3.13. Figure 3.14 and Table 3.6 provide the histograms and statistical summaries of the total tritium activity in the simulation grid for plume thicknesses of 5, 10, 15, and 20 meters.

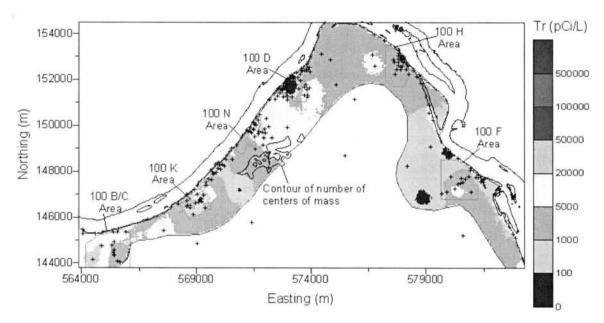


Figure 3.11. Median of Simulated FY 2001 Tritium Concentrations in Grid 2 (100 Areas).

Contours of the number of times that the center of mass occurred within cells of an upscaled grid are shown with the average center of mass shown by a black star.

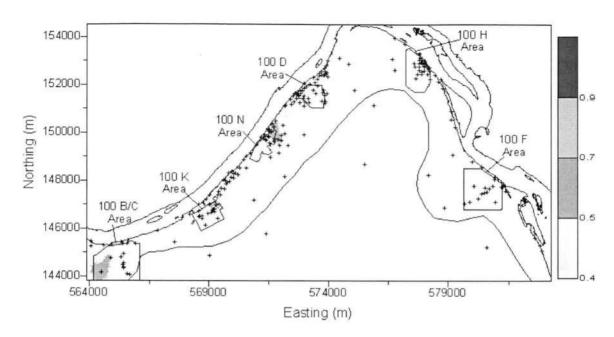


Figure 3.12. Probability of Exceeding 20,000 pCi/L Based on Simulations of FY 2001 Tritium in Grid 2 (100 Areas)

Table 3.5. Statistics of the Area Exceeding 20,000 pCi/L and Locations of Centers of Mass for Simulations of FY 2001 Tritium Within Grid 2 (100 Areas)

		Center of N	Mass (unit: m)
	Area (km²)	Easting	Northing
Mean	6.43	572143.8	148421.2
Standard Error	0.06	73.3	45.9
Median	6.40	572245.4	148399.7
Standard Deviation	1.19	1466.4	917.1
Kurtosis	-0.12	0.74	0.71
Skewness	0.16	-0.25	0.30
Range	6.75	9448.0	5894.6
Minimum	3.07	567631.9	145907.6
Maximum	9.82	577079.9	151802.2
Count	400	400	400
97.5 th Percentile	8.92	575177.7	150316.4
2.5 th Percentile	4.14	568673.3	146620.1
Confidence Level (95.0%)	0.12	144.1	90.2

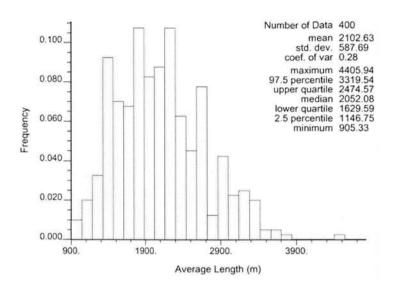


Figure 3.13. Histogram of the Average Length of Columbia River Shoreline Exceeding 20,000 pCi/L for FY 2001 Tritium in Grid 2 (100 Areas)

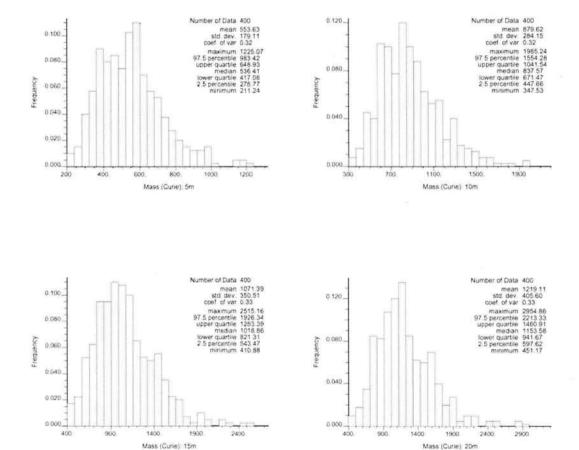


Figure 3.14. Histograms of Total Activity in Simulations of FY 2001 Tritium Within Grid 2 (100 Areas), Four Thickness Assumptions

Table 3.6. Statistics of Total Activity of Simulations of FY 2001 Tritium Within Grid 2 (100 Areas), Four Thickness Assumptions

Mass (Ci) in Depth	5 m	10 m	15 m	20 m
Mean	553.63	879.62	1,071.39	1,219.11
Standard Error	8.97	14.23	17.55	20.31
Median	536.41	837.57	1,018.86	1,153.58
Standard Deviation	179.33	284.51	350.94	406.11
Kurtosis	0.88	0.87	1.33	1.83
Skewness	0.81	0.81	0.92	1.03
Range	1,013.83	1,637.72	2,104.27	2,503.70
Minimum	211.24	347.53	410.88	451.17
Maximum	1,225.07	1,985.24	2,515.16	2,954.86
Count	400	400	400	400
97.5 th Percentile	984.96	1,562.88	1,935.89	2,218.85
2.5 th Percentile	276.74	444.00	543.39	594.34
Confidence Level of Mean (95.0%)	17.63	27.97	34.50	39.92

3.5 Metrics for Tritium Concentration and Activity in Grid 3

The tritium plumes emanating from 200 East Area and other sources occurring within the main plume were simulated as a single unit in Grid 3. Metrics were calculated for two sub-areas based on 400 simulations of the tritium concentration. Sub-area 1 (Figure 3.15) encompassed the plume that moved southeast from 200 East Area, while sub-area 2 included the northern portion of 200 East Area and portions of the tritium plume that moved to the north. The digitized boundaries for sub-areas 1 and 2 are found in a table within Appendix A. Figure 3.15 also shows the average center of mass for each of the sub-areas and contours around the center of mass that indicate the variability in the location of the center of mass for the suite of simulations. Table 3.7 provides detailed statistics for the distribution of the center of mass locations for the two sub-areas. Figure 3.16 illustrates the probability that the tritium concentration exceeded the DWS within Grid 3, while Table 3.8 provides detailed statistics for the distribution of the area exceeding the DWS for each simulation in the two sub-areas. Sub-area 1 is bounded on the east by the Columbia River, and the southeastern tritium plume had an impact on a significant length of the shoreline. Figure 3.17 contains a histogram of the distribution of the length of shoreline above the DWS for the suite of simulations, indicating that about 10 km of river shoreline were above the DWS in FY 2001 for sub-area 1. Figures 3.18 and 3.19 present histograms that show the total activity of tritium in FY 2001 for each simulation in sub-areas 1 and 2, respectively. There are four histograms for each subarea, showing the results for each of four different depth assumptions, with thickness varying from 5 to 20 meters. Tables 3.9 and 3.10 show the corresponding statistics for the total activity for the four thickness assumptions for the two sub-areas of Grid 3.

Figure 3.15 shows the presence of low median concentrations mapped in the area between 200 East Area and the Central Landfill and stretching to the northeast and southeast from the Central Landfill. The 20,000-pCi/L contour is not as continuous or extensive in those areas as it is in the hand-contoured maps of tritium concentration presented in the Hanford Site groundwater monitoring report for the FY 2001 data (see Figure S-3, Hartman et al. 2002). The low concentrations could lead to under estimating the

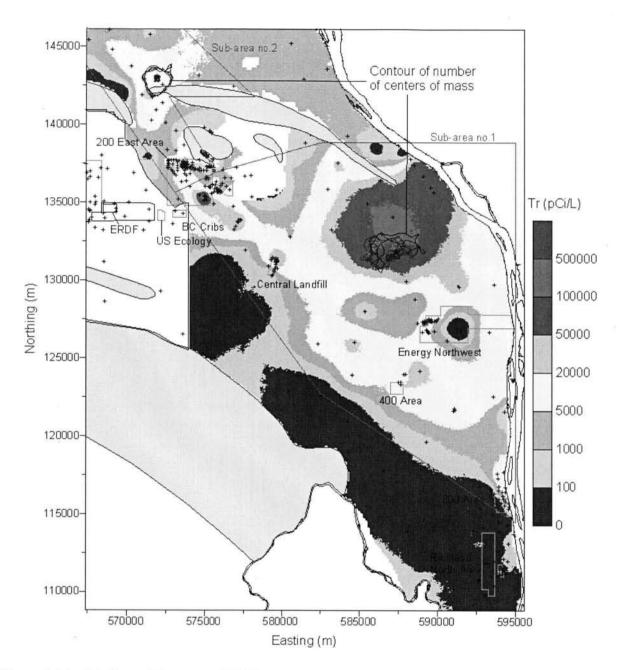


Figure 3.15. Median of Simulated FY 2001 Tritium Concentrations in Grid 3 (200 East Area Plumes). Contours of the number of times that the center of mass within the subareas occurred within cells of an upscaled grid are shown with the average centers of mass shown by blue stars in each sub-area.

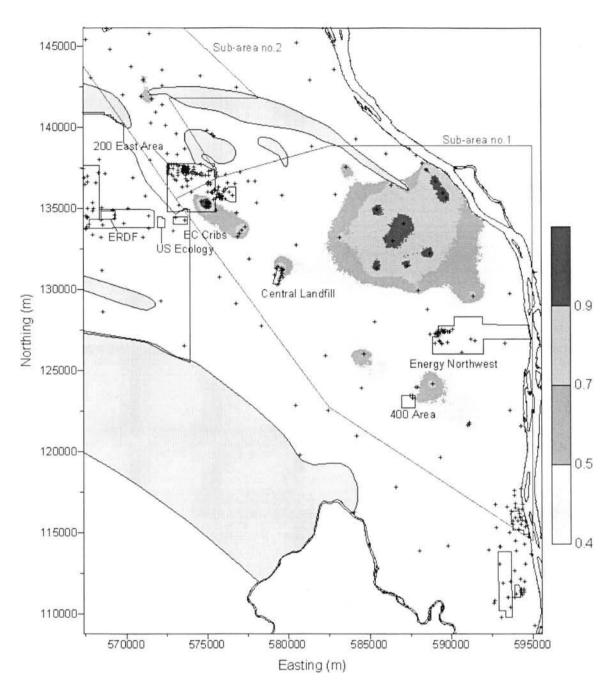


Figure 3.16. Probability of Exceeding 20,000 pCi/L Based on Simulations of FY 2001 Tritium in Grid 3 (200 East Area Plumes)

Table 3.7. Statistics of Locations of Center of Mass for Simulations of FY-2001 Tritium
Calculated for a Depth of 5 m for Each Sub-Area of Grid 3 (200 East Area Plumes)

	Sub-A	Area 1	Sub-Area 2	
Coordinate (m)	Easting	Northing	Easting	Northing
Mean	587120.4	131577.5	571954.7	142941.6
Standard Error	59.0	62.0	39.8	37.5
Median	587055.7	131770.2	571923.2	142870.2
Standard Deviation	1180.4	1240.6	795.4	749.3
Kurtosis	-0.01	4.85	2.08	0.88
Skewness	0.34	-1.53	-0.25	0.26
Range	7598.6	10098.6	5817.5	4999.4
Minimum	584089.1	123933.2	568765.0	140385.3
Maximum	591687.7	134031.8	574582.5	145384.7
Count	400	400	400	400
97.5 th Percentile	589608.7	133434.5	573526.7	144634.3
2.5 th Percentile	585064.8	128621.8	570222.7	141542.2
Confidence Level of Mean (95.0%)	116.0	121.9	78.2	73.7

Table 3.8. Area Exceeding 20,000 pCi/L for FY 2001 Tritium for Each Simulation Within Two Sub-Areas of Grid 3 (200 East Area Plumes)

Area (km²)	Sub-Area 1	Sub-Area 2	Grid 3
Mean	89.12	6.48	105.48
Standard Error	0.53	0.11	0.63
Median	88.22	6.15	105.02
Standard Deviation	10.60	2.27	12.60
Kurtosis	1.16	0.71	0.09
Skewness	0.57	0.77	0.32
Range	76.36	13.81	74.84
Minimum	60.74	1.97	74.34
Maximum	137.09	15.77	149.18
Count	400	400	400
97.5 th Percentile	112.55	11.79	132.39
2.5 th Percentile	70.66	2.93	83.11
Confidence Level of Mean (95.0%)	1.04	0.22	1.24

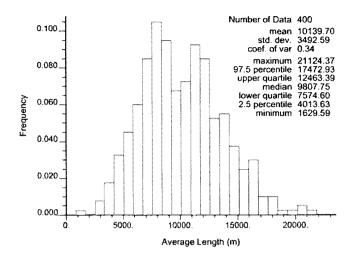


Figure 3.17. Histogram of the Average Length of Columbia River Shoreline Exceeding 20,000 pCi/L for FY 2001 Tritium in Grid 3

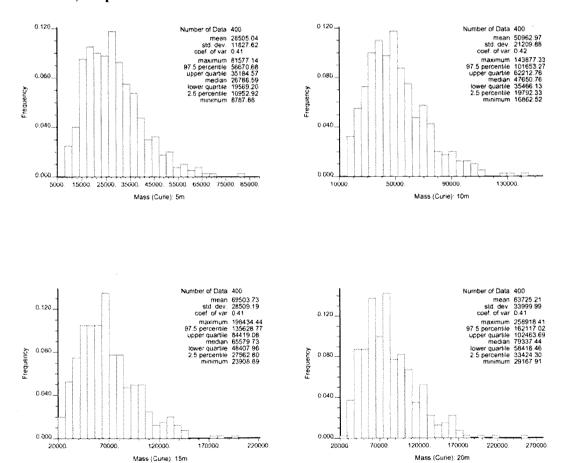
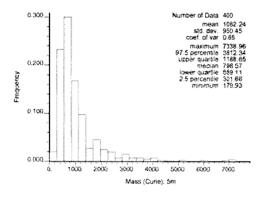
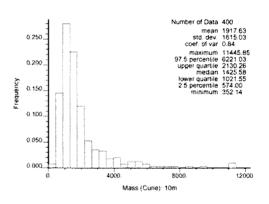


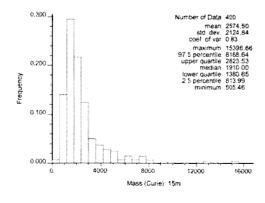
Figure 3.18. Histograms of Total Activity in Simulations of FY 2001 Tritium Within Sub-Area 1 of Grid 3 (200 East Area Plumes), Four Thickness Assumptions

Table 3.9. Statistics of Total Activity of Simulations of FY 2001 Tritium Within Sub-Area 1 of Grid 3 (200 East Area Plumes), Four Thickness Assumptions

Mass (Ci) in Depth	5 m	10 m	15 m	20 m
Mean	28,505.03	50,962.96	69,503.75	83,725.17
Standard Error	592.12	1,061.82	1,427.24	1,702.13
Median	26,786.58	47,650.75	65,579.73	79,337.43
Standard Deviation	11,842.43	21,236.44	28,544.90	34,042.57
Kurtosis	1.22	1.33	1.45	1.97
Skewness	0.96	1.00	1.01	1.08
Range	72,789.27	127,014.81	174,525.53	229,750.50
Minimum	8,787.88	16,862.52	23,908.89	29,167.91
Maximum	81,577.14	143,877.33	198,434.43	258,918.41
Count	400	400	400	400
97.5 th Percentile	56,805.41	102,342.08	135,976.27	162,852.93
2.5 th Percentile	10,900.02	19,731.24	27,472.34	33,391.60
Confidence Level of Mean (95.0%)	1,164.07	2,087.47	2,805.86	3,346.26







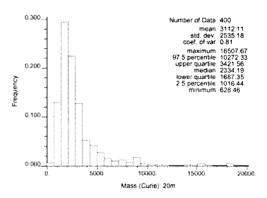


Figure 3.19. Histograms of Total Activity in Simulations of FY 2001 Tritium Within Sub-Area 2 of Grid 3 (200 East Area Plumes), Four Thickness Assumptions

Table 3.10. Statistics of Total Activity of Simulations of FY 2001 Tritium Within Sub-Area 2 of Grid 3 (200 East Area Plumes), Four Thickness Assumptions

Mass (Ci) in Depth	5 m	10 m	15 m	20 m
Mean	1,082.24	1,917.64	2,574.50	3,112.11
Standard Error	47.58	80.85	106.38	126.92
Median	798.56	1,425.58	1,910.00	2,334.19
Standard Deviation	951.64	1,617.06	2,127.50	2,538.36
Kurtosis	14.50	12.82	12.06	12.04
Skewness	3.29	3.15	3.09	3.10
Range	7,159.03	11,093.71	14,893.20	17,879.21
Minimum	179.93	352.14	505.46	628.46
Maximum	7,338.96	11,445.85	15,398.66	18,507.67
Count	400	400	400	400
97.5 th Percentile	3,877.40	6,370.49	8,203.01	10,638.91
2.5 th Percentile	294.30	563.60	810.07	1,004.63
Confidence Level of Mean (95.0%)	93.54	158.95	209.13	249.51

metrics calculated for sub-area 1 of Grid 3 for this study (e.g., total activity in the plume and the area above the DWS). The primary reason for this discrepancy is the sparseness of data distribution in those areas, where the distance between adjacent wells can be several kilometers. In hand-contouring the data, hydrogeologists cover those gaps using their understanding of groundwater flow patterns in the region. This is more difficult to do using a geostatistical model, which is constrained by the variogram model fit to the experimental variogram values calculated from the sparse concentration data. The effects of this problem appear to be greatest for the large 200 East groundwater plume that migrates to the southeast, because of the large area and the sparse distribution of monitoring wells in the down gradient portions of that plume. Several methods are being examined to reduce the impact of this effect on history matching the geostatistical results and the results from the SAC model, as detailed in Section 4.5.

3.6 Discussion of Additional Results

Sections 3.1 through 3.5 present the history matching data generated for tritium using FY 2001 data as an example of the data generated for this project. The results provide a number of metrics that can be used to evaluate the performance of the SAC model. These include estimates of the total activity of tritium within defined areas (e.g., plumes associated with facilities), the center of mass of the tritium activity within those areas, the area above the tritium DWS within the defined boundary, and the length of the Columbia River shoreline above the DWS (where appropriate). Each of those results are based on geostatistical analysis of historical groundwater concentrations. By calculating the metrics on a suite of geostatistical simulations it was also possible to provide uncertainty intervals for each of the metrics.

History matching data for other time periods and contaminants are contained in Appendices B through H. Each appendix contains the results for a single contaminant and sampling period. Table 3.11 gives the appendices and their contents. The XY coordinates for the sub-areas for which mass calculations were made are in Appendices A through H. All coordinates are Washington State Plane Coordinates (South, UTM Zone 11), in meters.

Table 3.11. Appendices and Content for Additional Contaminants

Appendix	Year	Contaminant
В	1992	Tritium
C	2001	Technetium-99
D	1992	Technetium-99
Е	2001	Iodine-129
F	1992	Iodine-129
G	2001	Uranium
Н	1992	Uranium

The procedures used to generate the geostatistical simulations and metrics for those other contaminants are the same as those used for tritium in FY 2001 with the exception of the FY 2001 technetium-99 plume for 200 East Area. As discussed in Section 2.1, that plume was simulated using sequential indicator simulation, with calculation of the metrics performed using the same methods as those applied to all other contaminant plumes.

4.0 Parameter Uncertainties and Data Gaps

The approach taken for the current study provides quantitative methods for providing history matching data, including estimates of uncertainty in the metrics that can be used to evaluate the SAC model. However, the approach does not address all possible sources of uncertainty in those metrics. Uncertainty in several factors could lead to additional variability in the range of data presented in this study. Those factors include the true concentration for a contaminant at a given point in time, the thickness of contaminant plumes and vertical distribution of contaminants within them, the geologic structure, the porosity of the geologic units, and assumptions made in the geostatistical modeling used as the basis to calculate the metrics.

A brief discussion of each of those sources of uncertainty follows. It might be useful in the future to assess the relative importance of those additional sources of uncertainty and determine the potential effect on the uncertainty bounds provided for the metrics. The width of those uncertainty bounds could have an impact on whether the results of the SAC model are deemed to be acceptable, i.e., the SAC results fall within the range of values estimated from the historical contaminant concentration data.

4.1 Concentration Uncertainty

The contaminant concentration data used for the current study were selected and processed in the same way as the data used for the Hanford Site groundwater monitoring reports (e.g., Hartman et al. 2004). The average annual concentration was calculated for each well for each fiscal year. A number of wells in areas where concentrations do not change rapidly are not sampled every fiscal year, but are only sampled every second or third year. For that reason, if data were not available for the desired fiscal year for a well, in this case FY 2001 and FY 1992, then the average annual concentration from the most recent of the two previous fiscal years was used.

The use of an annual average masks two sources of uncertainty. One source is the measurement error associated with each concentration measurement. The second source of additional uncertainty is the variability in the suite of concentration measurements taken within a fiscal year that are used to calculate an annual average.

Although both sources of additional variability exist, it is difficult to quantify their magnitude. For most concentration measurements, the total analytical error is reported in HEIS, which should provide an estimate of the measurement error that may have been introduced into the analysis at the laboratory. However, it has recently been discovered that in some instances the laboratories reporting the total analytical error have actually been calculating the analytical error for concentrations near the minimum detection limit and then scaling that error to other concentrations^(a) (so the analytical error value reported in HEIS cannot be used to estimate the uncertainty associated with an individual measurement, especially for higher concentrations.

⁽a) Personal communication from PE Dresel (Pacific Northwest National Laboratory) to the authors, January 2004.

The reduction in uncertainty caused by the use of an annual average cannot be assessed either, because wells have widely varying sampling schedules. During fiscal years when wells are being sampled, they are usually sampled monthly, quarterly, semi-annually, or annually. The variability between samples within a fiscal year cannot be assessed for wells that are only sampled annually or semi-annually. Although the frequency of well sampling for some wells may be determined by regulatory requirements, if there is no regulatory driver, then wells tend to be sampled more frequently when there is reason to suspect greater temporal variability. Thus, the variability found for wells measured monthly cannot be assumed to be representative of the variability that should be expected for wells that are sampled less frequently.

Given the inability to estimate the measurement error or temporal variability in concentration measurements, it does not appear to be possible to quantify the additional uncertainty in estimated contaminant concentrations resulting from measurement error or between sample variability, relative to the uncertainty estimated using data averaged over a fiscal year.

There are additional sources of uncertainty in contaminant concentrations that arise due to the varying lengths of the open intervals of the well bore from which samples are drawn and variations in hydraulic conductivity within the open interval. For example, if two wells sample areas of a plume with the same concentration and one has a relatively short open interval that only covers the high concentration zone at the top of the aquifer while the second has a longer open interval that includes deeper zones in the aquifer with high hydraulic conductivity and low concentrations, then the second well would appear to have lower concentrations than the first well due to the effects of well bore mixing, even though the mass of contaminant within a unit area of the aquifer might be identical. Given the lack of detailed data on the vertical distribution of contaminant concentrations and hydraulic conductivity in the aquifer, the uncertainty arising from varying lengths of the open interval and well bore mixing cannot be quantified at this time.

4.2 Vertical Distribution of Contaminants

As discussed in Section 2.2.1, considerable uncertainty exists in the vertical distribution of contaminants in the aquifer. This leads to uncertainty in the thickness of the plume that should be assumed in converting the simulations of contaminant concentration at the top of the aquifer to mass or activity estimates, which greatly increases the uncertainty in several of the metrics (especially the total mass or activity in a plume). The uncertainty related to the differing thickness assumptions modeled in this study can be seen for several of the FY 2001 tritium plumes (e.g., Figures 3.18 and 3.19).

If the plume is assumed to be approximately 5 meters thick, as some of the data seem to suggest, then the vertical gradient of concentrations within that interval can probably be ignored. However, there are data that suggest the plumes may be considerably thicker than 5 meters, at least locally. For thicker plumes, the vertical concentration gradient within the plume would be much more important in assessing the total mass or activity of contaminant present. There appears to be data indicating that concentration decreases rapidly with depth even in the thicker plumes, so the assumption of constant concentration with depth that was made earlier in the history matching performed for SAC Rev. 0 and in the present study should be revisited, especially for the 15- and 20-meter plume-thickness assumptions.

A study to further examine the vertical distribution of contaminants is planned for FY 2004 by the groundwater task of the characterization of systems project. The results of that study might be used to re-examine the assumptions made for this study regarding the thickness of the contaminant plumes and distribution of concentration within those plumes, and to guide the design of any future efforts to estimate the mass and activity of contaminants within the plumes.

4.3 Geologic Structure Uncertainty

Considerable uncertainty exists in the geologic structure of the Hanford Site. The identification of geologic formations from borehole data can be difficult, especially in drill cuttings, because of the variability that exists in formations at the site, the inability to observe sedimentary structures that might be diagnostic, and the tendency for Ringold Formation sediments to be eroded and then redeposited in the Hanford formation (Xie et al. 2003). Although Xie et al. (2003) found that mineralogy and geochemistry data can be useful in discriminating between Hanford and Ringold formation sediment, those data are rarely available. Together, these factors cause difficulties in identifying geologic units, and especially in distinguishing between coarse-grained units that have similarities (e.g., gravels belonging to the Hanford, Cold Creek, and Ringold units). Therefore, the identification of the geologic unit present can be highly uncertain, even at the borehole locations.

Additional uncertainty in the geologic structure exists between the boreholes where data are not available. To calculate the mass or activity of contaminant present beneath a given grid cell, it was necessary to know the geologic units that were present beneath the water table and its thicknesses. In that way, the thickness of a plume associated with a particular thickness assumption (e.g., 5, 10, 15, or 20 meters), could be partitioned between the different geologic units, and a porosity value assigned. The data on formation thicknesses used in the study were based on the geologic model incorporated in the sitewide groundwater model. That geologic model is based on interpolation of geologic formation surfaces between the boreholes using EarthVision. This provides continuous surfaces for the top and bottom of each geologic unit in the model, but one that does not take into account the uncertainty between the boreholes. Currently, the sitewide groundwater modeling group is producing a series of stochastic alternative conceptual models of the geologic structure of the aquifer using geostatistical methods. An early version of this approach can be found in Vermeul et al. (2003). That approach will be used to generate alternative simulations of the aquifer geology that honor the tops at the well bores and capture the spatial uncertainty between the boreholes. In future studies, those alternative realizations could be used to determine the sensitivity of the mass and activity estimates and other metrics of uncertainty in the geologic structure.

One major element of the geologic uncertainty described in the preceding paragraph is the spatial distribution of mud units in the Ringold Formation. As discussed in Section 2.2.2, the current study assumed that the mud units would not contribute to the mass and activity of the contaminants. Therefore, improved models of the spatial distribution of the mud units would be an important aspect of any future mass and activity simulations for history matching. An additional aspect that could be examined is the potential for contaminants in the mud units to contribute to the total contaminant load. Based on data from the literature on contaminant transport into and out of mud units, different scenarios for the role of

the mud units at Hanford could be developed and a sensitivity analysis could be used to assess the potential effects of those scenarios on the uncertainty bounds for history matching metrics.

4.4 Uncertainty in Porosity Distributions

An additional element of geologic uncertainty that could contribute to increased uncertainty in history matching metrics is the porosity distribution within different units. For the current study, a single porosity value was sampled from the probability distributions given for each geologic unit in Table 2.1 and applied throughout the Hanford Site for a given simulation of concentration. This approach does not capture the spatial variability that might be expected in porosity within each of the geologic units caused by spatial variations in grain size, sorting, and cementation. Additional uncertainty could be introduced into the new model in two ways. One would be to simply draw a separate porosity value from the relevant probability distribution for each occurrence of a geologic unit. This would produce independent values of porosity for each unit and would not account for any spatial correlation that might be expected in the porosity within nearby cells. In order to account for spatial correlation, an alternative approach would be to use geostatistics to generate a series of simulations of the porosity of each geologic unit. However, this approach would be problematic because there are insufficient porosity data for inference of variogram models, so the variogram models would need to be developed from other data that are available for a large number of samples, e.g., grain size.

4.5 Uncertainty in Geostatistical Modeling

There are two major elements of uncertainty in the geostatistical modeling that have not been quantified. One is the impact that modifications in the variogram model might have on simulated concentration values, and thereby on the metrics that were developed for history matching. The fitting of variogram models to experimental variogram values is not a well-constrained process, and there is variation possible in the range, nugget, and other parameters selected in fitting the model, especially in cases where the data are few and highly clustered or spatially noisy (i.e., the concentration does not appear to vary smoothly in space). To determine the potential impact of uncertainty in variogram modeling, it would be possible to do sensitivity studies, vary model parameters and then generate alternative sets of stochastic simulations of the concentration that could be used to calculate alternative sets of metrics for a particular plume.

Also, as discussed in Section 3.5, metrics calculated from the geostatistical simulations, including the total activity in a plume and the area above the DWS, may underestimate the true values of metrics in areas with sparse data. In the current study, this situation appears to occur in the larger plumes associated with 200 East Area that have undergone rapid transport due to the presence of permeable Hanford formation gravels at the water table. In those areas, the spacing between wells is often beyond the range of the variogram model, and there are only a few high concentration data points within the plume that tend to be overshadowed by a larger number of low values located beyond the edge of the plume. Thus, high concentrations tend to be simulated within limited areas near high concentration data points within the plume, and the plume is not as well connected as it might be in a hand-drawn contour map.

Several avenues could be investigated to deal with this situation. One would be to split the plume within sub-area 1 of Grid 3 into near-field and far-field zones and model the experimental variograms

separately. As mentioned in Section 3.2, there may be differences between the long- and short-range variogram structures because many local recharge areas associated with discrete waste facilities in the near-field areas create complex local groundwater flow directions that affect the short-range variogram structure, whereas farther away from the source, the contaminant distribution and variogram structure associated with it are affected only by the regional groundwater flow. This suggests that there might be longer variogram ranges in far-field areas of the plume, though it remains to be seen if there is sufficient data to calculate reliable variograms in those areas.

An additional complexity is that the direction of maximum continuity varies in the far-field flow system. For example in Figure 3.15, the direction of maximum continuity of tritium concentration data is roughly northwest-southeast between 200 East Area and the Central Landfill. However, the plume bifurcates east of that area, apparently due to the distribution of relatively low permeability sediment of the Cold Creek unit and Ringold Formation in that area. A segment of the plume continues to the southeast, past the 400 Area toward the Columbia River, while a sizeable portion of the contamination has moved toward the northeast. Thus, the maximum continuity of the concentration data changes in that area from northwest-southeast to northeast-southwest. Because of the variability in anisotropy direction, it was necessary to model the variogram with an isotropic model. It might be possible to achieve greater continuity of the contaminant plumes in areas of sparse data if variations in the anisotropy field could be captured. It might be possible to do this by using the groundwater velocity field in Grid 3 to provide an estimate of local variations in the directions of maximum continuity. This would require modification of the sequential Gaussian simulation code used to simulate concentration data.

There is a simpler approach that would allow direct comparison of the metrics generated from geostatistical simulations of concentration data and SAC model runs. This would involve sampling the concentration output from the SAC model at locations, and over the same depth intervals, where historical concentration measurements were made by the Groundwater Performance Assessment Project. The data sampled from SAC model runs would then be analyzed geostatistically, using methods developed in this report, and the same metrics would be calculated from geostatistical simulations of concentration. Both sets of geostatistical simulations would be performed using the same set of sparse locations, so differences due to the sparse distribution of data would be eliminated.

5.0 Summary and Recommendations

The approach taken in this study has developed a set of metrics that quantify the spatial distribution of four radionuclide contaminants for two points in time FY 2001 and FY 1992, based on historical ground-water concentration measurements. Approximately 24 separate geostatistical studies were completed for that effort, with metrics developed for numerous individual plume areas. That information can be used to evaluate the ability of the SAC Rev. 1 model to produce simulated concentration histories over time that match historical data. In addition, this study provides measures of the uncertainty in each of those metrics that can be used to determine if predictions from the SAC model fall within the uncertainty bands expected due to spatial uncertainty in historical contaminant concentration data. The approach developed for this study appears to represent a significant improvement over the approach used for history matching evaluation of SAC Rev. 0.

Several possible improvements or extensions of the approach appear to be worth consideration and are recommended for future study. These include:

- Extend this approach to other contaminants. This is currently underway, with extension of the approach to several chemical contaminants for the same time periods. The contaminants that will be completed in FY 2004 are chromium, nitrate, and carbon tetrachloride.
- Generate results for additional time points beyond the two points in time considered in the present study. History matching data should be generated for earlier points in time, although the areas covered might need to be restricted due to the sparse distribution of data for earlier time periods (see Figure 2.1).
- Examine the effect of vertical contaminant distribution assumptions on uncertainty bounds for history matching data. As mentioned in Section 4.2, a characterization of systems study will be conducted in FY 2004 to examine the vertical distribution of contaminants. The results of that study should be used to guide a sensitivity or uncertainty analysis of the effect on uncertainty bounds of history matching data related to uncertainty in plume thickness and the vertical distribution of contaminants within the plume. For example, one could examine the difference in uncertainty bounds caused by using an assumption of constant concentration with depth versus models that assume the highest concentration occurs at the water table and then use simple mathematical models to decrease the concentration with increasing depth in the aquifer.
- Perform an uncertainty analysis to examine the effect on uncertainty bounds for various metrics that might arise from uncertainty in the geologic structure and porosity distribution. This should be done by using the results of work being performed in FY 2004 for the sitewide groundwater modeling task to develop stochastic alternative conceptual models of the geologic structure. In addition, it might be useful to examine how sensitive the metrics are to the assumption that the mud units do not store appreciable quantities of contaminants that will later become available to the aquifer again.
- Examine the sensitivity of history matching metrics to variation in the parameters of the variogram models fit to experimental variograms. This might include examining smaller grid areas more

representative of individual plumes, especially in the large plume associated with 200 East Area to examine the relationship between near source and far-field variograms.

• Produce a set of metrics based on the SAC model runs that accounts for the sparseness of concentration data available for geostatistical modeling. That set of metrics is more likely to match the metrics presented in this study. The suggested approach includes sampling the concentration fields from the SAC model runs at historical well locations and over the screened intervals that were employed in sampling groundwater. Geostatistical analysis of the sampled model runs would then be used to generate a set of metrics using the same methods described in this report. The metrics calculated from historical groundwater data and sampled SAC model runs would then be compared to evaluate the ability of the SAC model to reproduce historical groundwater concentration data.

6.0 References

Bryce RW, CT Kincaid, PW Eslinger, and LF Morasch. 2002. An Initial Assessment of Hanford Impact Performed with the System Assessment Capability. PNNL-14027, Pacific Northwest National Laboratory, Richland, Washington.

Davis, JC. 1986. Statistics and Data Analysis in Geology. New York, John Wiley & Sons, Inc.

Deutsch CV and AG Journel. 1998. GSLIB: Geostatistical Software Library and User's Guide. New York, Oxford University Press.

DOE Order 435.1. 1999. *Radioactive Waste Management*. U.S. Department of Energy, Washington, D.C. Available on the Internet at http://www.hanford.gov/wastemgt/doe/psg/pdf/doeo435.1.pdf

DOE. 2003. *Groundwater Sampling and Analysis Plan for the 200-BP-5 Operable Unit*. DOE/RL-2001-49, U.S. Department of Energy, Richland Operations Office, Richland, Washington.

Eddy PA, DA Myers, and JR Raymond. 1978. Vertical Contamination in the Unconfined Groundwater at the Hanford Site, Washington. PNL-2724, Pacific Northwest Laboratory, Richland, Washington.

Freeman EJ, R Khaleel, and PR Heller. September 2002. *A Catalog of Vadose Zone Hydraulic Properties for the Hanford Site*. PNNL-13672, Rev. 1, Pacific Northwest National Laboratory, Richland, Washington.

Gomez-Hernandez JJ and AG Journel. 1993. "Joint Sequential Simulation of MultiGaussian Fields." In *Geostatistics Troia* '92, A. Soares (ed.). Dordrecht, Kluwer Academic Publishers, 1:85-94.

Goovaerts P. 1997. *Geostatistics for Natural Resources Evaluation*. New York, Oxford University Press.

Hartman MJ (ed.). 2000. *Hanford Site Groundwater Monitoring: Setting, Sources, and Methods*. PNNL-13080, Pacific Northwest National Laboratory, Richland, Washington.

Hartman MJ, LF Morasch, and WD Webber (eds.). 2002. *Hanford Site Groundwater Monitoring for Fiscal Year 2001*. PNNL-13788, Pacific Northwest National Laboratory, Richland, Washington.

Hartman MJ, LF Morasch, and WD Webber (eds.). 2004. *Hanford Site Groundwater Monitoring for Fiscal Year 2003*. PNNL-14548, Pacific Northwest National Laboratory, Richland, Washington.

Isaaks EH and RM Srivastava. 1989. An Introduction to Applied Geostatistics. New York, Oxford University Press.

Johnson VG and CJ Chou. 2000. RCRA Groundwater Quality Assessment Report for Waste Management Area S-SX (November 1997 through April 2000). PNNL-13441, Pacific Northwest National Laboratory, Richland, Washington.

Journel AG. 1987. *Geostatistics for the Environmental Sciences*. CR 811893, U.S. Environmental Protection Agency, Environmental Monitoring Systems Laboratory, Las Vegas, Nevada.

Journel AG. 1989. Fundamentals of Geostatistics in Five Lessons. Volume 8, Short Courses in Geology, American Geophysical Union, Washington, D.C.

Journel AG and M Rossi. 1989. "When do we need a trend model in kriging?" *Mathematical Geology* 21,715-739.

Khaleel R and EJ Freeman. 1995. Variability and Scaling of Hydraulic Properties for 200 Area Soils, Hanford Site. WHC-EP-0883, Westinghouse Hanford Company, Richland, Washington.

Kincaid CT, RW Bryce, and JW Buck. 2004. *Technical Scope and Approach for the 2004 Composite Analysis of Low Level Waste Disposal at the Hanford Site*. PNNL-14372 Draft, Pacific Northwest National Laboratory, Richland, Washington.

Rajaram H and LW Gelhar. 1991. Three-Dimensional Spatial Moments Analysis of the Borden Tracer Test. Water Resources Research, 27(6), 1239-1251.

Thorne PD and DR Newcomer. 2002. Prototype Database and User's Guide of Saturated Zone Hydraulic Properties for the Hanford Site. PNNL-14058, Pacific Northwest National Laboratory, Richland, Washington.

Vermeul VR, MP Bergeron, CR Cole, CJ Murray, WE Nichols, TD Scheibe, PD Thorne, SR Waichler, and Y Xie. 2003. *Transient Inverse Calibration of the Site-Wide Groundwater Flow Model (ACM-2):* FY03 Progress Report. PNNL-14398, Pacific Northwest National Laboratory, Richland, Washington.

Williams BA, BN Bjornstad, R Schalla, and WD Webber. 2002. Revised Hydrogeology for the Suprabasalt Aquifer System, 200-West Area and Vicinity, Hanford Site, Washington. PNNL-13858, Pacific Northwest National Laboratory, Richland, Washington.

Xie Y, CJ Murray, GV Last, and R Mackley. 2003. *Mineralogical and Bulk-Rock Geochemical Signatures of Ringold and Hanford Formation Sediments*. PNNL-14202, Pacific Northwest National Laboratory, Richland, Washington.

Appendix A

Sub-Area Boundary Coordinates for FY 2001 Tritium

Appendix A

Sub-Area Boundary Coordinates for FY 2001 Tritium

Table A.1. Coordinates for Sub-Area Boundaries for Grid 1 (200 West Area) of FY 2001 Tritium

Sub-Area 1		Sub-A	Area 2
Easting (m)	Northing (m)	Easting (m)	Northing (m)
565400	131400	565400	139200
565400	134250	569868	139200
570515	138320	570515	138320
571060	137034	565400	134250
571364	136328	565400	139200
572138	135554		
572405	134779		
572700	134629		
572700	131400		
565400	131400		

Table A.2. Coordinates for Sub-Area Boundary for Grid 2 (100 Areas) of FY 2001 Tritium

Easting (m)	Northing (m)	Easting (m)	Northing (m)
563900	143800	581522	145250
563900	145566	581309	145590
564206	145277	581053	145975
564778	145277	580882	146188
565610	145502	580455	146531
566373	145754	579944	146444
566915	145882	579390	146318
567588	146172	578834	146360
567905	146522	578407	146444
568736	147033	578067	146871
569056	147447	577766	147469
569597	147959	577682	147893
570361	148692	577766	148408
570967	149392	577980	148789
572118	150987	578193	149304
572754	151785	578193	149815
573070	152199	578193	150410
573965	152744	577938	151051
573996	153030	577511	151436
574315	153828	577171	151775
574379	154144	576573	151863
574635	154500	576061	151733
575910	154500	575508	151436
577761	153410	575123	151093
578239	152710	574441	150326
579740	151371	573971	149728
579962	150987	573544	149216
579962	150573	573033	148789
579706	149806	572606	148236
579582	149614	572179	147809
579706	149200	571839	147382
580124	148787	571454	146871
580985	148211	571027	146486
581463	147764	570474	145891
582227	147350	569876	145506
581941	146902	569109	145250
582516	145724	568426	145208
582897	145118	567702	145208
583216	144129	567061	145036
583250	143800	566508	144994
582450	143800	566123	144823
582205	144140	565951	144182
581992	144441	565600	143800
581736	144910	563900	143800

Table A.3. Coordinates for Sub-Area Boundaries for Grid 3 (200 East Area) of FY 2001 Tritium

Sub-A	Sub-Area I		Area 2
Easting (m)	Northing (m)	Easting (m)	Northing (m)
573050	135650	573050	135650
575750	136950	575750	136950
576319	137080	574816	137442
576946	136478	574009	137599
577308	135180	573749	138015
579183	135415	573568	137809
579805	135567	573230	137858
580221	136037	573230	139004
580246	138196	573827	139939
582650	138900	572657	141966
582909	138876	572501	142068
583780	138441	571487	142019
584838	137633	571409	142279
585773	137011	571722	142460
587393	136135	573593	142538
586272	137197	574557	142563
583966	138876	576868	142538
587109	138925	577416	142093
589685	137285	577910	142122
590620	136169	573600	146150
591192	134999	567400	146150
593273	133570	567400	143800
594184	131797	568291	142460
594497	130319	569250	142044
594521	128733	570263	140693
594732	127822	570498	139782
594913	126990	570239	139758
594575	124704	573050	135650
594521	123950		
594521	121947		
594472	118956		
594262	117605		
594340	116694		
594810	114643		
582500	122750		
573050	135650		

Appendix B

Figures and Data Tables for FY 1992 Tritium

Appendix B

Figures and Data Tables for FY 1992 Tritium

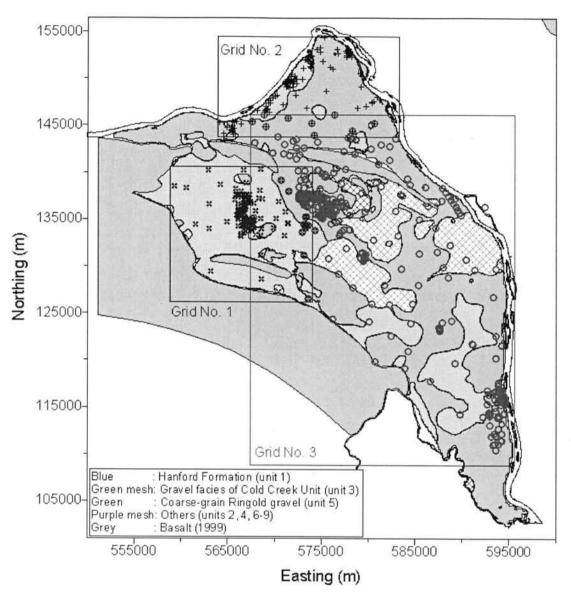


Figure B.1. Subsets of FY 1992 Tritium Data and Subcrop Formation Units at the FY 1992 Water Table

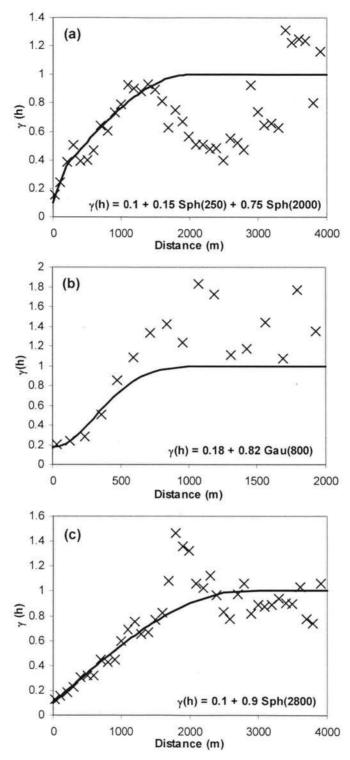


Figure B.2. Variograms and Models of Normal Scores of FY 1992 Tritium Data in Local Grid 1 (a), Grid 2 (b), and Grid 3 (c). Experimental variogram values designated by X, with the models fit to the data denoted by solid black lines.

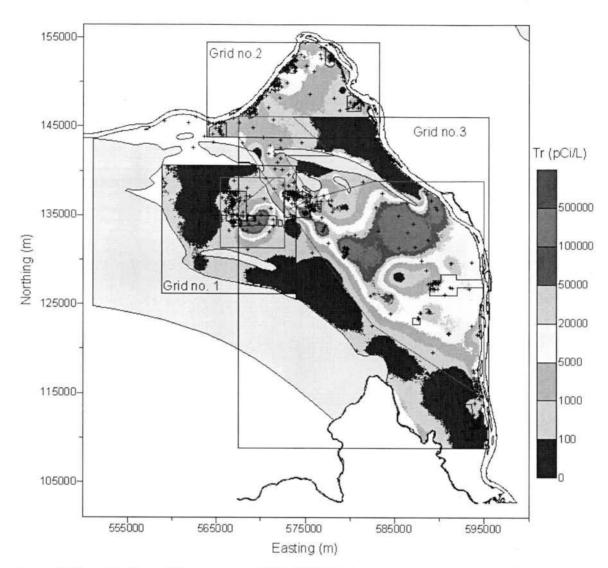


Figure B.3. Median of Simulations of FY 1992 Tritium Concentrations for Grids 1, 2, and 3

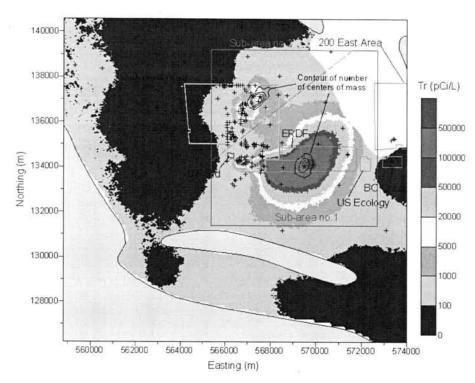


Figure B.4. Median of Simulated FY 1992 Tritium Concentrations in Grid 1 (200 West Area).

Contours of the number of times that the center of mass within the sub-areas occurred within cells of an upscaled grid are shown with the average centers of mass shown by blue stars in each sub-area.

Table B.1. Coordinates for Sub-Area Boundaries for Grid 1 (200 West Area) of FY 1992 Tritium

Sub-Area 1		Sub-Area 2	
Easting (m)	Northing (m)	Easting (m)	Northing (m)
565400	131400	565400	139200
565400	134250	569786	139200
570473	138274	570473	138274
571023	136892	565400	134250
571274	136289	565400	139200
571940	135549		
572405	134779		
572700	134629		
572700	131400		
565400	131400		

Table B.2. Statistics of Centers of Mass of Individual Simulations of FY 1992 Tritium Calculated for a Depth of 5 m for Each Sub-Area of Grid 1 (200 West Area)

	Sub-A	Area I	Sub-Area 2	
Coordinate (m)	Easting	Northing	Easting	Northing
Mean	569460.4	134018.9	567523.2	137113.7
Standard Error	12.5	15.4	15.3	14.3
Median	569466.3	134011.0	567458.0	137061.0
Standard Deviation	279.4	344.0	342.1	318.8
Kurtosis	1.09	0.03	3.37	0.89
Skewness	-0.32	0.02	1.42	0.88
Range	2069.4	1905.6	2403.6	1844.6
Minimum	568277.0	133041.8	566760.1	136499.3
Maximum	570346.3	134947.3	569163.7	138343.9
Count	500	500	500	500
97.5 th Percentile	570007.3	134746.7	568485.9	137876.5
2.5 th Percentile	568913.0	133317.2	567007.1	136620.6
Confidence Level of Mean (95.0%)	24.5	30.2	30.1	28.0

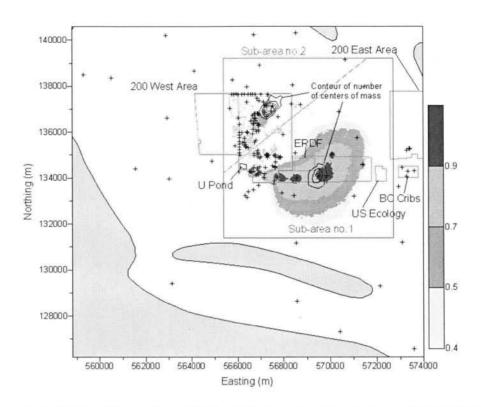
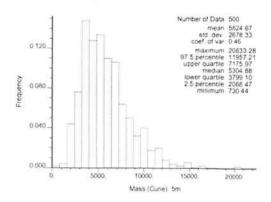
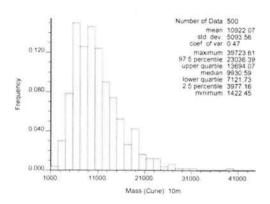


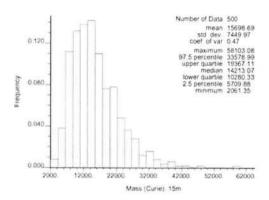
Figure B.5. Probability of Exceeding 20,000 pCi/L Based on Simulations of FY 1992 Tritium in Grid 1 (200 West Area)

Table B.3. Area Exceeding 20,000 pCi/L for FY 1992 Tritium for Each Simulation within Two Sub-Areas of Grid 1 (200 West Area)

Area (km²)	Sub-Area 1	Sub-Area 2	Grid 1
Mean	13.16	1.83	20.13
Standard Error	0.10	0.02	0.17
Median	12.99	1.76	19.85
Standard Deviation	2.25	0.50	3.76
Kurtosis	0.02	3.21	0.30
Skewness	0.17	1.30	0.46
Range	13.86	3.43	22.48
Minimum	6.75	0.82	11.40
Maximum	20.61	4.25	33.88
Count	500	500	500
97.5 th Percentile	17.76	3.13	27.98
2.5 th Percentile	9.01	1.07	13.62
Confidence Level of Mean (95.0%)	0.20	0.04	0.33







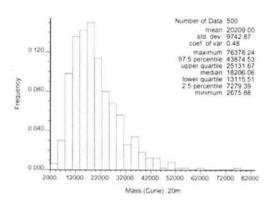
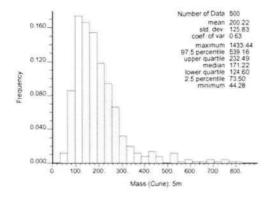
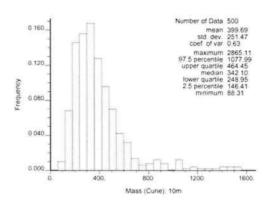


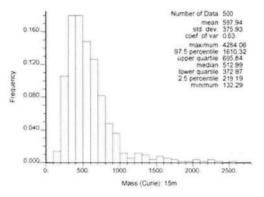
Figure B.6. Histograms of Total Activity in Simulations of FY 1992 Tritium within Sub-Area 1 of Grid 1 (200 West Area), Four Thickness Assumptions

Table B.4. Statistics of Total Activity of Simulations of FY 1992 Tritium within Sub-Area 1 of Grid 1 (200 West Area), Four Thickness Assumptions

Mass (Ci) in Depth	5 m	10 m	15 m	20 m
Mean	5,824.67	10,922.07	15,698.69	20,208.99
Standard Error	119.90	228.02	333.51	436.15
Median	5,304.89	9,930.60	14,213.08	18,206.07
Standard Deviation	2,681.01	5,098.66	7,457.43	9,752.63
Kurtosis	2.40	2.75	2.95	3.13
Skewness	1.17	1.26	1.31	1.36
Range	20,102.83	38,301.17	56,041.73	73,702.36
Minimum	730.44	1,422.45	2,061.35	2,675.88
Maximum	20,833.28	39,723.61	58,103.08	76,378.24
Count	500	500	500	500
97.5 th Percentile	11,956.96	23,036.35	33,578.76	43,873.50
2.5 th Percentile	2,068.47	3,977.16	5,709.88	7,279.39
Confidence Level of Mean (95.0%)	235.57	448.00	655.25	856.92







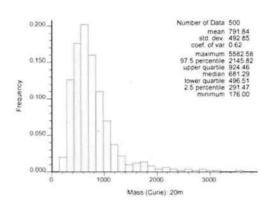


Figure B.7. Histograms of Mass of Simulations of FY 1992 Tritium within Sub-Area 2 of Grid 1 (200 West Area), Four Depth Assumptions

Table B.5. Mass of Simulations of FY 1992 Tritium within Sub-Area 2 of Grid 1 (200 West Area), Four Depth Assumptions

Mass (Ci) in Depth	5 m	10 m	15 m	20 m
Mean	200.22	399.69	597.94	791.84
Standard Error	5.63	11.26	16.83	22.06
Median	171.22	342.11	512.99	681.29
Standard Deviation	125.96	251.72	376.31	493.34
Kurtosis	21.73	21.75	21.77	21.22
Skewness	3.44	3.44	3.44	3.40
Range	1,389.16	2,776.79	4,151.77	5,406.58
Minimum	44.28	88.31	132.29	176.00
Maximum	1,433.44	2,865.11	4,284.06	5,582.58
Count	500	500	500	500
97.5 th Percentile	539.10	1,077.87	1,610.13	2,145.59
2.5 th Percentile	73.50	146.41	219.19	291.47
Confidence Level of Mean (95.0%)	11.07	22.12	33.06	43.35

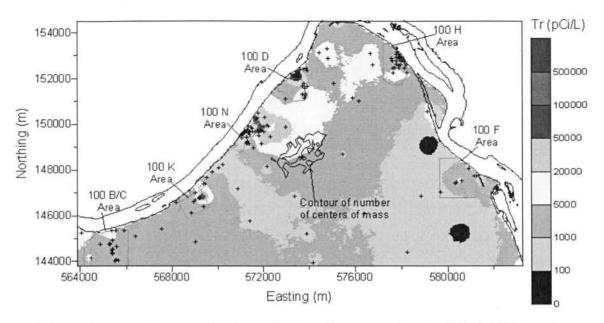


Figure B.8. Median of Simulated FY 1992 Tritium Concentrations in Grid 2 (100 Areas).

Contours of the number of times that the center of mass occurred within cells of an upscaled grid are shown with the average center of mass shown by a blue star.

Table B.6. Coordinates for Sub-Area Boundary for Grid 2 (100 Areas) of FY 1992 Tritium

Easting (m)	Northing (m)	Easting (m)	Northing (m)
563900	143800	574635	154500
563900	145566	575910	154500
564206	145277	577761	153410
564778	145277	578239	152710
565610	145502	579740	151371
566373	145754	579962	150987
566915	145882	579962	150573
567588	146172	579706	149806
567905	146522	579582	149614
568736	147033	579706	149200
569056	147447	580124	148787
569597	147959	580985	148211
570361	148692	581463	147764
570967	149392	582227	147350
572118	150987	581941	146902
572754	151785	582516	145724
573070	152199	582897	145118
573965	152744	583216	144129
573996	153030	583250	143800
574315	153828	563900	143800
574379	154144		

Table B.7. Statistics of the Area Exceeding 20,000 pCi/L and Locations of Centers of Mass for Simulations of FY 1992 Tritium within Grid 2 (100 Areas)

	2	Center of	Mass (m)	
	Area (km²)	Easting	Northing	
Mean	15.05	573710.1	148368.1	
Standard Error	0.11	35.7	29.2	
Median	14.69	573716.3	148370.0	
Standard Deviation	2.86	944.9	773.7	
Kurtosis	-0.24	0.90	-0.33	
Skewness	0.35	0.00	-0.06	
Range	16.38	7716.2	4549.5	
Minimum	8.18	570248.0	145859.0	
Maximum	24.56	577964.2	150408.5	
Count	700	700	700	
97.5 th Percentile	21.20	575466.8	149789.9	
2.5 th Percentile	10.22	571800.9	146891.0	
Confidence Level (95.0%)	0.21	70.1	57.4	

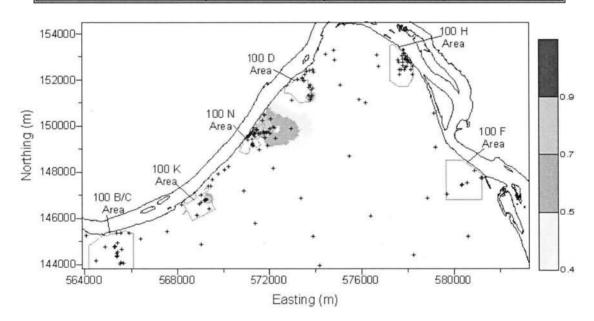


Figure B.9. Probability of Exceeding 20,000 pCi/L Based on Simulations of FY 1992 Tritium in Grid 2 (100 Areas)

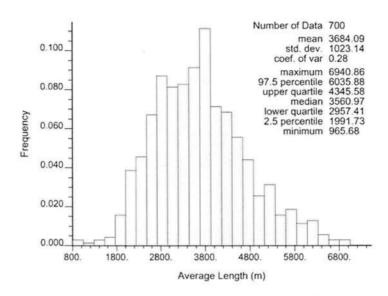
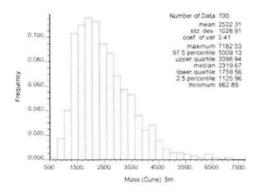
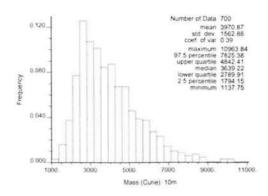
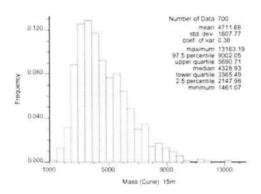


Figure B.10. Histogram of the Average Length of Columbia River Shoreline Exceeding 20,000 pCi/L for FY 1992 Tritium in Grid 2 (100 Areas)










Figure B.11. Histograms of Total Activity in Simulations of FY 1992 Tritium within Grid 2 (100 Areas), Four Thickness Assumptions

Table B.8. Statistics of Total Activity of Simulations of FY 1992 Tritium within Grid 2 (100 Areas), Four Thickness Assumptions

Mass (Ci) in Depth	5 m	10 m	15 m	20 m
Mean	2,522.31	3,970.87	4,711.68	5,228.55
Standard Error	38.92	59.11	68.38	75.19
Median	2,319.67	3,639.23	4,328.94	4,846.75
Standard Deviation	1,029.65	1,564.00	1,809.06	1,989.31
Kurtosis	1.47	1.29	1.09	1.02
Skewness	1.08	1.04	0.98	0.96
Range	6,519.65	9,826.09	11,702.11	13,065.74
Minimum	662.89	1,137.75	1,461.07	1,695.97
Maximum	7,182.53	10,963.84	13,163.19	14,761.72
Count	700	700	700	700
97.5 th Percentile	5,008.89	7,825.31	9,001.98	10,055.47
2.5 th Percentile	1,125.96	1,794.15	2,147.98	2,394.77
Confidence Level of Mean (95.0%)	76.41	116.06	134.25	147.62

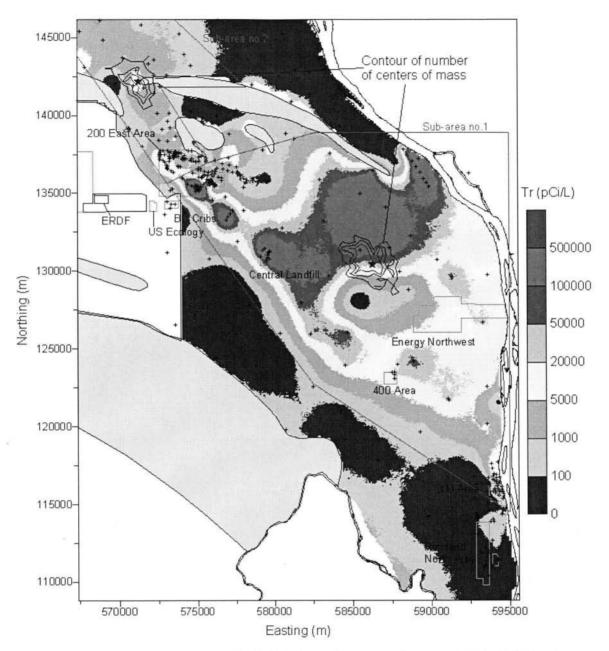


Figure B.12. Median of Simulated FY 1992 Tritium Concentrations in Grid 3 (200 East Area Plumes). Contours of the number of times that the center of mass within the subareas occurred within cells of an upscaled grid are shown with the average centers of mass shown by blue stars in each sub-area.

Table B.9. Coordinates for Sub-Area Boundaries for Grid 3 (200 East Area) of FY 1992 Tritium

Sub-A	Area 1	Sub-A	Area 2
Easting (m)	Northing (m)	Easting (m)	Northing (m)
573050	135650	575750	136950
575750	136950	575453	137398
579634	138020	574753	137760
579609	137657	574263	137760
579790	137403	573593	139361
580020	137657	573671	139670
580074	138044	573852	139905
580045	138152	573827	139939
582650	138900	572657	141966
582909	138876	572501	142068
583780	138441	571487	142019
584838	137633	571409	142279
585773	137011	571722	142460
587393	136135	573593	142538
586272	137197	574557	142563
583966	138876	576868	142538
587109	138925	577416	142093
589685	137285	577910	142122
590620	136169	573600	146150
591192	134999	567400	146150
593273	133570	567400	143800
594184	131797	568320	142485
594497	130319	569201	142122
594521	128733	569769	141530
594732	127822	570156	140913
594913	126990	570283	140600
594575	124704	570259	140032
594521	123950	570102	139929
594521	121947	573050	135650
594472	118956	575750	136950
594262	117605		
594340	116694		
594810	114643		
582500	122750		
573050	135650		

Table B.10. Statistics of Locations of Center of Mass for Simulations of FY 1992 Tritium
Calculated for a Depth of 5 m for Each Sub-Area of Grid 3 (200 East Area Plumes)

	Sub-A	Area I	Sub-A	Area 2
Coordinate (m)	Easting	Northing	Easting	Northing
Mean	586175.0	130186.6	571322.4	142135.7
Standard Error	49.6	49.2	36.0	42.3
Median	586114.3	130303.5	571393.6	142152.6
Standard Deviation	1052.9	1043.0	763.5	896.7
Kurtosis	-0.31	0.21	0.40	-0.16
Skewness	0.33	-0.50	-0.04	-0.17
Range	5620.3	6467.9	4578.5	4990.3
Minimum	583825.0	126248.5	569135.4	139448.3
Maximum	589445.4	132716.4	573713.9	144438.6
Count	450	450	450	450
97.5 th Percentile	588325.4	131929.4	572776.1	143774.2
2.5 th Percentile	584377.4	127935.5	569776.1	140339.5
Confidence Level of Mean (95.0%)	97.5	96.6	70.7	83.1

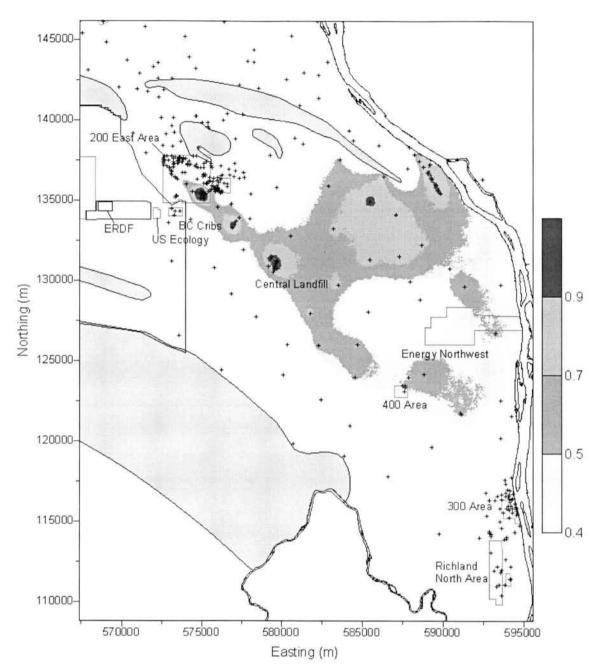


Figure B.13. Probability of Exceeding 20,000 pCi/L Based on Simulations of FY 1992 Tritium in Grid 3 (200 East Area Plumes)

Table B.11. Area Exceeding 20,000 pCi/L for FY 1992 Tritium for Each Simulation within Two Sub-Areas of Grid 3 (200 East Area Plumes)

Area (km²)	Sub-Area 1	Sub-Area 2	Grid 3
Mean	117.24	6.70	133.82
Standard Error	0.60	0.09	0.63
Median	117.23	6.44	133.57
Standard Deviation	12.76	1.85	13.40
Kurtosis	0.09	0.19	0.21
Skewness	0.20	0.49	0.20
Range	78.34	11.19	85.00
Minimum	83.01	2.66	92.84
Maximum	161.35	13.85	177.84
Count	450	450	450
97.5 th Percentile	143.65	10.80	162.17
2.5 th Percentile	94.19	3.50	108.92
Confidence Level of Mean (95.0%)	1.18	0.17	1.24

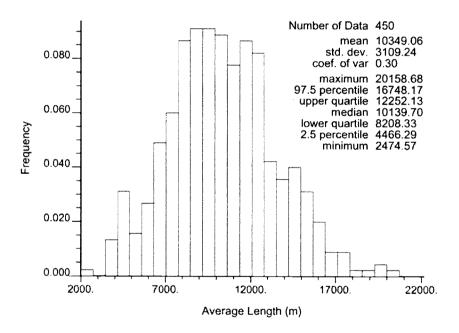
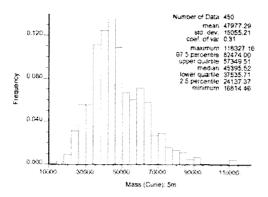
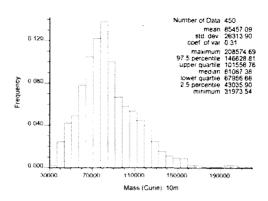
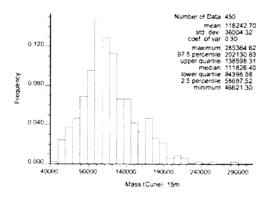


Figure B.14. Histogram of Average Length of Columbia River Shoreline Exceeding 20,000 pCi/L for FY 1992 Tritium in Grid 3







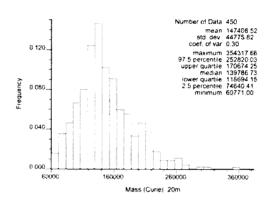
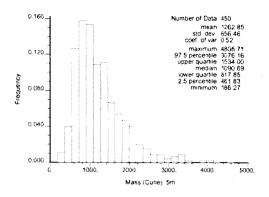
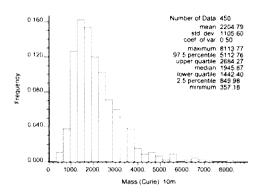


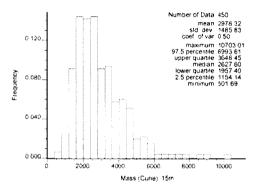
Figure B.15. Histograms of Total Activity in Simulations of FY 1992 Tritium within Sub-Area 1 of Grid 3 (200 East Area Plumes), Four Thickness Assumptions

Table B.12. Statistics of Total Activity of Simulations of FY 1992 Tritium within Sub-Area 1 of Grid 3 (200 East Area Plumes), Four Thickness Assumptions

Mass (Ci) in Depth	5 m	10 m	15 m	20 m
Mean	47,977.31	85,457.08	11,8242.70	147,408.47
Standard Error	710.50	1,241.83	1,699.15	2,113.10
Median	45,395.52	81,087.36	111,826.39	139,786.68
Standard Deviation	15,071.96	26,343.20	36,044.39	44,825.67
Kurtosis	1.42	1.33	1.24	1.18
Skewness	0.88	0.86	0.85	0.84
Range	101,512.70	176,601.14	238,743.31	293,546.67
Minimum	16,814.46	31,973.54	46,621.30	60,771.00
Maximum	118,327.16	208,574.68	285,364.61	354,317.67
Count	450	450	450	450
97.5 th Percentile	82,225.62	146,348.71	201,864.90	252,565.79
2.5 th Percentile	24,226.05	43,211.51	58,750.83	74,748.07
Confidence Level of Mean (95.0%)	1,396.32	2,440.52	3,339.28	4,152.80







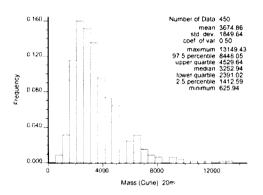


Figure B.16. Histograms of Total Activity in Simulations of FY 1992 Tritium within Sub-Area 2 of Grid 3 (200 East Area Plumes), Four Thickness Assumptions

Table B.13. Statistics of Total Activity of Simulations of FY 1992 Tritium within Sub-Area 2 of Grid 3 (200 East Area Plumes), Four Thickness Assumptions

Mass (Ci) in Depth	5 m	10 m	15 m	20 m
Mean	1,262.85	2,204.79	2,978.32	3,674.86
Standard Error	30.98	52.18	70.12	87.29
Median	1,090.69	1,945.86	2,627.59	3,252.94
Standard Deviation	657.19	1,106.83	1,487.48	1,851.70
Kurtosis	4.29	4.14	4.15	4.20
Skewness	1.69	1.63	1.63	1.64
Range	4,622.44	7,756.59	10,201.32	12,523.50
Minimum	186.27	357.18	501.69	625.94
Maximum	4,808.71	8,113.77	10,703.01	13,149.43
Count	450	450	450	450
97.5 th Percentile	3,065.12	5,067.22	6,972.57	8,292.36
2.5 th Percentile	467.39	865.78	1,169.19	1,422.89
Confidence Level of Mean (95.0%)	60.88	102.54	137.81	171.55

Appendix C

Figures and Data Tables for FY 2001 Technetium-99

Appendix C

Figures and Data Tables for FY 2001 Technetium-99

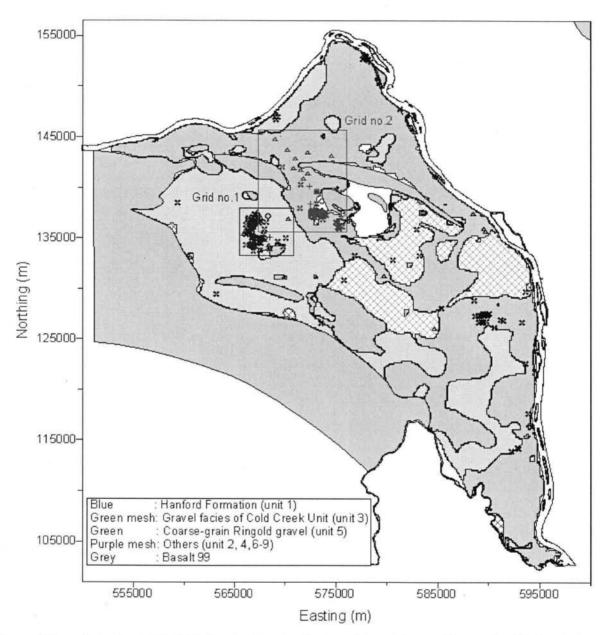


Figure C.1. Subsets of FY 2001 Technetium-99 Data and the Subcrop Formation Units at the FY 2001 Water Table

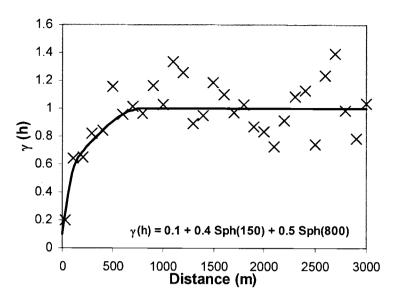


Figure C.2. Variograms and Models of Normal Scores of the FY 2001 Technetium-99 Data in Local Grid 1. Experimental variogram values designated by X, with the models fit to the data denoted by solid black lines.

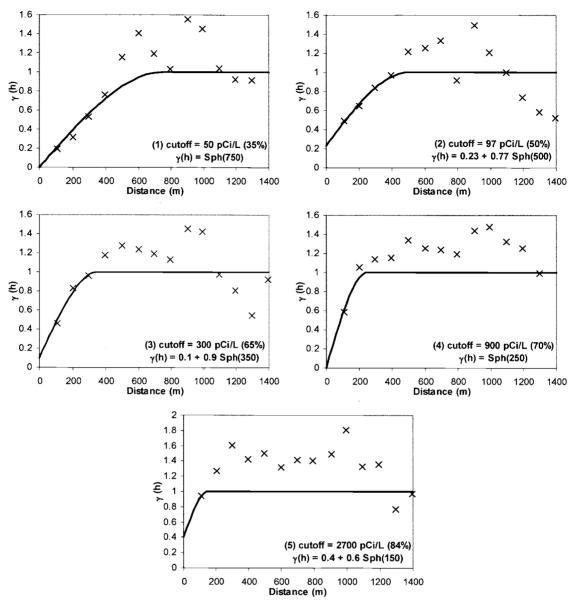


Figure C.3. Indicator Variograms and Models of the FY 2001 Technetium-99 Data in Local Grid 2. Experimental variogram values designated by X, with the models fit to the data denoted by olid black lines.

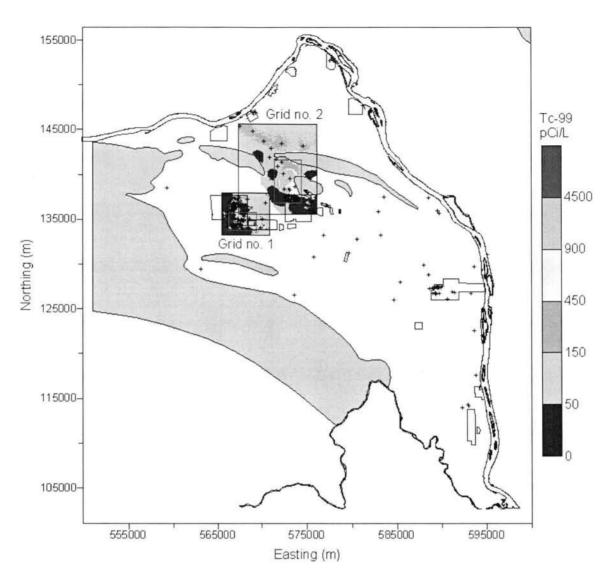


Figure C.4. Median of Simulations of FY 2001 Technetium-99 Concentrations for Grids 1 and 2




Figure C.5. Median of Simulated FY 2001 Technetium-99 Concentrations in Grid 1 (200 West Area). Contours of the number of times that the center of mass within the sub-area occurred within cells of an upscaled grid are shown with the average centers of mass shown by blue star in the sub-area.

Table C.1. Coordinates for Sub-Area Boundary for Grid 1 (200 West Area) of FY 2001 Technetium-99

Easting (m)	Northing (m)
566300	133800
569450	133800
569450	135750
566300	135750
566300	133800

Table C.2. Statistics of Centers of Mass of Individual Simulations of FY 2001 Technetium-99 Calculated for a Depth of 5 m for the Sub-Area of Grid 1 (200 West Area)

	Sub-Area		
Coordinate (m)	Easting	Northing	
Mean	567987.9	134825.7	
Standard Error	15.2	8.7	
Median	567950.0	134826.9	
Standard Deviation	263.2	151.2	
Kurtosis	-0.29	-0.14	
Skewness	0.40	-0.07	
Range	1350.0	818.5	
Minimum	567371.9	134398.8	
Maximum	568721.8	135217.3	
Count	300	300	
97.5 th Percentile	568570.4	135117.1	
2.5 th Percentile	567564.6	134515.1	
Confidence Level of Mean (95.0%)	29.9	17.2	

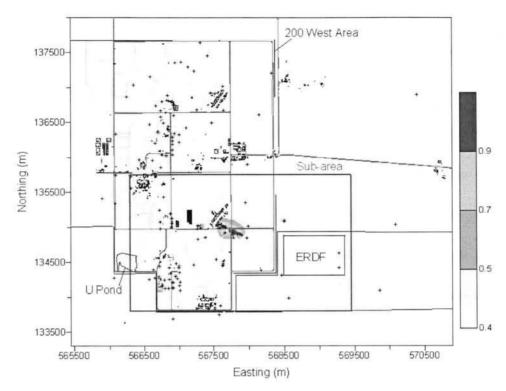


Figure C.6. Probability of Exceeding 900 pCi/L Based on Simulations of FY 2001 Technetium-99 in Grid 1 (200 West Area)

Table C.3. Area Exceeding 900 pCi/L for FY 2001 Technetium-99 for Each Simulation within Sub-Area of Grid 1 (200 West Area)

Area (km²)	Sub-Area	Grid 1
Mean	0.71	2.71
Standard Error	0.01	0.05
Median	0.67	2.55
Standard Deviation	0.20	0.79
Kurtosis	0.16	0.31
Skewness	0.69	0.74
Range	1.07	4.05
Minimum	0.33	1.16
Maximum	1.40	5.21
Count	300	300
97.5 th Percentile	1.14	4.57
2.5 th Percentile	0.41	1.44
Confidence Level of Mean (95.0%)	0.02	0.09

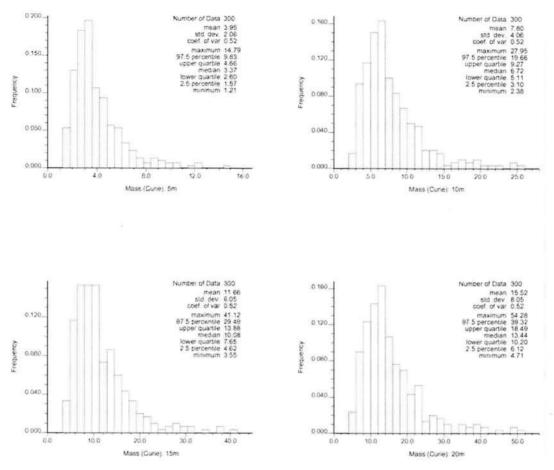


Figure C.7. Histograms of Total Activity in Simulations of FY 2001 Technetium-99 within Sub-Area of Grid 1 (200 West Area), Four Thickness Assumptions

Table C.4. Statistics of Total Activity of Simulations of FY 2001 Technetium-99 within Sub-Area of Grid 1 (200 West Area), Four Thickness Assumptions

Mass (Ci) in Depth	5 m	10 m	15 m	20 m
Mean	3.95	7.80	11.66	15.52
Standard Error	0.12	0.23	0.35	0.47
Median	3.37	6.72	10.08	13.44
Standard Deviation	2.07	4.06	6.06	8.06
Kurtosis	4.74	4.49	4.41	4.38
Skewness	1.86	1.84	1.83	1.83
Range	13.57	25.57	37.57	49.57
Minimum	1.21	2.38	3.55	4.71
Maximum	14.79	27.95	41.12	54.28
Count	300	300	300	300
97.5 th Percentile	9.83	19.66	29.49	39.32
2.5 th Percentile	1.57	3.10	4.62	6.12
Confidence Level of Mean (95.0%)	0.23	0.46	0.69	0.92

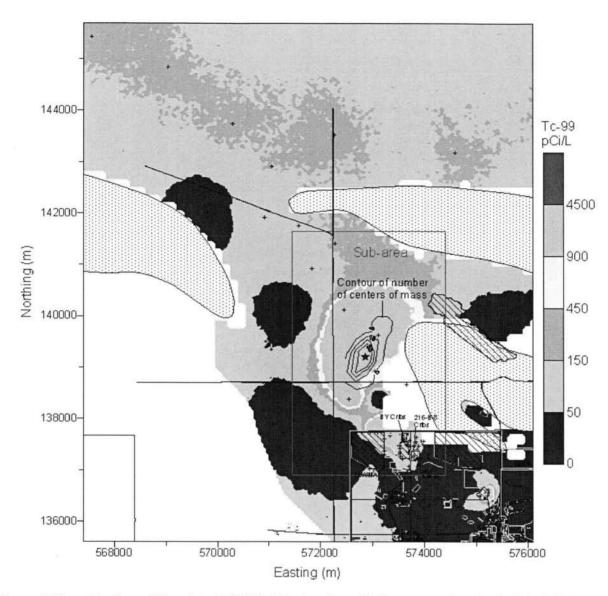


Figure C.8. Median of Simulated FY 2001 Technetium-99 Concentrations in Grid 2 (200 East Area Plume). Contours of the number of times that the center of mass within the sub-area occurred within cells of an upscaled grid are shown with the average centers of mass shown by blue star in the sub-area.

Table C.5. Coordinates for Sub-Area Boundary for Grid 2 (200 East Area) of FY 2001 Technetium-99

Easting (m)	Northing (m)
571450	141650
573143	141650
573780	141258
574149	141271
574400	141212
574400	139984
573913	139954
573706	139790
573632	139598
573617	139480
573558	139495
573499	139450
573483	139214
573364	139139
573379	139050
573217	139050
573202	138605
573350	138546
573350	138428
573215	138413
573215	137820
573676	137820
573706	137953
573795	137953
573795	137850
573928	137835
573987	137510
574400	137510
574400	136900
571450	136900
571450	141650

Table C.6. Statistics of Centers of Mass of Individual Simulations of FY 2001 Technetium-99
Calculated for a Depth of 5 m for the Sub-Area of Grid 2 (200 East Area Plume)

	Sub-Area		
Coordinate (m)	Easting	Northing	
Mean	572769.0	139527.1	
Standard Error	11.3	15.9	
Median	572756.5	139521.3	
Standard Deviation	226.9	318.7	
Kurtosis	-0.12	0.17	
Skewness	0.44	0.26	
Range	1198.3	1930.8	
Minimum	572294.6	138627.4	
Maximum	573492.9	140558.1	
Count	400	400	
97.5 th Percentile	573289.7	140200.6	
2.5 th Percentile	572373.2	138968.8	
Confidence Level of Mean (95.0%)	22.3	31.3	

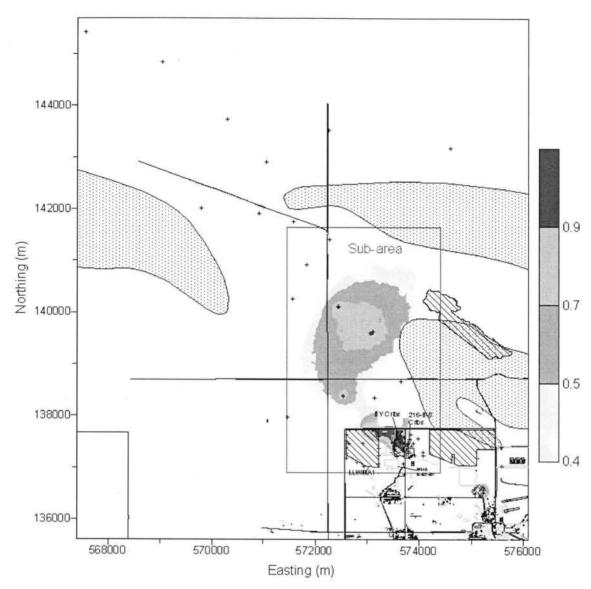
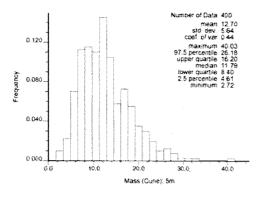
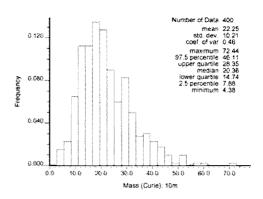


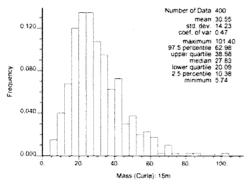
Figure C.9. Probability of Exceeding 900 pCi/L Based on Simulations of FY 2001 Technetium-99 in Grid 2 (200 East Area Plume)

Table C.7. Area Exceeding 900 pCi/L for FY 2001 Technetium-99 for Each Simulation within Sub-Area of Grid 2 (200 East Area Plume)

Area (km²)	Sub-Area	Grid 2
Mean	3.89	10.59
Standard Error	0.05	0.16
Median	3.89	10.53
Standard Deviation	1.06	3.18
Kurtosis	-0.21	0.05
Skewness	0.07	0.41
Range	5.26	18.99
Minimum	1.34	3.27
Maximum	6.60	22.25
Count	400	400
97.5 th Percentile	6.17	17.24
2.5 th Percentile	1.81	5.09
Confidence Level of Mean (95.0%)	0.10	0.31







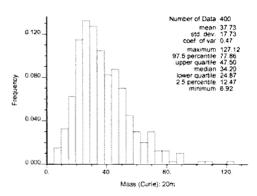


Figure C.10. Histograms of Total Activity in Simulations of FY 2001 Technetium-99 within Sub-Area of Grid 2 (200 East Area Plume), Four Thickness Assumptions

Table C.8. Statistics of Total Activity of Simulations of FY 2001 Technetium-99 within Sub-Area of Grid 2 (200 East Area Plume), Four Thickness Assumptions

Mass (Ci) in Depth	5 m	10 m	15 m	20 m
Mean	12.70	22.25	30.55	37.73
Standard Error	0.28	0.51	0.71	0.89
Median	11.79	20.36	27.82	34.20
Standard Deviation	5.65	10.22	14.25	17.75
Kurtosis	1.50	1.76	1.94	2.09
Skewness	0.99	1.06	1.10	1.13
Range	37.31	68.06	95.66	120.19
Minimum	2.72	4.38	5.74	6.92
Maximum	40.03	72.44	101.40	127.12
Count	400	400	400	400
97.5 th Percentile	26.48	46.47	63.05	78.51
2.5 th Percentile	4.60	7.87	9.90	12.41
Confidence Level of Mean (95.0%)	0.56	1.00	1.40	1.74

Appendix D

Figures and Data Tables for FY 1992 Technetium-99

Appendix D

Figures and Data Tables for FY 1992 Technetium-99

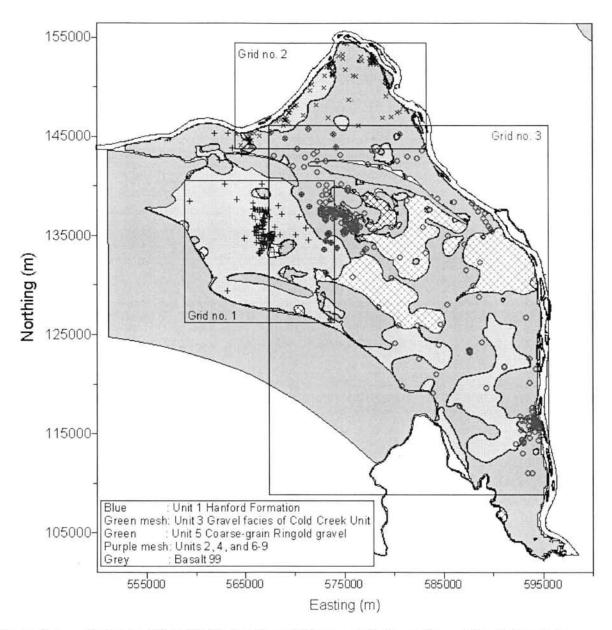


Figure D.1. Subsets of FY 1992 Technetium-99 Data and Subcrop Formation Units at the FY 1992 Water Table

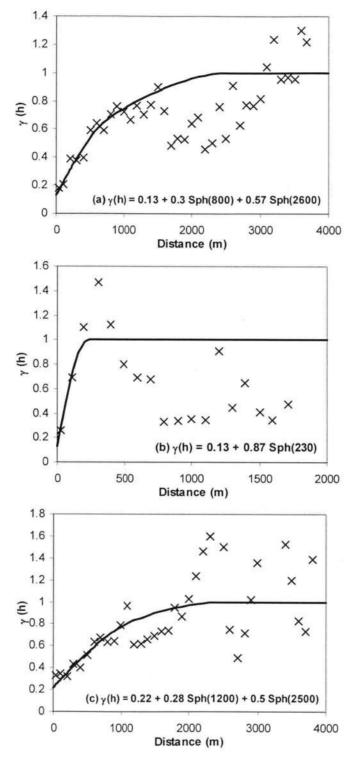


Figure D.2. Variograms and Models of Normal Scores of the FY 1992 Technetium-99 Data in Local Grid 1 (a), Grid 2 (b) and Grid 3 (c). Experimental variogram values designated by X, with the models fit to the data denoted by solid black lines.

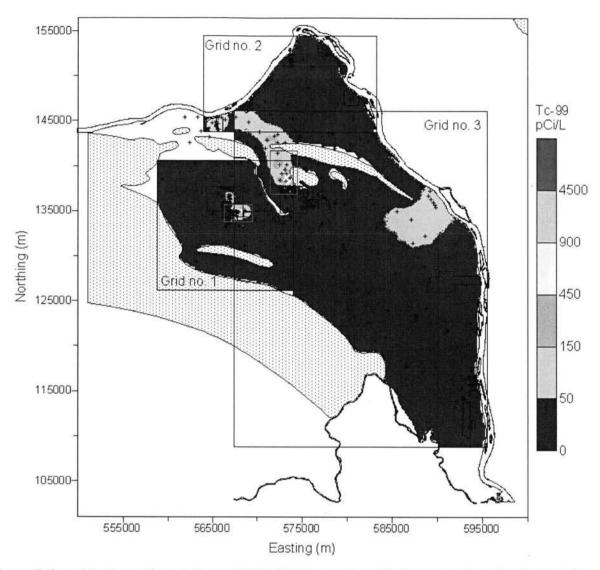


Figure D.3. Median of Simulations of FY 1992 Technetium-99 Concentrations for Grids 1, 2, and 3

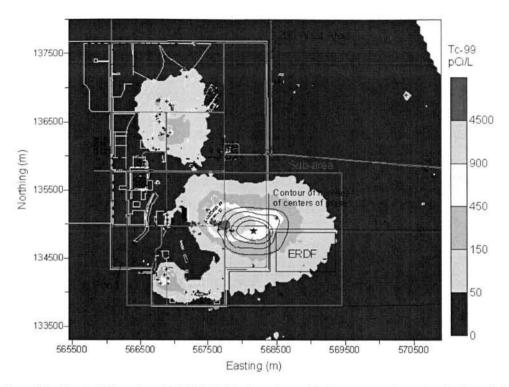


Figure D.4. Median of Simulated FY 1992 Technetium-99 Concentrations in Grid 1 (200 West Area). Contours of the number of times that the center of mass within the sub-area occurred within cells of an upscaled grid are shown with the average centers of mass shown by blue star in the sub-area.

Table D.1. Coordinates for Sub-Area Boundary for Grid 1 (200 West Area) of FY 1992
Technetium-99

Easting (m)	Northing (m)
566300	133800
569450	133800
569450	135750
566300	135750
566300	133800

Table D.2. Statistics of Centers of Mass of Individual Simulations of FY 1992 Technetium-99
Calculated for a Depth of 5 m for the Sub-Area of Grid 1 (200 West Area)

	Sub-Area		
Coordinate (m)	Easting	Northing	
Mean	568227.8	134862.4	
Standard Error	12.8	8.4	
Median	568231.1	134854.6	
Standard Deviation	270.9	179.0	
Kurtosis	-0.46	-0.49	
Skewness	-0.10	-0.08	
Range	1361.2	870.2	
Minimum	567534.6	134394.6	
Maximum	568895.8	135264.8	
Count	450	450	
97.5 th Percentile	568723.9	135191.0	
2.5 th Percentile	567689.8	134515.2	
Confidence Level of Mean (95.0%)	25.1	16.6	

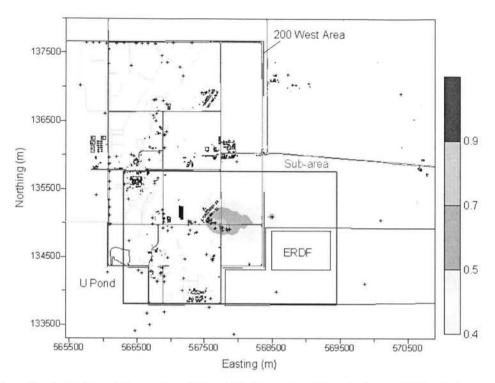
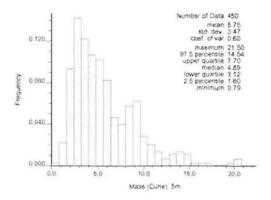
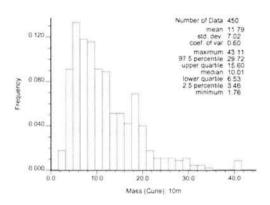


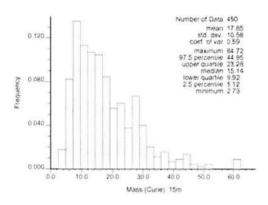
Figure D.5. Probability of Exceeding 900 pCi/L Based on Simulations of FY 1992 Technetium-99 in Grid 1 (200 West Area)

Table D.3. Area Exceeding 900 pCi/L for FY 1992 Technetium-99 for Each Simulation within Sub-Area of Grid 1 (200 West Area)

Area (km²)	Sub-Area	Grid 1
Mean	1.01	6.55
Standard Error	0.02	0.14
Median	0.95	5.89
Standard Deviation	0.39	2.92
Kurtosis	-0.25	2.02
Skewness	0.56	1.19
Range	1.86	18.28
Minimum	0.27	1.55
Maximum	2.13	19.82
Count	450	450
97.5 th Percentile	1.92	13.67
2.5 th Percentile	0.41	2.64
Confidence Level of Mean (95.0%)	0.04	0.27







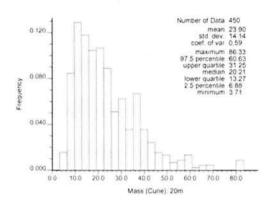


Figure D.6. Histograms of Total Activity in Simulations of FY 1992 Technetium-99 within the Sub-Area of Grid 1 (200 West Area), Four Thickness Assumptions

Table D.4. Statistics of Total Activity of Simulations of FY 1992 Technetium-99 within the Sub-Area of Grid 1 (200 West Area), Four Thickness Assumptions

Mass (Ci) in Depth	5 m	10 m	15 m	20 m
Mean	5.75	11.79	17.85	23.90
Standard Error	0.16	0.33	0.50	0.67
Median	4.89	10.01	15.14	20.21
Standard Deviation	3.48	7.03	10.59	14.16
Kurtosis	2.34	2.45	2.51	2.54
Skewness	1.36	1.37	1.38	1.39
Range	20.71	41.34	61.99	82.63
Minimum	0.79	1.76	2.74	3.71
Maximum	21.50	43.11	64.72	86.33
Count	450	450	450	450
97.5 th Percentile	14.54	29.59	44.79	60.63
2.5 th Percentile	1.62	3.50	5.12	6.92
Confidence Level of Mean (95.0%)	0.32	0.65	0.98	1.31

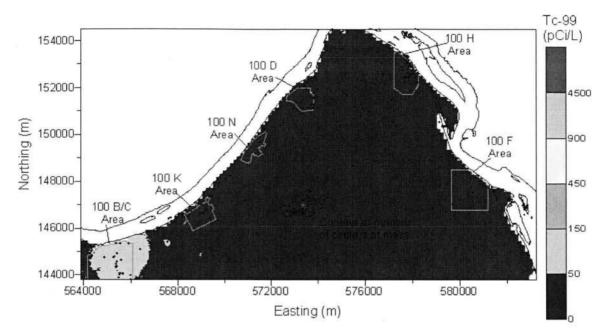


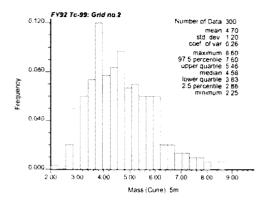
Figure D.7. Median of Simulated FY 1992 Technetium-99 Concentrations in Grid 2 (100 Areas). Contours of the number of times that the center of mass within the grid occurred within cells of an upscaled grid are shown with the average centers of mass shown by red star in the grid. The maximum technetium-99 activity in Grid 2 for FY 1992 is only 632 pCi/L. No values over the 900 pCi/L DWS were simulated in the grid, so several of the standard metrics do not apply to this grid, including the area above the drinking water standard and the length of the Columbia River shoreline above the drinking water standard.

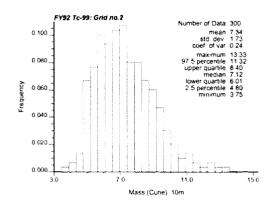
Table D.5. Coordinates for Sub-Area Boundary for Grid 2 (100 Areas) of FY 1992
Technetium-99

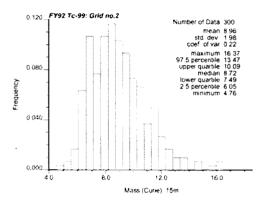
Easting (m)	Northing (m)	Easting (m)	Northing (m)
563900	143800	574635	154500
563900	145566	575910	154500
564206	145277	577761	153410
564778	145277	578239	152710
565610	145502	579740	151371
566373	145754	579962	150987
566915	145882	579962	150573
567588	146172	579706	149806
567905	146522	579582	149614
568736	147033	579706	149200
569056	147447	580124	148787
569597	147959	580985	148211
570361	148692	581463	147764
570967	149392	582227	147350
572118	150987	581941	146902
572754	151785	582516	145724
573070	152199	582897	145118
573965	152744	583216	144129
573996	153030	583250	143800
574315	153828	563900	143800
574379	154144		

Table D.6. Statistics of the Locations of Centers of Mass for Simulations of FY 1992
Technetium-99 within Grid 2 (100 Areas)

Coordinate (m)	Easting	Northing
Mean	573369.1	146967.7
Standard Error	35.4	21.3
Median	573401.6	146950.4
Standard Deviation	613.8	369.4
Kurtosis	-0.14	0.07
Skewness	-0.24	0.14
Range	3427.1	2216.2
Minimum	571431.2	145937.8
Maximum	574858.3	148154.0
Count	300	300
97.5 th Percentile	574473.9	147716.8
2.5 th Percentile	572179.8	146234.4
Confidence Level (95.0%)	69.7	42.0







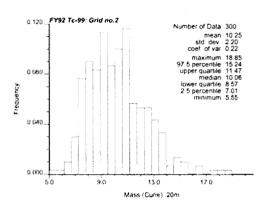


Figure D.8. Histograms of Total Activity in Simulations of FY 1992 Technetium-99 within Grid 2 (100 Areas), Four Thickness Assumptions

Table D.7. Statistics of Total Activity of Simulations of FY 1992 Technetium-99 within Grid 2 (100 Areas), Four Thickness Assumptions

Mass (Ci) in Depth	5 m	10 m	15 m	20 m
Mean	4.70	7.34	8.96	10.25
Standard Error	0.07	0.10	0.11	0.13
Median	4.58	7.12	8.72	10.06
Standard Deviation	1.21	1.73	1.98	2.21
Kurtosis	0.16	0.48	0.86	1.05
Skewness	0.64	0.72	0.79	0.81
Range	6.35	9.58	11.61	13.30
Minimum	2.25	3.75	4.76	5.55
Maximum	8.60	13.33	16.37	18.85
Count	300	300	300	300
97.5 th Percentile	7.60	11.32	13.47	15.24
2.5 th Percentile	2.86	4.80	6.05	7.01
Confidence Level of Mean (95.0%)	0.14	0.20	0.23	0.25

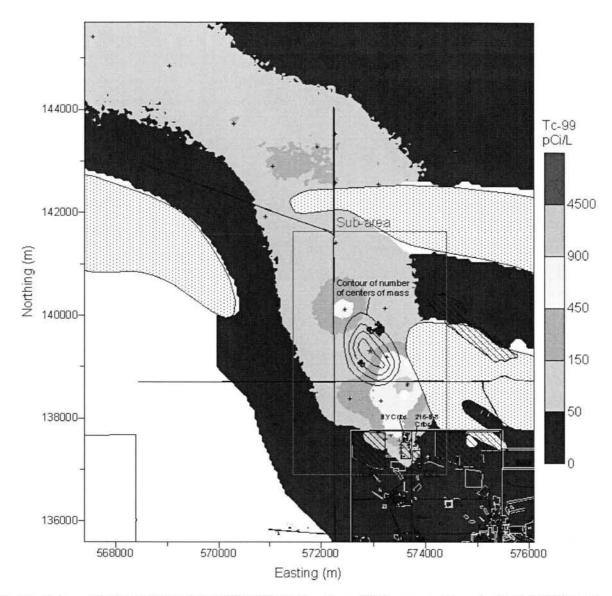


Figure D.9. Median of Simulated FY 1992 Technetium-99 Concentrations in Grid 3 (200 East Area Plume). Contours of the number of times that the center of mass within the sub-area occurred within cells of an upscaled grid are shown with the average centers of mass shown by red star in the sub-area.

Table D.8. Coordinates for Sub-Area Boundary for Grid 3 (200 East Area) of FY 1992
Technetium-99

Easting (m)	Northing (m)
571450	136900
574400	136900
574400	137731
574231	137856
573860	138723
573645	139197
573645	139612
573698	139739
573839	139834
573942	139879
574400	139864
574400	141205
574238	141212
574202	141256
574142	141256
574105	141205
573713	141205
573282	141568
573098	141650
571450	141650
571450	136900

Table D.9. Statistics of Centers of Mass of Individual Simulations of FY 1992 Technetium-99
Calculated for a Depth of 5 m for Sub-Area of Grid 3 (200 East Area Plume)

	Sub-Area		
Coordinate (m)	Easting	Northing	
Mean	572723.3	139632.1	
Standard Error	10.0	14.4	
Median	572721.9	139628.1	
Standard Deviation	243.9	351.6	
Kurtosis	0.45	-0.59	
Skewness	0.18	-0.01	
Range	1592.2	1732.8	
Minimum	572059.9	138739.3	
Maximum	573652.1	140472.1	
Count	600	600	
97.5 th Percentile	573217.1	140310.3	
2.5 th Percentile	572225.3	138948.4	
Confidence Level of Mean (95.0%)	19.6	28.2	




Figure D.10. Probability of Exceeding 900 pCi/L Based on Simulations of FY 1992 Technetium-99 in Grid 3 (200 East Area Plume)

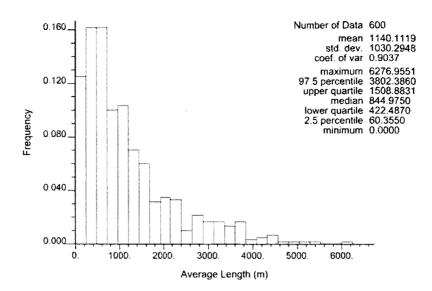
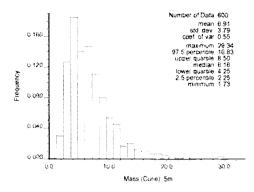
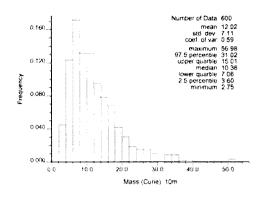


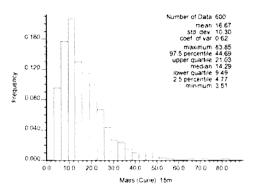
Figure D.11. Histogram of the Average Length of Columbia River Shoreline Exceeding 900 pCi/L for FY 1992 Technetium-99 in Grid 3 (200 East Area)

Table D.10. Area Exceeding 900 pCi/L for FY 1992 Technetium-99 for Each Simulation within Sub-Area of Grid 3 (200 East Area Plume)

Area (km²)	Sub-Area	Grid 3
Mean	1.32	13.30
Standard Error	0.02	0.17
Median	1.25	12.96
Standard Deviation	0.48	4.18
Kurtosis	1.50	1.04
Skewness	0.98	0.72
Range	3.30	28.18
Minimum	0.36	4.34
Maximum	3.66	32.52
Count	600	600
97.5 th Percentile	2.48	22.66
2.5 th Percentile	0.61	6.86
Confidence Level of Mean (95.0%)	0.04	0.33







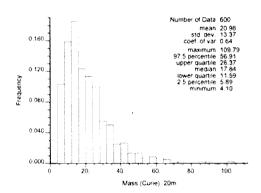


Figure D.12. Histograms of Total Activity in Simulations of FY 1992 Technetium-99 within the Sub-Area of Grid 3 (200 East Area Plume), Four Thickness Assumptions

Table D.11. Statistics of Total Activity of Simulations of FY 1992 Technetium-99 within the Sub-Area of Grid 3 (200 East Area Plume), Four Thickness Assumptions

Mass (Ci) in Depth	5 m	10 m	15 m	20 m
Mean	6.91	12.02	16.67	20.98
Standard Error	0.15	0.29	0.42	0.55
Median	6.16	10.38	14.29	17.84
Standard Deviation	3.79	7.11	10.31	13.38
Kurtosis	4.89	5.37	5.64	5.89
Skewness	1.71	1.80	1.85	1.89
Range	27.61	54.23	80.34	105.69
Minimum	1.73	2.75	3.51	4.10
Maximum	29.34	56.98	83.85	109.79
Count	600	600	600	600
97 th Percentile	17.07	32.07	45.88	57.37
2.5 th Percentile	2.24	3.58	4.76	5.86
Confidence Level of Mean (95.0%)	0.30	0.57	0.83	1.07

Appendix E

Figures and Data Tables for FY 2001 Iodine-129

Appendix E

Figures and Data Tables for FY 2001 Iodine-129

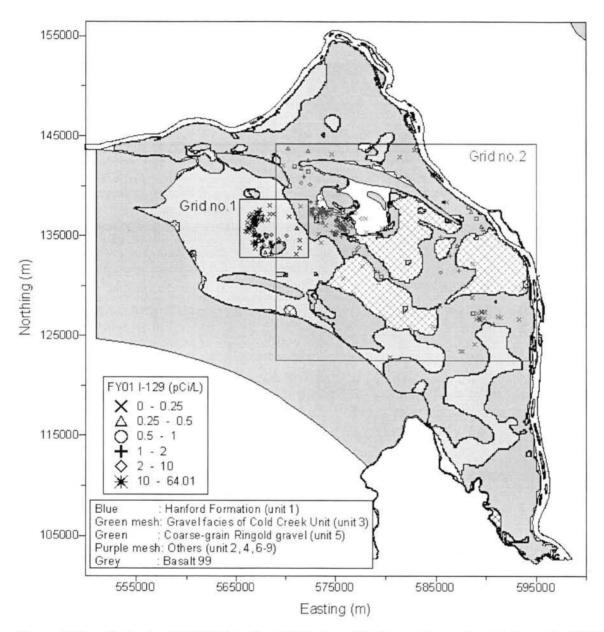


Figure E.1. Subsets of FY 2001 Iodine-129 Data and Subcrop Formation Units at the FY 2001 Water Table

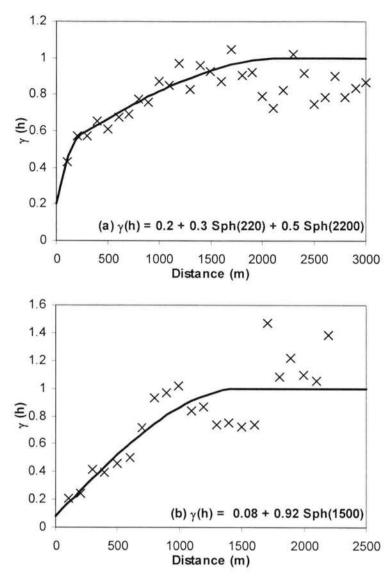


Figure E.2. Variograms and Models of Normal Scores of the FY 2001 Iodine-129 Data in Local Grid 1 (a) and Grid 2 (b). Experimental variogram values designated by X, with the models fit to the data denoted by solid black lines.

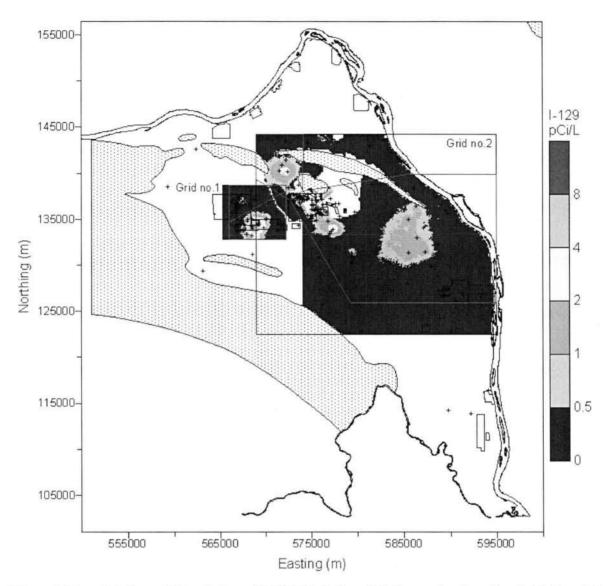


Figure E.3. Median of Simulations of FY 2001 Iodine-129 Concentrations for Grids 1 and 2

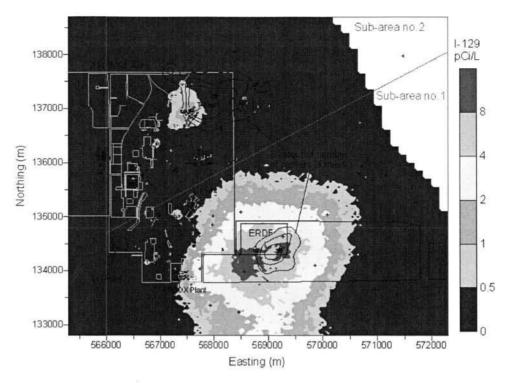


Figure E.4. Median of Simulated FY 2001 Iodine-129 Concentrations in Grid 1 (200 West Area). Contours of the number of times that the center of mass within the sub-areas occurred within cells of an upscaled grid are shown with the average centers of mass shown by black star in the sub-areas.

Table E.1. Coordinates for Sub-Area Boundaries for Grid 1 (200 West Area) of FY 2001 Iodine-129

Sub-	Area 1	Sub-	Area 2	
Easting (m)	Northing (m)	Easting (m)	Northing (m)	
566000	132800	566000	134700	
572300	132800	570952	137348	
572300	135121	570791	137400	
572146	135153	570813	137667	
572146	135557	570674	137699	
571261	136357	570663	138104	
571261	136624	570515	138167	
571113	136655	570536	138424	
571102	137061	570365	138456	
570963	137124	570365	138573	
570952	137348	570217	138615	
566000	134700	570195	138700	
566000	132800	566000	138700	
	20	566000	134700	

Table E.2. Statistics of Centers of Mass of Individual Simulations of FY 2001 Iodine-129
Calculated for a Depth of 5 m for the Sub-Areas of Grid 1 (200 West Area)

	Sub-A	Area 1	Sub-Area 2	
Coordinate (m)	Easting	Northing	Easting	Northing
Mean	569213.8	134344.3	568037.5	137220.8
Standard Error	16.2	13.4	27.9	16.4
Median	569181.8	134340.0	567993.1	137222.7
Standard Deviation	281.2	232.5	483.3	284.6
Kurtosis	0.85	-0.10	0.27	-0.52
Skewness	0.50	0.30	0.43	-0.03
Range	1812.6	1177.7	2640.7	1453.4
Minimum	568534.8	133824.8	566905.4	136451.6
Maximum	570347.4	135002.5	569546.1	137905.0
Count	300	300	300	300
97.5 th Percentile	569877.8	134866.2	569178.5	137716.8
2.5 th Percentile	568689.5	133925.9	567171.7	136684.1
Confidence Level of Mean (95.0%)	31.9	26.4	54.9	32.3

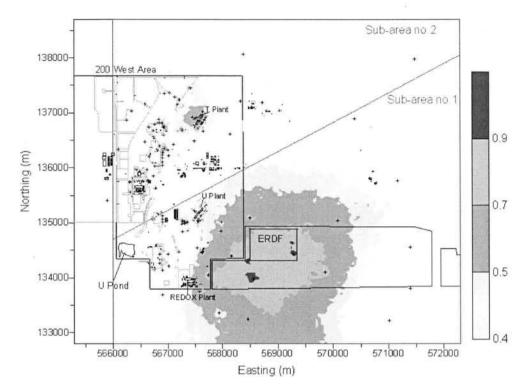


Figure E.5. Probability of Exceeding 1 pCi/L Based on Simulations of FY 2001 Iodine-129 in Grid 1 (200 West Area)

Table E.3. Area Exceeding 1 pCi/L for FY 2001 Iodine-129 for Each Simulation within Sub-Areas of Grid 1 (200 West Area)

Area (km²)	m ²) Sub-Area 1		Grid 1	
Mean	8.08	2.32	11.17	
Standard Error	0.08	0.04	0.10	
Median	8.06	2.16	11.02	
Standard Deviation	1.31	0.70	1.72	
Kurtosis	0.22	1.14	-0.10	
Skewness	0.29	1.01	0.17	
Range	7.29	3.82	8.76	
Minimum	4.74	1.16	7.13	
Maximum	12.03	4.98	15.89	
Count	300	300	300	
97.5 th Percentile	10.85	3.96	14.87	
2.5 th Percentile	5.76	1.29	7.87	
Confidence Level of Mean (95.0%)	0.15	0.08	0.20	

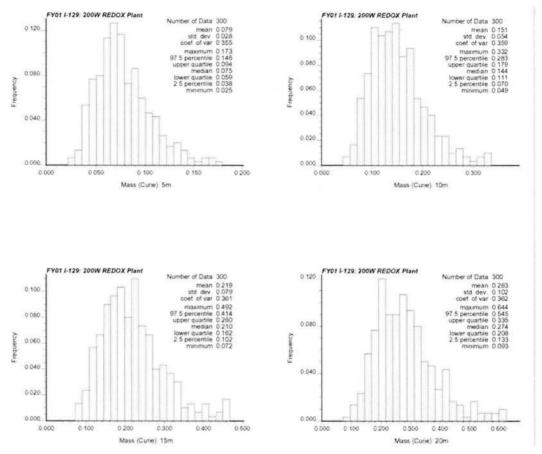


Figure E.6. Histograms of Total Activity in Simulations of FY 2001 Iodine-129 within Sub-Area 1 of Grid 1 (200 West Area), Four Thickness Assumptions

Table E.4. Statistics of Total Activity of Simulations of FY 2001 Iodine-129 within Sub-Area 1 of Grid 1 (200 West Area), Four Thickness Assumptions

Mass (Ci) in Depth	5 m	10 m	15 m	20 m
Mean	0.0788	0.1506	0.2187	0.2833
Standard Error	0.0016	0.0031	0.0046	0.0059
Median	0.0744	0.1443	0.2096	0.2732
Standard Deviation	0.0280	0.0541	0.0790	0.1026
Kurtosis	0.6636	0.7715	0.8586	0.9137
Skewness	0.8307	0.8590	0.8854	0.9032
Range	0.1475	0.2832	0.4201	0.5507
Minimum	0.0255	0.0492	0.0718	0.0935
Maximum	0.1729	0.3324	0.4920	0.6442
Count	300	300	300	300
97.5 th Percentile	0.1457	0.2828	0.4135	0.5446
2.5 th Percentile	0.0376	0.0700	0.1022	0.1329
Confidence Level of Mean (95.0%)	0.0032	0.0061	0.0090	0.0117

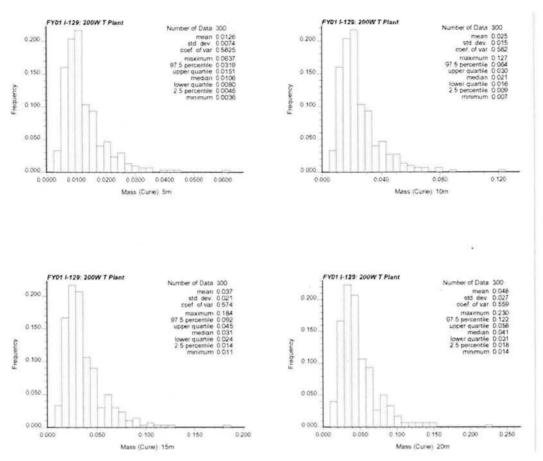


Figure E.7. Histograms of Total Activity in Simulations of FY 2001 Iodine-129 within Sub-Area 2 of Grid 1 (200 West Area), Four Thickness Assumptions

Table E.5. Statistics of Total Activity of Simulations of FY 2001 Iodine-129 within Sub-Area 2 of Grid 1 (200 West Area), Four Thickness Assumptions

Mass (Ci) in Depth	5 m	10 m	15 m	20 m
Mean	0.0126	0.0252	0.0373	0.0483
Standard Error	0.0004	0.0008	0.0012	0.0016
Median	0.0106	0.0211	0.0312	0.0407
Standard Deviation	0.0074	0.0147	0.0214	0.0271
Kurtosis	9.5127	9.5111	9.0143	8.1742
Skewness	2.3911	2.3902	2.3233	2.2051
Range	0.0601	0.1201	0.1734	0.2162
Minimum	0.0036	0.0072	0.0107	0.0140
Maximum	0.0637	0.1272	0.1841	0.2302
Count	300	300	300	300
97.5 th Percentile	0.0319	0.0637	0.0922	0.1222
2.5 th Percentile	0.0046	0.0093	0.0136	0.0179
Confidence Level of Mean (95.0%)	0.0008	0.0017	0.0024	0.0031

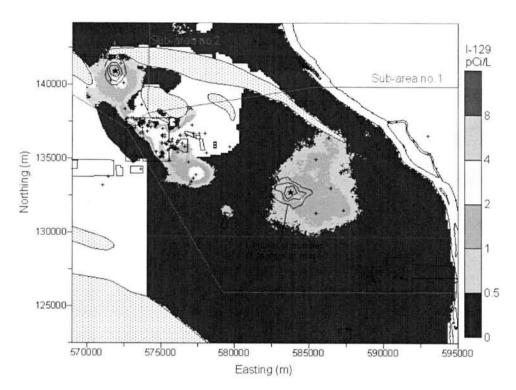


Figure E.8. Median of Simulated FY 2001 Iodine-129 Concentrations in Grid 2 (200 East Area Plumes). Contours of the number of times that the center of mass within the subareas occurred within cells of an upscaled grid are shown with the average centers of mass shown by black stars in the sub-areas.

Table E.6. Coordinates for Sub-Area Boundaries for Grid 2 (200 East Area) of FY 2001 Iodine-129

	Sub-Area 1			Sub-A	Area 2
Easting (m)	Northing (m)	Easting (m)	Northing (m)	Easting (m)	Northing (m)
572700	137050	580272	136063	572700	137050
573684	137815	580272	136890	573684	137815
573684	137971	580128	136953	573225	137815
573779	137971	580114	137351	573225	138979
573793	137812	580272	137415	573535	139485
573970	137826	580286	138427	573838	139938
573970	137540	580430	138477	574145	139942
574842	137540	580430	139128	574154	141260
574887	137365	581873	139332	573495	141260
575601	137365	582746	138984	573495	141425
575651	137207	583410	138730	572915	141805
575920	137207	584319	137984	572558	142015
575920	137781	585508	137161	571455	142015
576316	137826	587335	136130	571382	142253
576664	137826	587430	136257	571604	142505
576714	138079	586444	137017	572364	142505
576858	138509	585287	137889	573485	142565
577098	138572	584174	138699	573562	142655
577130	138414	583238	139571	574195	142664
577270	138427	585400	139900	574200	144200
577288	138287	585902	139900	569000	144200
577396	138287	587028	138920	569000	142212
577396	137844	588267	138129	569822	141466
576750	137225	589537	137365	570085	141226
576555	137225	590170	136637	570505	140209
576510	137066	590650	136176	570505	139775
576542	136777	591047	135511	570205	139775
576960	136447	591219	135000	570205	139924
576960	135764	591536	134652	569930	139924
577112	135714	593263	133539	569930	139006
577112	135289	593851	132554	570546	138346
577256	135289	594136	131744	572700	137050
577288	135127	594312	130903		
578287	135127	594457	130302		
578350	135289	594520	128100		
579033	135289	594805	127747		
579078	135440	594805	125950		
579526	135440	579250	125950		
579558	135574	572700	137050		
579811	135606				

Table E.7. Statistics of Centers of Mass of Individual Simulations of FY 2001 Iodine-129
Calculated for a Depth of 5 m for the Sub-Areas of Grid 2 (200 East Area Plumes)

	Sub-A	Area 1	Sub-Area 2	
Coordinate (m)	Easting	Northing	Easting	Northing
Mean	583567.1	132677.4	571816.0	141075.3
Standard Error	31.3	25.0	13.8	19.3
Median	583564.1	132701.4	571797.6	141082.2
Standard Deviation	700.4	558.5	309.0	430.9
Kurtosis	0.06	-0.06	-0.13	-0.02
Skewness	0.06	-0.24	0.21	0.02
Range	4406.1	3148.6	1768.9	2512.2
Minimum	581204.8	130762.6	570957.1	139849.6
Maximum	585610.9	133911.2	572726.1	142361.7
Count	500	500	500	500
97.5 th Percentile	584952.5	133743.2	572458.6	141906.6
2.5 th Percentile	582203.1	131489.9	571233.5	140212.6
Confidence Level of Mean (95.0%)	61.5	49.1	27.2	37.9

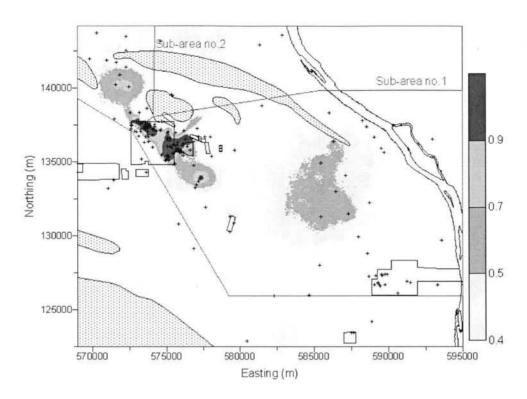


Figure E.9. Probability of Exceeding 1 pCi/L Based on Simulations of FY 2001 Iodine-129 in Grid 2 (200 East Area Plumes)

Table E.8. Area Exceeding 1 pCi/L for FY 2001 Iodine-129 for Each Simulation within Sub-Areas of Grid 2 (200 East Area Plumes)

Area (km²)	Sub-Area 1	Sub-Area 2	Grid 2
Mean	71.30	10.83	114.32
Standard Error	0.55	0.10	0.670
Median	71.07	10.78	113.69
Standard Deviation	12.36	2.24	15.56
Kurtosis	-0.11	-0.06	-0.11
Skewness	0.11	-0.08	0.12
Range	69.70	12.65	89.93
Minimum	37.26	3.72	73.48
Maximum	106.96	16.37	163.41
Count	500	500	500
97.5 th Percentile	95.46	15.41	144.13
2.5 th Percentile	47.50	6.27	84.41
Confidence Level of Mean (95.0%)	1.09	0.20	1.37

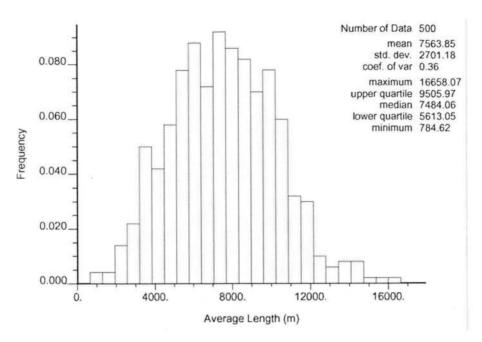
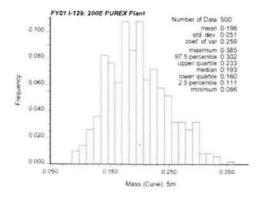
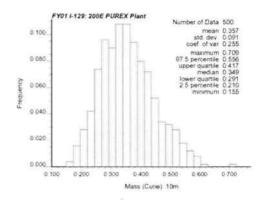



Figure E.10. Histogram of the Average Length of Columbia River Shoreline Exceeding 1 pCi/L for FY 2001 Iodine-129 in Grid 2 (200 East Area Plumes)







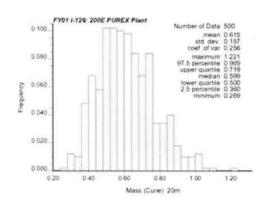


Figure E.11. Histograms of Total Activity in Simulations of FY 2001 Iodine-129 within Sub-Area 1 of Grid 2 (200 East Area), Four Thickness Assumptions

Table E.9. Statistics of Total Activity of Simulations of FY 2001 Iodine-129 within Sub-Area 1 of Grid 2 (200 East Area), Four Thickness Assumptions

Mass (Ci) in Depth	5 m	10 m	15 m	20 m
Mean	0.1979	0.3569	0.4976	0.6145
Standard Error	0.0023	0.0041	0.0057	0.0070
Median	0.1935	0.3495	0.4885	0.5992
Standard Deviation	0.0512	0.0911	0.1269	0.1573
Kurtosis	-0.1737	-0.0172	0.0752	0.1244
Skewness	0.4051	0.4483	0.4793	0.5102
Range	0.2991	0.5547	0.7797	0.9525
Minimum	0.0863	0.1546	0.2151	0.2687
Maximum	0.3854	0.7092	0.9948	1.2212
Count	500	500	500	500
97.5 th Percentile	0.3016	0.5558	0.7795	0.9685
2.5 th Percentile	0.1108	0.2098	0.2876	0.3604
Confidence Level of Mean (95.0%)	0.0045	0.0080	0.0111	0.0138




Figure E.12. Histograms of Total Activity in Simulations of FY 2001 Iodine-129 within Sub-Area 2 of Grid 2 (200 East Area), Four Thickness Assumptions

Table E.10. Statistics of Total Activity of Simulations of FY 2001 Iodine-129 within Sub-Area 2 of Grid 2 (200 East Area), Four Thickness Assumptions

Mass (Ci) in Depth	5 m	10 m	15 m	20 m
Mean	0.0424	0.0778	0.1076	0.1333
Standard Error	0.0007	0.0013	0.0018	0.0021
Median	0.0405	0.0746	0.1030	0.1281
Standard Deviation	0.0159	0.0289	0.0393	0.0479
Kurtosis	0.4067	0.4503	0.4432	0.4278
Skewness	0.6301	0.6339	0.6221	0.6116
Range	0.0941	0.1741	0.2378	0.2908
Minimum	0.0084	0.0155	0.0214	0.0266
Maximum	0.1025	0.1896	0.2592	0.3174
Count	500	500	500	500
97.5 th Percentile	0.0786	0.1422	0.1988	0.2448
2.5 th Percentile	0.0176	0.0321	0.0445	0.0557
Confidence Level of Mean (95.0%)	0.0014	0.0025	0.0034	0.0042

Appendix F

Figures and Data Tables for FY 1992 Iodine-129

Appendix F

Figures and Data Tables for FY 1992 Iodine-129

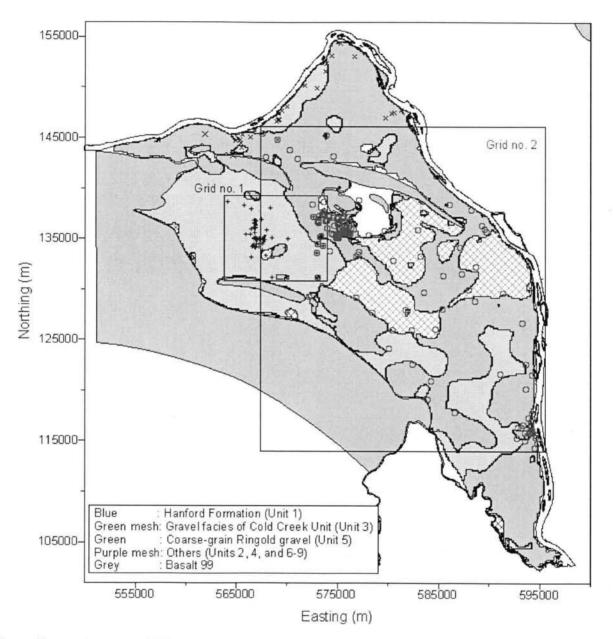


Figure F.1. Subsets of FY 1992 Iodine-129 Data and Subcrop Formation Units at the FY 1992 Water Table

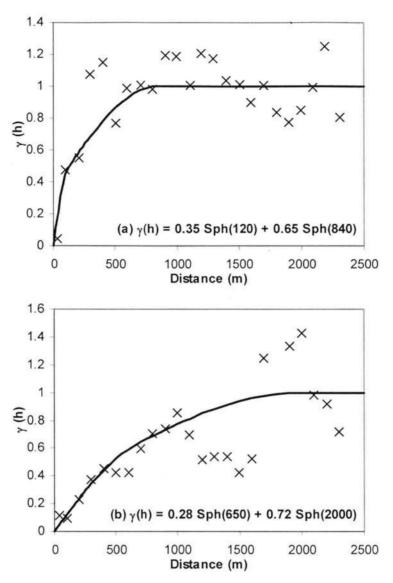


Figure F.2. Variograms and Models of Normal Scores of the FY 1992 Iodine-129 Data in Local Grid 1 (a) and Grid 2 (b). Experimental variogram values designated by x, with the models fit to the data denoted by solid black lines.

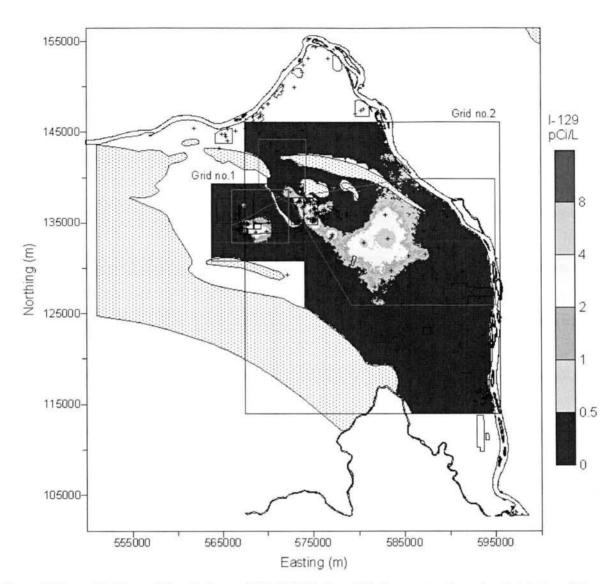


Figure F.3. Median of Simulations of FY 1992 Iodine-129 Concentrations for Grids 1 and 2. There were only 27 iodine-129 data in the 100 Areas (all lower than the drinking water standard 1 pCi/L). No spatial structure was detected in the data from that area, so the geostatistical analysis and calculation of history matching metrics were not performed.

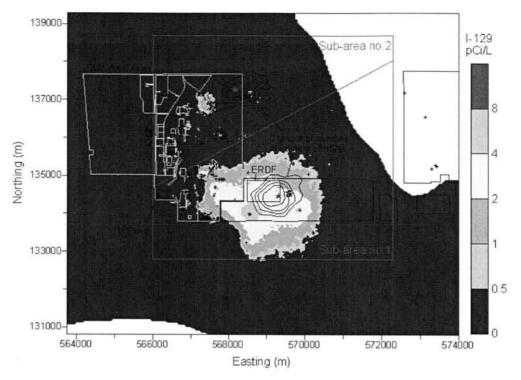


Figure F.4. Median of Simulated FY 1992 Iodine-129 Concentrations in Grid 1 (200 West Area). Contours of the number of times that the center of mass within the sub-areas occurred within cells of an upscaled grid are shown with the average centers of mass shown by red stars in the sub-areas.

Table F.1. Coordinates for Sub-Area Boundaries for Grid 1 (200 West Area) of FY 1992 Iodine-129

Sub-	Area 1	Sub-	-Area 2	
Easting (m)	Northing (m)	Easting (m)	Northing (m)	
566000	132800	566000	134700	
572300	132800	570850	137280	
572300	134916	570500	138209	
571950	135569	570348	138514	
571356	136148	570151	138700	
570850	137280	566000	138700	
566000	134700	566000	134700	
566000	132800		***************************************	

Table F.2. Statistics of Centers of Mass of Individual Simulations of FY 1992 Iodine-129
Calculated for a Depth of 5 m for Sub-Areas of Grid 1 (200 West Area)

	Sub-A	Area 1	Sub-Area 2	
Coordinate (m)	Easting	Northing	Easting	Northing
Mean	569301.4	134376.4	568181.8	137278.2
Standard Error	14.2	13.4	24.8	12.2
Median	569267.6	134342.5	568168.3	137287.9
Standard Deviation	302.0	283.6	526.9	259.7
Kurtosis	0.03	-0.15	0.00	-0.20
Skewness	0.38	0.39	0.23	-0.12
Range	1736.1	1623.1	3119.4	1541.5
Minimum	568543.8	133653.2	566667.1	136360.4
Maximum	570279.9	135276.3	569786.5	137901.8
Count	450	450	450	450
97.5 th Percentile	569928.6	134969.3	569333.4	137778.9
2.5 th Percentile	568775.8	133899.3	567167.3	136778.0
Confidence Level of Mean (95.0%)	28.0	26.3	48.8	24.1

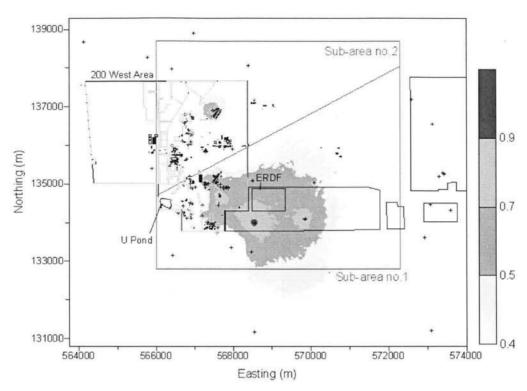


Figure F.5. Probability of Exceeding 1 pCi/L Based on Simulations of FY 1992 Iodine-129 in Grid 1 (200 West Area)

Table F.3. Area Exceeding 1 pCi/L for FY 1992 Iodine-129 for Each Simulation within Sub-Areas of Grid 1 (200 West Area)

Area (km²)	Sub-Area 1	Sub-Area 2	Grid 1
Mean	7.23	2.89	17.08
Standard Error	0.07	0.05	0.16
Median	7.13	2.77	16.99
Standard Deviation	1.53	1.11	3.48
Kurtosis	-0.34	0.38	-0.34
Skewness	0.31	0.69	0.15
Range	8.50	5.77	19.52
Minimum	3.52	0.73	8.12
Maximum	12.01	6.50	27.63
Count	450	450	450
97.5 th Percentile	10.36	5.56	24.13
2.5 th Percentile	4.68	1.13	10.62
Confidence Level of Mean (95.0%)	0.14	0.10	0.32

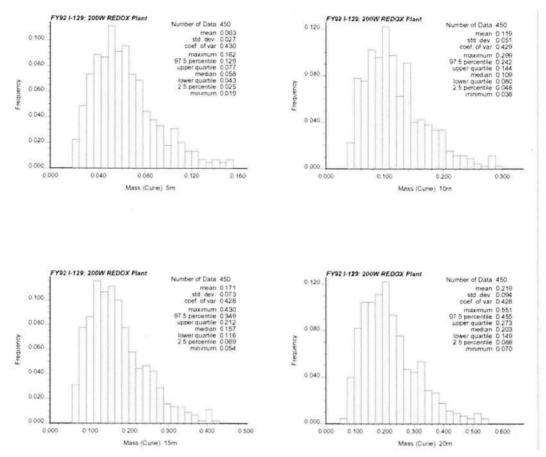


Figure F.6. Histograms of Total Activity in Simulations of FY 1992 Iodine-129 within Sub-Area 1 of Grid 1 (200 West Area), Four Thickness Assumptions

Table F.4. Statistics of Total Activity of Simulations of FY 1992 Iodine-129 within Sub-Area 1 of Grid 1 (200 West Area), Four Thickness Assumptions

Mass (Ci) in Depth	5 m	10 m	15 m	20 m
Mean	0.0633	0.1190	0.1708	0.2195
Standard Error	0.0013	0.0024	0.0035	0.0044
Median	0.0584	0.1092	0.1574	0.2029
Standard Deviation	0.0272	0.0511	0.0732	0.0941
Kurtosis	0.6970	0.6817	0.6776	0.6956
Skewness	0.9262	0.9266	0.9253	0.9273
Range	0.1434	0.2610	0.3754	0.4814
Minimum	0.0186	0.0376	0.0545	0.0700
Maximum	0.1620	0.2986	0.4299	0.5514
Count	450	450	450	450
97.5 th Percentile	0.1277	0.2419	0.3489	0.4529
2.5 th Percentile	0.0253	0.0484	0.0690	0.0877
Confidence Level of Mean (95.0%)	0.0025	0.0047	0.0068	0.0087

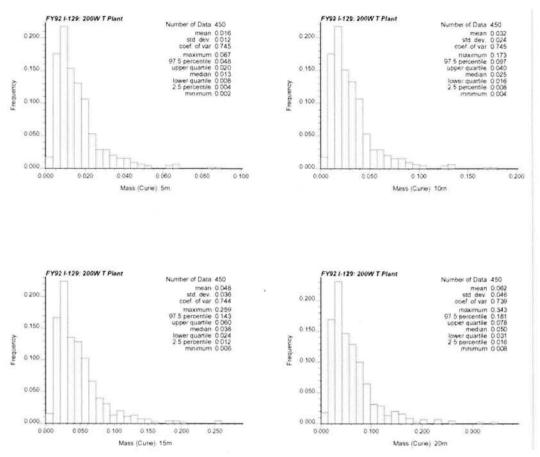


Figure F.7. Histograms of Total Activity in Simulations of FY 1992 Iodine-129 within Sub-Area 2 of Grid 1 (200 West Area), Four Thickness Assumptions

Table F.5. Statistics of Total Activity of Simulations of FY 1992 Iodine-129 within Sub-Area 2 of Grid 1 (200 West Area), Four Thickness Assumptions

Mass (Ci) in Depth	5 m	10 m	15 m	20 m
Mean	0.0160	0.0321	0.0478	0.0619
Standard Error	0.0006	0.0011	0.0017	0.0022
Median	0.0127	0.0255	0.0381	0.0499
Standard Deviation	0.0120	0.0239	0.0356	0.0458
Kurtosis	7.0938	7.0938	7.1390	7.2792
Skewness	2.2204	2.2204	2.2226	2.2300
Range	0.0845	0.1690	0.2531	0.3344
Minimum	0.0021	0.0042	0.0063	0.0081
Maximum	0.0866	0.1732	0.2593	0.3425
Count	450	450	450	450
97.5 th Percentile	0.0479	0.0959	0.1423	0.1794
2.5 th Percentile	0.0040	0.0080	0.0119	0.0158
Confidence Level of Mean (95.0%)	0.0011	0.0022	0.0033	0.0042




Figure F.8. Median of Simulated FY 2001 Iodine-129 Concentrations in Grid 2 (200 East Area Plumes). Contours of the number of times that the center of mass within the subarea occurred within cells of an upscaled grid are shown with the average centers of mass shown by red stars in the sub-areas.

Table F.6. Coordinates for Sub-Area Boundaries for Grid 2 (200 East Area) of FY 1992 Iodine-129

	Sub-A	rea 1		Sub-2	Area 2
Easting (m)	Northing (m)	Easting (m)	Northing (m)	Easting (m)	Northing (m)
572700	137050	582746	138984	572700	137050
574100	138100	583410	138730	574100	138100
574114	138075	584319	137984	573955	138563
574285	137776	585508	137161	573675	139155
574417	137704	587335	136130	573634	139413
574665	137776	587430	136257	573698	139712
575466	137383	586444	137017	573946	139883
575565	137415	585287	137889	574145	139983
575542	137546	584174	138699	574136	141200
575163	137835	583238	139571	573698	141200
574733	138174	585400	139900	573164	141602
575113	138256	585902	139900	572536	142031
575556	137894	587028	138920	572332	142072
575764	137794	588267	138129	571627	141995
576103	137794	589537	137365	571505	142013
576424	137876	590170	136637	571387	142235
576650	138057	590650	136176	571753	142452
576790	138256	591047	135511	573512	142565
576781	138536	591219	135000	574186	142551
578192	138744	591536	134652	574200	144200
578464	138560	593263	133539	569000	144200
578870	138560	593851	132554	569000	142162
579513	138183	594136	131744	569628	141715
579553	137595	594312	130903	570279	140706
579702	137446	594457	130302	570388	140105
579861	137446	594520	128100	570125	139929
580042	137654	594805	127747	569936	140037
580033	138183	594805	125950	569936	139006
579870	138563	579250	125950	570537	138378
579531	138975	572700	137050	572700	137050
581865	139345				

Table F.7. Statistics of Centers of Mass of Individual Simulations of FY 1992 Iodine-129
Calculated for a Depth of 5 m for Sub-Areas of Grid 2 (200 East Area Plumes)

	Sub-A	Area 1	Sub-Area 2	
Coordinate (m)	Easting	Northing	Easting	Northing
Mean	583217.2	132781.1	571787.5	140646.9
Standard Error	44.3	35.3	21.5	34.6
Median	583138.7	132846.0	571801.2	140589.7
Standard Deviation	827.8	660.5	403.0	647.9
Kurtosis	0.67	-0.35	-0.16	-0.21
Skewness	0.44	-0.19	-0.16	0.23
Range	5607.9	3446.4	2155.3	3596.3
Minimum	581105.2	130923.3	570606.1	138927.2
Maximum	586713.2	134369.7	572761.4	142523.5
Count	350	350	350	350
97.5 th Percentile	585038.8	134011.8	572543.3	141989.9
2.5 th Percentile	581731.7	131396.6	570994.9	139469.1
Confidence Level of Mean (95.0%)	87.0	69.4	42.4	68.1

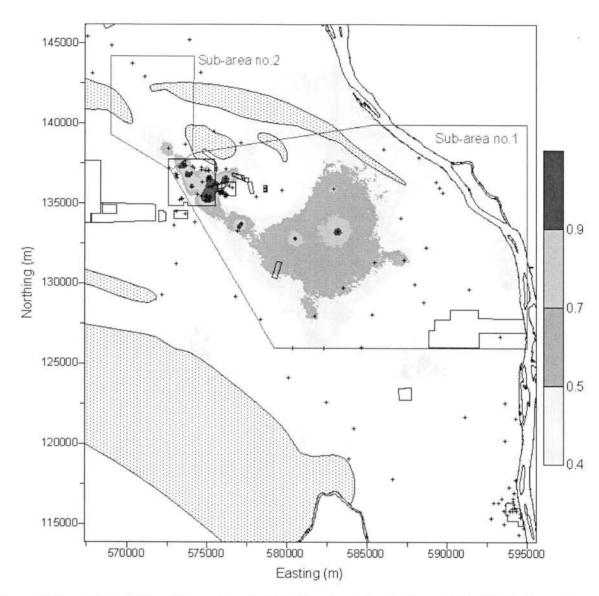


Figure F.9. Probability of Exceeding 1 pCi/L Based on Simulations of FY 1992 Iodine-129 in Grid 2 (200 East Area Plumes)

Table F.8. Area Exceeding 1 pCi/L for FY 1992 Iodine-129 for Each Simulation within Sub-Areas of Grid 2 (200 East Area Plumes)

Area (km²)	Sub-Area 1	Sub-Area 2	Grid 3
Mean	88.08	7.82	165.92
Standard Error	0.65	0.19	1.06
Median	86.85	7.31	165.11
Standard Deviation	12.21	3.56	19.81
Kurtosis	-0.28	0.07	-0.23
Skewness	0.13	0.65	0.21
Range	67.47	17.66	119.97
Minimum	54.74	1.29	121.58
Maximum	122.21	18.94	241.54
Count	350	350	350
97.5 th Percentile	111.62	16.11	202.97
2.5 th Percentile	67.15	2.08	131.25
Confidence Level of Mean (95.0%)	1.28	0.37	2.08

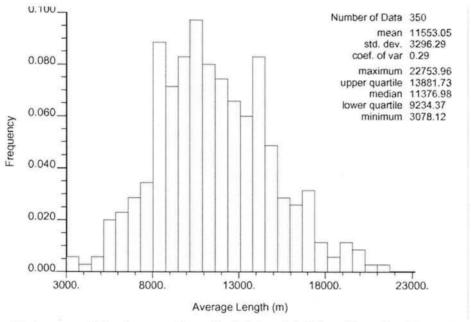


Figure F.10. Histogram of the Average Length of Columbia River Shoreline Exceeding 1 pCi/L for FY 1992 Iodine-129 in Grid 2 (200 East Area Plumes)

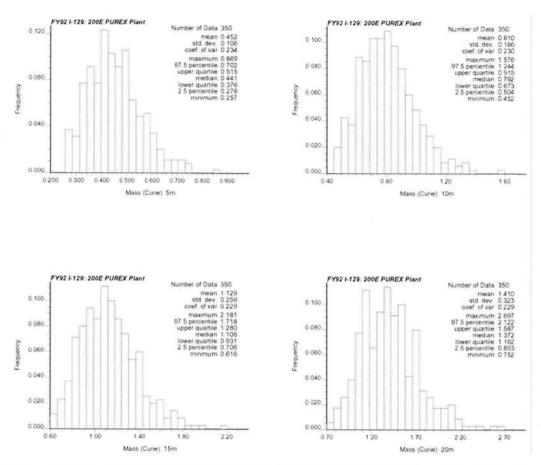


Figure F.11. Histograms of Total Activity in Simulations of FY 1992 Iodine-129 within Sub-Area 1 of Grid 2 (200 East Area), Four Thickness Assumptions

Table F.9. Statistics of Total Activity of Simulations of FY 1992 Iodine-129 within Sub-Area 1 of Grid 2 (200 East Area), Four Thickness Assumptions

Mass (Ci) in Depth	5 m	10 m	15 m	20 m
Mean	0.4518	0.8100	1.1292	1.4100
Standard Error	0.0057	0.0100	0.0139	0.0173
Median	0.4412	0.7917	1.1084	1.3718
Standard Deviation	0.1061	0.1866	0.2592	0.3237
Kurtosis	0.3687	0.6081	0.6523	0.6701
Skewness	0.6037	0.6636	0.6745	0.6759
Range	0.6121	1.1241	1.5650	1.9441
Minimum	0.2570	0.4520	0.6157	0.7525
Maximum	0.8692	1.5761	2.1807	2.6966
Count	350	350	350	350
97.5 th Percentile	0.7033	1.2459	1.7181	2.1220
2.5 th Percentile	0.2777	0.5023	0.7005	0.8910
Confidence Level of Mean (95.0%)	0.0112	0.0196	0.0273	0.0340

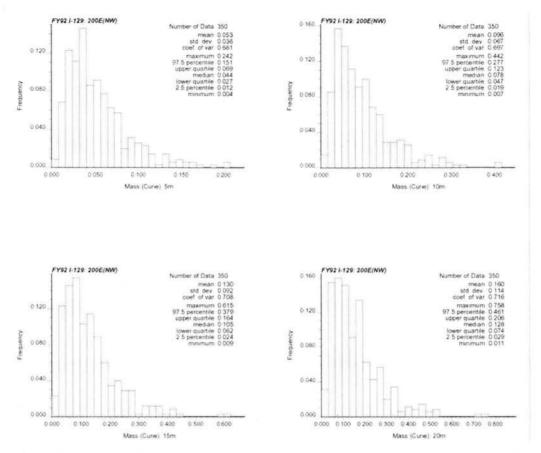


Figure F.12. Histograms of Total Activity in Simulations of FY 1992 Iodine-129 within Sub-Area 2 of Grid 2 (200 East Area), Four Thickness Assumptions

Table F.10. Statistics of Total Activity of Simulations of FY 1992 Iodine-129 within Sub-Area 2 of Grid 2 (200 East Area), Four Thickness Assumptions

Mass (Ci) in Depth	5 m	10 m	15 m	20 m
Mean	0.0534	0.0960	0.1305	0.1595
Standard Error	0.0019	0.0036	0.0049	0.0061
Median	0.0440	0.0783	0.1052	0.1285
Standard Deviation	0.0364	0.0670	0.0925	0.1144
Kurtosis	4.1850	4.2031	4.1345	4.0238
Skewness	1.6959	1.7015	1.6943	1.6849
Range	0.2373	0.4347	0.6055	0.7472
Minimum	0.0044	0.0071	0.0091	0.0110
Maximum	0.2417	0.4418	0.6147	0.7582
Count	350	350	350	350
97.5 th Percentile	0.1514	0.2781	0.3790	0.4614
2.5 th Percentile	0.0119	0.0188	0.0240	0.0290
Confidence Level of Mean (95.0%)	0.0038	0.0070	0.0097	0.0120

Appendix G

Figures and Data Tables for FY 2001 Uranium

Appendix G

Figures and Data Tables for FY 2001 Uranium

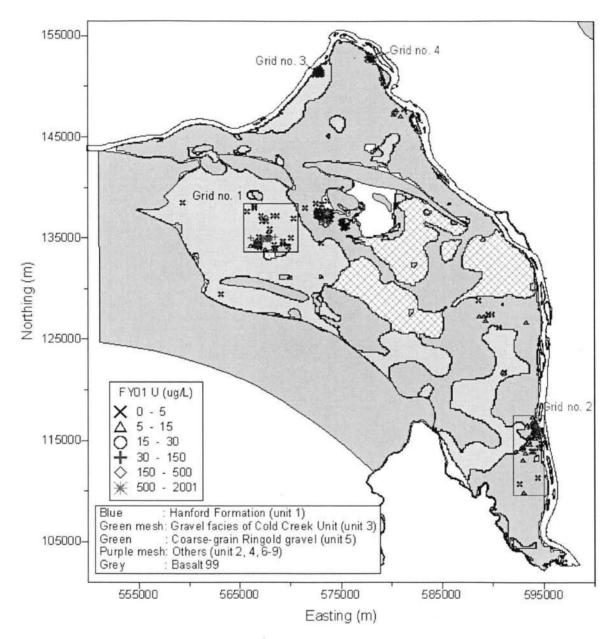


Figure G.1. Subsets of FY 2001 Uranium Data and Subcrop Formation Units at the FY 2001 Water Table. Although an area is highlighted for Grid 3, initial data analysis indicated that reliable results could not be obtained in that area.

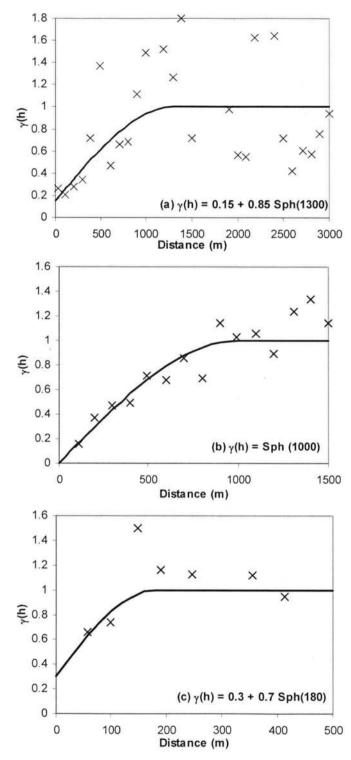


Figure G.2. Variograms and Models of Normal Scores of the FY 2001 Uranium Data in Local Grid 1 (a), Grid 2 (b), and Grid 4 (c). Experimental variogram values designated by X, with the models fit to the data denoted by the solid black lines.

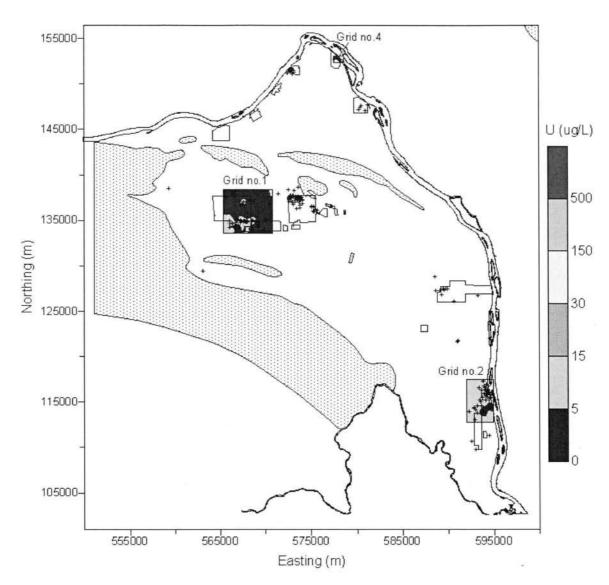


Figure G.3. Median of Simulations of FY 2001 Uranium Concentrations for Grids 1, 2, and 4. No spatial structure was detected in the data from the 200 East Area, so the geostatistical analysis and calculation of history matching metrics were not performed.




Figure G.4. Median of Simulated FY 2001 Uranium Concentrations in Grid 1 (200 West Area).

Contours of the number of times that the center of mass within the sub-areas occurred within cells of an upscaled grid are shown with the average centers of mass shown by pink star in the sub-areas.

Table G.1. Coordinates for Sub-Area Boundaries for Grid 1 (200 West Area) of FY 2001 Uranium

Sub-	Sub-Area 1		Area 2
Easting (m)	Northing (m)	Easting (m)	Northing (m)
566900	134200	567250	136650
569200	134200	568000	136650
569200	135600	568000	137400
566900	135600	567250	137400
566900	134200	567250	136650

Table G.2. Statistics of Centers of Mass of Individual Simulations of FY 2001 Uranium Calculated for a Depth of 5 m for the Sub-Areas of Grid 1 (200 West Area)

	Sub-A	Sub-Area 1		Area 2
Coordinate (m)	Easting	Northing	Easting	Northing
Mean	567883.9	134892.2	567634.4	137042.3
Standard Error	6.7	3.9	2.7	2.8
Median	567873.2	134888.5	567633.3	137038.4
Standard Deviation	171.7	98.7	69.6	70.4
Kurtosis	0.24	0.15	-0.42	-0.24
Skewness	0.54	0.21	0.17	0.26
Range	1009.9	615.3	378.0	424.0
Minimum	567470.6	134606.9	567454.3	136829.8
Maximum	568480.5	135222.2	567832.3	137253.8
Count	650	650	650	650
97.5 th Percentile	568258.2	135096.0	567777.5	137187.1
2.5 th Percentile	567605.6	134712.9	567506.9	136919.2
Confidence Level of Mean (95.0%)	13.2	7.6	5.4	5.4

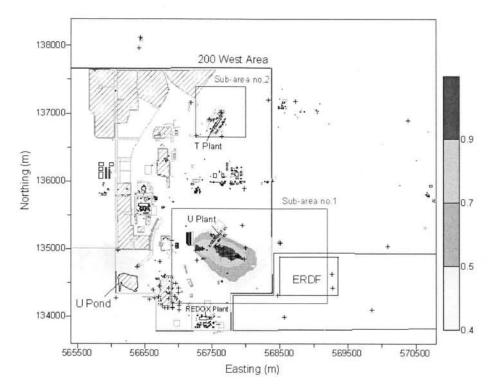


Figure G.5. Probability of Exceeding 30 $\mu g/L$ Based on Simulations of FY 2001 Uranium in Grid 1 (200 West Area)

Table G.3. Area Exceeding 30 μ g/L for FY 2001 Uranium for Each Simulation within Sub-Areas of Grid 1 (200 West Area)

Area (km²)	Sub-Area 1	Sub-Area 2	Grid 1
Mean	0.834	0.104	33.19
Standard Error	0.008	0.002	0.36
Median	0.813	0.095	31.70
Standard Deviation	0.213	0.058	9.29
Kurtosis	0.316	0.340	0.30
Skewness	0.515	0.747	0.65
Range	1.310	0.330	57.70
Minimum	0.358	0.010	13.30
Maximum	1.668	0.340	71.00
Count	650	650	650
97.5 th Percentile	1.290	0.228	54.25
2.5 th Percentile	0.470	0.020	17.88
Confidence Level of Mean (95.0%)	0.016	0.004	0.72

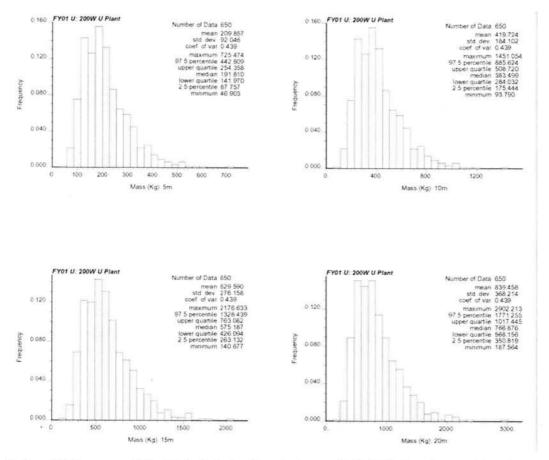


Figure G.6. Histograms of Total Activity in Simulations of FY 2001 Uranium within Sub-Area 1 of Grid 1 (200 West Area), Four Thickness Assumptions

Table G.4. Statistics of Total Activity of Simulations of FY 2001 Uranium within Sub-Area 1 of Grid 1 (200 West Area), Four Thickness Assumptions

Mass (kg) in Depth	5 m	10 m	15 m	20 m
Mean	209.86	419.72	629.59	839.46
Standard Error	3.61	7.23	10.84	14.45
Median	191.81	383.50	575.19	766.87
Standard Deviation	92.12	184.24	276.37	368.50
Kurtosis	2.63	2.63	2.62	2.62
Skewness	1.29	1.29	1.29	1.29
Range	678.57	1,357.26	2,035.96	2,714.65
Minimum	46.90	93.79	140.68	187.56
Maximum	725.47	1,451.05	2,176.63	2,902.21
Count	650	650	650	650
97.5 th Percentile	442.69	885.39	1,328.09	1,770.79
2.5 th Percentile	87.98	175.87	263.75	351.64
Confidence Level of Mean (95.0%)	7.09	14.19	21.29	28.38

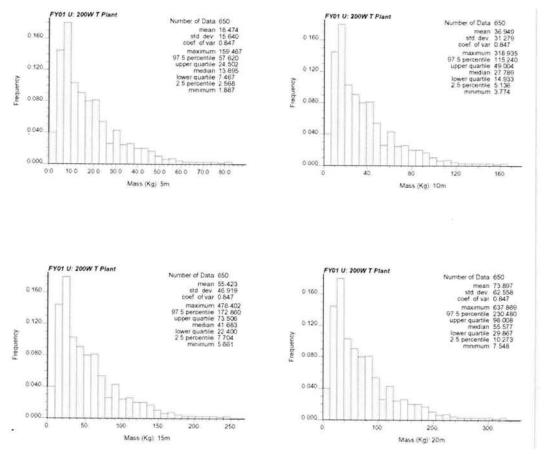


Figure G.7. Histograms of Total Mass in Simulations of FY 2001 Uranium within Sub-Area 2 of Grid 1 (200 West Area), Four Thickness Assumptions

Table G.5. Statistics of Total Mass of Simulations of FY 2001 Uranium within Sub-Area 2 of Grid 1 (200 West Area), Four Thickness Assumptions

Mass (kg) in Depth	5 m	10 m	15 m	20 m
Mean	18.47	36.95	55.42	73.90
Standard Error	0.61	1.23	1.84	2.46
Median	13.89	27.79	41.68	55.58
Standard Deviation	15.65	31.30	46.95	62.61
Kurtosis	11.87	11.87	11.87	11.87
Skewness	2.41	2.41	2.41	2.41
Range	157.58	315.16	472.74	630.32
Minimum	1.89	3.77	5.66	7.55
Maximum	159.47	318.93	478.40	637.87
Count	650	650	650	650
97.5 th Percentile	57.56	115.13	172.69	230.25
2.5 th Percentile	2.58	5.16	7.74	10.32
Confidence Level of Mean (95.0%)	1.21	2.41	3.62	4.82

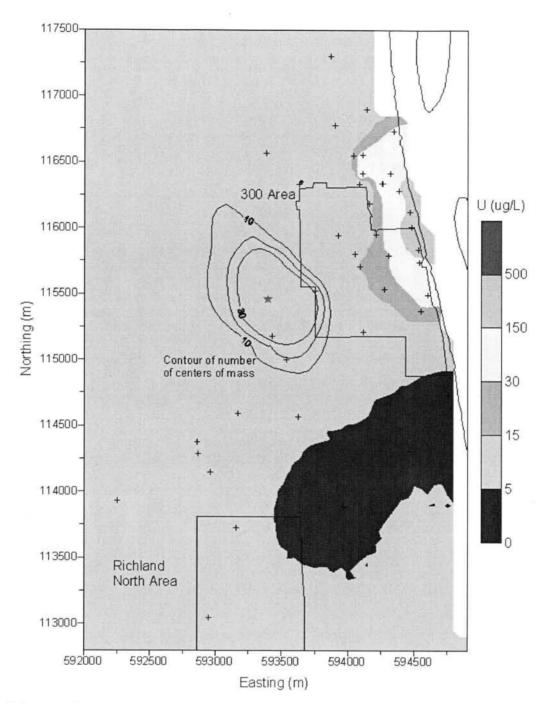


Figure G.8. Median of Simulated FY 2001 Uranium Concentrations in Grid 2 (300 Area).

Contours of the number of times that the center of mass within the grid occurred within cells of an upscaled grid are shown with the average centers of mass shown by pink star in the grid.

Table G.6. Coordinates for Sub-Area Boundary for Grid 2 (300 Area) of FY 2001 Uranium

Easting (m)	Northing (m)
592000	117500
594196	117500
594196	116904
594254	116850
594450	116850
594450	116397
594551	116258
594551	116043
594659	115960
594659	115599
594700	115568
594700	115251
594800	115156
594800	112958
594900	112908
594900	112800
592000	112800
592000	117500

Table G.7. Statistics of the Area Exceeding 30 μg/L and Locations of Centers of Mass for Simulations of FY 2001 Uranium within Grid 2 (300 Area)

		Center of	of Mass (unit: m)
	Area (km²)	Easting	Northing
Mean	1.426	593475.2	115499.7
Standard Error	0.026	9.3	12.3
Median	1.261	593495.4	115492.9
Standard Deviation	0.652	237.4	313.9
Kurtosis	1.593	-0.54	0.15
Skewness	1.211	-0.33	-0.05
Range	3.928	1156.5	1784.0
Minimum	0.508	592821.6	114557.1
Maximum	4.435	593978.1	116341.1
Count	650	650	650
97.5 th Percentile	3.073	593864.5	116123.8
2.5 th Percentile	0.615	592975.2	114855.3
Confidence Level (95.0%)	0.050	18.3	24.2

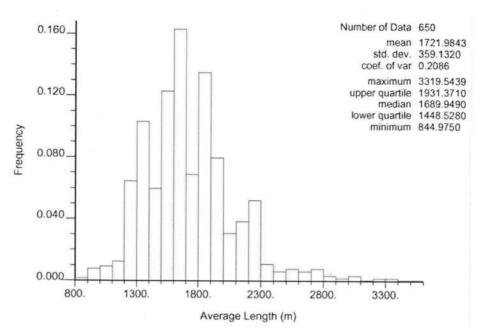


Figure G.9. Histogram of the Average Length of Columbia River Shoreline Exceeding 30 μ g/L for FY 2001 Uranium in Grid 2 (300 Area)

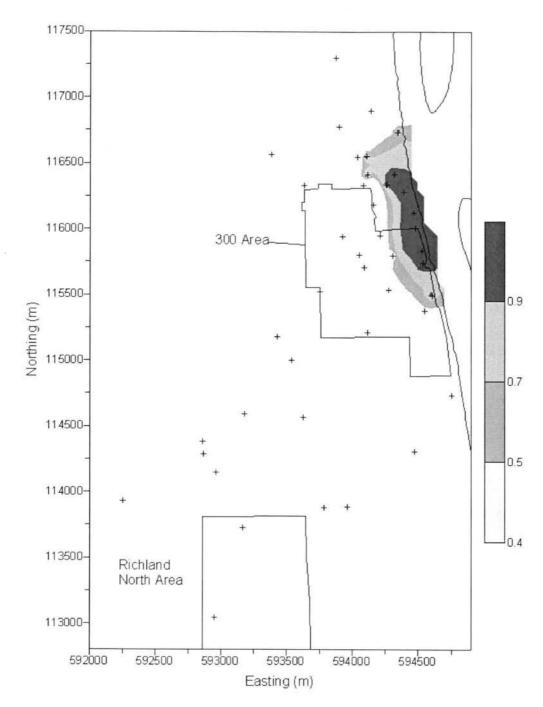


Figure G.10. Probability of Exceeding 30 $\mu g/L$ Based on Simulations of FY 2001 Uranium in Grid 2 (300 Area)

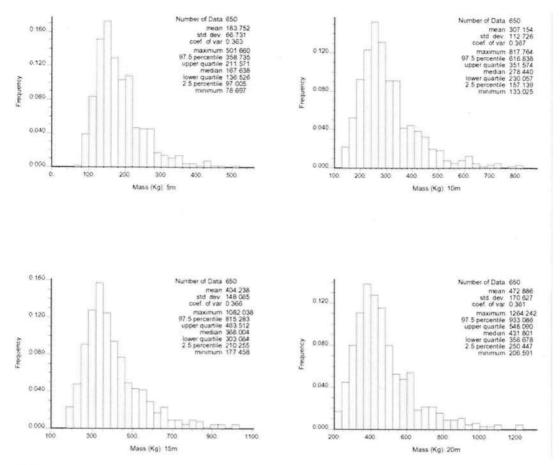


Figure G.11. Histograms of Total Mass in Simulations of FY 2001 Uranium within Grid 2 (300 Area), Four Thickness Assumptions

Table G.8. Statistics of Total Mass of Simulations of FY 2001 Uranium within Grid 2 (300 Area), Four Thickness Assumptions

Mass (kg) in Depth	5 m	10 m	15 m	20 m
Mean	183.75	307.15	404.24	472.89
Standard Error	2.62	4.42	5.81	6.70
Median	167.64	278.44	368.00	431.80
Standard Deviation	66.78	112.81	148.20	170.76
Kurtosis	2.65	2.71	2.71	2.76
Skewness	1.41	1.45	1.45	1.46
Range	422.96	684.74	904.58	1,057.65
Minimum	78.70	133.02	177.46	206.59
Maximum	501.66	817.76	1,082.04	1,264.24
Count	650	650	650	650
97.5 th Percentile	358.47	615.93	814.09	928.62
2.5 th Percentile	97.11	157.38	210.97	251.01
Confidence Level of Mean (95.0%)	5.14	8.69	11.41	13.15

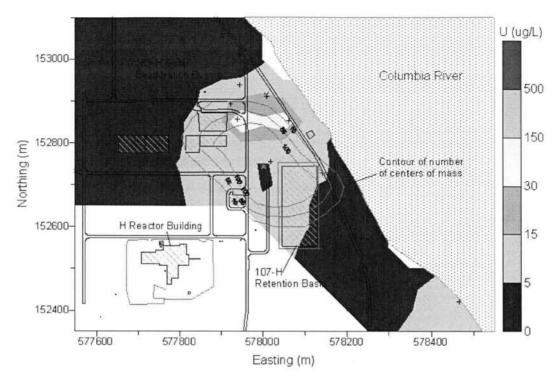


Figure G.12. Median of Simulated FY 2001 Uranium Concentrations in Grid 4 (100 H Area).

Contours of the number of times that the center of mass within the grid occurred within cells of an upscaled grid are shown with the average centers of mass shown by pink star in the grid.

Table G.9. Coordinates for Sub-Area Boundary for Grid 4 (100 H Area) of FY 2001 Uranium

Easting (m)	Northing (m)
577550	153100
578000	153100
578000	153000
578050	152950
578150	152950
578150	152900
578200	152850
578200	152800
578250	152750
578250	152700
578300	152650
578300	152550
578350	152500
578450	152500
578500	152450
578550	152450
578550	152350
578250	152350
577950	152650
577550	152650
577550	153100

Table G.10. Statistics of the Area Exceeding 30 μg/L and Locations of Centers of Mass for Simulations of FY 2001 Uranium within Grid 4 (100 H Area)

		Center of Ma	ass (unit: m)
	Area (km²)	Easting	Northing
Mean	0.062	578005.1	152742.3
Standard Error	0.001	2.6	2.0
Median	0.060	578004.9	152743.3
Standard Deviation	0.025	70.1	54.2
Kurtosis	0.097	-0.46	-0.16
Skewness	0.571	-0.11	0.11
Range	0.143	366.6	308.2
Minimum	0.010	577815.7	152600.3
Maximum	0.153	578182.3	152908.4
Count	700	700	700
97.5 th Percentile	0.118	578134.1	152854.1
2.5 th Percentile	0.023	577864.8	152637.6
Confidence Level (95.0%)	0.002	5.2	4.0

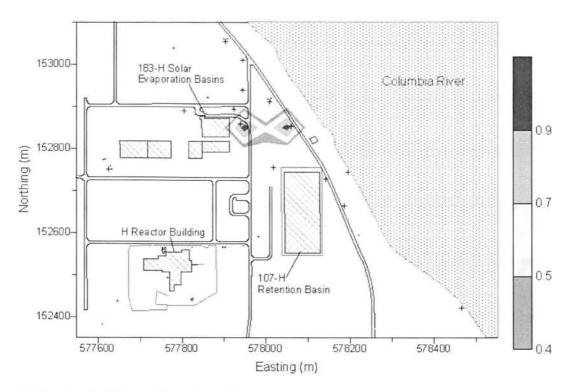


Figure G.13. Probability of Exceeding 30 μg/L Based on Simulations of FY 2001 Uranium in Grid 4 (100 H Area)

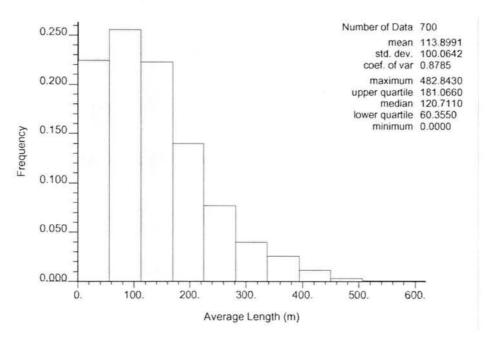


Figure G.14. Histogram of the Average Length of Columbia River Shoreline Exceeding 30 μ g/L for FY 2001 Uranium in Grid 4 (100 H Area)

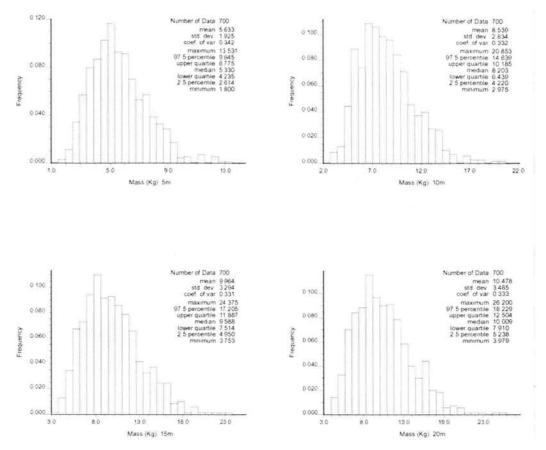


Figure G.15. Histograms of Total Mass in Simulations of FY 2001 Uranium within Grid 4 (100 H Area), Four Thickness Assumptions

Table G.11. Statistics of Total Mass of Simulations of FY 2001 Uranium within Grid 4 (100 H Area), Four Thickness Assumptions

Mass (kg) in Depth	5 m	10 m	15 m	20 m
Mean	5.633	8.539	9.964	10.478
Standard Error	0.073	0.107	0.125	0.132
Median	5.330	8.204	9.589	10.009
Standard Deviation	1.926	2.836	3.296	3.488
Kurtosis	0.759	0.744	0.641	0.713
Skewness	0.765	0.768	0.752	0.771
Range	11.731	17.879	20.622	22.221
Minimum	1.800	2.975	3.753	3.979
Maximum	13.531	20.853	24.375	26.200
Count	700	700	700	700
97.5 th Percentile	9.643	14.639	17.204	18.229
2.5 th Percentile	2.614	4.220	4.950	5.238
Confidence Level of Mean (95.0%)	0.143	0.210	0.245	0.259

Appendix H

Figures and Data Tables for FY 1992 Uranium

Appendix H

Figures and Data Tables for FY 1992 Uranium

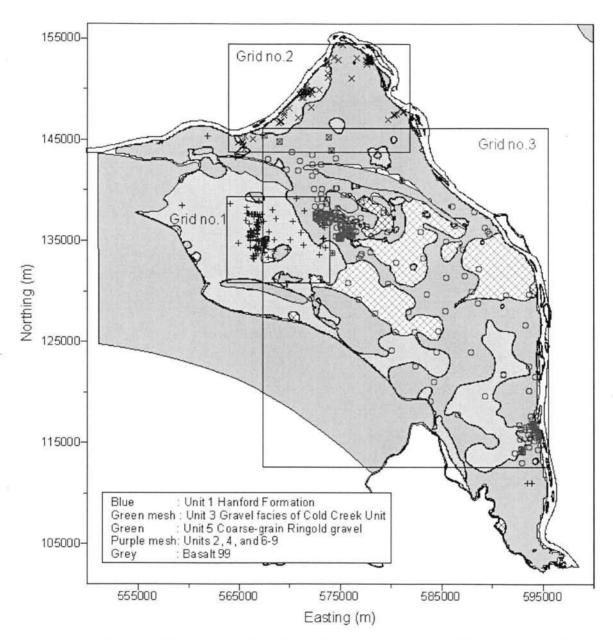


Figure H.1. Subsets of FY 1992 Uranium Data and Subcrop Formation Units at the FY 1992 Water Table

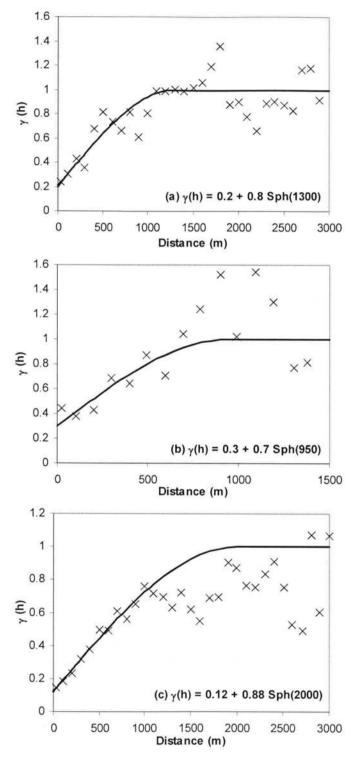


Figure H.2. Variograms and Models of Normal Scores of the FY 1992 Uranium Data in Local Grid 1 (a), Grid 2 (b), and Grid 3 (c). Experimental variogram values designated by X, with the models fit to the data denoted by the solid black lines.

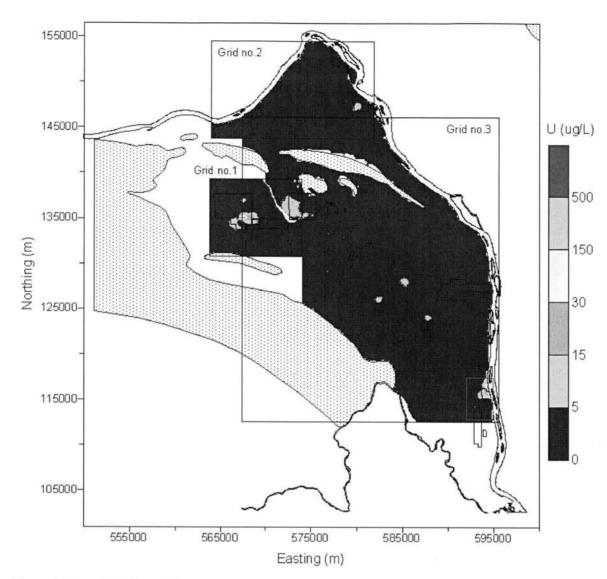


Figure H.3. Median of Simulations of FY 1992 Uranium Concentrations for Grids 1, 2, and 3

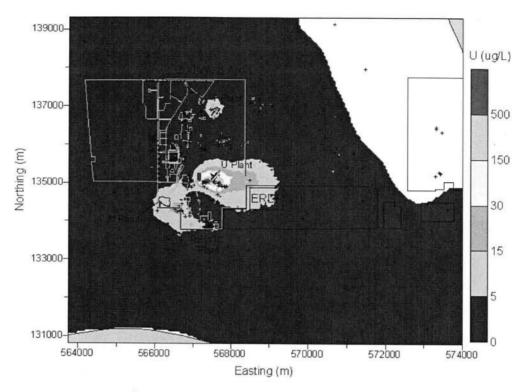


Figure H.4. Median of Simulated FY 1992 Uranium Concentrations in Grid 1 (200 West Area)

Table H.1. Coordinates for the Boundary of Grid 1 (200 West Area) of FY 1992 Uranium

Easting (m)	Northing (m)
563750	139300
569750	139300
569850	139000
570350	138450
571350	136150
571950	135550
572250	134950
572800	134500
573050	134500
573650	134900
574000	134900
574000	130800
567450	130800
566650	131100
566400	131100
566350	131150
566000	131150
565950	131200
564950	131200
564900	131150
564200	131150
564150	131100
564000	131100
563950	131050
563750	131050
563750	139300

Table H.2. Statistics of the Area Exceeding 30 μg/L and Locations of Centers of Mass for Simulations of FY 1992 Uranium within Grid 1 (200 West Area)

		Center of Ma	ass (unit: m)
	Area (km²)	Easting	Northing
Mean	6.98	569192.6	133900.9
Standard Error	0.09	44.0	28.9
Median	6.79	569250.9	133900.8
Standard Deviation	2.18	1032.3	678.8
Kurtosis	0.38	0.24	-0.39
Skewness	0.58	-0.51	0.10
Range	12.89	6057.4	3853.1
Minimum	2.23	565613.5	132013.3
Maximum	15.11	571670.9	135866.4
Count	550	550	550
97.5 th Percentile	11.67	570900.2	135201.5
2.5 th Percentile	3.55	566803.9	132681.6
Confidence Level (95.0%)	0.18	86.5	56.9




Figure H.5. Probability of Exceeding 30 $\mu g/L$ Based on Simulations of FY 1992 Uranium in Grid 1 (200 West Area)

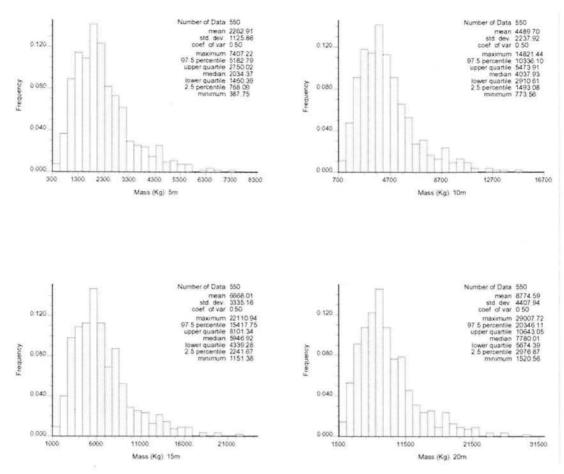


Figure H.6. Histograms of Total Mass in Simulations of FY 1992 Uranium within Grid 1 (200 West Area), Four Thickness Assumptions

Table H.3. Statistics of Total Mass of Simulations of FY 1992 Uranium within Grid 1 (200 West Area), Four Thickness Assumptions

Mass (kg) in Depth	5 m	10 m	15 m	20 m
Mean	2,262.90	4,489.69	6,668.01	8,774.60
Standard Error	48.05	95.51	142.34	188.13
Median	2,034.37	4,037.93	5,946.91	7,780.00
Standard Deviation	1,126.88	2,239.96	3,338.20	4,411.96
Kurtosis	2.08	2.10	2.10	2.09
Skewness	1.29	1.30	1.30	1.31
Range	7,019.47	14,047.89	20,959.56	27,487.17
Minimum	387.75	773.56	1,151.38	1,520.56
Maximum	7,407.22	14,821.44	22,110.94	29,007.72
Count	550	550	550	550
97.5 th Percentile	5,187.91	10,338.39	15,440.26	20,406.87
2.5 th Percentile	763.42	1,483.63	2,232.25	2,967.34
Confidence Level of Mean (95.0%)	94.39	187.61	279.60	369.54

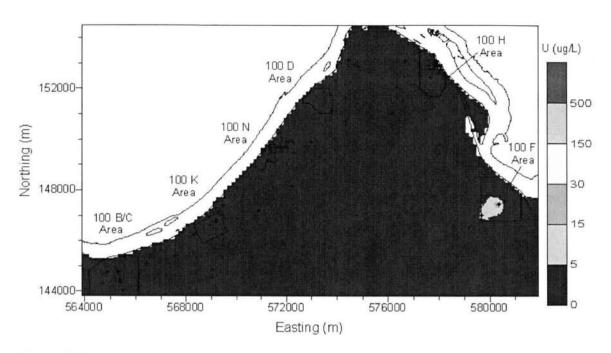


Figure H.7. Median of Simulated FY 1992 Uranium Concentrations in Grid 2 (100 Areas)

Table H.4. Coordinates for the Boundary of Grid 2 (100 Areas) of FY 1992 Uranium

Easting (m)	Northing (m)
563900	143800
563900	145566
564206	145277
564778	145277
565610	145502
566373	145754
566915	145882
567588	146172
567905	146522
568736	147033
569056	147447
569597	147959
570361	148692
570967	149392
572118	150987
572754	151785
573070	152199
573965	152744
573996	153030
574315	153828
574379	154144
574635	154500
575910	154500
577761	153410
578239	152710
579740	151371
579962	150987
579962	150573
579706	149806
579582	149614
579706	149200
580124	148787
580985	148211
581463	147764
581900	147700
581900	143800
563900	143800

Table H.5. Statistics of the Area Exceeding 30 μg/L and Locations of Centers of Mass for Simulations of FY 1992 Uranium within Grid 2 (100 Areas)

		Center of Ma	ass (unit: m)
	Area (km²)	Easting	Northing
Mean	7.13	575292.6	147010.4
Standard Error	0.12	35.4	20.0
Median	6.64	575312.2	146986.3
Standard Deviation	3.06	936.3	529.9
Kurtosis	1.21	-0.17	-0.23
Skewness	0.99	-0.05	0.32
Range	19.57	5996.8	2888.2
Minimum	0.91	572180.9	145797.1
Maximum	20.48	578177.8	148685.3
Count	700	700	700
97.5 th Percentile	14.27	577016.1	148183.8
2.5 th Percentile	2.65	573596.9	146065.1
Confidence Level (95.0%)	0.23	69.5	39.3

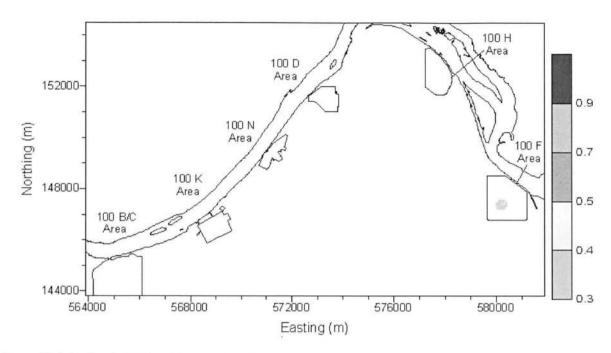


Figure H.8. Probability of Exceeding 30 μg/L Based on Simulations of FY 1992 Uranium in Grid 2 (100 Areas)

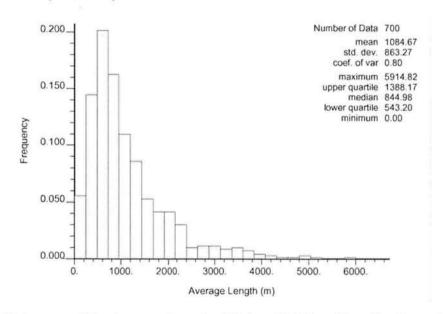


Figure H.9. Histogram of the Average Length of Columbia River Shoreline Exceeding 30 μg/L for FY 1992 Uranium in Grid 2 (100 Areas)

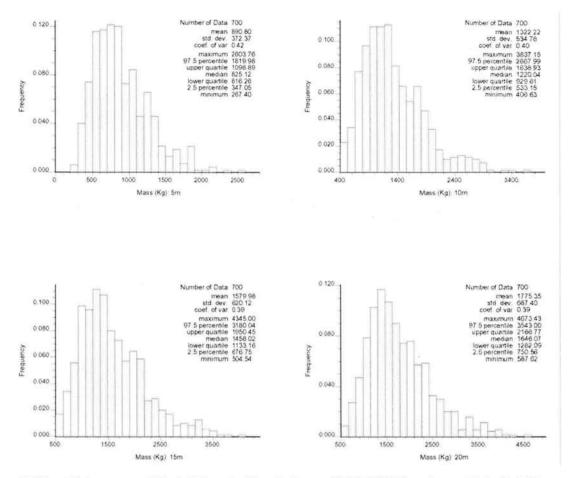


Figure H.10. Histograms of Total Mass in Simulations of FY 1992 Uranium within Grid 2 (100 Areas), Four Thickness Assumptions

Table H.6. Statistics of Total Mass of Simulations of FY 1992 Uranium within Grid 2 (100 Areas), Four Thickness Assumptions

Mass (kg) in Depth	5 m	10 m	15 m	20 m
Mean	890.80	1,322.22	1,579.98	1,775.35
Standard Error	14.08	20.23	23.45	26.00
Median	825.12	1,220.04	1,458.02	1,646.08
Standard Deviation	372.64	535.16	620.56	687.89
Kurtosis	1.10	1.22	1.05	0.96
Skewness	0.98	1.01	0.98	0.96
Range	2,336.36	3,430.52	3,840.46	4,085.82
Minimum	267.40	406.63	504.54	587.62
Maximum	2,603.76	3,837.15	4,345.00	4,673.43
Count	700	700	700	700
97.5 th Percentile	1,819.97	2,667.91	3,180.04	3,542.94
2.5 th Percentile	347.05	533.15	676.75	750.56
Confidence Level of Mean (95.0%)	27.65	39.71	46.05	51.05

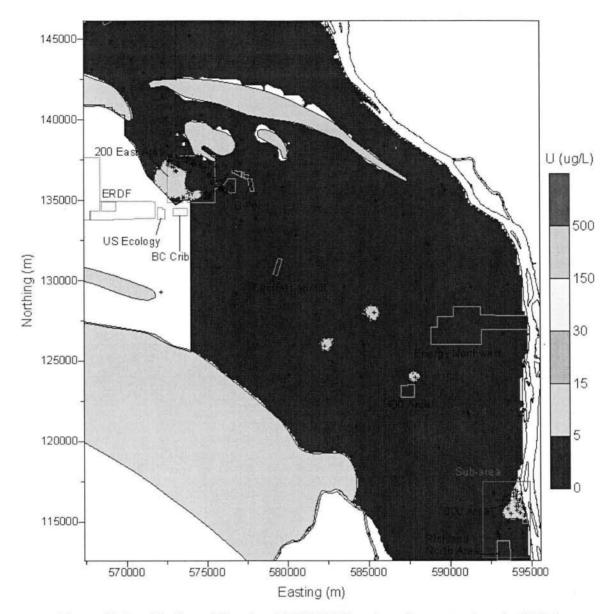


Figure H.11. Median of Simulated FY 1992 Uranium Concentrations in Grid 3

Table H.7. Coordinates for Sub-Area Boundary of Grid 3 of FY 1992 Uranium

Easting (m)	Northing (m)
592000	117500
594196	117500
594196	116904
594254	116850
594450	116850
594450	116397
594551	116258
594551	116043
594659	115960
594659	115599
594700	115568
594700	115251
594800	115156
594800	112958
594900	112908
594900	112800
592000	112800
592000	117500



Figure H.12. Median of Simulated FY 1992 Uranium Concentrations in Sub-Area (300 Area Plume) of Grid 3. Contours of the number of times that the center of mass within the sub-area occurred within cells of an upscaled grid are shown with the average centers of mass shown by pink star in the sub-area.

Table H.8. Statistics of Centers of Mass of Individual Simulations of FY 1992 Uranium Calculated for a Depth of 5 m for Sub-Area (300 Area Plume) of Grid 3

	Sub-	Area
Coordinate (m)	Easting	Northing
Mean	593680.0	115464.8
Standard Error	6.5	11.5
Median	593687.9	115519.9
Standard Deviation	138.9	243.0
Kurtosis	0.62	1.90
Skewness	-0.49	-1.26
Range	900.2	1476.5
Minimum	593188.8	114557.4
Maximum	594089.0	116033.9
Count	450	450
97.5 th Percentile	593932.7	115779.4
2.5 th Percentile	593360.4	114807.4
Confidence Level of Mean (95.0%)	12.9	22.5

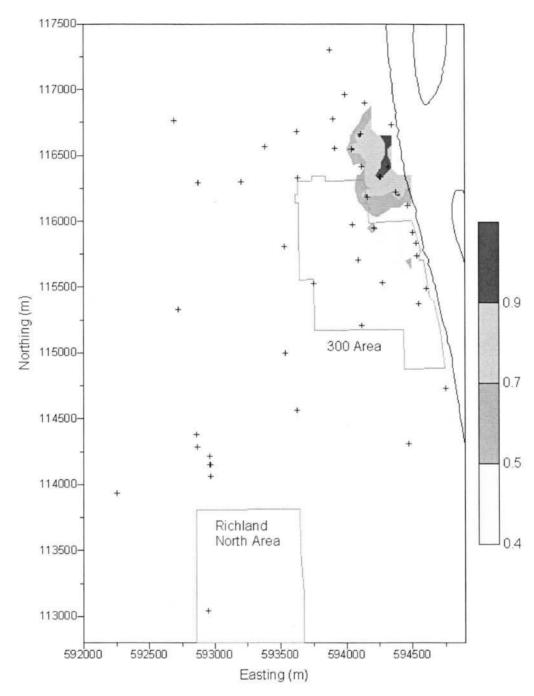


Figure H.13. Probability of Exceeding 30 μ g/L Based on Simulations of FY 1992 Uranium in Sub-Area (300 Area Plume) of Grid 3

Table H.9. Statistics of the Area Exceeding 30 μg/L for Simulations of FY 1992 Uranium within Sub-Area (300 Area Plume) of Grid 3

Area (km²)	Sub-Area	Grid 3
Mean	0.64	20.95
Standard Error	0.01	0.27
Median	0.60	20.46
Standard Deviation	0.19	6.61
Kurtosis	3.19	0.68
Skewness	1.37	0.66
Range	1.31	38.90
Minimum	0.26	8.02
Maximum	1.57	46.92
Count	450	600
97.5 th Percentile	1.06	35.69
2.5 th Percentile	0.38	9.99
Confidence Level of Mean (95.0%)	0.02	0.53

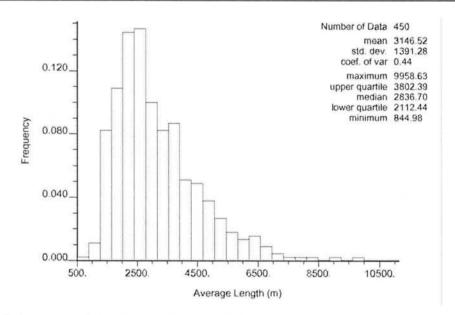


Figure H.14. Histogram of the Average Length of Columbia River Shoreline Exceeding 30 μ g/L for FY 1992 Uranium in Grid 3

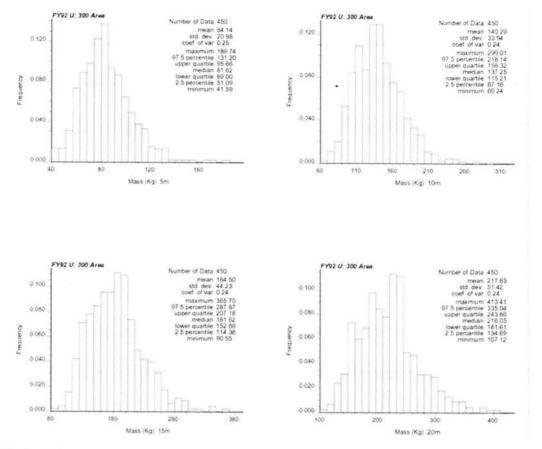


Figure H.15. Histograms of Total Mass in Simulations of FY 1992 Uranium within Sub-Area of Grid 3 (300 Area Plume), Four Thickness Assumptions

Table H.10. Statistics of Total Mass of Simulations of FY 1992 Uranium within Sub-Area of Grid 3 (300 Area Plume), Four Thickness Assumptions

Mass (kg) in Depth	5 m	10 m	15 m	20 m
Mean	84.14	140.29	184.50	217.83
Standard Error	0.99	1.60	2.09	2.43
Median	81.62	137.25	181.62	216.05
Standard Deviation	21.00	33.97	44.28	51.48
Kurtosis	2.12	1.41	0.82	0.56
Skewness	0.97	0.82	0.70	0.64
Range	148.15	229.77	275.16	306.29
Minimum	41.59	69.24	90.55	107.12
Maximum	189.74	299.01	365.70	413.41
Count	450	450	450	450
97.5 th Percentile	130.79	218.10	287.49	334.90
2.5 th Percentile	51.12	87.24	114.49	134.82
Confidence Level of Mean (95.0%)	1.95	3.15	4.10	4.77

Distribution

No. of Copies		No. of Copies			
ONSITE			8	Fluor Hanford, Inc.	
2	DOE Office of River Protection			J. V. Borghese	E6-35
	R. M. Yasek	H6-60		F. M. Coony B. H. Ford	E6-35
	R. W. Lober	H6-60		T. W. Fogwell	E6-35
	K. W. Looci	110-00		R. Jackson	E6-35 E6-35
9	DOE Richland Operations Office			V. J. Rohay	E6-35
	202 Inchiana Operations Office			L. C. Swanson	E6-35
	B. L. Charboneau	A6-33		M. E. Todd-Robertson	E6-35
	B. L. Foley	A6-38		W. D. Todd Robertson	150-55
	J. P. Hanson	A5-13		Stoller	
	R. D. Hildebrand	A6-38			
	J. G. Morse	A6-38		R. G. McCain	B2-62
	K. M. Thompson	A6-38			
	S. H. Wisness	A3-04	47	Pacific Northwest National Labor	atorv
	DOE Public Reading Room (2)	H2-53			•
				R. L. Aaberg	K3-54
5	Bechtel Hanford Inc.			C. Arimescu	K6-04
				M. P. Bergeron	K9-36
	P. G. Doctor	H9-01		B. N. Bjornstad	K6-81
	K. R. Fecht	H9-04		R. W. Bryce	E6-35
	K. A. Gano	H6-60		A. L. Bunn	K6-85
	J. K. Linville	H0-23		K. J. Cantrell	K6-81
	S. G. Weiss	H0-23		Y. J. Chien	K6-81
				R. L. Dirkes	K6-75
9	CH2M HILL Hanford Group, Inc	•		J. L. Downs	K6-85
				D. W. Engle	K5-12
	F. J. Anderson	E6-35		P. W. Eslinger	K6-04
	A. J. Knepp	H6-03		M. J. Fayer	K9-33
	M. N. Jarayssi	H6-03		E. J. Freeman	K9-36
	F. M. Mann	E6-35		M. D. Freshley	K9-33
	W. J. McMahon	E6-35		G. W. Gee	K9-33
	C. W. Miller	H6-62		T. J. Gilmore	K6-81
	D. A. Myers	E6-35		D. G. Horton	K6-81
	C. D. Wittreich	H6-62		C. T. Kincaid	K9-33
	M. I. Wood	H8-44		G. V. Last (5)	K6-81
2	Flyor Fodorol Comicos			C. A. LoPresti	K5-12
2	Fluor Federal Services			W. J. Martin	K6-81
	R. Khaleel	E6 17		T. B. Miley	K6-04
		E6-17		C. J. Murray	K6-81
	R. J. Puigh	E6-17		B. A. Napier	K3-54
				W. E. Nichols	K9-33

No. of Copies			
G. W. Patton	K6-75	M. B. Triplett	K6-04
J. V. Ramsdell, Jr.	K3-54	P. D. Thorne	K9-33
S. P. Reidel	K6-81	A. L. Ward	K9-33
M. C. Richmond	K9-33	M. D. White	K9-36
R. G. Riley	K6-96	M. D. Williams	K9-36
M. L. Rockhold	K9-36	S. K. Wurstner	K9-36
R. J. Serne	P7-22	S. B. Yabusaki	K9-36
D. L. Strenge	K3-54	Hanford Technical Library (2)	H2-53

Vadose Zone Hydrogeology Data Package for the 2004 Composite Analysis

G. V. Last G. W. Gee
E. J. Freeman W. E. Nichols
K. J. Cantrell B. N. Bjornstad
M. J. Fayer D. G. Horton

July 2004

Prepared for the U.S. Department of Energy under Contract DE-AC06-76RL01830

DISCLAIMER

This report was prepared as an account of work sponsored by an agency of the United States Government. Neither the United States Government nor any agency thereof, nor Battelle Memorial Institute, nor any of their employees, makes any warranty, express or implied, or assumes any legal liability or responsibility for the accuracy, completeness, or usefulness of any information, apparatus, product, or process disclosed, or represents that its use would not infringe privately owned rights. Reference herein to any specific commercial product, process, or service by trade name, trademark, manufacturer, or otherwise does not necessarily constitute or imply its endorsement, recommendation, or favoring by the United States Government or any agency thereof, or Battelle Memorial Institute. The views and opinions of authors expressed herein do not necessarily state or reflect those of the United States Government or any agency thereof.

PACIFIC NORTHWEST NATIONAL LABORATORY

operated by

BATTELLE

for the

UNITED STATES DEPARTMENT OF ENERGY

under Contract DE-AC06-76RL01830

Printed in the United States of America

Available to DOE and DOE contractors from the Office of Scientific and Technical Information, P.O. Box 62, Oak Ridge, TN 37831-0062; ph: (865) 576-8401

pn: (865) 5/6-8401 fax: (865) 576-5728 email: reports@adonis.osti.gov

Available to the public from the National Technical Information Service, U.S. Department of Commerce, 5285 Port Royal Rd., Springfield, VA 22161 ph: (800) 553-6847

fax: (703) 605-6900 email: orders@ntis.fedworld.gov online ordering: http://www.ntis.gov/ordering.htm



Vadose Zone Hydrogeology Data Package for the 2004 Composite Analysis

G. V. Last

G. W. Gee

E. J. Freeman

W. E. Nichols

K. J. Cantrell

B. N. Bjornstad

M. J. Fayer

D. G. Horton

July 2004

Prepared for the U.S. Department of Energy under Contract DE-AC06-76RL01830

Pacific Northwest National Laboratory Richland, Washington 99352

Executive Summary

The U.S. Department of Energy is required to conduct a composite analysis of active and planned low-level radioactive waste disposal facilities associated with the Hanford Site. The original composite analysis was completed in 1998; however, it must be revised in 2004 to address a number of revisions to waste site information, updated performance assessments and environmental impact statements (EIS), changes in inventory estimates, and changes in the definition of offsite receptors.

This data package documents the technical basis for selecting physical and geochemical parameters and input values that will be used in vadose zone modeling for the 2004 Composite Analysis. This work was conducted as part of the Characterization of Systems Task of the Groundwater Remediation Project (formerly the Groundwater Protection Program) managed by Fluor Hanford, Inc., Richland, Washington.

This data package describes the geologic framework, the physical, hydrologic, and contaminant transport properties of the geologic materials, and deep drainage (i.e., recharge) estimates, building on the general framework developed for the initial assessment conducted using the System Assessment Capability (SAC). The general approach for this work was to update and provide incremental improvements over the previous SAC data package completed in 2001. As with the previous SAC data package, much of the data and interpreted information were extracted from existing documents and databases. Every attempt was made to provide traceability back to the original source(s) of the data or interpretations.

Kincaid et al. (2004) identified 1,046 waste sites from the Waste Information Data System (WIDS) sites and several existing and future storage sites for inclusion in the 2004 Composite Analysis, with analyses to be conducted on a site-by-site basis whenever inventory and release data permit. The complexity of this assessment, together with the lack of detailed characterization data and/or understanding of some of the less dominant fine-scale fate and transport processes necessitates simplification of the site features, release events, and the contaminant fate and transport processes to those factors considered most dominant. The dominant factors affecting transport of contaminants through the vadose zone include: 1) waste inventory and release estimates, 2) estimates of deep drainage (recharge), 3) the hydrogeologic profiles and properties of the vadose zone affecting aqueous phase advection and dispersion, and 4) estimates of geochemical reactions (e.g., sorption) affecting the retardation of contaminants. The last three of these data types are addressed by this data package. The first one, waste inventory and release estimates, is addressed in the inventory and release model data packages.

The 2004 Composite Analysis will, in general, use a one-dimensional vadose zone model, configured to account for lateral spreading, and in selected cases, conditioned against multi-dimensional model results (Kincaid et al. 2004). Waste sites were grouped into a number of geographic areas assumed to

⁽a) Originally 974 of 2,730 Waste Information Data System (WIDS) sites were identified for inclusion in the 2004 Composite Analysis. Further work identified 48 more waste sites bringing the total to 1,022. Subsequent reviews identified an additional 24 sites that have been included, many of which account for offsite transfers of waste and nuclear material. This brings the total to 1,046.

have similar hydrogeologic structure and properties. Hydrogeologic units were identified and their thickness ranges specified for each of these hydrogeologic provinces. To account for uncertainty in the model parameters, a stochastic distribution was developed for each process model parameter for each hydrogeologic unit.

The vadose zone hydrostratigraphic profiles and hydrogeochemical property distributions for the 2004 Composite Analysis are represented by 26 generalized one-dimensional vertical columns representing 17 general geographic areas and 9 site-specific locations. Each hydrostratigraphic profile (template) was configured with the hydraulic and geochemical parameters necessary to simulate the flow and transport through the vadose zone using the Subsurface Transport Over Multiple Phases (STOMP) code. As many as five variations of a single hydrostratigraphic template were incorporated to more accurately represent the depth of waste release, the thickness of the vadose zone beneath the point of release, and variations in contaminant distribution coefficients (K_d values) associated with different waste chemistry designations. Each template consists of a few major hydrostratigraphic units that are horizontally layered with constant thicknesses, and are homogeneous and isotropic. Hydraulic and geochemical parameters for each hydrostratigraphic unit are represented by stochastic distributions to facilitate sensitivity and uncertainty analyses.

This data package is a compilation of the available data to support a composite analysis of Hanford's impact. As site characterization is completed at waste sites and as investigations into contaminant behavior are completed, the uncertainty in this information will be reduced and, as a result, the uncertainty in future estimates of impact will be reduced.

Acknowledgments

The authors would like to acknowledge Thomas W. Fogwell and the Groundwater Remediation Project managed by Fluor Hanford, Inc. for supporting this work. We would like to thank Raziuddin Khaleel (Fluor Federal Services), and Charles T. Kincaid, Christopher J. Murray, Stephen P. Reidel, and Robert W. Bryce for their technical reviews. The authors would also like to thank Anderson L. Ward for his technical support throughout the completion of this work, and Christopher A. Newbill for preparation of the site location map. We would also like to thank Launa F. Morasch for her technical editorial support, and Lila M. Andor and the rest of the Publication Design team for their support in producing this document.

Contents

Exec	utive	Summa	ry	iii	
Ackı	nowle	dgments	S	v	
1.0				1.1	
	1.1	Purpo			
	1.2	-	and Approach		
2.0		_			
	2.1	Conce	eptual Model of the Hanford Site Vadose Zone		
		2.1.1	Features		
		2.1.2	Events		
		2.1.3	Processes		
	2.2		tainty and Unresolved Technical Issues		
		2.2.1	Property Representation		
		2.2.2	Effects of Scale		
		2.2.3	Spatial and Temporal Resolution of Site Data		
		2.2.4	Preferential Flow		
		2.2.5	Temperature and Density Effects		
		2.2.6	Geochemical Processes		
	2.3	Techn	ical Basis and Approach for Vadose Zone Modeling		
		2.3.1	Features		
		2.3.2	Events	2.26	
		2.3.3	Processes		
	2.4	Imple	mentation	2.27	
		2.4.1	Hydrogeologic Profiles	2.28	
		2.4.2	Deep Drainage Rates	2.29	
		2.4.3	Geochemical Reactions	2.30	
		2.4.4	Interaction with the Inventory, Release, and Groundwater Modules	2.30	
3.0	Data Compilation				
	3.1	Hydro	Stratigraphy	3.1	
	3.2	Hydro	ostratigraphic Templates	3.3	
		3.2.1	Waste Site Type (reflecting the depth of waste injection)	3.3	
		3.2.2	Geographic and Site-Specific Areas Designations		
		3.2.3	Waste Chemistry Groupings (for assigning K_d ranges)	3.4	
		3.2.4	Hydrostratigraphic Template Designations	3.8	
4.0	Inpu	ıt Param	eters	4.1	
	4.1	4.1 Hydrostratigraphy			
	4.2	Hydra	ulic Properties	4.3	
		4.2.1	Site-Wide Hydraulic Property Distributions	4.7	
		4.2.2	Site-Specific Hydraulic Property Distributions	4.9	
		4.2.3	Application to Vadose Zone Simulations	4.9	
		4.2.4	Transport Parameters	4.11	

	4.3	Contan	ninant Distribution Coefficients	4.12
		4.3.1	Tritium	4.14
		4.3.2	Carbon-14	4.14
		4.3.3	Chlorine-36 (as chloride)	4.16
		4.3.4	Selenium-79 (as selenate)	4.16
		4.3.5	Strontium-90	4.17
		4.3.6	Technetium-99 (as pertechnetate)	4.17
		4.3.7	Iodine-129 (as iodide)	4.17
		4.3.8	Cesium-137	4.17
		4.3.9	Europium-152	4.18
		4.3.10	Uranium	4.18
		4.3.11	Neptunium-237	4.18
	4.4	Hydrostratigraphic Templates		4.18
		4.4.1	Assignment of Waste Chemistry Types	4.19
		4.4.2	Facility Location, Dimensions, and Wetted Area	4.19
	4.5	Rechar	ge Estimates	4.21
		4.5.1	Natural and Disturbed Soil	4.21
		4.5.2	Surface Barriers	4.23
		4.5.3	Probability Distribution Functions	4.26
		4.5.4	Integrated Drainage Calculations	4.27
		4.5.5	Recharge Classes	4.29
5.0	Conc	clusions	and Recommendations	5.1
6.0	Refe	rences		6.1
Ann	endix	A – Hvd	rostratigraphic Templates	A .1
		•	raulic Property Distributions.	B.1
		•	olution of Discrepancies in the System Assessment Capability Vadose Zone	
• •			del for the BC Cribs and Trenches	C.1
Ann	endix i	D – Surf	ace Barrier Degradation	D 1

Figures

2.1	General Vadose Zone Conceptual Model Concepts after Caggiano (1996).	
	Note that the geologic nomenclature varies from that used today.	2.2
2.2	Process Relationship Diagram of Vadose Zone Flow and Transport	2.3
2.3	Generalized West-to-East Geologic Cross Section Through the Hanford Site	
	(after Hartman 2000)	2.7
2.4	Photograph of a Typical Clastic Dike as Found at the U.S. Ecology	
	Site in Central Hanford (after Fecht et al. 1999)	2.8
2.5	Schematic of Vadose Zone Implementation Model for the Composite Analysis	2.28
3.1	Location of Geographic Areas Represented by a Single Generalized	
	Stratigraphic Column	3.2
3.2	Schematic of One-Dimensional Vadose Zone Simulation	3.3
4.1	Formation Specific Water Retention Curves for the Site-Wide Distribution	4.7
4.2	Formation Specific Hydraulic Conductivity Curves for the Site-Wide Distribution	4.8
4.3	Formation Specific Hydraulic Conductivity Curves Versus Saturation for the	4.8

Tables

2.1	Options for the Composite Analysis (after the Preliminary Concepts Document) ^(a)	2.25
3.1	Waste Site Type Designations Used in the Hydrostratigraphic Template Codes	3.4
3.2	Geographic Area Designations Used in the Hydrostratigraphic Template Codes	3.5
3.3	Site-Specific Area Designations Used in the Hydrostratigraphic Template Codes	3.5
3.4	Waste Stream Designation and Assumed Compositions for Determination of	
	K _d Values	3.7
3.5	Waste Chemistry Designations Used in the Base Template Codes	3.8
3.6	General Hydrostratigraphic Templates for Each Geographic Area	3.9
3.7	Site-Specific Templates Established for a Few Key Facilities	3.11
4.1	Sources of Hydrogeologic Data for the Seventeen Geographic	
	Areas to be Analyzed	4.2
4.2	Hydrostratigraphic Units Used in this Study	
	(after DOE 2002 and Lindsey 1996)	4.3
4.3	Description of Hydraulic-Property Soil Classes	4.4
4.4	Statistical Mean Values for Site-Wide Samples	4.6
4.5	Statistical Mean Values for BC-Crib Samples	4.6
4.6	Statistical Mean Values for U1 & U2 Samples	4.6
4.7	Statistical Mean Values for 200-ZP-1 Samples	4.7
4.8	Statistical Mean Values for 200 West Area Samples	4.10
4.9	List of Contaminants of Concern to be Included in the 2004	
	Composite Analysis (Kincaid et al. 2003)	4.13
4.10	K _d Ranges by Waste Chemistry/Source Category	4.15
4.11	Default Surface Areas	4.20
4.12	Estimated Recharge Rates for Predominant Soil Types and Sediment	
	with a Shrub-Steppe Plant Community	4.22
4.13	Estimated Recharge Rates for Soil Types and Sediment Without Vegetation	4.22
4.14	Estimated Recharge Rates by Soil Type/Sediment and Vegetation	
	Condition in Each Hanford Area. Significant secondary soil types	
	and their associated recharge estimates are shown in parentheses	4.24
4.15	Barrier Design Life and Estimated Recharge Rates for Barrier Tops	4.25
4.16	Initial Side Slope Recharge Rates for Hanford Site Climate Conditions	4.25
4.17	Estimated Recharge Rates for Baseline Soil Conditions	4.29
4.18	Estimated Recharge Rates for Disturbed Conditions and Sensitivity Tests	4.30
4.19	Estimated Recharge Rates for Surface Barrier Components	4.31
4.20	Estimated Recharge Rates for Surface Barriers with Side Slopes	
	and $r_{bs} = 3.0 \text{ mm/yr}$	4.31
4.21	Estimated Recharge Rates for Surface Barriers with Side Slopes	
	and r_{bs} = 42.0 mm/yr	4.32

1.0 Introduction

A composite analysis is required by U.S. Department of Energy (DOE) Order 435.1 to ensure public safety through the management of active and planned low-level radioactive waste disposal facilities associated with the Hanford Site (DOE M 435.1-1). The original composite analysis (Kincaid et al. 1998) must be revised and submitted to DOE Headquarters (DOE-HQ) in 2004 because of revisions to waste site information in the 100, 200, and 300 Areas, updated performance assessments and environmental impact statements (EIS), changes in inventory estimates for key sites and constituents, and a change in the definition of offsite receptors.

Kincaid et al. (2004) describe the technical scope of the 2004 Composite Analysis for the Hanford Site and the approach to perform this analysis. It will be a site-wide analysis, considering final remedial actions for the Columbia River corridor and the Central Plateau and will be a companion to waste-specific and site-specific assessments. The 2004 Composite Analysis also will provide supporting information on a regional or site-wide basis for use in important Hanford assessments and decisions such as the *Comprehensive Environmental Response*, *Compensation*, and *Liability Act* (CERCLA) 5-year review in 2005, tank closure decisions, decisions on final groundwater remedies for the 200 Areas, decisions on final groundwater remedies for the 100 Areas, and the Columbia River corridor final record of decision.

Beginning in fiscal year (FY) 2003, the DOE Richland Operations Office (DOE-RL) initiated activities, including the development of data packages, to support the 2004 Composite Analysis. This report describes the data compiled in FY 2003 to support vadose zone modeling for the 2004 Composite Analysis. This work was conducted as part of the Characterization of Systems Task of the Groundwater Remediation Project (formerly the Groundwater Protection Program) managed by Fluor Hanford, Inc., Richland, Washington.

1.1 Purpose

The purpose of this data package is to summarize the conceptual understanding of flow and transport through the vadose zone (i.e., the conceptual model), describe how this understanding will be simplified for numerical simulation as part of the 2004 Composite Analysis (i.e., implementation model), and finally to provide the input parameters needed for the vadose zone simulations.

1.2 Scope and Approach

The scope of this data package covers the geologic framework, the physical, hydrologic, and contaminant transport properties of the geologic materials in the vadose zone, and estimates of deep drainage (i.e., recharge). This data package builds on the general framework developed for the initial assessment conducted using the System Assessment Capability (SAC) as presented in:

 Preliminary System Assessment Capability Concepts for Architecture, Platform, and Data Management - Appendix C, Vadose Zone Conceptual Model (http://www.hanford.gov/cp/gpp/modeling/sacarchive/App%20C.pdf) • Draft 2001 SAC Data Package, Appendix C - Vadose Zone Data for Initial Assessment Performed with System Assessment Capability (Revision 0) (http://www.hanford.gov/cp/gpp/modeling/sacarchive/dp_vadose.pdf).

The general approach for this work was to update and provide incremental improvements over the previous 2001 data package. As with the previous SAC data package, much of the data and interpreted information were extracted from existing documents and databases. Every attempt was made to provide traceability back to the original source(s) of the data or interpretations.

2.0 Background

The vadose zone is the hydrogeologic region that extends from the soil surface to the water table (DOE 1998). At the Hanford Site, the vadose zone ranges in thickness from less than 1 meter along the river in the 100 and 300 Areas to more than 100 meters on the Central Plateau in the center of the Hanford Site. At discrete locations, the vadose zone contains waste inventories from past waste disposal practices (e.g., direct liquid waste disposal to the ground via engineered facilities) and from unplanned releases (e.g., spills and tank leaks).

The geologic framework of the vadose zone is very complex with a high degree of heterogeneity and anisotropy in its physical, hydrologic, and geochemical properties. This complex hydrogeochemical framework, together with waste water and meteoric water fluxes lead to highly complex three-dimensional movement of moisture and contaminants through the vadose zone. Wilson et al. (1995) describe flow within the vadose zone as dynamic and characterized by periods of unsaturated flow at varying degrees of partial saturation punctuated by episodes of preferential, saturated flow in response to hydrologic events or releases of liquids.

This section summarizes our conceptual understanding of flow and transport through the Vadose Zone and the technical basis and approach for modeling the Vadose Zone for the Composite Analysis. Conceptual models are evolving hypotheses that identify the important features, events, and processes controlling fluid flow and contaminant transport at a specific field site and in the context of a specific problem. Looney and Falta (2000) further describe a conceptual model as answering the question "How do we believe the system actually operates?" The conceptual model is one of the key initial elements in the overall modeling process. Once the site-specific problem has been defined and the important features, events, and processes conceptualized, quantitative descriptions can be prepared and implemented. Field and laboratory data are used to provide the input data, as well as to calibrate and independently test the predictive capabilities of the model. Of particular interest to this data package are the subsurface geologic, hydraulic, and geochemical parameters and the deep drainage estimates that control flow and transport through the vadose zone.

2.1 Conceptual Model of the Hanford Site Vadose Zone

Conceptual models of the vadose zone at the Hanford Site have been developed from information on the geology, geochemistry, and hydrologic regime as well as the distribution and movement of waste in the subsurface. Most of the information has been obtained from borehole drilling through sediment sampling and analysis and geophysical logging. This has provided a considerable amount of information about the lithology and stratigraphy, but a more limited amount of hydrologic and geochemical information has been obtained. These investigations into the vadose zone have traditionally been at or near the waste disposal sites; however, a few areas that represent background conditions or provide representative test sites have also been studied. The integrated knowledge from these previous studies and ongoing work provides a reasonable conceptual understanding of the geologic, hydraulic, and geochemical controls on contaminant movement and distribution within the vadose zone of the Hanford Site (DOE 1999). Figure 2.1 illustrates some of these controls. However, there are still many outstanding issues, some of which require additional study and some of which may never be completely resolved.

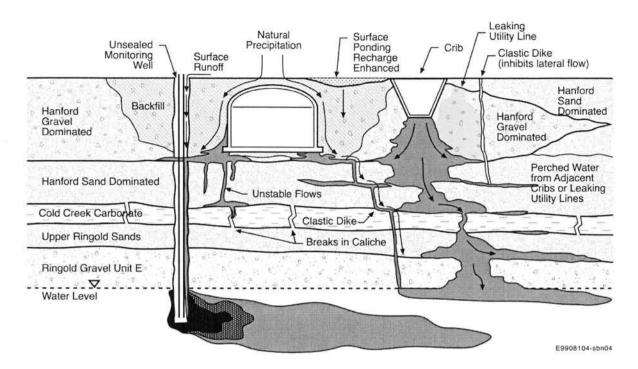


Figure 2.1. General Vadose Zone Conceptual Model Concepts after Caggiano (1996). Note that the geologic nomenclature varies from that used today.

The Preliminary System Assessment Capability Concepts for Architecture, Platform and Data Management, Appendix C^(a) describes the conceptual models of vadose zone flow and transport and the preferred approach (and the rationale behind it) used for representing vadose zone transport in the initial assessments conducted using SAC. A common process to define the modeling requirements for a particular assessment is to break the conceptual model down into potentially relevant factors (i.e., features, events, and processes [FEPs]) and to logically screen and select the factors that should be included in the assessment (Last et al. 2004b). The process of identifying, classifying, and screening these factors is often called FEP analysis (NEA 2000) or FEP analysis methodology (Bailey and Billington 1998).

Kincaid's *Candidate Sets Report*^(b) and Soler et al. (2001) provide comprehensive compilations of the 1) features (the structure and transport properties of the various pathways), 2) events (e.g., recharge, source releases, etc.), and 3) processes (the fate and transport processes/mechanisms, including driving forces) considered potentially relevant to contaminant flow and transport within the vadose zone beneath the Hanford Site. Last et al. (2001) developed the process relationship diagram as a tool to illustrate the interrelationships between factors and to facilitate analysis/screening of the dominant versus subordinate

 ⁽a) Groundwater/Vadose Zone Integration Project Preliminary System Assessment Capability Concepts for Architecture, Platform, and Data Management. September 30, 1999. http://www.hanford.gov/cp/gpp/modeling/sacarchive/9-30rpt.pdf

⁽b) Kincaid CT et al. June 25 1999. Candidate Sets Report. http://www.hanford.gov/cp/gpp/modeling/sacarchive/candsets.pdf

factors of a given conceptual model. Figure 2.2 illustrates the main features and processes potentially effecting flow and transport within the vadose zone.

The following sections (taken from Preliminary System Assessment Capability Concepts for Architecture, Platform, and Data Management - Appendix C, Vadose Zone Conceptual Model)^(a) describe

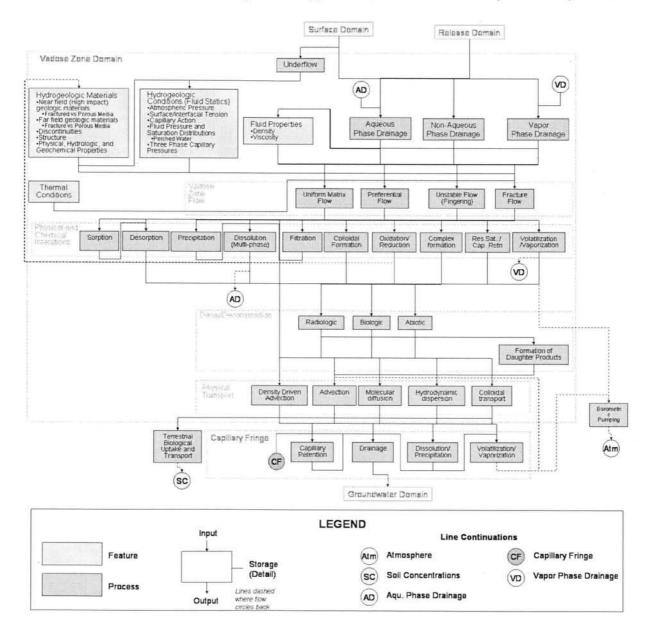


Figure 2.2. Process Relationship Diagram of Vadose Zone Flow and Transport

 ⁽a) Preliminary System Assessment Capability Concepts for Architecture, Platform, and Data Management -Appendix C, Vadose Zone Conceptual Model (http://www.hanford.gov/cp/gpp/modeling/sacarchive/App%20C.pdf)

these important features, events, and processes, and identifies those factors that are considered most dominant and have been selected as study sets for numerical representation (modeling) in the 2004 Composite Analysis.

2.1.1 Features

The primary features relevant to the vadose zone flow and transport include the hydrogeologic materials (and their physical, hydraulic, and geochemical properties); subsurface conditions (e.g., fluid statics and thermal conditions); and fluid properties. Other features relevant to the vadose zone conceptual model such as climate and weather statistics, terrestrial ecology, and projected land use are not specifically discussed here. Instead, the reader is referred to (Neitzel et al. 2003) for general discussions of these specific features. Some aspects of the climate and weather phenomena are discussed later as they relate to precipitation, run-off, and infiltration events.

There is a significant amount of hydrogeologic data available for the Hanford Site, primarily from borehole drilling in the vicinity of waste disposal operations. Interpretation of the geologic data are presented in numerous reports, including Delaney et al. (1991); Lindsey (1992, 1995); Lindsey et al. 1992a, b; Lindsey and Jager 1993; Hartman and Peterson (1992); Peterson et al. (1996); DOE (1993a, 1994); Thorne et al. (1993, 1994); Hartman (2000); Williams et al. (2000); Williams et al. (2002); and DOE (2002).

The thickness of the vadose zone varies from less than 1 meter along the river in the 100 and 300 Areas to more than 100 meters beneath the Central Plateau. The vadose zone lies mostly within cataclysmic flood deposits of the Hanford formation, but in places such as 200 West Area and portions of the 100 Areas it extends into the underlying Cold Creek unit, and/or the upper portions of the Ringold Formation. The physical structure (e.g., geology, hydrologic properties, and geochemical properties) of the geologic framework and its principal transport pathways is complex with a high degree of heterogeneity and anisotropy. To capture some of the site-wide variability in these features, this discussion is broken into three general physiographic areas (the 100, 200, and 300 Areas). While other selected areas away from these focus areas, such as areas representative of background conditions and areas that have the potential to become contaminated in the future, are also important to the general vadose zone technical element, they are not specifically discussed here.

2.1.1.1 100 Areas

The average thickness of the vadose zone in the reactor areas ranges from 6 meters (100-F Area) to over 30 meters (100-B/C Area) with each reactor area being slightly different. During operations, groundwater mounding reduced the thickness of the vadose zone by 6 to 9 meters directly under the retention basins or other liquid-waste disposal facilities.

Hydrogeologic Materials. The hydrogeologic framework of the vadose zone is complex; however, locally within the 100 Areas, it can be divided into two primary hydrostratigraphic units: 1) the gravel-dominated facies association of the Hanford formation and 2) the conglomeratic member of Wooded Island, Unit E, of the Ringold Formation (DOE 2002; Peterson et al. 1996; Hartman and Lindsey 1993; Lindsey 1993a, b; Lindsey and Jaeger 1993). The Ringold Formation makes up the lower portion of the

vadose zone at the 100-K, 100-N, and the 100-D Areas. It is only partially present in the 100-B/C Area and not present in the 100-H and 100-F Areas. The Hanford formation extends from the surface to just above the water table when the Ringold Formation is present. The Hanford formation extends beneath the water table and makes up the unconfined aquifer in the 100-H and 100-F Areas.

The Ringold Formation Unit E is a fluvially deposited pebble-to-cobble conglomerate with a sandy matrix. It is characterized by complex interstratified beds and lenses of sand and gravel with variable degrees of cementation.

The gravel-dominated facies of the Hanford formation occasionally exhibits an open framework texture composed of uncemented, clast-supported pebble, cobble, and boulder gravel with a coarse-grained sandy matrix and minor sand and silt interbeds or stringers. The clast size decreases in the lower portion of the Hanford formation. The Hanford formation is generally less cemented and more poorly sorted than the Ringold Formation and typically contains a higher percentage of angular basaltic detritus.

Although clastic dikes have been observed in the vadose zone beneath the 100 Areas (Fecht et al. 1999), because of their limited areal distribution and lack of vertical continuity, they may not represent significant preferential pathways. However, these vertical features could represent natural cutoff walls that confine or limit plumes from spreading horizontally during wetting from a waste site; then later, under unsaturated conditions, be more conductive than the surrounding sediments (Murray et al. 2002). The contact between Ringold Unit E and the Hanford formation is important because the saturated hydraulic conductivity for the gravel-dominated sequence of the Hanford formation is one to two orders of magnitude higher than the denser and locally cemented Ringold Unit E. Since hydraulic conductivity varies with the formation, different groundwater level responses could occur where channels now filled with the Hanford formation had been scoured into the Ringold Unit E. These buried channels could become preferential pathways for contaminated groundwater during high river stages.

Hydraulic Properties and Conditions. The physical properties of the vadose zone in the 100 Areas are not well characterized. Peterson et al. (1996) reported saturated hydraulic conductivity, moisture content, specific gravity, and bulk density for samples taken from the single-pass reactor areas. No scaling of hydraulic conductivity based on particle-size distribution was done for that report. Khaleel and Relyea (1997) published moisture retention data for the 100-D, 100-F, and 100-H Areas. In the 100 N Area, Connelly et al. (1991) collected 10 surface samples for moisture retention data and DOE (1996a) collected four samples each from boreholes 199-N-108A and 199-N-109A. The measured physical properties for these samples vary widely reflecting the heterogeneity of the vadose zone. These data are recorded on the catalog of vadose zone flow parameters for the Hanford Site (Freeman et al. 2002).

The large volume of liquid discharges during operations created water table mounds 6 to 9 meters above the nominal water table under the retention basins and other liquid disposal facilities. Volumetric moisture content found in sediment under the 100-N Area liquid waste disposal facilities (DOE 1996a) appear to be high for the given sediment type and natural recharge rate. This suggests these soils are still draining.

Geochemical Properties and Conditions. Results from the geochemical characterization studies in the 100 Areas show a contaminant zoning (chromatographic) effect in the vadose zone. For radionuclides and inorganic contaminants that are not adsorbed (i.e., tritium, nitrate), the large releases of water to the vadose zone at the retention basin and liquid waste disposal facilities quickly pushed these contaminants through the vadose zone, into the unconfined aquifer, and subsequently out to the Columbia River. Crews and Tillson (1969), using iodine-131 isotopic analysis, estimated the travel time to the Columbia River from 1301-N liquid waste disposal facility to be approximately 10 days during active disposal.

Contaminants that show moderate adsorption such as strontium-90 show differential distribution (i.e., chromatographic zoning) within the vadose zone. Serne and LeGore (1996) examined characterization data from 12 boreholes within the 100-N Area and found that strontium-90 in the vadose zone is bound to sediment directly underneath the liquid waste disposal facilities in a relatively thin layer at depths that correspond to the elevated water table formed during operations. Serne and LeGore (1996) also reported the average bulk distribution coefficient (K_d) for strontium-90 to be 15 mL/g for these sediments. Contaminants with strong adsorption such as cobalt-60, cesium-137, and plutonium-239/240 remained within 1 meter of the bottom of the disposal facility. Contaminated sediment that is now part of the vadose zone should be considered a source term for further downward migration to the water table.

Further complicating the release of contaminants from the vadose zone in the 100 Areas is the seasonal and diurnal fluctuations of the Columbia River. A high river stage can cause the water table to rise into sediment containing higher concentrations of contaminants. Additionally, the chemistry changes caused by the constant re-wetting of the soil due to diurnal fluctuations could affect how the contaminants are released from the vadose zone (Petersen and Connelly 2001).

2.1.1.2 200 Areas

The 200 East and 200 West Areas are located on the Central Plateau of the Hanford Site. The vadose zone beneath the 200 Areas ranges in thickness from about 50 meters in the western portion of the 200 West Area (beneath the former U Pond) to 104 meters in the southern part of 200 East Area. The stratigraphy of the vadose zone varies significantly across the Cold Creek floodbar making up the Central Plateau. A generalized geologic cross section showing the general stratigraphy through the 200 Areas is shown in Figure 2.3.

Hydrostratigraphy. The geology and hydrology of the 200 Areas have been extensively studied because they contain major sources of groundwater contamination (Hartman 2000). The major stratigraphic units making up the vadose zone include 1) glaciofluvial deposits of the Pleistocene-Age Hanford formation, 2) fluvial and/or eolian deposits and paleosols of the Pliocene/Pleistocene-Age Cold Creek unit, and 3) the fluvial/lacustrine deposits of the Miocene/Pliocene-Age Ringold Formation.

200 West Area. The vadose zone beneath 200 West Area ranges from 50 to 80 meters thick and can be subdivided into six principal hydrostratigraphic units (Lindsey et al. 1992a; Connelly et al. 1992a; Thorne et al. 1993; Williams et al. 2002; DOE 2002). These units include two facies associations of the Hanford formation (gravel-dominated and the sand-dominated), two lithofacies of the Cold Creek unit (the fine-grained, laminated to massive facies, and the coarse to fine-grained carbonate-cemented facies)

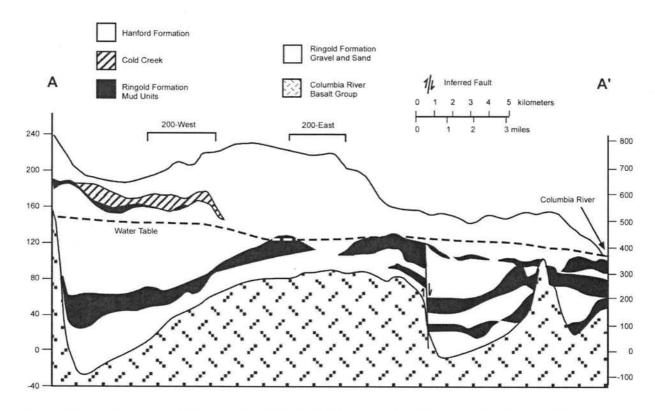


Figure 2.3. Generalized West-to-East Geologic Cross Section Through the Hanford Site (after Hartman 2000)

and two members of the Ringold Formation (the member of Taylor Flat and the member of Wooded Island, Unit E). Not all of these units are present everywhere within the 200 West Area, and as in any depositional system, the thickness, distribution, and continuity of these units can vary significantly from site to site.

Clastic dikes (Figure 2.4) occur as near-vertical sediment-filled structures that cut across bedding planes. Clastic dikes have been observed to form multisided polygonal cells enclosing the host sediment. Individual polygonal cells are bounded by other polygons to form what is described as a honeycomb pattern when viewed from the air (Fecht et al. 1999). Vertically oriented clay skins within clastic dikes could locally act to form an impediment to lateral flow.

Perhaps the most significant feature in the 200 West Area affecting vadose-zone transport is the fine-grained and carbonate-cemented facies of the Cold Creek unit (Rohay et al. 1994), which represents an ancient buried calcic paleosol sequence (Slate 1996, 2000). Because of the cemented nature the Cold Creek unit, it is often considered impervious; however, it is also structurally brittle and, therefore, may contain many fractures that have developed during or since soil development. The degree of cementation varies considerably within the Cold Creek unit so that contaminants could breach the unit through discontinuities in cementation or structure. The Cold Creek unit which contains many weathering products (e.g., oxides and carbonates) may also chemically react with transported wastes with which it comes in contact. Immediately overlying the carbonate-cemented facies of the Cold Creek unit is the




Figure 2.4. Photograph of a Typical Clastic Dike as Found at the U.S. Ecology Site in Central Hanford (after Fecht et al. 1999)

fine-grained, laminated to massive facies (formerly referred to as the "early Palouse soil") which has a relatively high moisture-retention capacity with a corresponding low permeability and would tend to retard the downward movement of moisture and contaminants.

200 East Area. The vadose zone beneath 200 East Area can be subdivided into six principal hydrostratigraphic units, including three units with in the Hanford formation, a fluvial gravel facies of the Cold Creek unit (equivalent to the Pre-Missoula Gravels), and two units belonging to the Ringold Formation (Lindsey et al. 1992b; Connelly et al. 1992b; Thorne et al. 1993; Williams et al. 2000; DOE 2002). The Hanford formation units include 1) an upper gravel-dominated facies, 2) a sand-dominated facies, and 3) a lower gravel-dominated facies. Over most of the 200 East Area the Hanford sand facies lies between the upper and lower gravel-dominated facies (Lindsey et al 1992b; Connelly et al. 1992b). Based on borehole samples, the upper and lower gravel-dominated facies appear to have similar physical and chemical properties. The Ringold Formation in the 200 East Area is, for the most part, eroded away in the northern half of 200 East Area. Here, the Hanford formation lies directly on top of basalt bedrock. With the dropping water table, basalt outcrops above the water table and, thus, is unsaturated beneath the northeastern portion of 200 East Area. Just south of 200 East Area, the water table lies within the Ringold Formation. Because the physical and chemical characteristics of the Ringold Formation, Member of Wooded Island, Unit A and Unit E gravels are similar, and because only a small portion of the vadose zone lies within Unit A, these units can be combined into a single hydrostratigraphic unit.

Clastic dikes have also been observed in the Hanford formation beneath 200 East Area. The vertically oriented clay skins within clastic dikes could locally act to form an impediment to lateral flow. This could then cause ponding (perching) of the water and eventual breakthrough to underlying strata.

Sublinear to anastamosing (braid-stream like) channel-cut scour and fill features occur within the Hanford formation and could act as preferential pathways in the horizontal direction. Other types of heterogeneity are associated with stratigraphic pinch out or offlapping/onlapping of facies.

Both the Ringold and the Hanford formations often contain relatively thin fine-grained stringers that can result in lateral spreading of moisture and slow down the vertical movement of contaminants within the vadose zone. Low-permeability layers, where they exist, often occur as single, relatively thick (meters or more) and continuous layers within the Ringold Formation. Low-permeability layers within the Hanford formation, on the other hand, occur more frequently, yet are relatively thin (0.5 meter or less) and laterally discontinuous. Low-permeability layers within the sand-dominated facies of the Hanford formation are generally thicker and more continuous than those in the gravel-dominated facies. Paleosols and some facies changes (i.e., the contact between fine grained and coarser grained facies) have been observed to be fairly continuous over the range of at least 100 meters and have been found to promote lateral spreading of crib effluent on that same scale.

Hydraulic Properties and Conditions. Accurate predictions of flow and transport in the vadose zone require a detailed characterization of the hydrologic properties and their variability, and estimates of transport parameters such as dispersivity. In particular, data that are essential for quantifying the water storage and flow properties of unsaturated soil include the soil moisture characteristics (i.e., soil moisture content versus pressure head and unsaturated hydraulic conductivity versus pressure head relationships) for sediment in various geologic units.

Data on particle-size distribution, moisture retention, and saturated hydraulic conductivity (K_s) have been cataloged for over 248 samples from throughout the Hanford Site, including 12 locations in 200 East and West Areas (Khaleel and Freeman 1995; Khaleel et al. 1995; Khaleel and Relyea 1997; and Khaleel and Heller 2003). The soil retention data were corrected for gravel content and the main drying curve. The saturated hydraulic conductivity was measured on intact, undisturbed splitspoon sleeve samples. After the data were corrected and cataloged, hydraulic parameters were determined by fitting the van Genuchten soil-moisture retention model to the data.

Macrodispersivity estimates for non-reactive species have been estimated using the Gelhar and Axness (1983) equation where the longitudinal macrodispersivity depends on the mean pressure head. Khaleel (1999) estimated a longitudinal macrodispersivity of about 100 centimeters for the sand-dominated facies of the Hanford formation in 200 East Area. The transverse dispersivities have been estimated as one-tenth of the longitudinal values (Gelhar et al. 1992).

Ward et al. (a) obtained dispersivity estimates via field measurements at a location close to the immobilized low-activity waste site, using potassium chloride (K_{Cl}) as a tracer. Analysis of the data provided dispersivities that ranged from 1.3 to 7.8 centimeters for travel distances ranging from 25 to 125 centimeters. Dispersivity increased with depth to about 0.75 meter, after which it essentially became constant. These estimates are for the Hanford formation, but the transport distance within the vadose

⁽a) Ward AL, RE Clayton and JS Ritter. 31 December 1998. "Hanford Low-Activity Tank Waste Performance Assessment Activity: Determination of In Situ Hydraulic Parameters of the Upper Hanford Formation." In Letter to Dr. Fredrick M Mann from AL Ward dated 31 March, 1999.

zone is indeed of limited extent. Nevertheless, results based on the limited data are consistent with the concept of a scale-dependent dispersivity. Thus, although no data exist on large-scale dispersivities for the vadose zone, it is expected that they will be larger (as is suggested by the longitudinal dispersivity estimate of 100 centimeters) than those based on the small-scale tracer experiment of Ward et al. (a)

Based on a survey of literature, Gelhar (1993) examined the longitudinal vadose zone dispersivities as a function of the scale of the experiment, and found an increase of dispersivity with an increase in scale.

Geochemical Properties and Conditions. The Hanford formation sediment consists of glaciofluvial materials. The mineralogy of this sediment is highly variable depending on grain size. Gravel-dominated sediment tends to have a high degree of rock fragments (mostly basaltic, with some plutonic, metamorphic, and detrital caliche fragments) (DOE 2002). Microprobe analysis of the sand and finer-grained fraction has found it to be dominated by quartz (18 to 67.1% by weight), plagioclase (5.1 to 41.5%) and Microcline (1.8 to 30.1%) (Tallman et al. 1979; Serne et al. 1993; Xie et al. 2003). Other dominant minerals include amphiboles up to 36.6%, pyroxenes up to 27.5%, Mica (Biotite/Illite) up to 13.1%, and calcite up to 6.5% by weight. Smectite clays represent a few weight percent of the bulk sand fraction (3.3 to 5% [Serne et al. 1993]) and generally dominates in the clay fraction (Tallman et al. 1979).

Hanford formation sediment is typified as having low organic carbon content generally <0.1% by weight (Serne et al. 1993) and low-to-moderate cation exchange capacity (2.6 to 7.8 milliequivalents per 100 grams, Serne et al. 1993). The sediment has a slightly basic pH when wetted (Serne et al. 1993 found that the pH of saturation extract ranging from 7.66 to 8.17). Small amounts of detrital calcium carbonate (calcite) are common and can act as a weak buffer.

Much less mineralogy data are available for the Cold Creek unit. Tallman et al. (1979) found that the sediment they referred to as Early "Palouse" Soil are fairly similar in mineralogy (25.3 to 29.4% quartz, 15.1 to 18.2% plagioclase, 15 to 17.8% microcline, 7.9 to 10% amphiboles, 1.3 to 12.5% micas), but generally have higher in calcite (8 to 8.8%), and lack pyroxenes. Bjornstad (1990) found similar results for these fine-grained sediment, but found that the carbonate-rich facies (referred to as the Plio-Pleistocene unit) consisted predominantly of calcium carbonate and/or sedimentary rock fragments, with lesser amounts of quartz and feldspars.

Thin beds of caliche with calcite predominate and variable amounts of ferric oxide exist in the 200 West Area in the Cold Creek unit just above the Ringold Formation.

Xie et al. (2003) found significant differences in electron microprobe and petrographic results between the Hanford and Ringold Formations. The Ringold Formation sediment is generally higher in quartz but lower in plagoclase and pyroxene. Deeper within the Ringold Formation, calcic/ferric oxide cements are often present. The cementing can alter significantly the permeability of the otherwise coarsegrained Ringold sediment.

⁽a) Ward AL, RE Clayton and JS Ritter. 31 December 1998. "Hanford Low-Activity Tank Waste Performance Assessment Activity: Determination of In Situ Hydraulic Parameters of the Upper Hanford Formation." In Letter to Dr. Fredrick M Mann from AL Ward dated 31 March, 1999.

Empirical K_d data describing contaminant adsorption for Hanford formation, Cold Creek unit, and Ringold Formation sediments are fairly well characterized for dilute waste solutions and groundwater (Cantrell et al. 2002, 2003a). Fewer K_d data are available for high ionic strength waste solutions with slightly acidic to slightly basic pH values. A relatively small amount of K_d data exists for the combined high ionic-strength/highly-basic tank liquors for many common radionuclides. These distribution coefficient (K_d) data have been well tabulated by Cantrell et al. (2003a), Kincaid et al. (1998), Serne and Wood (1990), Kaplan and Serne (1995), and Kaplan et al. (1996, 1998). In most instances, adsorption is assumed to be the controlling geochemical process but neutralization of acid waste by the alkaline sediment and neutralization of basic tank waste can cause precipitation of some macro and many minor contaminant species within the sediment pores. Outside the zone of pH neutralization, adsorption is considered to be the dominant contaminant retardation process in the vadose zone.

The geochemical processes that affect contaminant migration and mineral alteration within the vadose zone sediment for both 200 East and 200 West Areas are quite similar. Some subtle changes should be considered as the fine-grained sediment and caliche zone above the Ringold are less prevalent in 200 East Area.

2.1.1.3 300 Area

The vadose zone beneath the 300 Area ranges in thickness from about 15 meters to less than 1 meter along the Columbia River.

Hydrostratigraphy. The geology of the vadose zone consists almost entirely of the Pleistocene Hanford formation with a thin veneer of Holocene eolian sand. Thin portions of the Ringold Formation may also extend above the water table in portions of the site. Schalla et al. (1988) described the eolian sand deposits as ranging from 0 to nearly 4.6 meters thick. Where missing, these deposits are thought to have been removed by construction activities and often replaced by or covered with construction gravel. The geologic contact with the underlying Hanford formation is quite distinct.

Schalla et al. (1988) described the Hanford formation as poorly sorted sandy gravel with some silt and local sand stringers. The upper portion was described as containing pebble to boulder gravel that grows finer with depth. The gravel fraction is described as mainly basaltic in nature with some quartz-rich and metamorphic clasts. The thickness of the Hanford formation varies from 6.4 to 24.7 meters.

Gaylord and Poeter (1991) describe the Hanford formation beneath the 300 Area as consisting predominantly of three lithofacies: gravelly sand, sandy granule to pebble-size gravel, and sandy cobble to boulder-size gravel. They further indicate that finer grained sand facies, comprising only a minor percentage of the 300 Area Hanford formation deposits, are concentrated in the southern part of the area intermixed with the coarse-grained gravel dominated deposits.

In an attempt to define the spatial distribution of hydrologic properties (primarily aimed at the unconfined aquifer) Gaylord and Poeter (1991) broke the 300 Area sediment into four general hydrofacies. These hydrofacies were defined based on grain size and sorting, recognizing the importance of the fine-grained component to hydraulic behavior.

Based on the available geologic information for the 300 Area, the hydrostratigraphy of vadose sediment can be broken into five different units: 1) backfill (or surface cover); 2) eolian sands (if still present at the waste site); 3) sand-dominated Hanford sediment; 4) gravel-dominated Hanford sediment; and 5) gravel-dominated Ringold sediment (if present above the water table). Although these sediments are primarily coarse, it must be recognized that some silt stringers and fine-grained rip up clasts (some over 1 meter in diameter) are present, particularly in the Hanford formation. The location and extent of these stringers is uncertain. It must also be recognized that sedimentary structures (e.g., stratification, grading bedding, forset bedding) impart some degree of heterogeneity and anisotropy in each of the units; however, again there is insufficient data to adequately portray these characteristics.

Hydraulic Properties and Conditions. Schalla et al. (1988) presented the results of physical (e.g., field moisture content, water retention, particle-size analysis) and bulk geochemical analyses of selected samples. The field water content ranged from <2 to nearly 5% by weight.

Geochemical Properties and Conditions. Gaylord and Poeter (1991) also provided whole rock geochemical (via x-ray fluorescence) and rare earth/trace element (inductively coupled plasma/mass spectroscopy [ICP/MS]) analyses for the Hanford and Ringold Formations. These data are similar to those for Central Plateau sediment (Xie et al. 2003). Existing sorption data are rather limited for the 300 Area (Cantrell et al. 2003b), therefore sorption parameters must be derived from an assessment of the waste chemistry and existing sorption values from other Hanford site sediments (similar to the selection process used in the Hanford composite analysis [Kincaid et al. 1998]). Without site-specific geochemical data, values for the geochemical properties (i.e., K_d values) will have to be estimated from the sediment type (e.g., grain-size data and the presence of secondary mineralization like the Fe oxide coatings often found in the Ringold Formation) and waste type. The mineralogy and contaminant adsorption properties of the Hanford formation sediment in the 300 Area are thought to be quite similar to those in the 200 Areas such that the extensive K_d data base (Cantrell et al. 2003b) should be adequate for the 2004 Composite Analysis.

2.1.2 Events

Various events to be considered in the conceptual model include those that are naturally occurring (e.g., meteoric recharge), those that are manmade (e.g., intentional or unintentional contaminant and water releases), those that occur slowly over a long period of time, and those that represent extreme or unusual occurrences (e.g., 500 year storms, volcanism). A brief synopsis of some of the important types of events that should be considered are presented in the following sections.

2.1.2.1 Recharge Events

The long-term natural driving force for flow and transport through the vadose zone is precipitation that has infiltrated below the zone of evaporation and the influence of plant roots. Such water eventually flows to the water table, carrying with it whatever dissolved species may be present. Gee et al. (1992) presented evidence from multiple experiments showing that measurable diffuse natural recharge occurs across the lower elevations of the Hanford Site, with rates ranging from near zero in undisturbed shrubsteppe plant communities to more than 100 mm per year beneath the unvegetated graveled surfaces of tank farms.

The arid climate setting, with cool wet winters and dry hot summers at the Hanford Site dictates that recharge potential is greatest in winter (Gee et al. 1992). During winter months at Hanford, precipitation is greatest and evaporation potential lowest; therefore, precipitation has the greatest chance to infiltrate into the ground. This type of recharge can occur as either diffuse or focused recharge. How much each event contributes is site- and event-dependent. Water runoff from the higher elevations occurs intermittently because of frozen ground and, while infrequent, can be extensive (e.g., Pearce et al. 1969). Cushing and Vaughan (1988) indicate runoff from higher elevations has a 3.8-year return period. Extensive water runoff does not appear prevalent at the Hanford Site between Highway 240 and the Columbia River based on the absence of geomorphic features such as erosion rills and gullies. For undisturbed (natural) sites in the 100 and 200 Areas at Hanford, there is typically gentle terrain and coarse soil that foster diffuse recharge. In contrast, at disturbed waste sites there can, at times, be localized ponding that gives rise to focused flow particularly under conditions of rapid snowmelt. Observations have revealed that local runoff does occur at waste sites when there is a heavy rain, quick snowmelt, or the ground is frozen (e.g., Gee and Hillel 1988; Jones 1989; Ward et al. 1997).

2.1.2.2 Source/Release Events

Another source of water that transports contaminants originates from industrial activities. Historically, millions of gallons of contaminated water were disposed to subsurface infiltration structures and surface ditches and ponds. Such unregulated disposal ceased several years ago. Currently, two facilities are permitted to discharge to the vadose zone: the State-Approved Liquid Disposal (SALD) Facility and the Treated Effluent Disposal Facility (TEDF). Discharges from these facilities are closely monitored and regulated. Numerous discharges of water, collectively called miscellaneous streams, are also permitted but do not need to be monitored unless they exceed certain discharge rates and annual amounts (DOE 1998). These streams include hydrotesting, maintenance, construction, cooling water and steam condensate, sanitary wastes, and storm water control. Also unregulated but possible sources of additional recharge water are roads, road shoulders, parking lots, power and fire lines, and all structures that do not have precipitation controls that fall under the miscellaneous streams permit.

Source events include accidental or intentional discharges of fluids, gases, and contaminants to the environment. Unintentional releases include spills, tank leaks, and distribution pipe leaks. The quantity, quality, duration, and phases of waste or fluid released are generally unknown. These events also include remediation activities that involve the injection of liquid, chemicals, gases, and heat.

2.1.2.3 Discharge/Exit Events

Discharge or withdrawal events include all actions to remove fluids, gases, and contaminants from the environment. These events must be characterized for quantity, quality, duration, and phases of waste or fluid removed. These events include remediation activities such as groundwater pumping, vapor extraction, and heat removal (e.g., cryogenic barriers).

2.1.2.4 Climate Events

A change to a drier and/or warmer climate could result in a sparser plant community, a change in the mix of plant and animal species, increased wind erosion and deposition (e.g., re-activated sand dunes), and changes in natural recharge. The stress of this change could allow non-native plant and animal species to supplant native species.

2.1.2.5 Volcanism

Volcanic activity has the potential to deposit significant quantities of ash. Such deposition could reduce evaporation and plant activity for years, which could increase the natural recharge rate.

2.1.2.6 Seismicity

Earthquakes and other related events, such as fault rupture, landslides, or differential settlement could potential effect the integrity of surface or subsurface structures, potentially impacting recharge and vadose zone transport.

2.1.2.7 Flooding Events

Natural flooding in the Columbia River is predicted to affect low-lying areas along the river but not the 200 Areas. Failure of the upriver dams has the potential to affect the entire Hanford Site. The probable maximum flood in the Cold Creek drainage basin could affect the southwestern portion of the 200 West Area (Skaggs and Walter 1981). Under this scenario, water from the flood would reach the Yakima River.

2.1.2.8 Human Disturbance Events

Human activities are capable of degrading surface covers over waste sites and exposing the waste to increased recharge and more direct contract with the biosphere.

2.1.3 Processes

The primary processes governing flow and transport through the vadose zone are complex and interrelated. These processes depend on the physical and chemical nature of the geologic materials that make up the vadose zone (described above) as well as the types, amounts, and compositions of the fluids that occupy the pore spaces (Looney and Falta 2000, p. 13). At a high level, one can discuss these processes in terms of the mechanisms, rates, and routes by which contaminants move (or are moved) through the vadose zone to the water table (i.e., fluid flow, physical transport, and the capillary fringe) and the fate of the contaminants (i.e., physical and chemical interactions, decay and decomposition).

2.1.3.1 Transport Mechanisms

For the majority of contaminants, movement through the vadose zone is contingent on being dissolved within flowing water (i.e., aqueous phase drainage). The flow of water through the unsaturated soils depends in complex ways on the rate of water infiltration, moisture content of the soil, textural

heterogeneity, and soil hydraulic properties. Infiltrating water provides the primary driving force for downward migration of contaminants. Perched water zones and lateral spreading may develop when water moving downward through the vadose zone accumulates on top of low-permeability soil lenses, highly cemented horizons, or above the contact between a fine-grained horizon and an underlying coarse-grained horizon. Unsaturated hydraulic conductivities may vary by several orders of magnitude depending on the water content of the soils.

Some contaminants (as well as water) are volatile and move in the gas phase. The bulk of this movement is diffusional, but convective flow can occur near the soil surface and near open boreholes in response to barometric changes. Remediation activities (e.g., vapor extraction, thermal treatment) can also affect local convective gas flow.

The geothermal gradient has a small but steady impact on the movement of water upward through the vadose zone. Enfield et al. (1973) used field measurements of temperature and matric potential at a site about 1 km to the south of the 200 East Area to calculate an upward water flux of 0.04 mm per year.

2.1.3.2 Transport Rates

Fluids such as water move through the vadose zone at rates determined by the hydraulic, thermal, and vapor gradients and the relevant properties of the sediment. For many applications, common assumptions include a static air phase, isothermal conditions, and no density effects. With these assumptions, flow rates are calculated using Richards equation with gravity and capillary potential gradients. When these assumptions are not appropriate (e.g., organic liquids, vapor flow, hot saline tank waste), more sophisticated equations must be used to calculate rates.

The rate of recharge at a particular location is influenced by five main factors: climate, soil, vegetation, topography, and springs or streams. Other factors can significantly impact recharge by affecting one or more of the main factors. These other factors include soil development, animal activity, fire, water and wind erosion and deposition, plant community changes, disturbance, and human structures (e.g., roads, buildings). The rate of recharge at each waste site will depend on the design of the surface cover. Plants and animals live within the upper 1 to 2 meters of soil, and some plant roots can reach depths of 3 meters. Surface covers can be designed to protect against such intrusion by including biobarriers, which are layers that resist biotic intrusion. Coarse gravel layers have been shown to be ineffective at preventing root and insect intrusion, but they appear to deter animal intrusion. For thinner cover designs, the biobarrier may be closer to the surface and more susceptible to degradation. Intrusion of surface covers by plants and animals can create macropores that could become conduits for surface water to flow into the soil much deeper than expected. Inadvertent intrusion by humans can result in surface depressions that could become areas of focused recharge when surface runoff occurs.

Some of the liquids that were disposed or leaked to the vadose zone had properties that differed significantly from the properties of pure water. Because their properties differed from those of water, their rate and route of movement through the vadose zone may differ from those of water. The specific gravity of waste that has leaked from single-shell tanks ranged from 1.1 to 1.65, which could enhance the transport of contaminants. Increased density has been demonstrated to elongate contaminant plumes

vertically and reduce lateral spreading caused by stratigraphic variations in hydraulic properties (Ward et al. 1997). The properties of these fluids will change as contaminants are diluted, sorbed, or the fluid evaporates into the sediment air space.

Organic fluids were also disposed at Hanford. The movement of these fluids through the vadose zone and groundwater aquifer is complex because it involves flow in multiple phases: the organic liquid phase, the dissolved phase in water, and the vapor phase in the vadose zone air space. The movement of organic fluids can be enhanced if their density is much higher than the density of water. That is the case for the primary organic fluid contaminant at Hanford - the dense nonaqueous phase liquid, carbon tetrachloride. Between 1955 and 1973, roughly 577 to 922 metric tons of carbon tetrachloride was disposed to three subsurface infiltration facilities at the Hanford Site (Rohay et al. 1994). The current groundwater plume containing concentrations above 0.5 mg/L covers an area of about 11 square kilometers. Soil-vapor extraction and pump-and-treat activities have been employed to prevent further movement of the plume and reduce contaminant mass. Efficiencies of the vapor extraction activities have decreased. The pump-and-treat activities may be having an impact, because the extent of the plume has not increased. The behavior of carbon tetrachloride in the subsurface and in the vadose zone is poorly understood and requires additional characterization and assessment to determine the important processes governing its fate and transport.

The rate of gas movement in the vadose zone will be affected by the magnitude of any temperature gradients. The vadose zone across the entire Hanford Site experiences temperature changes that arise from the diurnal and seasonal temperature changes at the soil surface. The magnitude of the temperature changes diminishes with depth; at 10 meters, the seasonal change appears to be less than 1°C. Near-surface temperatures appear to have a minimal effect on recharge rates if the rates exceed 10 millimeters per year, but they could be important when rates are less. In addition to the near-surface temperature changes, a steady upward geothermal gradient exists that drives gas (and water vapor) upward. The elevated temperatures of the leaked waste from the single-shell tanks and previous operational discharges could have induced local movement of both liquids and vapor.

The formation of colloids and occurrence of colloid-facilitated transport of contaminants were identified by the Expert Panel as a potentially important process for the vadose zone (DOE 1997). For most waste sites at Hanford, the low water contents and simple geochemistry are not conducive to colloid formation or colloid-facilitated transport. However, for the large-volume discharges and waste from leaking tanks, the conditions existed for both colloid formation and colloid-facilitated transport. However, insufficient data exist at the Hanford Site to adequately characterize the potential for colloidal transport under these conditions.

2.1.3.3 Transport Pathways

Because gravity is the dominant force that moves liquid downward, the predominant direction for contaminant movement is downward. Variations in the hydraulic properties and the presence of impeding features such as bedding interfaces, caliche layers and disposal facilities can locally alter and redirect the movement laterally. Various preferential pathways such as clastic dikes and fractures are capable of concentrating or contributing to phenomena such as fingering and funnel flow. Preferential flow has been documented along poorly sealed well casings at the Hanford Site (Baker et al. 1988) and transport along

clastic dikes has been postulated to be potentially important (DOE 1997). Relatively simple stratigraphic layering can give rise to complex water content distributions and enhanced lateral spreading that impedes vertical migration of contaminants.

Because of the nature of some waste, local routes of contaminant movement will vary. The Vadose Zone Expert Panel (DOE 1997) stated that the likely mode of transport for leaked or disposed tank waste in the Hanford geology is along preferential, vertical, and possibly tortuous pathways. They identified possible preferential flow caused by:

- Hot (177°C) caustic tank waste leaking into the vadose zone, flashing to steam, fracturing the matrix, and enlarging pores
- Hot (177°C) caustic tank waste leaking into the vadose zone with a self-healing nature, creating
 geothermal convection systems that could move contaminants upward and the hot alkaline slurry
 reacts with Hanford sediment
- Dissolution of siliceous sediment by the hot and alkaline tank waste, which could increase porosity in some places (by dissolution) and lower porosity in others (by precipitation)

2.1.3.4 Contaminant Behavior

The fate of contaminants in the vadose zone depends on geochemical conditions, the speciation of the contaminant, residence time, and microbial activity.

Sediment has the capacity to sorb most contaminants from solution. The amount of sorption is a function of many factors, including mineral surface area and type, contaminant type (speciation) and concentration, overall solution concentration, pH, Eh, and reaction rates for the controlling adsorption or precipitation, dissolution, and hydrolysis reactions.

Some contaminants do not sorb at all (i.e., soluble anions such as nitrate, chromate, and protectonate) and are moved along with the bulk solution. The movement of contaminants through the vadose zone is affected by their sorption in the far-field and sometimes by complex dissolution/precipitation reactions between waste liquids of extreme pH and the slightly alkaline sediment in the near field. The significance of sorption is that it delays downward movement of the contaminant and allows degradation processes to occur (e.g., radioactive decay) and, for some, irreversible incorporation into the sediment. Sorption can be described using a simple linear relationship (i.e., a distribution coefficient or K_d) that is determined empirically. Values of K_d have been measured for a wide range of contaminants and waste types at the Hanford Site (Kincaid et al. 1998). The K_d approach is applicable for conditions at Hanford where the contaminant concentrations are low and the chemistry is relatively constant. However, conditions near some waste sources are so variable due to the strong influence of the waste that the K_d approach may not be applicable. Such is the case for the hot, highly concentrated tank waste in contact with Hanford sediment. The general consensus is that the presence of this waste will likely decrease the sorption of contaminants (e.g., cesium-137). The net effect will be an increase in their mobility until conditions in the sediment (e.g., lower concentrations via waste dilution) become more appropriate for the K_d approach. The complex reactions that occur between the sediment and the highly acidic and (more importantly for

Hanford) highly basic wastes are currently under study. Future SAC revisions will determine whether more complex chemical reaction processes should be considered to increase the accuracy of transport models used to estimate migration rates of key contaminants of concern.

Contaminants that exist in the gas phase (e.g., radon, carbon-14, carbon tetrachloride) are subject to atmospheric venting and remediation activities such as vapor extraction. Carbon-14 as carbon dioxide also reacts strongly with alkaline earth cations to form insoluble carbonates at neutral to basic pH values. Further it reacts with cement, a common constituent of waste form containers and structures used in many solid waste burial grounds, to form carbonate precipitates (Krupka and Serne 1996; Serne et al. 1992).

Contaminants near the soil surface are subject to animal and plant uptake. Plants and animals live within the upper 1 to 2 meters of soil, and some plant roots reach depths of 3 meters or more. Waste present within this zone is subject to ecological uptake and dispersal above ground.

Contaminants that are consumed by microbes are subject to degradation into other compounds that may or may not be considered contaminants. This degradation process depends on the presence of a microbial population that is capable of degrading the contaminant(s) in question and the availability of any additional nutrients that may be required for the microbes to be effective.

Sometimes it is the water that is consumed rather than the waste. Waste forms such as the immobilized low-activity waste undergo a corrosion process that consumes water. In a dry disposal, this consumption process will create a water vapor gradient that draws vapor toward the waste form.

2.2 Uncertainty and Unresolved Technical Issues

Unresolved technical issues and sources of uncertainty affect the ability to predict the behavior of contaminants in the vadose zone. These include property representation, scale effects, spatial and temporal resolution of data, preferential flow, funneled flow, colloid transport, density effects, and thermal effects. Many of these issues are not addressed in this data package but may be addressed in later revisions of the composite analysis after resolution of key issues by the science and technology program.

Discussions of outstanding issues are generally focused on performance/risk assessment under future conditions and future releases. However, there are also site characterization and laboratory study needs related to interpreting observations from past tank leaks, spills, and nearby intentional discharges. This information, i.e., interpretation of site characterization data, is important to estimate existing inventories for use as initial conditions and also to demonstrate the validity of our understanding and the predictive ability of the models used for flow and transport of contaminants. Interpreting the mass and distribution of contaminants is difficult because there is much about the history and character of the leaks, spills, and water losses that is difficult to characterize. The resulting uncertainty will always hamper the ability of models to predict observed distributions of contaminants in the vadose zone, even if the distributions are well known.

2.2.1 Property Representation

The physical, chemical, and hydraulic properties of the various solids, liquids, and gases in the subsurface are typically represented within numerical simulators using mathematical functions. The form of these functions, and their resulting suite of parameters, change as more process knowledge and characterization information becomes available. Good examples are the water retention and hydraulic conductivity properties of the sediments. The parameters for these functions are determined by fitting them directly to data or by inferring them from physical properties. Many functions have been proposed to represent hydraulic properties. One of the most commonly used hydraulic models is the van Genuchten-Mualem model (Kosugi et al. 2002). A standard practice is to fit the van Genuchten retention model to retention data and the saturated conductivity value and use the resulting parameters with the Mualem conductivity model to predict unsaturated conductivity values. In this standard approach, the "m" parameter is fixed equal to 1-1/n and the pore interaction term is fixed at 0.5. This approach has been shown to work for a number of soils, but examples exist to show that it is not universally applicable and that, for many soils, it becomes increasingly less applicable as the soil dries out (e.g., Stephens 1992; Khaleel et al. 1995). Predictions of dry-end conductivity can be improved by including one or more measured values of unsaturated conductivity in the fitting process and excluding the saturated conductivity value. Improvements can also be obtained by treating the "m" parameter as independent and fitting both "m" and the pore interaction term. The drawback to increasing the number of fitting parameters is the possibility of obtaining a non-unique set of parameter values during the fitting process. Some soils have unique structural features such as fractures and macropores that make them less amenable to characterization using a single function like the van Genuchten function. For such cases, Durner (1992) and others have proposed multiple functions, either linked or combined. The resulting fits to the data are better, but the number of parameters is so large that these techniques are not often used. To date, nearly all analyses at Hanford have used a single van Genuchten-Mualem function to represent hydraulic properties. Many have used the standard approach of fitting to retention and saturated conductivity data, but a portion have included an unsaturated conductivity value in the fitting process (Khaleel et al. 1995). As more knowledge is gained and the original data evaluated more fully, the parameter values can be revised such that uncertainty in the conductivity predictions can be reduced.

2.2.2 Effects of Scale

One of the greatest challenges facing the composite analysis and similar efforts is adequately understanding the effects of spatial and temporal scale related to processes, observation, modeling, and assessments. Not a lot is known about how vadose zone processes, at various spatial and temporal scales, interact, which ones are dominant, and how these interactions can be related to and interpreted from existing field and/or laboratory observations. It is also difficult to determine what must be measured and modeled to assess both risk and the ability of the models to assess the risk within useful uncertainty bounds (i.e., to determine the validity of the models).

In past assessments, the hydrogeologic units were generally assumed to be homogeneous and isotropic in character. In reality, these units display complex inter- and intra-sedimentary structures at various scales. The effects of these complex structures are generally thought to enhance lateral spreading and impede downward migration. However, some of these structures might also promote "funneled flow"

and/or the development of "fingered flow." Thus, the effect of these small-scale structures needs to be more thoroughly understood and properly accounted for in the assignment of physical properties (e.g., effective permeability, porosity, moisture retention characteristics, anisotropy, dispersivity) to the larger modeled units. The effects of small-scale structures on large scale flow and transport parameters also needs to be assessed to understand the degree of uncertainty, to make appropriate choices for bounding calculations and to determine the effects of simplification on assessment predictions.

Scaling and volume averaging tools are needed that can be used to determine effective values of parameters from small scale (often disturbed) borehole samples in conjunction with soft information on the fine-scale structure of these sediments. Data are lacking for much of the vadose zone where the analysis will be focused, so scale-up and volume averaging will be required. The justification of upscaling and averaging will need to be evaluated either deterministically or by a probabilistic assessment that clearly reflects the uncertainties involved in the analysis.

2.2.3 Spatial and Temporal Resolution of Site Data

The resolution of the nature and extent of various hydrogeologic units beneath a given waste site, based on borehole samples, is generally on the order of 1.5 meters vertically and tens of meters or more horizontally, and the minimum discernable thickness of fine-grained units is thought to be about 15 centimeters. Also, the internal structure of these sedimentary units may have been lost in the drilling and sampling process. Vertical borehole data alone cannot provide the quality and quantity of data needed for accurate analysis of vadose zone transport. Thus, much of our knowledge on the internal structure and heterogeneities of these units comes from extrapolation of qualitative examination of "representative" outcrops. At the Hanford Site, only a few limited geostatistical studies have been conducted to quantitatively describe the internal structure and heterogeneities in outcrop and core samples. Thus, in many cases there is currently a lack of site specific data to support the development of detailed three dimensional geologic models for a given waste site.

2.2.4 Preferential Flow

Preferential pathways are important for contaminant transport associated with tank-farm releases and/or other low-volume discharges where mobile constituents have not yet been flushed through the vadose zone. However, it is important to differentiate between structurally controlled flow and unstable flow. Structurally controlled flow occurs when the structure of the porous medium or the presence of a buried structure (e.g., tank) routes the water along a "preferential path." Unstable flow or wetting-front instability occurs during infiltration when an instability develops at the fluid-fluid interface (e.g., waterair, dense nonaqueous phase liquid water).

2.2.4.1 Structure Controlled Flow

Preferential flow is greatest when the preferred flow path consists of a series of connected large pore spaces. Because flux is proportional to the fourth power of the pore radius, large pores transmit very large quantities of fluid, but only when the pores are filled. Thus, water content determines the effectiveness of preferred pathways to conduct water. When water contents are high (at or near saturation),

preferred pathways can conduct copious quantities of water. When water contents are low (dry vadose zone), preferred pathways with large pores do not conduct water because they cannot fill with water.

Whenever there are variations in sediment properties, the potential exists for water flow to be affected. The capillary barrier effect is a good example. The arrangement of fine textured material over coarse-textured material temporarily delays the downward migration of water and allows it to be evaporated and transpired back into the atmosphere. The net effect is that deep drainage is reduced. Such textural breaks are used for surface covers, but they also occur naturally throughout the vadose zone. When such "capillary breaks" are sloped, the water that is retained above the break can move laterally. In fact, this feature has been used to improve the performance of waste disposal facilities in the vadose zone (Frind et al. 1977).

Clastic dikes and unsealed boreholes may potentially act as preferential flow paths for saturated flow by providing large connected pore spaces. These features are especially effective as preferred pathways when they cross-cut the normally horizontally layered sedimentary sequences. The actual influence of clastic dikes on flow is somewhat uncertain; whereas some portions of clastic dikes have large connected pore spaces, other portions have fine-grained clay skins that may actually limit high rates of lateral flow (Murray et al. 2002). Wood et al. (1995, 1996) and Jacobs (1999) suggested that both clastic dikes and unsealed boreholes are insufficiently large and continuous to be significant with respect to the overall contaminant mass transport through the vadose zone. A recent field study of clastic dikes suggested that dikes are not important preferential flow and transport pathways when the drainage flux was less than 100 mm/yr (Murray et al. 2003). Thus, these potential pathways are not considered dominant enough features to be incorporated into an assessment on the scale of the 2004 Composite Analysis.

2.2.4.2 Unstable Flow

Unstable flow fingering seems to develop when a saturated fine-grained textured soil overlies a coarse-grained soil. Water accumulates in and over the fine-grained unit until the thickness of the perched water provides sufficient driving force to allow the water to "drip" into the large pore spaces of the underlying coarse-grained sediment. This situation results in fingers with inner cores that are saturated surrounded by an unsaturated layer. However, fingers that are clearly caused only by the instability of a wetting front have been primarily observed in the laboratory. There is a commonly held belief that unstable flow or fingering may be an artifact of the uniform, horizontal, and homogeneous layers (e.g., glass beads) used in the laboratory experiments. The phenomena may or may not occur in natural structured geologic media. If it does, the following questions need to be addressed:

- What effect does the fine-scaled structure that typically involves alternating coarse-grained and fine-grained layers do to enhance or deter the formation of unstable flow fingers?
- How does this fine structure change the scale of fingers and relative speed up of the transport process (i.e., the effect of bypassing)?

Experiments by Yao and Hendricks (1996) found that at low infiltration rates wetting fronts stabilize because under these conditions capillarity dominates over gravity; thus, there is no mechanism to cause instability and no fingers form. They further found an increase in the number and a decrease in the size of

fingers as the infiltration rate increased. Similar studies are needed to address finger formation and its scale when the fluid properties differ from these of water at ambient temperatures (e.g., high density fluids, hot liquids).

2.2.4.3 Temporal Effects

In dry environments, deep vadose zone flow (i.e., recharge to the aquifer) can be dominated by the extreme transient events (e.g., snowmelt and run-on events) if they result in saturated or nearly saturated conditions in regions with fast preferential pathways. Proper assessment of deep recharge and effects related to enhanced transport down borehole annular space or any near surface preferential pathways and/or man-made structures must be addressed at a higher resolution both spatially and temporally. How spatial and temporal variations (particularly the extreme events) interact with heterogeneity and interfaces (particularly sloping ones with breaks or holes) to change the pathway and rates, needs more investigation. The effects of geologic complexity and the spatial and temporal complexity of adjacent, interacting sources (e.g., water line leaks, fire hydrant flushing, adjacent cribs) have also not been adequately addressed.

2.2.4.4 Funneled Flow Coupled with Colloid Transport

The Tank Waste Remediation System (TWRS) Expert Panel (DOE 1997) hypothesized that structure controlled flow coupled with colloid transport was the most likely mechanism to move large quantities of contaminants (such as cesium-137). If important to the transport of key contaminants, this combination of processes needs to be investigated. Research is currently underway to investigate the impact of colloids on contaminant transport in Hanford sediment (Zhuang et al. 2003; Cherrey et al. 2003).

2.2.5 Temperature and Density Effects

Other important issues raised by the TWRS Expert Panel relate to how the hot (177°C) caustic waste from tank leaks interacts with the geohydrologic system through time to affect both the fluid movement and contaminant transport processes. Many of the heat effects related to the high temperatures of the tanks, elevated temperatures surrounding the tanks, and self-heating nature of the leaked waste have yet to be investigated and resolved.

The high heat load of the single-shell tanks coupled with vapor transfer could potentially set up a system whereby soluble briny waste, leaked from the tank, could migrate toward the heat source (e.g., center of the bottom of the tank). The possibility of a heat pipe being created needs to be investigated, as does the nature and scale of the effect. In addition, the possibility that the high heat lowered infiltration rates needs to be investigated.

Density effects have only been investigated to a limited degree (e.g., Ward et al. 1997). These studies did not fully investigate the interactions of density with temperature, unstable flow effects, structurally controlled preferential flow (e.g., clastic dikes), colloidal transport, and/or waste-soil chemical and physical effects to determine inter-relationships and importance among the processes.

2.2.6 Geochemical Processes

As discussed in detail in the *Groundwater/Vadose Zone Integration Project Specification* (DOE 1998) and *Science and Technology Summary Description* (DOE 2000), more studies are needed to improve the knowledge and databases for the vadose zone.

The vadose zone is not well characterized in a quantitative fashion. Field studies will corroborate lab tests and extend the time to study reactions from months to tens of years. Field studies will allow some key questions to be investigated such as the extent of existing physical, chemical, and mineralogic associations between contaminants and major chemical components in the waste and sediment and identification of the primary processes that produced these associations. Such "forensic" characterization will identify migration profiles (transport distances and concentrations) of key constituents and changes in the mineralogy, sorption capacity, and buffer capacity. Subsequent to characterization and analysis of the resulting data, laboratory testing to quantify the key controlling processes will begin. The goal will be to evaluate the key short- and long-term processes controlling the key risk driving contaminants. Processes to be quantified include adsorption, mineral precipitation and dissolution, biomineralization, matrix diffusion, pore plugging, and colloid formation and transport.

In the area of geochemistry, field studies are in progress on representative contaminated sites to improve the conceptual models for waste interactions and on contaminant transport processes and directed laboratory research to clarify details of the chemical processes. Another activity in which geochemists will contribute is development of a credible reactive transport model. At the present time, SAC will likely rely on the K_d construct to describe all contaminant retardation reactions/processes. More sophisticated descriptions of contaminant/sediment interactions may be required for future iterations of SAC.

Field studies to characterize the near-field geochemical environments at representative inactive liquid waste disposal sites and past leaks at single-shell tanks and complementary laboratory studies under more controlled conditions are in progress. The field studies (vadose zone geochemical and hydrologic characterization) will provide the ranges of conditions and field scale observations on contaminant distributions and migration rates versus time or volume discharge. Once the field characterization data bound the conditions and define the nature and extent of the near field, laboratory tests can be chosen to better quantify the physical and chemical processes that control the interaction of contaminants and sediment. Currently at most liquid disposal sites, information is available on the chemistry and volumes disposed, and groundwater monitoring data are available to describe existing contaminants within the upper unconfined aquifer.

These efforts are likely to focus on the "extreme-pH" chemical environments such as acidic process liquids and highly alkaline tank liquors. The latter were also high temperature fluids and both are known to have contained organic complexing agents. Our knowledge base is most sparse for these extreme-pH wastes that are far from chemical equilibrium with the sediments. During interactions of these highly reactive solutions with the sediments, large amounts of mineral dissolution and precipitation can occur. Such large changes in mass between phases can significantly influence the pore structure and hydraulics (permeability) of the vadose zone sediments. The formation and sequestration of colloids may also be most active in this dynamic zone. It is this highly interactive near-field zone that merits detailed study to

improve current modeling approaches which rely on the simplistic K_d construct. More detailed discussions of the planned field characterization and focused laboratory studies can be found in DOE (1998, 2000) and individual project work plans such the ORP's RFI/CMS Single-Shell Tank Vadose Program Work Plan (DOE/RL 2000b) and the Immobilized Low-Activity Waste Multi-Year Statement of Work (LMHC 1999).

2.3 Technical Basis and Approach for Vadose Zone Modeling

Kincaid et al. (2004) describe the basis and technical approach for the 2004 Composite Analysis, indicating that the SAC (Kincaid et al. 2000; Bryce et al. 2002; Eslinger et al. 2002 a, b) would be used for the analysis. The SAC consists of a set of modules (models and data) that have been assembled since the previous 1998 Composite Analysis was performed to allow the collective impact of all the waste that will remain at the Hanford Site to be estimated. These modules include: Inventory, Release, Air Transport, Vadose Zone Transport, Groundwater Transport, Soil, River, Riparian Zone, and Risk/Impact Modules. These modules have been organized to simulate the transport and fate of contaminants through the environment. In general, inventory feeds to release, which feeds to the atmospheric, vadose zone, groundwater, and Columbia River pathways. The atmosphere, groundwater, Columbia River and riparian zone modules provide media-specific concentration estimates used in the risk and impact assessment.

Kincaid et al. (2004) identified 1,046 waste sites from the 2,730 Waste Information Data System (WIDS) sites and several existing and future storage sites for inclusion in the 2004 Composite Analysis. Analysis of liquid discharge and unplanned release sites will be conducted on a site-by-site basis whenever inventory and release data permit. This is because the superposition of liquid discharge to a single soil column results in non-representative contaminant migration and release from the vadose zone. Solid waste burial grounds will be simulated at the burial ground scale; for example, individual burial trenches would be aggregated for a single burial ground. The inventory of solid waste disposal will be increased over time until all burial grounds are closed. Vadose zone flow and transport simulations for the assessment will be based on 1) hydrogeologic profiles and properties for selected areas of the Hanford Site, 2) estimates of deep drainage rates that drive contaminant migration, 3) estimates of geochemical reactions between contaminants and the soil and sediment of the vadose zone profile, and 4) waste inventory and release projections. The first three of these data types are the focus of this data package. The fourth, waste inventory and release projections, is the subject of other data packages.

The behavior of contaminants in the vadose zone can be complex and subject to many unresolved issues and levels of uncertainty. The options for numerically simulating this behavior can be equally as complex. Table 2.1 attempts to summarize some of the important features and processes that can be incorporated into the simulations, depending on the complexity of the model. On a large scale, and for

Table 2.1. Options for the Composite Analysis (after the Preliminary Concepts Document)^(a)

Model Type	Dimensions and Hydrogeology	Transport Processes	Scale and Temporal Factors	Degradation and Decay Processes
Simple	 1-D 4-6 Horizontal Layers Homogeneous, Isotropic 	 Aqueous Phase Transport Linear Sorption Isotherm (K_d) 	 Step-Wise Steady State One Site per area per waste type 	Radioactive Decay Biological Pseudo- Decay
Semi-Complex	 2-D Up to 10 Sloping Layers Homogeneous, Isotropic 	 Density and Temperature Effects Linear Sorption Isotherms (K_d values) Peak Arrivals 	 Long Term Climate Changes Sites on finer grid 	Radioactive DecayBiological Decay
Complex	 2 and 3-D Numerous complexly formed layers Heterogeneous and Anisotropic Preferential Flowpaths Chemically enhanced permeability 	 Multiphase Transport Colloidal Transport Barometric Effects Reactive Transport Wind and Water Erosion 	 Episodic, Seasonal Variations Long Term Climate Changes Scale on site-specific basis Near and long term 	 Radioactive Decay Biological Decay Inorganic Decay (Oxidative/ Reductive)

 ⁽a) Groundwater/Vadose Zone Integration Project Preliminary System Assessment Capability Concepts for Architecture,
 Platform, and Data Management. September 30, 1999. http://www.hanford.gov/cp/gpp/modeling/sacarchive/9-30rpt.pdf
 (b) Shaded area identifies the model type options selected for the Composite Analysis.

the purposes of simulating the release of mobile contaminants from the vadose zone to the groundwater, the vadose zone can be simulated in a fairly simple manner to account for the most dominant features, events, and processes, as highlighted in Table 2.1.

2.3.1 Features

The physical structure (e.g., geology, hydrologic properties, geochemical properties) of the vadose zone and its principal transport pathways varies by location on the Hanford Site. Because the geometry and configuration of various hydrostratigraphic facies and heterogeneities are not well defined, the effects of these features will be captured via sensitivity or uncertainty analyses, within the context of larger hydrostratigraphic units. Not accounting for small-scale stratifications and variations in texture will likely lead to an under estimation of lateral spreading.

The limited quantity of site-specific data requires that values for the hydraulic properties be estimated from existing hydraulic property values provided by Freeman et al. (2002) and Freeman and Last (2003). For the 2004 Composite Analysis, the relationships between moisture content, pressure head, and unsaturated hydraulic conductivity are assumed to be nonhysteretic and representable using the van Genuchten (1980) and Mualem (1976) functions.

Predictions of unsaturated conductivity can be markedly improved by simultaneously fitting van Genuchten parameters to retention and unsaturated conductivity data (Kosugi et al. 2002). A subset of the samples tested at Hanford were analyzed for unsaturated hydraulic conductivity. Because unsaturated conductivity data were unavailable for a majority of samples, the parameter database was established

using only those parameters determined using just retention data, so as to have an internally consistent set of parameters. Setting up the database in this manner allowed the generation of statistical distributions that support the Monte Carlo approach to be used for the 2004 CA. For future composite analyses, methods are being developed to incorporate and benefit from actual unsaturated conductivity data. Just as important, methods will also be developed to scale lab-derived parameters to field-scale appropriate parameters as well as develop methods to use field-derived parameters.

Again, with only limited site-specific geochemical data, values for the geochemical properties (i.e., K_d values) must be estimated from the sediment type (e.g., grain-size data and the presence of secondary mineralization like the iron oxide coatings often found in the Ringold Formation) and waste type, based on data from existing laboratory measurements (Cantrell et al. 2003a). For most circumstances, the linear sorption model approach is adequate for modeling transport, especially for the far-field and low impact sites where geochemical conditions remain fairly constant and contaminant loading of the adsorption sites is low (Cantrell et al. 2003b). However, in situations where large changes in chemical conditions occur within a small spatial zone (e.g., where highly concentrated, alkaline or acidic wastes have been discharged), a more sophisticated approach to surface adsorption modeling may be warranted. A simplified way to account for changes in mobility is to use a multitude of different K_d values to represent the sorptive capacity of the soil as the waste becomes more diluted and/or buffered by meteoric recharge and waste-sediment interactions (i.e., mimicking the decrease in competing ions along the flowpath) as was done in the previous Composite Analysis (Kincaid et al. 1998) and SAC initial assessment (Bryce et al. 2002).

2.3.2 Events

Various events could be considered in the implementation model for the composite analysis include those that are naturally occurring (e.g., meteoric recharge), those that are manmade (e.g., intentional or unintentional contaminant and water releases), those that are rather normally occurring (e.g., occur slowly over a long period of time), and those that represent extreme or unusual occurrences (e.g., 500 year storms, volcanism). Of primary importance to the composite analysis are the source release events, which discharged large volumes of waste water to the vadose zone, and the deep drainage (recharge) of meteoric water. Climate change and other disruptive events such as volcanism, flooding, or human disturbance are believed to be of rather low probability or consequence and are outside the scope of the composite analysis (Kincaid et al. 2004).

2.3.3 Processes

For the majority of contaminants, movement through the vadose zone is contingent on being dissolved within flowing water. The primary long term source of flowing water is precipitation that has infiltrated below the zone of evaporation and the influence of plant roots. Such water eventually flows to the water table, carrying with it whatever dissolved species may be present. Other important transport mechanisms such as: gaseous transport, temperature gradients, and possibly colloidal transport, are not considered significant on the scale and complexity of the composite analysis.

The rate of recharge (deep drainage) at a particular location can be influenced by climate, soil, vegetation, topography, springs and streams, animal activity, fire, water and wind erosion and deposition,

plant community changes, disturbance, and human structures (e.g., roads, buildings). For most applications, flow rates through the vadose zone can be calculated using Richards equation with gravity and capillary potential gradients providing the dominant forces.

The formation of colloids and occurrence of colloid-facilitated transport of contaminants have been identified as a potentially important process for the vadose zone (DOE 1997). However, for most waste sites at Hanford, the low water content and simple geochemistry are not conducive to colloid formation or colloid-facilitated transport. Little or no data exist at the Hanford Site to adequately characterize the potential for colloidal transport.

Various preferential pathways such as clastic dikes and fractures are capable of concentrating or contributing to phenomena such as fingering and funnel flow. Because of the nature of some waste, the local routes of contaminant movement will vary. The Vadose Zone Expert Panel (DOE 1997) stated that a likely mode of transport for leaked or disposed tank waste in the Hanford geology is along preferential, vertical, and possibly tortuous pathways. However, detailed analyses of tank farm plumes as well as vadose zone transport field studies suggest that these mechanisms are not significant contributors to groundwater contamination under normal recharge environments (i.e., fluxes <100 mm/yr) (Knepp 2002; CH2M HILL Hanford Group 2002; Murray et al. 2003).

The fate of contaminants in the vadose zone depends on geochemical conditions, the speciation of the contaminant, residence time, and microbial activity. Sediment has the capacity to sorb most contaminants from solution. The amount of sorption is a function of many factors. Some contaminants do not sorb at all. Sorption can be described using a simple linear relationship (i.e., a distribution coefficient or K_d) that is determined empirically. The K_d approach is applicable for most analyses at Hanford where contaminant concentrations are low and the chemistry is relatively constant. However, conditions near some waste sources are highly variable due to strong influences from the chemical components in the wastes. The general consensus is that these wastes will likely decrease the sorption of normally sorbed contaminants (e.g., cesium-137), increasing in their mobility until concentrations in the sediments decrease to the range appropriate for the K_d approach.

Contaminants that exist in the gas phase (e.g., radon, carbon-14, carbon tetrachloride) are subject to atmospheric venting and vapor extraction. Carbon-14 as carbon dioxide also reacts strongly with alkaline earth cations to form insoluble carbonates at neutral to basic pH values, and can also react with cement (Krupka and Serne 1996; Serne et al. 1992). Contaminants near the soil surface are subject to animal and plant uptake and dispersal within the aboveground environment. Contaminants can also be consumed by microbes, degrading into other compounds that may or may not be considered contaminants. Sometimes it is the water that is consumed rather than the wastes. Waste forms such as the immobilized low-activity waste undergo a corrosion process that consumes water. In a dry disposal, this consumption process will create a water vapor gradient that draws vapor toward the waste form.

2.4 Implementation

The large scale and complexity of a cumulative effects assessment for the entire Hanford Site together with the lack of detailed characterization data and/or understanding of some of the fate and transport

processes necessitates simplification of the site features, release events, and the contaminant fate and transport processes to enable timely results. Thus, the model approach shown in Table 2.1 was selected for this analysis.

Implementation of this modeling approach is schematically illustrated in Figure 2.5. The primary transport mechanism to be simulated is aqueous phase transport in the porous media of the vadose zone, with radiological decay simulated using first order decay models.

2.4.1 Hydrogeologic Profiles

The 2004 Composite Analysis will in general use a one-dimensional vadose zone model, with some analysis performed to explore the use of multidimensional models to explicitly account for structural features within the Hanford Site, and/or to condition the one-dimensional model results (Kincaid et al. 2004). To account for large scale variability in the hydrostratigraphy across the Hanford Site, the

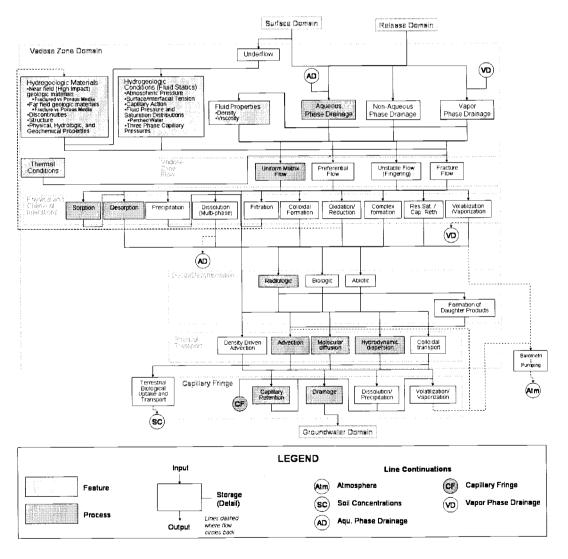


Figure 2.5. Schematic of Vadose Zone Implementation Model for the Composite Analysis

preparation of hydrogeologic profiles and hydraulic and transport property datasets for each site were grouped into a number of geographic areas assumed to have similar hydrogeologic structure and properties. Hydrogeologic units are identified and their thickness ranges specified for each of these hydrogeologic provinces. To account for finer scale variability and uncertainty in the model parameters, probability distribution functions for each process model parameter were developed for each hydrogeologic unit of the hydrogeologic province.

Kincaid et al. (2000) identified the Subsurface Transport Over Multiple Phases (STOMP) computer code (White and Oostrom 1996) as the code of choice for the Vadose Zone Flow and Transport Module for the System Assessment Capability. Properties that would be represented include unsaturated hydraulic conductivity, porosity, water retention parameters, dispersivity, and diffusion coefficient. Kincaid et al. (2004) also indicated that care would be taken to develop and apply correlated model parameters, where necessary, to appropriately model properties (for example, parameters of the van Genuchten and Mualem models - van Genuchten 1980) of unsaturated hydraulics and water retention). Data to support the vadose zone profile and property models would be assembled for each geographic area.

2.4.2 Deep Drainage Rates

Deep drainage rates (also called recharge rates) are critical to the 2004 Composite Analysis because they affect both the release of waste from the disposal zone and the transport of waste to the water table. Deep drainage rates are a function of the climate, surface soil, topography, and vegetation. Kincaid et al. (2004) indicated that estimates of deep drainage and water-table elevation for the 2004 Composite Analysis will be based on the assumption of a continuation of current climate as defined by Hanford Site weather records (Hoitink et al. 2003). Hanford weather data have been collected regularly since 1946 at the Hanford Meteorological Station, which is located between the 200 East and 200 West Areas.

For the 2004 Composite Analysis, a set of deep drainage rates will be assigned for specific intervals of time. The first interval, called the *pre-Hanford* period, is the natural environment that existed prior to the start of Hanford activities. The undisturbed soil profiles and the shrub-steppe plant community determine the rates during this interval.

The second interval is called the *operations* period, during which much of the land surface at waste sites was disturbed (e.g., trenches excavated; cribs constructed; waste disposed and buried) and maintained free of vegetation.

The third interval is the *remediation* period, during which sites will be covered with a protective surface barrier, remediated by retrieval and/or treatment, or left intact. For sites receiving a surface barrier, the remediation period begins with construction of the barrier and lasts for the period of institutional control followed by the design life of the barrier. For sites being remediated by retrieval, the remediation period encompasses the time to remove the contamination (and inventory) to a prescribed depth, place it in the Environmental Remediation Disposal Facility, and backfill with sediment. For sites being treated in place, the Remediation period encompasses the time to treat the contaminants so that they are altered or destroyed and then restore the site. For both retrieval and treatment activities, the remediation period includes the period of institutional control during which a shrub-steppe plant community is

re-established. In both cases, the vadose zone simulations will continue to predict the migration and fate of residual contamination in the vadose zone below the cleanup depth.

The fourth and final interval is the *post-Hanford* period, during which long-term changes can occur after the site is no longer under active institutional control. The post-Hanford period represents the longest time interval evaluated. During this period, the design life of surface barriers is exceeded. For a period of time equivalent to the design life of the barrier, the deep drainage rate is changed in stages till it reaches the rate associated with an equivalent natural soil.

2.4.3 Geochemical Reactions

Kincaid et al. (2004) indicated that adsorption of contaminants with vadose zone sediment will be approximated using the linear sorption isotherm model. The mobility of contamination is highly dependent on its speciation and surrounding environment. It is assumed that upon introduction to the vadose zone environment, waste mobility is dominated by waste characteristics. After being in contact with vadose zone sediment and soil water for some distance, it is assumed the waste undergoes a change in its mobility based on buffering of the contaminant solution by the vadose zone hydrogeologic units. Finally, it is assumed once contaminants have migrated a short distance in the Hanford Site unconfined aquifer, another mobility state is defined by the highly buffered, neutralized, and diluted contaminant. Distribution coefficients would be defined for each contaminant in several zones; for example, upper (near field) vadose zone, lower (far field) vadose zone, and unconfined aquifer. Where indicated, K_d dependency on hydrogeologic units would be included. Broad ranges of distribution coefficient may be necessary to represent the suite of waste speciation and surrounding environment conditions that are possible. Data to support the vadose zone and aquifer geochemical reaction model would be assembled.

2.4.4 Interaction with the Inventory, Release, and Groundwater Modules

The inventory and release modeling results for the composite analysis will provide input to the vadose zone module. In addition to curie or kilogram amounts of waste and waste volume, the inventory module provides data on the location and dimensions of each storage or disposal facility. The release module, in concert with the inventory module, provides the contaminant flux to the vadose zone. Large-volume contaminant releases to sites where the vadose zone is thin, such as the cooling water discharges to retention basins in the 100 Areas, are routed directly to the Columbia River, bypassing the vadose zone.

The Vadose Zone Module will provide estimates of the mass flux of contaminant as a function of time entering the unconfined aquifer. The estimates will address releases from all operational areas for the radionuclide and chemical contaminants selected for the 2004 Composite Analysis. Released flux to the aquifer will be provided for individual waste sites and/or aggregations of waste sites where available (for example, liquid discharge sites), and for solid waste burial grounds where applicable (for example, the combination of trenches that comprise solid waste burial grounds). The vadose zone releases to the aquifer will be aggregated to groundwater model nodes in order to introduce contaminants into the aquifer model.

The Vadose Zone Module will provide estimates of mass flux of contaminants from the vadose zone to groundwater for the period of analysis.

3.0 Data Compilation

Kincaid et al. (2004) selected a reduced model approach for simulating vadose zone flow and transport for the composite analysis. In this approach, flow and transport are treated as either one-dimensional processes or as one-dimensional approximation of two-dimensional processes. Vadose zone simulations will be conducted using the STOMP computer code (White and Oostrom 1996). Needed input parameters include: 1) hydrostratigraphy; 2) physical and hydraulic properties (e.g., unsaturated hydraulic conductivity, porosity, water retention parameters, dispersivity, diffusion coefficients); 3) contaminant distribution coefficients; and 4) estimates of deep drainage rates.

Input parameters for the vadose zone model were obtained from existing geologic, soil physics, and geochemical databases. To facilitate sensitivity and uncertainty analyses, probability distribution functions were developed for each of the primary transport parameters.

3.1 HydroStratigraphy

The vadose zone stratigraphic profiles and hydrogeochemical property distributions for the composite analysis are represented by 26 generalized one-dimensional vertical columns. These 26 stratigraphic profiles represent 17 general geographic areas and 9 site-specific locations. Each hydrostratigraphic profile (template) was configured with the hydraulic and geochemical parameters necessary for STOMP to simulate the flow and transport through the vadose zone. As many as five variations of a single hydrostratigraphic template were necessary to more accurately represent the depth of waste releases and thickness of the vadose zone beneath the point of injection. Additional variations of the hydrostratigraphic templates were necessary to accommodate variations in K_d values associated with different waste chemistry designations. Thus, a series of 63 templates were ultimately identified for application in the 17 geographic areas shown in Figure 3.1. These templates consist of the one-dimensional stratigraphy, hydrologic properties, and geochemical properties as well as the waste site type (e.g., crib, tank, etc.) and waste chemistry designation. An additional template was added to identify those sites that discharged waste effluents directly to the river. A more complete discussion regarding the development of the templates is provided in Section 3.2 and Last et al. 2004.

The preferred approach for modeling contaminant transport through the vadose zone uses these templates to represent the vadose zone beneath each waste site within a given geographic area. The actual simulation of each waste site assigned to a given template is implemented at that site's centroid coordinates.

Each template consists of a few major hydrostratigraphic units that are horizontally layered with constant thicknesses and are homogeneous and isotropic (Figure 3.2). Hydrologic and geochemical parameters for each hydrostratigraphic unit are represented by stochastic distributions to facilitate sensitivity and uncertainty analyses. Once each site was assigned to a geographic area and representative stratigraphic template, site-specific parameters such as the site location (centroid), and recharge rates (based on surface cover changes) were added. Each site was then assigned a unique alphanumeric identifier (refer to Last et al. 2004).

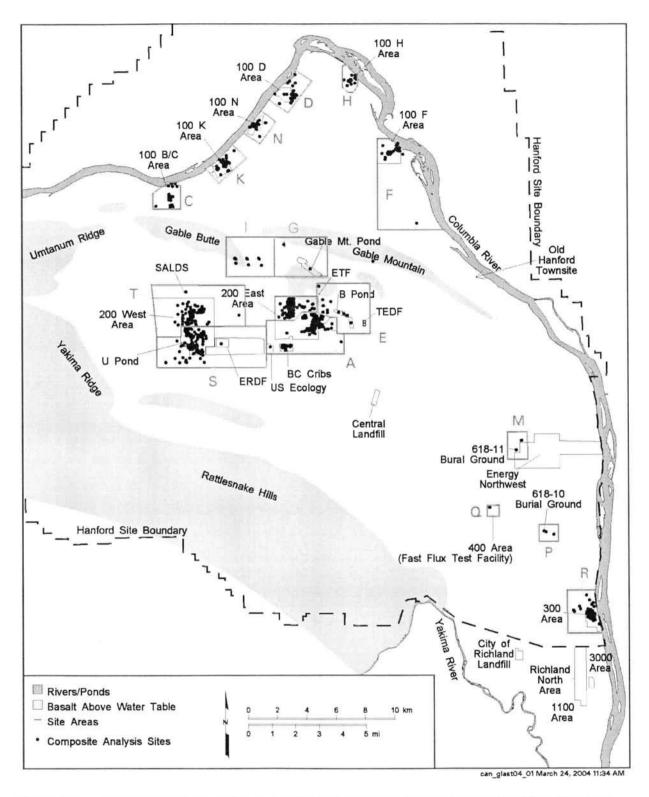


Figure 3.1. Location of Geographic Areas Represented by a Single Generalized Stratigraphic Column

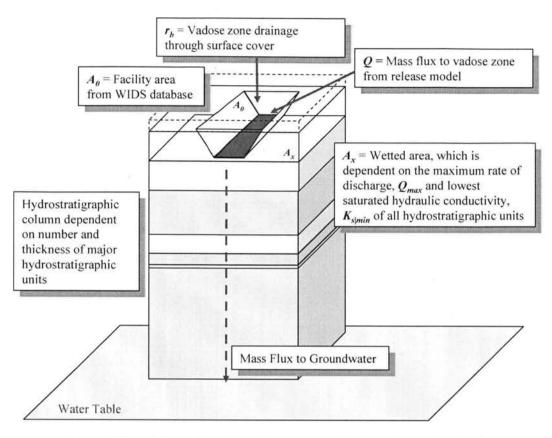


Figure 3.2. Schematic of One-Dimensional Vadose Zone Simulation

3.2 Hydrostratigraphic Templates

Sixty-three hydrostratigraphic templates were defined on the basis of 1) the types of waste sites, 2) the general hydrostratigraphy for 17 selected geographic areas (Figure 3.1), and 3) the chemical characteristics of the waste streams. To accommodate the large number of hydrostratigraphic templates, an alphanumeric code was developed to identify each unique hydrostratigraphic template. This code generally consists of a three-digit number that reflects the waste site type, a letter designating the geographic area, and a number designating the waste chemistry group for assigning K_d values. Nine site-specific hydrostratigraphic templates were created by adding additional alphanumeric characters to the geographic area designation. These codes are explained in Section 3.2.1.

3.2.1 Waste Site Type (reflecting the depth of waste injection)

Nearly all waste sites selected for simulation in the 2004 Composite Analysis have a Waste Information Data System (WIDS) site code. This code generally includes a three-digit number, with the first digit identifying the operational area where the facility is located, and the second and third digits identifying the type of facility. For example, the site code 116 indicates that the facility is in the 100 Area and that it is a liquid disposal facility (i.e., crib, pond, ditch); the site code 241 indicates that it is in the 200 Area and that it is an underground high-level waste tank. For the purposes of defining the base templates, five main categories of waste sites were distinguished: 1) surface facilities such as ponds,

ditches, retention basins, buildings, unplanned releases; 2) near surface facilities such as cribs, specific retention trenches, French drains, burial grounds; 3) underground storage tanks; 4) reverse (injection) wells; and 5) river outfalls. Each of these site types (except the river outfalls) release waste to the vadose zone at increasingly deeper depths, making the hydrostratigraphic column shorter, and moving the location of high impact versus intermediate impact K_d zones deeper in the soil profile. The waste site designation scheme for implementation in the base template nomenclature is shown in Table 3.1.

3.2.2 Geographic and Site-Specific Areas Designations

Seventeen geographic areas (Figure 3.1) were identified that could each be represented by a single generalized hydrostratigraphic column. Each of the six 100 Areas were designated as separate geographic areas because each area is geographically distinct and has distinct hydrogeologic characteristics. The 200 Areas were divided into six aggregate areas based on differences in hydrogeologic characteristics. The 200 West and 200 East Areas were each divided into two geographic areas. Additional geographic areas were designated for the 200 North, Gable Mountain Pond, and the B Pond areas. A single geographic area was designated to encompass waste sites in the 300 Area. Finally, three additional geographic areas were defined for isolated sites in the 400 and 600 Areas. Table 3.2 presents the letter designations and brief descriptions of each geographic area. Nine site-specific designations were created by adding additional alphanumeric characters to two of the geographic area designations (Table 3.3).

3.2.3 Waste Chemistry Groupings (for assigning K_d ranges)

Six waste chemistry types were defined by Kincaid et al. (1998) for use in the 2004 Composite Analysis. These waste chemistry types describe chemically distinct waste streams that impact the sorption of contaminants. These same waste chemistry designations were adapted for use in the initial assessment conducted using SAC to assign K_d values to the vadose zone base templates (Bryce et al.

Table 3.1. Waste Site Type Designations Used in the Hydrostratigraphic Template Codes

Waste Site Type				
Designation ^(a)	Facility Types (reflecting depth of waste injection)			
100, 200, 300, 400	Surface facilities (e.g., process sewers, reactor buildings, laboratory buildings, stacks,			
	ponds, ditches, valve pits, process plants, unplanned releases [except tank leaks]).			
116, 216, 217, 316, 616	Near surface, shallow liquid and/or dry waste disposal facilities (e.g., cribs, burial			
	grounds, retention basins, trenches, French drain, storage tunnels, drain/tile fields,			
	pipelines, sewers).			
241	High level waste tanks, settling tanks, diversion boxes, catch tanks, tank leak unplanned			
	releases.			
166, 266, 276	Deep injection sites (e.g., reverse wells)			
River ^(b)	River outfalls and associated pipelines			
(a) First digit represents the area: $1 = 100$ Area, $2 = 200$ Area, $3 = 300$ Area, $4 = 400$ Area, $6 = 600$ Area. Second				
and third digits indicate the facility type.				
(b) River outfall discharged wastes directly to the river; thus, there is no vadose zone flow and transport				
component for these sites.				

Table 3.2. Geographic Area Designations Used in the Hydrostratigraphic Template Codes

Designation	Geographic Area Description		
A	Southern 200 East Area - encompassing the PUREX (A plant), hot semi-works (C-Plant), associated facilities (including PUREX tunnels), BC cribs, US Ecology, and the A, AN, AP, A		
	AX, AY, AZ, C Tank Farms		
В	Northwestern 200 East Area - encompassing the B-plant, associated waste disposal facilities, and the B, BX, BY Tank Farms		
C	100-B/C Area		
D	100-D/DR Area		
E	East of 200 East – B Pond		
F	100-F Area		
G	Gable Mountain Pond Areas		
Н	100-H Area		
I	200 North		
K	100-KE/KW Area		
M	600 Area near Energy Northwest and the 618-11 burial ground		
N	100-N Area		
P	600 Area southwest of the 400 area near the 618-10 burial ground		
Q	400 Area		
R	300 Area (and a few isolated facilities in and near the 400 Area)		
S	Southern 200 West Area - encompassing the REDOX (S-Plant), U-plant, Z-plant associated		
·	facilities, ERDF, and the S, SX, SY, U Tank Farms		
Т	Northern 200 West Area - encompassing T Plant , associated facilities, and the T, TX, TY Tank Farms		

Table 3.3. Site-Specific Area Designations Used in the Hydrostratigraphic Template Codes

Designation	Site-Specific Area Description		
A_BC_W	Southern 200 East Area – representing the western portion of the BC cribs area		
A_BC_E	Southern 200 East Area – representing the eastern portion of the BC cribs area		
A_BT_N	Southern 200 East Area – representing the northern portion of the BC trench area		
A_BT_S	Southern 200 East Area – representing the southern portion of the BC trench area		
A_BT_W	Southern 200 East Area – representing the western portion of the BC trench area		
A_ILAW_C	Southern 200 East Area – representing the central portion of the ILAW site		
S_U_N	Southern 200 West Area – representing the northern portion of the 216-U-1&2 crib area		
S_U_S	Southern 200 West Area – representing the southern portion of the 216-U-1&2 crib area		
S_Z9	Southern 200 West Area – representing the 216-Z-9 trench area		

2002). However, based on the results of a recent compilation of contaminant distribution coefficients (K_d) for Hanford sediment (Cantrell et al. 2002), the six waste stream categories used in these assessments have been reduced to four.^(a)

⁽a) Cantrell KJ, RJ Serne, and GV Last, Pacific Northwest National Laboratory, Richland, Washington. A white paper, *Waste Stream Descriptions, Impact Zones and Associated K_d Estimates Including Rational for Selections*, dated May 16, 2003.

 K_d values used in the 1998 Composite Analysis were initially tabulated for six source term categories (Kincaid et al. 1998, Table E.2) and three impact zone categories (Kincaid et al. 1998, Table E.3). In addition to the three impact zone categories (High Impact, Intermediate Impact and Groundwater), another K_d category (Intermediate Impact Zone – Gravel) was included in the SAC initial assessment to represent very coarse lithologies composed of 90% by weight gravel. K_d measurements are generally conducted on material that is <2 millimeters in size. The first three impact zone categories mentioned assume that the material is sand size and that K_d values measured using <2 millimeter-size material are applicable. For materials that contain significant amounts of gravel, K_d values will be much lower than those determined with <2 millimeter-size material because the surface area and corresponding quantity of adsorption sites is much lower. For the Intermediate Impact Zone - Gravel category it is necessary to make a correction to K_d values due to the high gravel content. For the Intermediate Impact Zone – Gravel case, it was assumed that the material was 90% gravel and the corresponding correction factor was taken to be 0.31 for relatively high K_d contaminants (cesium, strontium, and plutonium) and 0.1 for low K_d contaminants (see Kaplan and Serne 2000, Appendix A). In future versions of the composite analysis, stratigraphic correlations will be used to estimate gravel contents of sediment to make gravel corrections to the K_d values rather than using an assumed gravel content of 90% for gravel rich sediment.

To better justify the selection of the K_d values for each waste stream designation and impact zone, it was determined that quantitative values (chemical concentrations), for each waste stream category should be assigned. This provides for a systematic approach for the assignment of K_d values that is less ambiguous and more technically defensible.

Based on review of the six waste stream designations, six designations were reduced to four. The previous six waste stream designations were:

- 1. High Organic/Very Acidic
- 2. High Organic/Near Neutral
- 3. High Salt/Very Basic
- 4. Chelates/High Salt
- 5. Low Organic/Low Salt/Acidic
- 6. Low Organic/Low Salt/Near Neutral

These were simplified to the following four:

- 1. Very Acidic (simplified from 1 above)
- 2. High Salt/Very Basic (same as 3 above)
- 3. Chelates/High Salt (same as 4 above)
- 4. Low Salt/Near Neutral (same 6 above with incorporation of 2 and 5)

The reasons for these simplifications are discussed in the following paragraphs. The high organic designation can be eliminated because waste streams that were termed high organic generally refer to waste streams containing significant concentrations of tributyl phosphate, hexone, kerosene, lard oil, and/or carbon tetrachloride. Except for tributyl phosphate, these organics compounds do not complex metals and radionuclides under normal aqueous environmental conditions and as a result will not enhance

their transport through chemical mechanisms. However, it is possible that if these materials occur as a free organic phase, they could significantly affect transport through multiphase flow and alteration of the hydrologic properties of the sediments.

Tributyl phosphate is a weak complexant and after any dilution will not be capable of significantly mobilizing metals and radionuclides. These organic compounds, if disposed in large quantities and high concentration, could potentially affect radionuclide and metal migration by creating a reducing zone; however, no field evidence for such an occurrence has been found. As a result of this simplification, the High Organic/Very Acidic waste stream was redesignated as the Very Acidic waste stream and the High Organic/Near Neutral waste stream was combined with the Low Salt/Near Neutral waste stream. The Low Organic/Low Salt/Acidic waste stream was combined with the Low Salt/Near Neutral waste stream because mildly acidic waste streams will generally be neutralized relatively quickly near the disposal location by calcite that occurs naturally in most Hanford sediment. Slower reactions with aluminosilicate minerals could also account for some acid neutralization.

To better justify the selection of K_d values, specific compositions have been assigned to each waste stream (high impact zone). These compositions are shown in Table 3.4. The compositions are meant to represent a major component that is generic for each waste stream category and not an actual measured component. Only major components that are expected to have a significant influence on adsorption are included. In the case of the Very Acidic waste stream, the assumed composition is largely a guess. No actual acid concentration data could be located for this waste stream. The composition of the High Salt/Very Basic waste stream provided in Table 3.4 is meant to represent a generic composite composition of Hanford fuel processing waste that has leaked from single-shell tanks or intentionally discharged to specific retention cribs. Because a large number of leaking single-shell tanks occur in the single-shell waste management areas (S-SX, B-BX-BY, T and TX-TY, and U), estimated compositions available for SX Tanks and Tank T-106 (Agnew et al. 1996) were used to guide the selected compositions. Similar to the High Salt/Very Basic waste stream, the composition selected to represent the Chelates/High Salt waste stream should be considered to be a generic composite composition and does not represent any single or specific waste stream. The concentration of ethylenediamine-tetraocietic acid (EDTA) was selected based on measured concentrations of chelating agents in actual tank waste (Campbell et al. 1998a, 1998b).

Intermediate impact zone compositions are assumed to be 10% of the concentrations assumed for the high impact zone (Table 3.4), except in the case of the Very Acidic waste stream where it is assumed that all the acid is neutralized in the High Impact zone. The un-impacted zone is assumed to have the composition of typical Hanford groundwater. Several typical compositions of Hanford groundwater (uncontaminated) are tabulated in (Cantrell et al. 2002). In general, Hanford groundwater is a calcium

Table 3.4. Waste Stream Designation and Assumed Compositions for Determination of K_d Values

Waste Stream	Composition
Very Acidic	1.0 M HNO ₃
High Salt/Very Basic	2 M NaOH, 4 M NaNO ₃ , 2 M NaNO ₂
Chelates/High Salt	1.0 M NaNO ₃ , 0.05 M EDTA, pH 12
Low Salt/Near Neutral	Same as Hanford Groundwater

bicarbonate dominated water with a pH that typically ranges from approximately 7.5 to 8.5. Other prominent major ions are sodium, chloride, sulfate, and magnesium. A total ion composition of between 4 and 10 meq/L is typical. Table 3.5 presents the waste chemistry designations used in the hydrostratigraphic templates.

3.2.4 Hydrostratigraphic Template Designations

A total of 63 hydrostratigraphic templates have been identified based on various combinations of the geographic areas, site types, and waste chemistry types. Table 3.6 provides a description of the general hydrostratigraphic templates established for each geographic area. Table 3.7 describes the site-specific templates set up for a number of key facilities within two of these general geographic areas.

Table 3.5. Waste Chemistry Designations Used in the Base Template Codes

Waste Chemistry Designation	Waste Stream Description
1	Very Acidic
2	High Salt/Very Basic
3	Chelates/High Salt
4	Low Salt/Near Neutral

Table 3.6. General Hydrostratigraphic Templates for Each Geographic Area

	Geographi	c Area	Waste Site	Гуреѕ	Waste
Template					Chemistry
Designation	Area	Designation ^(a)	Description	Designation ^(b)	Designation ^(d)
100C-4	100 B/C	С	Surface Facilities	100	4
116C-4]		Near Surface Facilities	116	4
100D-4	100 D	D	Surface Facilities	100	4
116D-4			Near Surface Facilities	116	4
100F-4	100 F	F	Surface Facilities	100	4
116F-4			Near Surface Facilities	116	4
100H-4	100 H	Н	Surface Facilities	100	4
116H-4]		Near Surface Facilities	116	4
100K-4	100 K	K	Surface Facilities	100	4
116K-4			Near Surface Facilities	116	4
166K-4			Reverse Wells	166	4
100N-4	100 N	N	Surface Facilities	100	4
116N-4			Near Surface Facilities	116	4
200G-4	Gable Mtn.	G	Surface Facilities	200	4
2001-4	200N	I	Surface Facilities	200	4
200E-4	E 200 E (B-Pond)	Е	Surface Facilities	200	4
200B-2	N 200 E (B-Plant)	В	Surface Facilities	200	2
200B-4]				4
216B-3]		Near Surface Facilities	216	3
216B-4]				4
241B-2]		Tanks	241	2
266B-4			Reverse Wells	266	4
267B-2				267 ^(c)	2
200A-2	S 200 E (PUREX,	A	Surface Facilities	200	2
200A-4	BC Cribs)				4
216A-2			Near Surface Facilities	216	2
216A-4					4
241A-2			Tanks	241	2
241A-3]				3
266A-4			Reverse Wells	266	4
200S-2	S 200 W (Redox,	S	Surface Facilities	200	2
200S-4	U-Plant, Z-Plant)				4

Table 3.6. (contd)

Template Designation	Geographic	e Area	Waste Site T	Waste Chemistry Designation ^(d)	
216S-1	S 200 W (Redox,	S	Near Surface Facilities	216	1
216S-2	U-Plant, Z-Plant)		'		2
216S-4]				4
241S-2			Tanks	241	2
241S-3					3
241S-4					4
266S-4			Reverse Wells	266	4
200T-2	N 200 W (T-Plant)	T	Surface Facilities	200	2
200T-4					4
216T-2]		Near Surface Facilities	216	2
216T-3]				3
216T-4]				4
241T-2]		Tanks	241	2
266T-2			Reverse Wells	266	2
266T-4					4
300R-4	300 Area (North	R	Surface Facilities	300	4
316R-4	Richland		Near Surface Facilities	316	4
400Q-4	400	Q	Surface Facilities	400	4
616M-4	600	M	Near Surface Facilities	616	4
616P-4	600	P	Near Surface Facilities	616	4
River	-	-	River	-	-

- (a) Assigned letter designation for geographic area.
- (b) Assigned number designation for waste site type: First number designates traditional Hanford Site area (i.e., 100, 200, 300, 400, 600 Areas); last two numbers designate waste site type (00 = surface facilities, 16 = near surface facilities, 41 = tanks, 66/67 = reverse wells).
- (c) Two designations are used for reverse wells that have very different depths within a single geographic area. The "67" designation distinguishes the very deep reverse wells from those at a more intermediate depth (66).
- (d) Assigned number designation for waste chemistry type.

Table 3.7. Site-Specific Templates Established for a Few Key Facilities

	Site-Specific Ar	rea	Waste Si	te Types	Waste
Template					Chemistry
Designation	Area	Designation ^(a)	Description	Designation ^(b)	Designation ^(d)
216A_BC_W-3	S 200 E, BC Cribs, Western	A_BC_W	Near Surface	216	3
	Portion		Facilities		
216A_BC_E-3	S 200 E, BC Cribs, Eastern	A_BC_E	Near Surface	216	3
	Portion		Facilities		
216A_BT_N-3	S 200 E, BC Trenches,	A_BT_N	Near Surface	216	3
216A_BT_N-4	Northern Portion		Facilities		4
216A_BT_S-3	S 200 E, BC Trenches,	A_BT_S	Near Surface	216	3
	Southern Portion	_	Facilities		
216A_BT_W-3	S 200 E, BC Trenches,	A_BT_W	Near Surface	216	3
	Western Portion		Facilities		
216A_ILAW_C-3	S 200 E, ILAW Site, Central	A_ILAW_C	Near Surface	216	3
	Portion		Facilities		
216S_U_N-4	S 200 W, 216-U-1&2 Area,	S_U_N	Near Surface	216	4
	Northern Portion		Facilities		
216S_U_S-4	S 200 W, 216-U-1&2 Area,	S_U_S	Near Surface	216	4
	Northern Portion		Facilities		
216S_Z9-1	S 200 W, 216-U-1&2 Area,	S_Z9	Near Surface	216	1
	Northern Portion		Facilities		

⁽a) Assigned letter designation for geographic area.

⁽b) Assigned number designation for waste site type: First number designates traditional Hanford Site area (i.e., 100, 200, 300, 400, 600 Areas); last two numbers designate waste site type (00 = surface facilities, 16 = near surface facilities, 41 = tanks, 66/67 = reverse wells).

⁽c) Two designations are used for reverse wells that have very different depths within a single geographic area. The "67" designation distinguishes the very deep reverse wells from those at a more intermediate depth (66).

⁽d) Assigned number designation for waste chemistry type.

4.0 Input Parameters

This section describes the input data sets assembled for use in vadose zone modeling for the 2004 Composite Analysis.

4.1 Hydrostratigraphy

The geology of the vadose zone forms the framework through which contaminants move. The physical structure of the vadose zone, along with its hydraulic and geochemical properties, controls the migration and distribution of contaminants. Of particular interest are the interrelationships between the coarse- and fine-grained sediments within the vadose zone, and the degree of contrast in their physical and geochemical properties.

As described by Kincaid et al. 2004, the large scale and complexity of a cumulative effects assessment for the entire Hanford Site necessitates the use of a simplified modeling approach. In this approach, industrial waste sites were grouped into one of 17 geographic areas that were identified as having unique hydrostratigraphic properties. The vadose zone beneath each geographic area is represented as a single one-dimensional hydrostratigraphic column. The hydrostratigraphic information that described a geographic area was assembled into a common template for all waste sites within that area. These templates were assembled from existing information including:

- Driller's logs, geologists' logs, and geophysical logs
- Published interpretive depths to the top and bottom surfaces of hydrogeologic units
- Surface elevations (to convert hydrogeologic unit depths to elevations)
- Elevation of the 1944 water table (to define the bottom of the vadose zone prior to waste disposal)

In general, the main hydrostratigraphic units, contact depths, and thicknesses were taken from published maps and cross-sections, where available. The estimated average strata thicknesses were used to assemble the generalized columns extending from the surface to the 1944 water table (Kipp and Mudd 1973). However, because the sum of the average thicknesses did not always equal the distance from the ground surface to the water table, small adjustments were made to normalize the average strata thicknesses to equal the total thickness of the vadose zone. Table 4.1 lists the published references used to assign hydrogeologic units to each of the hydrostratigraphic templates.

Since lithofacies identification and geologic nomenclature has varied over time and by published sources, some translation was necessary to relate the major geologic units to a common classification. Table 4.2 describes the generalized hydrostratigraphic nomenclature used in this study based on that defined by DOE (2002), and Lindsey (1996). Appendix A provides the hydrostratigraphic column for each geographic area, including the layer thicknesses and their hydraulic and geochemical property designations.

Table 4.1. Sources of Hydrogeologic Data for the Seventeen Geographic Areas to be Analyzed

Geographic Area	Designation	References
100 B/C	C	Lindberg 1993a; Lindsey 1992; Peterson et al. 1996
100 D	D	Lindsey and Jaeger 1993; DOE, 1993b; Lindsey 1992; Peterson et al. 1996
100 F	F	Raidl 1994; Lindsey 1992; Peterson et al. 1996
100 H	Н	Lindsey and Jaeger 1993; Liikala et al. 1988; Vermuel et al. 1995; DOE
		1993b; Peterson et al. 1996
100 K	K	Lindsey 1992; Lindberg 1995; Peterson et al. 1996
100 N	N	Hartman and Lindsey 1993
Gable Mountain Pond	G	Lindsey et al. 1992b; DOE 1993c; DOE 1993d; Wurstner et al. 1995
Area		
200 N	I	Lindsey et al. 1992b; DOE 1993c; DOE 1993d; Wurstner et al. 1995
E 200 E (B-Pond)	Е	Barnett et al. 2000; Cearlock et al. 2000; Lindsey et al. 1992b; Wurstner et al.
		1995
N 200 E (B-Plant)	В	Lindsey et al. 1992b; Price and Fecht 1976a, b, c; Tallman et al. 1979;
		Wurstner et al. 1995; Wood et al. 2000
S 200 E (PUREX, BC	A	Lindsey et al. 1992b; Reidel and Horton 1999; Valenta et al. 2000; Reidel
cribs, BC Trenches,	A_BC	et al. 2001; Reidel and Ho 2002; Tallman et al. 1979; Wurstner et al. 1995
ILAW)	A_BT	
	A_ILAW	
S 200 W (Redox, U-	S	Johnson and Chou 1988; Lindsey et al. 1992a; Price and Fecht 1976d; Slate
Plant, Z-Plant)	S-U	2000; Tallman et al. 1979; Wurstner et al. 1995; Rohay et al. 1994; Connelly
	S-Z9	et al. 1992a; Last et al. 1989; Last and Rohay 1993; Swanson et al. 1999; Well
		logs for 299-W19-14, -15, and -16; and borehole data from wells 299-W15-8,
		-9, -83, -84, -86, -95, -101, and -207.
N 200 W (T-Plant)	Т	Lindsey et al. 1992a; Slate 2000; Tallman et al. 1979; Wurstner et al. 1995
300 Area (North	R	Gaylord and Poeter 1991; Lindberg and Bond 1979; Schalla et al. 1988;
Richland)		Swanson et al. 1992
400 Area	Q	HEDL, 1975; Meier Associates Log Book Project V-749; Well logs from
·		499-S1-8J, and 499-S1-7B.
600 Area (618-10	P	Well Logs from 699-S6-E4A
Area)		
600 Area (618-11	M	Well Logs from 699-13-3A
Area, Energy		
Northwest)		

In the simplified modeling approach selected for the composite analysis, the number and thicknesses of the hydrostratigraphic units within each template remain fixed. However, it must be recognized that there is uncertainty associated with the configuration of the hydrostratigraphic columns. The primary sources of uncertainty relate to drilling and sampling techniques, borehole logging, elevation control, and interpretation of the stratigraphy.

Table 4.2. Hydrostratigraphic Units Used in this Study (after DOE 2002 and Lindsey 1996)

Formation/Unit	Facies/Subunit	Code	Description
Holocene	Backfill	HDb	Poorly sorted gravel, sand, and silt derived from the Hanford formation and/or Holocene deposits
	Medium-grained, Cross-Bedded, Well Sorted	HDs	Medium-grained dune sand, moderate to well sorted, and cross laminated to cross-bedded.
Hanford formation	Interbedded Sand- to Silt- dominated	HISSD	Rhythmite sequences of slackwater deposits consisting of graded beds of horizontal or climbing ripple laminated sand, to fine sand, to silt (laminated to massively bedded).
	Sand-Dominated, Silty Sand	HSD(f)	Silt to fine sand, massively bedded to horizontally laminated or cross laminated.
	Sand-Dominated, Fine Sand	HSD-Sm	Fine to coarse sand, massively bedded, with or without silt.
	Sand-Dominated, Coarse Sand	HSD-Sh(c)	Medium to coarse sand with minor amounts of pebbly sand, exhibiting horizontal to low-angle cross stratification.
	Sand-Dominated, Gravelly Sand	HSD(c)	Medium to coarse sand to pebbly sand (with up to 30 wt% very fine pebble to cobble), with high angle planar-tabular cross stratification to trough cross-stratification
	Gravel- Dominated	HGD	Silty sandy pebble to boulder gravel (with 30-60 wt% gravel), massive to cross stratified.
	Gravel- Dominated, Coarse	HGD(c)	Pebble to boulder gravel (with greater than 60 wt% gravel), to silty sandy gravel, massive to cross stratified.
Cold Creek unit	Fine-Grained, Laminated to Massive	CCUf(lam- msv)	Fine sand, silt, and/or clay, with a buff, pale to dark brown color, well sorted to very well sorted, micaceous, and having high natural-gamma activity
	Coarse to Fine- Grained, Carbonate Cemented	CCUf- c(calc)	Calcium-carbonate cemented clay, silt, sand, and/or gravel, white to light gray in color, very poor to moderately sorted, with a massive to platy structure and bioturbated with root casts (rhyzoliths).
Ringold Formation	Fluvial Sand (Member of Taylor Flat)	Rtf	Interstratified sand and silt deposits
	Fluvial Gravel (Member of Wooded Island, subunit E)	Rwi(e)	Moderate to strongly cemented well rounded gravel and sand deposits, and interstratified finer-grained deposits.

4.2 Hydraulic Properties

Hydraulic property data for the vadose zone simulations were derived from the laboratory measurements of 284 soil samples (both repacked and splitspoon samples) taken from the 100 and 200 Areas (Appendix B). These data were selected from a catalog of vadose zone hydraulic properties (Freeman et al. 2002) and a subsequent prototype database (Freeman and Last 2003). Because the

hydraulic property data are rather limited in regard to the spatial location of samples and the soil types represented, individual stochastic data sets were developed to represent ten different soil classes. These ten classes build on the six soil classes originally identified by Khaleel and Freeman (1995) based on texture (i.e., particle size), International Society of Soil Science (ISSS) classification, and moisture retention curve characteristics. Four additional soil classes were incorporated to separate out the Cold Creek unit sediment, add additional detail for the Hanford formation sand-dominated sediment, and add a new class for very coarse gravel. The 10 soil hydraulic property classes and their associated hydraulic property distributions were later correlated to the hydrostratigraphic units used in the 17 geographic area templates. Table 4.3 describes the hydraulic-property soil classes to be used in the composite analysis.

The statistical distributions of van Genuchten model (van Genuchten 1980) parameters, saturated hydraulic conductivity, and bulk density data were developed from laboratory data described in a catalog of vadose zone hydraulic properties by Freeman et al. (2001, 2002), and a subsequent prototype database

Table 4.3. Description of Hydraulic-Property Soil Classes

Formation	Soil Class	Code	Description	Hydrostratigraphic Unit Code(s)
Holocene Deposits	Backfill	Bf	Sand and gravel mixed with finer fraction. Same as the SSG soil category identified by Khaleel and Freeman (1995)	HDb
Hanford formation	Silty Sand	Hss	Sand mixed with finer fraction, containing >50% fine sands, silt, and clay, with >15% silt and clay. Derived from the SS soil category identified by Khaleel and Freeman (1995)	HISSD/HSD(f)
	Fine Sand	Hfs	Sand, containing 35-70% fine sand, silt, and clay, with <15% silt and clay. Derived from the S soil category identified by Khaleel and Freeman (1995)	HSD-Sm
	Coarse Sand	Hes	Sand, containing >60% coarse sand. Derived from the S soil category identified by Khaleel and Freeman (1995)	HSD-Sh(c)
	Gravelly Sand	Hgs	Gravelly sand. Same as the GS soil category identified by Khaleel and Freeman (1995)	HSD(c)
	Sandy Gravel	Hg	Sandy gravel for which gravel content is approximately <60%. Same as the SG1 soil category identified by Khaleel and Freeman (1995)	HGD
	Gravel	Hrg	Very high gravel content soils (>60% gravel) from the 100 areas (along the river).	HGD(c)
Cold Creek unit	Silt Dominated	PPlz	Derived from the SS soil category identified by Khaleel and Freeman (1995) but correlated to Cold Creek unit silt. Includes additional samples from borehole B8814.	CCUf(lam-msv)
	Caliche	PPlc	Derived from the SS soil category identified by Khaleel and Freeman (1995) but correlated to the Cold Creek unit carbonate.	CCUf-c(calc)
Ringold Formation	Gravel Dominated	Rg	Sandy gravel for which gravel content is approximately >60%. Same as the SG2 soil category identified by Khaleel and Freeman (1995).	Rwi(e)

(Freeman and Last 2003). Ideally, all parameters in this database should be corrected for gravel content using the same gravel-correction procedure. Some of the parameters are known to have been corrected using the Gardner method (e.g., Khaleel et al. 1997). However, it is not clear that all samples were treated in a consistent manner. Gravel percentages are included in Tables 4.4 to 4.8 to indicate which soil classes might be affected. Future revisions of this database ought to address any disparity that might exist among samples. Estimates for longitudinal dispersivity were primarily taken from Ho et al. (1999). Values for residual saturation (S_r) were calculated by dividing the raw residual water content (θ_s) by the raw saturated content (θ_s). Effective porosity is assumed to be equal to the saturated water content (θ_s).

The high, low, mean, and standard deviation values were calculated for each soil hydraulic property class. However, it should be noted that most of these soil classes do not have enough data points to qualify as a statistically significant distribution (Warrick et al. 1986). The residual water content (S_r), saturated water content (S_r), bulk density (S_r), gravel content, and fitting parameter S_r are assumed as normal Gaussian distributions based, in part on the report of Khaleel and Freeman (1995). The saturated hydraulic conductivity (S_r) and the fitting parameter S_r , are treated as lognormal distributions, in accordance with Domenico and Schwartz (1990) and Carsel and Parrish (1988), respectively. In addition to the normal distribution statistics, the statistics for the log-normal parameters are also included and truncation values are calculated for all parameters. Although Carsel and Parrish (1988) have reported cross-correlations between a number of these parameters, recent examination of the Hanford Site data have not found any statistically significant correlations. (a)

In addition to statistical tables for the full suite of samples, subsets of samples were also assembled near specific sites of interest. Site-specific data sets for the 200 West Area, BC cribs and trenches, 200-UP-1 (216-U-1 and -2 cribs), and the 200-ZP-1 (216-Z-9 trench) were also assembled. The site-specific data for the 216-U-1 and -2 cribs were derived from the S-SX tank farm, 216-U-1 and -2 crib, and Environmental Restoration Disposal Facility samples. The 216-Z-9 site-specific data consists of samples from T Tank Farms, the 216-ZP-1 area, the 218-W-5 burial grounds, and project C-018-H. A composite table consisting of only 200 West Area samples was also created as part of this task. This data set provides a greater sample population that is unique to the unsaturated hydraulic properties found in the 200 West Area plateau sediments. The site-specific data for the BC cribs and trenches are derived from the closest sites to the facility, the immobilized low-activity waste (ILAW) site, the Sission and Lu Injection test site, and U.S. Ecology. A disadvantage to using only those sample sets close to the site of interest is that the population size is greatly diminished resulting in cases where the statistical distribution may not adequately represent the actual formation properties.

Methods to increase the sample size (e.g., use an inverse distance weighting)^(b) or otherwise incorporate information from large data sets (e.g., Bayesian Updating)^(b) yet still account for site-specific

⁽a) Freeman EJ and ML Rockhold. 2003. Estimation of Site-Specific Probability Distribution Functions for Soil Hydraulic Parameters using Bayesian Updating. Letter Report, Pacific Northwest National Laboratory, Richland, Washington.

⁽b) Freeman EJ. May 14, 2003. *Revised SAC Statistical Properties Tables of Vadose Hydraulic Properties*. Letter Report, Pacific Northwest National Laboratory, Richland, Washington.

information are being examined. However, for the purposes of the 2004 Composite Analysis, the site-specific parameter distributions were based on equally weighted parameter values from samples nearest the site of interest. Tables 4.4 to 4.8 present the hydraulic property distributions for the Hanford site-wide data set as well as the site-specific data sets.

Table 4.4. Statistical Mean Values for Site-Wide Samples

	Site-Wide												
Soil		α		θ_R	θ_s	K_s		%	Bulk Density				
Class	Count	(1/cm)	n	(cm ³ /cm ³)	(cm ³ /cm ³)	(cm/sec)	S_r	gravel	(g/cm ³)				
Bf	6	3.20E-02	1.400	0.030	0.262	1.50E-02	0.10		1.94				
Hss	38	7.71E-03	1.915	0.072	0.445	8.58E-05	0.16	0.18	1.61				
Hfs	40	2.49E-02	2.107	0.049	0.397	2.87E-04	0.11	0.57	1.60				
Hcs	82	5.85E-02	2.020	0.031	0.353	2.19E-03	0.08	2.55	1.66				
Hgs	17	1.34E-02	2.111	0.046	0.250	4.73E-04	0.17	25.78	1.92				
Hg	29	1.79E-02	1.727	0.023	0.167	3.56E-04	0.14	51.42	1.91				
Hrg	40	7.40E-03	1.831	0.020	0.102	1.46E-03	0.20	67.63	1.97				
PPlz	9	5.52E-03	2.101	0.034	0.420	5.57E-05	0.08	0.44	1.68				
PPlc	16	1.08E-02	1.727	0.072	0.306	5.00E-04	0.21	16.73	1.71				
Rg	18	7.81E-03	1.697	0.063	0.178	4.13E-04	0.23	46.08	1.90				

Table 4.5. Statistical Mean Values for BC-Crib Samples

	BC-Cribs													
Soil		α		$ heta_R$	θ_s	K_s		%	Bulk Density					
Class	Count	(1/cm)	n	(cm ³ /cm ³)	(cm^3/cm^3)	(cm/sec)	S_r	gravel	(g/cm ³)					
Bf	6	3.20E-02	1.400	0.030	0.262	1.50E-02	0.10		1.94					
Hfs_BC	18	2.08E-02	2.507	0.033	0.380	2.25E-03	0.09	0.38	1.65					
Hcs_BC	46	7.19E-02	2.047	0.026	0.357	5.32E-03	0.07	2.68	1.67					
Hgs	5	3.07E-02	1.872	0.040	0.271	3.02E-03	0.15	17.66	1.95					

Table 4.6. Statistical Mean Values for U1 & U2 Samples

	U1 and U2													
Soil		α		$\theta_{\scriptscriptstyle R}$	θ_s	K_s			Bulk Density					
Class	Count	(1/cm)	n	(cm ³ /cm ³)	(cm ³ /cm ³)	(cm/sec)	S_r	% gravel	(g/cm ³)					
Bf	6	3.20E-02	1.400	0.030	0.262	1.50E-02	0.10		1.94					
Hss_U	6	6.78E-03	2.347	0.066	0.437	2.49E-05	0.15	0.00	1.58					
Hfs_U	4	1.25E-02	2.451	0.042	0.347	1.71E-05	0.12	0.00	1.72					
Hg_U	3	1.14E-02	1.845	0.029	0.150	2.88E-04	0.20	57.10	2.09					
PPlz_U	5	4.73E-03	2.020	0.035	0.398	7.27E-06	0.09	0.08	1.71					
Rg_U	7	1.33E-02	1.768	0.144	0.318	7.83E-05	0.38	16.49	1.82					

Table 4.7. Statistical Mean Values for 200-ZP-1 Samples

	200-ZP-1													
Soil		α	-	θ_R	θ_s	K_s			Bulk Density					
Class	Count	(1/cm)	n	(cm ³ /cm ³)	(cm^3/cm^3)	(cm/sec)	S_r	% gravel	(g/cm ³)					
Bf	6	3.20E-02	1.400	0.030	0.262	1.50E-02	0.10		1.94					
Hss_Z	5	2.79E-03	1.840	0.047	0.351	6.55E-06	0.13	0.00	1.80					
Hfs_Z	4	8.33E-03	1.903	0.042	0.366	7.88E-05	0.11	0.75	1.68					
Hcs_Z	5	6.65E-02	1.692	0.021	0.292	1.49E-03	0.07	0.00	1.56					
Hg_Z	9	1.86E-02	1.711	0.026	0.156	3.51E-03	0.16	53.44	1.79					
PPlz_Z	4	6.69E-03	2.203	0.033	0.448	7.11E-04	0.07	1.00	1.58					
PPlc_Z	15	1.09E-02	1.734	0.075	0.312	5.74E-04	0.22	15.07	1.68					

4.2.1 Site-Wide Hydraulic Property Distributions

The site-wide sample distribution (Table 4.4) uses all the data in each of the soil classes to calculate the statistical mean van Genuchten parameters that were then used to generate the hydraulic properties curves shown in Figures 4.1, 4.2, and 4.3. Figure 4.1 shows that the Hanford formation silty sand and the Cold Creek unit silt attain the highest saturated water content, while the Hanford formation coarse gravels and Hanford formation sandy gravels have the lowest water content. Table 4.4 illustrates that the finer textured sediments typically have greater saturated water content, lower saturated hydraulic conductivity

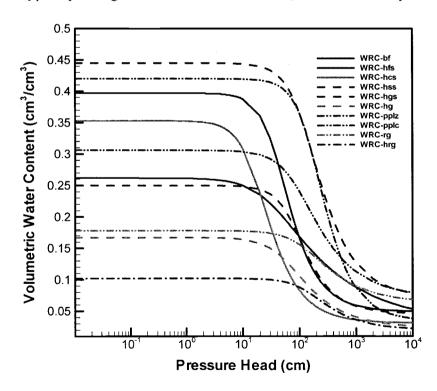


Figure 4.1. Formation Specific Water Retention Curves for the Site-Wide Distribution

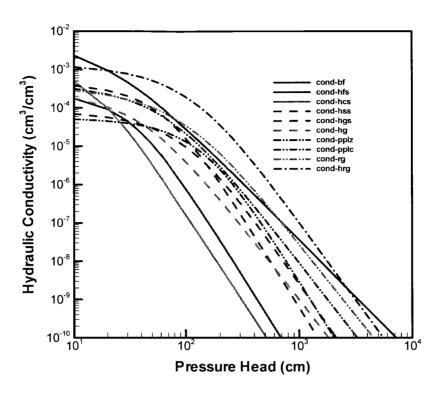


Figure 4.2. Formation Specific Hydraulic Conductivity Curves for the Site-Wide Distribution

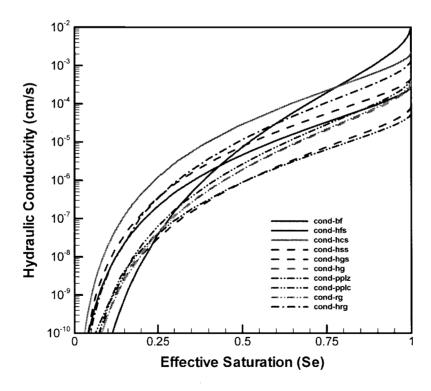


Figure 4.3. Formation Specific Hydraulic Conductivity Curves Versus Saturation for the Site-Wide Distribution

and lower bulk density. As the samples become coarser the water content declines, saturated hydraulic conductivity increases and bulk density increases. The properties in Table 4.4 and Figure 4.1 represent matrix characteristics and do not account for preferential flow through cracks (refer to et al. 2002, 2003).

Uncertainties arise from the drilling and sampling methods used to collect the samples (e.g., corebarrel, splitspoon), how the samples are handled in the lab (e.g., repacked), subjectivity in assigning the samples to various geologic formations and facies (i.e., soil classes), systematic or measurement errors associated with the laboratory analyses, and scaling issues when using small sample data to represent larger field scale processes.

The saturated hydraulic conductivity is highest for the backfill (B) and Hanford coarse gravel (Hcg) and lowest for the silty Cold Creek unit (PPlz) and Hanford formation silty sand (Hss). The hydraulic conductivity does not drop off rapidly as would be expected for the coarse textured sediment. This may indicate a higher fraction of fines than accounted for.

4.2.2 Site-Specific Hydraulic Property Distributions

When evaluating the hydraulic properties at a particular location it is valuable to only use those data that are most representative of the hydraulic properties at that site. Three sites were selected from which to generate site-specific hydraulic properties data sets: 1) the BC cribs and trenches, 2) the 216-U-1 and -2 crib area, and 3) the 216-Z-9 trench area. A fourth set of hydraulic property data was generated for all 200 West Area samples. Tables 4.5 to 4.8 list the mean hydraulic property data derived for each of these specific areas. Appendix B provides the hydraulic property distributions for the each site-wide and site-specific soil class.

4.2.3 Application to Vadose Zone Simulations

Each vadose zone hydrostratigraphic template represents a one-dimensional soil column made up of several hydrostratigraphic units. Each hydrostratigraphic unit occupies a number of model nodes depending on the thickness of the hydrostratigraphic unit. The hydraulic properties for each hydrostratigraphic unit are determined by stochastically sampling the probability distribution function for each parameter, for a given simulation (realization). All model nodes within a single hydrogeologic unit are assigned the same hydraulic properties for a single realization.

4.2.3.1 Conditioning of One-Dimensional Flow Simulations Against Detailed Site-Specific Assessments

Several studies were conducted to examine multiple hydrostratigraphic models and two-dimensional vadose zone simulations of selected waste sites where previous one-dimensional simulations failed to provide reasonable results. One of the main areas of interest was the BC cribs and trenches. Here multiple hydrostratigraphic profiles (templates) were developed to generate reasonable two-dimensional representations of the vadose zone. Multiple two-dimensional flow simulations were conducted to provide the basis with which to estimate the wetted column area needed as input for one-dimensional flow

and transport simulations (Appendix C). Additional work was aimed at trying to incorporate the up scaling techniques developed through the Science and Technology Project (Zhang et al. 2002) to improve hydraulic property estimates for the BC crib and trench area.

Table 4.8. Statistical Mean Values for 200 West Area Samples

				2	200W				
Soil Class	Count	α (1/cm)	n	θ_R (cm ³ /cm ³)	θ_s (cm ³ /cm ³)	K_s (cm/sec)	S_r	% gravel	Bulk Density (g/cm³)
Bf	6	0.032	1.4	0.03	0.262	1.50E-02	0.102		1.94
Hss_2W	11	4.53E-03	2.116	0.057	0.398	1.91E-05	0.141	0.00	1.67
Hfs_2W	8	1.02E-02	2.177	0.042	0.356	3.67E-05	0.118	0.38	1.70
Hcs_2W	7	4.15E-02	1.759	0.026	0.318	1.09E-03	0.077	2.14	1.65
Hgs_2W	2	7.90E-03	2.223	0.030	0.273	2.35E-04	0.133	24.00	1.81
Hg_2W	12	1.65E-02	1.745	0.027	0.154	1.48E-03	0.172	54.36	1.89
PPlz	9	5.52E-03	2.101	0.034	0.420	5.57E-05	0.080	0.49	1.66
PPlc	16	1.08E-02	1.727	0.072	0.306	5.00E-04	0.214	16.73	1.71
Rg_2W	8	1.32E-02	1.753	0.126	0.297	1.06E-04	0.334	22.18	1.84

Another main area of interest was the 216-U-1 and -2 cribs. Here, another approach has been taken to model this site as two separate sites to account for the multiple release mechanisms. Field data indicate this location experienced a fast path release (perhaps due to flow through a borehole annulus or similar mechanism) that allowed a significant quantity of contamination to effectively bypass the vadose zone and travel directly to the surface aquifer. Because the mechanism for this fast path is not characterized, the 216-U-1 and -2 site was modeled with an empirical two-site arrangement wherein a duplicate site, "216-U-1 and -2-Fast" was defined that uses a special hydrostratigraphic template that immediately releases any waste it receives directly to groundwater. No waste is routed to this "fast" site by the inventory model. However, a remedial action is declared in the overall SAC model input set that declares that a fraction of the waste in the vadose zone in the year of the suspected fast path event (1988) is to be remediated from 216-U-1 and -2 site and sent to the 216-U-1 and -2-Fast site (which effectively sends it immediately to the surface aquifer). The fraction used for this remediation was determined by dividing the estimated contaminant mass in the aquifer after the fast path event (as determined by history matching data prepared by Murray et al. (2004) by the total mass in the vadose zone at 216-U-1 and -2 in 1988 (as modeled in an initial median-inputs simulation of the 216-U-1 and -2 site). Thus, the model is effectively forced to deliver the field-observed mass of contaminant directly from the vadose zone to groundwater in a single event in 1988.

Several other sites (e.g., the Integrated Disposal Facility [IDF, formerly the Immobilized Low-Level Activity Waste facility], and the tank farms) are the subject of more detailed site-specific performance assessments. Thus, efforts were made to incorporate the results of these performance assessments more directly into the composite analysis, and/or to scale the composite analysis model results so that the central tendency of the results mimics the deterministic results from these site-specific assessments. None of these more-detailed site-specific performance assessments are stochastic, so the results are used

directly in SAC median-inputs runs in place of the embedded STOMP one-dimensional model results. The results are also used to calibrate the STOMP one-dimensional model at these sites so that the stochastic simulations will better mimic the expected behavior of the site-specific assessments where they run stochastically with the SAC data. This is done by comparing the release rates of the median-inputs STOMP model in SAC for these sites to the more-detailed site-specific modeling results for a range of vadose zone wetted area scaling factors, and choosing the factor that results in the best agreement for use in later stochastic simulations. This is similar to the approach used for the BC cribs and trenches in which the one-dimensional model used in SAC was calibrated against idealized two-dimensional models.

4.2.4 Transport Parameters

For the 2004 Composite Analysis, the two key parameters that will govern transport of contaminants in the subsurface are the dispersivity and the species-specific water content dependent diffusion coefficient. The product of dispersivity (λ) and pore water velocity yields the mechanical dispersion coefficient, which relates the dispersive solute flux to the solute concentration gradient. Longitudinal dispersivity (i.e., in the direction of flow) is generally larger than dispersivity in the transverse direction and it is also scale dependent (Khaleel et al. 2002). Field measurements of dispersivity are extremely rare and small-scale laboratory measurements have only marginal utility in estimating field values (Meyer et al. 2004). Estimates of longitudinal dispersivity for the composite analysis were primarily taken from Ho et al. (1999). In the absence of data, dispersivity values are often based on simple guidelines related to the size of the computational elements in numerical simulation codes.

Dispersion during transport of contaminants can potentially be enhanced when the contaminants react with either the sediments or the fluid or gas constituents. The enhanced macrodispersion phenomenon is not well understood and is therefore a current research topic (e.g., Khaleel et al. 2003). Although not entirely understood, enhanced macrodispersion has been estimated at specific sites at Hanford. For example, the modeling data package for the S-SX FIR (Khaleel et al. 2001) suggested that dispersion of cesium was enhanced by 10 to 15% for all but the plio-pleistocene layer, for which the enhancement factor was roughly a factor of 2. Enhanced macrodispersion is not addressed in the current version of the Composite Analysis but will be considered for future versions.

The diffusion coefficient is the proportionality factor in Fick's law that relates the diffusive transport flux to the gradient in solute concentration (Meyer et al. 2004). According to Meyer et al., the diffusion process results in mass transport from regions of high solute concentration to regions of lower concentration and occurs as a result of the random thermal motion (Brownian motion) of molecules and atoms. The diffusion process will be represented in the 2004 Composite Analysis. Each contaminant species will be assigned a unique free-water diffusion coefficient that applies to diffusion in dilute water solution. In the subsurface environment, porous medium and the water content will affect the diffusion process. Thus, the *effective* diffusion coefficient will be a function of the tortuosity of the porous medium and the water content. The tortuosity will be represented using the Millington and Quirk tortuosity model. Finally, reactive solutes can affect diffusion. The resulting *apparent* coefficient will be represented as a function of the water content, bulk density, and sorption coefficient as explained by Meyer et al. (2004).

4.3 Contaminant Distribution Coefficients

Geochemical properties were assigned to each hydrogeologic unit, in a manner similar to that done for the 1998 Composite Analysis (Kincaid et al. 1998). The waste characteristics were assumed to dominate the near-field mobility of the contaminants in the vadose zone. After being in contact with vadose zone sediments and soil water for some distance, the waste undergoes a change in its mobility based on buffering of the contaminant solution by the vadose zone sediments. Thus, distribution coefficients were defined separately for each contaminant in the upper vadose zone (near-field or high impact zone) and in the lower vadose zone (far-field or intermediate impact zone) (Kincaid et al. 1998).

Distribution coefficient zones were defined as either high impact or intermediate impact depending on the nature of the contamination fluid. Zones in which the organic concentration, pH, or salt concentration in the fluids may have affected the K_d values were designated high-impact. Zones in which the acidic or basic nature of the wastes was estimated to have been neutralized by the natural soil were designated intermediate impact. Kincaid et al. (1998) estimated the depths of this transition zone by examining the peak location of beta/gamma contamination (as presented by Fecht et al. 1977) for 200 Area cribs receiving very acid or high-salt/very basic waste. In general, these transition depths ranged from 10 to 40 meters. Given the limited data available on which to base further interpretations on the depths of transition, and the desire to simplify the numerical simulations, a slightly different approach was used here. Generally, the hydrogeologic unit into which waste streams were introduced was designated as high-impact regardless of waste stream characteristics. If those hydrogeologic units were thin (e.g., <1 meter), then the hydrogeologic unit immediately below that into which the waste stream was introduced was also designated high-impact. All other hydrogeologic units lower in the profile were designated intermediate impact. This approach enables us to keep the numerical simulations relatively simple by using the existing number of hydrogeologic units (i.e., we did not have to add new layers to make the K_d change where it might have occurred within a single hydrogeologic unit). At the same time, the depths of change, corresponding to the thickness of the hydrogeologic units, are still on the same scale (tens of meters) as those used by Kincaid et al. (1998). Appendix A provides the detailed hydrogeologic columns and locations of the various K_d zones, for each base template.

As described in Section 3.2.3, several K_d classes were defined for mapping distribution coefficients to high or intermediate impact zones and chemical waste type. These K_d classes were labeled using a two or three digit alpha-numeric code. The first digit represents the waste chemistry type (numbers 1 through 4) (see Table 3.5). The second digit represents the impact zone (i.e., H for high impact [i.e., near field vadose zone], I for intermediate impact [i.e., far field vadose zone], or G for the zone not impacted [i.e., very far field vadose] and groundwater). For K_d values in the intermediate impact zone, a third digit was added to identify those K_d classes that were adjusted for the gravel-dominated hydrostratigraphic units. To account for the common observation that significant gravel content decreases K_d values (Kaplan and Serne 2000), the intermediate impact zone for each K_d class in the intermediate impact zone was subdivided into gravel rich and gravel poor zones. K_d classes with a third digit of "1" pertain to gravel poor (i.e., sand-dominated) strata and K_d classes ending in a "2" pertain to gravel rich (i.e., gravel dominated) strata (See Section 3.2.3).

Kincaid et al. (2004) identified sixteen radionuclides as contaminants of concern to be addressed in the composite analysis, see Table 4.9. However, two of these radionuclides, radium-226 and protatctinium-231 are to be simulated as progeny of uranium-234 and uranium-238, and will not be directly incorporated into the flow and transport simulations for the 2004 Composite Analysis. Thus, K_d estimates were not developed for those contaminants. For all other contaminants of interest, a best estimate K_d value and range (minimum and maximum) were developed for each K_d class. A brief discussion for each contaminant is presented below. Probability distribution functions for these K_d values were generated according to the following set of rules and derived from the minimum, maximum, and best estimate K_d values.

Table 4.9. List of Contaminants of Concern to be Included in the 2004 Composite Analysis (Kincaid et al. 2003)

	Contaminants of Concern	
Tritium	Carbon-14	
Chlorine-36	Selenium-79	
Strontium-90	Technetium-99	
Iodine-129	Cesium-137	
Europium-152 ^(a)	Radium-226 ^(b)	
Protactinium-231 ^(c)	Uranium-233	
Uranium-234 ^(d)	Uranium-235 ^(e)	
Uranium-238 ^(d)	Neptunium-237	

- (a) Europium-152 will be simulated using median values in a deterministic simulation. Because of its relatively short decay half-life, the simulation will extend at most two or three hundred years beyond Hanford Site closure.
- (b) Radium-226 will be simulated as progeny of U-234 and U-238. It will be further evaluated in the 2004 Composite Analysis because the chemical separation for uranium may have placed radium-226 in Hanford wastes at levels not in secular equilibrium with the uranium in the waste.
- (c) Protactinium-231 will be simulated as progeny of U-238. It will be further evaluated in the 2004 Composite Analysis because the chemical separation for uranium may have placed protactinium-231 in Hanford wastes at levels not in secular equilibrium with the uranium in the waste.
- (d) Uranium-238 and uranium-234 will be summed and shown as uranium-238 to represent both in this simulation. It is assumed that these two uranium isotopes are always in secular equilibrium.
- (e) Uranium-235 is modeled separately to properly generate protactinium-231 through radioactive decay and progeny ingrowth.

Case #1: Where the minimum estimate, best estimate, and maximum estimate were all greater than zero, a lognormal distribution was assumed. The best estimate was assigned to the median value. The minimum estimate was assigned to the lower 1% tail of the distribution, and the maximum estimate was not used in defining the distribution.

Case #2: Where the minimum estimate was zero, but the best estimate and maximum estimate were greater than zero. A lognormal distribution was used, with the best estimate assigned to the median value, the lower 1% tail of the distribution assigned to the value 0.001, and the maximum estimate used to define a probability truncation limit for the upper tail of the distribution (if less than 0.99 probability, otherwise truncation was set to 0.99).

Case #3: Where the minimum and best estimates were zero, but the maximum estimate was greater than zero. A composite distribution was used. The value zero was assigned a 50%

probability. The other portion of the distribution was assigned a triangular distribution where the minimum and mode were both zero and the maximum was assigned to the upper tail estimate.

In those cases where a lognormal distribution was assumed, the lognormal distributions were truncated at the 1% and 99% levels, thereby preventing the generation of values that could fall below the minimum estimate.

Table 4.10 provides the current compilation of distribution coefficients for each waste stream category and impact zone (derived from the Contaminant Distribution Coefficient Database and Users Guide by Cantrell et al. 2002, 2003a). The hydrostratigraphic templates provided in Appendix A identify the K_d classes assigned to each hydrostratigraphic unit for each geographic and site-specific area. As with the hydraulic parameters, all model nodes within a single hydrogeologic unit are assigned the same K_d values for a given realization.

4.3.1 Tritium

The best estimates for K_d values of tritium are zero, and the ranges were selected to be zero for all source and impact zone categories. It is assumed that tritium atoms are incorporated into water molecules and, as a result, no adsorption or other significant geochemical interactions are expected.

4.3.2 Carbon-14

Under typical Hanford conditions, it is assumed that carbon-14 will occur predominately as the bicarbonate ion $(H^{14}CO_3^{-1})$, though at high pH bicarbonate will deprotonate to carbonate $(^{14}CO_3^{-2})$ and at low pH will protonate to form $^{14}CO_2(aq)$. In general, adsorption of any anion (through surface complexation) onto Hanford sediment in the alkaline pH range is expected to be negligible because the pH point of zero charge (pzc) or pH_{pzc} for most minerals is below the typical pH of Hanford groundwater. For example, the pH_{pzc} for montmorillonite and feldspar is approximately 3 (Stumm and Morgan 1996). The pH_{pzc} for calcite (at $p_{CO2} = 10^{-3.5}$ atm) is approximately 8.2 and goes down to 6.5 at $p_{CO2} = 1$ atm. This indicates that Hanford sediments will be dominated by negatively charged sites in the alkaline pH range; conditions which are not conducive to adsorption of anions. This is clearly demonstrated with CrO_4^{-2} for example (Cantrell et al. 2002).

Although surface adsorption of $H^{14}CO_3^-$ or $^{14}CO_3^{2-}$ is not likely to be significant under Hanford conditions, two other processes could potentially remove these species from solution. These two mechanisms are isotopic exchange and precipitation. Calcite is common within Hanford sediment (often as caliche or mineral grain coatings) and is the most readily available carbonate phase within Hanford sediment available for solid surface exchange with $^{14}CO_3^{2-}$. Like ion exchange, isotopic exchange can be written as a chemical reaction (Garnier 1985):

$${}^{12}C_s + {}^{14}C_m = {}^{14}C_s + {}^{12}C_m \tag{4.1}$$

Table 4.10. K_d Ranges by Waste Chemistry/Source Category

Waste Chemistry/Source Category 1: Very Acidic

_		pact (A) - I		Intermediate In			Intermediate Imp		2) - 112	Groundw	ater (F1)	- 1G
Analyte	Kd Est	mate (mL/g			timate (mL/g)	_	Kd Est	imate (mL/g)		Kd Esti	mate (mL	/g)
Analyte	Best	Min	Max	Best	Min	Max	Best	Min	Max	Best	Min	Max
Non-Adsorbing Radionuclides	3											$\neg \neg$
H3	0	0	0	0	0	0	0	0	0	0	0	0
Tc99	0	0	0.1	0	0	0.1	0	0	0.01	0	0	0.1
C136	0	0	0	0	0	0	0	0	0	0	0	0
Moderately Adsorbing												ľ
1129	4	0	15	0.2	0	2	0.02	0	0.2	0.2	0	2
U238	0.2	0	4	0.8	0.2	4	0.08	0.02	0.4	0.8	0.2	4
Se79	5	3	10	5	3	10	0.5	0.3	1	5	3	10
Np237	0	0	2	10	2	30	1	0.2	3	10	2	30
C14	0	0	0	unsuitable	0	100	unsuitable	0	100	unsuitable	0	100
Highly Adsorbing												ľ
Sr90	10	5	15	22	10	50	6.8	3.1	15.5	22	10	50
Cs137	1000	200	10000	2000	200	10000	620	62	3100	2000	200	10000
Pu239	0.4	0.1	1	600	200	2000	186	62	620	600	200	2000
Eu152	20	1	100	200	10	1000	62	3.1	310	200	10	1000
Organic Contaminants												l l
CCĪ4	0.2	0.1	2	0.2	0.1	0.6	0.02	0.01	0.06	0.2	0.1	0,6
Inorganic Contaminants												Į.
CrVÍ	4	2	20	0	0	0.3	0	0	0.03	0	0	0.3

Waste Chemistry/Source Category 2: Very High Salt/Very Basic

Traste enemistry/Bourte ent												
		pact (D) - 2		Intermediate In			Intermediate Imp		(2) - 212		ater (F1)	
Analyte		mate (mL/g		Kd Estimate (mL/g)			Kd Estimate (mL/g)			Kd Esti	mate (mL	/g)
Analyte	Best	Min	Max	Best	Min	Max	Best	Min	Max	Best	Min	Max
Non-Adsorbing Radionuclide	s											
H3	0	0	0	0	0	0	0	0	0	0	0	0
Tc99	0	0	0.1	0	0	0.1	0	0	0.01	0	0	0.1
C136	0	0	0	0	0	0	0	0	0	0	0	0
Moderately Adsorbing												
1129	0.02	0	0.2	0.1	0	0.2	0.01	0	0.02	0.2	0	2
U238	0.8	0.2	4	0.8	0.2	4	0.08	0.02	0.4	0.8	0.2	4
Se79	0	0	0.1	0	0	1	0	0	0.1	5	3	10
Np237	200	100	500	200	100	500	200	100	500	10	2	30
C14	unsuitable	0	100	unsuitable	0	100	unsuitable	0	100	unsuitable	0	100
Highly Adsorbing												
Sr90	22	10	50	22	10	50	6.8	3.1	15.5	22	10	50
Cs137	10	0	500	100	10	1000	31	3.1	310	2000	200	10000
Pu239	200	70	600	600	200	2000	190	62	620	600	200	2000
Eu152	200	10	1000	200	10	1000	62	3.1	310	200	10	1000
Organic Elements												
CCĬ4	0.2	0.1	0.6	0.2	0.1	0.6	0.02	0.01	0.06	0.2	0.1	0.6
Inorganic Elements												
CrVl	0	0	0.3	0	0	0.3	0	0	0.03	0	0	0.3

Waste Chemistry/Source Category 3: Chelates/High Salts

		act (G1) - 3		Intermediate Ir	npact - Sand (G1) - 311	Intermediate Imp	act - Gravel (G	2) - 312	Groundy	vater (C)	3G
A 1	Kd Estir	mate (mL/g)	Kd Es	Kd Estimate (mL/g)			mate (mL/g)		Kd Esti	mate (mL	/g)
Analyte	Best	Min	Max	Best	Min	Max	Best	Min	Max	Best	Min	Max
Highly Mobile Elements						_						\neg
H3	0	0	0	0	0	0	0	0	0	0	0	0
Tc99	0	0	0.1	0	0	0.1	0	0	0.01	0	0	0.1
C136	0	0	0	0	0	0	0	0	0	0	0	0
Somewhat Mobile Elements												
1129	0.2	0	2	0.2	0	2	0.02	0	0.2	0.2	0	2
U238	0.2	0	4	0.8	0.2	4	0.08	0.02	0.4	0.8	0.2	4
Se79	0	0	0.1	Ó	0	í	0	0	0.1	5	3	10
Np237	2	1	15	5	2	30	0.5	0.2	3	10	2	30
C14	unsuitable	0	100	unsuitable	ō	100	unsuitable	0	100	unsuitable	ō	100
Moderately Immobile Element	ts											
Sr90	1	0.2	20	10	5	20	3.1	1.6	6.2	22	10	50
Cs137	10	0	500	100	10	1000	31	3.1	310	2000	200	10000
Pu239	10	ì	100	600	200	2000	190	62	620	600	200	2000
Eu152	20	1	100	200	10	1000	62	3.1	310	200	10	1000
Organic Elements										200		
CCĬ4	0.2	0.1	2	0.2	0.1	0.6	0.02	0.01	0.06	0.2	0.1	0.6
Inorganic Elements												
CrVI	0	0	0.3	0	0	0.3	0	0	0.03	0	0	0.3

Waste Chemistry/Source Category 4: Low Organic/Low Salt/Near Neutral

	High Imp	act (F1) - 4	Н	Intermediate Ir	npact - Sand (F1) - 411	Intermediate Imp	pact - Gravel (F	2) - 412	Groundw	ater (F1)	- 4G
A	Kd Estimate (mL/g)		Kd Estimate (mL/g)			Kd Est	imate (mL/g)		Kd Esti	mate (mL	/g)	
Analyte	Best	Min	Max	Best	Min	Max	Best	Min	Max	Best	Min	Max
Highly Mobile Elements												
H3	O	0	0	0	0	θ	0	0	0	0	0	0
Te99	0	0	0.1	0	0	0.1	. 0	0	0.01	0	0	0.1
C136	0	0	0	0	0	0	0	0	0	0	0	0
Somewhat Mobile Elements												
1129	0.2	0	2	0.2	0	2	0.02	0	0.2	0.2	0	2
U238	8.0	0.2	4	0.8	0.2	4	0.08	0.02	0.4	0.8	0.2	4
Se79	5	3	10	5	3	10	0.5	0.3	1	5	3	10
Np237	10	2	30	10	2	30	1	0.2	3	10	2	30
C14	unsuitable	0	100	unsuitable	O	100	unsuitable	0	10	unsuitable	()	100
Moderately Immobile Elements												
Sr90	22	01	50	22	10	50	7	3	16	22	10	50
Cs137	2000	200	10000	2000	200	10000	620	62	3100	2000	200	10000
Pu239	600	200	2000	600	200	2000	190	62	620	600	200	2000
Eu152	200	10	1000	200	10	1000	62	3.1	310	200	10	1000
Organic Elements												
CCĬ4	0.2	0.1	0.6	0.2	0.1	0.6	0.02	0.01	0.06	0.2	0.1	0.6
Inorganic Elements												
CrVI	0	0	0.3	0	0	0.3	0	0	0.03	0	0	0.3

where C_s and C_m refer to the carbon content in the stationary and mobile phases, respectively. The equilibrium constant can be defined as:

$$K(^{14}C/^{12}C) = [(^{14}C/^{12}C) / (^{14}C/^{12}C)_m]$$
(4.2)

This equilibrium constant is a pure thermodynamic constant. At a given temperature, it leads to a selectivity that is based only on the mass difference. Application of this concept to selection of a K_d value for ^{14}C is problematic. Previous work using columns composed of a natural carbonate sand (aragonite and calcite) has demonstrated that the exchange process occurs at the first mono-molecular layer (Garnier 1985); however, the adsorption process was found to be complicated by kinetic and other factors. Kinetic factors that affected the results included flow rate and sediment aging. Adsorption of other ions such as HPO_J was also found to significantly reduce uptake of $H^{14}CO_J$ by the carbonate surfaces.

In addition to isotopic exchange, the migration of $H^{14}CO_3^{-1}$ or $^{14}CO_3^{-2}$ could potentially be retarded through precipitation of sodium/calcium carbonates that could occur during exposure to high pH, high salt concentrations in high level waste within tanks or released from leaking tanks or disposed in trenches. Because of the high pH conditions within the tanks, any CO_2 within the system will be in the form of CO_3^{-2} . As a result of the extremely high sodium concentrations within the tanks, most of the CO_3^{-2} will precipitate as Na_2CO_3 . Initially the $^{14}CO_3^{-2}$ within the tanks is likely to be at trace concentrations and could be below the solubility limit; however, as CO_2 from the atmosphere enters the system from openings in the tank, Na_2CO_3 will precipitate, removing $^{14}CO_3^{-2}$ in the process. If a tank leak were to occur, this process would continue within the vadose zone as CO_2 from the atmosphere diffuses through the vadose zone into the tank leak impact zone.

Because of the complex processes described above that impact the mobility of ${}^{l}C$, a simple linear adsorption model will not adequately describe its transport from a tank leak and through groundwater. As a result of these uncertainties with regard to $H^{l}CO_3$ or ${}^{l}CO_3$ retardation within Hanford sediments, a large range in K_d values has been selected. The best estimate was taken to be zero and the minimum and maximum were taken to be zero and 100, respectively.

4.3.3 Chlorine-36 (as chloride)

Chloride K_d value measurements are not available for Hanford sediment. This species is not expected to form complexes in Hanford groundwater, nor is it expected to undergo significant adsorption. Chloride is generally considered to exhibit conservative behavior. Measurements of chloride adsorption on clay, sandstone and granite indicated no adsorption (Stenhouse 1995). In acid soil rich in kaolinite, and iron and aluminum hydrous oxides, some chloride adsorption can occur (Higgo 1988); however, Hanford sediment does not have these characteristics. As a result the minimum, maximum, and best value for the chloride K_d value is taken to be 0.0 ml/g.

4.3.4 Selenium-79 (as selenate)

A fair number of Se(VI) K_d values have been determined using natural Hanford sediment (Cantrell et al. 2002). These results indicate that at trace concentrations, adsorption of Se(VI) to Hanford sediment is low to moderate with K_d values ranging from 3 to 10 mL/g. At higher Se(VI) concentrations, the K_d

values are lower (0 to 3 mL/g). Acidic conditions typically increase adsorption for anions such as selenate, but this cannot be confirmed for Hanford sediments with the available data. Basic conditions significantly reduce adsorption.

4.3.5 **Strontium-90**

The best estimate K_d value for strontium selected for most Hanford impact zones and source categories is 22 ml/g with a range of 10 to 50. In acidic high impact zones the best estimate is reduced to 10 ml/g with a range of 5 to 15. For the chelates/high salts source category, the best estimate for the high impact zone is 0.5 ml/g with an range of 0.2 to 20 and for the intermediate impact zone the best estimate is 10 ml/g with a range of 5 to 20. It is expected that in future work will incorporate ongoing multi-component ion exchange data to provide a more scientifically defensible approach for estimating K_d values for strontium-90.

4.3.6 Technetium-99 (as pertechnetate)

The best estimates for the K_d values of pertechnetate are zero. The ranges were taken to be from zero to 0.1 ml/g for all source and impact zone categories (except gravel corrected). When comparing this range to values tabulated in Cantrell et al. (2002), the range may appear to be somewhat narrow; however, in most cases when higher K_d values were measured, the K_d values were not significantly greater than the standard deviation. As a result of this and the fact that it is known that pertechnetate is a very weak adsorbate, this narrow range for the K_d values was selected. It should be noted that in environments where reducing agents are present, significantly higher immobilization of pertechnetate could potentially occur that is not represented by this range of K_d values.

4.3.7 Iodine-129 (as iodide)

The best estimate value selected for the iodide K_d appropriate for most Hanford impact zones and source categories is 0.2 ml/g with a range of 0 to 2. For acidic high impact zones, the best estimate value selected is 4 with a range of 0 to 15. Because pH effects resulting from acidic discharges were assumed to impact only the high impact zone categories, intermediate impact zones K_d values are assumed to be the same as for groundwater. High pH and high salt appear to reduce K_d values. This would result from increasing negative charges on sediment surfaces at high pH and increased competition with other anions at high salt concentrations. As a result, for high pH and high salt in the high impact zone a range of K_d values of 0 to 0.2 was selected with a best estimate of 0.02 ml/g. For the intermediate impact zone, the best estimate is 0.1 ml/g.

4.3.8 Cesium-137

For cesium the best estimate K_d value selected for most Hanford impact zones and source categories is 2,000 ml/g with a range of 200 to 10,000. For acidic source categories and high impact zones the best estimate is reduced somewhat to 1,000 ml/g. For the high impact zones of the very high salt/very basic and chelates/high salts source categories the best estimate is 10 ml/g with a range of 0 to 500; for the

intermediate impact zone the best estimate is 100 ml/g with a range of 10 to 1,000. It is expected that in future work will incorporate available multi-component ion exchange data to provide a more scientifically defensible approach for estimating K_d values for cesium-137.

4.3.9 Europium-152

 K_d value data are not available for adsorption of Eu^{3+} on Hanford sediments; however, the chemistry of Eu^{3-} is very similar to Am^{3+} (Cantrell 1988; Allard 1982), so K_d data available for Am^{3-} adsorption onto Hanford sediments has been used as an analog for Eu^{3+} (Cantrell et al. 2002). Review of this data suggest a best estimate of 200 ml/g with a range of between 10 and 1,000.

4.3.10 **Uranium**

The best estimate K_d value for uranium selected for most Hanford impact zones and source categories is 0.8 ml/g, with a range of 0.2 to 4. For high impact zones with sources that are acidic or contain chelates, the best estimate value is reduced to 0.2 ml/g and with a range of 0 to 4. Although the K_d value for very basic conditions is taken to be the same across each impact zone, no reliable data are available at high pH (one measurement is available at pH 11, but precipitation of the uranium is believed to have occurred in this case).

4.3.11 **Neptunium-237**

Np(V) K_d values for Hanford sediment compiled in Cantrell et al. (2002) indicate Np(V) adsorption is generally moderate, with K_d values in the general range of 2 to 30 ml/g. Lower values can result at contact times of 1 day or less, and high calcium or chelate concentrations in solution. High solution pH values can result in very high K_d values; however, this may actually be due to precipitation. These results indicate that Np(V) migration from a tank leak should be minimal except when the tank wastes contain chelates. Moderate migration of Np(V) could occur in the vadose zone and groundwater under natural Hanford conditions. Because precipitation is the most likely removal mechanism for Np(V) retardation at high pH, the same range of high K_d values was used for the High Impact, Intermediate Impact and the Intermediate Impact – Gravel Zones of the Very High Salt/Very Basic waste category.

4.4 Hydrostratigraphic Templates

Of the more than 2,730 waste sites at Hanford and several storage sites, a subset of 1,046 sites has been selected for inclusion in the 2004 Composite Analysis. A unique alphanumeric identification tag (i.e., the site code as given in the Hanford WIDS system), was used to identify each waste site for vadose zone simulation. For example, the 241-T-106 tank was identified by its WIDS site code "241-T-106." Initially each site was assigned to a hydrostratigraphic template based on its location within one of the 16 geographic areas, its site type (surface, near surface, tank, or injection well), and its waste chemistry designation. Other waste site-specific information (location, facility dimensions, and surface cover) was assigned to define the site-specific parameters needed to perform the vadose zone simulations.

4.4.1 Assignment of Waste Chemistry Types

As described in Section 3.2.3, a waste chemistry designation was assigned to each facility to be simulated in the 2004 Composite Analysis. This assignment was based on the original waste chemistry designations used in the 1998 Composite Analysis (Kincaid et al. 1998) and translating these six waste chemistry categories to the four categories used in this study (see Section 3.2.3). In assigning waste chemistry designation to facilities not included in the 1998 Composite Analysis, the following approach was taken:

- Burial grounds, process sewers, ponds, retention basins, buildings, cooling water, stacks, steam condensate, and sand filters were assigned a "low salt, near neutral" waste type (waste type 4).
- All 241 facilities were assigned a "high salt, very basic" waste type (waste type 2). Note that some tank wastes are designated as containing "chelates and high salt" (waste type 3) (Kincaid et al. 1998). This simplifying assumption to group essentially all tank waste into just two waste types on which to assign K_d values does have obvious limitations.
- Liquid waste facilities that lacked a waste type designation, were assigned a waste type based on waste descriptions by Maxfield (1979) and/or the various Source Aggregate Area Management Study Reports (e.g., DOE 1992; DOE 1993e).
- The WIDS was consulted for all remaining facilities. If the WIDS indicated a source for the effluent discharged to a facility, the facility was given the waste type for the source. In a few instances, WIDS provided no information and a waste type 4 was assigned.
- Unplanned releases associated with a facility were assigned the waste type given to the facility.
- Unplanned releases of solids (e.g., animal waste, contaminated equipment, particulates), and atmospheric releases were assigned waste type 4.
- Unplanned releases with insufficient information were assigned a best guess of waste type 4.
- Petroleum spills are obviously high organic but they do not fit the idea of waste type 3. Therefore, petroleum spills were arbitrarily labeled waste type 4.

The waste chemistry designations for all facilities represented in the 2004 Composite Analysis are provided in a master spreadsheet of site-specific parameters and model designations (the General Operational Site Parameters List [GOSPL], see Last et al. 2004).

4.4.2 Facility Location, Dimensions, and Wetted Area

The facility location is used to assign geohydrologic properties and specify where waste that is leaving the vadose zone enters the groundwater model. The locations of most waste facilities were obtained from the WIDS. If a facility location was not in WIDS, the location was estimated using other available resources such as the *Hanford Site Waste Management Units Report* (DOE 2003), the *Hanford*

Site Atlas (BHI 1998) and Maxfield (1979). Facility locations were assumed to be the centroid of the facility (in state-plane coordinates). Long linear facilities (such as ditches) generally do not have center coordinates listed in WIDS, so their coordinates were estimated based on visual inspection of the Hanford Site Atlas and/or other site maps.

The facility surface area (also called the facility footprint) was used to estimate the waste release area (e.g., the bottom area of a crib) and the dimensions of the surface barrier (if any). Facility surface areas of many sites were obtained from the WIDS. If the WIDS did not contain the facility surface area, the area was estimated using the facility length and width or the facility diameter. If no data were found to estimate facility area, a default value was assigned. The default values are combinations of three "9"s for easy recognition as default values. Table 4.11 lists the default values used for the four different site types.

Facility (site) Type Default Area (m²)

Unplanned Release, French Drain 0.999

Storage Tank, Trench 9.99

Radioactive Process Sewer, Crib 99.9

Burial Ground 999

Table 4.11. Default Surface Areas

The wetted column area (in essence, the wetted vadose zone area) represents the maximum areal extent of the waste as it migrates to the water table. For at least some sites, the facility area in WIDS represents the fenced boundary rather than the actual waste release area, which can be significantly smaller. It is also possible that the waste at some sites could spread laterally and extend beyond the facility boundaries. Until the waste-zone area of each individual waste site is determined, we will continue to assume, as was done for the previous composite analysis, that the waste zone area equals the facility area. The result of this assumption is that, whenever the waste zone area is significantly smaller than the wetted column area, the source term will be dispersed over the larger wetted column and migrate downward more slowly. Conversely, when the waste zone area is larger than the wetted column, the source term will be dispersed over the smaller wetted column area and migrate downward more quickly.

In certain simulation cases, the volume of liquid disposed per facility area exceeds the capacity of the vadose zone to transmit it. Either the vadose zone sediments have very low conductivity values or the facility area is inordinately small (e.g., reverse wells listed as having a facility area equivalent to the borehole diameter). In the field, this situation would result in significant lateral spreading beyond the facility footprint. The impact of lateral spreading will be represented in the 2004 Composite Analysis using the K_s -dependent approach. In this approach, the wetted vadose zone area $A_x(m^2)$ is related to the facility footprint by the scaling factor λ (dimensionless), as follows:

$$A_{x} = \lambda A_{\theta} = \left[\frac{|Q_{max}|}{K_{s min} A_{\theta}} \right] A_{\theta}; \lambda \ge 1$$
(4.3)

where Q_{max} the maximum artificial liquid discharge rate (m³/s)

 $K_{s min}$ = the minimum hydraulic conductivity (m/s) of all layers for the given site and realization

 A_{θ} = the facility area (m²) from the WIDS database

The major assumptions underlying Equation 4.3 are that the vadose zone layer with the lowest K_s controls flow, a unit gradient is always present across the controlling layer, and flow is steady. The scaling factor, λ , is constrained by the SAC Environmental Settings Definition keyword file to be equal to or greater than 1.0 so that the effective area is not less than the facility footprint area, unless specified for a specific site. For example, λ is usually permitted to be less than 1.0 for the underground storage tanks, for which the actual wetted area from leaks is commonly less than the facility footprint. For most sites with little or no artificial discharges, λ usually resolves to 1.0 (no scaling) and hence the assigned WIDS area is used. For large-discharge sites, λ values greater than 1.0 are common.

4.5 Recharge Estimates

This section provides recharge (deep drainage) estimates for use in the 2004 Composite Analysis. The recharge estimates were derived from a suite of available field data and computer simulation results (Fayer and Walters 1995; Murphy et al. 1996; Prych 1998; Fayer et al. 1999; Wittreich et al. 2003). The estimates do not account for overland flow from roadways or roofs, water line leaks, or any other manmade additions of water, the impacts wrought by future climate change or land use alterations, variations within soil types, or dune-sand deposition. The estimates were developed for fairly large geographic areas and may not represent the local recharge rates at specific locations.

This section provides recharge estimates for natural and distributed soils and for surface barriers for each of the four intervals: pre-Hanford, operations, remediation, and post-Hanford. The conditions during these periods include natural soil and shrub-steppe plant communities, disturbances that alter the surface soil and vegetation, emplacement of surface barriers, and long-term changes that occur as the waste sites stabilize and return to natural conditions. This section describes the probability distribution of the recharge estimates. These distributions will be used in a Monte Carlo analysis to represent the expected range of recharge rates. This section describes a method to examine the impact of surface barrier side slopes and the terrain surrounding surface barriers, both of which could significantly affect waste release and vadose zone transport. Finally, this section summarizes the recharge estimates for all conditions.

4.5.1 Natural and Disturbed Soil

Prior to the establishment of the Hanford Site in 1943, the undisturbed soil and shrub-steppe plant community generally resulted in very low recharge rates. Those low rates led to the very dry vadose zone conditions that characterized the pre-Hanford period. During the subsequent operations period, the soil and vegetation at many of the waste sites were disturbed, which increased recharge rates; similar conditions will exist during the remediation period. In addition to the recharge that occurs directly in a waste site, recharge in the immediate vicinity of the site could affect transport of contaminants to the groundwater.

Examination of the Hanford soil map produced by Hajek (1966) revealed five natural soil types prevalent in and around the waste areas. These soils are nominally 1 to 2 meters thick (at most) and

easily disrupted during construction activities. Experience shows that the dominant soil condition following construction is the underlying sediment, i.e., the Hanford sands. The only other soil type that might occur in the waste areas is a silt loam. Such soil does not currently exist in these areas. However, surface barriers will eventually age to the point where they eventually resemble silt loam soil. Recharge estimates were assigned to the five undisturbed soil types and two sediment types for the following four plant community conditions:

1. Shrub-Steppe Plant Community. This condition is a mature plant community consisting of shrubs and bunchgrasses and associated fauna and flora. Table 4.12 lists the recharge estimates for the five soil types that dominate the areas being evaluated in the 2004 Composite Analysis. It is assumed that these soils, when undisturbed, will support a shrub-steppe plant community.

Table 4.12. Estimated Recharge Rates for Predominant Soil Types and Sediment with a Shrub-Steppe Plant Community

Soil Type	Recharge Rate Estimate (mm/yr)	Description
Ephrata stony loam (E_b)	1.5	No data; used estimate for E _i , which is a similar soil
Ephrata sandy loam (E_l)	1.5	Avg. of two estimates (1.2; 1.8) from deep (>10 m) chloride data collected from the two boreholes B17 and B18 (Prych 1998)
Burbank loamy sand (B_a)	3.0	Avg. of three estimates (0.66, 2.8, 5.5) from deep (>10 m) chloride data collected from the three boreholes B10, B12, and B20 (Prych 1998)
Rupert Sand (R_p) in 200 East	0.9	Avg. of four estimates (0.16, 0.58, 1.0, and 1.8) from deep (>10 m) chloride data collected from the four boreholes E24-161, E24-162, B8501, B8502 (Fayer et al. 1999)
Rupert Sand (R_p) outside of 200 East	4.0	Estimated from chloride data collected from a borehole near the Wye Barricade (Murphy et al. 1996)
Hanford-formation sand	4.0	No data; used estimate for Rupert sand outside the 200 East area
Warden silt loam	0.11	Highest of four values estimated from chloride data collected in silt loam soil (Prych 1998)

- 2. No Plants. This condition describes the case in which vegetation was removed and plants were prevented from re-establishing (e.g., weed control). This condition can be applied to the analysis of fire effects, although the duration without plants will be short (<1 year). Table 4.13 shows the recharge estimates for the case without vegetation.
- 3. Shallow-Rooted Plants. This condition describes the case in which a fire or Hanford operations destroys the existing shrub-steppe vegetation and the plants that re-vegetate the site are strictly shallow-rooted (e.g., cheatgrass). Very few recharge data are available for native soils and backfilled sediments with shallow rooted grasses such as cheatgrass (Fayer and Walters 1995). For the purposes of this analysis, it was estimated that a cheatgrass cover will reduce the recharge rates listed in Table 4.13 by 50%. Thus, Ephrata stony loam will have an expected mean annual recharge of 8.5 millimeters per year and a graveled surface will have a recharge rate of 44.5 millimeters per year if the surface is covered with cheatgrass.

Table 4.13. Estimated Recharge Rates for Soil Types and Sediment Without Vegetation

Soil Type	Recharge Rate Estimate (mm/yr)	Description
Ephrata stony loam (E_b)	17	Simulation estimate for period 1958 to 1992 (Fayer and Walters 1995)
Ephrata sandy loam (E_l) (E_l)	17	Simulation estimate for period 1958 to 1992 (Fayer and Walters 1995)
Burbank loamy sand (B_a) (B_a)	53	Simulation estimate for period 1957 to 1997 (Fayer et al. 1999)
Rupert Sand (R_p)	44	Simulation estimate for period 1957 to 1997 (Fayer et al. 1999)
Hanford- formation sand	55	8-yr (July 1984 to June 1993) lysimeter record for Hanford sand (Fayer and Walters 1995)
Graveled surface	89	9-yr (Feb 1990 to Feb 1999) lysimeter record for graveled surface showed 52% of precipitation received became deep drainage (Fayer et al. 1999); drainage rate scaled to precipitation rate of 172 mm/yr

4. Young Shrub-Steppe Plant Community. This condition describes the case in which a young shrub-steppe plant community is developing in an area that had previously been disturbed by an event such as a fire. It was estimated that recharge in such areas will be double the rates estimated for mature shrub-steppe conditions (Table 4.12).

Table 4.14 shows the estimated recharge rates for various surface conditions for the 16 geographic areas, along with a brief description of each setting and major soil type that was identified using the Hajek (1966) soil map. If a significant secondary soil type was present, that soil type and its estimated recharge rate are shown in parentheses.

Note that a recharge estimate of 1 millimeter per year was assumed for those sites that discharged directly to the river, and an estimate of 0.1 millimeter per year was assumed for those sites covered by asphalt, concrete, or building.

4.5.2 Surface Barriers

The Hanford Disposition Baseline and Kincaid et al. (2004) determined the schedule and type of engineered surface barriers to be applied to each site for the 2004 Composite Analysis. This section describes the recharge rates to be used for barriers during the institutional control period, their design life, and after their design life. A key assumption of the 2004 Composite Analysis is that deep drainage beneath barrier side slopes and the surrounding terrain does not appreciably affect contaminant release and transport. This assumption is consistent with the previous composite analysis as well as recent and ongoing assessments. To date, the assumption has not been tested. Therefore, estimates of side slope drainage are provided here for possible use in sensitivity tests.

4.5.2.1 Barrier Tops

DOE conducted a focused feasibility study of engineered surface barriers and identified four designs that met Hanford needs (DOE 1996). Table 4.15 lists the four designs and the expected design life of

Table 4.14. Estimated Recharge Rates by Soil Type/Sediment and Vegetation Condition in Each Hanford Area. Significant secondary soil types and their associated recharge estimates are shown in parentheses

	-	Major	I	Estimated Recl	narge Rate (mm/y	r)
		(Secondary)(a)				
Area		Soil Type(s)			Young	
Label	Brief Description	and Sediments	No Vegetation	Cheatgrass	Shrub-Steppe	Shrub-Steppe
С	Reactor along river	$E_b(B_a)$	17 (53)	8.5 (26.5)	3.0 (6.0)	1.5 (3.0)
K	Reactor along river	$E_b(E_l)$	17 (17)	8.5 (8.5)	3.0 (3.0)	1.5 (1.5)
N	Reactor along river	E_b	17	8.5	3.0	1.5
D	Reactor along river	E_{l}	17	8.5	3.0	1.5
Н	Reactor along river	B_a	53	26.5	6.0	3.0
F	Reactor along river	$R_{p}\left(E_{l}\right)$	44 (17)	22 (8.5)	8.0 (3.0)	4.0 (1.5)
R	300 Area	$R_p(E_l)$	44 (17)	22 (8.5)	8.0 (3.0)	4.0 (1.5)
Q	400 Area	$R_p(B_a)$	44 (53)	22 (26.5)	8.0 (3.0)	4.0 (3.0)
P	618-10 Area	$R_p (B_a)$	44 (53)	22 (26.5)	8.0 (3.0)	4.0 (3.0)
M	618-11 Area	$R_p(B_a)$	44 (53)	22 (26.5)	8.0 (3.0)	4.0 (3.0)
G	200N Area	$E_l(B_a)$	17 (53)	8.5 (26.5)	3.0 (6.0)	1.5 (3.0)
T	Northern 200W Area	$R_p(B_a)$	44 (53)	22 (26.5)	8.0 (3.0)	4.0 (3.0)
S	Southern 200W Area and ERDF	R_p	44	22	8.0	4.0
A	Southern 200E Area	$R_{pe}(B_a)$	44 (53)	22 (26.5)	1.8 (6.0)	0.9 (3.0)
В	Northwestern 200E Area	E_l	17	8.5	3.0	1.5
Е	Eastern 200E Area	$B_a(R_{pe})$	53 (44)	26.5 (22)	6.0 (1.8)	3.0 (0.9)
	All Areas with soils disturbed by excavations	Hanford sand	55	27.5	8.0	4.0
	All Areas with a surface barrier	Warden silt loam	na	na	0.22	0.11
	All Areas with gravel surface and no plants	gravel	89	44.5	na	na

 E_b = Ephrata stony loam E_l = Ephrata sandy loam B_a = Burbank loamy sand R_p = Rupert sand

each. For the 2004 Composite Analysis analyses, only the Hanford barrier and the modified RCRA C barrier are being evaluated for sites that require protection. Recharge rates for the top portion of the surface barriers were estimated from field studies of surface barrier systems at Hanford (Fayer et al. 1999; Wittreich et al. 2003) and are shown in Table 4.15.

4.5.2.2 Barrier Side Slopes

This discussion of recharge through barrier side slopes is provided only for completeness and to provide the basis for possible use in sensitivity analyses. A significant number of the surface barriers

 R_{pe} = Rupert sand in 200 East Area.

⁽a) Note: Only the major soil types were used to represent each aggregate area.

Table 4.15. Barrier Design Life and Estimated Recharge Rates for Barrier Tops

FFS Design (DOE/RL 1996)	Design Life (yr)	Recharge Rate (mm/yr)	Source
Hanford Barrier	1,000	0.1	Based on lysimeter data and simulation results (Fayer et al. 1999; Wittreich et al. 2003)
Modified RCRA C	500	0.1	Based on lysimeter data and simulation results (Fayer et al. 1999)
Standard RCRA C (not evaluated in the 2004 Composite Analysis)	30	0.1	No data; recommendation is based on presence of Geomembrane and 2-ft thick clay admix layer
Modified RCRA D (not evaluated in the 2004 Composite Analysis)	100	0.1	Based on simulation results using parameters from Fayer et al. (1999)

being planned at Hanford will be above-grade structures that require stabilizing side slopes. Two side slope designs are currently being tested at the Prototype Surface Barrier (Wittreich 2003). One design, called "Gravel," is a sandy gravel/gravelly sand mix emplaced at a 10 horizontal (H):1 vertical (V) slope. The second design, called "Basalt," is open-work basalt riprap emplaced at a 2H:1V slope. Neither design incorporates any plant-promoting features. Since being constructed in November 1994, the sandy gravel side slope has had very few plants established and the basalt side slope has had none.

Drainage data have been collected since November 1994. During that period, records show that Hanford received higher-than-normal precipitation. Therefore, the side slope drainage data were scaled to the long-term precipitation average to yield long-term estimates of side slope recharge rates. Hoitink et al. (2003) reported an annual mean precipitation at the Hanford Meteorological Station (HMS) of 172 millimeters per year, based on HMS records from 1946 through 2002. For the 2004 Composite Analysis, we assumed the long-term precipitation average was 172 millimeters per year and scaled the drainage data accordingly. The full set of drainage data encompassed the period from November 1994 to September 2002. For the estimation process, the drainage data from the first year (up to October 1995) were not included so as to avoid any effects from the initial conditions. Drainage was not measured during the period from October 1998 to September 1999. The remaining data, which spanned a total of six years, were used to estimate recharge rates for the period immediately following barrier construction. Table 4.16 shows these estimates for the two side slope materials in the current baseline for above-grade surface barriers.

Table 4.16. Initial Side Slope Recharge Rates for Hanford Site Climate Conditions

Side Slope Type	Slope	Initial Recharge Rate (mm/yr)	Source
Gravel (mix of sand and gravel)	10H:1V	42	Based on six years of drainage data from the prototype surface barrier (Wittreich et al. 2003) scaled to average precipitation of 172 mm/yr.
Basalt (open-work riprap)	2H:1V	32	Based on six years of drainage data from the prototype surface barrier (Wittreich et al. 2003) scaled to average precipitation of 172 mm/yr.

We do not expect the initial recharge rates shown in Table 4.16 to persist forever. During the 100 years of institutional control, we expect the plant community on the side slopes to slowly develop and mature to the point where recharge rates beneath the side slopes resemble Burbank loamy sand and a shrub-steppe plant community. Therefore, we propose representing side slope recharge rates in a time-dependent fashion during the period of institutional control.

4.5.2.3 Surface Barriers Post-Hanford

No guidance is available for specifying barrier performance after the design life. In the previous composite analysis (Kincaid et al. 1998) barrier performance after the design life was simply assumed to end, after which recharge rates were set equal those of the original soil type at each location. However, there is no basis for assuming the surface barrier will disappear or evolve to resemble the local soil. What will happen is that the barrier will continue to experience soil and ecological processes that will alter the nature of the barrier and affect it's performance.

Appendix D describes processes that could potentially affect barrier performance and outlines several scenarios that could be used to simulate performance after the design life. Fayer et al. (1999) examined two key natural processes (erosion of the silt loam layer and deposition of dune sand on the barrier) that could alter barrier performance. Their results suggested that neither process would significantly alter barrier performance. Thus, after the barrier design life, the barrier would continue to function as designed; the barrier top would most likely resemble a Warden silt loam and the side slope would most likely resemble the Ephrata stony loam.

For the 2004 Composite Analysis, the approach chosen to describe barrier performance after the design life was to retain some functioning after the design life but for a limited duration equivalent to the design life. For example, the modified RCRA C barrier top would perform as designed for it's 500-year design life, after which the barrier performance would be changed linearly to the final rate (the recharge rate for the equivalent soil type, which in this case would be Warden silt loam). For simplicity and ease of implementation, the changes in performance after the design life will be represented by five equal stepwise changes in recharge during the degradation period.

4.5.3 Probability Distribution Functions

After reviewing the possible probability distributions, we chose a three-point triangular distribution to represent recharge at all sites. In this distribution, the low value is equal to the mean value minus the standard deviation and the high value is equal to twice the mean value. The number of recharge estimates is too small to calculate adequate statistics, so recharge statistics (mean and standard deviations) were estimated using statistics from winter precipitation. Data from HMS precipitation records from Hoitink et al. (2003) and current Hanford Site weather records (http://hms.rl.gov/products.htm) were used to obtain the mean value and standard deviation of the extended-winter (November through March) precipitation for the period from November 1946 to March 2003 and resulted in a mean value of 101 millimeters per year and standard deviation of 40 millimeters per year. We reasoned that winter precipitation was the primary source of recharge and that recharge would seldom, if ever, exceed winter precipitation; so all recharge values were keyed to the mean extended winter precipitation as the upper limit of recharge. Because the available data were limited, we estimated the standard deviation for all

surfaces as equal to half the mean value. This appears to be a conservative estimate based on the statistic for the extended winter precipitation. As more data are collected for various surface conditions the actual standard deviations can be substituted.

4.5.4 Integrated Drainage Calculations

A key assumption of the baseline analysis of the 2004 Composite Analysis is that vadose zone waste is only affected by the recharge that occurs beneath the surface barrier tops. The implication of this assumption is that recharge occurring beneath the barrier side slopes (if present) or in the areas immediately surrounding the surface barrier will not affect the mobilization of waste beneath the surface barrier nor the transport of the waste contaminants to the water table. To test the assumption, a method was developed to integrate the drainage rates from the barrier top and side slopes (or surrounding terrain if no side slopes) into a single composite rate that could be used for sensitivity analyses in the 2004 Composite Analysis.

In the composite analysis, each waste site is characterized by two drainage estimates defined as follows:

Release Model Drainage. This drainage rate directly affects the behavior of the release model. The assumption is that the waste form is directly beneath the intact and functional part of the surface barrier and affected only by recharge through the barrier top. Any recharge through the barrier side slopes or in the areas surrounding the barrier is assumed to have no impact on the waste form.

Vadose Zone Model Drainage. This drainage rate directly impacts the transport of contaminants released by the waste form through the vadose zone and to the water table. In the baseline 2004 Composite Analysis, the vadose zone drainage rate is equivalent to the barrier top drainage rate. However, for sensitivity tests of this assumption, the vadose zone drainage rate could be assigned a value that is a composite of recharge through the barrier and recharge through a portion of the barrier side slopes or surrounding terrain.

The impact of higher drainage rates around a surface barrier is a function of individual site characteristics such as barrier geometry and dimensions, distance to the water table, geology, physical-hydraulic-chemical properties, and contaminant depth and characteristics. Given the diversity of site characteristics and the one-dimensional conceptual model used in the 2004 Composite Analysis, the analysis was simplified for the purpose of demonstrating sensitivity without having to represent the unique features of every site. For this purpose, the recharge rates were integrated by weighting the recharge contributions from the barrier and the contributing portion of the side slope based on their respective areas referenced to the total area. Some of the recharge beneath the side slope will affect contaminant transport beneath the barrier and some will move away from the barrier and have negligible impact on contaminants. This partitioning was represented by assuming that half the side slope area would contribute to contaminant transport. The resulting integrated vadose zone drainage rate (r_b) is computed as follows:

$$r_b = (r_{bt} A_{bt} + r_{bs} 0.5 A_{bs}) / A_b \tag{4.4}$$

where r_{bt} = drainage rate of the barrier top

 r_{bs} = drainage rate of the barrier side slope

 A_{bt} = area of the barrier top

 A_{bs} = area of the barrier side slope

 A_b = total area of the barrier and contributing side slope; sum of A_{bt} and $0.5*A_{bs}$

The following example illustrates how the integrated recharge rate from a modified RCRA C barrier with side slopes might affect the overall vadose zone drainage rate.

Modified RCRA C Barrier

- shape = square, 316 m on a side, yielding area $A_{bt} = 10$ ha
- height = 5 m above the surrounding terrain
- surface barrier drainage rate $r_{bt} = 0.1 \text{ mm/yr}$

Gravel Side Slope

- slope = 5H:1V
- slope length = 25 m
- contributing area, $0.5 * A_{bs} = 1.71$ ha (equal to one-half of the side slope area)
- drainage rate $r_{bs} = 3.0 \text{ mm/yr}$ (assumed mature shrub-steppe plant community)

Using Equation 4.4 and the values provided above, the integrated vadose zone drainage rate is

$$r_b = [0.1 \times 10 + 3.0 \times 1.71]/11.7 = 0.52 \text{ mm/yr}$$
 (4.5)

If the waste site requires the barrier area to be doubled to 20 hectares, the contributing side slope area would be 2.35 hectares and the integrated vadose zone drainage rate would be

$$r_b = [0.1 \times 20 + 3.0 \times 2.36]/22.4 = 0.41 \text{ mm/yr}$$
 (4.6)

The integrated drainage rate for the 10-hectare waste site is 5 times larger than the barrier top drainage rate. For the 20-hectare site, the integrated drainage rate drops to 0.41 millimeter per year, but it is still 4 times larger than the barrier top drainage rate. These examples show that, for surface barriers in the range from 2 to 20 hectares (typical of what might be expected for the Hanford Site), side slope drainage can significantly increase the vadose zone drainage rate. To further dramatize the significance, consider the case where the side slope drainage rate is equal to the rate currently measured beneath the gravel side slope at the prototype barrier. If plants never establish on the side slope and the rate remains at 42 millimeters per year, the integrated vadose drainage rate would be 6.2 millimeters per year for the 10-hectare barrier and 4.5 millimeters per year for the 20-hectare barrier. To further illustrate the effect of barrier dimensions on drainage, if the barrier were reduced to 1 ha with a corresponding side slope area of 0.62 hectare, the integrated drainage rate would be increased to 16.2 millimeters per year.

The impact of the side slopes on integrated drainage rates decreases as the size of the barrier increases. Plans for surface barriers typically assume that the barrier top will extend 10 meters beyond

the edge of the waste to provide more protection. The extent of such overbuilding is colloquially referred to as the barrier overhang distance. The overhang will increase the functional area of the surface barrier and somewhat decrease the impact of any side slope. For the 2004 Composite Analysis, however, we assumed no overhang.

If surface barriers are built at or near ground level to eliminate side slopes, they will still be prone to the influence of drainage rates in the surrounding soils. The analysis of impacts from such drainage can be evaluated using a similar methodology to that used in evaluating side slope impacts.

4.5.5 Recharge Classes

To facilitate the assignment of recharge rates for individual waste sites, four sets of recharge classes were developed: 1) rates for baseline soil conditions with shrub-steppe plant community; 2) rates for disturbed conditions or for sensitivity tests (e.g., native soils or backfilled soils; with or without vegetation; asphalt, concrete, or gravel covers); 3) rates for surface barrier components; and 4) integrated rates for surface barriers with side slopes. In all cases, the waste site drainage rates described by Equation 4.4 were assumed to be directly equivalent to recharge rates (i.e., all drainage subsequently becomes recharge). Each recharge class was identified with a unique code based on either the primary native soil and vegetation type or the type and size of the surface barrier. Tables 4.17 through 4.21 provide the estimated recharge rates for each class.

Table 4.17. Estimated Recharge Rates for Baseline Soil Conditions

		Best	Estimated Standard		
Recharge		Estimate	Deviation	Minimum	Maximum
Class Code	Description	(mm/yr)	(mm/yr)	(mm/yr)	(mm/yr)
E_b -s	Ephrata stony loam (E_b) - with shrub-	1.5	0.75	0.75	3.0
	steppe (s) plant community				
<i>E</i> _ℓ -s	Ephrata sandy loam (E_i) - with shrub-	1.5	0.75	0.75	3.0
	steppe (s) plant community				
B_a -s	Burbank loamy sand (B_a) - with shrub-	3.0	1.5	1.5	6.0
	steppe (s) plant community				
R_{pe} -s	Rupert sand (R_p) in 200 East (e) - with	0.9	0.45	0.45	1.8
	shrub-steppe (s) plant community				
R_p -s	Rupert sand (R_p) outside 200 East - with	4.0	2.0	2.0	8.0
	shrub-steppe (s) plant community				
W_a -s	Warden silt loam (W_a) – with shrub-	0.11	0.06	0.06	0.22
	steppe (s) plant community				

Table 4.18. Estimated Recharge Rates for Disturbed Conditions and Sensitivity Tests

		Best	Estimated Standard		
Recharge		Estimate	Deviation	Minimum	Maximum
Class Code	Description	(mm/yr)	(mm/yr)	(mm/yr)	(mm/yr) ^(a)
E_b -ds	Ephrata stony loam (E_b) , disturbed (d) - with young shrub-steppe (s) vegetation	3.0	1.5	1.5	6.0
E_b -dg	Ephrata stony loam (E_b) , disturbed (d) - with cheatgrass (g) vegetation	9	4.5	4.5	18
E_b -dn	Ephrata stony loam (E_b) , disturbed (d) - with no (n) vegetation	17	8.5	8.5	34
E_{l} -ds	Ephrata sandy loam (E_l) , disturbed (d) - with young shrub-steppe (s) vegetation	3.0	1.5	1.5	6.0
E_l -dg	Ephrata sandy loam (E_l) , disturbed (d) - with cheatgrass (g) vegetation	9	4.5	4.5	18
E_l -dn	Ephrata sandy loam (E_l) , disturbed (d) - with no (n) vegetation	17	8.5	8.5	34
B_a -ds	Burbank loamy sand (B_a) , disturbed (d) - with young shrub-steppe (s) plant community	6.0	3.0	3.0	12
B_a -dg	Burbank loamy sand (B_a) , disturbed (d) - with cheatgrass (g) plant community	26	13.0	13.0	52
B_a -dn	Burbank loamy sand (B_a) , disturbed (d) - with no (n) vegetation	53	26.5	26.5	101
R _{pe} -ds	Rupert sand (R_p) in 200 East, disturbed (d) - with young shrub-steppe (s) plant community	1.8	0.9	0.9	3.6
R_{pe} -dg	Rupert sand (R_p) in 200 East, disturbed (d) - with cheatgrass (g) plant community	22	11	11	44
R _{pe} -dn	Rupert sand (R_p) in 200 East, disturbed (d) - with no (n) vegetation	44	22	22	88
R_p -ds	Rupert sand (R_p) outside 200 East, disturbed (d) - with young shrub-steppe (s) plant community	8.0	4.0	4.0	16.0
R_p -dg	Rupert sand (R_p) outside 200 East, disturbed (d) - with cheatgrass (g) plant community	22	11	11	44
R_p -dn	Rupert sand (R_p) outside 200 East, disturbed (d) - with no (n) vegetation	44	22	22	88
H _s -dn	Hanford Sand (H_s) , disturbed (d) - with no (n) vegetation	55	27.5	27.5	101
G-dn	Gravel surface (<i>G</i>), disturbed - with no (<i>n</i>) vegetation	89	44.5	44.5	101
ABC	Soil Surface covered by Asphalt, Building, or Concrete	0.1	0.05	0.05	0.2
a) Note: the	e maximum recharge was truncated at the n	nean extend	led winter precipitation	n value of 1	01 mm/yr.

Table 4.19. Estimated Recharge Rates for Surface Barrier Components

		Best	Estimated Standard	,	
Recharge		Estimate	Deviation	Minimum	Maximum
Class Code	Description	(mm/yr)	· (mm/yr)	(mm/yr)	(mm/yr)
RCRA C	Modified RCRA C – barrier top during design life	0.1	0.05	0.05	0.20
Hanford	Hanford Barrier- barrier top during design life	0.1	0.05	0.05	0.20
W_a -s	Warden Silt Loam (W_a) - with shrub- steppe (s) plant community (Could be used to represent final degradation of barrier top)	0.11	0.06	0.06	0.22
G _r -s	Gravel side slope – with shrub-steppe (s) plant community (Could be used to represent final degradation of gravel side slope)	3.0	1.5	1.5	6.0
G_r -n	Gravel side slope – no vegetation (n)	42	21	21	84

Table 4.20. Estimated Recharge Rates for Surface Barriers with Side Slopes and $r_{bs} = 3.0$ mm/yr

	Recharge Class	Cover Area, Abt	Best Estimate	Minimum	Maximum
Barrier Type	Code	(m^2)	(mm/yr)	(mm/yr)	(mm/yr)
	-18	$128 \le A_{bt} < 256$	2.81	1.40	5.62
	-19	$256 \le A_{bt} < 512$	2.68	1.34	5.36
	-I10	$512 \le A_{bt} < 1024$	2.49	1.24	4.97
	-I11	$1024 \le A_{bt} < 2048$	2.23	1.12	4.47
	-I12	$2048 \le A_{bi} < 4096$	1.93	0.97	3.86
	-113	$4096 \le A_{bi} < 8192$	1.61	0.81	3.22
Modified	-I14	$8192 \le A_{bi} < 16384$	1.30	0.65	2.60
RCRA C or	-115	$16384 \le A_{bt} < 32768$	1.02	0.51	2.05
Hanford	-116	$32768 \le A_{bt} < 65536$	0.79	0.40	1.59
	-I17	$65536 \le A_{bt} < 131072$	0.61	0.31	1.22
	-I18	$131072 \le A_{bi} < 262144$	0.47	0.24	0.95
	-119	$262144 \le A_{bt} < 524288$	0.37	0.18	0.74
	-I20	$524288 \le A_{bt} < 1048576$	0.29	0.15	0.59
	-I21	$1048576 \le A_{bt} < 2097152$	0.24	0.12	0.48
	-122	$2097152 \le A_{bt} < 4194304$	0.20	0.10	0.40

Table 4.21. Estimated Recharge Rates for Surface Barriers with Side Slopes and $r_{bs} = 42.0 \text{ mm/yr}$

	Recharge Class	Cover Area, Abi	Best Estimate	Minimum	Maximum
Barrier Type	Code	(m ²)	(mm/yr)	(mm/yr)	(mm/yr)
	-18	$128 \leq A_{bt} \leq 256$	39.2	19.6	78.5
	-19	$256 \le A_{bt} < 512$	37.3	18.7	74.7
	-110	$512 \le A_{bt} < 1024$	34.6	17.3	69.2
	-111	$1024 \le A_{bt} < 2048$	30.9	15.5	61.8
	-112	$2048 \le A_{bt} < 4096$	26.6	13.3	53.1
	-113	$4096 \le A_{bt} < 8192$	21.9	11.0	43.8
Modified	-114	$8\overline{192} \le A_{bi} < 16384$	17.4	8.7	34.9
RCRA C or	-115	$16384 \le A_{bi} < 32768$	13.4	6.7	26.9
Hanford	-116	$32768 \le A_{bi} < 65536$	10.1	5.1	20.2
	-117	$65536 \le A_{bt} < 131072$	7.5	3.7	15.0
	-118	$131072 \le A_{bi} < 262144$	5.5	2.7	11.0
ł	-119	$262144 \le A_{bi} < 524288$	4.0	2.0	8.0
	-120	$524288 \le A_{bi} < 1048576$	2.9	1.4	5.8
	-121	$1048576 \le A_{bt} < 2097152$	2.1	1.0	4.2
	-I22	$2097152 \le A_{bt} < 4194304$	1.5	0.8	3.0

5.0 Conclusions and Recommendations

The 2004 Composite Analysis will include one-dimensional stochastic simulations of flow and transport through the vadose zone for 1,022 of the 1,046 waste sites selected for inclusion in the 2004 Composite Analysis. The remaining 24 sites are just place holders to account for offsite transfers and nuclear materials and thus are not directly simulated. Data and interpreted information needed to define the input parameters for the vadose zone simulations have been extracted from existing documents and databases.

This report describes the assumptions and rationale for 1) defining the hydrostratigraphy, hydraulic properties, and distribution coefficients for each site to be simulated; and 2) defining the recharge estimates for each site. To simplify the preparation of input files for the large number of sites, and to improve the computational efficiencies, the Hanford Site was subdivided into 17 geographically similar areas that could each be represented by a single generalized hydrostratigraphic column. The hydrostratigraphic columns for each of the 17 geographic areas were further modified to account for differences in the depth of waste releases, and differences in solid/liquid distribution coefficients (K_d values) affected by different waste chemistries. This resulted in 63 base templates, each with their own unique hydrogeologic stratigraphy, hydraulic parameter distributions, and K_d distributions. Flow and transport parameters are to be stochastically sampled for each hydrogeologic unit for each realization. Thus, each model node within a given hydrogeologic unit has the same set of parameters for a given realization.

Recharge estimates are provided for four different conditions: pre-Hanford, operations, remediation, and post-Hanford. The conditions during these periods include natural soil with shrub-steppe plant communities, disturbed soil and vegetation, surface barriers, and degraded surface barriers as the waste sites stabilize and return to natural conditions. Probability distributions have been provided for each recharge estimate to facilitate Monte Carlo analysis in representing the expected range of recharge rates.

There are many issues and sources of uncertainty that can affect the ability to predict the behavior of contaminants in the vadose zone. These include scale effects, spatial resolution of data, preferential flow, funneled flow, colloid transport, density effects, and thermal effects. Fogwell et al. 2003 has identified a number of data gaps related to key technical issues and parameter uncertainties. This includes a number of site characterization and laboratory study needs related to interpreting observations from past tank leaks, spills, and deliberate discharges. Adequate site characterization is important to estimate existing inventories, initial conditions, and also to demonstrate the validity of our understanding and the predictive ability of the models used for flow and transport. Estimating inventories and contaminant distributions is difficult because there is much about the history and character of the leaks, spills, and water losses that is difficult to characterize with a reasonable level of uncertainty. This level of uncertainty will always hamper the ability of models to predict observed distributions of contaminants in the vadose zone, even if the distributions were well known.

Recommendations to reduce uncertainty and improve the site-wide data sets presented in this document include the following:

- Increase the number of hydrostratigraphic profiles to better represent the site-specific conditions beneath the waste sites. A first step might be to further differentiate the 200 Areas into 24 zones (representative of the regional closure zones) rather than the 6 general geographic areas currently used. Additional site-specific hydrostratigraphic profiles (or even two or three dimensional representations), should also be developed for those sites found to be high risk drivers and with correspondingly high uncertainty.
- Improve our quantitative representation (i.e., through geostatistics) of the geologic structure and heterogeneities associated with the various hydrogeologic facies.
- Improve defensibility and traceability of assigning physical and hydrologic properties to the hydrostratigraphic units. This could entail improving our understanding and semi-quantification of the relationship/correlation between geologic facies and hydraulic properties.
- Improve the hydraulic property database to include all the available data. These data include measured values of unsaturated conductivity, parameter estimates from resulting outflow experiments, and data and parameters resulting from field-scale tests.
- Address the impacts of gravel on hydraulic and sorption behavior of all samples, in a systematic and consistent manner.
- Improve the physical and hydraulic property distribution estimates. This could entail improving the
 number of sample analyses we have for each of the hydraulic property classes, improving these data
 via pedotransfer functions tied to particle-size data, using Bayesian updating to improve site-specific
 property distributions, and incorporating concepts for scaling up sample analytical data to the field
 and model cell scale.
- Improve contaminant distribution coefficient estimates by correcting for gravel content based on particle-size data of the geologic facies and addressing scale-up issues from sample derived K_d values to field and model cell scales.
- Improve our recharge estimates, particularly for coarse surface soil and side slope material.
- Improve our technical basis and modeling parameters to investigate the effect of side-slope design on deep infiltration rates.
- Improve the technical basis and modeling parameters for barrier performance after the design life.

6.0 References

Agnew SF, J Boyer, RA Corbin, TB Duran, JR Fitzpatrick, KA Jurgensen, TP Ortiz, and BL Young. 1996. *Hanford Tank Chemical and Radionuclide Inventories: HDW Model Rev. 3.* LA-UR-96-858, Los Alamos National Laboratory, Los Alamos, New Mexico.

Allard B. 1982. Actinides in Perspective. NM Edenlstein (ed.), pp. 553-580, Pergamon Press, Oxford.

Bailey LEF and DE Billington. 1998. Overview of the FEP Analysis Approach to Model Development. NIREX Science Report S/98/009, United Kingdom Nirex Limited, Oxfordshire, United Kingdom.

Baker SM, RF Lorang, RP Elmore, AJ Rossi, and MD Freshley. 1988. *U1/U2 Uranium Plume Characterization, Remedial Action Review and Recommendation for Future Action*. WHC-EP-0133, Westinghouse Hanford Company, Richland, Washington.

Barnett DB, RM Smith, and CJ Chou. 2000. *Groundwater Monitoring Plan for the Hanford Site* 216-B-3 Pond RCRA Facility. PNNL-13367, Pacific Northwest National Laboratory, Richland, Washington.

BHI. 1998. Hanford Site Atlas. BHI-01119, Rev. 2, Bechtel Hanford Inc., Richland, Washington.

Bjornstad BN. 1990. *Geohydrology of the 218-W-5 Burial Ground, 200-West Area, Hanford Site.* PNL-7336, Pacific Northwest Laboratory, Richland, Washington.

Bryce RW, CT Kincaid, PW Eslinger, and LF Morasch (eds.). 2002. *An Initial Assessment of Hanford Impact Performed with the System Assessment Capability*. PNNL-14027, Pacific Northwest National Laboratory, Richland, Washington.

Caggiano JA. 1996. Assessment Groundwater Monitoring Plan for Single-Shell Tank Waste Management Area S-SX. WHC-SD-EN-AP-191, Westinghouse Hanford Company, Richland, Washington.

Campbell JA, AK Sharma, SA Clauss, GM Mong, and D Bellofatto. 1998b. *Organic Speciation of AX-102, BX-104, C-104, C-201, and C-202 Tank Wastes*. PNNL-11955, Pacific Northwest National Laboratory, Richland, Washington.

Campbell JA, SA Clauss, KE Grant, V Hoopes, GM Mong, R Steele, D Bellofatto, and A Sharma. 1998a. *Organic Analysis Progress Report FY1997*. PNNL-11738, Pacific Northwest National Laboratory, Richland, Washington.

Cantrell KJ, RJ Serne, and GV Last. 2002. Hanford Contaminant Distribution Coefficient Database and Users Guide. PNNL-13895, Pacific Northwest National Laboratory, Richland, Washington.

Cantrell KJ, RJ Serne, and GV Last. 2003a. *Hanford Contaminant Distribution Coefficient Database and Users Guide*. PNNL-13895, Rev. 1, Pacific Northwest National Laboratory, Richland, Washington.

Cantrell KJ, RJ Serne, and GV Last. 2003b. Applicability of the Linear Sorption Isotherm Model to Represent Contaminant Transport Processes in Site-Wide Performance Assessments – A White Paper. CP-17089, Fluor Hanford, Inc., Richland, Washington.

Cantrell KJ. 1988. "Actinide(III) Carbonate Complexation." Polyhedron 7(7):573-574.

Carsel RF and RS Parrish. 1988. "Developing Joint Probability Distributions of Soil Water Retention Characteristics." *Water Resour. Res.* 24(5):755-769.

Cearlock CS, KM Singleton, ME Todd, and DB Barnett. 2000. 200-CW-1 Operable Unit Borehole/Test Pit Summary Report. BHI-01367, Bechtel Hanford, Inc., Richland Washington.

CH2M HILL Hanford Group, Inc. 2002. Field Investigation Report for Waste Management Area S-SX; Volume 1, Main Text and Appendices A – C, Volume 2, Appendices D – I. RPP-7884, Rev. 0, CH2M HILL Hanford Group, Inc., Richland, Washington.

Cherrey KD, M Flury, and JB Harsh. 2003. "Nitrate and Colloid Transport through Coarse Hanford Sediments under Steady-State, Variably-Saturated Flow." *Water Resour. Res.* 39, 1165, doi:10.1029/2002WR001944.

Comprehensive Environmental Response, Compensation, and Liability Act (CERCLA). 1980. Public Law 96-150, as amended, 94 Stat. 2767, 42 USC 9601 et seq.

Connelly MP, JD Davis, and PD Rittman. 1991. *Numerical Simulation of Strontium-90 Transport from the 100-N Area Liquid Waste Disposal Facility*. WHC-SD-ER-TA-001, Rev. 0, Westinghouse Hanford Company, Richland, Washington.

Connelly MP, BH Ford, and JV Borghese. 1992a. *Hydrogeologic Model for the 200 West Area Groundwater Aggregate Area*. WHC-SD-EN-TI-014, Westinghouse Hanford Company, Richland, Washington.

Connelly MP, JV Borghese, CD Delaney, BH Ford, JW Lindberg, and SJ Trent. 1992b. *Hydrogeologic Model for the 200 East Groundwater Aggregate Area.* WHC-SD-EN-TI-019, Westinghouse Hanford Company, Richland, Washington.

Crews WS and DD Tillson. 1969. *Analysis of Travel Time of I-131 from the 1301-N Crib to the Columbia River During July 1969*. BNWL-CC-2326, Pacific Northwest Laboratory, Richland, Washington.

Cushing CE and BE Vaughan. 1988. "'Springs and Streams' in Shrub-Steppe Balance and Change in a Semi-Arid Terrestrial Ecosystem." WH Rickard et al. (ed.), *Developments in Agricultural and Managed-Forest Ecology 20*, Elsevier Science Publishers, New York.

Delaney CD, KA Lindsey, and SP Reidel. 1991. *Geology and Hydrology of the Hanford Site: A Standardized Text for Use in Westinghouse Hanford Company Documents and Reports.* WHC-SD-ER-TI-003, Westinghouse Hanford Company, Richland, Washington.

DOE. 1992. Z-Plant Source Aggregate Area Management Study. DOE/RL-91-58, U.S. Department of Energy, Richland Operations Office, Richland, Washington.

DOE. 1993a. 200 East Groundwater Aggregate Area Management Study Report. DOE/RL-92-19, Rev. 0, U.S. Department of Energy, Richland Operations Office, Richland, Washington.

DOE. 1993b. *Limited Field Investigation Report for the 100-HR-3 Operable Unit*. DOE/RL-93-34, U.S. Department of Energy, Richland Operations Office, Richland, Washington.

DOE. 1993c. *B Plant Source Aggregate Area Management Study Report.* DOE/RL-92-05, U.S. Department of Energy, Richland Operations, Richland, Washington.

DOE. 1993d. 200 North Aggregate Area Source AAMS Report. DOE/RL-92-17, U.S. Department of Energy, Richland Operations, Richland, Washington.

DOE. 1993e. *PUREX Source Aggregate Area Management Study Report.* DOE/RL-92-04, U.S. Department of Energy, Richland Operations, Richland, Washington.

DOE. 1994. Remedial Investigation and Feasibility Study Report for the Environmental Restoration Disposal Facility. DOE/RL-93-99, Rev. 1, U.S. Department of Energy, Richland Operations Offices, Richland, Washington.

DOE. 1996. Focused Feasibility Study of Engineered Barriers for Waste Management Units in the 200 Areas. DOE/RL-93-33, Rev. 0, U.S. Department of Energy, Richland, Washington.

DOE. 1996a. 1301-N and 1325-N Liquid Waste Disposal Facilities Limited Field Investigation Report. DOE/RL-96-11, Rev. 0, U.S. Department of Energy, Richland Operations Office, Richland, Washington.

DOE. 1997. TWRS Vadose Zone Contamination Issue, Expert Panel Status Report. DOE/RL-97-49, Rev. 0, U.S. Department of Energy, Richland, Washington.

DOE. 1998. Groundwater/Vadose Zone Integration Project Specification. DOE/RL-98-48, Draft C, U.S. Department of Energy, Richland Operations Office, Richland, Washington.

DOE. 1999. Groundwater/Vadose Zone Integration Project Background Information and State of Knowledge. DOE/RL-98-48, Vol. II, Rev. 0, U.S. Department of Energy, Richland Operations Office, Richland, Washington.

DOE. 2000a. *Groundwater/Vadose Zone Integration Project Science and Technology Summary Description*. DOE/RL-98-48, Vol. III, Rev. 1, U.S. Department of Energy, Richland Operations Office, Richland, Washington.

DOE. 2000b. Phase I RCRA Facility Investigation/Corrective Measures Study Work Plan for Single-Shell Tank Waste Management Areas. DOE/RL-99-36, Rev. 1, U.S. Department of Energy, Richland Operations Office, Richland, Washington.

DOE. 2002. Standardized Stratigraphic Nomenclature for Post-Ringold-Formation Sediments within the Central Pasco Basin. DOE/RL-2002-39, Rev. 0, U.S. Department of Energy, Richland Operations Office, Richland, Washington.

DOE. 2003. *Hanford Site Waste Management Units Report*. DOE/RL-88-30, Rev. 12, U.S. Department of Energy, Richland Operations Office, Richland, Washington.

DOE M 435.1-1. 1999. *Radioactive Waste Management Manual*. U.S. Department of Energy, Washington, D.C. Available on the Internet at http://www.directives.doe.gov/pdfs/doe/doetext/neword/435/m4351-1c1.html

DOE Order 435.1. 1999. *Radioactive Waste Management*. U.S. Department of Energy, Washington, D.C. Available on the Internet at http://www.hanford.gov/wastemgt/doe/psg/pdf/doeo435.1.pdf

Domenico PA and FW Schwartz. 1990. *Physical and Chemical Hydrogeology*. Wiley and Sons, New York, New York.

Durner W. 1992. "Predicting the Unsaturated Hydraulic Conductivity using Multi-Porosity Water Retention Curves." *Proceedings of the International Workshop on Indirect Methods for Estimating the Hydraulic Properties of Unsaturated Soils*, Riverside, California, October 11-13, 1989, MTh van Genuchten, FJ Leij, and LJ Lund (eds.), University of California, Riverside, California, p. 185-202.

Enfield CG, JJC Hsieh, and AW Warrick. 1973. "Evaluation of Water Flux above a Deep Water Table Using Thermocouple Psychrometers" in *Soil Sci. Soc. Amer. Proc.* 37:968-970.

Eslinger PW, C Arimescu, DW Engel, BA Kanyid, and TB Miley. 2002b. "User Instructions for the Systems Assessment Capability, Rev. 0," in *Computer Codes, Volume 2: Impacts Modules*. PNNL-13932, Volume 2, Pacific Northwest National Laboratory, Richland, Washington.

Eslinger PW, DW Engel, LH Gerhardstein, CA Lo Presti, WE Nichols, and DL Strenge. 2002a. "User Instructions for the Systems Assessment Capability, Rev. 0," in *Computer Codes, Volume 1: Inventory, Release, and Transport Modules*. PNNL-13932, Volume 1, Pacific Northwest National Laboratory, Richland, Washington.

Fayer MJ and TB Walters. 1995. Estimated Recharge Rates at the Hanford Site. PNL-10285, Pacific Northwest Laboratory, Richland, Washington.

Fayer MJ, EM Murphy, JL Downs, FO Khan, CW Lindenmeier, and BN Bjornstad. 1999. *Recharge Data Package for the Immobilized Low-Activity Waste 2001 Performance Assessment*. PNNL-13033, Pacific Northwest National Laboratory, Richland, Washington.

Fecht KR, GV Last, and KR Price. 1977. Evaluation of Scintillation Probe Profiles from 200 Area Crib Monitoring Wells, Volumes II and III. ARH-ST-156, Atlantic Richfield Hanford Company, Richland, Washington.

Fecht KR, KA Lindsey, DG Horton, GV Last, and SP Reidel. 1999. *An Atlas of Clastic Injection Dikes of the Pasco Basin and Vicinity*. BHI-01103, Rev. 0, Bechtel Hanford, Inc., Richland, Washington.

Fogwell TW, GV Last, AL Bunn, KJ Cantrell, FM Coony, JL Downs, MJ Fayer, EJ Freeman, GW Gee, DG Horton, CT Kincaid, CJ Murray, BA Napier, GW Patton, VV Rawhalf, RG Riley, and PD Thorne. 2003. *Characterization of Systems Task Fiscal Year 2003 Status Report*. WMP-18045, Fluor Hanford, Inc., Richland, Washington.

Freeman EJ and GV Last. 2003. *Vadose Zone Hydraulic Property Letter Reports*. WMP-17524, Rev. 0, Fluor Hanford, Richland, Washington.

Freeman EJ, R Khaleel, and PR Heller. 2001. A Catalog of Vadose Zone Hydraulic Properties for the Hanford Site. PNNL-13672, Pacific Northwest National Laboratory, Richland, Washington.

Freeman EJ, R Khaleel, and PR Heller. 2002. *A Catalog of Vadose Zone Hydraulic Properties for the Hanford Site*. PNNL-13672, Rev. 1, Pacific Northwest National Laboratory, Richland, Washington.

Frind EO, RW Gillham, and J Pickens. 1977. "Application of Unsaturated Flow Properties in the Design of Geologic Environments for Radioactive Waste Storage Facilities" in *Finite Elements in Water Resources*, pp. 3.144-3.163. WG Gray, GF Pinder, and CA Brebbia (eds.), Pantech, London.

Garnier JM. 1985. "Retardation of Dissolved Radiocarbon through a Carbonated Matrix." *Geochim. Cosmochim. Acta* 49:683-693.

Gaylord DR and EP Poeter. 1991. *Geology and Hydrology of the 300 Area and Vicinity, Hanford Site, South Central Washington.* WHC-EP-0500, Westinghouse Hanford Company, Richland, Washington.

Gee GW and D Hillel. 1988. "Groundwater Recharge in Arid Regions: Review and Critique of Estimation Methods" in *Journal of Hydrological Processes* 2:255-266.

Gee GW, MJ Fayer, ML Rockhold, and MD Campbell. 1992. "Variations in Recharge at the Hanford Site" in *Northwest Science* 66:237-250.

Gelhar LW and CL Axness. 1983. "Three-Dimensional Analysis of Macrodispersion in a Stratified Aquifer" in *Water Resources Research* 19:161-180.

Gelhar LW, C Welty, and KR Rehfeldt. 1992. "A Critical Review of Data on Field-Scale Dispersion in Aquifers," in *Water Resources Research* 28:1955-1974.

Gelhar LW. 1993. Stochastic Subsurface Hydrology. Prentice Hall, New York.

Hajek BF. 1966. Soil Survey Hanford Project in Benton County, Washington. BNWL-243, Pacific Northwest Laboratory, Richland, Washington.

Hartman MJ (ed.). 2000. *Hanford Site Groundwater Monitoring: Setting, Sources, and Methods.* PNNL-13080, Pacific Northwest National Laboratory, Richland, Washington.

Hartman MJ and KA Lindsey. 1993. *Hydrogeology of the 100-N Area, Hanford Site, Washington.* WHC-SD-EN-EV-027, Westinghouse Hanford Company, Richland, Washington.

Hartman MJ and RE Peterson. 1992. *Hydrologic Information Summary for the Northern Portion of the Hanford Site*. WHC-SD-EN-TI-023, Westinghouse Hanford Company, Richland, Washington.

HEDL (Hanford Engineering Development Laboratory). 1975. Site Investigation Report for the Fast Flux Test Facility, Richland, Washington. BCL-1701, prepared by Hanford Engineering Development Laboratory, Westinghouse Hanford Company, Richland, Washington, for the United States Atomic Energy Commission.

Higgo JJW. 1988. Review of Sorption Data Applicable to the Geologic Environment of Interest for Deep Disposal of ILW and LLW in the UK. NSS/R-162, British Geological Survey, Keyworth, Nottingham, UK.

Ho CK, RG Baca, SH Conrad, GA Smith, L Shyr, and TA Wheeler. 1999. *Stochastic Parameter Development for PORFLOW Simulations of the Hanford AX Tank Farm.* SAND98-2880, Sandia National Laboratories, Albuquerque, New Mexico.

Hoitink DJ, KW Burk, JV Ramsdell, and WJ Shaw. 2003. *Hanford Site Climatological Data Summary* 2002 with Historical Data. PNNL-14242, Pacific Northwest National Laboratory, Richland, Washington.

Jacobs Engineering Group, Inc. 1999. *Retrieval Performance Evaluation Methodology for the AX Tank Farm.* DOE/RL-98-72, prepared by Jacobs Engineering Group Inc. for U.S. Department of Energy, Richland Operations Office, Richland, Washington.

Johnson VG and CJ Chou. 1998. Results of Phase I Groundwater Quality Assessment for Single-Shell Tank Waste Management Areas S-SX at the Hanford Site. PNNL-11810, Pacific Northwest National Laboratory, Richland, Washington.

Jones TL. 1989. Simulating the Water Balance of an Arid Site. PNL-SA-17633, Pacific Northwest Laboratory, Richland, Washington.

Kaplan DI and RJ Serne. 1995. Distribution Coefficient Values Describing Iodine, Neptunium, Selenium, Technetium, and Uranium Sorption to Hanford Sediments. PNL-10379, SUP. 1, Pacific Northwest Laboratory, Richland, Washington.

Kaplan DI and RJ Serne. 2000. Geochemical Data Package for the Hanford Immobilized Low-Activity Tank Waste Performance Assessment (ILAW PA). PNNL-13037, Rev. 1, Pacific Northwest National Laboratory, Richland, Washington.

Kaplan DI, KE Parker, and JC Ritter. 1998. Effects of Aging a Hanford Sediment and Quartz Sand with Sodium Hydroxide on Radionuclide Sorption Coefficients and Sediment Physical and Hydrological Properties: Final Report for Subtask 2a. PNNL-11965, Pacific Northwest National Laboratory, Richland, Washington.

Kaplan DI, RJ Serne, AT Owen, JA Conca, TW Wietsma, and TL Gervais. 1996. *Radionuclide Adsorption Distribution Coefficients Measured in Hanford Sediments for the Low Level Waste Performance Assessment Project*. PNNL-11385, Pacific Northwest National Laboratory, Richland, Washington.

Khaleel R. 1999. Far-Field Hydrology Data Package for Immobilized Low-Activity Tank Waste Performance Assessment. HNF-4769, Rev. 1, Fluor Daniel Northwest, Inc., Richland, Washington.

Khaleel R and EJ Freeman. 1995. *Variability and Scaling of Hydraulic Properties for 200 Area Soils, Hanford Site.* WHC-EP-0883, Westinghouse Hanford Company, Richland, Washington.

Khaleel R and PR Heller. 2003. "On the Hydraulic Properties of Coarse-Textured Sediments at Intermediate Water Contents." *Water Resour. Res.* 39(9):1233.

Khaleel R and JF Relyea. 1997. "Correcting Laboratory-Measured Moisture Retention Data for Gravel" in *Water Resources Research* 33(8):1875-1878.

Khaleel R, JF Relyea, and JL Conca. 1995. "Evaluation of van Genuchten-Mualem Relationships to Estimate Unsaturated Hydraulic Conductivity at Low Water Contents." *Water Resources Research* 31(11):2659-2668.

Khaleel R, T-CJ Yeh, and Z Lu. 2002. "Upscaled Flow and Transport Properties for Heterogeneous Unsaturated Media." *Water Resources Research* 38(5).

Khaleel R, TE Jones, AJ Knepp, FM Mann, DA Myers, PM Rogers, RJ Serne, and MI Wood. 2001. *Modeling Data Package for S-SX Field Investigation Report (FIR)*. RPP-6296, Rev. 0, CH2M HILL Hanford Group, Inc., Richland, Washington.

Kincaid CT, RW Bryce, and JW Buck. 2004. *Technical Scope and Approach for the 2004 Composite Analysis of Low-Level Waste Disposal at the Hanford Site*. PNNL-14372, Pacific Northwest National Laboratory, Richland, Washington.

Kincaid CT, PW Eslinger, WE Nichols, AL Bunn, RW Bryce, TB Miley, MC Richmond, SF Snyder, and RL Aaberg. 2000. *Groundwater/Vadose Zone Integration Project, System Assessment Capability (Revision 0), Assessment Description, Requirements, Software Design, and Test Plan.* BHI-01365, Draft A, Bechtel Hanford, Inc., Richland, Washington.

Kincaid CT, MP Bergeron, CR Cole, MD Freshley, NL Hassig, VG Johnson, DI Kaplan, RJ Serne, GP Streile, DL Strenge, PD Thorne, LW Vail, GA Whyatt, and SK Wurstner. 1998. *Composite Analysis for Low-Level Waste Disposal in the 200 Area Plateau of the Hanford Site*. PNNL-11800, Pacific Northwest National Laboratory, Richland, Washington.

Kipp KL and RD Mudd. 1974. Selected Water Table Contour Maps and Well Hydrographs for the Hanford Reservation, 1944-1973. BNWL-B-360, Pacific Northwest Laboratory, Richland, Washington.

Knepp AJ. 2002. Field Investigation Report for Waste Management Area B-BX-BY; Volume 1, Main Text and Appendices A - C, Volume 2, Appendices D - I. RPP-10098, Rev. 0. CH2M HILL Hanford Group, Inc., Richland, Washington.

Kosugi K, JW Hopmans, and JH Dane. 2002. "3.3.4 Parameteric Models" in *Methods of Soil Analysis*" *Part 4 – Physical Methods*. Soil Science Society of America, Madison, Wisconsin, p. 739-757.

Krupka KM and RJ Serne. 1996. Performance Assessment of Low-Level Radioactive Waste Disposal Facilities: Effects on Radionuclide Concentrations by Cement/Ground-Water Interactions. NUREG/CR-6377, U.S. Nuclear, Regulatory Commission, Washington, D.C.

Last GV and VJ Rohay. 1993. Refined Conceptual Model for the Volatile Organic Compounds-Arid Integrated Demonstration and 200 West Area Carbon Tetrachloride Expedited Response Action. PNL-8597, Pacific Northwest Laboratory, Richland, Washington.

Last GV, BN Bjornstad, MP Bergeron, DW Wallace, DR Newcomer, JA Schramke, MA Chamness, CS Cline, SP Airhart, and JS Wilbur. 1989. *Hydrogeology of the 200 Areas Low-Level Burial Grounds – An Interim Report*. PNL-6820, Vol. 1 and 2, Pacific Northwest Laboratory, Richland, Washington.

Last GV, VJ Rohay, FJ Schelling, and L Soler. 2001. *Use of Process Relationship Diagrams in Development of Conceptual Models*. PNNL-SA-34515, Pacific Northwest National Laboratory, Richland, Washington.

Last GV, WE Nichols, and CT Kincaid. 2004. *Geographic and Operational Site Parameters List* (GOSPL) for the 2004 Composite Analysis. PNNL-14702, Rev. 0, Pacific Northwest National Laboratory, Richland, Washington.

Last GV, VJ Rohay, FJ Schelling, AL Bunn, MA Delamare, RL Dirkes, RD Hildebrand, JG Morse, BA Napier, RG Riley, L Soler, PD Thorne. 2004. "A Comprehensive and Systematic Approach to Developing and Documenting Conceptual Models of Contaminant Release and Migration at the Hanford Site." *Journal of Stochastic Environmental Research and Risk Assessment* 18(2):190-116.

LHMC. 1999. Statements of Work for FY 2000 to FY 2005 for the Hanford Low-Activity Tank Waste Performance Assessment Program. HNF-SD-WM-PAP-062, Rev. 4, Lockheed Martin Hanford Company, Richland, Washington.

Liikala TL, RL Aaberg, NJ Aimo, DJ Bates, TJ Gilmore, EJ Jensen, GV Last, PL Oberlander, KB Olsen, KR Oster, LR Roome, JC Simpson, SS Teel, and EJ Westergard. 1988. *Geohydrologic Characterization of the Area Surrounding the 183-H Solar Evaporation Basin.* PNL-6728, Pacific Northwest Laboratory, Richland, Washington.

Lindberg JW and FW Bond. 1979. *Geohydrology and Ground-Water Quality Beneath the 300 Area, Hanford Site, Washington.* PNL-2949, Pacific Northwest Laboratory, Richland, Washington.

Lindberg JW. 1993a. *Geology of the 100-B/C Area, Hanford Site, South-Central Washington*. WHC-SD-EN-TI-133, Westinghouse Hanford Company, Richland, Washington.

Lindberg JW. 1993b. *Geology of the 100-K Area, Hanford Site, South-Central Washington.* WHC-SD-EN-TI-155, Westinghouse Hanford Company, Richland, Washington.

Lindberg JW. 1995. *Hydrogeology of the 100-K Area, Hanford Site, South-Central Washington.* WHC-SD-EN-TI-294, Westinghouse Hanford Company, Richland, Washington.

Lindsey KA and GK Jaeger. 1993. *Geologic Setting of the 100-HR-3 Operable Unit, Hanford Site, South-Central Washington.* WHC-SD-EN-TI-132, Westinghouse Hanford Company, Richland, Washington.

Lindsey KA, BN Bjornstad, JW Lindberg, and KM Hoffmann. 1992b. *Geologic Setting of the 200 East Area: An Update.* WHC-SD-EN-TI-012, Rev. 0, Westinghouse Hanford Company, Richland, Washington.

Lindsey KA, MP Connelly, and BN Bjornstad. 1992a. *Geologic Setting of the 200 West Area: An Update.* WHC-SD-EN-TI-008, Westinghouse Hanford Company, Richland, Washington.

Lindsey KA. 1992. Geology of the Northern Part of the Hanford Site: An Outline of Data Sources and Geologic Setting of the 100 Areas. WHC-SD-EN-TI-011, Westinghouse Hanford Company, Richland, Washington.

Lindsey KA. 1995. *Miocene- to Pliocene-Aged Suprabasalt Sediments of the Hanford Site, South-Central Washington*. BHI-00184, Rev. 00, Bechtel Hanford, Inc., Richland, Washington.

Lindsey KA. 1996. Miocene to Pliocene Ringold Formation and Associated Deposits of the Ancestral Columbia River System, South-Central Washington and North Central Oregon. Open File Report 96-8, Washington State Department of Natural Resources, Olympia, Washington.

Looney BB and RW Falta (eds.). 2000. *Vadose Zone, Science and Technology Solutions*. Two Volumes, Battelle Press, Columbus, Ohio.

Maxfield HL. 1979. *Handbook - 200 Areas Waste Sites*. RHO-CD-673, Volumes I, II, and III. Rockwell Hanford Operations, Richland, Washington.

Meyer PD, KP Saripalli, and VL Freedman. 2004. *Near-Field Hydrology Data Package for the Integrated Disposal Facility 2005 Performance Assessment*. PNNL-14700, Pacific Northwest National Laboratory, Richland, Washington.

Mualem Y. 1976. "A New Model for Predicting the Hydraulic Conductivity of Unsaturated Porous Media" in *Water Resources Research* 12:513.

Murphy EM, TR Ginn, and JL Phillips. 1996. "Geochemical Estimates of Paleorecharge in the Pasco Basin: Evaluation of the Chloride Mass-Balance Technique." *Water Resources Research* 32(9):2853-2868.

Murray CJ, Y Chien, and PD Thorne. 2004. *A Geostatistical Analysis of Historical Field Data on Tritium, Technetium-99, Iodine-129, and Uranium*. PNNL-14618, Rev. 0, Pacific Northwest National Laboratory, Richland, Washington.

Murray CJ, AL Ward, and JL Wilson. 2003. *Influence of Clastic Dikes on Vertical Migration of Contaminants in the Vadose Zone at Hanford*. PNNL-14224, Pacific Northwest National Laboratory, Richland, Washington.

Murray CJ, DG Horton, AL Ward, and GW Gee. 2002. "Hydrogeologic Influence of Clastic Dikes on Vadose Zone Transport," Section 7.3.3 pp. 7.26-7.27, in *Hanford Site Environmental Report for Calendar Year 2001*. PNNL-13910, Pacific Northwest National Laboratory, Richland, Washington.

NEA (Nuclear Energy Agency). 2000. Features, Events and Processes (FEPs) for Geologic Disposal of Radioactive Waste, An International Database. Organization For Economic Co-Operation and Development (OECD) Publications, France.

Neitzel DA, AL Bunn, KW Burk, SD Cannon, JP Duncan, RA Fowler, BG Fritz, DW Harvey, PL Hendrickson, DG Horton, GV Last, TM Poston, EP Prendergast-Kennedy, SP Reidel, MJ Scott, PD Thorne, and DM Woody. 2003. *Hanford Site National Environmental Policy Act (NEPA) Characterization, Revision 15.* PNNL-6415, Rev. 15, Pacific Northwest National Laboratory, Richland, Washington.

Pearce GG, RE Brown, and TP O'Farrell. 1969. *The Arid Lands Ecology Reserve at Pacific Northwest Laboratory, Richland, Washington*. BNWL-SA-2574, Pacific Northwest Laboratory, Richland, Washington.

Peterson RE, RF Raidl, and CW Denslow. 1996. Conceptual Site Models for Groundwater Contamination at the 100-BC-5, 100-KR-4, 100-HR-3, and 100-FR-3 Operable Units. BHI-00917, Bechtel Hanford Company, Richland, Washington.

Peterson RE and MP Connelly. 2001. Zone of Interaction Between Hanford Site Groundwater and Adjacent Columbia River. PNNL-13674, Pacific Northwest National Laboratory, Richland, Washington.

Price WH and KR Fecht. 1976a. *Geology of the 241-U Tank Farm.* ARH-LD-138, Informal Report, Atlantic Richfield Hanford Company, Richland, Washington.

Price WH and KR Fecht. 1976b. *Geology of the 241-B Tank Farm*. ARH-LD-129, Atlantic Richfield Hanford Company, Richland, Washington.

Price WH and KR Fecht. 1976c. *Geology of the 241-BX Tank Farm.* ARH-LD-130, Atlantic Richfield Hanford Company, Richland, Washington.

Price WH and KR Fecht. 1976d. *Geology of the 241-BY Tank Farm.* ARH-LD-131, Atlantic Richfield Hanford Company, Richland, Washington.

Prych EA. 1998. Using Chloride and Chlorine-36 as Soil-Water Tracers to Estimate Deep Percolation at Selected Locations on the U.S. Department of Energy Hanford Site, Washington. Water-Supply Paper 2481, U.S. Geological Survey, Tacoma, Washington.

Raidl RF. 1994. *Geology of the 100-FR-3 Operable Unit, Hanford Site, South-Central Washington*. WHC-SD-EN-TI-221, Westinghouse Hanford Company, Richland, Washington.

Reidel SP and AM Ho. 2002. *Geologic and Wireline Summaries from Fiscal Year 2002 ILAW Boreholes*. PNNL-14029, Pacific Northwest National Laboratory, Richland, Washington.

Reidel SP and DG Horton. 1999. *Geologic Data Package for 2001 Immobilized Low-Activity Waste Performance Assessment.* PNNL-12257, Rev. 1, Pacific Northwest National Laboratory, Richland, Washington.

Reidel SP, DG Horton, and MM Valenta. 2001. *Geologic and Wireline Borehole Summary from the Second ILAW Borehole (299-E24-21)*. PNNL-13652, Pacific Northwest National Laboratory, Richland, Washington.

Riley RG and C LoPresti. 2004. Release Model Data Package for the 2004 Composite Analysis. PNNL-14760, Rev. 0, Pacific Northwest National Laboratory, Richland, Washington.

Rohay VJ, KJ Swett, and GV Last. 1994. 1994 Conceptual Model of the Carbon Tetrachloride Contamination in the 200 West Area at the Hanford Site. WHC-SD-EN-TI-248, Westinghouse Hanford Company, Richland, Washington.

Schalla R, RW Wallace, RL Aaberg, SP Airhart, DJ Bastes, JVM Carlile, CS Cline, DI Dennison, MD Freshley, PR Heller, EJ Jensen, KB Olsen, RG Parkhurst, JT Rieger, and EJ Westergard. 1988. *Interim Characterization Report for the 300 Area Process Trenches*. PNL-6716, Pacific Northwest Laboratory, Richland, Washington.

Serne RJ and MI Wood. 1990. Hanford Waste-Form Release and Sediment Interaction: A Status Report with Rationale and Recommendations for Additional Studies. PNL-7297, Pacific Northwest Laboratory, Richland, Washington.

Serne RJ and VL LeGore. 1996. Strontium-90 Adsorption-Desorption Properties and Sediment Characterization at the 100-N Area. PNNL-10899, Pacific Northwest National Laboratory, Richland, Washington.

Serne RJ, JL Conca, VL LeGore, KJ Cantrell, CW Lindenmeier, JA Campbell, JE Amonette, and MI Wood. 1993. *Solid-Waste Leach Characteristics and Contaminant-Sediment Interactions, Volume 1: Batch Leach and Adsorption Tests and Sediment Characterization.* PNL-8889, Vol. 1, Pacific Northwest Laboratory, Richland, Washington.

Serne RJ, RO Lokken, and LJ Criscenti. 1992. "Characterization of Grouted LLW to Support Performance Assessment" in *Waste Management* 12:271-287.

Skaggs RL and WH Walters. 1981. Flood Risk Analysis of Cold Creek Near the Hanford Site. RHO-BWI-C-120, Rockwell Hanford Operations, Richland, Washington.

Slate JL. 1996. "Buried Carbonate Paleosols Developed in Plio-Pleistocene Deposits of the Pasco Basin, South-Central Washington" in *Quaternary International* 34-36:191-196.

Slate JL. 2000. *Nature and Variability of the Plio-Pleistocene Unit in the 200 West Area of the Hanford Site.* BHI-01203, Bechtel Hanford, Inc., Richland, Washington.

Soler L, GV Last, BA Napier, VJ Rohay, and FJ Schelling. 2001. The Application of Features, Events, and Process Methodology at the Hanford Site. BHI-01573, Rev. 0, Bechtel Hanford, Inc., Richland, Washington.

Stenhouse MJ. 1994. Sorption Databases for Crystalline, Marl and Bentonite for Performance Assessment. NTB 93-06, Nagra, Wettingen, Switzerland.

Stephens DB. 1992. "A Comparison of Calculated and Measured Unsaturated Hydraulic Conductivity of Two Uniform Soils in New Mexico." *Proceedings of the International Workshop on Indirect Methods for Estimating the Hydraulic Properties of Unsaturated Soils*, Riverside, California, October 11-13, 1989, MTh van Genuchten, FJ Leij, and LJ Lund (eds.), University of California, Riverside, California, p. 249-261.

Stumm W and JJ Morgan. 1996. "Aquatic Chemistry," *Chemical Equilibria and Rates* in *Natural Waters*, 3rd ed., John Wiley and Sons, Inc., New York.

Swanson LC, GG Kelty, KA Lindsey, KR Simpson, RK Price, and SD Consort. 1992. *Phase I Hydrogeologic Summary of the 300-FF-5 Operable Unit, 300 Area.* WHC-SD-EN-TI-052, Rev. 0, Westinghouse Hanford Company, Richland, Washington.

Swanson LD, VJ Rohay, and JM Faurote. 1999. *Hydrogeologic Conceptual Model for the Carbon Tetrachloride and Uranium/Technetium Plumes in the 200 West Area: 1994 through 1999 Update.* BHI-01311, Bechtel Hanford, Inc., Richland, Washington.

Tallman AM, KR Fecht, MC Marratt, and GV Last. 1979. *Geology of the Separation Areas, Hanford Site, South-Central Washington*. RHO-ST-23, Rockwell Hanford Operations, Richland, Washington.

Thorne PD, MA Chamness, FA Spane, Jr., VR Vermeul, and WD Webber. 1993. *Three-Dimensional Conceptual Model for the Hanford Site Unconfined Aquifer System, FY93 Status Report*. PNL-8971, Pacific Northwest Laboratory, Richland, Washington.

Thorne PD, MA Chamness, VR Vermeul, QC MacDonald, and SE Schubert. 1994. *Three-Dimensional Conceptual Model for the Hanford Site Unconfined Aquifer System, FY 1994 Status Report*. PNL-10195, Pacific Northwest Laboratory, Richland, Washington.

Valenta MM, MB Martin, JR Moreno, RM Ferri, DG Horton, and SP Reidel. 2000. *Particle Size Distribution Data From Existing Boreholes at the Immobilized Low-Activity Waste Site*. PNNL-13328, Pacific Northwest National Laboratory, Richland, Washington.

van Genuchten MTh. 1980. "A Closed-Form Solution for Predicting the Conductivity of Unsaturated Soils." Soil Sci. Soc. Am. J. 44:892-898.

Vermeul VR, SS Teel, JE Amonette, CR Cole, JS Fruchter, YA Gorby, FA Spane, JE Szecsody, MD Williams, and SB Yabusaki. 1995. *Geologic, Geochemical, Microbiologic, and Hydrologic Characterization at the In Situ Redox Manipulation Test Site*. PNL-10633, Pacific Northwest Laboratory, Richland, Washington.

Ward AL, GW Gee, and MD White. 1997. *A Comprehensive Analysis of Contaminant Transport in the Vadose Zone Beneath Tank SX-109*. PNNL-11463, Pacific Northwest National Laboratory, Richland, Washington.

Warrick A, DE Myers, and D Nelson. 1986. "Geostatistical Methods Applied to Soil Science, in Methods of Soil Analysis," Part I, Soil Science Society Amer. 53-82.

White MD and M Oostrom. 1996. STOMP Subsurface Transport Over Multiple Phases Theory Guide. PNNL-11217, Pacific Northwest National Laboratory, Richland, Washington.

Williams BA, BN Bjornstad, R Schalla, and WD Webber. 2000. Revised Hydrogeology for the Suprabasalt Aquifer System, 200-East Area and Vicinity, Hanford Site, Washington. PNNL-12261, Pacific Northwest National Laboratory, Richland, Washington.

Williams BA, BN Bjornstad, R Schalla, and WD Webber. 2002. Revised Hydrogeology for the Suprabasalt Aquifer System, 200-West Area and Vicinity, Hanford Site, Washington. PNNL-13858, Pacific Northwest National Laboratory, Richland, Washington.

Wilson LG, LG Everett, and SJ Cullen. 1995. *Handbook of Vadose Zone Characterization and Monitoring*. CRC Press, Inc., Lewis Publishers, Raton, Florida.

Wittreich CD, JK Linville, GW Gee, and AL Ward. 2003. 200-OP-1 Prototype Hanford Barrier Annual Monitoring Report for Fiscal Year 2002. CP-14873, Rev. 0, Fluor Hanford, Inc., Richland, Washington.

Wood MI, R Khaleel, PD Rittman, AH Lu, SH Finfrock, RJ Serne, KJ Cantrell, and TH DeLorenzo. 1995. *Performance Assessment for the Disposal of Low-Level Waste in the 200-West Area Burial Grounds*. WHC-D-0645, Westinghouse Hanford Company, Richland, Washington.

Wood MI, R Khaleel, PD Rittman, SH Finfrock, TH DeLorenzo, and DY Gorbrick. 1996. *Performance Assessment for the Disposal of Low-Level Waste in the 200-East Area Burial Grounds*. WHC-SD-WM-TI-730, Westinghouse Hanford Company, Richland, Washington.

Wood MI, R Schalla, BM Bjornstad, and SM Narbutovskih. 2000. Subsurface Conditions Description of the B-BX-BY Waste Management Area. HNF-5507, Rev. 0, CH2M HILL Hanford Group, Inc., Richland, Washington.

Wurstner SK, PD Thorne, MA Chamness, MD Freshly, and MD Williams. 1995. *Development of a Three-Dimensional Ground-Water Model of the Hanford Site Unconfined Aquifer System: FY 1995 Status Report.* PNL-10886, Pacific Northwest Laboratory, Richland, Washington.

Xie Y, CJ Murray, GV Last, and R Mackley. 2003. *Mineralogical and Bulk-Rock Geochemical Signatures of Ringold and Hanford Formation Sediments*. PNNL-14202, Pacific Northwest National Laboratory, Richland, Washington.

Yao T-M and JMH Hendricks. 1996. "Stability of Wetting Forests in Dry Homogeneous Soils Under Low Infiltration Ratios." *Soil Science Society of America Journal*, 60, 20-28, Madison, Wisconsin: Soil Science Society of America TIC 286692.

Zhang ZF, AL Ward, and GW Gee. 2002. Estimating Field-Scale Hydraulic Parameters Using a Combination of Parameter Scaling and Inverse Methods. PNNL-14109, Pacific Northwest National Laboratory, Richland, Washington.

Zhang ZF, AL Ward, and GW Gee. 2003. "Estimating Soil Hydraulic Parameters of a Field Drainage Experiment Using Inverse Techniques." *Vadose Zone J.* 2:201-211.

Zhuang J, M Flury, and Y Jin. 2003. "Colloid-Facilitated Cs Transport through Water-Saturated Hanford Sediment and Ottawa Sand." *Environ. Sci. Technol.* 37:4905-4911.

Appendix A

Hydrostratigraphic Templates

VZ Base Templates A

South 200 East Area (A Plant, C Plant, U. S. Ecology) Stratigraphic Columns

Notes/Assumptions:

INVIES/ASSUMPTIONS:

1) Topography ranges from 735 ft MSL in southwest comer of 200 East Area to 645 ft MSL in the 241-C area. (USGS Gable Butte 7.5 min. Quadrangle Map.)

Will assume an average elevation of 690 ft MSL

2) The pre-Hanford Water Table (January 1944) is estimated to range from an elevation of 116 m (380 ft) in the eastern part of 200 East to 119 m (390 ft) in the western part (BNWL-B-360).

- th) in the western part (BMWL-B-380)
 Will assume an average water table elevation of 117 m (385 ft) MSL.

 A thin blanket of colian sand and sit covers the surface of the site where not disturbed.
 However, this material was generally removed during excavation and construction of the waste disposal sites and then incorporated into backfill.

materials. The depth of the sites and thus, the backfull over these sites range from 0 m for ponds and unplanned releases, to an average of about 4.5 m for cribs and bunal grounds, and upto 16.4 m for tanks.

4) Injection well 216-C-2 is screened from 15-40 ft. Well 299-E24-11 is 60 ft deep (Hanford Wells). Assume average depth of 50 ft.

ate 200A-x fo	r surface dis	posal sites (e	e.g. Ponds)			11376	25.4	1999 4 5	48.3	200A-2	4339	200A-4	
Average Thickness (ft)	Adjusted Average Thickness (ft)+	Depth (ft)	Elevation (ft)	Geologic Unit	Description	Hydraulic Property Type *	SAC Soil Type	K _d Zone**		K _d Class	_	K _d Class	
		0	690	Surface	NA	NA	N/A	. NA	1				
15	15	15	675	Eolian	Sand and Sit	S	Hss	HI		2H		4H	
15	15	30	660		Slightly Sity pebbly very coarse to coarse sand	SG1	Hg	li		212		412	
200	203	233	457		Slightly sity medium to coarse sand to coarse to fine sand	s	Hfs	- 0		211		411	
62	62	295	395		Pebbly very coarse to coarse sand to medium to fine pebble	SG1	Hg	If		212		412	
10	10	305	385		Sity sandy medium to fine pebble to sandy very coarse to fine pebble	SG2	Rg	U		212		412	
		305	385	Water Table	NA .	NA.	NA.	NA		NA.		NA	

ate 216A-x fo	or shallow dis	sposal sites (e.g. Cribs, E	urial Grounds)	(F) (1) (1) (1) (1) (1) (1) (1) (1) (1) (1			- #11.	94.	216A-2	216A-3	216A-4	
Average Thickness (ft)	Adjusted Average Thickness (ft)	Depth (ft)	Elevation (ft)	Geologic Unit	Description	Hydraulic Property Type *	SAC Soil	K₁ Zone**		K₁ Class	K _a Class	K _d Class	
		0	690	Surface	NA	NA	NA.	NA.		NA.	NA	NΑ	Г
15	15	15	675	Backfill	Bacidili	В	₿	H		2H	ું 3⊬।	411	Г
15	15	30	660	Hanford Gravel	Slightly Sity pebbly very coarse to coarse sand	SG1	Hg	н		2H	3H	4H	
200	203	233	457	South 200 East Sand	Slightly sifty medium to coarse sand to coarse to fine sand	s	Hfs	П		211	3(1	411	
62	62	295	395	Hanford Gravel	Pebbly very coarse to coarse sand to medium to fine pebble	SG1	Hg	11		212	312	412	
10	10	305	385	Ringold Unit E	Sity sandy medium to fine pebble to sandy very coarse to fine pebble	SG2	Rg	II		212	312	412	
		305	385	Water Table	NA .		1	NA NA		NA	NA.	NA	I

Average Ave	djusted						4 - 1 - 1 - 1 - 1 - 1 - 1 - 1 - 1 - 1 -	00007414	97.39	241A-2	241A-3	7 92 1	
	verage ickness		Elevation			Hydraulic Property	SAC Soil						
(ft)	(ft)	Depth (ft)	(ft)	Geologic Unit	Description	Type *	Туре	K _d Zone**		Kd Class	Kd Class		
	T	0	690	Surface	NA .	NA	NA.	NA		NA.	NA		
50	50	50	640	Bacidill	Backf d	В	₿	Ħ		- 2H	.3∺		
180	183	233	457		Slightly sifty medium to coarse sand to coarse to fine sand	s	Hfs	HI		2H	3⊬1		
62	62	295	395		Pebbly very coarse to coarse sand to medium to fine pebble	SG1	Hg	U.		212	312		
10	10	305	385		Sity sandy medium to fine pebble to sandy very coarse to fine pebble	SG2	Rg	Ш		212	312		
		305	385	Water Table	NA NA	NA	NA	NA		212	312		

ate 266A-6 fo	r deep inject	ion sites (e.ç	j. reverse w	ells 216-C-2)					, ,		266A-4	
Average Thickness (ft)	Adjusted Average Thickness (ft)	Depth (ft)	Elevation (ft)	Geologic Unit	Description	Hydraulic Property Type *	SAC Soil	K₀ Zone**			Kd Class	
		Ö	690	Surface	NA .	NA.	NA.	NA.			NA	
15	15	15	675	Eolan	Sand and sift	s	Hfs	11			411	
15	35	50	640		Signify Sity pebbly very coarse to coarse sand	SG1	Hg	H		351	4 H	
200	183	233	457		Slightly sifty medium to coarse sand to coarse to fine sand	s	Hfs	н			4H	
62	62	295	395	Hanford Gravel	Peobly very coarse to coarse sand to medium to fine peoble	SG1	Hg	п			412	
10	10	305	385		Sity sandy medium to fine pebble to sandy very coarse to fine pebble	SG2	Rg	11			412	
		305	385	Water Table	NA .	NA	NA	NA			NA	

^{*} After Khaleel and Freeman (1995), per white paper by Khaleel (September 2000)
** Hl=high impact, II-intermediate Impact (After Composite Analysis)
BLUE = Injection/felease point

**Average thickness adjusted to normalize the average strata thicknesses to equal the total thickness of the vadose zone

VZ Base Templates - A_BC Cribs

BC-Cribs (216-B-14 through -19), South 200 East Area Stratigraphic Columns

Notes/Assumptions:

- 1) Topography ranges from 229m (751 ft) MSL northeast of the cribs to 227m (745') ft MSL southeast of the cribs (as taken from the Hanford Site Atlas).
- The pre-Hanford Water Table (January 1944) is estimated to have been at an elevation of 387 ft (118 m) MSL (based on Kipp and Mud, 1974 -BNWL-B-360).
- The site depth to the crib bottom is reported to be 13 ft (4 m) based on Maxfield, 1979 RHO-CD-673. Thus, the backfill is assumed to be 13 ft deep.
- 4) However, the site was interim stabilized in 1981 by covering with a minium of 2 ft (0.61m) of clean soil and revegetated (WIDS).

Estimated Thickness (ft)***	Adjusted Thickness (ft)†	Depth (ft)	Elevation (ft)	to see that the contract to	on 299-E13-1 (N 134404.512, Description	Hydraulic Property Type *	SAC Soil Type	216A_BC_E-
		0	742	Surface	NA	NA	NA	NA
13	13	13	729	Backfill	Backfill	В	В	3H
9	9	22	720	Hanford Sand - horizontally bedded coarse sand (Sh[c])	Pebbly very coarse to medium sand to coarse to medium sand	S	Hcs_BC	3H
221	221	243		Handford Sand - horizontally bedded fine sand (Sh[f])	Coarse to fine sand to slightly silty coarse to fine sand	S	Hfs_BC	311
83	112	355	387	Ringold Unit E	Silty sandy coarse to fine pebble to slightly silty pebbly very coarse to medium sand	SG2	Rg	312
		355	387	Water Table	NA			NA

Estimated Thickness	N-X for the W Adjusted Thickness	Depth	orner of the B	C crib area based	I on 299-E13-6 (N 134341.79	Hydraulic Property	SAC Soil	216A_BC_W-
(ft)***	(ft)	10,500,000	Elevation (ft)	Geologic Unit	Description	Type *	Туре	Kd Class
		0	742	Surface	NA	NA	NA	NA
13	13	13	729	Backfill	Backfill	В	В	3H
10	10	23	719	Hanford Sand - horizontally bedded coarse sand (Sh[c])	Pebbly very coarse to medium sand to coarse to medium sand	S	Hcs_BC	зн
215	215	238	504	Handford Sand - horizontally bedded fine sand (Sh[f])	Coarse to fine sand to slightly silty coarse to fine sand	S	Hfs_BC	311
98	117	355	387	Ringold Unit E	Silty sandy coarse to fine pebble to slightly silty pebbly very coarse to medium sand	SG2	Rg	312
		355	387	Water Table	NA			NA

^{*} After Khaleel and Freeman (1995), per white paper by Khaleel (September 2000)

BLUE = Injection/release point

^{**} HI=high impact, II=Intermediate Impact (After Composite Analysis)

^{***} Based on Fecht, Last, and Marratt, 1979 - RHO-LD-72.

[†] Average thickness adjusted to normalize the average strata thicknesses to equal the total thickness of the vadose zone.

VZ Base Templates - A_BC Trenches

BC-Trenches (216-B-20 through -31, -52 through -54, and -58), South 200 East Area Stratigraphic Columns

Notes/Assumptions

- Notes and the state of the stat
- 2) The pre-Hanford Water Table (January 1944) is estimated to have been at an elevation of 387 ft (118 m) MSL (based on Kipp and Mud, 1974 BNWL-B-360).
- 3) The site depth to the french bottom is reported to be 8 to 10 ft-min. (2.4-3 m) based on Maxfield, 1979 RHO-CD-673. Thus, the backfill is assumed to be 10 ft

		Vestern cor	ner of the BC	crib area based or	n 299-E13-6 (N 134341.797, E 67			216A_BCT_W-3
Estimated Thickness (ft)***	Adjusted Thickness (ft)+	Depth (ft)	Elevation (ft)	Geologic Unit	Description	Hydraulic Property Type *	SAC Soil	Kd Class
		0	742	Surface	NA	NA	NA	NA NA
13	13	13	729	Backfill	Backfill	В	В	3H
10	10	23	719	Hanford Sand - honzontally bedded coarse sand (Sh[c])	Pebbly very coarse to medium sand to coarse to medium sand	s	Hcs_BC	3Н
215	215	238	504	Handford Sand - horizontally bedded fine sand (Sh[f])	Coarse to fine sand to slightly sifty coarse to fine sand	S	Hfs_BC	311
98	117	355	387	Ringold Unit E	Sitty sandy coarse to fine pebble to slightly sitty pebbly very coarse to medium sand	SG2	Rg	312
		355	387	Water Table	NA			NA NA

216A BCT	N-X for the ne	orthwestern	corner of the	BC trench area b	ased on 299-E13-14 (N 134474.1	32, E 573087.	197).	216A_BCT_N-3	216A_BCT_N-4
Estimated Thickness (ft)***	Adjusted Thickness (ft)	Depth (ft)	Elevation (ft)	Geologic Unit	Description	Hydraulic Property Type *	SAC Soil	Kd Class	Kd Class
		0	745	Surface	NA .	NA	NA:	NA	NA
10	10	10	735	Backfill	Backfill	В	В	3H	4H
17	17	27	718	Hanford Sand - horizontally bedded coarse sand (Sh[c])	Pebbly very coarse to medium sand to coarse to medium sand	s	Hcs_BC	3Н	4H
188	188	215	530	Handford Sand - horizontally bedded fine sand (Sh[f])	Coarse to fine sand to slightly silty coarse to fine sand	S	Hfs_BC	311	411
58	58	273		Hanford Sand - horizontally bedded coarse sand (Sh[c])	Slightly pebbly very coarse to medium sandy coarse to fine pebble	s	Hcs_BC	311	411
22	22	295	450	Handford Sand – horizontally bedded fine sand (Sh[f])	Coarse to fine sand to slightly silty coarse to fine sand	s	Hfs_BC	311	411
43	114	387	358	Ringold Unit E	Sitty sandy coarse to fine pebble to slightly sitty pebbly very coarse to medium sand	SG2	Rg	412	412
		358	387	Water Table	NA .			NA:	NA

216A BCT	S-X for the se	outhwestern	n portion of th	e BC trench area	based on 299-E13-12 (N 134146.	.593, E 573188	.669).	216A_BCT_S-3	216A_BCT_S-4
Estimated Thickness (ft)***	Adjusted Thickness (ft)	Depth (ft)	Elevation (ft)	Geologic Unit	Description	Hydraulic Property Type *	SAC Soil	Kd Class	Kd Class
		.0	731	Surface	NA	NA	NA	NA	NA
10	10	10	721	Backfill	Backfill	В	В	3H	4H
187	187	197	534	Handford Sand - horizontally bedded fine sand (Sh[f])	Coarse to fine sand to slightly sifty coarse to fine sand	s	Hfs_BC	311	411
87	87	284	447	Hanford Sand - horizontally bedded coarse sand (Sh[c])	Slightly pebbly very coarse to medium sandy coarse to fine pebble	S	Hcs_BC	311	411
5	5	289	442	Handford Sand - horizontally bedded fine sand (Sh[f])	Coarse to fine sand to slightly silty coarse to fine sand	s	Hfs_BC	311	411
35	98	387	344	Ringold Unit E	Sitty sandy coarse to fine pebble to slightly sitty pebbly very coarse to medium sand	SG2	Rg	312	412
		344	387	Water Table	NA .			NA	NA NA

^{*} After Khaleel and Freeman (1995), per white paper by Khaleel (September 2000)

^{**} HI-high impact, III-Intermediate Impact (After Composite Analysis)

*** Based on Fecht, Last, and Marratt, 1979 - RHO-LD-72.

BLUE = Injection/release point

[†] Average thickness adjusted to normalize the average strata thicknesses to equal the total thickness of the vadose zone,

VZ Base Templates - A_ILAW South 200 East Area (ILAW) Stratigraphic Columns

Notes/Assumptions

- Notes/Assumptions:

 1) Thicknesses, elevation, and water table are averages from wells 299-W17-21, 299-E17-23, and 199-E17-25 for the south template, averages from wells 299-E17-21 and 199-E17-25 for the south template, averages from wells 299-E17-25. All data from PNNL-11957, PNNL-13652, and PNNL-14029.

 4) Coordinates are for well 299-E17-21 (south template), 299-E24-7 (central template), and 299-E24-21 (north template).

Average Thickness (ft)	Adjusted Average Thickness (ft)†	Depth (ft)	Elevation (ft)	Geologic Unit	Description	Hydraulic Property Type *	SAC Soil Type	Kd Zone**	Kd Class
			736	Surface	NA	NA	NA	NA	
50	50	0	736	Backfill	Sand and gravel	В	В	HI	4H
187	187	50		Hanford formation, sand-dominated	Sand (S2)	S	Hfs	н	4H
11	11	237		Hanford formation, gravel-dominated	Gravelly sand to sandy gravel (G3)	SG1	Hg	11	412
11	11	248		Hanford formation sand-dominated	Sand (S3)	s	Hfs	И	411
75	75	259 334		Hanford formation gravel-dominated Water Table	Gravel to sandy gravel (G4)	SG2	Rg NA	II NA	412 NA

te 216A-ILAW_		ntral porti	ion of the ILAW site. Nearsurfa	Easting = 574,407 m, Northing = 135,	560 m			200A_ILAW_C-4
Average Thickness (ft)	Adjusted Average Thickness (ft)†	Depth (ft)	Elevation (ft) Geologic Unit	Description	Hydraulic Property Type *	Hydraulic Property Type *	Kd Zone**	Kd Class
			718 Surface	NA	NA	NA	NA	
50	50	0	718 Backfill	Sand and Gravel	В	В	HI	4H
164	164	50	Hanford formation 668 sand dominated	Sand (S2)	S	Hfs	н	4Н
20	20	214	Hanford formation 504 gravel dominated	Gravelly sand to sandy gravel (G3)	SG1	Hg	n-	412
33	33	234	Hanford formation 484 sand dominated	Sand (S3)	s	Hfs	II.	411
51	51	267		Gravel to sandy gravel (G4)	SG2	Rg	11	412
		318	400 Water Table	NA	NA	NA	NA	NA.

ate 216A-ILAW_		orthern po	ortion of the ILAW Site. Surfac	Easting = 574,636 m, Northing = 135,	698 m			200A_ILAW_N-4
Average Thickness (ft)	Adjusted Average Thickness (ft)†	Depth (ft)	Elevation (ft) Geologic Unit	Description	Hydraulic Property Type *	Hydraulic Property Type *	Kd Zone**	Kd Class
			714 Surface	NA	NA	NA	NA	
50	50	0	714 Backfill	Sand and Gravel	В	В	HI	4H
168	168	50	Hanford formation 664 sand dominated	Sand (S2)	S	Hfs	н	4H
14	14	218	Hanford formation 496 gravel dominated	Gravelly sand to sandy gravel (G3)	SG1	Hg	11	412
38	38	232	Hanford formation 482 sand dominated	Sand (S3)	s	Hfs	п	411
48	48	270	Hanford formation 444 gravel dominated		SG2	Rg	ii.	412
		318	396 Water Table	NA.	NA:	NA	NA.	NA.

^{*} After Khaleel and Freeman (1995), per white paper by Khaleel (September 2000)

** HI=high impact, II=Intermediate Impact (After Composite Analysis)

*** Based on Fecht, Last, and Marratt, 1979 - RHO-LD-72.

BLUE = Injection/release point

† Average thickness adjusted to normalize the average strata thicknesses to equal the total thickness of the vadose zone.

VZ Base Templates B

North 200 East Area (B Plant facilities and burial grounds) Stratigraphic Columns

- 1) Topography ranges from 700 ft MSL east of B Plant to 590 ft MSL in the northeast corner of 200 East Area (USGS Gable Butte 7.5 min. Quadrangle Map).
 Will assume an average elevation of 645 ft MSL
- The pre-Hanford Water Table (January 1944) is estimated to range from an elevation of 116 m (380 ft) in the eastern part of 200 East to 119 m (390 ft) in the western part (BNWL-B-360).
- (390 ft) in the western part (BNWL-6-300).

 Will assume an average water table elevation of 117 m (385 ft) MSL.

 A thin blanket of eolian sand and silt covers the surface of the site where not disturbed.

 However, this material was generally removed during excavation and construction of the waste disposal sites and then incorporated into backfill
- materials.

 The depth of the sites and thus, the backfull over these sites range from 0 m for ponds and unplanned releases, to an average of about 4.5 m. for cribs and burial grounds, and up to 16.4 m for tanks.

 4) Five reverse wells are located in this area ranging in depth from 15 - 92 m. Assume average depth of 50m (164ft), with an average preforated
- interval of 11.5 m (38 ft). Injection well 216-B-4 is 108' deep; 216-B-5 is perfed 252-302'; 216-B-6 is perfed 73-75'

te 200B-X for s		sal sites (e.	g. Buildings, F	onds, Ditches,	Unplanned Releases)				200B-2	200B-3	200B-4
Average Thickness (ft)	Adjusted Average Thickness (ft)	Depth (ft)	Elevation (ft)	Geologic Unit	Description	Hydraulic Property Type *	SAC Soil	K₀ Zone**	K _d Class	K _d Class	K _d Class
		0	645	Surface	NA.	NA	NA	NA	NA	NA	NA
2	2	2	643	Eolian	Sand and silt	S	Hss	HI	2H	3H	4H
60	64	66	579	Hanford Gravel	Silty sandy medium to fine pebble to slightly silty pebbly very coarse to coarse sand	SG1	Hg	н	2H	ЗН	4H
173	183	249	396	North 200 East Hanford Sand	Coarse to medium sand to slightly pebbly slightly sitty coarse to medium sand	s	Hcs	П	211	311	411
10	11	260	385	Undifferenciated Hanford/Plio- Pleistocene	Pebbly very coarse to coarse sand to sandy medium to fine pebble	SG1	Hg	Í	212	312	412
		260	385	Water Table	NA	NA:	NA:	NA	NA	NA	NA

te 216B-X for s		sal sites (e.	g. Cribs, Buria	al Grounds)					216B-2	216B-3	216B-4
Average Thickness (ft)	Adjusted Average Thickness (ft)+	Depth (ft)	Elevation (ft)	Geologic Unit	Description	Hydraulic Property Type *	SAC Soil	K _d Zone**	K _d Class	K _d Class	K _d Class
		0	645	Surface	NA	NA	NA	NA	NA	NA.	NA
15	15	15	630	Backfill	Backfill	В	В	NA	2H	3H	4H
47	51	66	579	Hanford Gravel	Sifty sandy medium to fire pebble to slightly sifty pebbly very coarse to coarse sand	SG1	Hg	н	2H	зн	4H
173	183	249	396	North 200 East Hanford Sand	Coarse to medium sand to slightly pebbly slighly silty coarse to medium sand	s	Hcs	11	211	311	411
10	11	260	385	Undifferenciated Hanford/Plio- Pleistocene	Pebbly very coarse to coarse sand to sandy medium to fine pebble	SG1	Hg	H	212	312	412
20	20	260	385	Water Table	NA .	NA	NA	NA .	NA NA	NA.	NA:

te 241B-X for t	anks								241B-2	
Average Thickness (ft)	Adjusted Average Thickness (ft)†	Depth (ft)	Elevation (ft)	Geologic Unit	Description	Hydraulic Property Type *	SAC Soil Type	K _d Zone**	K _d Class	
		0	645	Surface	NA .	NA	NA	NA:	NA .	
50	50	50	595	Backfill	Backfill	В	В	NA	2H	
12	16	66	579	Hanford Gravel	Silty sandy medium to fine peoble to slightly silty peobly very coarse to coarse sand	SG1	Hg	н	2H	
173	183	249	396	North 200 East Hanford Sand	Coarse to medium sand to slightly pebbly slightly sifty coarse to medium sand	s	Hcs	11	211	
10	11	260	385	Undifferenciated Hanford/Plio- Pleistocene	Pebbly very coarse to coarse sand to sandy medium to fine pebble	SG1	Hg	11	212	
		260	385	Water Table	NA.	NA.	NA	NA	NA.	

Average Thickness (ft)	Adjusted Average Thickness (ft)†	Depth (ft)	Elevation (ft)	Geologic Unit	Description	Hydraulic Property Type *	SAC Soil Type	K _d Zone**	K _d Class
		0	645	Surface	NA	NA	NA.	NA	NA NA
2	2	2	643	Eolian	Sand and sift	S	Hss	NA	411
60	64	66	579	Hanford Gravel	Sifty sandy medium to fine pebble to slightly sifty pebbly very coarse to coarse sand	SG1	Hg	NA	412
	60	126	519	North 200 East Hanford Sand	Coarse to medium sand to slightly pebbly slightly sifty coarse to medium sand	s	Hcs	NA	411
	98	164	481			S	Hcs	NA	4H
173	183	249	396			S	Hcs	THE STATE OF THE S	4H
10	11	260	385	Undifferenciated Hanford/Plio- Pleistocene	Pebbly very coarse to coarse sand to sandy medium to fine pebble.	SG1	Hg	н	412
		260	385	Water Table	NA.	NA.	NA:	NA	NA.

ate 267B-X for v		ction sites	(i.e., the 216-B	-5 reverse well	(a))				267B-2	
Average Thickness (ft)	Adjusted Average Thickness (ft)†	Depth (ft)	Elevation (ft)	Geologic Unit	Description	Hydraulic Property Type *	SAC Soil	K _d Zone™	K₀ Class	
		0	645	Surface	NA	NA	NA	NA	NA .	
2	2	2	643	Eolian	Sand and sift	S	Hss	NA	211	
60	64	66	579	Hanford Gravel	Sity sandy medium to fine pebble to slightly sity pebbly very coarse to coarse sand	SG1	Hg	NA	212	
	183	249	396	North 200 East Hanford Sand	Coarse to medium sand to slightly pebbly slightly sitty coarse to medium sand	s	Hcs	NA	211	
10	3	252		Undifferenciated Hanford/Plio- Pleistocene	Pebbly very coarse to coarse sand to sandy medium to fine pebble	- s	Hcs	NA	2H	
10	8	260	385			SG1	Hg	HI	2H	
		260	385	Water Table	NA	NA.	NA	NA	NA:	

^{*} After Khaleel and Freeman (1995)

** HI=high impact, II=Intermediate Impact (After Composite Analysis)

**BLUE = Injection/release point

† Average thickness adjusted to normalize the average strata thicknesses to equal the total thickness of the vadose zone.

VZ Base Templates C

100-B/C Stratigraphic Columns

Notes/Assumptions

- 1) Elevation ranges from 500 ft AMSL in the south to about 400 ft AMSL to the north along the rivers edge (USGS Vernita Bridge and Riverland 7.5 min. Quad Maps).
- Average elevation near retention basins ~440 ft and increases to the south (up to 460 ft) away from the river.

 2) The water table ranges from an elevation of 122 m (400.3 ft) to 123 m (403.5 ft) (Hartman and Dresel 1998).

 Assume an average water table elevation of 122.5 m (402 ft) AMSL

 3) A thin (<1m) blanket of eolian or fluvial sand or silt may cover the surface of the site where not disturbed. Some backfill may also be present but it is not documented in existing reports.
- 4) No reverse wells are located in this aggregate area.

e 100C-X - Fo	or surface disp	oosal sites (i.e. reactors)						100C-4
Average Thickness (ft)	Adjusted Average Thickness (ft)†	Depth (ft)	Elevation (ft)	Geologic Unit	Description	Hydraulic Property Type *	SAC Soil	Kd Zone**	Kd Class
		0	460	Surface	NA	NA	NA	HI	4H
	30	30	430	Hanford fm gravel	Silty sandy pebble to boulder gravel with lenses of gravelly medium to coarse sand. (DOE 1993)	SG1	Hg	н	4H
	28	58	402			SG1	Hg	11	412
		58	402	Water Table	NA	NA	NA	NA	NA

e 116C-X - Fo		oosal sites (i.e. cribs, trenc	hes, burial gro	unds, sand filter)				116C-4
Average Thickness (ft)	Adjusted Average Thickness (ft)†	Depth (ft)	Elevation (ft)	Geologic Unit	Description	Hydraulic Property Type *	SAC Soil	Kd Zone**	Kd Class
		0	460	Surface	NA .	NA	NA	NA	NA
	15	15	445	Backfill		В	В	H	4H
	30	45	415	Hanford fm gravel	Silty sandy pebble to boulder gravel with lenses of gravelly medium to coarse sand. (DOE 1993)	SG1	Hg	н	4H
	13	58	402			SG1	Hg	Ĭ	412
		58	402	Water Table	NA .	NA	NA	NA	NA

^{*} After Khaleel and Freeman (1995), per white paper by Khaleel (September 2000)

** HI=high impact, II=Intermediate Impact (After Composite Analysis)

BLUE = injection/release point

[†] Average thickness adjusted to normalize the average strata thicknesses to equal the total thickness of the vadose zone.

VZ Base Templates D

100-D/DR Stratigraphic Columns

Notes/Assumptions

- Surface elevation ranges from 470 ft MSL along the southern boundary to about 390 ft MSL to the northwest along rivers edge (USGS Coyote Rapids 7.5 min. Quad Map).
 Will assume an average elevation of 460 ft MSL.
- 2) Water table ranges from an elevation of 116.5 m (382 ft) along the eastern boundary to 119 m (390.5 ft) to the northwest (DOE 1993, Hartman and Dresel 1998).
- Will assume an average water table elevation of 118 m (387 ft) MSL.

 3) A thin (≤1m) blanket of eolian or fluvial sand or silt may cover the surface of the site where not disturbed. Some backfill may also be present but it is not well documented in existing reports.
- 4) No reverse wells are located in the 100-D/DR aggregate area.

Average Thickness (ft)	Adjusted Average Thickness (ft)†	Depth (ft)	Elevation (ft)	Geologic Unit	Description	Hydraulic Property Type *	SAC Soil	Kd Zone**	Kd Class
		0	460	Surface	NA	NA	NA	NA	NA
	30	30	430	Hanford fm gravel	Sandy gravel and gravelly sand, with local sandy and sitty interbeds (Peterson et. al., 1996)	SG1	Hg	н	4H
	23	53	407			SG1	Hg	II	412
	20		387	Ringold Unit E	Silty sandy gravel	SG2	Rg	II.	412
		73	387	Water Table		NA	NA	NA	NA

Average Thickness (ft)	Adjusted Average Thickness (ft)†	Depth (ft)	Elevation (ft)	Geologic Unit	ounds, sand filter) Description	Hydraulic Property Type *	SAC Soil	Kd Zone**	Kd Class
		0	460	Surface	NA	NA	NA:	NA	NA
	15	17	443	Backfill		В	В	HI	4H
	30	47	413		Sandy gravel and gravelly sand, with local sandy and silty interbeds (Peterson et. al., 1996)	SG1	Hg	н	4H
	6	53	407			SG1	Hg	Н	412
	20	73	387	Ringold Unit E	Sifty sandy gravel	SG2	Rg	11	412
		73	387	Water Table		NA	NA.	NA.	NA

^{*} After Khaleel and Freeman (1995), per white paper by Khaleel (September 2000)

BLUE = injection/release point

^{**} HI=high impact, II=Intermediate Impact (After Composite Analysis)

[†] Average thickness adjusted to normalize the average strata thicknesses to equal the total thickness of the vadose zone.

VZ Base Templates E

East 200 East Area (B-Pond) Stratigraphic Columns

Notes/Assumptions:

- Topography ranges from 460 to 650 ft (137 to 198 m) MSL (USGS Gable Butte 7.5 min. Quadrangle Map). Will assume an average elevation of 169 m (555 ft) MSL.
- The pre-Hanford Water Table (January 1944) is estimated to range from an elevation of 113 m (370 ft) to 116 m (380 ft) MSL (BNWL-B-360).
- Will assume an average water table elevation of 115 m (375 ft) MSL.
- A thin blanket of eolian sand and silt covers the surface of the site where not disturbed.
 However, this material was generally removed during excavation and construction of the waste disposal sites and then incorporated into backfill materials.
- 4) The depth of the sites and thus, the backfull over these sites range from 0 m for ponds and unplanned releases, to an average of about 4.5 m for cribs and burial grounds, and upto 16.4 m for tanks.

	Surface dispos Adjusted	1	Elevation	Geologic Unit		Hydraulic Property Type *	T	T	200E-4
Average Thickness (ft)	Average Thickness (ft)†	805			Description		SAC Soil	Kd Zone**	Kd Class
		0	555	Surface	NA	NA	NA	HI	4H
3	3	3	552	Eolian	Sand and silt	S	Hss	HI	4H
12	11	14	541	Hanford Gravel	Silty sandy gravel to sandy gravel to gravelly sand	SG1	Hg	н	412
62	58	72	483	Hanford sand	Slightly pebbly, slightly silty coarse to medium sand to coarse to fine sand	s	Hcs	н	411
85	79	151	404	Hanford gravel	Sandy gravel to silty sandy gravel	SG1	Hg	Ш	412
30	28	179	376	Ringold Lower Mud	silt, sandy silt	SS	PPIz	311	411
		180		Water Table	NA:	NA	NA	NA	NA

BLUE = injection/release point

[†] Average thickness adjusted to normalize the average strata thicknesses to equal the total thickness of the vadose zone.

VZ Base Templates F

100-F Stratigraphic Columns

Notes/Assumptions

- 1) Surface elevation ranges from 420 ft MSL within the north-central 100-F Area to about 380 ft MSL to the northeast along rivers edge (USGS Locke Island 7.5 min. Quad Map).
 - Will assume an average elevation of 410 ft MSL
- 2) Water table ranges from an elevation of 113.5 m (372 ft) in the southeast to 115 m (377 ft) to the north (Hartman and Dresel 1998). Will assume an average water table elevation of 114 m (374 ft) MSL.
- 3) A thin (<1m) blanket of eolian or fluvial sand or silt may cover the surface of the site where not disturbed. Some backfill may also be present but it is not well documented in existing reports.
 4) No reverse wells are located in the 100-F aggregate area.

Average Thickness (ft)	Adjusted Average Thickness	Depth (ft)	Elevation (ft)	Geologic Unit	Description	Hydraulic Property Type *	SAC Soil	Kd Zone**	100F-4
		Surface	NA	NA	NA	NA	NA		
	30	30	380	Hanford Gravel	Sandy gravel to silty sandy gravel (Peterson et al. 1996). Gravel-dominated with subordinate sand- dominated facies (Raidl 1994).	SG1	Hg	н	4H
	6	36	374			SG1	Hg	11	412
		36	374	Water Table	NA .	NA	NA.	NA	NA

Average Thickness (ft)	Adjusted Average Thickness (ft)†	Depth (ft)	Elevation (ft)	Geologic Unit	Description	Hydraulic Property Type *	SAC Soil	Kd Zone**	Kd Class
. J		0	410	Surface	NA .	NA	NA	NA	NA
	15	15	395	Backfill		В	В	H	4H
	21	36	374	Hanford fm gravel	Sandy gravel to silty sandy gravel (Peterson et al. 1996). Gravel-dominated with subordinate sand- dominated facies (Raidl 1994).	SG1	Hg	н	4H
		36	374	Water Table	NA .	NA	NA.	NA	NA

^{*} After Khaleel and Freeman (1995), per white paper by Khaleel (September 2000)

^{**} HI=high impact, II=Intermediate Impact (After Composite Analysis)

BLUE = injection/release point

[†] Average thickness adjusted to normalize the average strata thicknesses to equal the total thickness of the vadose zone

VZ Base Templates G

200 North Area and Gable Mountain Pond (Aggregate Area G) Stratigraphic Columns

Notes/Assumptions:

- Topography ranges from 435 ft MSL at Gable Mountain Pond to 584 ft MSL in the 200 North Area (DOE/RL-92-17).
 Will assume an average elevation of 510 ft MSL.
- 2) The pre-Hanford Water Table (January 1944) is estimated to range from an elevation of 116 m (380 ft) to 119 m (390 ft) (BNWL-B-360).

Will assume an average water table elevation of 117 m (385 ft) MSL.

- 3) A thin blanket of eolian sand and silt covers the surface of the site where not disturbed.
 - However, this material was generally removed during excavation and construction of the waste disposal sites and then incorporated into backfill materials.
 - The depth of the sites and thus, the backfull over these sites range from 0 m for ponds and unplanned releases, to an average of about 4.5 m for cribs and burial grounds.
- 4) There are no tanks or reverse wells in this aggregate area.

te 200G-X for se	Adjusted Average Thickness		200 158 2004		10.5	Hydraulic Property	SAC Soil		200G-4
Thickness (ft)	(ft)†	Depth (ft)	Elevation (ft)	Geologic Unit	Description	Type *	Type	Kd Zone**	Kd Class
		0	510	Surface	NA .	NA	NA	NA	NA
3	3	3	507	Eolian	Sand and silt	S	Hss	HI	4H
122	121	124	386	Undifferenciated Hanford formation	coarse gravel and sand to silty sandy gravel	SG1	Hg	н	4H
		125	385	Water Table	NA .	NA	NA	NA	NA

te 216G-X for si	hallow dispos	al sites (e.g	. Cribs)						216G-4
Average Thickness (ft)	Adjusted Average Thickness (ft)†	Depth (ft)	Elevation (ft)	Geologic Unit	Description	Hydraulic Property Type *	SAC Soil	Kd Zone**	Kd Class
		0	510	Surface	NA	NA	NA	NA	NA
15	15	15	495	Backfill	Backfill	В	В	HI	4H
110	109	124	386	Undifferenciated Hanford formation	Coarse gravel and sand to silty sandy gravel	SG1	Hg	н	4H
		125	385	Water Table	NA	NA	NA	NA	NA

^{*} After Khaleel and Freeman (1995), per white paper by Khaleel (September 2000)

BLUE = Injection/release point

^{**} HI=high impact, II=Intermediate Impact (After Composite Analysis)

[†] Average thickness adjusted to normalize the average strata thicknesses to equal the total thickness of the vadose zone.

VZ Base Templates H

100-H Stratigraphic Columns

Notes/Assumptions:

- Surface elevation ranges from 425 ft MSL in the center of the 100-H Area to about 380 ft MSL along rivers edge to the northeast (USDOE, Hanford Site Topography - Locke Island, Bechtel Job #22192; USGS Locke Island 7.5 min. Quad Map).
 Will assume an average elevation of 415 ft MSL.
- Water table ranges from an elevation of 116 m (380 ft) to the south to 117 m (384 ft) to the northeast (Hartman and Dresel 1998).
 Will assume an average water table elevation of 116.5 m (382 ft) MSL.
- 3) A thin (≤1m) blanket of eolian or fluvial sand or silt may cover the surface of the site where not disturbed. Locally, up to 15 ft of backfill may also be present (Peterson et al. 1996) but it is not well documented in existing reports.
- There are no reverse (injection wells) in the 100-H Aggregate Area.

te 100H-X for s	Adjusted Average Thickness	ai sites (i.e.,		T		Hydraulic			100H-4
Average Thickness (ft)	(ft)†	Depth (ft)	Elevation (ft)	Geologic Unit	Description	Property Type *	SAC Soil Type	Kd Zone**	Kd Class
mekness (it)		0	415	Surface	NA	NA	NA	NA	NA
	30	30	385	Hanford fm gravel	Sandy gravel with subordinate gravelly sand (Peterson et. al. 1996)	SG1	Hg	н	4H
	3	33	382			SG1	Hg	II	412
		33	382	Water Table	NA	NA	NA	NA	NA

Average Thickness (ft)	Adjusted Average Thickness (ft)†	Depth (ft)	Elevation (ft)	Geologic Unit	Description	Hydraulic Property Type *	SAC Soil	Kd Zone**	Kd Class
		0	415	Surface	NA	NA	NA	NA.	NA
	15	15	400	Backfill		В	В	HI	4H
	18	33	382	Hanford fm gravel	Sandy gravel with subordinate gravelly sand (Peterson et. al. 1996)	SG1	Hg	н	4H
		33	382	Water Table	NA.	NA	NA	NA	NA

^{*} After Khaleel and Freeman (1995), per white paper by Khaleel (September 2000)

^{**} HI=high impact, II=Intermediate Impact (After Composite Analysis)

BLUE = injection/release point

[†] Average thickness adjusted to normalize the average strata thicknesses to equal the total thickness of the vadose zone.

VZ Base Templates I

200 North Area (Aggregate Area I) Stratigraphic Columns

Tem

- Notes/Assumptions:

 1 Topography ranges from 580 ft MSL near 216-N-3 in the NW portion of this geographic area, to 540 ft MSL beneath the old 216-N-6 Pond in the SE portion of the area (Gable Butte Quadrangle, 7.5 Minute Series, 1986).

 Will assume an average elevation of 565 ft MSL.

 2) The pre-Hanford Water Table (January 1944) is estimated at an elevation of 395 ft (BNWL-B-360).

- Will assume an average water table elevation of 395 ft MSL.

 3) Stratigraphy based on asbuilt drawings of 699-55-60A,B, and -51-63. A thin blanket of top soil (eolian sand and siit) covers the surface of However, this material was generally removed during excavation and construction of the waste disposal sites and then incorporated into backfill materials.
- The depth of the sites and thus, the backfull over these sites range from 0 m for ponds and unplanned releases, to an average of about 4.5 m for cribs and burial grounds.

 4) There are no tanks or reverse wells in this aggregate area.

te 200G-X for st		l sites (e.g.	Ponds, trench	nes, buildings)					2001-4
Average Thickness (ft)	Adjusted Average Thickness (ft)†	Depth (ft)	Elevation (ft)	Geologic Unit	Description	Hydraulic Property Type *	SAC Soil	Kd Zone**	Kd Class
	History (0	565	Surface	NA	NA.	NA.	NA	NA
3	3	3	562	Eolian	Sand and silt	S	Hss	HI	4H
122	172	175		Undifferenciated Hanford formation	Gravel and sand to boulders	SG1	Hg	н	4H
		175	390	Water Table	NA	NA.	NA	NA.	NA

STOMP	lode Ran	ges	2001-4
# Nodes	Node Index Start	Node Index End	
6	345	350	Hss(4H),1,1,1,1,345,350
344	1	344	Hg(4H),1,1,1,1,1,344,

2161-4

350 B(4H),1,1,1,1,321,350,

320 Hg(4H),1,1,1,1,1,320,

STOMP Node Ranges

30

320

Node Index Index

321

te 216G-X for s Average Thickness (ft)	Adjusted Average Thickness (ft)†			Geologic Unit	Description	Hydraulic Property Type *	SAC Soil	Kd Zone**	216I-4 Kd Class
		0	565	Surface	NA	NA.	NA	NA.	NA.
15	15	15	550	Backfill	Backfill	В	В	HI	4H
110	160	175	390	Undifferenciated Hanford formation	Graver and sand to boulders	SG1	Hg	н	4H
		175			NA	NA.	NA	NA.	NA.

* After Khaleel	and Freeman	/1995) n	or white naner	by Khalaal	(September 2000)

^{*} Affect Khalled and Freeman (1995), per white paper by Khaleel (September 2000)

** Hi=high impact, II=Intermediate Impact (After Composite Analysis)

BLUE: = Injection/release point

† Average thickness adjusted to normalize the average strata thicknesses to equal the total thickness of the vadose zone.

VZ Base Templates K

100-K Stratigraphic Columns

Notes/Assumptions:

- 1) Surface elevation ranges from 515 ft MSL in adjacent waste sites south of K Area to about 390 ft MSL to the northwest along rivers edge (USGS Coyote Rapids 7.5 min. Quad Map).
 - Will assume an average elevation of 480 ft MSL, except injection wells which have projected surface elevation of 465 ft MSL.
- 2) Water table ranges from an elevation of 121 m (397 ft) to the northeast to 121.5 m (399 ft) to the south (Hartman and Dresel 1998). Will assume an average water-table elevation of 121.5 m (399 ft) MSL.
- 3) A thin (<1m) layer of eolian or fluvial sand or silt may cover the surface of the site where not disturbed (Lindberg 1995).
- 4) Two injection wells (116-KE-3 and 116-KE-2) extend 10 ft into water table, and approximately 10 ft of the perforated casings extend above

te 100K-X for s	urface dispos Adjusted	al sites (i.e	ponds and re	eactors)					100K-4
Average Thickness (ft)	Average Thickness	Depth (ft)	Elevation (ft)	Geologic Unit	Description	Hydraulic Property Type *	SAC Soil Type	K _d Zone**	K _d Class
		0	480	Surface	NA	NA	NA	NA	NA
	30	30	450	Hanford fm gravel	Sandy gravel to silty sandy gravel intercalated with gravelly sand to sand (Lindberg 1995, Peterson et. al. 1996)	SG1	Hg	н	4H
	15	45	435			SG1	Hg	- 11	412
	36	81	399	Ringold Unit E	Fluvial sandy gravel to silty sandy gravel (Lindberg 1995)	SG2	Rg	Ш	412
		81	399	Water Table	NA	NA	NA	NA	NA

Ate 116K-X for shallow dispos Adjusted Average Average Thickness (ft) (ft)†	Adjusted Average Thickness	ai sites (e.	g. cribs, trenc) Geologic Unit		Hydraulic Property Type *	SAC Soil Type	K _d Zone**	116K-4
		Depth (ft)	Elevation (ft)						K _d Class
	0	480	Surface	NA	NA	NA	NA	NA	
	15	15	465	Backfill	Loose sandy gravel to silty sandy gravel	В	В	н	4H
	30	45	435		Sandy gravel to silty sandy gravel intercalated with gravelly sand to sand (Lindberg 1995, Peterson et. al. 1996)	SG1	Hg	н	4H
	36	81	399	Ringold Unit E	Fluvial sandy gravel to silty sandy gravel (Lindberg 1995)	SG2	Rg	II	412
		81	399	Water Table	NA	NA	NA	NA	NA

te 166K-X for d	eep disposal: Adjusted	sites (e.g. r	Elevation (ft)	Geologic Unit	211-1-1-1		SAC Soil Type NA	K _d Zone**	166K-4
Average Thickness (ft)	Average Thickness (ft)†	Depth (ft)			Description	Hydraulic Property Type *			K _d Class
						NA			NA
	20	20	445	Backfill	Loose sandy gravel to silty sandy gravel	В	В	II.	412
Sai	20	40	425	Hanford fm gravel	Sandy gravel to silty sandy gravel intercalated with gravelly sand to sand (Lindberg 1995, Peterson et. al. 1996)	SG1	Hg	II	412
	16	56	409	Ringold Unit E	Fluvial sandy gravel to silty sandy gravel (Lindberg 1995)	SG2	Rg	11	412
	10	66	399		Lowermost 10 feet of reverse walls are open to the vadose zone	SG2	Rg	н	4H
		66	399	Water Table	NA	NA	NA.	NA	NA

^{*} After Khaleel and Freeman (1995), per white paper by Khaleel (September 2000)
** HI=high impact, II=Intermediate Impact (After Composite Analysis)

BLUE = injection/release point

Red indicates changes based on e-mails from Cantrel to Last (12/19/01) and Freeman to Last (12/27/01)

[†] Average thickness adjusted to normalize the average strata thicknesses to equal the total thickness of the vadose zone.

VZ Base Templates M

600 Area (M) Stratigraphic Columns (618-11)

- Notes/Assumptions:

 1) Assume an average elevation of 450 ft (137.2 m) MSL. (USGS Topo Richland, Wash, 15 min. Quad. 1951)

 2) Assume an average water table elevation of 389 ft (118.5m) MSL. (Groundwater Monitoring Report, 2002, PNNL-14187).

 3) Lithofacies taken from Well Logs (699-13-3A). In Hanford Well Log Library Sigma V.

te 600M-X for		osal sites (al sites (e.g. Trenches, ponds, unplanned releases)								
Average Thickness (ft)	Adjusted Average Thickness (ft)†	Depth (ft)	Elevation (ft)	Geologic Unit	Description	Hydraulic Property Type *	SAC Soil	Kd Zone**	Kd Class		
		0	445	Surface	NA	NA	NA	NA	NA		
	6	6	439	Hanford Hfs	Silty Silty Sand	S	Hcs	HI	4H		
	12	18	427	Hanford Hg	Sandy Gravel	SG1	Hg	11	412		
	22	40	405	Hanford Hgs	Gravelly Sand	GS	Hgs	11	411		
	10	50	395	Hanford Hg	Gravel	SG1	Hg	- 11	412		
	8	58	387	Ringold Rg	Gravelly Sand (Ringold Formation)	SG2	Rg	11	412		
- 3		58	387	Water Table	NA	NA.	NA	NA	NA.		

te 616M-X to		osal (e.g. cribs, burial grounds)								
Average Thickness (ft)	Adjusted Average Thickness (ft)†	Depth (ft)	Elevation (ft)	Geologic Unit	Description	Hydraulic Property Type *	SAC Soil	Kd Zone**	Kd Class	
		0	380	Surface	NA	NA	NA	NA	NA	
	15	15	430	Backfill		В	В	HI	4H	
	3	18	427	Hanford Hg	Sandy Gravel	SG1	Hg	11	412	
	22	40	405	Hanford Hgs	Gravelly Sand	GS	Hgs	Ш	411	
	10	50	395	Hanford Hg	Gravel	SG1	Hg	11	412	
	8	58	387	Ringold Rg	Gravelly Sand (Ringold Formation)	SG2	Rg	Ш	412	
		58	387	Water Table	NA	NA	NA	NA	NA	

^{*} After Khaleel and Freeman (1995), per white paper by Khaleel (September 2000).

** HI = high impact, II = Intermediate Impact, (After Composite Analysis)

† Average thickness adjusted to normalize the average strata thicknesses to equal the total thickness of the vadose zone.

VZ Base Templates N

100-N Stratigraphic Columns

Notes/Assumptions:

- Surface elevation ranges from 460 ft MSL in the center of the 100-N Area to about 390 ft MSL along the rivers edge to the northwest (USGS Coyote Rapids 7.5 min. Quad Map).
 Will assume an average elevation of 455 ft MSL.
- Water table ranges from an elevation of 119 m (390 ft) to the east to 120.5 m (395 ft) to the west (Hartman and Dresel 1998).
 Will assume an average water table elevation of 119.5 m (392 ft) MSL.
- 3) A thin (≤1m) blanket of eolian or fluvial sand or silt may cover the surface of the site where not disturbed. Locally, backfill may also be present but it is not well documented in existing reports.
- 4) There are no reverse (injection wells) in the 100-N Aggregate Area.

Average Thickness (ft)	surface dispos Adjusted Average Thickness (ft)†	Depth (ft)	Elevation	Geologic Unit	Description	Hydraulic Property Type *	SAC Soil	Kd Zone**	100N-4
137	3.71	0		Surface	NA	NA	NA	NA	NA
	30	30	425	Hanford fm gravel	Glaciofluvial sandy pebble to boulder gravel (Hartman and Lindsey 1993)	SG1	Hg	н	4H
	10	40	415			SG1	Hg	11	412
	23	63	392	Ringold Unit E	Fluvial, sandy pebble to cobble gravel (Hartman and Lindsey 1993)	SG2	Rg	11	412
		63	392	Water Table	NA .	NA	NA	NA	NA

e 116N-X for	shallow dispos	sal sites (e.g	. cribs and tr	renches)					116N-4
Average Thickness (ft)	Adjusted Average Thickness (ft)†	Depth (ft)	Elevation (ft)	Geologic Unit	Description	Hydraulic Property Type *	Hydraulic Property Type *	Kd Zone**	Kd Class
		0	455	Surface	NA	NA	NA	NA	NA
	15	15	440	Backfill		В	В	HI	4H
	25	40	415	Hanford fm gravel	Glaciofluvial sandy pebble to boulder gravel (Hartman and Lindsey 1993)	SG1	Hg	н	4H
	23	63	392	Ringold Unit E	Fluvial, sandy pebble to cobble gravel (Hartman and Lindsey 1993)	SG2	Rg	п	412
		63	392	Water Table	NA	NA	NA	NA	NA

^{*} After Khaleel and Freeman (1995), per white paper by Khaleel (September 2000)

BLUE = injection/release point

^{**} HI=high impact, II=Intermediate Impact (After Composite Analysis)

[†] Average thickness adjusted to normalize the average strata thicknesses to equal the total thickness of the vadose zone.

VZ Base Templates P

600 Area (P) Stratigraphic Columns (316-4, 618-10)

- Notes/Assumptions:

 1) Assume an average elevation of 440 ft (134.1 m) MSL. (USGS Topo Richland, Wash, 15 min. Quad. 1951)

 2) Assume an average water table elevation of 375.7 ft (114.5m) MSL. (Groundwater Monitoring Report, 2002, PNNL-14187).

 3) Lithofacies taken from Well Logs (699-S6-E4A). In Hanford Well Log Library Sigma V.

Average Thickness (ft)	Adjusted Adjusted Average Thickness (ft)†			nds, unplanned	2000 100 1000	Hydraulic Property Type *	SAC Soil	Kd Zone**	600P-4
		0	445	Surface	NA .	NA	NA	NA	NA
	35	35	410	Hanford Hcs	Grey to Black Basaltic Sand	S	Hcs	HI	4H
	35	70	375	Hanford Hg	Gravel with sand and small amount of clay	SG1	Hg	11	412
		70	375	Water Table	NA	NA	NA	NA	NA

Average Thickness (ft)	Adjusted Average Thickness		-	Geologic Unit	Description	Hydraulic Property Type *	SAC Soil	Kd Zone**	616P-4
	111	0	380	Surface	NA.	NA	NA	NA	NA
	15	15	430	Backfill		В	В	HI	4H
	20	35	410	Hanford Hcs	Grey to Black Basaltic Sand	S	Hcs	HI	4H
	35	70	375	Hanford Ha	Gravel with sand and small amount of clay	SG1	Hg	11	412
		70	375	Water Table	NA	NA	NA	NA	NA

 ^{*} After Khaleel and Freeman (1995), per white paper by Khaleel (September 2000).
 ** HI = high impact, II = Intermediate Impact, (After Composite Analysis)
 † Average thickness adjusted to normalize the average strata thicknesses to equal the total thickness of the vadose zone.

VZ Base Templates Q

400 Area (Q) Stratigraphic Columns

Notes/Assumptions:

1) Assume an average elevation of 540 ft (164.6m) MSL. (USGS Topo - Richland, Wash, 15 min. Quad. 1951)

2) Assume an average water table elevation of 392 ft (119.5m) MSL. (Groundwater Monitoring Report, 2001, PNNL-13788).

3) Lithofacies taken from Summary Report, FFTF Well No. 4 (499-S1-8J) in Project Inspection Log Book Project V-749, Meier Associates, Inc. and well logs for 499-S1-7B. In Hanford Well Log Library Sigma V.

e 400Q-X for	surface dispos	al sites (e.g.	Trenches, p	onds, unplanne	ed releases)	E STATE OF THE STA			400Q-4
Average Thickness (ft)	Adjusted Average Thickness (ft)†	Depth (ft)	Elevation (ft)	Geologic Unit	Description	Hydraulic Property Type *	SAC Soil	Kd Zone**	Kd Class
		0	540	Surface	NA	NA	NA	NA	NA
	54	54	486	Hanford Hfs	Fine sand to silty medium sand, with occational lenses of coarse sand.	S	Hfs	н	4H
	70	124	416	Hanford Hss	Silty fine to medium sand.	S	Hss	II	411
	24	148	392	Hanford Hcs	Interbedded gravelly sand, and silty sand, and silty gravel.	S	Hcs	11	411
		148	392	Water Table	NA	NA	NA	NA	NA

e 416Q-X for	shallow dispos Adjusted	al (e.g. cribs	s, burial grou	nds)					416Q-4
Average Thickness (ft)	Adjusted Average Thickness (ft)†	Depth (ft)	Elevation (ft)	Geologic Unit	Description	Hydraulic Property Type *	SAC Soil	Kd Zone**	Kd Class
****	1 11	0	380	Surface	NA .	NA	NA	NA	NA
	15	15	525	Backfill		В	В	HI	4H
	39	54	486	Hanford Hfs	Fine sand to silty medium sand, with occational lenses of coarse sand.	S	Hfs	н	4H
	70	124	416	Hanford Hss	Silty fine to medium sand.	S	Hss		411
	24	148	392		Interbedded gravelly sand, and silty sand, and silty gravel.	S	Hcs	11	411
		148	392	Water Table	NA	NA	NA	NA	NA

^{*} After Khaleel and Freeman (1995), per white paper by Khaleel (September 2000).

** HI = high impact, II = Intermediate Impact, (After Composite Analysis)

† Average thickness adjusted to normalize the average strata thicknesses to equal the total thickness of the vadose zone.

VZ Base Templates R

300 Area (R) Stratigraphic Columns

Notes/Assumptions:

- 1) Assume an average elevation of 380 ft (115.8m) MSL. (Schalla et. al, 1988)
- 2) Assume an average water table elevation of 347 ff (106m) MSL. (Groundwater Monitoring Report, 1999). Waterlevels flucutate daily, weekly and seasonally up to a meter depending on postion relative to the river Water levels have been increasing recently due to irrigation west of 300 Area
- Lithofacies after Lindsey, 89, 91 and Gaylord Lindsey, 90; Lithofacies are highly varible in thickness and extent because of the fluvial nature of deposition

te 300R-X for s		sal sites (e.	g. Trenches, p	onds, unplanne	ed releases)				300R-4
Average Thickness (ft)	Adjusted Average Thickness (ft)†	Depth (ft)	Elevation (ft)	Geologic Unit	Description	Hydraulic Property Type *	SAC Soil	Kd Zone**	Kd Class
		0	380	Surface	NA .	NA	NA	NA	NA
2	2	2	378	Eolian	Sand and silt (absent for trenches and ponds)	S	Hss	н	4H
37	37	39	341	Hanford Hg	Gravel (Cobble/boulder to gravel/pebble lithofacies after Lindsey, 89, 91 and Gaylord Lindsey, 90)	SG1	Hg	н	4H
71	71	110	270	Ringold Rg	Fluvial gravel lithofacies; sandy granule- to pebble-sized gravel	SG2	Rg	11	412
61	61	171	209	Ringold Rm	massive to laminated silt; sand comprises up to 10%	ss	PPIz	- 11	412
70		171	209	Water Table	NA .	NA	NA	NA	NA

te 316R-X for s		al sites (e.	g. Trenches, p	onds, unplanne	ed releases)				316R-4
Average Thickness (ft)	Adjusted Average Thickness (ft)†	Depth (ft)	Elevation (ft)	Geologic Unit	Description	Hydraulic Property Type *	SAC Soil	Kd Zone**	Kd Class
, ,		0	380	Surface	NA .	NA	NA	NA.	NA
15	15	15	365	Backfill		В	В	HI	4H
37	24	39	341	Hanford Hg	Gravel (Cobble/boulder to gravel/pebble lithofacies after Lindsey, 89, 91 and Gaylord Lindsey, 90)	SG1	Hg	н	4H
71	71	110	270		Fluvial gravel lithofacies; sandy granule- to pebble-sized gravel	SG2	Rg	Л	412
61	61	171	209	Bingold Rm	massive to laminated silt; sand comprises up to 10%	SS	PPIz	- 11	412
70		171	209	Water Table	NA	NA	NA	NA	NA

[†] Average thickness adjusted to normalize the average strata thicknesses to equal the total thickness of the vadose zone.

VZ Base Templates S

South 200 West Area (S, U [except U-1&2], Z Areas [except 216-Z-9] and ERDF) Stratigraphic Columns

- Topography ranges from 730 ft MSL east of ERDF to 625 ft MSL southwest of the S-16 Pond (USGS Gable Butte and Riverland 7.5 min. Quad Maps). Will assume an average elevation of 680 ft MSL.
- Will assume an average elevation of 680 ft MSL.

 The pre-Hanford Water Table (January 1944) is estimated to range from an elevation of 122 m (400 ft) east of ERDF to 127 m (417 ft) west of the S-16 Pond (DOE-EIS-0113, page 4.21)

 Will assume an average water table elevation of 124 m (407 ft) MSL.

 A thin blanket of eolian sand and sift covers the surface of the site where not disturbed.
- However, this material was generally removed during excavation and construction of the waste disposal sites and then incorporated into backfill materials.
- materials.
 The depth of the sites and thus, the backfull over these sites range from 0-2.6 m for ponds and unplanned releases, to an average of about 4.5 to 5.7 m for cribs and burial grounds, and 13.7 to 16.4 m for tanks.

 4) Only two reverse wells are located in this area ranging in depth from 23 46 m.

 5) Injection well 216-Z-10 is screened from 118-150 ft. 216-U-4 is screened from 50-75 ft.

200S-X for s	urface dispos	al sites (e.g	. Ponds)						2008-1	2005-2	2005-3	2005-4
Average Thickness (ft)	Adjusted Average Thickness (ft)†	Depth (ft)	Elevation (ft)	Geologic Unit	Description	Hydraulic Property Type *	SAC Soil	K _d Zone**	K _d Class	K _d Class	K _d Class	K _d Class
		0	680	Surface	NA .	NA	NA.	NA	NA	NA	NA.	NA.
2.5	5	- 5	675	Eolian	Sand and sift	S	Hss	Н	1H	2H	3H	4H
60	65	70	610	Hanford Gravel	Pebbly very coarse to medium sand to sity sandy medium to fine pebble	SG1	Hg_2W	11	112	212	312	412
30	30	100	580	Hanford Sand	Slightly sifty coarse to very fine sand	s	Hfs_2W	ш	111	211	311	411
30	30	130	550	Hanford Silty Sand	Slightly silty medium to very fine sand to silty medium to very fine sand	s	Hss 2W		111	211	311	411
15	20	150		Old Hanford/Plio- pleistocene ("Early Palouse")	Silty fine to very fine sand	ss	PPiz	11	111	211	311	411
20	20	170		Plio-Pleistocene Caliche	Pebbly silty coarse to very fine sand to silty medium to very fine sand	SS	PPIc	16	111	211	311	411
	102	272	408	Ringold (Unit E)	Sity Sandy Medium to fine pebble to sandy very coarse to fine pebble (semi- indurated)	SG2	Rg_2W	11-	112	212	312	412
		273	407	Water Table	NA .	NA	NA	NA.		NA	NA.	NA.

216S-X for sl	hallow dispos	al sites (e.	, Cribs, Buria	(Grounds)		1 77			2165-1	2165-2	2165-3	2165-4
Average Thickness (ft)	Adjusted Average Thickness (ft)†	Depth (ft)	Elevation (ft)	Geologic Unit	Description	Hydraulic Property Type *	SAC Soil Type	K _d Zone**	K _d Class	K₀ Class	K _d Class	K _d Class
		0	680	Surface	NA.	NA.	NA	NA.	NA	NA	NA.	NA
15	15	15	665	Backfill	Backfill	В	В	- 11	112	212	312	412
60	65	70	610	Hanford Gravel	Pebbly very coarse to medium sand to sity sandy medium to fine pebble	SG1	Hg_2W	н	1H	2H	зн	4H
30	30	100	580	Hanford Sand	Slightly silty coarse to very fine sand	S	Hfs_2W	11	111	211	311	411
30	30	130	550	Hanford Sitty Sand	Slightly silty medium to very fine sand to silty medium to very fine sand	s	Hss 2W	n	111	211	311	411
15	20			Oid Hanford/Plio- pleistocene ("Early Palouse")	Silty fine to very fine sand	ss	PPIz	н	111	211	311	411
20	20	170	510	Piro-Pleistocene Caliche	Pebbly sity coarse to very fine sand to sity medium to very fine sand	SS	PPIc	II.	111	211	311	411
	102	272	408	Ringold (Unit E)	Silty Sandy Medium to fine pebble to sandy very coarse to fine pebble (semi- indurated)	SG2	Rg 2W	II.	112	212	312	412
		273		Water Table	NA	NA	NA.	NA.	NA	NA.	NA .	NA

21/S-X for s	natiow dispos	ai sites (e.g	. Cribs, Tilefic	elds) receiving NA	PL CCI4				2175-1	
Average Thickness (ft)	Adjusted Average Thickness (ft)†	Depth (ft)	Elevation (ft)	Geologic Unit	Description	Hydraulic Property Type *	SAC Soil	K _d Zone**	K _d Class	
		0	680	Surface	NA.	NA:	NA	NA	NA	
15	15	15	665	Backfill	Backfill	В	В	HI	1H	
60	65	70	610	Hanford Gravel	Pebbly very coarse to medium sand to sifty sandy medium to fine pebble	SG1	Hg_2W	н	1H	
30	30	100	580	Hanford Sand	Slightly silty coarse to very fine sand	s	Hfs_2W	11	111	
30	30	130	550	Hanford Silty Sand	Slightly silty medium to very fine sand to silty medium to very fine sand	s	Hss_2W	11	111	
15	20	150		Old Hanford/Plio- pleistocene ("Early Palouse")	Sifty fine to very fine sand	ss	PPIZ	11	111	
20	20	170		Plio-Pieistocene Caliche	Pebbly silty coarse to very fine sand to silty medium to very fine sand	ss	PPIc	11	111	
	102	272	408	Ringold (Unit E)	Sity Sandy Medium to fine pebble to sandy very coarse to fine pebble (semi- indurated)	SG2	Rg_2W	II	112	
		273	407	Water Table	NA .	NA	NA.	NA	NA.	

2415-X for ir	ntermediate de	epth dispos	al sites (e.g. h	nigh-level waste to	anks)				241S-2	2415-3	2415-4
Average Thickness (ft)	Adjusted Average Thickness (ft)†	Depth (ft)	Elevation (ft)	Geologic Unit	Description	Hydraulic Property Type *	SAC Soil Type	K₀ Zone**	K _d Class	K _d Class	K _d Class
		0	680	Surface	NA .	NA	NA	NA	NA.	NA.	NA
50	50	50	630	Backfill	Backfill	В	В	HI	2H	3H	4H
60	65	70	610	Hanford Gravel	Pebbly very coarse to medium sand to silty sandy medium to fine pebble	SG1	Hg_2W	н	2H	ЗН	4H
30	30	100	580	Hanford Sand	Slightly silty coarse to very fine sand	s	Hfs_2W	ii .	211	311	411
30	30	130	550	Hanford Silty Sand	Slightly silty medium to very fine sand to silty medium to very fine sand	s	Hss 2W		211	311	411
15	20	150		Old Hanford/Pho- pleistocene ("Early Palouse")	Silty fine to very fine sand	ss	PPIz	11	211	311	411
20	20	170		Plio-Pleistocene Caliche	Pebbly silty coarse to very fine sand to silty medium to very fine sand	SS	PPic	ii	211	311	411
	102	272	408	Ringold (Unit E)	Silty Sandy Medium to fine pebble to sandy very coarse to fine pebble (semi- indurated)	SG2	Rg 2W	ш	212	312	412
		273	407	Water Table	NA .	NA	NA		NA:	NA.	NA

266S-X for	deep injection	sites (e.g. r	everse wells	e.g. 216-Z-10 (a)])					2665-4
Average Thickness (ft)	Adjusted Average Thickness (ft)†	Depth (ft)	Elevation (ft	Geologic Unit	Description	Hydraulic Property Type *	SAC Soil	K _d Zone**	K _d Class
		0	680	Surface	NA:	NA	NA	NA.	NA NA
2.5	5	5	675	Eolian	Sand and silt	Hs	Hss	- 11	411
60	65	70	610	Hanford Gravel	Pebbly very coarse to medium sand to sity sandy medium to fine pebble	Hg	Hg_2W	.0	412
30	30	100	580	Hanford Sand	Slightly silty coarse to very fine sand	S	Hfs_2W	ii ii	411
30	30	130	550	Hanford Silty Sand	Slightly silty medium to very fine sand to silty medium to very fine sand	s	Hss 2W	11	411
15	20	150	530	Old Hanford/Plio- pleistocene ("Early Palouse")	Silty fine to very fine sand	PP	PPiz	н	4H
20	20	170	510	Plio-Pleistocene Caliche	Pebbly silty coarse to very fine sand to silty medium to very fine sand	PP	PPIc	н	4H
	102	272	408	Ringold (Unit E)	Sity Sandy Medium to fine pebble to sandy very coarse to fine pebble (semi- indurated)	Rg	Rg_2W	п	412
		273	407	Water Table	NA.	NA.	NA.	NA.	NA.

^{*} After Khaleel and Freeman (1995), per white paper by Khaleel (September 2000)

** HI=high impact, II=Intermediate Impact (After Composite Analysis)

BLUE = Injection/release point

Formulas for Depth (ft) corrected by WE Nichols (04/16/02)

† Average thickness adjusted to normalize the average strata thicknesses to equal the total thickness of the vadose zone.

VZ Base Templates - U Cribs U Cribs (216-U-1, -2 and -16)

Notes/Assumptions:

- 1) Surface elevation ranges from 211.0 m (692.3 ft) near 216-U-16 to 212.5 m (697.2 ft) MSL near the 216-U-1 and -2 Cribs (as taken from the Hanford Site Atlas).
- 2) Ground surface and water-table elevations from PNNL HYDRODAT database.
- 3) The pre-Hanford Water Table (January 1944) is estimated to have been at an elevation of 405 MSL (based on Kipp and Mud, 1974 BNWL-B-360).
- 4) The site depth to bottom of the 216-U-1 and -2 Cribs is reported to be 24 ft-min. (7.3 m) based on Maxfield, 1979 RHO-CD-673. No bottom is reported for the 216-U-16 Crib. Thus, the backfill is assumed to be 24 deep for all three cribs.

68) located	24 m (80 ft) north of 2	16-U-1 Crib	TVL BLANCE				216S_U_N
Estimated Thickness (ft)***		Bottom Depth (ft)	Bottom Elevation (ft)	Geologic Unit	Description	Hydraulic Property Type *	SAC Soil Type	Kd Class
		0	695.157	Surface	NA	NA	NA	NA
24	24	24	671	Backfill	Backfill	В	В	4H
67	67	91	604	Hanford H1	Interbedded layers of fine to coarse sand and sandy gravel	s	Hcs_2W	4H
55	55	146	549	Hanford H2	Interbedded layers of silty to fine, medium, and coarse sand	S	Hfs_U	411
19	19	165	530	CCU-upper	Silt and fine sand	SS	PPIz_U	411
2	2	167	528	CCU-lower	Calcium-carbonate cemented sand, silt and clay (caliche)	SS	PPIc	411
83	83	250	445	Ringold Unit E	Sandy gravel	SG2	Rg_U	412
		250.59	444.57	Water Table	NA			NA

Template 216S_U_C-x for the central area between 216-U-1/2 Cribs and 216-U-16 Crib based on well 299-W19-15 (N 134975.78, E 567254.25), located about 26 m (85 ft) south of 216-U-1/2 Cribs and 56 m (185 ft) north of 216-U-16 Crib. 216S_U_C-4

Estimated Thickness (ft)***		Bottom Depth (ft)	Bottom Elevation (ft)	Geologic Unit	Description	Hydraulic Property Type *	SAC Soil Type	Kd Class
		0	693.501	Surface	NA	NA	NA	NA
105	105	105	589	Hanford H1	Interbedded layers of fine to coarse sand and sandy gravel	NA	Hcs_2W	411
43	43	148	546	Hanford H2	Interbedded layers of silty to fine, medium, and coarse sand	s	Hfs_U	4H
16	16	164	530	CCU-upper	Silt and fine sand	SS	PPIz_U	4H
3	3	167	527	CCU-lower	Calcium-carbonate cemented sand, silt and clay (caliche)	SS	PPIc	411 -
9	9	176	518	Upper Ringold	Medium to coarse sand	S	Hcs	411
44	44	220	474	Ringold Unit E	Sandy gravel	SG2	Rg_U	412
30	30	250	444	Ringold Unit E	Medium to coarse sand	S	Hcs	411
		249.55	443.95	Water Table	NA			NA

Template 216S_U_S-x for the southern portion of the 216-U-1& 2 crib area, based on well 299-W19-14 (N 134831.14, E 567267.99), located 9 m (30 ft) from SE edge of 216-U-16 Crib. 216S_U_S-4

Estimated Thickness (ft)***	Adjusted Thickness (ft)†	Bottom Depth (ft)	Bottom Elevation (ft)	Geologic Unit	Description	Hydraulic Property Type *	SAC Soil Type	Kd Class
		0	693.44	Surface	NA	NA	NA	NA
24	24	24	669	Backfill	Backfill	В	В	4H
86	86	110	583	Hanford H1	Interbedded layers of fine to coarse sand and sandy gravel	S	Hcs_2W	4 H
42	42	152	541	Hanford H2	Interbedded layers of silty to fine, medium, and coarse sand	S	Hfs_U	411
14	14	166	527	CCU-upper	Silt and fine sand	SS	PPIz_U	411
4	4	170	523	CCU-lower	Calcium-carbonate cemented sand, silt and clay (caliche)	SS	PPIc	411
78	78	248	445	Ringold Unit E	Sandy gravel	SG2	Rg_U	412
		248.02	445.42	Water Table	NA			NA

^{*} After Khaleel and Freeman (1995), per white paper by Khaleel (September 2000)

BLUE = Injection/release point

GREEN = Modifications by Nichols to support air phase modeling

^{**} HI=high impact, II=Intermediate Impact (After Composite Analysis)

^{***} Based on Fecht, Last, and Marratt, 1979 - RHO-LD-72.

[†] Average thickness adjusted to normalize the average strata thicknesses to equal the total thickness of the vadose zone.

VZ Base Templates - S_Z9

216-Z-9 Trench

Notes/Assumptions:

- Land surface elevations range from 201.1 m (660 ft) near well 299-W15-39 to 209.4 m (687 ft) near well 299-W15-18.
 Will assume an average elevation of 205.2 m (673 ft) MSL.
 The pre-Hanford Water Table (January 1944) is estimated to range from an elevation of 122 m (400 ft) east of ERDF to 127 m (417 ft) west of the S-16 Pond (DOE-EIS-0113, page 4.21). The lowest measured water-level was 440.6 ft in 299-W15-5 on April 18, 1
- Will assume a minimum water table elevation of 124 m (407 ft) MSL. 3) A thin blanket of eolian sand and silt covers the surface of the site where not disturbed. However, this material was generally removed during excavation and construction of the waste disposal sites and then incorporated into backfill materials.
- 4) The depth of the 216-Z-9 Trench is about 6.1 m (20 ft). Note that it has a concrete cover. A building also partially overlies the site.

te 217S Z9-X for t	he 216-Z-9 Trench										217S_Z9-
Geologic Unit	Description	Depth to Top	Elevation of Top Contact (ft)	Average Thickness (ft)	Adjusted Average Thickness (ft)†	Depth to Bottom Contact (ft)	Elevation of Bottom Contact (ft)	VZ Hydraulic Property Type *	SAC Soil Type	K _d Zone**	K _d Class
Surface	Concrete	0	0			0	673	NA	NA	NA	NA
Backfill	Gravelly Medium Sand	0	673	15.5	20	20	653	В	В	н	1H
Hanford Gravel (H1)	Sandy Gravel	20	653	29.2	24	44	629	SG1	Hg_Z	HI	1H
Hanford Sand (H2)	Coarse to Medium Sand	44	629	39.2	39	83	590	s	Hfs_Z	11	111
Hanford Interbedded sand and mud (H4)	Slightly Muddy Medium to Fine Sand to Sandy Mud	83	590	23.4	23	106	567	S	Hss_Z	п	111
CCU Silt	Sandy Mud	106	567	8.7	9	115	558	SS	PPIz_Z	. II	111
CCU Carbonate	Calcareous Gravelly, Muddy, Sand	115	558	4.0	4	119	554	SS	PPIc_Z	11	111
Ringold (Unit E)	Semi-indurated Muddy Sandy Gravel	119	554	146.1	147	266	407	SG2	Rg_2W	11	112
Ringold (Unit E) - Saturated	Semi-indurated Muddy Sandy Gravel	266	407	127.0	163	429	244			GW	
Ringold Lower Mud	Muddy Medium to Fine Sand	429	244	54.0	54	483	190			GW	
Ringold Unit A	Sandy Gravel	483	190	45.0	45	528	145		S	GW	
Elephant Mountain Basalt	Basalt	528	145						ATT B	TOTAL P	

Hand Entered Unsaturated Zone Geologic Data Taken from 8 wells near Z-9 (Wells 299-W15-8, -9, -83, -84, -86, -95, -101, -217).
Hand Entered Unsaturated Property Class Designations taken from SAC Rev. 0 Inputs.
Hand Entered Saturated Zone Geologic Data Taken from 299-W15-5
Calculated Values

[†] Average thickness adjusted to normalize the average strata thicknesses to equal the total thickness of the vadose zone.

VZ Base Templates T

North 200 West Area (T Areas) Stratigraphic Columns

- Notes/Assumptions:

 1) Topography ranges from 790 ft MSL in the NW corner of the 216-W-5 burial ground to about 665 ft MSL east of the TX Tankfarm (USGS Gable Butte and Riverland 7.5 min. Quad Maps).

 Will assume an average elevation of 690 ft MSL.

 2) The pre-Hanford Water Table (January 1944) is estimated to range from an elevation of 122 m (400 ft) east of 200 W to 127 m (417 ft) on the west side of the 218-W-5 Burial Ground (Kipp and Mud, 1974; DOE-EIS-0113, page 4.21).

 Will assume an average water table elevation of 124 m (407 ft) MSL.

 3) A thin blanket of eolian sand and silt covers the surface of the site where not disturbed.

 However, this material was generally removed during excavation and construction of the waste disposal sites and then incorporated into backfill materials.

- materials.

 The depth of the sites and thus, the backfull over these sites range from 0 m for ponds and most unplanned releases, to an average of about 8 m for cribs and burial grounds, and upto 15 m for tanks.

 4) Only two reverse wells are located in this area ranging in depth from 22 62 m.

 5) Injection well 216-T-2 is 75 ft deep. 216-T-3 is reported as 206 ft. Screened interval is unknown -- will assume 25 ft screened interval.

200T-X for s	surface dispos	al sites (e.g.	Ponds)						200T-2	200T-4
Average Thickness (ft)	Adjusted Average Thickness (ft)†	Depth (ft)	Elevation (ft)	Geologic Unit	Description	Hydraulic Property Type *	SAC Soil Type	K _d Zone**	K _d Class	K _d Clas
		0	690	Surface	NA.	NA	NA	NA	NA	NA NA
2.5	2	2	688	Eolian	Sand and silt	S	Hss	HI	2H	4H
90	90	92	598		Sity sandy medium to fine pebble to slightly sity pebbly very coarse to coarse sand	SG1	Hg_2W	н	2H	4H
35	35	127	563	Hanford Gravelly Sand	Pebbly very coarse to medium sand to slightly sitty very coarse to medium sand	GS	Hgs_2W	111	211	411
10	10	137	553	Old Hanford/Plio- pleistocene ("Early Palouse")	Silty fine to very fine sand to slightly silty fine to very fine sand	ss	PPIz	ıı	211	411
18	18	155		Plio-Pleistocene Caliche	Pebbly silty coarse to fine sand to silty medium to very fine sand with caliche	SS	PPIc	11	211	411
25	25	180	510	Upper Ringold	sity fine to very fine sand to sity medium to very fine sand (semi- indurated)	s	PPIz	.11	211	411
	103	283	407	Ringold Unit E	Sity Sandy Medium to fine pebble to sandy very coarse to fine pebble (semi- indurated)	SG2	Rg_2W	11	212	412
		283	407	Water Table	NA .	NA.	NA	NA	NA	NA.

216T-X for 1	shallow dispos	sal sites (e.g.	Cribs, Burial C	irounds)					216T-2	216T-3	216T-4
Average Thickness (ft)	Adjusted Average Thickness (ft)†	Depth (ft)	Elevation (ft)	Geologic	Description	Hydraulic Property Type *	SAC Soil Type	K _d Zone**	K _d Class	K _d Class	K _d Clas
		0	690	Surface	NA	NA	NA	NA.	NA	NA	NA
17	17	17	673	Backfill		В	В	HI	2H	3H	4H
90	75	92		Hanford Gravel	Silty sandy medium to fine pebble to slightly silty pebbly very coarse to coarse sand.	SG1	Hg_2W	н	2H	зн	4H
35	35	127	563	Hanford Gravelly Sand	Pebbly very coarse to medium sand to slightly silty very coarse to medium sand	GS	Hgs_2W	11	211	311	411
10	10	137	553	Old Hanford/Plio- pleistocene ("Early Palouse")	Silty fine to very fine sand to slightly silty fine to very fine sand	SS	PPIż	ш	211	311	411
18	18	155	535	Plio- Pleistocene Caliche	Pebbly silty coarse to fine sand to silty medium to very fine sand with caliche	ss	PPIc	H	211	311	411
25	25	180	510	Upper Ringold	silty fine to very fine sand to silty medium to very fine sand (semi-indurated)	s	PPtz	и	211	311	411
	103	283	407		Silty Sandy Medium to fine pebble to sandy very coarse to fine pebble (semi-indurated)	SG2	Rg_2W	U	212	312	412
		283	407	Water Table	NA .	NA.	NA .	NA.	NA	NA.	NA.

te 241T-X for t	Adjusted					NY NY 1000			241T-2	
Average Thickness (ft)	Average Thickness (ft)†	Depth (ft)	Elevation (ft)	Geologic Unit	Description	Hydraulic Property Type *	SAC Soil Type	K₀ Zone**	K _d Class	
		0	690	Surface	NA .	NA	NA	NA	NA	
48	48	48	642	Backfill		В	В	HI	2H	
90	44	92	598	Hanford Gravel	Sity sandy medium to fine pebble to sightly sity pebbly very coarse to coarse sand.	SG1	Hg_2W	н	2H	
35	35	127	563	Hanford Gravelly Sand	Pebbly very coarse to medium sand to sightly sitty very coarse to medium sand.	GS	Hgs_2W	11	211	
10	10	137		Old Hanford/Plio- pleistocene ("Early Palouse")	Sity fine to very fine sand to slightly	SS	PPlz	11	211	
18	18	155		Plio-Pleistocene Caliche	Pebbly sitty coarse to fine sand to sitty medium to very fine sand with caliche	SS	PPIc	11	211	
25	25	180	510	Upper Ringold	sity fine to very fine sand to sity medium to very fine sand (semi- indurated)	s	PPIz	n	211	
	103	283	407	Ringold Unit E	Sity Sandy Medium to fine pebble to sandy very coarse to fine pebble (semi- indurated)	SG2	Rg_2W	II .	212	
		283	407	Water Table	NA .	NA.	NA	NA .	NA NA	

266T-X for 6	deep injection	sites (e.g. rev	verse wells le.d	216-T-2 & -3	(a)1))				266T-2	266T-4
Average Thickness (ft)	Adjusted Average Thickness (ft)†	Depth (ft)	Elevation (ft)	Geologic	Description	Hydraulic Property Type *	SAC Soil Type	K _d Zone**	K _d Class	K _d Class
		0	690	Surface	NA.	NA	NA.	NA	NA	NA.
2.5	2	2	688	Eolian	Sand and silt	S	Hss	11	211	411
90	90	92	598	Hanford Gravel	Sity sandy medium to fine pebble to slightly sity pebbly very coarse to coarse sand.	SG1	Hg_2W	п	212	412
35	35	127	563	Hanford Gravelly Sand	Pebbly very coarse to medium sand to slightly sitty very coarse to medium sand	GS	Hgs_2W	II	211	411
10	10	137		Old Hanford/Plio- pleistocene ("Early Palouse")	Sity fine to very fine sand to slightly sity fine to very fine sand	ss	PPlz	11	211	411
18	18	155		Plio-Pleistocene Caliche	Pebbly salty coarse to fine sand to silty medium to very fine sand with caliche	SS	PPIc	11	211	411
25	25	180	510	Upper Ringold	elty fine to very fine sand to sity medium to very fine sand (semi- indurated)	s	PPIz	н	2H	4H
	103	283	407	Ringold Unit E	Sity Sandy Medium to fine pebble to sandy very coarse to fine pebble (semi- indurated)	SG2	Rg_2W	н	212	412
		283	407	Water Table	NA.	NA	NA	NA	NA .	NA.

^{*} After Khaleel and Freeman (1995), per white paper by Khaleel (September 2000)

** HI=high impact, II=Intermediate Impact (After Composite Analysis)

BLUE = Injection/release point

† Average thickness adjusted to normalize the average strata thicknesses to equal the total thickness of the vadose zone.

Appendix B

Hydraulic Property Distributions

Hydraulic Property Distributions - Revised (4/22/03)

(After Freeman's May 14, 2003 White Paper "Revised SAC Statistical Properties Tables of Vadose Hydraulic Properties"; Khaleel's Sept. 2000 White Paper, and

Table 1. Approximation for the distribution function for soil type "B" (backfill) based on Khaleel and Freeman (1995) soil category SSG (sand and gravel mixed with finer

В	Number	the distribution	Raw					ormed (nor			Beta Dist		Observe	
	of				Standard		Upper	Lower		Standard				
Parameter	samples	Low	High	Mean	Deviation	Transform†	Limit	Limit	Mean	Deviation	Α	В	Lower	Upper
-S	6	0.187	0.375	0.262	0.072	NO	_				-	-	0.149	0.942
⊣R	6	0	0.064	0.03	0.029	NO					-	-	0.150	0.879
s,	7	0	0.213	0.102	0.0895	NO							0.128	0.893
☐ (1/cm)	6	0.003	0.103	0.032	0.036	LN	-5.843	-2.276	-3.957	1.166	-	-	0.056	0.926
n	6	1.256	1.629	1.4	0.131	NO					-		0.136	0.960
K _s (cm/s)	6	0.0000276	0.068	0.015	0.027	LR	-10.854	2.995	-5.262	5.499	-			
Longitudinal		_	_											
Dispersivity ¹														
(m)	NA	2.70E-02	0.178	0.09	NA	UN	-	-	-		-			
% Gravel														
Bulk Density ²	NA		-	1.94		co _	-	-	-	-				

[†]NO = Normal (no transformation required); LN = Lognormal; LR = Log ratio; SN = Hyperbolic arcsine; UN = Uniform, CO = Constant, BE = Beta

Table 2. Approximation for the distribution function for soil type "Hss" (Hanford silty fine sand) based on Khaleel and Freeman (1995) soil category SS (sand mixed with finer

Hss	Number	the distribution	Rav					ormed (nor				stribution	Truncatio	
	of				Standard		Upper	Lower		Standard				
Parameter	samples	Low	High	Mean	Deviation	Transform†	Limit	Limit	Mean	Deviation	Α	В	Lower	Upper
'S	38	0.321	0.587	0.445	0.060	NO							0.019	0.991
_ R	38	0.019	0.181	0.072	0.033	NO							0.053	1.000
s,	38	0.047	0.339	0.159	0.059	NO					5.9070	31.3000	0.030	0.999
□ (1/cm)	38	0.001	0.387	0.008	0.076	LN	-0.949	-7.131	-4.866	1.212			0.031	0.999
n	38	1.262	3.265	1.915	0.461	NO NO							0.078	0.998
K _s (cm/s)	30	3.20E-07	8.88E-04	8.58E-05	2.66E-04	LN	-7.027	-14.955	-9.363	1.885			0.002	0.892
Longitudinal				_										
Dispersivity ¹														
(m)	NA	0.0279	0.0341	0.031	NA	UN	~	-	-	_	-	-		
% Gravel	38	0	2	0.18	0.51									
Bulk Density ³										_				
(g/cm ³)	35	1.28	2.13	1.61	0.17	NO	_	-	-	-	-			
Particle			·											
Density ³		l												
(g/cm ³)						NO			_					

TNO = Normal (no transformation required); LN = Lognormal; LR = Log ratio; SN = Hyperbolic arcsine; UN = Uniform, CO = Constant, BE = Beta Taken from Ho, et. al., 1999 [Stochastic Parameter Development for PORFLOW Simulations of the Hanford AX Tank Farm].

Table 3. Approximation for the distribution function for soil type "Hss. 2W" (Hanford silty fine sand - 200 West Area) based on Khaleel and Freeman (1995) soil category SS

		trie distribution				7								
Hss_2W	Number		Ra	w]	Trans	formed (nor	mal distrit		Beta Dis	tribution_	Truncation	n Limits
	of				Standard		Upper	Lower		Standard			1	
Parameter	samples	Low	High	Mean	Deviation	Transform†	Limit	Limit	Mean	Deviation	Α	В	Lower	Upper
⊏s	11	0.321	0.566	0.398	0.076	NO							0.155	0.987
R	11	0.019	0.102	0.057	0.027	NO							0.077	0.952
s,	11	0.054	0.211	0.141	0.052	NO					6.2710	38.2750	0.046	0.914
☐ (1/cm)	11	0.001	0.017	0.005	0.004	LN	-4.080	-7.131	-5.397	0.804			0.015	0.949
n	11	1.527	3.265	2.116	0.528	NO							0.132	0.985
K _s (cm/s)	5	4.90E-06	1.27E-04	1.91E-05	5.10E-05	LN	-8.971	-12.226	-10.865	1.312			0.150	0.926
Longitudinal														
Dispersivity ¹		•				1								
(m)	NA	0.0279	0.0341	0.031	NA	UN	-		-	-		-		
% Gravel	11	0.000	0.000	0.000	0.000									
Bulk Density ³														
(g/cm ³)	10	1.400	1.900	1.668	0.167	NO	-	-	<u>-</u>	-				
Particle														
Density ³						 								
(g/cm ³)					_	NO								

[†]NO = Normal (no transformation required); LN = Lognormal; LR = Log ratio; SN = Hyperbolic arcsine; UN = Uniform, CO = Constant, BE = Beta

¹ Taken from Ho, et. al., 1999 [Stochastic Parameter Development for PORFLOW Simulations of the Hanford AX Tank Farm]

² Taken from Khaleel, et. al. 2000 (Modeling Data Package for S-SX Field Investigation Report (FIR) [DRAFT])

² Taken from Khaleel, et. al. 2000 (Modeling Data Package for S-SX Field Investigation Report (FIR) [DRAFT]).

³ Taken from Freeman's e-mail to George Last, dated 12/27/01 (finetex1a.doc and HStex1.doc).

¹ Taken from Ho, et. al., 1999 [Stochastic Parameter Development for PORFLOW Simulations of the Hanford AX Tank Farm].

² Taken from Khaleel, et. al. 2000 (Modeling Data Package for S-SX Field Investigation Report (FIR) [DRAFT]).

³ Taken from Freeman's e-mail to George Last, dated 12/27/01 (finetex1a.doc and HStex1.doc).

Table 4. Approximation for the distribution function for soil type "Hss_U" (Hanford silty fine sand - 200-UP-1) based on Khaleel and Freeman (1995) soil category SS (sand

Hss_U	Number		Rav	v			Transfe	ormed (nor	mal distrib	oution)	Beta Di	stribution	Truncation	
	of				Standard		Upper	Lower		Standard				
Parameter	samples	Low	High _	Mean	Deviation	Transform†	Limit	Limit	Mean	Deviation	A	В	Lower	Upper
'S	6	0.353	0.566	0.437	0.078	NO							0.140	0.952
R	6	0.019	0.102	0.066	0.033	NO							0.074	0.866
s,	6	0.054	0.211	0.147	0.064	NO					4.4347	25.6347	0.071	0.841
☐ (1/cm)	6	0.003	0.017	0.007	0.005	LN	-4.080	-5.843	-4.994	0.596			0.077	0.937
n	6	1.527	3.265	2.347	0.597	NO							0.085	0.938
K _s (cm/s)	2	4.90E-06	1.27E-04	2.49E-05	8.63E-05	LN	-8.971	-12.226	-10.599	2.302			0.240	0.760
Longitudinal														
Dispersivity ¹														
(m)	NA	0.0279	0.0341	0.031	NA	UN	-	-	-	-	-			
% Gravel	6	0	0	0	0									
Bulk Density ³														
(g/cm ³)	6	1.4	1.72	1.58	0.13	NO	-	-	-	-	-	-		
Particle														
Density ³														
(g/cm ³)						NO								

[†]NO = Normal (no transformation required); LN = Lognormal; LR = Log ratio; SN = Hyperbolic arcsine; UN = Uniform, CO = Constant, BE = Beta

Table 5. Approximation for the distribution function for soil type "Hss_Z" (Hanford silty fine sand - 200-ZP-1) based on Khaleel and Freeman (1995) soil category SS (sand

Hss_Z	Number		Ra	aw			Transf	ormed (no	rmal distrib	oution)	Beta Dis	stribution	Truncatio	
	of				Standard		Upper	Lower		Standard				
Parameter	samples	Low	High	Mean	Deviation	Transform†	Limit	Limit	Mean	Deviation	Α	В	Lower	Upper
□s	5	0.3208	0.4134	0.35058	0.0401409	NO							0.229	0.941
\square_{R}	5	0.03	0.06	0.047	0.01548031	NO				,			0.136	0.799
s,	5	0.09349845	0.17837508	0.13273273	0.0378506	NO					10.5323	68.8176	0.150	0.886
☐ (1/cm)	5	0.0008	0.0064	0.00279414	0.00211376	LN	-5.05146	-7.1309	-5.88023	0.79664			0.058	0.851
n	5	1.63766	2.2593	1.839872	0.27356881	NO							0.230	0.937
K _s (cm/s)	1	6.55E-06	6.55E-06	6.55E-06	0.00E+00	LN	-11.936	-11.936	-11.936	1			0.000	1.000
Longitudinal														
Dispersivity ¹														
(m)	NA	0.0279	0.0341	0.031	NA	UN	-	-	-	-	-	-		
% Gravel	5	0	0	0	0									
Bulk Density ³														
(g/cm ³)	4	1.61	1.9	1.8	0.12987173	NO	-	-	-	-	-	-		
Particle														
Density ³		l											1	
(g/cm ³)		ŀ			_	NO _							L .	

[†] NO = Normal (no transformation required); LN = Lognormal; LR = Log ratio; SN = Hyperbolic arcsine; UN = Uniform, CO = Constant, BE = Beta † Taken from Ho, et. al., 1999 [Stochastic Parameter Development for PORFLOW Simulations of the Hanford AX Tank Farm].

Table 6. Approximation for the distribution function for soil type "Hfs" (Hanford fine sand) based on Khaleel and Freeman (1995) soil category S (sand). As modified by

		trie distribution			(Fideniol G III	ic bana, bacc								
Hfs	Number		Ra	w	_		Transfo	ormed (nor	mal distrit	oution)	Beta Dis	tribution	Truncatio	n Limits
	of				Standard	1	Upper	Lower		Standard				
Parameter	samples	Low	High	Mean	Deviation	Transform†	Limit	Limit	Mean	Deviation	Α	В	Lower	Upper_
⊸s	40	0.266	0.657	0.397	0.076	NO							0.042	1.000
-iR	40	0.000	0.426	0.049	0.076	NO							0.261	1.000
s,	40	0.000	0.648	0.110	0.122	NO					0.6183	4.9937	0.183	1.000
☐ (1/cm)	40	0.002	0.742	0.025	0.135	LN	-0.299	-6.032	-3.694	1.337			0.040	0.994
n	40	1,193	4.914	2.107	0.859	NO							0.143	0.999
K _s (cm/s)	40	6.72E-08	4.42E-02	2.87E-04	7.84E-03	LN	-3.119	-16.516	-8.158	2.975			0.002	0.955
Longitudinal														
Dispersivity ¹													l	
(m)	NA	0.183	0.223	0.203	NA	UN	-	-	-	-	-	-		
% Gravel	40	0	10	0.57	1.63									
Bulk Density ³														
(g/cm ³)	30	1.33	2.16	1.60	0.18	NO	-	-		-	-	_		
Particle														
Density ³													1	
(g/cm ³)						NO								

TNO = Normal (no transformation required); LN = Lognormal; LR = Log ratio; SN = Hyperbolic arcsine; LN = Uniform, CO = Constant, BE = Beta

Taken from Ho, et. al., 1999 [Stochastic Parameter Development for PORFLOW Simulations of the Hanford AX Tank Farm]

¹ Taken from Ho, et. al., 1999 [Stochastic Parameter Development for PORFLOW Simulations of the Hanford AX Tank Farm].

² Taken from Khaleel, et. al. 2000 (Modeling Data Package for S-SX Field Investigation Report (FIR) [DRAFT]).

³ Taken from Freeman's e-mail to George Last, dated 12/27/01 (finetex1a.doc and HStex1.doc).

² Taken from Khaleel, et. al. 2000 (Modeling Data Package for S-SX Field Investigation Report (FIR) [DRAFT]).

³ Taken from Freeman's e-mail to George Last, dated 12/27/01 (finetex1a.doc and HStex1.doc).

³ Revised by Nichols (unacceptable to truncate both the lower 50% and the upper 50%)

² Taken from Khaleel, et. al. 2000 (Modeling Data Package for S-SX Field Investigation Report (FIR) [DRAFT])

³ Taken from Freeman's e-mail to George Last, dated 12/27/01 (finetex1a.doc and HStex1.doc).

Table 7. Appr	oximation for the distrib	bution function for soil type "Hfs	s_BC" (Hanfo	rd fine sand	 BC Cribs and 	Trenches) based	i on Khale e	l and F	reeman (19	95) soil category	
Life BC	Number	Pau			Transforme	nd (normal distrik	ution)	Poto	Dietribution	Truncation Limits	л.

Hfs_BC	Number		Rav	v			Transfo	ormed (nor	mal distrit	oution)	Beta Dis	stribution	Truncatio	n Limits
	of		-		Standard		Upper	Lower		Standard				
Par <u>ameter</u>	samples	Low	High	Mean	Deviation	Transform†	Limit	Limit	Mean	Deviation	Α	В	Lower	Upper
s	18	0.323	0.444	0.380	0.040	NO							0.081	0.945
 – R	18	0.016	0.061	0.033	0.011	NO							0.065	0.992
s,	18	0.045	0.184	0.089	0.035	NO					5.8391	59.8393	0.102	0.997
_ (1/cm)	18	0.005	0.201	0.021	0.045	LN	-1.604	-5.279	-3.874	0.889			0.057	0.995
n	18	1.542	4.914	2.507	1.036	NO							0.176	0.990
K _s (cm/s)	18	1.40E-04	4.42E-02	2.25E-03	1.09E-02	LN	-3.119	-8.874	-6.097	1.563			0.038	0.972
Longitudinal		_												
Dispersivity ¹														
(m)	NA	0.183	0.223	0.203	NA	UN	-	-	-	-	-			
% Gravel	18	0	2	0.38	0.57									
Bulk Density ³														
(g/cm ³)	8	1. <u>52</u>	1.79	1.65	0.10	NO	-	_	-	-		-		
Particle														
Density ³														
(g/cm ³)						NO								

TNO = Normal (no transformation required); LN = Lognormal; LR = Log ratio; SN = Hyperbolic arcsine; UN = Uniform, CO = Constant, BE = Beta

Table 8. Approximation for the distribution function for soil type "Hfs_2W" (Hanford fine sand-200 West Area) based on Khaleel and Freeman (1995) soil category \$ (sand).

Hfs_2W	Number	the distribution	Ra					ormed (nor				tribution	Truncatio	
	of				Standard		Upper	Lower		Standard				
Parameter	samples	Low	High_	Mean	Deviation	Transform†	L <u>imit</u>	Limit	Mean	Deviation	Α	В	Lower	Upper
□s	8	0.325	0.433	0.356	0.035	NO							0.188	0.986
□ _R	8	0.027	0.058	0.042	0.014	NO							0.143	0.869
s,	8	0.074	0.167	0.118	0.040	NO NO					7.3390	55.0938	0.142	0.889
☐ (1/cm)	8	0.004	0.026	0.010	0.008	LN	-3.646	-5.613	-4.584	0.704			0.072	0.909
n	8	1.574	3.294	2.177	0.546	NO NO							0.135	0.980
K _s (cm/s)	8	6.72E-08	4.62E-04	3.67E-05	1.76E-04	LN	-7.680	-16.516	-10.212	2.808			0.012	0.816
Longitudinal														
Dispersivity ¹	ļ													
(m)	NA	0.183	0.223	0.203	NA	UN	-	-	-	-	-			
% Gravel	8	0	2	0.38	0.74									
Bulk Density ³														
(g/cm ³)	7	1.58	1.82	1.70	0.10	NO	-	-	-	-		-		
Particle														
Density ³														
(g/cm ³)						NO								

[†]NO = Normal (no transformation required); LN = Lognormal; LR = Log ratio; SN = Hyperbolic arcsine; UN = Uniform, CO = Constant, BE = Beta

Table 9. Approximation for the distribution function for soil type "Hfs_U" (Hanford fine sand - 200-UP-1) based on Khaleel and Freeman (1995) soil category S (sand). As

Hfs_U	Number		Rav	/			Transfo	ormed (nor	mal distrib	oution)	Beta Dis	tribution	Truncatio	n Limits
	of				Standard		Upper	Lower		Standard				
Parameter	samples	Low	High	Mean	Deviation	Transform†	Limit	Limit	Mean	Deviation	Α	В	Lower	Upper
. Is	4	0.325	0.374	0.347	0.021	NO				l			0.150	0.902
∏R	4	0.028	0.057	0.042	0.015	NO							0.173	0.837
s,	4	0.074	0.163	0.122	0.047	NO					5.9087	42.5209	0.153	0.809
	4	0.004	0.026	0.013	0.010	LN	-3.646	-5.613	-4.380	0.888			0.082	0.796
n	4	1.673	3.294	2.451	0.663	NO							0.120	0.898
K _s (cm/s)	4	6.72E-08	4.62E-04	1.71E-05	2.15E-04	LN	-7.680	-16.516	-10.975	3.841	_		0.075	0.805
Longitudinal														
Dispersivity ¹														
	NA	0.183	0.223	0.203	NA	UN	-	-	-	-	-	-		
% Gravel	4	0	0	0	0								_	
Bulk Density ³														
(g/cm ³)	4	1.58	1.82	1.72	0.12	NO				-				
Particle														
Density ³														
(g/cm ³)				<u> </u>		NO								

[†]NO = Normal (no transformation required); LN = Lognormal; LR = Log ratio; SN = Hyperbolic arcsine; UN = Uniform, CO = Constant, BE = Beta

¹ Taken from Ho, et. al., 1999 [Stochastic Parameter Development for PORFLOW Simulations of the Hanford AX Tank Farm]
² Taken from Khaleel, et. al. 2000 (Modeling Data Package for S-SX Field Investigation Report (FIR) [DRAFT])

³ Taken from Freeman's e-mail to George Last, dated 12/27/01 (finetex1a.doc and HStex1.doc).

Taken from Ho, et. al., 1999 [Stochastic Parameter Development for PORFLOW Simulations of the Hanford AX Tank Farm]
 Taken from Khaleel, et. al. 2000 (Modeling Data Package for S-SX Field Investigation Report (FIR) [DRAFT])

³ Taken from Freeman's e-mail to George Last, dated 12/27/01 (finetex1a.doc and HStex1.doc).

¹ Taken from Ho, et. al., 1999 [Stochastic Parameter Development for PORFLOW Simulations of the Hanford AX Tank Farm] ² Taken from Khaleel, et. al. 2000 (Modeling Data Package for S-SX Field Investigation Report (FIR) [DRAFT])

³ Taken from Freeman's e-mail to George Last, dated 12/27/01 (finetex1a.doc and HStex1.doc).

Table 10. Approximation for the distribution function for soil type "Hfs_Z" (Hanford fine sand - 200-ZP-1) based on Khaleel and Freeman (1995) soil category S (sand). As

Hfs_Z	Number		Ra				Transf	omed (no	rmal distri	bution)	Beta Dis	stribution	Truncatio	n Limits
	of				Standard		Upper	Lower		Standard				
Parameter	samples	Low	High	Mean	Deviation	Transform†	Limit	Limit	Mean	Deviation	Α	В	Lower	Upper
s	4	0.326	0.433	0.366	0.047	NO							0.199	0.925
IR.	4	0.027	0.058	0.042	0.015	NO							0.169	0.850
s,	4	0.082	0.167	0.113	0.040	NO					6.9964	54.8679	0.218	0.911
(1/cm)	4	0.004	0.013	0.008	0.004	LN	-4.358	-5.521	-4.788	0.508			0.074	0.802
n	4	1.574	2.086	1.903	0.238	NO							0.083	0.779
K _s (cm/s)	4	1.38E-05	3.70E-04	7.88E-05	1.61E-04	LN	-7.902	-11.191	-9.449	1.446			0.114	0.858
Longitudinal														
Dispersivity ¹														
(m)	NA	0.183	0.223	0.203	NA	UN	-	-			-	-		
% Gravel	4	0	2	0.75	0.95742711	NO								
Bulk Density ³														
(g/cm ³)	4	1.59	1.76	1.68	0.08544004	NO	-	-				-		
Particle														l
Density ³						ļ								
(g/cm ³)						NO								

[†] NO = Normal (no transformation required); LN = Lognormal; LR = Log ratio; SN = Hyperbolic arcsine; UN = Uniform, CO = Constant, BE = Beta † Taken from Ho, et. al., 1999 [Stochastic Parameter Development for PORFLOW Simulations of the Hanford AX Tank Farm]

Table 11. Approximation for the distribution function for soil type "Hcs" (Hanford coarse sand) based on Khaleel and Freeman (1995) soil category S (sand). As modified by

Table 11. Apple		T the diethodie			e (maniera	1		ormed (no				tribution	Truncatio	
Hcs	Number		Rav	<i>N</i>		1			rmai distri		Beta Dis	tribution	Truncatio	n Linius
	of				Standard		Upper	Lower		Standard				
Parameter	samples	Low	High	Mean	Deviation	Transform†	Limit	Limit	Mean	Deviation	A	В	Lower	Upper
s	82	0.197	0.651	0.353	0.077	NO							0.022	1.000
· R	82	0.000	0.370	0.031	0.041	NO							0.225	1.000
s,	82	0.000	0.569	0.084	0.069	NO					1.2795	13.8715	0.111	1.000
(1/cm)	82	0.002	0.861	0.059	0.133	LN	-0.149	-6.119	-2.838	1.052			0.001	0.995
n	82	1.266	5.000	2.020	0.680	NO							0.134	1.000
K₅ (cm/s)	81	2.100E-05	5.800E-02	2.188E-03	1.197E-02	LN	-2.847	-10.771	-6.125	1.741			0.004	0.970
Longitudinal														
Dispersivity ¹														
(m)	NA	1.83E-01	0.223	0.203	NA	UN	-	-			-			
% Gravel	82	0.00	31.90	2.55	4.56									
Bulk Density ³														
(g/cm ³)	69	1.51	2.02	1.66	0.10	NO _		-			-			
Particle					_									
Density ³													!	
(g/cm ³)						NO								

[†]NO = Normal (no transformation required); LN = Lognormal; LR = Log ratio; SN = Hyperbolic arcsine, UN = Uniform, CO = Constant, BE = Beta Taken from Ho, et. al., 1999 [Stochastic Parameter Development for PORFLOW Simulations of the Hanford AX Tank Farm]

Table 12. Approximation for the distribution function for soil type "Hcs_BC" (Hanford coarse sand - BC crib and trench area) based on Khaleel and Freeman (1995) soil

Hcs_BC	Number		Rav	v			Transf	ormed (nor	mal distri	oution)	Beta Dis	stribution	Truncation	on Limits
	of				Standard		Upper	Lower		Standard				
Parameter	samples	Low	High	Mean	Deviation	Transform†	Limit	Limit	Mean	Deviation	Α	В	Lower	Upper
s	46	0.245	0.453	0.357	0.052	NO							0.016	0.968
R	46	0.000	0.045	0.026	0.011	NO							0.007	0.964
s,	46	0.000	0.129	0.074	0.031	NO					5.1305	64.6175	0.009	0.964
(1/cm)	46	0.013	0.861	0.072	0.146	LN	-0.149	-4.343	-2.632	0.800			0.016	0.999
n	46	1.337	4.170	2.047	0.581	NO							0.111	1.000
K _s (cm/s)	46	5.16E-04	4.93E-02	5.32E-03	1.18E-02	LN	-3.010	-7.569	-5.235	1.173			0.023	0.971
Longitudinal														
Dispersivity ¹														
	NA	1.83E-01	0.223	0.203	NA	UN	-	-		-		-		
% Gravel	46	0	31.9	2.68	5.34									
Bulk Density⁵														
(g/cm ³)	37	1.51	1.92	1.67	0.10	NO -		-	-		-	-	_	
Particle		_												
Density ³														
(g/cm ³)			_			NO								

[†] NO = Normal (no transformation required); LN = Lognormal; LR = Log ratio; SN = Hyperbolic arcsine; UN = Uniform, CO = Constant, BE = Beta

† Taken from Ho, et. al., 1999 [Stochastic Parameter Development for PORFLOW Simulations of the Hanford AX Tank Farm]

² Taken from Khaleel, et. al. 2000 (Modeling Data Package for S-SX Field Investigation Report (FIR) [DRAFT]) ³ Taken from Freeman's e-mail to George Last, dated 12/27/01 (finetex1a.doc and HStex1.doc).

² Taken from Khaleel, et. al. 2000 (Modeling Data Package for S-SX Field Investigation Report (FIR) [DRAFT])

³ Taken from Freeman's e-mail to George Last, dated 12/27/01 (finetex1a.doc and HStex1.doc).

² Taken from Khaleel, et. al. 2000 (Modeling Data Package for S-SX Field Investigation Report (FIR) [DRAFT])

Taken from Freeman's e-mail to George Last, dated 12/27/01 (finetex1a doc and HStex1 doc).

Table 13. Approximation for the distribution function for soil type "Hcs_2W" (Hanford coarse sand - 200 West Area) based on Khaleel and Freeman (1995) soil category S

Hcs_2W	Number		Rav					formed (nor	mal distrit	oution)	Beta Dis	tribution	Truncatio	
	of		-		Standard		Upper	Lower		Standard				
Parameter	samples	Low	High	Mean	Deviation	Transform†	Limit _	Limit	Mean	Deviation	Α	В	Lower	Upper
· s	7	0.208	0.427	0.318	0.085	NO							0.098	0.900
R	7	0.000	0.050	0.026	0.016	NO							0.048	0.936
s,	7	0.000	0.117	0.077	0.039	NO					3.4657	41.3731	0.025	0.843
[1 (1/cm)	7	0.007	0.131	0.041	0.042	LN	-2.034	- 4.978	-3.183	0.970			0.032	0.882
n	7	1.311	2.096	1.759	0.301	NO							0.068	0.868
K _s (cm/s)	7	1.80E-04	5.80E-02	1.09E-03	2.16E-02	LN _	-2.847	-8.623	-6.822	2.002			0.184	0.976
Longitudinal														
Dispersivity ¹	1					,								
(m)	NA	1.83E-01	0.223	0.203	NA	UN		-		-	-	-		
% Gravel	7	0.000	15.000	2.143	5.669								L	
Bulk Density ³														
(g/cm ³)	5	1.490	1.860	1.650	0.143	NO		-		-	-			
Particle													Į.	
Density ³						i								
(g/cm ³)	1					NO								

TNO = Normal (no transformation required); LN = Lognormal; LR = Log ratio; SN = Hyperbolic arcsine; UN = Uniform, CO = Constant, BE = Beta

Table 14. Approximation for the distribution function for each type "Hee. 7" (Hanford coarse sand - 200-7P-1) hased on Khaleel and Freeman (1995) sail category S (Sand)

Table 14. Appro	oximation to	or the distribution			s_z (Hanio	ru coarse sar								
Hcs_Z	Number		Ra	W			Transfo	ormed (no	rmal distri	bution)	Beta Dis	tribution	Truncatio	n Limits
	of				Standard		Upper	Lower		Standard				
Parameter	samples	Low	High	Mean	Deviation	Transform†	Limit	Limit	Mean	Deviation	Α	В	Lower	Upper
s	5	0.208	0.392	0.292	0.083	NO							0.157	0.886
: R	5	0.000	0.040	0.021	0.014	NO							0.065	0.903
s,	5	0.000	0.110	0.069	0.043	NO					2.3367	31.3462	0.054	0.824
(1/cm)	5	0.041	0.131	0.067	0.037	LN	-2.034	-3.199	-2.710	0.496			0.162	0.914
n i	5	1.311	2.067	1.692	0.319	NO							0.116	0.880
K _s (cm/s)	5	1.80E-04	5.80E-02	1.49E-03	2.55E-02	LN	-2.847	-8.623	-6.512	2.361			0.186	0.940
Longitudinal														
Dispersivity ¹	1													
(m)	NA	1.83E-01	0.223	0.203	NA	UN	-	-				-		
% Gravel	5	0	0	0	0									
Bulk Density ³														
(g/cm ³)	3	1.49	1.65	1.56	0.08	NO		-			-	-		
Particle			<u> </u>											
Density ³	ļ													
(g/cm ³)	1					NO								

[†]NO = Normal (no transformation required); LN = Lognormal; LR = Log ratio; SN = Hyperbolic arcsine; UN = Uniform, CO = Constant, BE = Beta

Table 15 Approximation for the distribution function for soil type "Hgs" (Hanford gravelly sand) based on Khaleel and Freeman (1995) soil category GS.

Table 15. Appro		the distribution	_		Tidillold	gravery same							-	
Hgs	Number		Raw	<i></i>			Transfo	ormed (nor	mal distrit	oution)	Beta Dist	ribution	Truncatio	n Limits
	of				Standard		Upper	Lower		Standard				
Parameter	samples	Low	High	Mean	Deviation	Transform†	Limit	Limit	Mean	Deviation	Α	В	Lower	Upper
s	17	0.180	0.436	0.250	0.071	NO	-	-	-	-	-	-	0.164	0.995
i _R	17	0.010	0.248	0.046	0.055	NO	-	-	-	-	-	-	0.258	1.000
s,	17	0.030	0.569	0.165	0.122	NO					1.3622	6.8814	0.134	1.000
(1/cm)	17	0.004	0.090	0.013	0.023	LN	-2.411	-5.655	-4.313	1.033	-	-	0.330	1.000
n	17	1.529	4.148	2.111	0.681	NO					-	-	0.197	0.999
K _s (cm/s)	17	2.00E-06	9.00E-02	4.73E-04	2.16E-02	LR	-2.408	-13.122	-7.657	2.626		-	0	1
Longitudinal													ŀ	
Dispersivity ¹						!							1	
(m)	NA	4.68E-02	0.134	0.088	NA			-	-		-	-		
% Gravel	17	10	40.00	25.78	9.65	NO								
Bulk Density ²	15	1.68	2.16	1.92	0.16	NO	-	-		-	-			

[†]NO = Normal (no transformation required); LN = Lognormal, LR = Log ratio; SN = Hyperbolic arcsine; UN = Uniform, CO = Constant, BE = Beta

¹ Taken from Ho, et. al., 1999 [Stochastic Parameter Development for PORFLOW Simulations of the Hanford AX Tank Farm]

Taken from Khaleel, et. al. 2000 (Modeling Data Package for S-SX Field Investigation Report (FIR) [DRAFT])
 Taken from Freeman's e-mail to George Last, dated 12/27/01 (finetex1a doc and HStex1 doc).

¹ Taken from Ho, et. al., 1999 [Stochastic Parameter Development for PORFLOW Simulations of the Hanford AX Tank Farm]
² Taken from Khaleel, et. al. 2000 (Modeling Data Package for S-SX Field Investigation Report (FIR) [DRAFT])

³ Taken from Freeman's e-mail to George Last, dated 12/27/01 (finetex1a.doc and HStex1.doc).

¹ Taken from Ho, et. al., 1999 [Stochastic Parameter Development for PORFLOW Simulations of the Hanford AX Tank Farm]
² Taken from Khaleel, et. al. 2000 (Modeling Data Package for S-SX Field Investigation Report (FIR) [DRAFT]). Same as SG1.

Table 16 Approximation for the distribution function for soil type "Hgs_2W" (Hanford gravelly sand - 200 West Area) based on Khaleel and Freeman (1995) soil category

Hgs_2W	Number		Ra	w			Transf	ormed (noi	mal distril	oution)	Beta Dist	ribution	Truncation	
	of				Standard		Upper	Lower		Standard				
Parameter	samples	Low	High	Mean	Deviation	Transform†	Limit	Limit	Mean	Deviation	Α	В	Lower	Upper
s	2	0.208	0.337	0.273	0.091	NO	-	-	-	-	-	_	0.240	0.760
- ∤R	2	0.010	0.049	0.030	0.028	NO	-	-	-	-	-	-	0.240	0.760
s,	2	0.030	0.237	0.133	0.147	BE					0.5829	3.7866	0.049	0.103
. ⁻ (1/cm)	2	0.004	0.016	0.008	0.008	LN	-4.160	-5.521	-4.841	0.962	-	-	0.317	0.826
n	2	2.023	2.423	2.223	0.283	NO	-	-	-		-	-	0.240	0.760
K _s (cm/s)	. 2	5.43E-05	1.02E-03	2.35E-04	6.83E-04	LR	-6.888	-9.821	-8.354	2.074	-	-	0	1
Longitudinal		_												
Dispersivity ¹														
(m)	NA	4.68E-02	0.134	0.088	NA	UN	_	-	-	-	-			
% Gravel	2	17.00	31.00	24.00	9.90	NO						-		
Bulk Density ²	2	1.73	1.89	1.81	0.11	NO	-	-	-	-	-	-		

TNO = Normal (no transformation required); LN = Lognormal; LR = Log ratio; SN = Hyperbolic arcsine; UN = Uniform, CO = Constant, BE = Beta

² Taken from Khaleel, et. al. 2000 (Modeling Data Package for S-SX Field Investigation Report (FIR) [DRAFT]). Same as SG1.

Table 17. Approximation for the distribution function for soil type "Hg" (Hanford sandy gravel) based on Khaleel and Freeman (1995) soil category SG1 (sandy gravel with

Hg	Number		Raw			graver,	Transfe	ormed (nor	mal distrit	oution)	Beta Dis	tribution	Truncatio	
-	of				Standard		Upper	Lower		Standard				
Parameter	samples	Low	High	Mean	Deviation	Transform†	Limit	Limit	Mean	Deviation	Α	В	Lower	Upper
s	29	0.072	0.307	0.167	0.047	NO	-	-	-	,	-	-	0.022	0.999
□ _R	29	0.000	0.062	0.023	0.014	NO	-	-	-	-	-	-	0.046	0.997
s,	29	0.000	0.387	0.143	0.084	NO					2.3024	13.8393	0.046	0.998
(1/cm)	29	0.002	0.919	0.018	0.190	LN	-0.084	-6.075	-4.024	1.481	-	-	0.083	0.996
n	29	1.347	2.947	1.727	0.360	NO					-	-	0.146	1.000
K _s (cm/s)	28	1.90E-07	3.70E-02	3.56E-04	8.72E-03	LN	-3.297	-15.476	-7.941	3.228	-	-	0.010	0.925
Longitudinal														
Dispersivity ¹	-												1	
(m)	NA	0.027	0.178	0.09	NA	UN	-	-	-	-	-	-	1	
% Gravel	29	22	80	51.42	12.81	NO								
Bulk Density ²	26	1.6	2.3	1.91	0.21	NO	-	-	-	-	-	-		

TNO = Normal (no transformation required); LN = Lognormal; LR = Log ratio; SN = Hyperbolic arcsine; UN = Uniform, CO = Constant, BE = Beta

Taken from Ho, et. al., 1999 [Stochastic Parameter Development for PORFLOW Simulations of the Hanford AX Tank Farm]. Same as SSG

Table 18. Approximation for the distribution function for soil type "Hg_2W" (Hanford sandy gravel -200 West Area) based on Khaleel and Freeman (1995) soil category SG1

Hg_2W	Number		Ra	w		1	Transf	ormed (nor	mal distrit	bution)	Beta Dist		Truncatio	
<u> </u>	of				Standard	1	Upper	Lower		Standard				
Parameter	samples	Low	High	Mean	Deviation	Transform†	Limit	Limit	Mean	Deviation	Α	В	Lower	Upper
s	12	0.072	0.217	0.154	0.040	NO	-	-	-	-	-	-	0.020	0.940
R	12	0.000	0.062	0.027	0.017	NO	-	-	-	-	-	-	0.054	0.980
s,	12	0.000	0.387	0.172	0.106	BE					2.0011	9.6331	0	0.087
:: (1/cm)	12	0.002	0.276	0.016	0.077	LN	-1.288	-6.075	-4.106	1.318	-	-	0.068	0.984
n	12	1.347	2.269	1.745	0.324	NO					-	-	0.109	0.948
K _s (cm/s)	12	3.30E-06	3.70E-02	1.48E-03	1.21E-02	LN	-3.297	-12.622	-6.515	2.829	-	-	0.015	0.872
Longitudinal														
Dispersivity ¹														
(m)	NA	0.027	0.178	0.09	NA	UN	-	-	-	-	-	-		
% Gravel	· 12	39.000	80.000	54.358	12.380	NO								
Bulk Density ²	9	1.630	2.300	1.891	0.225	NO	_	-	-	_	_	-		

¹ Taken from Ho, et. al., 1999 [Stochastic Parameter Development for PORFLOW Simulations of the Hanford AX Tank Farm]

² Taken from Ho, et. al., 1999 [Stochastic Parameter Development for PORFLOW Simulations of the Hanford AX Tank Farm]. Sar ³ Taken from Khaleel, et. al. 2000 (Modeling Data Package for S-SX Field Investigation Report (FIR) [DRAFT]). Same as SG-1.

² Taken from Khaleel, et. al. 2000 (Modeling Data Package for S-SX Field Investigation Report (FIR) [DRAFT]). Same as SG-1.

Table 19 Approximation for the distribution function for soil type "Hg U" (Hanford sandy gravel - 200-UP-1) based on Khaleel and Freeman (1995) soil category SG1 (sandy

Hg_U	Number		Ray					ormed (nor		oution)	Beta Dis	tribution	Truncatio	
	of				Standard	l i	Upper	Lower		Standard				
Parameter	samples	Low	High	Mean	Deviation	Transform†	Limit	Limit	Mean	Deviation	Α	В	Lower	Upper
s	3	0.124	0.194	0.150	0.039	NO	-	-	-	-	-	-	0.249	0.875
R	3	0.028	0.030	0.029	0.001	NO	-	-	-	-	-	-	0.136	0.805
s,	3	0.144	0.239	0.204	0.052	BE					12.0545	46.9891	0	0.087
(1/cm)	3	0.006	0.033	0.011	0.015	LN	-3.417	-5.083	-4.473	0.918	-	-	0.253	0.875
n	3	1.660	2.205	1.845	0.312	NO					-	-	0.277	0.876
K _s (cm/s)	3	3.300E-06	5.590E-03	2.884E-04	2.924E-03	LN	-5.187	-12.622	-8.151	3.940	-		0.128	0.774
Longitudinal									_					
Dispersivity ¹														
(m)	NA	0.027	0.178	0.09	NA	UN	-	-		-				
% Gravel	3	43.3	65	57.10	11.99	NO								
Bulk Density ²	3	1.8	2.3	2.09	0.26	NO	-	-	-	-	-	-		

Toler of the Hanford AX Tank Farm]. Same as SSG

1 Taken from Ho, et. al., 1999 [Stochastic Parameter Development for PORFLOW Simulations of the Hanford AX Tank Farm]. Same as SSG

Table 20. Approximation for the distribution function for soil type "Hg_Z" (Hanford sandy gravel - 200-ZP-1) based on Khaleel and Freeman (1995) soil category SG1 (sandy

Hg_Z	Number	T the distribution	Raw					ormed (nor	mal distrib	ution)	Beta Dist	ribution	Truncatio	n Limits
	of				Standard		Upper	Lower		Standard				
Parameter	samples	Low	High	Mean	Deviation	Transform†	Limit	Limit	Mean	Deviation	Α	<u>B</u>	Lower	Upper
s	9	0.072	0.217	0.156	0.043	NO	-	-	-	-	-	-	0.025	0.922
R	9	0.000	0.062	0.026	0.020	NO	-	-	-	-	-	-	0.090	0.964
s,	9	0.000	0.387	0.161	0.120	NO					1.3637	7.0918	0.089	0.970
(1/cm)	9	0.002	0.276	0.019	0.088	LN	-1.288	-6.075	-3.983	1.453	-	-	0.075	0.968
n	9	1.347	2.269	1.711	0.339	NO					-	-	0.141	0.950
K _s (cm/s)	8	2.83E-05	3.70E-02	3.51E-03	1.37E-02	LN	-3.297	-10.473	-5.651	2.359		-	0.020	0.841
Longitudinal		·											•	
Dispersivity ¹														
(m)	NA	0.027	0.178	0.09	NA	UN	-	-	-		-			
% Gravel	9	39	80	53.44	13.08	NO			_				L	
Bulk Density ²	6	1,63	1.92	1.79	0.13	NO	_	-	-					

[†]NO = Normal (no transformation required); LN = Lognormal; LR = Log ratio; SN = Hyperbolic arcsine; UN = Uniform, CO = Constant, BE = Beta

² Taken from Khaleel, et. al. 2000 (Modeling Data Package for S-SX Field Investigation Report (FIR) [DRAFT]). Same as SG-1.

Table 21. Approximation for the distribution function for soil type "Hrg" (Hanford River Gravel) based on Khaleel and Freeman (1995) soil category SG2 (sandy gravel with

Hrg			Raw	/			Transfo	ormed (nor	mal distrit	oution)	Beta Dis	tribution	Truncation	n Limits
	Number		,											
	of				Standard		Upper	Lower		Standard				
Parameter	samples	Low	High	Mean	Deviation	Transform†	Limit	Limit	Mean	Deviation	Α	B	Lower	Upper
'S	40	0.051	0.191	0.102	0.031	NO					-	-	0.048	0.998
· R	40	0.007	0.036	0.020	0.007	NO					-	-	0.045	0.987
s,	40	0.082	0.359	0.197	0.066	BE					6.8937	28.1745	0	0.079
∷ (1/cm)	40	0.002	0.048	0.007	0.010		-3.047	-6.119	-4.907	0.763	-	-	0.056	0.993
n	40	1.449	2.315	1.831	0.197	NO					-	-	0.026	0.993
K _s (cm/s)	40	3.70E-05	3.90E-01	1.46E-03	6.26E-02	LN	-0.942	-10.205	-6.532	2.062		_	0.037	0.997
Longitudinal														1
Dispersivity ¹						1								•
(m)	NA	0.027	0.178	0.09	NA	UN			-		-			
% Gravel	40	50	85	67.63	8.83	NO								
Bulk Density ²	40	1.56	2.42	1.97	0.16	NO	-	-	-		-	-		

TNO = Normal (no transformation required), LN = Lognormal; LR = Log ratio; SN = Hyperbolic arcsine; UN = Uniform, CO = Constant, BE = Beta

Taken from Ho, et. al., 1999 [Stochastic Parameter Development for PORFLOW Simulations of the Hanford AX Tank Farm]. Same as SSG.

² Taken from Khaleet, et. al. 2000 (Modeling Data Package for S-SX Field Investigation Report (FIR) [DRAFT]). Same as SG-1.

Taken from Ho, et. al., 1999 [Stochastic Parameter Development for PORFLOW Simulations of the Hanford AX Tank Farm]. Same as SSG

² Taken from Khaleel, et. al. 2000 (Modeling Data Package for S-SX Field Investigation Report (FIR) [DRAFT]). Same as SG-1.

Table 22. Approximation for the distribution function for soil type "PPIz" (Plio-Pleistocene-silt) based on Khaleel and Freeman (1995) soil category SS (sand mixed

PPiz	Number		Rav	v		ĺ		ormed (nor		oution)		stribution	Truncatio	
	of				Standard	[[Upper	Lower		Standard				
Parameter	samples	Low	High	Mean	Deviation	Transform†	Limit	Limit	Mean	Deviation	Α	В	Lower	Upper
-is	9	0.293	0.533	0.420	0.092	NO							0.082	0.891
□R	9	0.010	0.060	0.034	0.016	NO							0.073	0.946
s,	9	0.020	0.113	0.080	0.029	NO					6.8296	78.7949	0.020	0.870
☐ (1/cm)	9	0.001	0.019	0.006	0.005	LN	-3.988	-6.522	-5.200	0.702			0.030	0.958
n	9	1.522	2.815	2.101	0.464	NO							0.106	0.938
K _s (cm/s)	9	4.12E-07	1.36E-01	5.57E-05	4.53E-02	LN	-1.995	-14.702	-9.795	3.805			0.099	0.980
Longitudinal														
Dispersivity ¹														l
	NA	0.0279	0.0341	0.031	NA	UN	-	-	-	-	-	-		l
% Gravel	9	0	4	0.44	1.33				-					
Bulk Density ³						i								
(g/cm ³)	9	1.55	1.8	1.68	0.08	NO	-	-	-	_		-		
Particle														
Density ³														
(g/cm ³)						NO								

[†]NO = Normal (no transformation required); LN = Lognormal; LR = Log ratio; SN = Hyperbolic arcsine; UN = Uniform, CO = Constant, BE = Beta

Table 23. Approximation for the distribution function for soil type "PPIz_U" (Plio-Pleistocene-silt - 200-UP-1) based on Khaleel and Freeman (1995) soil category SS (sand

PPIz_U	Number	i trie distributio	Rav		- (ormed (nor				stribution	Truncatio	
	of				Standard		Upper	Lower		Standard				
Parameter	samples	Low	High	Mean	Deviation	Transform†	Limit	Limit	Mean	Deviation	Α	В	Lower	Upper
∃s	5	0.293	0.525	0.398	0.103	NO						_	0.152	0.890
⊒R	5	0.020	0.050	0.035	0.013	NO							0.122	0.884
s,	5	0.068	0.098	0.086	0.013	NO					37.9068	405.1820	0.097	0.825
∐ (1/cm)	5	0.001	0.019	0.005	0.007	LN	-3.988	-6.522	-5.355	0.923			0.103	0.931
n	5	1.522	2.743	2.020	0.500	NO							0.159	0.926
K _s (cm/s)	5	4.12E-07	6.74E-04	7.27E-06	3.00E-04	LN	-7.302	-14.702	-11.831	2.818			0.154	0.946
Longitudinal				-										
Dispersivity ¹														
(m)	NA	0.0279	0.0341	0.031	NA	UN	_	-	-	-	-	-		
% Gravel	5	0	0.4	0.08	0.18									
Bulk Density ³														
(g/cm ³)	5	1.55	1.8	1.71	0.10	NO	-	-	-	-	-	-		
Particle														
Density ³						[
(g/cm ³)						NO								

[†] NO = Normal (no transformation required); LN = Lognormal; LR = Log ratio; SN = Hyperbolic arcsine; UN = Uniform, CO = Constant, BE = Beta † Taken from Ho, et. al., 1999 [Stochastic Parameter Development for PORFLOW Simulations of the Hanford AX Tank Farm].

Table 24. Approximation for the distribution function for soil type "PPIz_Z" (Plio-Pleistocene-silt - 200-ZP-1) based on Khaleel and Freeman (1995) soil category SS (sand

PPIz_Z	Number		Rav		(, ,,,,,,,,,,,,,,,,,,,,,,,,,,,,,,,,,,,,		Transfe	ormed (nor		oution)		stribution	Truncation	
	of				Standard]	Upper	Lower		Standard				
Parameter	samples	Low	High	Mean	Deviation	Transform†	Limit	Limit	Mean	Deviation	Α	В	Lower	Upper
s	4	0.373	0.533	0.448	0.081	NO							0.177	0.855
□R	4	0.010	0.060	0.033	0.022	NO							0.155	0.893
s,	4	0.020	0.113	0.073	0.044	NO					2.4964	31.9252	0.114	0.821
☐ (1/cm)	4	0,005	0.010	0.007	0.002	LN	-4.605	-5.279	-5.007	0.295			0.179	0.913
n	4	1.702	2.815	2.203	0.465	NO							0.141	0.906
K _s (cm/s)	4	6.70E-05	1.36E-01	7.11E-04	6.79E-02	LN	-1.995	-9.611	-7.249	3.532			0.252	0.932
Longitudinal					_									
Dispersivity ¹														
(m)	NA	0.0279	0.0341	0.031	NA	UN	-	-		-	-	-		
% Gravel	4	0	4	1	2									
Bulk Density ³		_				1								
(g/cm ³)	3	1.49	1.66	1.58	0.09	NO	-		-	_	-	_		
Particle														
Density ³														1
(g/cm ³)						NO								

TNO = Normal (no transformation required); LN = Lognormal; LR = Log ratio; SN = Hyperbolic arcsine; UN = Uniform, CO = Constant, BE = Beta Taken from Ho, et. al., 1999 [Stochastic Parameter Development for PORFLOW Simulations of the Hanford AX Tank Farm].

¹ Taken from Ho, et. al., 1999 [Stochastic Parameter Development for PORFLOW Simulations of the Hanford AX Tank Farm].

² Taken from Khaleel, et. al. 2000 (Modeling Data Package for S-SX Field Investigation Report (FIR) [DRAFT]). ³ Taken from Freeman's e-mail to George Last, dated 12/27/01 (finetex1a.doc and HStex1.doc).

² Taken from Khaleel, et. al. 2000 (Modeling Data Package for S-SX Field Investigation Report (FIR) [DRAFT]).

³ Taken from Freeman's e-mail to George Last, dated 12/27/01 (finetex1a.doc and HStex1.doc).

² Taken from Khaleel, et. al. 2000 (Modeling Data Package for S-SX Field Investigation Report (FIR) [DRAFT]).

³ Taken from Freeman's e-mail to George Last, dated 12/27/01 (finetex1a doc and HStex1.doc).

Table 25. Approximation for the distribution function for self-func	e "PPIc" (Plio-Pleistocene-carbonate) based on Khaleel and Freeman (1995) soil category SS (sand mixed
rapie 25. Approximation for the distribution function for soft typi	e PPIC (Pilo-Pielstocene-carbonate) based on Knaleel and Freeman (1995) soil category 55 (sand mixed

PPIc	Number	,	Rav	v				ormed (nor				stribution	Truncatio	
	of				Standard		Upper	Lower		Standard				
Parameter	samples	Low	High	Mean	Deviation	Transform†	Limit	Limit	Mean	Deviation	Α	B	Lower	Upper
- s	16	0.193	0.631	0.306	0.111	NO							0.155	0.998
R	16	0.019	0.241	0.072	0.057	NO							0.175	0.999
S,	16	0.097	0.445	0.214	0.096	NO					3.6651	13.4934	0.113	0.992
_ (1/cm)	16	0.003	0.073	0.011	0.017	LN	-2.620	-5.843	-4 .525	0.847			0.060	0.988
n	16	1.262	2.537	1.727	0.332	NO							0.081	0.993
K _s (cm/s)	16	2.60E-07	6.80E-02	5.00E-04	1.73E-02	LN	-2.688	-15.163	- 7.600	3.280			0.011	0.933
Longitudinal					_				-					
Dispersivity ¹														
(m)	NA	0.0279	0.0341	0.031	NA	UN	-	-	-	-	-	_		
% Gravel	15	0	59	16.73	19.21	NO _								
Bulk Density ³														
(g/cm ³)	16	1.48	2.13	1.71	0.18	NO	-	-	-	_	-	-		
Particle														
Density ³														
(g/cm ³)						NO								

TNO = Normal (no transformation required); LN = Lognormal; LR = Log ratio, SN = Hyperbolic arcsine; UN = Uniform, CO = Constant, BE = Beta

Taken from Ho, et. al., 1999 [Stochastic Parameter Development for PORFLOW Simulations of the Hanford AX Tank Farm].

Table 26. Approximation for the distribution function for soil type "PPIc_Z" (Plio-Pleistocene-carbonate - 200-ZP-1) based on Khaleel and Freeman (1995) soil category SS

PPIc_Z	Number		Ra					ormed (nor					Truncatio	
	of				Standard		Upper	Lower		Standard				
Parameter	samples	Low	High	Mean	Deviation	Transform†	Limit	Limit	Mean	Deviation	Α	В	Lower	Upper
-]s	15	0.193	0.631	0.312	0.112	NO				•]		_	0.146	0.998
R	15	0.019	0.241	0.075	0.057	NO							0.164	0.998
s,	15	0.097	0.445	0.220	0.096	NO					3.8823	13.7626	0.100	0.990
☐ (1/cm)	15	0.003	0.073	0.011	0.018	LN	-2.620	-5.843	-4.518	0.876			0.065	0.985
n	15	1.262	2.537	1.734	0.343	NO							0.084	0.990
K _s (cm/s)	15	0.00000026	0.068	0.00057392	0.01771766	LN	-2.688	-15.163	- 7. 4 63	3.348			0.011	0.923
Longitudinal														
Dispersivity ¹													1	
(m)	NA	0.0279	0.0341	0.031	NA	UN	-	-	-	-	-	-		
% Gravel	14	0.00	59.00	15.07	18.79	NO								
Bulk Density ³														
(g/cm ³)	14	1.48	1.94	1.68	0.16	NO	-	-	-	-	-	-		
Particle														
Density ³						1								
(g/cm ³)						NO								

Typo = Normal (no transformation required), LN = Lognormal, LR = Log ratio; SN = Hyperbolic arcsine; UN = Uniform, CO = Constant, BE = Beta Taken from Ho, et. al., 1999 [Stochastic Parameter Development for PORFLOW Simulations of the Hanford AX Tank Farm].

Table 27. Approximation for the distribution function for soil type "Rg" (Ringold sandy gravel) based on Khaleel and Freeman (1995) soil category SG2 (sandy gravel with

Rg			Rav		, (rangola c		Transf	ormed (nor	mal distri	oution)	Beta Dis	tribution	Truncatio	on Limits
	Number													
	of				Standard		Upper	Lower		Standard				
Parameter	samples	Low	High	Mean	Deviation	Transform†	Limit	Limit	Mean	Deviation	Α	В	Lower ·	Upper
īs	18	0.056	0.433	0.178	0.139	NO					-	-	0.189	0.967
- R	18	0.000	0.780	0.063	0.180	NO					-	-	0.363	1.000
S,	18	0.000	1.952	0.230	0.437	NO					2.1112	14.3331	0.299	1.000
	18	0.003	0.059	0.008	0.014		-2.827	-5.952	-4.853	0.893	-	-	0.109	0.988
n	18	1.297	2.357	1.697	0.231	NO					-	-	0.042	0.998
K _s (cm/s)	18	6.20E-06	1.30E-01	4.13E-04	3.04E-02	LN	-2.040	-11.991	-7.791	2.572	-	-	0.051	0.987
Longitudinal				_										
Dispersivity ¹														
(m)	NA	0.027	0.178	0.09	NA	UN	-	-	-	-	-	-		
% Gravel	18	0	82	46.08	30.71	NO			,					,
Bulk Density ²	18	1.63	2.17	1.90	0.15	NO	-	-	-	-	-	-		

TNO = Normal (no transformation required); LN = Lognormal; LR = Log ratio; SN = Hyperbolic arcsine; UN = Uniform, CO = Constant, BE = Beta

Taken from Ho, et. al., 1999 [Stochastic Parameter Development for PORFLOW Simulations of the Hanford AX Tank Farm]. Same as SSG.

² Taken from Khaleel, et. al. 2000 (Modeling Data Package for S-SX Field Investigation Report (FIR) [DRAFT]). ³ Taken from Freeman's e-mail to George Last, dated 12/27/01 (finetex1a.doc and HStex1.doc).

² Taken from Khaleel, et. al. 2000 (Modeling Data Package for S-SX Field Investigation Report (FIR) [DRAFT]).

³ Taken from Freeman's e-mail to George Last, dated 12/27/01 (finetex1a.doc and HStex1.doc).

² Taken from Khaleel, et. al. 2000 (Modeling Data Package for S-SX Field Investigation Report (FIR) [DRAFT]). Same as SG-1.

Table 28. Approximation for the distribution function for soil type "Rg. 2W" (Ringold sandy gravel - 200 West Area) based on Khaleel and Freeman (1995) soil category SG2

Rg_2W			Raw					ormed (nor	mat distrib	oution)	Beta Dis	tribution	Truncation	n Limits
	Number					!				_				
	of				Standard		Upper	Lower		Standard			ļ	
Parameter	samples	Low	High	Mean	Deviation	Transform†	Limit	Limit	Mean	Deviation	Α	<u>B</u>	Lower	Upper
s	- 8	0.08	0.43	0.30	0.13	NO						-	0.051	0.852
R	8	0.00	0.78	0.13	0.27	NO					-	-	0.318	0.993
s,	8	0.00	1.95	0.33	0.66	BE					1.7377	15.2226	0	0.079
(1/cm)	8	0.00	0.06	0.01	0.02		-2.827	-5.547	-4.329	0.879		-	0.083	0.956
n	8	1.30	2.36	1.75	0.30	NO					-	-	0.063	0.978
K _s (cm/s)	8	7.80E-06	8.70E-03	1.06E-04	3.02E-03	LN_	-4 .7 44	-11.761	-9.155	2.564	-		0.155	0.957
Longitudinal					_				_					
Dispersivity ¹													1	i
(m)	NA	0.027	0.178	0.09	NA	UN		-		-	-			
% Gravel	8	0	70	22.175	28.788	NO _								
Bulk Density ²	8	1.630	2.118	1.838	0.167	NO		-			-			

Taken from Khaleel, et. al. 2000 (Modeling Data Package for S-SX Field Investigation Report (FIR) [DRAFT]). Same as SG-1.

Table 29. Approximation for the distribution function for soil type "Rg_U" (Ringold sandy gravel - 200-UP-1) based on Khaleel and Freeman (1995) soil category SG2 (sandy

Rg_U			Rav		- \·g	•	Transfe	ormed (nor	mal distrib	oution)	Beta Dis	tribution	Truncatio	n Limits
	Number													
	of				Standard		Upper	Lower		Standard				
Parameter	samples	Low	High	Mean	Deviation	Transform†	Limit	Limit	Mean	Deviation	A	B	Lower	Upper
s	7	0.083	0.433	0.318	0.125	NO					-	-	0.030	0.821
R	7	0.009	0.780	0.144	0.282	NO					-	-	0.316	0.988
s,	7	0.060	1.952	0.381	0.695	BE					3.2853	24.1993	0	
(1/cm)	7	0.004	0.059	0.013	0.019		-2.827	-5.547	-4.320	0.949		-	0.098	0.942
n	7	1.297	2.357	1.768	0.319	NO				- 1	-	-	0.070	0.967
K _s (cm/s)	6	8.90E-06	1.75E-03	7.83E-05	6.87E-04	LN	-6.348	-11.629	-9.455	1.961	-	-	0.134	0.943
Longitudinal														
Dispersivity ¹														
(m)	NA	0.027	0.178	0.09	NA	UN	-	-		-	-	-		
% Gravel	7	0	70.00	16.49	25.78	NO								
Bulk Density ²	7	1.63	2.12	1.82	0.17	NO								

TNO = Normal (no transformation required), LN = Lognormal, LR = Log ratio, SN = Hyperbolic arcsine; UN = Uniform, CO = Constant, BE = Beta

Taken from Ho, et. al., 1999 [Stochastic Parameter Development for PORFLOW Simulations of the Hanford AX Tank Farm]. Same as SSG.

Taken from Khaleel, et. al. 2000 (Modeling Data Package for S-SX Field Investigation Report (FIR) [DRAFT]). Same as SG-1.

Appendix C

Resolution of Discrepancies in the System Assessment Capability Vadose Zone Model for the BC Cribs and Trenches

Appendix C

Resolution of Discrepancies in the System Assessment Capability Vadose Zone Model for the BC Cribs and Trenches

W. E. Nichols

The System Assessment Capability (SAC) Initial Assessment (Bryce et al. 2002) exhibited large, early releases of technetium-99. In all cases, the releases from the vadose zone to groundwater were nearly instant, following disposal to ground by only a year or two. To date, no groundwater monitoring data show evidence of any technetium-99 plume from the area of these sites consistent with such large releases.

Because of the large predicted impact of technetium-99 from the BC cribs and trenches and inconsistency between predictions and groundwater monitoring data, resolution of the vadose zone model at these sites is required.

C.1 Approach

The SAC vadose zone modeling uses a one-dimensional approach for computational speed. It is recognized that the multidimensional aspects of the vadose zone are highly important, but multidimensional modeling of the hundreds of waste disposal sites addressed in the SAC in a stochastic framework is computationally untenable. For vadose zone sites with liquid discharges, this is compensated by applying a K_s -dependent wetted area adjustment, wherein the area of the vadose zone area represented in the one-dimensional model is scaled so that a unit gradient is attained in the layer with the lowest saturated hydraulic conductivity for the period with the highest liquid discharge rate.

However, for the BC cribs and trenches, the Ks-depended wetted area adjustment method does not yield an area larger than the site area, so the SAC model defaults to using the Waste Information Data System (WIDS) area. This is equivalent to declaring there is no lateral movement of liquid associated with the liquid discharges at these sites.

I propose that lateral spreading would still occur for the short-duration (less than one year) discharges that occurred at the BC cribs and trenches, and that two-dimensional modeling of each crib and trench for median input values can be used to quantify the extent of lateral spreading. Lateral spreading of fluid will tend to delay arrival of technetium-99 at the aquifer. If enough delay occurs, then the disposal inventory could still be consistent with the groundwater monitoring data that does not indicate a substantial technetium-99 plume in the vicinity of the BC cribs and trenches before calendar year 2000.

C.2 Multidimensional Modeling of BC Trenches

The BC trenches and their respective areas and discharge volumes are listed in Table C.1. The BC trenches are long relative to their width and were, therefore, idealized as a two-dimensional feature symmetric about the length axis of the trench. An idealized two-dimensional model was constructed that assumes the trench is infinite in length, and that lateral spreading is strictly perpendicular to the trench length axis.

The SAC one-dimensional model for each BC trench with a substantial inventory of technetium-99 (trenches below 216-B-34 in Table C.1 did not have a large disposal of technetium-99) was expanded into a two-dimensional axial-symmetric model (half the trench represented, with results scalable to represent the whole trench). The vertical resolution (580 0.15-meter grid cells) was retained, and the x-axis was resolve into 96, 0.15-meter grid cells. This yielded a model grid of 55,680 grid nodes. The liquid and analyte discharges were converted to density-type sources and assigned to the topmost nodes in the grid index range from 1 to 10 (inner 1.5 meters), representing half the source term (again, consistent with the axial-symmetric treatment).

Hanford soils are anisotropic, considered about 10 times more conductive in the horizontal dimension than in the vertical. To consider this feature, each trench was modeled twice, once with isotropic properties and once with 10:1 anisotropy in saturated hydraulic conductivity.

Table C.1. BC Trenches (data from Maxfield 1979)

WIDS Identification	Area (square meters)	Discharge Volume (liters)					
216-B-20	$152.4 \times 3.0 = 457.2$	4.68×10 ⁶					
216-B-21	$152.4 \times 3.0 = 457.2$	4.67×10 ⁶					
216-B-22	$152.4 \times 3.0 = 457.2$	4.74×10 ⁶					
216-B-23	$152.4 \times 3.0 = 457.2$	4.52×10 ⁶					
216-B-24	$152.4 \times 3.0 = 457.2$	4.7×10 ⁶					
216-B-25	$152.4 \times 3.0 = 457.2$	3.76×10 ⁶					
216-B-26	$152.4 \times 3.0 = 457.2$	5.88×10 ⁶					
216-B-27	$152.4 \times 3.0 = 457.2$	4.42×10 ⁶					
216-B-28	152.4×3.0 = 457.2	5.05×10 ⁶					
216-B-29	$152.4 \times 3.0 = 457.2$	4.84×10 ⁶					
216-B-30	$152.4 \times 3.0 = 457.2$	4.78×10 ⁶					
216-B-31	$152.4 \times 3.0 = 457.2$	4.74×10 ⁶					
216-B-32	$152.4 \times 3.0 = 457.2$	4.77×10 ⁶					
216-B-33	$152.4 \times 3.0 = 457.2$	4.74×10 ⁶					
216-B-34	$152.4 \times 3.0 = 457.2$	4.87×10 ⁶					
216-B-52	$176.8 \times 3.0 = 530.4$	8.53×10 ⁶					
216-B-53A	18.3×3.0 = 54.9	5.49×10 ⁵					
216-B-53B	45.7×3.0 = 137.2	1.51×10 ⁴					
216-B-54	61.0×3.0 = 182.9	9.99×10 ⁵					
216-B-58	61.0×3.0 = 182.9	4.13×10 ⁵					
WIDS – Waste Information Data System							

Once the release histories for the multidimensional model runs were available, the one-dimensional model was rerun with several AreaX (area scaling parameter) values. By trial-and-error, an AreaX scaling factor that would cause the one-dimensional model to produce releases similar to the two-dimensional model (with explicit treatment of lateral flow) was determined. For all BC trenches, the value AreaX = 3.0 provided the best match for isotropic conductivity and AreaX = 6.5 provided the best match for anisotropic (10:1 ratio) conductivity.

Figures C.1 through C.15 provide the modeling results for the BC trenches with substantial technetium-99 inventory (216-B-20 through 216-B-34, inclusive). Each figure depicts the release from the VADER vadose zone release model (i.e., the "input signal"), the release from the various Subsurface Transport Over Multiple Phases (STOMP) one-dimensional models (with variable AreaX factor values), and from the STOMP two-dimensional models (with isotropic and anisotropic conductivity).

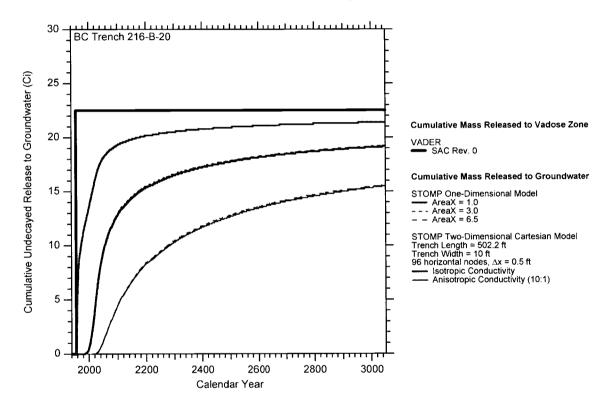


Figure C.1. Vadose Zone Cumulative Release to Groundwater Modeled for Trench 216-B-20

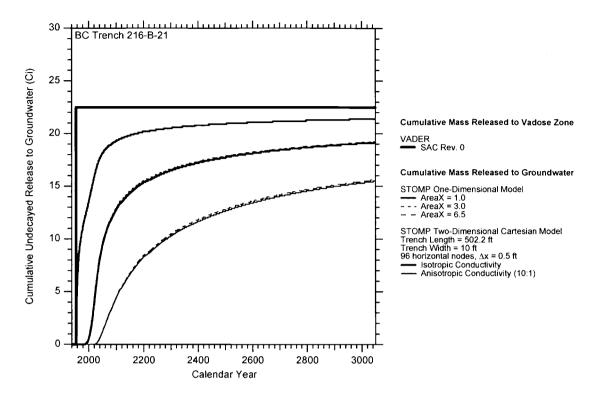


Figure C.2. Vadose Zone Cumulative Release to Groundwater Modeled for Trench 216-B-21

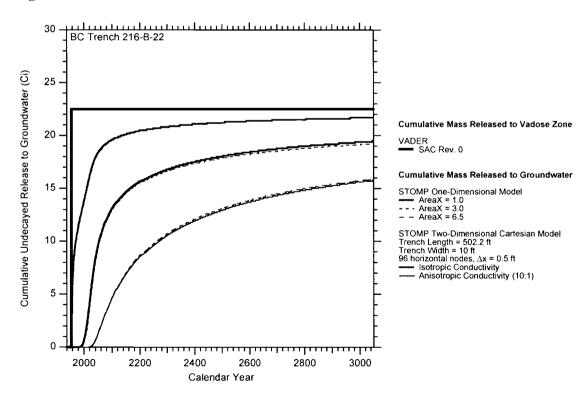


Figure C.3. Vadose Zone Cumulative Release to Groundwater Modeled for Trench 216-B-22

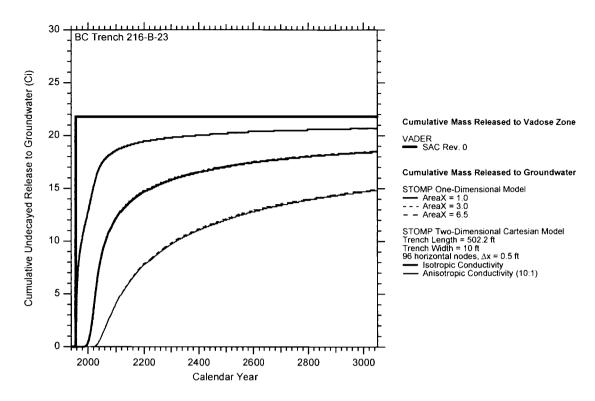


Figure C.4. Vadose Zone Cumulative Release to Groundwater Modeled for Trench 216-B-23

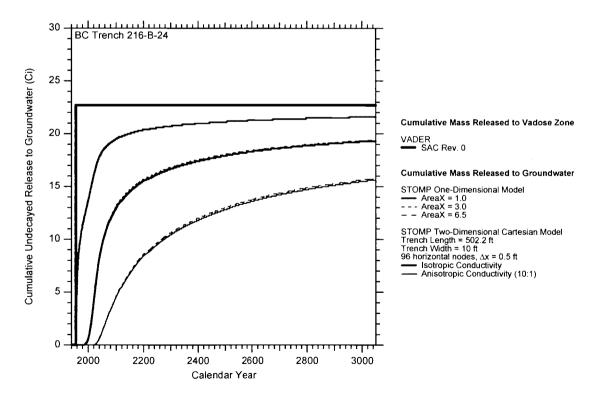


Figure C.5. Vadose Zone Cumulative Release to Groundwater Modeled for Trench 216-B-24

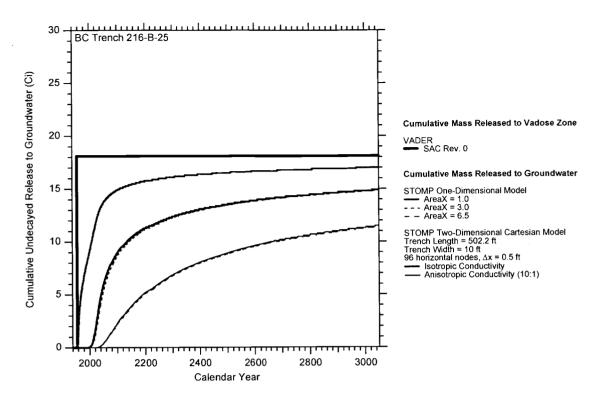


Figure C.6. Vadose Zone Cumulative Release to Groundwater Modeled for Trench 216-B-25

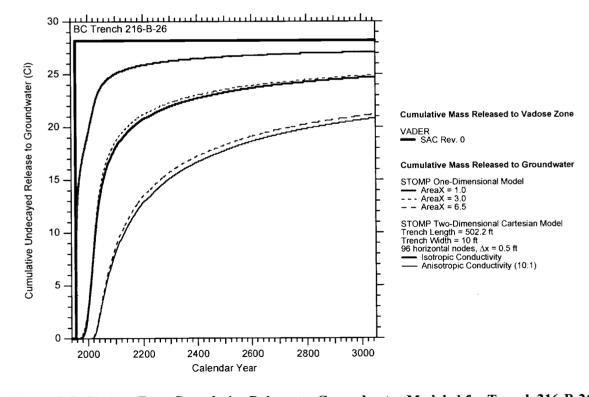


Figure C.7. Vadose Zone Cumulative Release to Groundwater Modeled for Trench 216-B-26

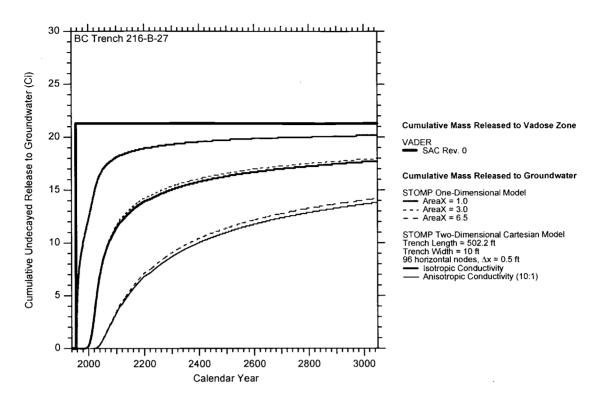


Figure C.8. Vadose Zone Cumulative Release to Groundwater Modeled for Trench 216-B-27

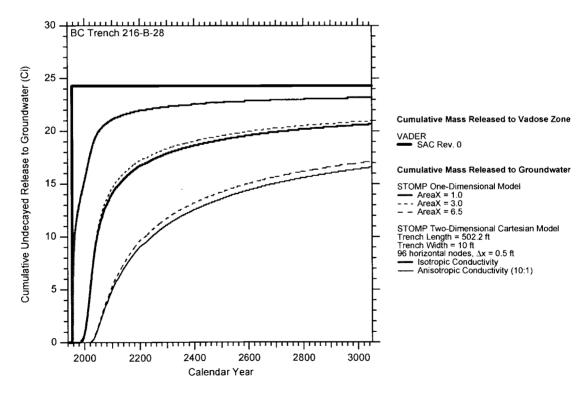


Figure C.9. Vadose Zone Cumulative Release to Groundwater Modeled for Trench 216-B-28

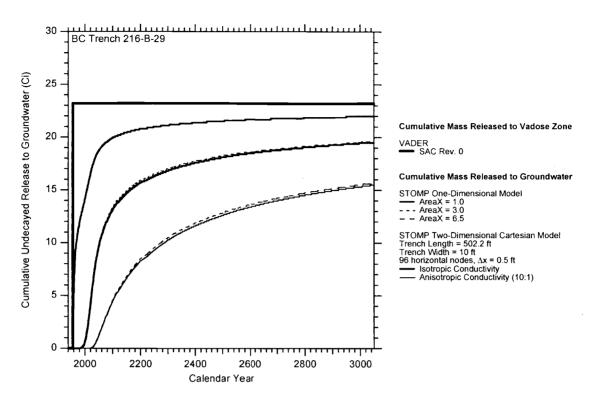


Figure C.10. Vadose Zone Cumulative Release to Groundwater Modeled for Trench 216-B-29

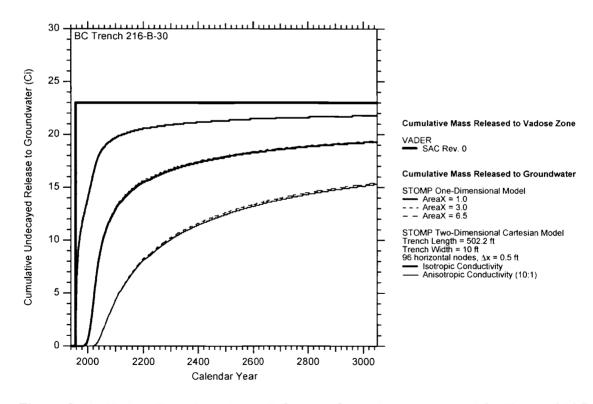


Figure C.11. Vadose Zone Cumulative Release to Groundwater Modeled for Trench 216-B-30

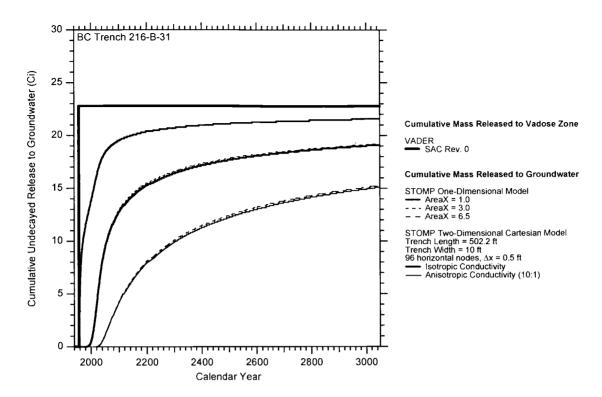


Figure C.12. Vadose Zone Cumulative Release to Groundwater Modeled for Trench 216-B-31

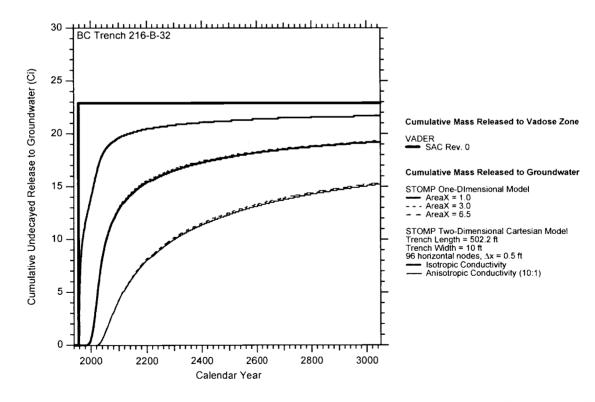


Figure C.13. Vadose Zone Cumulative Release to Groundwater Modeled for Trench 216-B-32

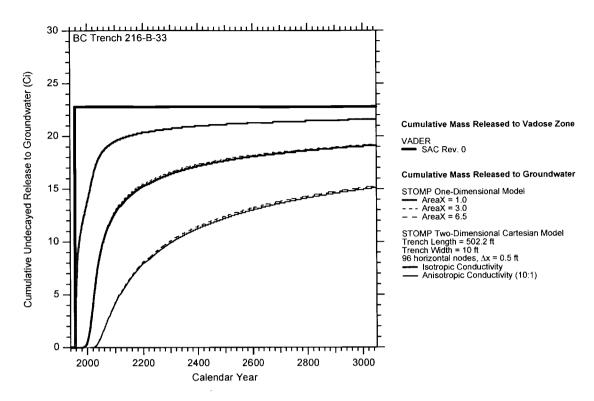


Figure C.14. Vadose Zone Cumulative Release to Groundwater Modeled for Trench 216-B-33

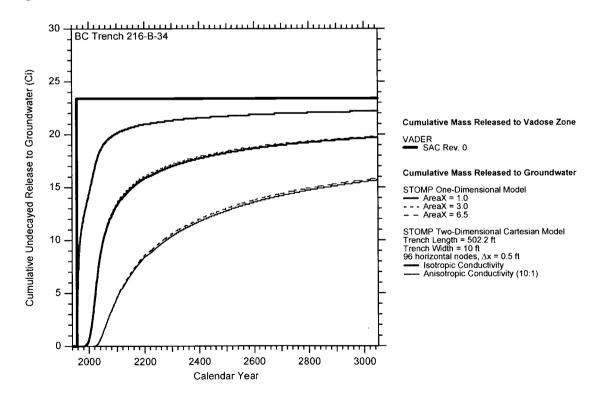


Figure C.15. Vadose Zone Cumulative Release to Groundwater Modeled for Trench 216-B-34

C.3 Multidimensional Modeling of BC Cribs

The BC cribs and their respective areas and discharge volumes are listed in Table C.2. The BC cribs are essentially square and were idealized as a two-dimensional circular feature symmetric about the diameter. An idealized two-dimensional cylindrical model was constructed that assumes lateral spreading will be strictly radial outward.

The SAC one-dimensional model for each BC crib was expanded into a two-dimensional axial-symmetric cylindrical model (a 180-degree arc, or half the crib, represented with results scalable to represent the whole crib). The vertical resolution (580, 0.15-meter-grid cells) was retained, and the x-axis was resolved several ways. Ideally, the model should be resolved to the same degree horizontally (0.15 meter) as vertical to avoid numerical dispersion, but for the high volume (relative to disposal area) the number of nodes necessary to accomplish this leads to a model too large to solve practically with available computer systems. Instead, several successively finer resolutions were simulated for the first crib (216-B-14) to demonstrate convergence in the release history with finer resolution. It is notable that lower resolution leads to greater lateral flow (due to numerical dispersion in the horizontal dimension), which in turn leads to lower release predictions. This indicates the need to use full resolution in two-dimensional models if release is not to be systematically under-predicted in SAC analyses.

Liquid and analyte discharges were converted to density-type sources and assigned to the topmost nodes in the grid index range covering the inner 13.7 meters (the radius of a circle with the same area as a typical BC crib), representing half the source term (again, consistent with the axial-symmetric treatment). Note that the area given in Table C.2 does not match the area declared in WIDS and the SAC database; often the WIDS area is larger than the true footprint.

Hanford soil is anisotropic, considered about 10 times more conductive in the horizontal dimension than in the vertical. To consider this feature, each crib was modeled twice, once with isotropic properties and once with 10:1 anisotropy in saturated hydraulic conductivity.

Once the release histories for the multidimensional model runs were available, the one-dimensional model was rerun with several AreaX (area scaling parameter) values. By trial-and-error, an AreaX scaling factor that would cause the one-dimensional model to produce releases similar to the

WIDS Identification	Area (square feet)	Discharge Volume (liters)				
216-B-14	40×40 = 1600	8.71×10 ⁶				
216-B-15	40×40 = 1600	6.32×10 ⁶				
216-B-16	40×50 = 2000	5.6×10 ⁶				
216-B-17	40×40 = 1600	3.41×10 ⁶				
216-B-18	40×40 = 1600	8.52×10 ⁶				
216-B-19	40×40 = 1600	6.4×10 ⁶				
WIDS = Waste Information Data System						

Table C.2. BC Cribs (data from Maxfield 1979)

two-dimensional model (with explicit treatment of lateral flow) was determined. For all BC cribs, the value AreaX = 1.5 provided the best match for isotropic conductivity and AreaX = 3.0 provided the best match for anisotropic (10:1 ratio) conductivity.

Figures C.16 through C.24 shows simulated vadose zone release to groundwater results for BC crib 216-B-14 for various horizontal resolutions of the two-dimensional cylindrical model for the early years 1944 to 2000 for both isotropic and anisotropic (10:1) conductivity. Note that increasing release with increasing resolution, showing the need for a highly resolved two-dimensional model to preclude substantially under predicting release. The highest model resolution simulated was 580 vertical (0.15 meter) by 192 horizontal (0.43 meter) nodes, for a total model grid of 111,360 nodes. Ideally, the horizontal should be resolved to 0.15-meter nodes also, but this would yield a model domain of more than 300,000 nodes, too large to simulate with available equipment in a reasonable time. As it was, the final resolution (111,360 nodes) could only be simulated on the analysis stations (paper.pnl.gov or plastic.pnl.gov) and not on any RANSAC compute node due to the memory demands of such a large domain. Hence, the release for the highest resolution should be seen as close, but not quite as high as the release that would be predicted for the fully resolved (0.15-meter grid) model if it were run.

Also displayed in Figure C.16 are the release results for the one-dimensional model for AreaX = 1.0 (SAC Rev. 0 default) and for AreaX = 1.5, which approximates the isotropic release history, and AreaX = 3.0, which approximates the anisotropic (10:1) release history. The one-dimensional model is shown to slightly under predict annual releases from the crib in early years (up to about 1980) and slightly over predict annual releases thereafter.

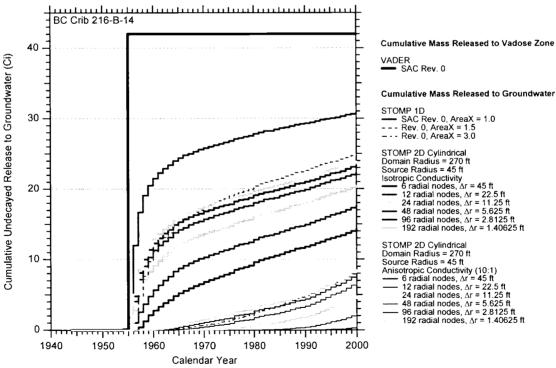


Figure C.16. Vadose Zone Cumulative Release to Groundwater Modeled for Crib 216-B-14 (1944 to 2000)

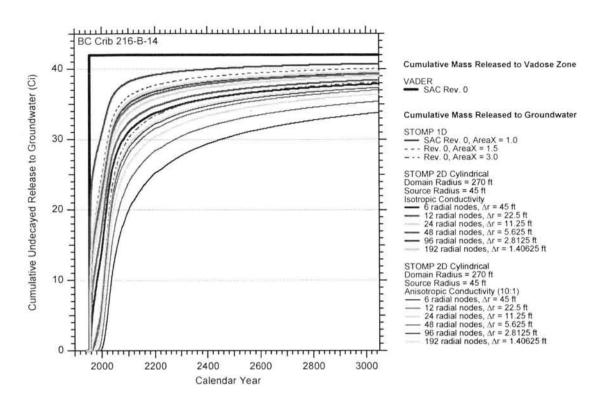


Figure C.17. Vadose Zone Cumulative Release to Groundwater Modeled for Crib 216-B-14

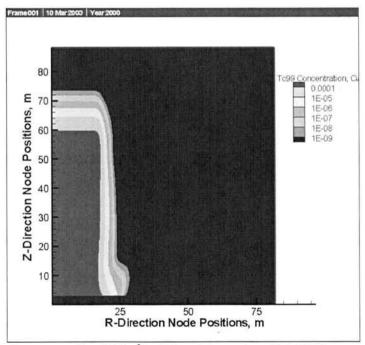


Figure C.18. Tc-99 Concentration (Ci/m³) of Two-Dimensional Axial-Symmetric (192 radial nodes) Isotropic Model of Crib 216-B-14 (center of crib is the left-hand side and the water table is the bottom of the domain)

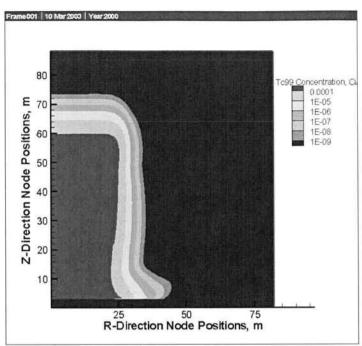


Figure C.19. Tc-99 Concentration (Ci/m³) of Two-Dimensional Axial-Symmetric (192 radial nodes) Anisotropic (10:1 conductivity ratio) Model of Crib 216-B-14 (center of crib is the left-hand side and the water table is the bottom of the domain).

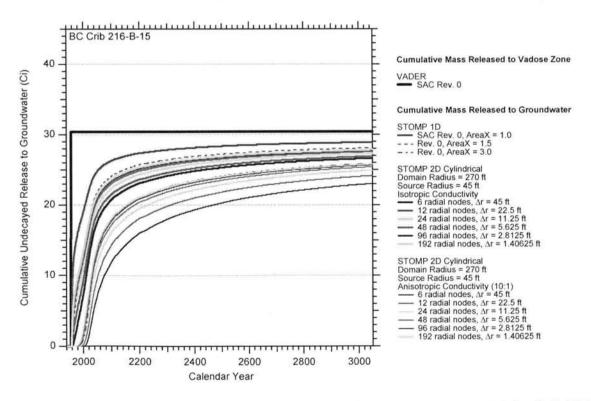


Figure C.20. Vadose Zone Cumulative Release to Groundwater Modeled for Crib 216-B-15

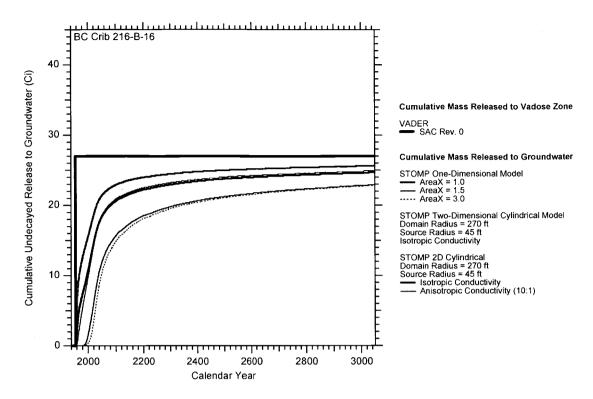


Figure C.21. Vadose Zone Cumulative Release to Groundwater Modeled for Crib 216-B-16

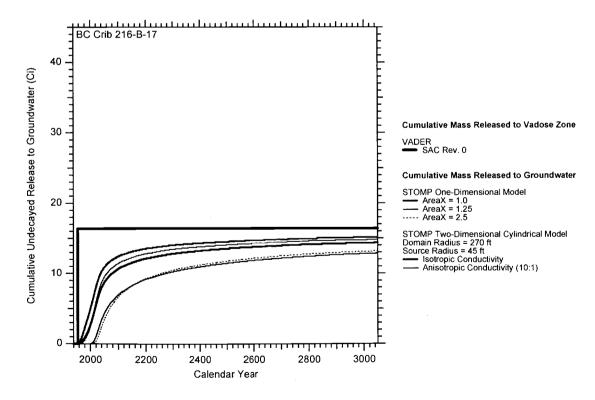


Figure C.22. Vadose Zone Cumulative Release to Groundwater Modeled for Crib 216-B-17

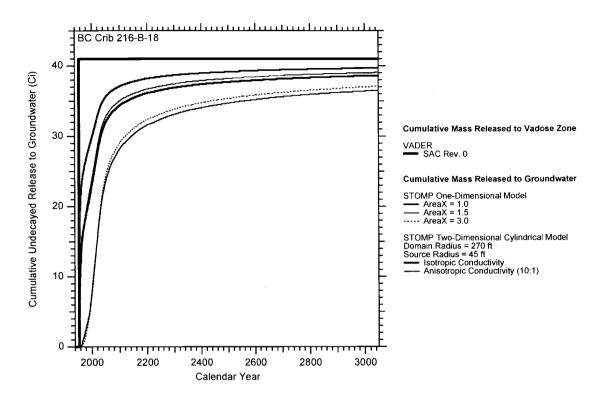


Figure C.23. Vadose Zone Cumulative Release to Groundwater Modeled for Crib 216-B-18

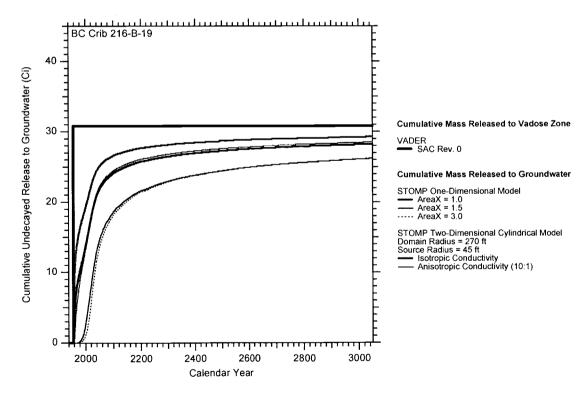


Figure C.24. Vadose Zone Cumulative Release to Groundwater Modeled for Crib 216-B-19

C.4 Computer Simulation Time

An important implication of two-dimensional simulation in the SAC context is the simulation time required to solve for vadose zone transport of analytes. As a stochastic simulator, SAC will invoke a STOMP model of a vadose zone site for a number of cases equal to the number of realizations times the number of analytes. Ideally, locations with liquid discharges (such as the BC cribs and trenches) would be modeled as two-dimensional features. However, if the computer time required to perform the number of two-dimensional cases required is too great, a problem of feasibility arises.

The times required to solve the various one- and two-dimensional simulations of the crib 216-B-14 provides a basis for consideration. Table C.3 provides the timing results. Note all time are for simulations on a Pentium 4 processor, except the highest resolution grid which had to be run on a SAC analysis node due to the high RAM requirements of this resolution grid. The highest resolution two-dimensional model, with 111,360 nodes, was too large to run on any RANSAC compute node as it required more RAM than any of the compute nodes are equipped with. The high memory demand of this size model has important implications for inclusion in SAC of a two-dimensional model of the BC cribs. Moreover, this model still wasn't sufficiently resolved (that would require a model with more than 300,000 nodes).

C.5 Summary

Based on the simulation times in Table C.3 and the simulation results shown earlier, several points can be made with respect to SAC Rev. 1 implementation:

1. If a two-dimensional capability is desired, the SPLIB solver is substantially faster for grid domains over 20,000 nodes and should be made standard for STOMP in SAC.

Table C.3. Computer Simulation Time for Various One- and Two-Dimensional STOMP Models of 216-B-14 Crib (Pentium 4, 2.2-GHz processor running under Linux)

Number of Nodes in Direction			Solution Time(s)		Time(s)
			Total Number of	Banded Matrix	
r	θ	Z	Nodes	Solver	SPLIB Solver
1	1	580	580	137	129
6	1	580	3,480	960	955
12	1	580	6,960	2,081	2,055
24	1	580	13,920	4,910	4,501
48	1	580	27,840	21,835	9,522
96	1	580	55,680		20,588
192	1	580	111,360		55,748 ^(a)

⁽a) Simulated on Pentium III, 1.3-GHz processor instead because RAM was insufficient on any RANSAC compute node for this large of grid domain.

- 2. If a two-dimensional model were to be used directly in SAC, the time required to solve the vadose zone segment of SAC would increase starkly. For crib 216-B-14, more than 15 hours were required at a grid resolution that was nearly sufficient. In a production run with 25 realizations and 10 analytes, this would imply 3,750 hours of computer time for just one crib, or 22,500 hours for the six BC cribs. Spread over 132 compute nodes (assuming these were equipped with enough RAM to carry the problem), it would take 170 hours, or about one week, just to solve for the six BC cribs. Worse, these time estimates were based on runs on 2.2-GHz processors; 128 of the 132 compute nodes on RANSAC are 1.0-GHz processors (about three times slower). And this only for the BC cribs; there are many other liquid-discharge sites that make good candidates for two-dimensional simulation in SAC. It is clear that direct two-dimensional treatment of liquid discharge waste sites remains impractical, requiring at least RAM upgrades to the entire SAC cluster and unacceptably long simulation times to solve.
- 3. However, the results also demonstrate that the one-dimensional model can be made to approximate the direct two-dimensional model by selecting an appropriate value of the vadose zone wetted area based on detailed two-dimensional modeling.

It is recommended that for the BC cribs and trenches the one-dimensional model continue to be used in SAC Rev. 1, but with vadose zone wetted area scaling factors derived from the simulations performed in this report.

C.6 Projected Impact on Initial Assessment

To demonstrate the change from following these calibration factors, the total technetium-99 release from all BC cribs and trenches was simulated both using the SAC Rev. 0 approach (effectively AreaX = 1.0) and with the vadose zone wetted area scaling parameters derived in this study. The results are shown in Figure C.25. Note the difference predicted by year 2000; 449 curies released to the aquifer in the initial assessment model (one-dimensional model, AreaX = 1.0) compared to only 18.2 curies released in the one-dimensional model with scaling factors drawn from the detailed two-dimensional models. Based on the more detailed modeling, the absence of a detected technetium plume in groundwater monitoring data for this area, the much lower release is considered much more realistic.

C.7 References

Bryce RW, CT Kincaid, PW Eslinger, and LF Morasch (eds.). 2002. *An Initial Assessment of Hanford Impact Performed with the System Assessment Capability*. PNNL-14027, Pacific Northwest National Laboratory, Richland, Washington.

Maxfield HL. 1979. *Handbook – 200 Areas Waste Sites*. RHO-CD-673, Volumes I and II, Rockwell Hanford Company, Richland, Washington.

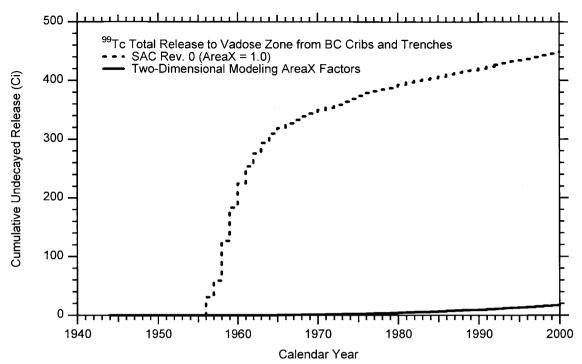


Figure C.25. Total Annual Release from all BC Cribs and Trenches Simulated in SAC Rev. 0
Initial Assessment and with Vadose Zone Wetted Area Scaling Parameters
Conditioned to Direct Two-Dimensional Simulations

Appendix D

Surface Barrier Degradation

Appendix D

Surface Barrier Degradation

G. W. Gee and A. L. Ward

Surface barriers, consisting of vegetated soil and assorted sublayers, will be constructed and placed over as many as 200 waste sites at Hanford. These surface barriers, if effective, will isolate the general public from buried waste and limit surface erosion and minimize water and biotic intrusion into the waste. Over time, it is assumed that numerous forces, including wind, water, fire, drought, and seismic activity will act to degrade the barrier surface. This appendix describes key potential failure mechanisms and outlines several scenarios that could be used to simulate barrier degradation in long term assessments. The most probable failure mechanism is wind erosion resulting in sand dune formation, which can change surface texture and vegetation and result in increased recharge rates. In terms of recharge control, a surface barrier at Hanford may change from a very low recharge rate (<0.1 millimeter per year) to something more representative of a stabilized sand dune at the Hanford Site (e.g., 4 millimeters per year or greater).

D.1 Introduction

In the mid 1980s the U.S. Department of Energy initiated a Barrier Development Program at the Hanford Site (see Attachment 1). The purpose of the program was to develop a long-term barrier, capable of isolating waste for more than 1,000 years. The barrier development program included 12 elements designed to address all aspects of barrier design and construction:

- biointrusion
- water intrusion
- wind and water erosion
- physical stability
- material quality and quantity
- monitoring

- modeling
- prototype design and construction
- natural analogs
- climate change
- regulatory issues
- technical exchange

Field tests were initiated to test selected aspects of the long-term barrier and culminated in the design and construction of a prototype surface barrier (PSB), placed over the B-57 crib in the 200 BP-1 Operable Unit, adjacent to the BY Tank Farm in the 200 East Area at the Hanford Site. Over 130 reports and papers have been published to date, documenting various aspects of the PSB, construction, and performance (see Attachment 1). Figure D.1 shows the general features of PSB designed for long-term (1,000 year) protection.

Testing of PSB has successfully demonstrated that above-grade vegetated covers at Hanford act as a sponge, storing incident precipitation during wet (winter) periods and subsequently losing water by evapotranspiration (ET) during dry (summer) periods, thus minimizing water intrusion into underlying

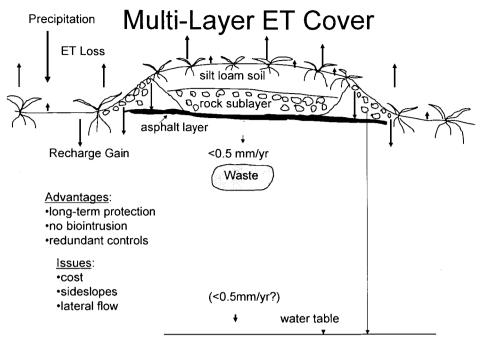


Figure D.1. Hanford Prototype Surface Barrier (PSB) Designed for Long-Term (1,000 year)
Protection of Hanford Waste Sites

waste. In contrast, the side slopes, built to engineering specifications (DOE 1994), are designed to stabilize the barrier against wind and water erosion. Because they are coarse and mostly barren they allow significant water to infiltrate into subsurface sediments surrounding the waste (Ward and Gee 1997; Gee et al. 2002; Wittreich et al. 2003). The results from the PSB studies indicate that the complete barrier system, soil cover and side slopes, must be understood to evaluate total barrier performance. In the final design of long-term barriers there may be tradeoffs between erosion control and water intrusion protection, as illustrated by the side slope drainage measurements which have shown that coarse side slopes, used for erosion protection, can drain up to 20% or more of the annual precipitation (Wittreich et al. 2003).

D.2 Alternative Designs

In addition to PSB (Figure D.1), other barrier designs have been proposed for Hanford (DOE 1997). Only PSB has been tested in full-scale prototype. However, some alternative covers have been tested in small lysimeters (Fayer et al. 1999). These include the so-called modified RCRA C cover. The modified RCRA C cover incorporates the low permeability (asphalt layer) layer of PSB but does not use the biointrusion layer; thus, the total thickness is less than PSB and construction costs are correspondingly reduced. Monofill ET covers have also been proposed for use at Hanford. Figure D.2 shows the general features of a monofill ET cover, which consists simply of a soil layer placed above the waste and vegetated with native plants. Side slope issues that exist for all above-grade surface barriers will affect both the modified RCRA C and the monofill ET cover. An alternative cover that has not been considered yet but has great potential for Hanford is what can be called the Shallow Liner ET Cover (Figure D.3).

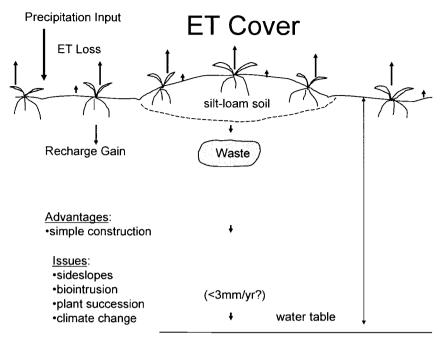


Figure D.2. Simple Evapotranspiration (ET) Cover, with Silt Loam Soil (for optimal water storage) and Native Vegetation (shrub steppe) to Enhance Surface Water Loss

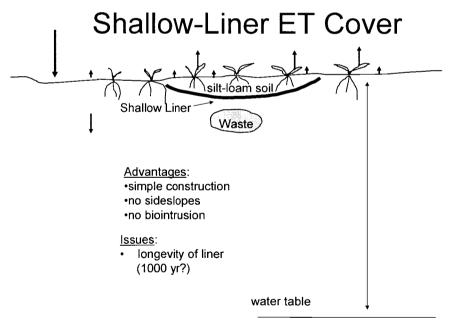


Figure D.3. Shallow Liner Evapotranspiration (ET) Cover. Includes a low permeability (Geomembrane) below a silt loam surface to provide redundant drainage control, minimize biointrusion and eliminate side slopes.

This design eliminates side slopes and biointrusion and because these are two mechanisms that can aid to the degradation of surface covers, such design features should be seriously considered for placement at Hanford waste sites.

No systematic study of all surface barrier degradation mechanisms has been made to date. For example, the impact of side slopes on net water infiltration into the waste has not been addressed in current designs of above grade surface barriers, nor previously factored into discussions of barrier degradation. The interaction of side slope recharge, erosion control, depositional processes and impacts from fire, disease, etc. have not been systematically incorporated into a final design. In the following sections we attempt to describe the most reasonable and expected degradation (or failure) mechanisms for surface barriers at Hanford, including effect of wind erosion, biointrusion protection, and the impact of side slopes on degradation on final barrier performance. We offer some alternative designs for improved side slope performance, and provide several timelines for expected barrier degradation including estimates of overall net infiltration or recharge associated with final barrier performance as a consequence of a specific design.

D.3 Barrier Degradation Assumptions

In recent numerical assessments, (such as the initial assessment performed with the System Assessment Capability (SAC) (Bryce et al. 2002) it was assumed that there were two kinds of barriers: 1) a long-term (1,000 year) barrier used primarily for tank farms and transuranic waste sites and 2) a 500-year barrier used for solid waste landfills and other low-level waste sites at Hanford. There have been no specific degradation mechanisms specified but for the initial assessment performed with SAC, the following assumptions were made about performance and recharge rates.

D.3.1 The 1,000-Year Barrier

This barrier was assumed to perform optimally (0.1 millimeter per year) for 1,000 years. After 1,000 years, the barrier was assumed to degrade (by a combination of unspecified failure mechanisms) to a pre-operations recharge level specified by the soil type that existed prior to the waste-site construction. The degradation was assumed to take place in 5 equal steps of 200 years over the next 1,000 years. For example, if the pre-operations recharge level was 2 millimeters per year, the following scenario was assumed:

- Year 0 to 1000 recharge = 0.1 millimeter per year
- Year 1001 to 1200 recharge = 0.4 millimeter per year
- Year 1201 to 1400 recharge = 0.8 millimeter per year
- Year 1401 to 1600 recharge = 1.2 millimeters per year
- Year 1601 to 1800 recharge = 1.6 millimeters per year
- Year 1801 to 2000 recharge = 2.0 millimeters per year

D.3.2 The 500-Year Barrier

This barrier was assumed to perform optimally (0.1 millimeter per year) for 500 years. After 500 years, the barrier was assumed to degrade (by a combination of unspecified failure mechanisms) to a pre-operations recharge level specified by the soil type that existed prior to the waste-site construction. The degradation was assumed to take place in 5 equal steps of 100 years over the next 500 years. For example, if the pre-operations recharge level was 2 millimeters per year, the following scenario was assumed:

- Year 0 to 500 recharge = 0.1 millimeter per year
- Year 501 to 600 recharge = 0.4 millimeter per year
- Year 601 to 700 recharge = 0.8 millimeter per year
- Year 701 to 800 recharge = 1.2 millimeters per year
- Year 801 to 900 recharge = 1.6 millimeters per year
- Year 901 to 1000 recharge = 2.0 millimeters per year

These degradation assumptions were made purely to simplify the modeling and do not represent any actual degradation responses. They are considered conservative assumptions, in that degradation processes are generally slow, though some catastrophic events such as floods, drought, and related climate change events can cause rapid alteration of the landscape. In fact, extreme dynamics are responsible for much of the geologic setting for Hanford (Baker et al. 1991; Bjornstad and Teel 1993; Gaylord and Stetler 1994; Peterson et al. 1993). Prediction of the exact timing of degradation is virtually impossible, so the stepwise degradation assumptions are as reasonable as any other alternatives.

Other recent assessments (such as the ILAW performance assessment [reference]) have assumed that the barrier disappears at the end of its design life.

D.4 Potential Degradation Mechanisms

This section describes degradation mechanisms that could affect surface barriers placed over Hanford waste sites.

D.4.1 Wind Deposition

The most likely mechanism for long-term degradation of a barrier at Hanford is wind induced sand-dune formation (sand deposition). Studies by Gaylord et al. (1993); Gaylord and Stetler (1994) demonstrate that most of the surficial soil at Hanford is eolian (wind blown) in nature, with about half of the Hanford Site exposed to or covered by stabilized or active dunes. Active and stabilized dunes have their highest densities in areas to the south and east of the 200 Areas, while some stabilized dunes are located in the 200 East Area. All soil in the 200 Areas is covered with a mantle of windblown sand material (Gaylord and Stetler 1994). For long-term considerations, all surface covers are assumed to be affected in some way by wind action. When vegetated, the soil surface is generally stabilized against wind erosion. However, there are local changes to microrelief because of wind action that can affect water storage and other surface properties. Coppice dunes are found extensively at the Hanford Site.

These miniature dunes consist of fine sands deposited around shrubs, creating small mounds (hummocks) elevated 0.5 meter or more above surroundings. The intermound (or swale) is a depression that is often sparsely vegetated and has different water-storage capacity than that found on the hummock. At one coppice dune site near the Yakima Barricade, west of the 200 Areas at Hanford, Link et al. (1994) found that water storage was strongly associated with vegetation patterns and that actual water storage was inversely correlated with vegetation, suggesting the greater the plant density the lower the available water in the soil profile, consistent with our ET cover concepts. An irrigation treatment demonstrated that all of the rainfall and irrigation water was consumed (transpired) by plants at this coppice dune site. Soil texture was coarser in the top 0.5 meter of the hummock than in the swale but vegetation density was greatest on the hummock. It is entirely possible that as coarser soils accumulate, that water storage capacities will actually decrease, with corresponding decreases in vegetation density and conversion from deep-rooted vegetation to shallow rooted vegetation. Coppice dunes are complex systems and illustrate the dynamic nature of the soil surface in the Hanford environment. It is most likely that changes similar to coppice dune features will develop on even the most stable cover under the present Hanford climatic regime. Initially, this change may not directly impact barrier drainage rates, but features like coppice dunes are a precursor to larger accumulation of sands over time and the subsequent change from shrub vegetation to sparse grasses as observed on a significant portion of the Hanford Site (Gaylord and Stetler 1994). Based on these observations, it is likely that engineered surface barriers will change from wellcontoured surfaces to surfaces with significant microrelief (hummocks and swales) and finally to more extensive stabilized dunes in the next 1,000 years or more.

A possible scenario for wind action on the surface barrier is as follows:

- 1. Year 1 (barrier placement) to year 500. Barrier performance as specified (<0.1 millimeter per year)
- 2. Year 501 to year 1000. Development of stabilized dunes linearly degrades to 4 millimeters per year of average recharge. This rate is based on recharge estimates of stabilized dunes obtained from chloride mass balance data of Murphy et al. (1996).
- 3. Year 1001 and beyond. Surface barrier is assumed to behave like a stabilized sand dune. (Recharge assumed to be 4 millimeters per year). It should be noted that the chloride mass balance method apparently predicts recharge reliably in the very low (<1 millimeter per year) range but there is less certainty when the recharge is above a few mm/yr (Prych 1995; Tyler et al. 1999), so a sand-dune recharge rate of 4 millimeters per year may not be conservative and likely will have to be updated in the future, as more reliable results are obtained.

D.4.2 Water Erosion

Studies conducted at PSB have demonstrated that little if any runoff or surface erosion has occurred over the 9 years of monitoring of the surface barrier (Gee et al. 2002; Wittreich et al. 2003). The low grade on slopes for the soil cover plus the well-established vegetation has minimized any water erosion on PSB. There is no evidence that water erosion would cause any significant barrier degradation at the Hanford site. Runoff occurs primarily in winter or early spring when soils are frozen and when snowmelt occurs rapidly due to warm (e.g., Chinook) winds (Skaggs and Walters 1981; Gee and Hillel 1988). For soil on gentle slopes with well established vegetation, runoff is accompanied by little or no sediment loss.

The lack of evidence for water erosion allows us to assume that there will be no changes in recharge rate due to any plausible water erosion scenario.

D.4.3 Biotic Intrusion

There is ample evidence that biotic (plant and animal) intrusion has occurred at waste sites at Hanford in the past (Dabrowski 1973; O'Farrell and Gilbert 1975, Landeen and Mitchell 1982; Marshall 1987). Deep-rooted tumbleweed (Salsoa kali) has a tap root that can penetrate to depths of 5 meters or more in the sandy soil and backfill sediment at Hanford. Dabrowski (1973) describes waste sites near the Columbia River in the 100 Areas where tumbleweeds intruded in to wastes containing cesium-137 and strontium-90. Uptake of strontium-90 caused the plants to become radioactive. The radioactive tumbleweeds created problems, because as they aged, some were blown off the waste site, thus becoming an undesirable biotic vector. Ants and burrowing insects, small (pocket mice and gophers) and large mammals (badgers) also have been observed to intrude into waste and bring contaminants to the surface where they have been scattered to locations some distance from the waste sites (O'Farrell and Gilbert 1975; Cline et al. 1980; Landeen and Mitchell 1982, Kennedy et al. 1985). A waste site, called the BC cribs, located to the south of the 200 East Area, has documented widespread surface contamination, attributed to biotic intrusion. In the 1950s, a badger hole was found at one of the BC cribs, which contained near-surface contamination (strontium-90 and cesium-137). The badger likely foraged for mice in contaminated soil. Jackrabbits then used the burrow and became contaminated (O'Farrell and Gilbert 1975). Coyotes and raptors subsequently ate the jackrabbits and spread the contamination over a wide area (more than several hundred hectares). Similar situations have been observed at the Idaho National Laboratory, near Arco, Idaho (Arthur and Markum 1983; Arthur et al. 1987).

While such intrusion is possible, particularly at waste sites with surface spills or with otherwise nearsurface contamination, a properly designed surface cover will limit biotic intrusion. Features to prevent biotic intrusion were incorporated into the design of the Hanford surface barrier. These features included a sublayer of coarse rock designed to discourage digging (see Cline and Rogers 1982) and an asphalt layer that is impervious to water, small mammals and burrowing insects (Myers and Duranceau 1993; Wing and Gee 1994). An asphalt layer is placed below the rock layer, providing a redundancy that limits not only biotic intrusion (including both plant root and animal intrusion into underlying wastes) but prevents water intrusion as well. For ET cover systems with no rock or asphalt sublayers, the possibility of biointrusion remains. However, in the final barrier design for all waste sites at Hanford, we assume that some kind of biotic intrusion protection will exist and that borrowing animals will be confined to the near surface (top meter of soil) and their presence does not create pathways for water intrusion. This assumption is supported by the work of Landeen (1994) who demonstrated that pocket mice burrows acted much like vent tubes, allowing for advective drying of the near surface soils thus reducing the actual water content in the profile during the summer months and subsequently increasing the actual storage capacity of the soil. Based on past biointrusion studies we conclude that biotic transport can be minimized with a properly designed surface barrier and that water intrusion will not be enhanced. The most probable scenario for biotic intrusion then is to assume that it is minimal and that water intrusion is not affected by biotic vectors, so the recharge impact is zero from biotic intrusion.

D.4.4 Fire, Plant Succession and Associated Wind Erosion

A concern about relying on ET for water removal is the dynamic nature of the vegetation. At Hanford, a key component of any reliable surface barrier will be a vegetated surface. Periodic fires can remove the vegetation in dramatic and often catastrophic fashion. Wildfires have occurred periodically at Hanford. Two of them, one in 1984 and one in 2000, each burned over 64,749 hectares leaving large portions of the landscape temporarily barren (Link et al. 1990; Gee et al. 1992a). The 2000 fire occurred in late June, when understory vegetation (primarily cheatgrass) had senesced (died) and was tinder dry. The fire, started by an auto accident on Highway 24, quickly spread to the Hanford Site, jumping Highways 24 and 240 and burning most of Rattlesnake Mountain and part of Benton City, in addition to spreading onto and around the 200 Areas. The removal of almost all vegetation from the western perimeter of the 200 West Area on to the top of Rattlesnake Mountain left the land surface in that area vulnerable to wind erosion, which did occur. The surface soil in this area has a fine sand texture, which is highly susceptible to wind erosion. It was enough of a problem that tank farm operations were periodically curtailed because of blowing dust. Subsequently, a windbreak, consisting of a double row of 1,500 trees (Australian willow), was placed along the western boarder of the 200 West Area to protect buildings, vehicles, and personnel from sand blasting and dust inhalation. Irrigation of the windbreak was initiated in the summer of 2001 and is continuing because trees do not survive in the Hanford environment without supplemental irrigation (Gee et al. 2002).

In addition to the tree placement and irrigation, other measures, including straw mulching were implemented to lessen the impact of bare surface exposures or wind erosion. By the spring of 2003, the surface has stabilized by natural revegetation, so that little erosion, if any, has occurred for the past two years. This is consistent with the observations made by Link et al. (1990), who demonstrated that after the 1984 fire that plants on the Fitzner/Eberhartdt Arid Land Ecology (ALE) Reserve recovered sufficiently to actively remove stored water from the soil profile in a fashion similar to pre-fire conditions. The effectiveness of the plant water uptake was such that after two years there were no marked differences between unburned and burned sites. The data of Link et al. (1990) clearly demonstrate that for silt loam soil, the effect of fire is temporary and recovery is rapid. For most, if not all of the Hanford Site, it would be expected that the no significant impact should occur, particularly when the soil is fine-textured with significantly large storage capacities. Wind erosion occurs from silt loam soil, only if it is very dry and highly disturbed. Vegetation tends to anchor the finer (silt loams) soil so that is it far less susceptible to wind erosion than coarse soil (e.g., fine sands). Based on these observations, we conclude that fire may have a temporary impact on surface barriers, but with fine soil (silt loam) dominating the surfaces, that recovery of vegetation is rapid and the impacts from fire can be considered negligible.

D.4.5 Drought and Plant Succession

Another concern with surface barriers is the potential for extended drought followed by elevated precipitation (wet climate) conditions. In such a scenario, the excess (or elevated) precipitation would either be incident on the soil surface and runoff or be infiltrated into the soil. For coarse soils the lack of vegetation would allow drainage while for fine soil drainage would be contained in the soil for subsequent use by plants (ET). Drought in the current shrub-steppe environment often leads to fire, so much of the

discussion on fire and plant succession hold for this case of drought. There are no data to show performance of a cover under an extreme drought or extended period (multiple years) of dryness. Clearly vegetation would be affected. While much of the shrub-steppe has been altered by fire, the most dramatic thing is the potential conversion of the shrub-steppe vegetation, where deep-rooted shrubs dominate the vegetation type, to cool-season, shallow-rooted grasses (e.g., bromus tectorum or cheatgrass), thus, reducing the water storage capacity of the soil by virtue of the change in both rooting depth and plant phenology (life cycle), such that less water can be lost from the soil by transpiration over time. The famous ecologist, Leopold (1966), described the process of converting the western U.S. native shrubsteppe vegetation to cheatgrass prairie through a succession of fires. Invasion of cheatgrass perpetuates itself. After senescence, cheatgrass stalks and heads acts like dry tinder. When a fire starts (via lightning strike or man) the fuel is the dead cheatgrass, which burns rapidly, destroying the shrubs. Regeneration of the shrubs requires a seed source and the seeds in turn must compete with cheatgrass for a limited water supply in fall and winter. The cheatgrass acts much like winter wheat, germinating in the fall, going dormant in winter, then sprouting in full vigor in early spring. It generally out-competes its rivals for water so that many shrub seedlings do not survive, and the cheatgrass becomes the dominant plant species in a fire-swept steppe country. The process repeats itself until the cheatgrass dominates the entire landscape. It is entirely possible that over time much of the Hanford Site landscape could become cheatgrass dominated. The impact on coarse soil sites would be dramatic since water storage will change and more drainage and recharge will result. Increased recharge has been observed at Hanford where the coarse soil shrub-steppe landscape has been converted from shrub-steppe to grassland (Prych 1995; Fayer and Walter 1995). A fire-affected site near the 300 Area, with a fine sand over coarse (Burbank loamy sand) soil, transitioned from shrub-steppe to grassland (bluegrass and cheatgrass). The estimated recharge rate was 25 millimeters per year, as obtained from neutron-probe monitoring (Fayer and Walter 1995) while at this same site (Prych 1995) used chlorine-36 analysis to estimate a recharge rate of about 5 millimeters per year. This compares to shrub-steppe recharge rate estimates that are generally much less than 1 millimeter per year (Prych 1995; Murphy et al. 1996).

In contrast, where soil is fine textured (e.g., silt loams), there appears to be little impact on the recharge with this vegetation change, since the soil water storage is sufficient to contain the water, hold it near the surface long enough that both soil evaporation and plant transpiration act to remove it. Studies at the Field Lysimeter Test Facility near the Hanford Meteorological Station have demonstrated that 1-meter-thick silt loam soil, void of any vegetation, is entirely capable of losing all of the annual precipitation via evaporation. Data collected for over a period of 12 years (Fayer et al. 1999) indicated that there has been no drainage from bare, silt loam soil data, suggesting that fire and subsequent vegetation changes, will have little or no effect on the drainage from a silt-loam surface-barrier. Based on these observations we assume that fire will not adversely impact the barrier performance but may impact the surroundings by increasing the recharge in surrounding areas where there are coarse soils dominated by cheatgrass or similar shallow-rooted plants.

D.4.6 Other Mechanisms

Other mechanisms for barrier degradation include subsidence, human intrusion and climate change. These mechanisms were considered in the Hanford barrier development program.

D.4.6.1 Subsidence

Subsidence or surface collapse is associated with consolidation of waste (e.g., collapse of waste containers, general settlement of surficial materials after backfilling operations or response to seismic events). While subsidence can affect the integrity of a capillary barrier and the impermeable asphalt by differential settlement, the assumption was made that stabilization of the waste with grout injection, dynamic compaction, or other means could minimize effects of consolidation at most waste sites. The PSB has been studied for nearly 10 years and tested for consolidation and surface stability. Civil surveys indicate that the surfaces have remained stable for the first decade after construction (Wittreich et al. 2003) with little indication of settlement even on the 2:1 rock side slopes. Based on these findings, it is assumed that stable surfaces can be achieved and that subsidence will not be a major degradation mechanism for most of the Hanford waste sites. Where there are buried objects such as empty metal tanks, wooden boxes, and building with large void spaces, special consideration will have to be given to address consolidation effects on barrier performance. In principle, technologies such as dynamic compaction and grout injection can be used to minimize subsidence effects.

D.4.6.2 Inadvertent Human Intrusion

Inadvertent human intrusion is a possible scenario but warning markers identifying no-dig zones at the wastes sites have been proposed for the Hanford waste sites (Adams and Wing 1986) and if such markers were used it would lessen the chance for inadvertent intrusion. It could be envisioned that after loss of institutional control, that deliberate removal of an entire surface barrier is possible since the surface cover is always exposed and vulnerable. However, the likelihood of such a scenario of cover removal appears remote, particularly if the warning and marker systems are used.

D.4.6.3 Climate Change

Climate change, on the other hand, is entirely possible and was considered in the barrier development program. One scenario would be for Hanford to experience a wetter, cooler climate, which could increase the chance for water storage to be exceeded. Paleoclimate studies suggest that if the past were a indicator of the future that change to a wetter and cooler environment would produce at most a 30% increase in the precipitation over the long-term (Wing et al. 1995). In the design of PSB, a doubling of precipitation was assumed to be the upper limit of precipitation for 1,000-year performance (Myers and Duranceau 1994). Studies of PSB indicated that applications of 1,000-year-storm events and precipitation elevated to 3 times the annual average value caused less than 0.2 millimeter of drainage in 3 years of testing at rates of 480 millimeters per year or three times the annual average rate (Gee et al. 2002a; Wittreich et al. 2003). Based on these observations, we assume that the human intrusion and climate change scenarios will not significantly impact the recharge rates for surface barriers at Hanford.

D.5 Side Slope Impacts on Degradation

Side slopes can have a huge impact on surface barrier performance. As demonstrated by the Hanford surface barrier tests, sparsely covered gravel and rock side slopes, while effective in eliminating wind and water erosion, add drainage water to the areas surrounding the soil cover. Side slope drainage can be as much as 20% or more of the annual precipitation (Gee et al. 2002a; Wittreich et al. 2003). While

advective drying reduces the drainage rates, particularly on steep rock side slopes, they still contribute a large portion of the total recharge, particularly when the waste areas are small and the ratio of the side slope area to the total area is large. For sites with dimensions less than 100 meters on a side the side slope area can be 40% or more of the total area when the side slopes have 5:1 (horizontal:vertical) dimensions or less. The contribution of the total recharge then becomes dramatically weighed toward the recharge rate of the side slopes.

For many of the proposed waste sites in the 200 Areas at Hanford, which have deep underlying water tables, the added water from the side slopes can percolate into the subsurface and carry contaminants to groundwater. Degradation of stabilized, armored side slopes is not expected under any of the probable scenarios, except in the case of sand-dune formation. Under such a scenario, the side slope drainage would be reduced to the drainage rate of the sand dune material and attendant vegetative cover. Improvements over present side slope design might include terracing and additions of fine materials trenched into the side slopes to improve water holding capacity and provide adequate rooting media for native plants. If such schemes were employed it is possible that recharge rates could be reduced to values comparable to the soil cover but such schemes have not yet been demonstrated.

D.6 Timelines for Barrier Degradation

Timelines for drainage from 500-year and 1,000-year barriers are listed in Table D.1. The tables assume that sand dune formation is responsible for barrier degradation and increases the recharge over time. It is assumed that the dune develops sooner on the 500-year barrier but ends at the final recharge rate at the same time as the 1,000-year barrier. This assumption is tied solely to differences in climate effects that cause the sand dune formation (for the 500-year barrier scenario the sand dune forms sooner and expresses its full impact sooner than on the 1,000-year barrier). The final rate for both barriers in 2,000 years is assumed to be 4 millimeters per year, a rate observed by Murphy et al. (1996) on a stabilized sand dune at Hanford. This rate may not be conservative because it was estimated from chloride mass balance techniques, which become insensitive at rates much above a few millimeters per year (Tyler et al. 1999). Also, higher recharge rates have been observed on stabilized soil that are vegetated (Fayer and Walters 1995). Selected barrier performance is illustrated in Table D.2, where the final drainage rates for various covers are listed along with the probabilities of a number of degradation factors.

D.7 Summary and Conclusions

Wind and water erosion, biointrusion, fire, drought, subsidence, human intrusion, and climate change were considered as possible barrier degradation mechanisms. In addition, side slope water intrusion was considered in light of its potential effects on overall barrier performance. The most plausible degradation mechanism for the Hanford Site is wind erosion, causing sand dune formation. Timelines of degradation were developed which assumed that the final barrier will be covered with a dune that drains at the rate of 4 millimeters per year. It is possible that higher rates may develop on barriers covered with sand dunes but such rates have yet to be documented.

Table D.1. Drainage Rates for 500-Year and 1,000-Year Surface Barriers (assumes an initial recharge rate of 0.1 mm/yr and a final recharge rate of 4 mm/yr after 2000 years)

Time	500-Year Barrier	1,000-Year Barrier	
(yrs)	(mm/yr)	(mm/yr)	
Present	0.1	0.1	
+500	0.1	0.1	
+600	0.4	0.1	
+700	0.8	0.1	
+800	1.2	0.1	
+900	1.6	0.1	
+1000	2.0	0.1	
+1200	2.4	1.5	
+1400	2.8	2.5	
+1600	3.2	3.0	
+1800	3.6	3.5	
+2000	4.0	4.0	

Table D.2. Degradation Factor Probabilities for Selected Landfill Covers at the Hanford Site

	Multilayer		Monofill	Shallow Liner
Factors	Hanford	Modified RCRA C	ET	ET
Wind deposition	Н	Н	Н	Н
Water erosion	L	L	M	L
Biointrusion	L	L	Н	L
Human intrusion	L	M	Н	L
Subsidence	L	L	M	L
Fire	L	L	M	L
Drought	L	L	M	L
Side slope impact	Н	Н	Н	L
Climate change	M	M	Н	M
Final Recharge (mm/yr) 4		4	>4	<4
H = High.				

L = Low.

D.8 References

Adams MR and NR Wing. 1986. Protective Barrier and Warning Marker System Development Plan. RHO-RE-OL-35P, Rockwell Hanford Operations, Richland, Washington.

Arthur WJ III and OD Markham. 1983. "Small Mammal Soil Burrowing as a Radionuclide Transport Vector at a Radioactive Waste Disposal Area in Southeastern Idaho." *J. Environ. Qual.* 12:112-122.

Arthur WJ III, OD Markham, CR Groves, and BL Keller. 1987. "Radionuclide Export by Deer Mice at a Solid Radioactive Waste Disposal Area in Southeastern Idaho." *Health Physics* 52:45-53.

M = Medium.

Baker VR, BN Bjornstad, AJ Busacca, KR Fecht, EP Kiner, UL Moody, JG Rigby, DF Stradling, and AM Tallman. 1991. "Quaternary Geology of the Columbia Plateau." In R. B. Morrison (ed.) *Quaternary Nonglacial Geology: Conterminous U.S.: The Geology of North America.* v. K-2. Geological Society of America, Boulder, Colorado.

Bjornstad BN and SS Teel. 1993. *Natural Analog Study of Engineered Barriers at the Hanford Site*. PNL-8840, Pacific Northwest Laboratory, Richland, Washington.

Brunner DR and DJ Keller. 1972. *Sanitary Landfill Design and Operation*. SW-65ts, U.S. Environmental Protection Agency, Washington, D.C.

Cline JF and VA Uresk. 1979. "Revegetation of Disturbed Grounds in the Semi-Arid Climate of Southcentral Washington." *Health Physics* 36:289-294.

Cline JF, KA Gano, and LE Rogers. 1980. "Lose Rock as Biobarriers in Shallow Land Burial." *Health Physics* 39:497-504.

Dabrowski TE. 1973. *Radioactive Tumbleweed in the 100 Areas*. UNI-65, United Nuclear Industries, Inc., Richland, Washington.

Fayer MJ and TB Walters. 1995. Estimated Recharge Rates at the Hanford Site. PNL-10285, Pacific Northwest National Laboratory, Richland, Washington.

Fayer MJ, EM Murphy, JL Downs, FO Khan, CW Lindenmeier, and BN Bjornstad. 1999. *Recharge Data Package for the Immobilized Low-Activity Waste 2001 Performance Assessment.* PNNL-13033, Pacific Northwest National Laboratory, Richland, Washington.

Gee GW, MJ Fayer, ML Rockhold, and MD Campbell. 1992. "Variations in Recharge at the Hanford Site." *Northwest Sci.* 66:237-250.

Gee GW, AL Ward, BG Gilmore, SO Link, GW Dennis, and TK O'Neil. 1996. *Hanford Prototype-Barrier Status Report: FY 1996*. PNNL-11367, Pacific Northwest National Laboratory, Richland, Washington.

Gee GW, AL Ward, and CD Wittreich. 2002a. *The Hanford Site 1000-Year Cap Design Test*. PNNL 14143, Pacific Northwest National Laboratory, Richland, Washington.

Gee GW, JS Carr, JO Goreham, and CE Strickland. 2002b. *Water Monitoring Report for the 200 W Area Shelter Belt, Hanford Site, Richland, Washington*. PNNL-14074, Pacific Northwest National Laboratory, Richland, Washington.

Kennedy WE, Jr, LL Cadwell, and DH McKenzie. 1985. "Biotic Transport from a Low-Level Radioactive Waste Site." *Health Physics* 47:723-728.

Landeen DS. 1994. The Influence of Small Mammal Burrowing Activities on Water Storage at the Hanford Site. WHC-EP-0730, Westinghouse Hanford Company, Richland, Washington.

Landeen DS and RM Mitchell. 1982. *Intrusion of Radioactive Waste Burial Sites by the Great Basin Pocket Mouse (Perognathus parvus)*. RHO-SA-211, Rockwell Hanford Company, Richland, Washington.

Leopold A. 1966. A Sand County Almanac. Oxford University Press, New York, pp. 154-157.

Link SO, GW Gee, ME Thiede, and PA Beedlow. 1990. "Response of a Shrub-Steppe Ecosystem to Fire: Soil Water and Vegetational Change." *Arid Soil Research and Rehabilitation* 4:163-172.

Lutton RJ, GL Regan, and LW Jones. 1979. *Design and Construction of Covers for Solid Waste Landfills*. USEPA Report 600/2-79-165, U.S. Environmental Protection Agency, Cincinnati, Ohio.

Marshall E. 1987. "Hanford's Radioactive Tumbleweed." Science 236:1616-1620.

Murphy EM, TR Ginn, and JL Phillips. 1996. "Geochemical Estimates of Recharge in the Pasco Basin: Evaluation of the Chloride Mass Balance Technique." *Water Resource Research* 32:2853-2869.

Myers DR and DA Duranceau (eds.). 1994. Prototype Hanford Surface Barrier: Design Basis Document. BHI-00007, Bechtel Hanford, Inc., Richland, Washington.

O'Farrell TP and RO Gilbert. 1975. "Transport of Radioactive Materials by Jackrabbit on the Hanford Reservation." *Health Physics* 29:9-15.

Petersen KL, JC Chatters, and WJ Waugh. 1993. Long-Term Climate Change Assessment Study Plan for the Hanford Site Permanent Isolation Barrier Development Program. WHC-EP-0569 Rev. 1, Westinghouse Hanford Company, Richland, Washington.

Suter GW II, RJ Luxmoore, and ED Smith. 1993. "Compacted Soil Barriers at Abandoned Landfill Sites are Likely to Fail in the Long Term." *J. Environ. Qual.* 22:217-226.

Tyler SW, BR Scanlon, GW Gee, and GB Allison. 1999. "Water and Solute Transport in Arid Vadose Zones: Innovations in Measurement and Analysis." In *Vadose Zone Hydrology*, pp. 334-373, J Hopmans and MB Parlange (eds.), Oxford Press, New York.

Ward AL and GW Gee. 1997. "Performance Evaluation of a Field-Scale Surface Barrier." *J. Environ. Qual.* 26:694-705.

Wing NR and GW Gee. 1994. "Quest for the Perfect Cap." Civil Engr. 64(10):38-41.

Wing NR, KL Petersen, C Whitlock, and RL Burk. 1995. Long-Term Climate Change Effects Task for the Hanford Site Permanent Isolation Barrier Development Program: Final Report. BHI-00144, Bechtel Hanford, Inc., Richland, Washington.

Wittreich CD, JK Linville, GW Gee, and AL Ward. 2003. 200-BP-1 Prototype Hanford Barrier Annual Monitoring Report for Fiscal Year 2002. CP-14873, Rev. 0, Fluor Hanford, Inc., Richland, Washington.

Attachment 1: Surface Barrier Publications from the Hanford Site

- 1. Phillips, S. J., M. R. Adams, T. W. Gilbert, C. C. Meinhardt, R. M. Mitchell, and W. J. Waugh. 1985. *Engineered Barrier Test Facility Status Report:* 1984. RHO-WM-SR-3P, Rockwell Hanford Operations, Richland, Washington.
- 2. Phillips, S. J., T. W. Gilbert, and M. R. Adams. 1985. *Preliminary Engineering Specifications for a Test Demonstration Multilayer Protective Barrier Cover System*. RHO-WM-EV-8 P, Rockwell Hanford Operations, Richland, Washington.
- 3. Fayer, M. J., W. Conbere, P. R. Heller, and G. W. Gee. 1985. *Model Assessment of Protective Barrier Designs*. PNL-5604, Pacific Northwest Laboratory, Richland, Washington.
- 4. Myers, D. R. 1985. *Disposal Materials Study*. RHO-WP-EV-12P, Rockwell Hanford Operations, Richland, Washington.
- 5. Adams, M. R., and M. F. Kaplan. 1986. "Marker Development for Hanford Waste Site Disposal." In *Waste Management* '86, (Vol. 1), pp. 425-431, RG Post (ed.). University of Arizona, College of Engineering and Mines, Tucson, Arizona.
- 6. Phillips, S. J., and J. N. Hartley. 1986. "Protective Barrier Systems for Final Disposal of Hanford Waste Sites." In *Waste Management* '86, (Vol. 1), pp. 433-437, RG Post (ed.). University of Arizona, College of Engineering and Mines, Tucson, Arizona.
- 7. Kaplan, M. F., and M. R. Adams. 1986. "Using the Past to Protect the Future: Marking Nuclear Waste Disposal Sites." *Archeology* 39(5):51-54.
- 8. Adams, M. R., and N. R. Wing. 1986. *Protective Barrier and Warning Marker System Development Plan.* RHO-RE-OL-35P, Rockwell Hanford Operations, Richland, Washington.
- 9. Fayer, M. J. 1987. *Model Assessment of Protective Barrier Designs: Part II.* PNL-6297, Pacific Northwest Laboratory, Richland, Washington.
- 10. Last, G. V., M. A. Glennon, M. A. Young, and G. W. Gee. 1987. *Protective Barrier Materials Analysis: Fine Soil Site Characterization*. PNL-6314, Pacific Northwest Laboratory, Richland, Washington.
- 11. Gee, G. W. 1987. "Preliminary Analysis of the Performance of the Protective Barrier and Marker System." Appendix M, in *Final Environmental Impact Statement, Disposal of Hanford Defense High-Level, Transuranic and Tank Wastes*. DOE/EIS-0113, U.S. Department of Energy, Richland, Washington.
- 12. Kirkham, R. R., G. W. Gee, and J. L. Downs. 1987. Field Lysimeter Test Facility for Protective Barriers: Experimental Plan. PNL-6351, Pacific Northwest Laboratory, Richland, Washington.

- 13. Waugh, W. J., and S. O. Link. 1988. *Barrier Erosion Control Test Plan: Gravel Mulch, Vegetation, and Soil Water Interactions.* WHC-EP-0067, Westinghouse Hanford Company, Richland, Washington.
- 14. Wing, N. R., M. D. Campbell, J. L. Downs, G. W. Gee, R. R. Kirkham, and S. J. Phillips. 1988. "Protective Barrier Development: The Field Lysimeter Test Facility." In *Proceedings of the International Topical Meeting on Nuclear and Hazardous Waste Management Spectrum* '88, pp. 196-198. American Nuclear Society, Inc., La Grange Park, Illinois, WHC-SA-0203-FP, Westinghouse Hanford Company, Richland, Washington.
- 15. Phillips, S. J., M. S. Ruben, and R. R. Kirkham. 1988. "Engineered Surface Barriers for Waste Disposal Sites: Lysimeter Facility Design and Construction." In *DOE Model Conference Proceedings*, pp. 1229-1238. CONF-881054, October 3-7, Martin Marietta, Oak Ridge, Tennessee.
- 16. Ligotke, M. W. 1988. Soil Erosion Rates from Mixed Soil and Gravel Surfaces in a Wind Tunnel: A Preliminary Report. PNL-6677, Pacific Northwest Laboratory, Richland, Washington.
- 17. Waugh, W. J., and M. G. Foley. 1988. Protective Barrier Climate-Change Impacts: Technical Workshop Findings and Recommendations. PNL-6615, Pacific Northwest Laboratory, Richland, Washington.
- 18. Ligotke, M. W. 1989. Surface Stability Test Plan for Protective Barriers. PNL-6722, Pacific Northwest Laboratory, Richland, Washington.
- 19. Gee, G. W., R. R. Kirkham, J. L. Downs, and M. D. Campbell. 1989. *The Field Lysimeter Test Facility (FLTF) at the Hanford Site: Installation and Initial Tests*. PNL-6810, Pacific Northwest Laboratory, Richland, Washington.
- 20. Gee, G. W., M. D. Campbell, H. D. Freeman, and J. F. Cline. 1989. Assessment of Cover Systems at the Grand Junction, Colorado, Uranium Mill Tailings Pile: 1987 Field Measurements. PNL-6762, Pacific Northwest Laboratory, Richland, Washington.
- 21. Petersen, K. L. 1989. The Long-Term Climate Change Assessment Task of the Hanford Site, Washington Protective Barrier Development Program. WHC-SA-0537-FP, Westinghouse Hanford Company, Richland, Washington.
- 22. Cadwell, L. L., L. E. Eberhardt, and M. A. Simmons. 1989. *Animal Intrusion Studies for Protective Barriers: Status Report for FY 1988.* PNL-6869, Pacific Northwest Laboratory, Richland, Washington.
- 23. Freeman, H. D., G. W. Gee, and J. F. Relyea. 1989. *Field Study Plan for Alternate Barriers*. PNL-6840, Pacific Northwest Laboratory, Richland, Washington.
- 24. Freeman, H. D., and G. W. Gee. 1989. *Hanford Protective Barriers Program Asphalt Barrier Studies FY 1988*. PNL-6874, Pacific Northwest Laboratory, Richland, Washington.

- 25. Waugh, W. J. 1989. Gravel Admix, Vegetation and Soil Water Interactions in Protective Barriers Experimental Design, Construction and Initial Conditions. PNL-6616, Pacific Northwest Laboratory, Richland, Washington.
- 26. Freeman, H. D., and G. W. Gee. 1989. *Hanford Protective Barriers Program: Status of Asphalt Barrier Study FY 1989.* PNL-7513, Pacific Northwest Laboratory, Richland, Washington.
- 27. Link, S. O., and W. J. Waugh. 1989. *Evapotranspiration Studies for Protective Barriers:* Experimental Plans. PNL-6899, Pacific Northwest Laboratory, Richland, Washington.
- 28. Petersen, K. L. 1990. "The Long-Term Climate Change Assessment Task of the Protective Barrier Development Program for Low-Level Waste Site Remediation at the Hanford Site, Washington." In *High Level Radioactive Waste Management*. Vol 2, pp. 1235-1239. Proceeding of an International Topical Meeting. American Nuclear Society, La Grange Park, Illinois. WHC-SA-0808-FP, Westinghouse Hanford Company, Richland, Washington.
- 29. Fayer, M. J. 1990. *Test Plan for Hydrologic Modeling of Protective Barriers*. PNL-7152, Pacific Northwest Laboratory, Richland, Washington.
- 30. Wing, N. R., and G. W. Gee (eds.). 1990. *Hanford Site Protective Barrier Development Program:* Fiscal Year 1989 Highlights. WHC-EP-0318, Westinghouse Hanford Company, Richland, Washington.
- 31. Campbell, M. D., G. W. Gee, M. J. Kanyid, and M. L. Rockhold. 1990. *Field Lysimeter Test Facility: Second Year (FY 1989) Test Results*. PNL-7209, Pacific Northwest Laboratory, Richland, Washington.
- 32. Landeen, D. S., L. L. Cadwell, L. E. Eberhardt, R. E. Fitzner, and M. A. Simmons. 1990. *Animal Intrusion Field Test Plan.* WHC-EP-0253, Westinghouse Hanford Company, Richland, Washington.
- 33. Link, S. O., M. E. Thiede, R. D. Evans, J. L. Downs, and W. J. Waugh. 1990. *Evapotranspiration Studies for Protective Barriers: FY 1988 Status Report*. PNL-6985, Pacific Northwest Laboratory, Richland, Washington.
- 34. Relyea, J. F., M. R. Sackschewsky, and W. J. Waugh. 1989. *Small-Tube Lysimeter Facility Status Report for Fiscal Year 1989*. WHC-EP-0297, Westinghouse Hanford Company, Richland, Washington.
- 35. Walters, W. H., K. A. Hoover, and L. L. Cadwell. 1990. *Project Test Plan for Runoff and Erosion on Fine-Soil Barrier Surfaces and Rock-Covered Side Slopes*. PNL-6791, Pacific Northwest Laboratory, Richland, Washington.
- 36. Hoover, K. A., L. L. Cadwell, and W. H. Walters. 1990. *Hanford Protective Barriers Program: Water Erosion Studies FY 1989*. PNL-7214, Pacific Northwest Laboratory, Richland, Washington.

- 37. Landeen, D. S. 1990. *Animal Intrusion Status Report for Fiscal Year 1989*. WHC-EP-0299, Westinghouse Hanford Company, Richland, Washington.
- 38. Ligotke, M. W., and D. C. Klopfer. 1990. *Soil Erosion Rates from Mixed Soil and Gravel Surfaces in a Wind Tunnel*. PNL-7435, Pacific Northwest Laboratory, Richland, Washington.
- 39. Waugh, W. J., M. E. Thiede, C. J. Kemp, L. L. Cadwell, and S. O. Link. 1990. Field Study of Gravel Admix, Vegetation, and Soil Water Interactions: Protective Barrier Program Status Report FY 1989. PNL-7440, Pacific Northwest Laboratory, Richland, Washington.
- 40. Hunter, C. R., A. J. Busacca, and W. J. Waugh. 1990. A Feasibility Study of Modeling Pedogenic Carbonates in Soils and Sediments at the U.S. Department of Energy's Hanford Site. PNL-7413, Pacific Northwest Laboratory, Richland, Washington.
- 41. Wing, N. R., and G. W. Gee. 1990. "Protective Barrier Development: Overview." In *Proceedings of the Twenty-Eighth Hanford Symposium on Health and the Environment, Environmental Monitoring, Restoration, and Assessment: What Have We Learned?*, pp. 147-151, RH Gray (ed.), Pacific Northwest Laboratory, Richland, Washington. WHC-SA-0619 FP, Westinghouse Hanford Company, Richland, Washington.
- 42. Wing, N. R., and G. W. Gee. 1990. "Protective Barrier Development: Overview." In *Proceedings of the International Topical Meeting on Nuclear and Hazardous Waste Management Spectrum* '90, pp. 335-337. American Nuclear Society, Inc., La Grange Park, Illinois. WHC-EP-0380, Westinghouse Hanford Company, Richland, Washington.
- 43. Glantz, C. S., M. N. Schwartz, K. W. Burk, R. B. Kaspar, M. W. Ligotke, and D. J. Perrault. 1990. Climatological Summary of Wind and Temperature Data for the Hanford Meteorology Monitoring Network. PNL-7471, Pacific Northwest Laboratory, Richland, Washington.
- 44. Campbell, M. D., and G. W. Gee. 1990. Field Lysimeter Test Facility: Protective Barrier Test Results (FY 1990, The Third Year). PNL-7558, Pacific Northwest Laboratory, Richland, Washington.
- 45. Sackschewsky, M. R., J. C. Chatters, S. O. Link, and C. A. Brandt. 1991. *Protective Barrier Program: Test Plan for Plant Community Dynamics*. WHC-EP-0380. Westinghouse Hanford Company, Richland, Washington.
- 46. Nichols, W. E. 1991. Comparative Simulations of a Two-Layer Landfill Barrier Using the Help Version 2.0 and UNSAT-H Version 2.0 Computer Codes. PNL-7583, Pacific Northwest Laboratory, Richland, Washington.
- 47. Landeen, D. S. 1991. *Animal Intrusion Status Report for Fiscal Year 1990.* WHC-EP-0398, Westinghouse Hanford Company, Richland, Washington.

- 48. Campbell, M. D., G. W. Gee, R. R. Kirkham, S. J. Phillips, and N. R. Wing. 1991. "Water Balance Lysimetry at a Nuclear Waste Site." in *Proceedings of the International Symposium on Lysimetry*, pp. 125-134, RG Allen (ed.), American Society of Civil Engineers, New York.
- 49. Kirkham, R. R., M. L. Rockhold, G. W. Gee, M. J. Fayer, M. D. Campbell, and L. J. Fritschen. 1991. "Lysimeters: Data acquisition and analysis." In *Proceedings of the International Symposium on Lysimetry*, pp. 362-370, RG Allen (ed.), American Society of Civil Engineers, New York.
- 50. Phillips, S. J., J. F. Relyea, C. J. Kemp, N. R. Wing, M. D. Campbell, G. W. Gee, M. J. Graham, R. R. Kirkham, and M. S. Rubin. 1991. "Development of Hanford Site Lysimeter Facilities." In *Proceedings of the International Symposium on Lysimetry*, pp. 19-27, RG Allen (ed.), American Society of Civil Engineers, New York.
- 51. Waugh, W. J., M. E. Thiede, L. L. Cadwell, G. W. Gee, H. D. Freeman, M. R. Sackschewsky, and J. F. Relyea. 1991. "Small Lysimeters for Documenting Arid Site Water Balance." In *Proceedings of the International Symposium on Lysimetry*, pp. 151-159, RG Allen (ed.), American Society of Civil Engineers, New York.
- 52. Cadwell, L. L. (ed.). 1991. *Hanford Site Protective Barrier Development Program: Fiscal Year 1990 Highlights*. PNL-7831, Pacific Northwest Laboratory, Richland, Washington.
- 53. Petersen, K. L. 1991. *Modern and Pleistocene Climatic Patterns in the West*. WHC-EP-0523, Westinghouse Hanford Company, Richland, Washington.
- 54. Chatters, J. C., and H. A. Gard. 1991. Archaeological Mounds as Analogs of Engineered Covers for Waste Disposal Sites Literature Review and Progress Report. PNL-7718, Pacific Northwest Laboratory, Richland, Washington.
- 55. Sackschewsky, M. R., C. J. Kemp, L. L. Cadwell, M. E. Thiede, and W. J. Waugh. 1991. *Status Report for the Small-Tube Lysimeter Facility Fiscal Year 1990.* WHC-EP-0381, Westinghouse Hanford Company, Richland, Washington.
- 56. Fayer, M. J., M. L. Rockhold, and D. J. Holford. 1992. *Model Assessment of Protective Barriers:* Part III Status of FY 1990 Work. PNL-7975, Pacific Northwest Laboratory, Richland, Washington.
- 57. Petersen, K. L. 1992. A Warm and Wet Little Climate Optimum and a Cold and Dry Little Ice Age in the Southern Rocky Mountains, U.S.A. WHC-SA-1382-FP. Westinghouse Hanford Company, Richland, Washington.
- 58. Link, S. O., J. L. Downs, M. E. Thiede, D. J. Lettau, T. R. Twaddell, and R. A. Black. 1992. Evapotranspiration Studies for Protective Barriers: FY 1990 Status Report. PNL-8032, Pacific Northwest Laboratory, Richland, Washington.

- 59. Link, S. O., M. E. Thiede, J. L. Downs, D. J. Lettau, and W. J. Waugh. 1992. "Evapotranspiration Studies for Protective Barriers: FY 1989 Status Report." PNL-8033, Pacific Northwest Laboratory, Richland, Washington.
- 60. Fayer, M. J., M. L. Rockhold, and M. D. Campbell. 1992. "Hydrologic Modeling of Protective Barriers: Comparison of Field Data and Simulation Results." *Soil Sci. Soc. Am.* J., 56:690-700.
- 61. Wing, N. R. 1992. A Peer Review of the Hanford Site Permanent Isolation Surface Barrier Development Program. WHC-MR-0392. Westinghouse Hanford Company, Richland, Washington.
- 62. Gee, G. W., M. J. Fayer, M. L. Rockhold, and M. D. Campbell. 1992. "Variations in Recharge at the Hanford Site." *Northwest Sci.*, 66:237-250.
- 63. Gee, G. W., M. D. Campbell, G. S. Campbell, and J. H. Campbell. 1992. "Rapid Measurement of Low Soil Water Potentials Using a Water Activity Meter." *Soil Sci. Soc. Am. J.*, 56:1068-1070.
- 64. Ligotke, M. W. 1993. Soil Erosion Rates Caused by Wind and Saltating Sand Stresses in a Wind Tunnel. PNL-8478, Pacific Northwest Laboratory, Richland, Washington.
- 65. Fayer, M. J. 1993. *Model Assessment of Protective Barriers: Part IV, Status of FY 1992 Work.* PNL-8498, Pacific Northwest Laboratory, Richland, Washington.
- 66. Wing, N. R., and G. W. Gee. 1993. "The Development of Permanent Isolation Surface Barriers: Hanford Site, Richland, Washington, U.S.A." in *Proceedings of Geoconfine '93*, pp. 357-362. June 8-11, 1993, Montpellier, France. WHC-SA-1799-FP, Westinghouse Hanford Company, Richland, Washington.
- 67. Petersen, K. L., J. C. Chatters, and W. J. Waugh. 1993. Long-Term Climate Change Assessment Study Plan for the Hanford Site Permanent Isolation Barrier Development Program. WHC-EP-0569 Rev. 1, Westinghouse Hanford Company, Richland, Washington.
- 68. Wing, N. R. 1993. The Results of Laboratory Test to Determine the Physical Properties of Various Barrier Construction Materials. WHC-SD-ER-DP-006, Westinghouse Hanford Company, Richland, Washington.
- 69. Gee, G. W., L. L. Cadwell, H. D. Freeman, M. W. Ligotke, S. O. Link, R. A. Romine, and W. H. Walters, Jr. 1993. *Testing and Monitoring Plan for the Permanent Isolation Surface Barrier Prototype*. PNL-8391, Pacific Northwest Laboratory, Richland, Washington.
- 70. Cadwell, L. L., S. O. Link, and G. W. Gee. 1993. Hanford Site Permanent Isolation Surface Barrier Development Program: Fiscal Year 1992 and 1993 Highlights. PNL-8741, Pacific Northwest Laboratory, Richland, Washington.

- 71. Link, S. O., R. N. Kickert, M. J. Fayer, and G. W. Gee. 1993. *A Comparison of Simulation Models for Predicting Soil Water Dynamics in Bare and Vegetated Lysimeters*. PNL-8675, Pacific Northwest Laboratory, Richland, Washington.
- 72. Sackschewsky, M. R., C. J. Kemp, and L. L. Cadwell. 1993. *Status Report for the Small-Tube Lysimeter Facility Fiscal Year 1992*. WHC-EP-0597, Westinghouse Hanford Company, Richland, Washington.
- 73. Petersen, K. L., and J. C. Chatters. 1993. Long-Term Climate Change Assessment Task for the Hanford Site Permanent Isolation Barrier Development Program: Status through FY 1992. WHC-EP-0644, Westinghouse Hanford Company, Richland, Washington.
- 74. Chamness, M. 1993. An Investigation of Bergmounds as Analogs to Erosion Control Factors on Protective Barriers. PNL-8841, Pacific Northwest Laboratory, Richland, Washington.
- 75. Bjornstad, B. N., and S. S. Teel. 1993. *Natural Analog Study of Engineered Protective Barriers at the Hanford Site*. PNL-8840, Pacific Northwest Laboratory, Richland, Washington.
- 76. U.S. Department of Energy (DOE). 1993. *Treatability Test Plan for the 200-BP-1 Prototype Surface Barrier*. DOE/RL-93-27, Department of Energy, Richland, Washington.
- 77. Gee, G. W., D. Felmy, J. C. Ritter, R. R. Kirkham, S. O. Link, J. L. Downs, and M. J. Fayer. 1993. Field Lysimeter Test Facility: Status Report IV. PNL-8911, Pacific Northwest Laboratory, Richland, Washington.
- 78. Gaylord, D. R., L. D. Stetler, G. D. Smith, and R. W. Mars. 1993. *Summary of 1990 Eolian Characterization Studies, Hanford Site, Washington*. PNL-8862, Pacific Northwest Laboratory, Richland, Washington.
- 79. Wing, N. R. 1993. *Permanent Isolation Surface Barrier: Functional Performance*. WHC-EP-0650, Westinghouse Hanford Company, Richland, Washington.
- 80. Gilmore, B. G., and W. H. Walters. 1993. Water Erosion Field Tests for Hanford Protective Barriers: FY 1992 Status Report. PNL-8949, Pacific Northwest Laboratory, Richland, Washington.
- 81. Kirkham, R. R. 1993. Comparison of Surface Energy Fluxes with Satellite-Derived Surface Energy Flux Estimates from a Shrub-Steppe. PNL-9003, Pacific Northwest Laboratory, Richland, Washington.
- 82. U.S. Department of Energy (DOE) 1993. Report on Value Engineering Study of Permanent Isolation Surface Barrier and Warning Marker System Development Plan at the Hanford Site. DOE/RL/12074--8, Department of Energy, Richland, Washington.
- 83. Wing, N. R. 1994. *Permanent Isolation Surface Barrier Development Plan*. WHC-EP-0673, Westinghouse Hanford Company, Richland, Washington.

- 84. Waugh, W. J., J. C. Chatters, G. V. Last, B. N. Bjornstad, S. O. Link, and C. R. Hunter. 1994. *Barrier Analogs: Long-Term Performance Issues, Preliminary Studies, and Recommendations*. PNL-9004, Pacific Northwest Laboratory, Richland, Washington.
- 85. Link, S. O., L. L. Cadwell, C. A. Brandt, J. L. Downs, R. E. Rossi, and G. W. Gee. 1994. Biointrusion Test Plan for the Permanent Isolation Surface Barrier Prototype. PNL-9411, Pacific Northwest Laboratory, Richland, Washington.
- 86. Kirkham, R. R., and G. W. Gee. 1994. Experimental Plan and Construction Guidance for Hanford Protective Barrier Test at Hill AFB, Utah. PNL-9412, Pacific Northwest Laboratory, Richland, Washington.
- 87. Freeman, H. D., and R. A. Romine. 1994. *Hanford Permanent Isolation Barrier Program:*Asphalt Technology Test Plan. PNL-9336, Pacific Northwest Laboratory, Richland, Washington.
- 88. Link, S. O., W. J. Waugh, J. L. Downs, M. E. Thiede, J. C. Chatters, and G. W. Gee. 1994. "Effects of Coppice Dune Topography and Vegetation on Soil Water Dynamics in a Cold-Desert Ecosystem." *J. Arid Environ.* 27:265-278.
- 89. Waugh, W. J., M. E. Thiede, D. J. Bates, L. L. Cadwell, G. W. Gee, and C. J. Kemp. 1994. "Plant Cover and Water Balance in Gravel Admixtures at an Arid Waste-Burial Site." *J. Environ. Qual.* 23:676-685.
- 90. Landeen, D. S. 1994. *The Influence of Small Mammal Burrowing Activity on Water Storage at the Hanford Site*. WHC-EP-0730, Westinghouse Hanford Company, Richland, Washington.
- 91. U.S. Department of Energy. 1994. *Constructability Report for the 200-BP-1 Prototype Surface Barrier*. DOE/RL-94-76, U.S. Department of Energy, Richland Operations Office, Richland, Washington.
- 92. Myers, D. R., and D. A. Duranceau (eds.). 1994. *Prototype Hanford Surface Barrier: Design Basis Document.*" BHI-00007, Bechtel Hanford, Inc., Richland, Washington.
- 93. Wing, N. R., and G. W. Gee. 1994. "Quest for the Perfect Cap." Civil Engineering 64(10):38-41.
- 94. Gee, G. W., and N. R. Wing (eds.). 1994. *In-Situ Remediation: Scientific Basis for Current and Future Technologies, Parts 1-2.* Thirty-Third Hanford Symposium on Health and the Environment. November 7-11, 1994, Pasco, Washington. Battelle Press, Columbus, Ohio.
- 95. Wing, N. R., and G. W. Gee. 1994. "The Development of Surface Barriers at the Hanford Site." In G. W. Gee and N. R. Wing (eds.) pp. 427-440. *In-Situ Remediation: Scientific Basis for Current and Future Technologies, Parts 1-2.* Thirty-Third Hanford Symposium on Health and the Environment. November 7-11, 1994, Pasco, Washington. Battelle Press, Columbus, Ohio.

- 96. Waugh, W. J., K. L. Petersen, S. O. Link, B. N. Bjornstad, and G. W. Gee. 1994. "Natural Analogs of the Long-Term Performance of Engineered Covers." In G. W. Gee and N. R. Wing (eds.) pp. 379-410. *In-Situ Remediation: Scientific Basis for Current and Future Technologies, Parts 1-2.* Thirty-Third Hanford Symposium on Health and the Environment. November 7-11, 1994, Pasco, Washington. Battelle Press, Columbus, Ohio.
- 97. Freeman, H. D., and R. A. Romine. 1994. "Hanford Permanent Isolation Barrier Program: Asphalt Technology Development." In G. W. Gee and N. R. Wing (eds.) pp. 491-506. *In-Situ Remediation: Scientific Basis for Current and Future Technologies, Parts 1-2.* Thirty-Third Hanford Symposium on Health and the Environment. November 7-11, 1994, Pasco, Washington. Battelle Press, Columbus, Ohio.
- 98. Gilmore, B. G., and W. H. Walters. 1994. "Summary of Method Develop a Representative Equation for Soil Loss from the Hanford Permanent Isolation Barrier." In G. W. Gee and N. R. Wing (eds.) pp. 507-522. *In-Situ Remediation: Scientific Basis for Current and Future Technologies, Parts 1-2.* Thirty-Third Hanford Symposium on Health and the Environment. November 7-11, 1994, Pasco, Washington. Battelle Press, Columbus, Ohio.
- 99. Landeen, D. S. 1994. "The Influence of Small-Mammal Burrowing Activity on Water Storage at the Hanford Site." In G. W. Gee and N. R. Wing (eds.) pp. 523-544. *In-Situ Remediation: Scientific Basis for Current and Future Technologies, Parts 1-2.* Thirty-Third Hanford Symposium on Health and the Environment. November 7-11, 1994, Pasco, Washington. Battelle Press, Columbus, Ohio.
- 100. Ligotke, M. W. 1994. "Control of Eolian Soil Erosion from Waste-Site Surface Barriers." In G. W. Gee and N. R. Wing (eds.) pp. 545-560. *In-Situ Remediation: Scientific Basis for Current and Future Technologies, Parts 1-2.* Thirty-Third Hanford Symposium on Health and the Environment. November 7-11, 1994, Pasco, Washington. Battelle Press, Columbus, Ohio.
- 101. Link, S. O., W. J. Waugh, and J. L. Downs. 1994. "The Role of Plants in Isolation Barrier Systems." In G. W. Gee and N. R. Wing (eds.) pp. 561-592. *In-Situ Remediation: Scientific Basis for Current and Future Technologies, Parts 1-2.* Thirty-Third Hanford Symposium on Health and the Environment. November 7-11, 1994, Pasco, Washington. Battelle Press, Columbus, Ohio.
- 102. Myers, D. R., and N. R. Wing. 1994. "Hanford Site Protective Isolation Surface Barrier: Taking Research and Development to Engineered Application." In G. W. Gee and N. R. Wing (eds.) pp. 613-624. *In-Situ Remediation: Scientific Basis for Current and Future Technologies, Parts 1-2.* Thirty-Third Hanford Symposium on Health and the Environment. November 7-11, 1994, Pasco, Washington. Battelle Press, Columbus, Ohio.
- 103. Petersen, K. L. 1994. "The Long-Term Climate Change Task of the Hanford Permanent Isolation Barrier Development Program." In G. W. Gee and N. R. Wing (eds.) pp. 633-648. *In-Situ Remediation: Scientific Basis for Current and Future Technologies, Parts 1-2.* Thirty-Third Hanford Symposium on Health and the Environment. November 7-11, 1994, Pasco, Washington. Battelle Press, Columbus, Ohio.

- 104. Gee, G. W., H. D. Freeman, W. H. Walters, M. W. Ligotke, M. D. Campbell, A. L. Ward, S. O. Link, S. K. Smith, B. G. Gilmore, and R. A. Romine. 1994. *Hanford Prototype Surface Barrier Status Report: FY 1994*. PNL-10275, Pacific Northwest Laboratory, Richland, Washington.
- 105. Gaylord, D. R., and L. D. Stetler. 1994. "Aeolian-Climate Thresholds and Sand Dunes at the Hanford Site, South-Central Washington, U.S.A." *J. Arid Environments* 28:95-116.
- 106. Freeman, H. D., R. A. Romine, and A. H. Zacher. 1994. *Hanford Permanent Isolation Barrier Program: Asphalt Technology Data and Status Report FY 1994*. PNL-10194, Pacific Northwest Laboratory, Richland, Washington.
- 107. Wing, N. R., G. W. Gee, and J. W. Bammann. 1995. "Program Management of a Multi-Year Technology Development Effort." *PM Network* 9(3):47-50.
- 108. Sackschewsky, M. R., C. J. Kemp, S. O. Link, and W. J. Waugh. 1995. "Soil Water Balance Changes in Engineered Soil Surfaces." *J. Environ. Qual.* 24:352-359.
- 109. Rockhold, M. L., M. J. Fayer, C. T. Kincaid, and G. W. Gee. 1995. Estimation of Natural Ground Water Recharge for the Performance Assessment of a Low-Level Waste Disposal Facility at the Hanford Site. PNL-10508, Pacific Northwest Laboratory, Richland, Washington.
- 110. Link, S. O., M. E. Thiede, R. D. Evans, J. L. Downs, and G. W. Gee. 1995. "Responses of Big Sagebrush and Spiny Hopsage to Increasing Water Stress." In B. A. Roundy, E. D. McArthur, J. S. Haley, and D. K. Mann (eds.). In *Proceedings of the Wildland Shrub and Arid Land Restoration Symposium*, pp. 196-201. USDA-FS, Intermountain Research Station, Ogden, Utah.
- 111. Wing, N. R., F. M. Corpuz, K. L. Petersen, and A. M. Tallman. 1995. *Physical Stability of Long-Term Surface Barriers-Assessment of Potentially Disruptive Natural Events*. BHI-00145, Bechtel Hanford, Inc., Richland, Washington.
- 112. Wing, N. R., K. L. Petersen, C. Whitlock, R. L. Burk. 1995. Long-Term Climate Change Effects Task for the Hanford Site Permanent Isolation Barrier Development Program: Final Report. BHI-00144, Bechtel Hanford, Inc., Richland, Washington.
- 113. Duranceau, D. A. 1995. *Site Evaluation Report for Candidate Basalt Quarry Sites*. BHI-00005, Bechtel Hanford, Inc., Richland, Washington.
- 114. Fayer, M. J., and C. S. Simmons. 1995. "Modified Soil Water Retention Functions for All Matric Suctions." *Water Resour. Res.* 31:1233-1238.
- 115. Petersen, K. L., S. O. Link, and G. W. Gee. 1995. *Hanford Site Long-Term Surface Barrier Development Program: Fiscal Year 1994 Highlights*. PNL-10605, Pacific Northwest Laboratory, Richland, Washington.
- 116. Link, S. O., N. R. Wing, and G. W. Gee. 1995. "The Development of Permanent Isolation Barriers for Buried Wastes in Cold Deserts: Hanford, Washington." *J. Arid Land Studies* 4:215-224.

- 117. Link, S. O., L. L. Cadwell, K. L. Petersen, M. R. Sackshewsky, and D. S. Landeen. 1995. *The Role of Plants and Animals in Isolation Barriers at Hanford, Washington*. PNL-10788. Pacific Northwest National Laboratory, Richland, Washington.
- 118. Gee, G. W., A. L. Ward, B. G. Gilmore, M. W. Ligotke, and S. O. Link. 1995. *Hanford Prototype-Barrier Status Report: FY 1995*. PNL-10872. Pacific Northwest National Laboratory, Richland, Washington.
- 119. Gee, G. W., A. L. Ward, B. G. Gilmore, S. O. Link, G. W. Dennis, and T. K. O'Neil. 1996. Hanford Prototype-Barrier Status Report: FY 1996. PNNL-11367. Pacific Northwest National Laboratory, Richland, Washington.
- 120. U.S. Department of Energy (DOE). 1996. Focused Feasibility Study of Engineered Barriers for Waste Management Units in the 200 Areas. DOE/RL-93-33. Bechtel Hanford, Inc., Richland, Washington.
- 121. Ward, A. L., and G. W. Gee. 1997. "Performance Evaluation of a Field-Scale Surface Barrier." J. Environ. Qual. 26:694-705.
- 122. Gee, G. W., N. R. Wing, and A. L. Ward. 1997. "Development and Testing of Permanent Isolation Surface Barriers at the Hanford Site." pp. D3-D22. In *Barrier Technologies for Environmental Management*. National Academy Press, Washington, D.C.
- 123. Gee, G. W., and A. L. Ward, 1997. "Still in Quest of the Perfect Cap." pp.145-164. In T. D. Reynolds and R. C. Morris (eds.). *Landfill Capping in the Semi-Arid West,-Conference Proceedings*. Jackson Lake, Wyoming, May, 1997, Environmental Science and Research Foundation, Idaho Falls, Idaho.
- 124. Fayer, M. J., and G. W. Gee. 1997. "Hydrologic Model Tests for Landfill Covers Using Field Data." pp.53-68. <u>In</u> T. D. Reynolds and R. C. Morris (eds.). *Landfill Capping in the Semi-Arid West,-Conference Proceedings*. Jackson Lake, Wyoming, May, 1997, Environmental Science and Research Foundation, Idaho Falls, Idaho.
- 125. Gee, G. W., A. L. Ward, and M. J. Fayer. 1997. "Surface Barrier Research at the Hanford Site." *Land Contamination and Reclamation*. 5(3):233-237.
- 126. Ward, A. L., G. W. Gee, and S. O. Link. 1997. *Hanford Prototype-Barrier Status Report: FY* 1997. PNNL-11789. Pacific Northwest National Laboratory, Richland, Washington.
- 127. Gee, G. W., A. L. Ward, and R. R. Kirkham. 1997. "Long-term Performance of Surface Covers Estimated with Short-term Testing." pp. 67-81. CONF-980652. *Conference Proceedings of the Long-Term Stewardship Workshop*. U.S. Department of Energy, Grand Junction, Colorado.
- 128. U.S. Department of Energy (DOE). 1999. 200-BP-1 Prototype Barrier Treatability Test Report. DOE/RL-99-11. U.S. Department of Energy, Richland, Washington.

- 129. Ward, A. L., and G. W. Gee. 2000. "Hanford Site Surface Barrier Technology." pp. 1415-1423. In B. B. Looney and R. W. Falta (eds.). *Vadose Zone Science and Technology Solutions*. Battelle Press, Columbus, Ohio.
- 130. Gee, G. W., and A. L. Ward. 2000. Comment on paper 19209-HZ Moisture accumulating under asphalt cover at radioactive waste-burial site. *J. Haz. and Toxic and Rad. Waste Mgt.* 4(1):40-41.
- 131. Miller, C. W., and C. D. Wittreich. 2001. *Alternative Fine-Grained Soil Borrow Source Study Work Plan*. BHI-01478. Bechtel Hanford, Inc., Richland, Washington.
- 132. Galgoul, M. J., and C. Sump. 2002. *Alternative Fine-Grained Soil Borrow Source Study Final Report*. BHI-01551. Rev. 0. Bechtel Hanford, Inc. Richland, Washington.
- 133. Gee, G.W., A.L. Ward and C.D. Wittreich. 2002. *The Hanford Site 1000-Year Cap Design Test*. PNNL 14143, Pacific Northwest National Laboratory, Richland, Washington.
- 134. Wittreich, C. D., J. K. Linville, G. W. Gee, and A. L. Ward. 2003. 200-BP-1 Prototype Hanford Barrier Annual Monitoring Report for Fiscal Year 2002. CP-14873. Rev. 0. Flour Hanford, Richland, Washington.

Distribution

No. of Copies		No. of Copies			
ONSITE			8	Fluor Hanford, Inc.	
2	DOE Office of River Protection			J. V. Borghese F. M. Coony	E6-35 E6-35
	R. M. Yasek R. W. Lober	H6-60 H6-60		B. H. Ford T. W. Fogwell R. Jackson	E6-35 E6-35
9	DOE Richland Operations Office			V. J. Rohay L. C. Swanson	E6-35 E6-35
	B. L. Charboneau B. L. Foley	A6-33 A6-38		M. E. Todd-Robertson	E6-35
	J. P. Hanson R. D. Hildebrand J. G. Morse	A5-13 A6-38		Stoller R. G. McCoin	D2 (2
	K. M. Thompson S. H. Wisness	A6-38 A6-38 A3-04	51	R. G. McCain Pacific Northwest National Laborat	B2-62
	DOE Public Reading Room (2)	H2-53	<i>J</i> 1	R. L. Aaberg	K3-54
5	Bechtel Hanford Inc.			C. Arimescu M. P. Bergeron	K6-04 K9-36
	P. G. Doctor K. R. Fecht	H9-01 H9-04		B. N. Bjornstad R. W. Bryce	K6-81 E6-35
	K. A. Gano J. K. Linville S. G. Weiss	H6-60 H0-23 H0-23		A. L. Bunn K. J. Cantrell Y. J. Chien	K6-85 K6-81 K6-81
9	CH2M HILL Hanford Group, Inc.	П0-23		W. J. Deutsch R. L. Dirkes	K6-81 K6-75
	F. J. Anderson	E6-35		J. L. Downs D. W. Engle	K6-85 K5-12
	A. J. Knepp M. N. Jarayssi	H6-03 H6-03		P. W. Eslinger M. J. Fayer	K6-04 K9-33
	F. M. Mann W. J. McMahon C. W. Miller	E6-35 E6-35 H6-62		E. J. Freeman M. D. Freshley G. W. Gee	K9-36 K9-33 K9-33
	D. A. Myers C. D. Wittreich	E6-35 H6-62		T. J. Gilmore D. G. Horton	K6-81 K6-81
-	M. I. Wood	H8-44		C. T. Kincaid G. V. Last (5)	K9-33 K6-81
2	Fluor Federal Services	F/ 17		C. A. LoPresti W. J. Martin	K5-12 K6-81
	R. Khaleel R. J. Puigh	E6-17 E6-17		T. B. Miley C. J. Murray	K6-04 K6-81

No. of Copies			
B. A. Napier	K3-54	D. L. Strenge	K3-54
W. E. Nichols	K9-33	M. B. Triplett	K6-04
G. W. Patton	K6-75	P. D. Thorne (5)	K9-33
J. V. Ramsdell, Jr.	K3-54	A. L. Ward	K9-33
S. P. Reidel	K6-81	M. D. White	K9-36
M. C. Richmond	K9-33	M. D. Williams	K9-36
R. G. Riley	K6-96	S. K. Wurstner	K9-36
M. L. Rockhold	K9-36	S. B. Yabusaki	K9-36
R I Serne	P7-22	Hanford Technical Library (2)	H2-53

Geographic and Operational Site Parameters List (GOSPL) for the 2004 Composite Analysis

G. V. Last

W. E. Nichols

C. T. Kincaid

July 2004

Prepared for the U.S. Department of Energy under Contract DE-AC06-76RL01830

DISCLAIMER

This report was prepared as an account of work sponsored by an agency of the United States Government. Neither the United States Government nor any agency thereof, nor Battelle Memorial Institute, nor any of their employees, makes any warranty, express or implied, or assumes any legal liability or responsibility for the accuracy, completeness, or usefulness of any information, apparatus, product, or process disclosed, or represents that its use would not infringe privately owned rights. Reference herein to any specific commercial product, process, or service by trade name, trademark, manufacturer, or otherwise does not necessarily constitute or imply its endorsement, recommendation, or favoring by the United States Government or any agency thereof, or Battelle Memorial Institute. The views and opinions of authors expressed herein do not necessarily state or reflect those of the United States Government or any agency thereof.

PACIFIC NORTHWEST NATIONAL LABORATORY

operated by

BATTELLE

for the

UNITED STATES DEPARTMENT OF ENERGY

under Contract DE-AC06-76RL01830

Printed in the United States of America

Available to DOE and DOE contractors from the Office of Scientific and Technical Information, P.O. Box 62, Oak Ridge, TN 37831-0062; ph: (865) 576-8401

pn: (865) 576-8401 fax: (865) 576-5728 email: reports@adonis.osti.gov

Available to the public from the National Technical Information Service, U.S. Department of Commerce, 5285 Port Royal Rd., Springfield, VA 22161 ph: (800) 553-6847

fax: (703) 605-6900 email: orders@ntis.fedworld.gov online ordering: http://www.ntis.gov/ordering.htm



Geographic and Operational Site Parameters List (GOSPL) for the 2004 Composite Analysis

G. V. Last W. E. Nichols C. T. Kincaid

July 2004

Prepared for the U.S. Department of Energy under Contract DE-AC06-76RL01830

Pacific Northwest National Laboratory Richland, Washington 99352

Executive Summary

A composite analysis is required by U.S. Department of Energy (DOE) Order 435.1 to ensure public safety through the management of active and planned low-level radioactive waste disposal facilities associated with the Hanford Site. Kincaid et al. (2004) indicated that the System Assessment Capability (SAC) (Kincaid et al. 2000; Bryce et al. 2002; Eslinger 2002a, 2002b) would be used to analyze over a thousand different waste sites.

A master spreadsheet termed the Geographic and Operational Site Parameters List (GOSPL) was assembled to facilitate the generation of keyword input files containing general information on each waste site, its operational/disposal history, and its environmental settings (past, current, and future). This report briefly describes each of the key data fields, including the source(s) of data, and provides the resulting inputs to be used for the 2004 Composite Analysis.

Contents

Execu	tive Summary	iii
1.0	Introduction	1
2.0	Background	1
3.0	Geographic and Operational Site Parameter List Definitions	6
	3.1 Site-Specific Parameters 3.1.1 Site Identifiers 3.1.2 General Site Design and Operational History Information 3.1.3 Geographic Information 3.1.4 Facility Dimensions	6 6 7 8 9
	3.2 Model-Specific Instructions	10 10 10 11
	3.3 Remediation/Recharge Assumptions 3.3.1 Pre-Hanford Recharge Class 3.3.2 Operational Recharge Class 3.3.3 Interim Remedial Actions 3.3.4 Remediation	18 19 19 20 21
4.0	Conclusions and Recommendations	24
5.0	References	25
Appei	ndix – Geographic and Operational Site Parameters for Waste Sites To Be Simulated in the 2004 Composite Analysis	A .1
	Figures	
2.1	Conceptual Model of the System Assessment Capability	3
2.2	Information Flow in SAC Rev. 1 Software Design	4
3.1	Geographic Areas Used to Define Different Hydrostratigraphic Profiles	14

Tables

3.1	Default Site Areas	10
3.2	Summary of Release Model Assignments to Waste Source Types	11
3.3	Site Type Codes Used in the Hydrostratigraphic Templates	12
3.4	Geographic Area Designations Used in the Hydrostratigraphic Template Codes	15
3.5	Site-Specific Area Designations Used in the Hydrostratigraphic Template Codes	15
3.6	Waste Chemistry Groups Used in the Base Template Codes	16
3.7	General Hydrostratigraphic Templates for Each Geographic Area	16
3.8	Site-Specific Templates Established for a Few Key Facilities	18
3.9	Pre-Hanford Recharge Classes for the 2004 Composite Analysis	19
3.10	Operational Recharge Classes for the 2004 Composite Analysis	20
3.11	Example of Interim Remedial Actions Defined for the 2004 Composite Analysis	21
3.12	Post-Remediation Recharge Classes	23
3.13	Post-Remediation/Barrier Design Life	24

1.0 Introduction

A composite analysis is required by U.S. Department of Energy (DOE) Order 435.1 to ensure public safety through the management of active and planned low-level radioactive waste disposal facilities associated with the Hanford Site. The original composite analysis detailed in Kincaid et al. (1998) must be revised and submitted to DOE Headquarters (DOE-HQ) because of revisions to waste site information in the 100, 200, and 300 Areas; updated performance assessments and environmental impact statements (EIS); changes in inventory estimates for key sites and constituents; and a change in the definition of offsite receptors.

Kincaid et al. (2004) describe the technical scope of the 2004 Composite Analysis for the Hanford Site and the approach to perform this analysis. It will be a site-wide analysis, considering final remedial actions for the Columbia River corridor and the Central Plateau, and will support waste-specific and site-specific assessments throughout the Hanford Site. The 2004 Composite Analysis also will provide supporting information on a regional or site-wide basis for use in important Hanford assessments and decisions such as the Comprehensive Environmental Response, Compensation, and Liability Act (CERCLA) 5-year review in 2005, tank closure decisions, decisions on final groundwater remedies for the 200 Areas, decisions on final groundwater remedies for the 100 Areas, and the Columbia River corridor final record of decision.

Kincaid et al. (2004) identified 1,046 waste sites from the 2,730 Waste Information Data System (WIDS) sites and several existing and future storage sites for inclusion in the 2004 Composite Analysis. (a) Each of these sites will be modeled as an individual release or storage site whenever inventory and release data permit. Beginning in fiscal year (FY) 2003, the DOE Richland Operations Office (DOE-RL) initiated activities to develop the input data needed to support the 2004 Composite Analysis. This report describes the compilation of site-specific parameters for incorporation into the Geographic and Operational Site Parameters List (GOSPL) to support the 2004 Composite Analysis. This work was conducted as part of the Characterization of Systems Task of the Groundwater Remediation Project (formerly the Groundwater Protection Program) managed by Fluor Hanford, Inc., Richland, Washington.

2.0 Background

Kincaid et al. (2004) indicated that the System Assessment Capability (SAC) (Kincaid et al. 2000; Bryce et al. 2002; Eslinger 2002a, 2002b) would be used for the analysis. The SAC is a set of models and data that have been assembled since the previous 1998 Composite Analysis (Kincaid et al. 1998) was

⁽a) Originally 974 of 2,730 Waste Information Data System (WIDS) sites were identified for inclusion in the 2004 Composite Analysis. Further work identified 48 more waste sites bringing the total to 1,022. Subsequent reviews identified an additional 24 sites that have been included, many of which account for offsite transfers of waste and nuclear material. This brings the total to 1,046.

performed to estimate the collective impact of all the waste that will remain at the Hanford Site. Computer codes that have been well tested at the Hanford Site have been used when possible and new software has been written when necessary to simulate the features and processes that affect the release of contaminants into the environment, transport of contaminants through the environment, and the impact those contaminants have on living systems, cultures, and the local economy. The various SAC components have been organized to simulate the transport and fate of contaminants from their presence in Hanford waste sites, through their release into the vadose zone, to their movement in the groundwater, and into the Columbia River. Components of SAC such as the groundwater model, the ecological impact component, and the human health component were originally developed and tested for previous Hanford assessments.

The elements of the SAC computational tool include:

- Inventory Module develops an inventory of specific waste disposal and storage locations for the period 1944 to Hanford Site closure based on disposal records, process knowledge, the results of tank and field samples, and planned disposals and remedial actions. The year 2035 is used as the Hanford Site closure date for the 2004 Composite Analysis because it has been identified as the time of site closure for the majority of facilities (e.g., tanks, solid waste burial grounds, chemical separations plants). However, the commercial waste site (US Ecology) is assumed to close in 2056 and the graphite cores of the production reactors are moved to the Central Plateau in 2056. Future runs will use the closure date predicted at the time of the run. This module also identifies the material scheduled for disposal in offsite repositories, including high-level waste, transuranic waste, and spent fuel.
- Release Module simulates the annual release of contaminants to the vadose zone from the variety of waste types in the modeled waste sites. This module also simulates future remediation actions that move waste to the Environmental Restoration Disposal Facility (ERDF) and other permanent disposal locations.
- Air Transport Module simulates the transport of contaminants through the air pathway from release points to points of deposition.
- Vadose Zone Transport Module simulates fluid flow and contaminant transport in the vadose zone, which is the unsaturated sediment between the land surface and the unconfined aquifer. The module also simulates the release of volatile contaminants out of the vadose zone into the air pathway.
- Groundwater Transport Module simulates fluid flow and contaminant transport in the unconfined
 aquifer that underlies the Hanford Site using the transient inverse calibrated three-dimensional Sitewide groundwater model.
- Soil Module simulates the buildup of contaminants in the plant root-zone soil layer due to air deposition and irrigation. Solutions are available for the cases of no irrigation, irrigation with groundwater, and irrigation with river water.
- River Module simulates river flow and contaminant/sediment transport in the Hanford Reach from Vernita Bridge downstream to the city of Richland. This module simulates background concentra-

tions and background plus the Hanford Site concentrations to enable an assessment of the Hanford Site incremental impact to the Columbia River and its ecosystem.

- Riparian Zone Module uses river and groundwater information to simulate the concentration of contaminants in seep or spring water and in the wet soil near the edge of the Columbia River.
- Risk/Impact Modules performs risk/impact analysis in four topical areas: human health, ecological health, economic impact, and cultural impact with the latter two being new impact metrics for Hanford assessments. The ecological and human health risk modules will be applied in the 2004 Composite Analysis. The remaining two modules of risk/impact will be applied in a supplemental analysis to inform the public and regulators regarding issues related to the composite analysis (for example, the economic and cultural impacts of chemical hazards).

Each module was assembled so that it could be tested and evaluated independently of the other modules. The inventory, release, environmental pathways, and risk/impact modules were then linked to test the overall performance of the system.

A conceptual illustration of SAC (Figure 2.1) portrays a linear flow of information. In general, inventory feeds release mechanisms, which feed to the atmospheric, vadose zone, groundwater, and Columbia River pathways. At times, release occurs directly to the groundwater through reverse wells and to the Columbia River from the single-pass reactors. During chemical separation plant operation, release also occurred to the atmosphere. The atmosphere, groundwater, Columbia River, riparian zone and soil technical modules provide media-specific concentration estimates used in the risk and impact assessment.

System Assessment Capability Conceptual Model

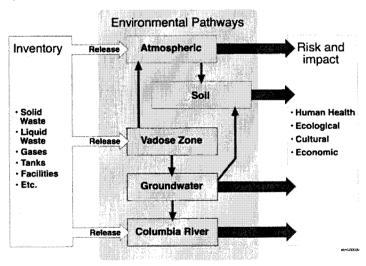


Figure 2.1. Conceptual Model of the System Assessment Capability

Background information for the development of the initial SAC is presented in *Groundwater/Vadose Zone Integration Project: Preliminary System Assessment Capability Concepts for Architecture*,

Platform and Data Management. (a) This document includes a description of alternate architectures for SAC as well as conceptual models for each technical element of the capability. Design of the initial SAC tool is summarized in Kincaid et al. (2000). Results of an initial assessment performed with the SAC are provided in Bryce et al. (2002).

A description of the software is provided in Eslinger et al. (2002a, 2002b). The system of codes includes existing computer programs, new computer programs, electronic data libraries, and data formatting processors (or data translators). The relationships among code modules that make up the SAC Systems Code are illustrated in Figure 2.2. Major modules appearing on the left side of the diagram perform inventory and transport calculations providing estimates of the concentrations of analytes in various media. Modules shown on the right perform calculations related to the impact from the contaminated media. Impacts include potential effects on humans, the ecology of the area, the economy of the region, and the proximity of contaminants to social and cultural resources.

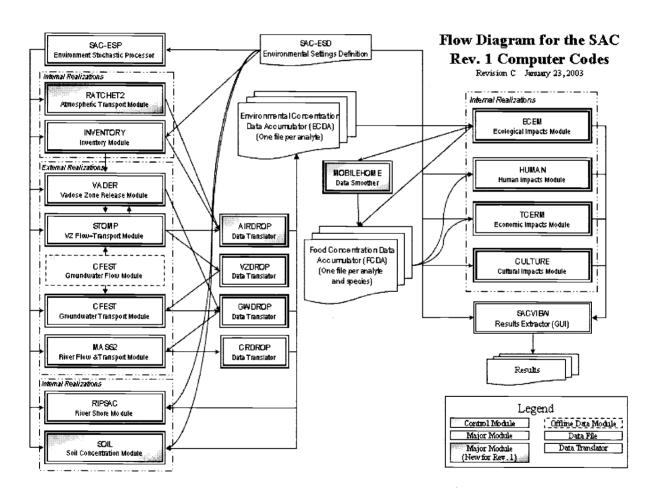


Figure 2.2. Information Flow in SAC Rev. 1 Software Design

⁽a) Groundwater/Vadose Zone Integration Project: Preliminary System Assessment Capability Concepts for Architecture, Platform and Data Management. (http://www.hanford.gov/cp/gpp/modeling/sacarchive/9-30rep.pdf)

As can be seen in Figure 2.2, the SAC Rev. 1 Systems Code consists of a number of components that can be executed separately. A number of pieces of information, such as the site identification, coordinates, release model, hydrogeologic column (template), remediation action, infiltration class, and the start time and stop time of a simulated problem, are needed for the system components. The environmental settings definition (ESD) keyword file was designed to contain this common information. Generally, if information is needed by one or more modules of the suite of codes, it is entered in the ESD keyword file. A number of the ESD keywords are generated from general information on the waste site, its operational/disposal history, and its environmental settings (past, current, and future). To facilitate the generation of these ESD keyword input files, a database termed the Geographic and Operational Site Parameters List (GOSPL) was assembled.

One of the challenges associated with performing an assessment is appropriately presenting how well the results predict what might actually occur. This is because the attributes of the site that effect transport of contaminants, the impact of contaminants on living systems, and the future conditions used in the assessment, as well as many other factors upon which the predictions depend, are not completely understood. SAC was developed to allow the performance of a probabilistic risk assessment so an indication of the effect of parameter uncertainty on results could be examined. In general, other sources of uncertainty, such as conceptual model uncertainty, will not be handled within the calculations but will be discussed in the interpretation of the results of this analysis.

For the 2004 Composite Analysis, SAC has been modified to enable the import of results from detailed assessments of individual waste sites by other Hanford Site programs/projects. Such results come from selected tank waste analyses (e.g., the Integrated Disposal Facility [IDF] Performance Assessment [Mann 2003]). Information on 1) release to vadose zone or 2) release to water table will be imported into the SAC deterministic analysis. The 2004 Composite Analysis will treat best estimate simulations by other Hanford Site programs as "median" simulations and incorporate them into an overall "median-input" deterministic simulation. For most waste sites simulated by others, the SAC modules will be adjusted to achieve comparable results.

To perform a stochastic analysis, best-estimate data (geologic profile, hydraulic properties, geochemical properties, recharge sequence, etc.) used by other Hanford Site programs to perform assessments will be interpreted as "median" values for distributions where the data range is defined by the Hanford-wide data set previously compiled for SAC. A simplified model (such as, release and one-dimensional vadose zone or release and two-dimensional vadose zone) will be calibrated to reproduce key aspects of the median simulation provided by the detailed assessment. This simplified but calibrated model will be used to generate the stochastic realizations. Where available, comparison will be made between the range of SAC stochastic responses and the range of deterministic sensitivity cases provided by the other Hanford Site program.

Significant differences may exist between the SAC representation of uncertainty and the representation of sensitivity created by other assessments. This is especially true when the site-specific assessment is using sensitivity analyses to explore alternate conceptual models of waste form release (for example, tank residuals modeled with a solubility model, diffusion model, advection-desorption model, linear release-time-model) or barrier performance (for example, alternate surface barriers and engineered containment systems surrounding a glass waste form).

3.0 Geographic and Operational Site Parameter List Definitions

Of the more than 2,730 waste sites at Hanford and several storage sites, a subset of 1,046 sites was selected for inclusion in the 2004 Composite Analysis (Kincaid et al. 2004). A number of pieces of information are needed for the assessment, such as the site location, the release model, the hydrostratigraphic column (template), and the remedial action and infiltration assumptions. If this type of information is needed by one or more module of the suite of codes used by SAC, for a particular site, then the data are assembled for entry in the ESD keyword file. Of the 1,046 sites to be included in the 2004 Composite Analysis, 24 sites are primarily just place holders used to account for offsite transfers and nuclear material that are not directly simulated in any of the SAC codes. Thus, data have been assembled to enable the simulation of each of the 1,022 remaining sites, individually, using their site-specific parameters, and environmental settings. A master spreadsheet termed the Geographic and Operational Site Parameters List (or GOSPL) was developed for the initial assessments conducted using the SAC to define the site-specific location and facility design parameters as well as the key model assumptions for each assessment. GOSPL has continued to evolve as the site information and assessment basis has changed. It can generally be subdivided into three main sections: Site-Specific Parameters, Model-Specific Instructions, and Remediation/Infiltration Assumptions. Brief descriptions of each key data field, including the source(s) of data are provided below. Note that other subordinate data fields that are not directly used by the current SAC modules are not described here. This version of GOSPL (containing the 1,022 sites to be individually simulated for the 2004 Composite Analysis) is provided in the appendix.

3.1 Site-Specific Parameters

Key site-specific geographic parameters used in the SAC include such input as the site identifiers (e.g., Site Code), general site design and operational history information, site geographic information (e.g., location), and facility dimensions. Much of this information is taken from WIDS. Please refer to the WIDS home page on the Hanford Intranet at

http://apweb02.rl.gov/rapidweb/phmc/cp/wids/index.cfm?PageNum=1, and in particular the WIDS Data Field Definitions and Criteria http://apweb02.rl.gov/rapidweb/phmc/cp/wids/docs/5/docs/datacrit1.pdf.

3.1.1 Site Identifiers

There are three fields used to identify each specific site to be represented in the composite analysis: the WIDS Site Identification Number, the Site Code, and the Site Names.

3.1.1.1 WIDS Site Identification Number (SiteId) – Site Table

The WIDS SiteId (e.g., 575) provides a numeric identification number to uniquely identify each site record within WIDS. The primary data source for this information is the WIDS database, either directly or indirectly via the *Hanford Site Waste Management Units Report* (DOE 2003) or the QMAP geospatial map portal (http://www7.rl.gov/cfroot/knowledgenet/qmap/index.cfm). Future sites or facilities not contained in the WIDS database were assigned a SiteId equal to or greater than 9,900.

3.1.1.2 WIDS Site Code (SiteCode) – Site Table

The SiteCode (e.g., 216-Z-9) is a unique alphanumeric identification tag (code) assigned to a site when it is entered into WIDS. The codes have been assigned in accordance with the facility naming conventions in use at the time the site was entered into the database or as modified during database reengineering. The site codes generally consist of a prefix indicating the designed area in which the site is located and its facility type (such as 100-D-, 216-B-, 618-), followed by a sequential number.

The primary data source for the SiteCode is the WIDS database. Planned or proposed future waste sites or facilities not contained in the WIDS database were assigned their own unique identifier by SAC project staff.

3.1.1.3 WIDS Site Names (SiteNames) – Site Table

The SiteNames field (e.g., 216-Z-9, 216-Z-9 Cavern, 234-5 Recuplex Cavern, 216-Z-10, 216-Z-9 Crib, 216-Z-9 Covered Trench) provides the common or working names by which the site is known, including all aliases for a site. The primary data source for this information is from WIDS and was obtained either directly from the WIDS database, or indirectly via the *Hanford Site Waste Management Units Report* (DOE 2003) or the QMAP geospatial map portal. The purpose of this field is to provide a cross reference to previously used site codes and names used in reference documents.

3.1.2 General Site Design and Operational History Information

General information on the design and operational history of the site is captured via four fields: site type, waste type, and start and end dates.

3.1.2.1 Site Type (SiteType) – Site Table

The SiteType (e.g., Trench) describes the structural design of the site. Generally, the site types are defined by the general function of the site (e.g., ground disposal) and its design (e.g., trench). The primary data source for this information is WIDS, and was obtained either directly from the WIDS database, or indirectly via the *Hanford Site Waste Management Units Report* (DOE 2003) or the QMAP geospatial map portal. The purpose of this field is to help describe the manner in which the sites were used to store or dispose of waste.

3.1.2.2 Waste/Material Type (Type) – Waste Table

The waste/material type describes the type of waste at the site in terms of its source, its appearance, its use before becoming a waste, or other general category (e.g., steam condensate, process effluent, bismuth phosphate metal waste). The primary source of this data is WIDS. If the information was missing from WIDS, then it may be that the type of waste was unknown or the information has not been entered. The purpose of this information is to allow grouping of sites into similar waste chemistry groups to aid selection and assignment of linear sorption coefficients.

3.1.2.3 Operational Start Date (StartDate) – Site Table

The start date is the year the site started receiving waste. The primary source of this data is WIDS. If the information was missing from WIDS, then a start date was estimated from other nearby sites receiving similar waste types or servicing the same major process facilities.

3.1.2.4 Operational End Date (EndDate) – Site Table

The end date is the year the site stopped receiving waste. The primary source of this data is WIDS. If the information was missing from WIDS, then an end date was estimated from other nearby sites receiving similar waste types or servicing the same major process facilities.

3.1.3 Geographic Information

The basic geographic information captured for each site includes the site location and the type of feature used to represent the site within the Hanford Geographic Information System (HGIS) and *Hanford Site Atlas* (BHI 1998).

3.1.3.1 Site Location (Center X Coordinate, Center Y Coordinate) – GisSite Table

The X and Y coordinates for the site location are defined in terms of the Washington State Plane Easting and Northing coordinates (respectively), Southern Section, North American Datum 1983, in meters. The coordinate information represents the centroid of the site for sites mapped as a polygon. For sites mapped as a point (e.g., injection/reverse well), it represents the site itself. The primary data source for this information is WIDS, either directly from the WIDS database, or indirectly via the *Hanford Site Waste Management Units Report* (DOE 2003) or the QMAP geospatial map portal. However, coordinates are not recorded in WIDS for sites that are mapped as a line (e.g., sewers). So, for sites mapped as a line, and for sites where coordinate information is not available in WIDS, the centroid coordinates were estimated from HGIS documentation (i.e., the *Hanford Site Atlas* [BHI 1998]).

More detailed coordinate information was provided for large high volume liquid waste sites (e.g., ponds, ditches, cribs, and trenches) that might spatially overlap a number of different groundwater nodes. Rather than representing the centroid of the site, this information provides a number of key X,Y coordinate points that represent the perimeter of the site. Two fields are provided for this input, the number of coordinate points used to define the perimeter of the site, and the actual string of X, Y coordinates.

Number of X, Y Coordinate Points. This field provides the number of distinct X, Y coordinate points included in the X, Y coordinate string defined below.

X, Y Coordinate String. This field provides a string of paired X, Y coordinates used to define the perimeter of the site. The primary source of this information is estimates of selected key points used to represent the gross perimeter of the site as derived from the QMAP geospatial map portal (http://www7.rl.gov/cfroot/knowledgenet/qmap/index.cfm) or from HGIS documentation (i.e., the *Hanford Site Atlas* [BHI 1998]).

3.1.3.2 GIS Feature Type (GISFeatureType) – GisSite Table

The Geographic Information System (GIS) feature type describes the spatial representation of the site features in the HGIS. This includes sites mapped as a polygon, point, or line.

3.1.4 Facility Dimensions

Facility dimensions are captured via five fields generally taken from the WIDS database. These data fields include: Site Length, Site Width, Site Depth (or Height), Site Diameter, and Site Area. In general, dimensions are provided in length and width fields or in the diameter field, but not both.

3.1.4.1 Site Length (LengthMtrs) – Dimensions Table

The site length is the longest dimension of a rectangular or nearly rectangular site. The primary source of this data is the WIDS database. If the data were not directly available from WIDS, then the site length was estimated from the QMAP geospatial map portal or HGIS documentation (i.e., the *Hanford Site Atlas* [BHI 1998]). If the value is blank, then it may be that the site length is unknown, or the information has not been entered (i.e., was not readily available for entry in the WIDS database).

3.1.4.2 Site Width (WidthMtrs) – Dimensions Table

The site width is the shortest dimension of a rectangular or nearly rectangular site. The primary source of this data is the WIDS database. If the data were not directly available from WIDS, then the site width was estimated from the QMAP geospatial map portal or HGIS documentation (i.e., the *Hanford Site Atlas* [BHI 1998]). If the value is blank, then it may be that the site width is unknown, or the information has not been entered (i.e., was not readily available for entry in the WIDS database).

3.1.4.3 Site Depth/Height (DepthHeightMtrs) – Dimensions Table

The site depth/height is the maximum depth of the site (in meters) below the ground surface or the maximum height of the unit above the ground surface. This includes the overburden depth. The primary source of this data is the WIDS database. If the value is blank, then it may be that the depth/height is unknown, or the information has not been entered (i.e., was not readily available for entry in the WIDS database).

3.1.4.4 Site Diameter (DiameterMtrs) – Dimensions Table

The site diameter is the distance (in meters) through the center of a circular or cylindrical (or nearly circular or cylindrical) site. The primary source of this data is the WIDS database. If the field is blank then it may be that the site diameter is unknown, there is no diameter (e.g., the site is rectangular), or the information has not been entered.

3.1.4.5 Site Area (AreaSqMtrs) – Dimensions Table

The site area is the surface extent of the site, measured in square meters. The primary source of this data is the WIDS database. If the data were not directly available from WIDS, then the site area was

calculated from other site dimensions (i.e., site width and site length, or site diameter). If site dimension information was unavailable, then the area was estimated from the QMAP geospatial map portal or HGIS documentation (i.e., the *Hanford Site Atlas* [BHI 1998]). If data could not be found with which to estimate the site area, then the site was assigned a default value. Table 3.1 lists the default site area values used for different site types.

Table 3.1. Default Site Areas

Site Type	Default Area (m ²)
Unplanned Release, French Drain	0.999
Storage Tank, Trench	9.99
Radioactive Process Sewer, Crib	99.9
Burial Ground	999

The site area is used to represent the footprint of the release area (e.g., the bottom area of a crib). However, a comparison of facility dimension information in WIDS with that by Maxfield (1979) suggests that the site area as recorded in WIDS is quite a bit bigger than the actual bottom area of the waste sites. It is believed that the site area represents the maximum surface extent of the facility, or perhaps even the fenced boundaries of the radiation zone surrounding the site. Thus, site area, as recorded in WIDS, may over estimate the actual footprint of the release area.

3.2 Model-Specific Instructions

This portion of GOSPL provides key model instructions for various components of the SAC system. This includes information regarding the release models and the vadose zone hydrogeologic templates.

3.2.1 Selected for Simulation in the 2004 Composite Analysis

This field identifies those sites that have been selected for simulation in the 2004 Composite Analysis. This field designates those sites selected for the 2004 Composite Analysis with a "1," while those that will not be simulated are designated with a "0" or left blank.

3.2.2 Release Model Designation

The Release Models field is used to identify the type of release model that will be used in the SAC simulations. The designation for each site is based in part on the site type (see Section 3.1.2.1), the physical state of the waste (as taken from the PhysicalState field in the Waste Table of WIDS), and the material type (see Section 3.1.2.2). Table 3.2 lists the release model designations generally assigned by site type. Note that the release models assigned to each site are subjective in nature, based on best professional judgment, and may account for a combination of physiochemical processes (i.e., multiple release models).

Table 3.2. Summary of Release Model Assignments to Waste Source Types (after Riley and LoPresti 2004)

Release Model	Site (waste source) Type	
Atmosphere	Stacks	Exceptions
Liquid	Single-shell tanks, (a) unplanned releases, (b) trenches, cribs, drain/tile fields, radioactive process sewers, French drains, retention basins, ponds, ditches, sumps, injection/reverse wells, storage tanks, diversion boxes, catch tanks, valve pits, settling tanks, receiving vaults, and neutralization tanks	Receiving vault 241-WR_Vault will be modeled using the cement model.
Soil-Debris	Unplanned releases, (b) sand filters, burial grounds, laboratories, storage, stacks, (c) landfills, surplus production sites (i.e., the soil below and surrounding a site), storage tunnels	The GTF Landfill contains grouted waste, so the cement model should be applied. Site 116-C-2C will be modeled as a liquid release.
Cement	Process unit/plants, control structures, cemented waste in burial grounds	
Salt-cake	Single-shell tanks, (a) double-shell tanks (d)	
Reactor Block ^(e)	Decommissioned surplus production reactor cores	
Glass ^(f)	Vitrified ILAW waste from single-shell tanks	·
River	Process sewer, outfall	

- (a) Releases from single-shell tanks will be modeled using a combination of liquid, salt-cake, and/or diffusion (cement) models. Releases include past tank leaks, liquid released during retrieval and contaminant release from dissolution of residual solids following waste retrieval completion.
- (b) Modeled as initial liquid release, release from surface contaminated soil or a combination of both.
- (c) Modeled as initial atmospheric release, then as soil-debris following its operational period.
- (d) Double-shell tanks are assumed not to leak prior to and during retrieval. Release of contaminants from residual solids modeled using salt-cake and/or diffusion (cement) model.
- (e) B reactor release occurs entirely in the 100 Area. Following a specified period of time (75 years). The remaining inventories for all other reactors are moved to a 200 Area burial ground where release continues using the reactor block model.
- (f) An empirical model that approximates the results from the ILAW STORM model, allowing SAC (VADER) to generate stochastic results through variation of recharge rate.

GTF = Grout Treatment Facility.

ILAW = Immobilized low-activity waste.

STORM = Subsurface Transport Over Reactive Multiphases.

VADER = Vadose Zone Environmental Release.

3.2.3 Vadose Zone Model Hydrostratigraphy

Each site contained in GOSPL was assigned to a general vadose zone hydrostratigraphic profile based on its location within one of 26 geographic areas (representing 17 general geographic areas and 9 site-specific locations), its site type (surface, near surface, tank, or injection well), and its waste chemistry designation. Each hydrostratigraphic profile (template) identifies the hydraulic and geochemical parameters necessary for STOMP to simulate the flow and transport through the vadose zone. As many as five variations of a single hydrostratigraphic template were incorporated to more accurately represent the depth of waste releases and the thickness of the vadose zone beneath the point of release. Additional

variations of the hydrostratigraphic templates were necessary to accommodate variations in K_d values associated with different waste chemistry designations. Thus, a series of 63 base templates were ultimately identified using a unique alphanumeric code consisting of a three-digit number that reflects the waste site type, a letter designating the geographic area, and a number designating the waste chemistry group for assigning K_d values. Nine site-specific hydrostratigraphic templates were created by adding additional alphanumeric characters to the geographic area designation. These codes are explained below. A more complete discussion regarding the development of the vadose zone templates is provided by Last et al. (2004).

3.2.3.1 VZ (Vadose Zone) Template Site Type (reflecting the depth of waste injection)

The VZ Template Site Type Code (e.g., 216) generally consists of a three-digit number, with the first digit indicating the operational area in which the facility is located, and the second and third digits signifying the relative depth of waste release based on its facility type (such as 100-, 241-, 616-). This code is primarily derived from the WIDS SiteCode (see Section 3.1.1.2), the WIDS SiteType (see Section 3.1.2.1), the WIDS DepthHeightMtrs (see Section 3.1.4.3), and the WIDS Site Description (SiteDesc), which are used to classify the sites into six main categories reflecting the relative depth of waste release as defined in Table 3.3. This code identifies variants to the geographic area hydrostratigraphic columns to account for the thickness of the soil column beneath different waste release depths.

Table 3.3. Site Type Codes Used in the Hydrostratigraphic Templates

Site Type Code ^(a)	Relative Depth of Waste Release	Representative WIDS SiteTypes
100, 200, 300, 400	Ground Surface (generally less that 3 m deep).	Surface and/or near surface facilities (e.g., process sewers, reactor buildings, laboratory buildings, storage, stacks, ponds, ditches, valve pits, process unit/plants, unplanned releases except tank leaks).
116, 216, 316, 616	Shallow Subsurface (generally 3-7 m below ground surface)	Shallow liquid and/or dry waste disposal facilities (e.g., cribs, burial grounds, retention basins, trenches, French drains, storage tunnels, drain/tile fields, pipelines, sewers).
241	Intermediate Subsurface (generally 9 to 17 m below ground surface)	High level waste tanks, settling tanks, diversion boxes, catch tanks, tank leak unplanned releases.
166, 266	Deep Subsurface (generally greater than 18 m below ground surface)	Deep injection sites (e.g., reverse wells)
276	Very Deep Subsurface (generally near or into the water table)	Very deep injection sites (e.g., very deep reverse wells)
River ^(b)	River Level	River outfalls and associated pipelines

⁽a) First digit represents the area: 1 = 100 Area, 2 = 200 Area, 3 = 300 Area, 4 = 400 Area, 6 = 600 Area. Second and third digits indicate the general facility type and relative release depth.

WIDS = Waste Information Data System.

⁽b) River outfall discharged waste directly to the river, thus there is no vadose zone flow and transport component for these sites.

3.2.3.2 Geographic Area

Sixteen geographic areas were identified that could each be represented by a single generalized hydrostratigraphic column (Figure 3.1). Each of the six 100 Areas were designated as separate geographic areas because each area is geographically distinct and have distinct hydrogeologic characteristics. The 200 Areas were divided into six aggregate areas based on differences in hydrogeologic characteristics. The 200 West and 200 East Areas were each divided into two geographic areas. Additional geographic areas were designated for the 200 North Area, Gable Mountain Pond area, and the B-Pond area. A single geographic area was designated to encompass waste sites in the 300 Area. Finally, three additional geographic areas were defined for isolated sites in the 400 and 600 Areas. Table 3.4 presents the letter designations and brief descriptions of each geographic area. Nine site-specific designations were created by adding additional alphanumeric characters to two of the geographic area designations (Table 3.5).

3.2.3.3 Waste Chemistry Group (for assigning K_d ranges)

Six waste chemistry types were defined by Kincaid et al. (1998) for use in the first composite analysis published in 1998. These waste chemistry types describe chemically distinct waste streams that impact the sorption of contaminants. These same waste chemistry designations were adapted for use in the initial assessment conducted using SAC to assign K_d values to the vadose zone base templates (Bryce et al. 2002). However, based on the results of a recent compilation of contaminant distribution coefficients (K_d) for Hanford sediments (Cantrell et al. 2003a, 2003b), the six waste stream categories used in these assessments were reduced to four (Table 3.6).^(a) Refer to the vadose zone data package (Last et al. 2004) for additional information regarding the assignment of these waste chemistry designations.

3.2.3.4 VZ Base Templates

A total of 61 base templates were identified based on various combinations of the site types, geographic areas, and waste chemistry types. This field is calculated by combining the information from the VZ Template Site Type, Geographic Area, and Waste Chemistry data fields, unless the VZ Template Site Type is "River," in which case this field is calculated as "River." However, if the Site Type is blank or the site is not on the list of sites for the composite analysis (i.e., the On Composite Analysis List field is "0"), then this field is left blank. The general Excel formula used to calculate this field is as follows:

$$= IF(A = 1, IF(B = "River", "River", IF(B = "", "", B & C & "-" & D)),"")$$
(1)

where

A = On CA List

B = Site Type

C = Geographic Area

D = Waste Chemistry Group.

⁽a) Cantrell KJ, RJ Serne, and GV Last. Waste Stream Descriptions, Impact Zones and Associated K_d Estimates Including Rational for Selections (Revision May 16, 2003).

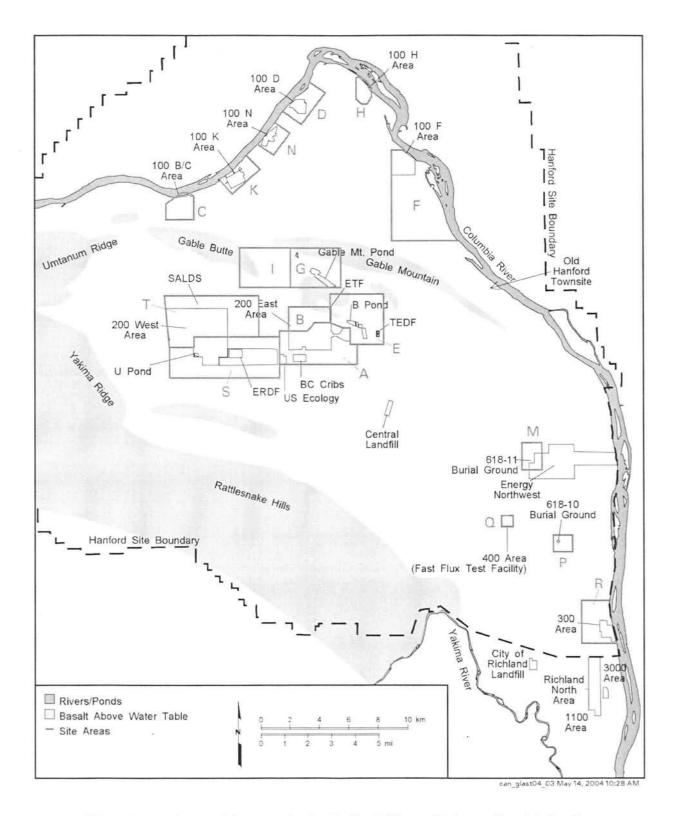


Figure 3.1. Geographic Areas Used to Define Different Hydrostratigraphic Profiles

 Table 3.4.
 Geographic Area Designations Used in the Hydrostratigraphic Template Codes

Designation	Geographic Area Description				
A	Southern 200 East Area – encompassing the PUREX (A Plant), Hot Semi-Works (C-Plant), associated facilities (including PUREX tunnels), US Ecology, and the A, AN, AP, AW, AX, AY, AZ, C Tank Farms				
В	Northwestern 200 East Area – encompassing the B-Plant Area, associated waste disposal facilities, and the B, BX, BY Tank Farms				
C	100-B/C Area				
D	100-D/DR Area				
E	East of 200 East – B-Pond Area				
F	100-F Area				
G	Gable Mountain Pond Area				
I	200 North Area				
H	100-H Area				
K	100-KE/KW Area				
M	600 Area near Energy Northwest and the 618-11 burial ground				
N	100-N Area				
P	600 Area southwest of the 400 Area near the 618-10 burial ground				
Q	400 Area				
R	300 Area (and a few isolated facilities in and near the 400 Area)				
S	Southern 200 West Area – encompassing the REDOX (S-Plant), U-Plant, Z-Plant associated facilities, ERDF, and the S, SX, SY, U Tank Farms				
T	Northern 200 West Area - encompassing T Plant, associated facilities, and the T, TX, TY Tank Farms				
ERDF = Environmental Restoration Disposal Facility.					
	tonium-Uranium Extraction (Plant).				
	duction Oxidation (Plant).				
KLDOX - Ke	duction Oxidation (Filant).				

 Table 3.5.
 Site-Specific Area Designations Used in the Hydrostratigraphic Template Codes

Designation	Site-Specific Area Description				
A_BC_W	outhern 200 East Area – representing the western portion of the BC cribs area				
A_BC_E	Southern 200 East Area – representing the eastern portion of the BC cribs area				
A_BT_N	Southern 200 East Area – representing the northern portion of the BC trench area				
A_BT_S	Southern 200 East Area – representing the southern portion of the BC trench area				
A_BT_W	Southern 200 East Area – representing the western portion of the BC trench area				
A_ILAW_C	Southern 200 East Area – representing the central portion of the ILAW/IDF site				
S_U_N	Southern 200 West Area – representing the northern portion of the 216-U-1&2 crib area				
S_U_S	Southern 200 West Area – representing the southern portion of the 216-U-1&2 crib area				
S_Z9	S_Z9 Southern 200 West Area – representing the 216-Z-9 trench area				

Table 3.6. Waste Chemistry Groups Used in the Base Template Codes

Waste Chemistry Designation	Waste Stream Description
1	Very Acidic
2	High Salt/Very Basic
3	Chelates/High Salt
4	Low Salt/Near Neutral

Table 3.7 provides a description of the general hydrostratigraphic templates established for each geographic area. Table 3.8 describes the site-specific templates set up for a number of key facilities within two of these general geographic areas.

 Table 3.7.
 General Hydrostratigraphic Templates for Each Geographic Area

VZ Base				Waste	
Template				(b)	Chemistry
Designation	Area	Designation ^(a)	Description Designation ^(b)		Designation ^(d)
100C-4	100 B/C	C	Surface Facilities	100	4
116C-4			Near Surface Facilities	116	4
100D-4	100 D	D	Surface Facilities	100	4
116D-4			Near Surface Facilities	116	4
100F-4	100 F	F	Surface Facilities	100	4
116F-4			Near Surface Facilities	116	4
100H-4	100 H	Н	Surface Facilities	100	4
116H-4			Near Surface Facilities	116	4
100K-4	100 K	K	Surface Facilities	100	4
116K-4			Near Surface Facilities	116	4
166K-4			Reverse Wells	166	4
100N-4	100 N	N	Surface Facilities	100	4
116N-4			Near Surface Facilities	116	4
200G-4	Gable Mtn. Pond	G	Surface Facilities	200	4
2001-4	200 North	I	Surface Facilities	200	4
200E-4	E 200 E (B-Pond)	Е	Surface Facilities	200	4
200B-2	N 200 E	В	Surface Facilities	200	2
200B-4	(B-Plant)				4
216B-3			Near Surface Facilities	216	3
216B-4					4
241B-2			Tanks	241	2
266B-4			Reverse Wells	266	4
267B-2				267 ^(c)	2

Table 3.7. (contd)

VZ Base	Geographic Area		Waste Site T	Waste	
Template Designation Area Designation ^(a)		Description	Designation ^(b)	Chemistry Designation ^(d)	
200A-2	S 200 E (PUREX,	A	Surface Facilities 200		2
200A-4	BC Cribs)				4
216A-2			Near Surface Facilities	216	2
216A-4					4
241A-2			Tanks	241	2
241A-3					3
266A-4			Reverse Wells	266	4
200S-2	S 200 W (REDOX,	S	Surface Facilities	200	2
200S-4	U-Plant, Z-Plant)				4
216S-1	S 200 W (REDOX,	S	Near Surface Facilities	216	1
216S-2	U-Plant, Z-Plant)				2
216S-4					4
241S-2			Tanks	241	2
241S-3					3
241S-4					4
266S-4			Reverse Wells	266	4
200T-2	N 200 W (T-Plant)	Т	Surface Facilities	200	2
200T-4					4
216T-2			Near Surface Facilities	216	2
216T-3					3
216T-4					4
241T-2			Tanks	241	2
266T-2			Reverse Wells	266	2
266T-4]				4
300R-4	300 Area (North	R	Surface Facilities	300	4
316R-4	Richland		Near Surface Facilities	316	4
400Q-4	400	Q	Surface Facilities	400	4
616M-4	600	М	Near Surface Facilities	616	4
616P-4	600	P	Near Surface Facilities	616	4
River	-	- (River	-	-

- (a) Assigned letter designation for geographic area.
- (b) Assigned number designation for waste site type: first number designates traditional Hanford Site area (i.e., 100, 200, 300, 400, 600 Areas); last two numbers designate waste site type (00 = surface facilities, 16 = near surface facilities, 41 = tanks, 66/67 = reverse wells)
- (c) Two designations are used for reverse wells that have very different depths within a single geographic area. The "67" designation distinguishes the very deep reverse wells from those at a more intermediate depth (66).
- (d) Assigned number designation for waste chemistry type (see Table 3.6).
- PUREX = Plutonium-Uranium Extraction (Plant).
- REDOX = Reduction Oxidation (Plant).

Table 3.8. Site-Specific Templates Established for a Few Key Facilities

Template	Site-Specific	Waste Sit	Waste		
Designation	Area	Designation ^(a)	Description	Designation ^(b)	Chemistry Designation ^(d)
216A_BC_W-3	S 200 E, BC Cribs, Western Portion		Near Surface Facilities	216	3
216A_BC_E-3	S 200 E, BC Cribs, Eastern Portion	A_BC_E	Near Surface Facilities	216	3
216A_BT_N-3	S 200 E, BC Trenches,	A_BT_N	Near Surface	216	3
216A_BT_N-4	Northern Portion		Facilities		4
216A_BT_S-3	S 200 E, BC Trenches, Southern Portion	A_BT_S	Near Surface Facilities	216	3
216A_BT_W-3	S 200 E, BC Trenches, Western Portion	A_BT_W	Near Surface Facilities	216	3
216A_ILAW_C-3	S 200 E, ILAW Site, Central Portion	A_ILAW_C	Near Surface Facilities	216	3
216S_U_N-4	S 200 W, 216-U-1&2 Area, Northern Portion	S_U_N	Near Surface Facilities	216	4
216S_U_S-4	S 200 W, 216-U-1&2 Area, Northern Portion	S_U_S	Near Surface Facilities	216	4
216S_Z9-1	S 200 W, 216-U-1&2 Area, Northern Portion	S_Z9	Near Surface Facilities	216	1

⁽a) Assigned letter designation for geographic area.

3.2.3.5 Site Template

The Site Template uniquely identifies the site for the set of geographic and operational parameters to be used for the vadose zone simulations. For the 2004 Composite Analysis, this field is identical to that of the WIDS Site Code (see Section 3.1.1.2). However, this field has been used to aggregate multiple sites to a single template.

3.3 Remediation/Recharge Assumptions

This portion of GOSPL provides key assumptions regarding the surface soil conditions and deep drainage (recharge) at each waste site. These soil conditions and recharge estimates were derived from a suite of available field data and computer simulation results and assembled into a suite of recharge classes that describe the probability distribution function for recharge at the site. Recharge classes are defined for

⁽b) Assigned number designation for waste site type: first number designates traditional Hanford Site area (i.e., 100, 200, 300, 400, 600 Areas); last two numbers designate waste site type (00 = surface facilities, 16 = near surface facilities, 41 = tanks, 66/67 = reverse wells)

⁽c) Two designations are used for reverse wells that have very different depths within a single geographic area. The "67" designation distinguishes the very deep reverse wells from those at a more intermediate depth (66).

⁽d) Assigned number designation for waste chemistry type (see Table 3.6).

ILAW = Immobilized low-activity waste.

a number of different time intervals: Pre-Hanford, Operations, Post-Remediation, and Post-Hanford. Each recharge class was identified with a unique code based on either the primary native soil and vegetation type or the type and size of the surface barrier. Refer to the vadose zone data package (Last et al. 2004) for details.

3.3.1 Pre-Hanford Recharge Class

This field defines the recharge class to be applied to the simulations for the time period prior to the establishment of the Hanford Site in 1943. The source of this information is the vadose zone data package (Last et al. 2004), which generally assumed a natural soil cover with undisturbed shrub-steppe plant community and based on the Hanford soil map produced by Hajek (1966). Table 3.9 lists the Pre-Hanford Recharge Classes used for the 2004 Composite Analysis.

Table 3.9. Pre-Hanford Recharge Classes for the 2004 Composite Analysis

Description	Best Estimate (mm/yr)	Estimated Standard Deviation (mm/yr)	Minimum (mm/yr)	Maximum (mm/yr)
Ephrata stony loam (Eb) - with shrub-steppe (s) plant community	1.5	0.75	0.75	3.0
Ephrata sandy loam (El) - with shrub-steppe (s) plant community	1.5	0.75	0.75	3.0
Burbank loamy sand (Ba) - with shrub-steppe (s) plant community	3.0	1.5	1.5	6.0
Rupert sand (Rp) in 200 East (e) - with shrub- steppe (s) plant community	0.9	0.45	0.45	1.8
Rupert sand (Rp) outside 200 East - with shrub- steppe (s) plant community	4.0	2.0	2.0	8.0
Assumes discharge directly to the river, no release or vadose zone modeling is required, so recharge rates are not applicable.	NA	NA	NA	NA
	Ephrata stony loam (Eb) - with shrub-steppe (s) plant community Ephrata sandy loam (El) - with shrub-steppe (s) plant community Burbank loamy sand (Ba) - with shrub-steppe (s) plant community Rupert sand (Rp) in 200 East (e) - with shrub-steppe (s) plant community Rupert sand (Rp) outside 200 East - with shrub-steppe (s) plant community Assumes discharge directly to the river, no release or vadose zone modeling is required, so	Description Estimate (mm/yr) Ephrata stony loam (Eb) - with shrub-steppe (s) plant community Ephrata sandy loam (El) - with shrub-steppe (s) plant community Burbank loamy sand (Ba) - with shrub-steppe (s) plant community Rupert sand (Rp) in 200 East (e) - with shrub-steppe (s) plant community Rupert sand (Rp) outside 200 East - with shrub-steppe (s) plant community Assumes discharge directly to the river, no release or vadose zone modeling is required, so	Description Description Description Description Estimate (mm/yr) Ephrata stony loam (Eb) - with shrub-steppe (s) plant community Ephrata sandy loam (El) - with shrub-steppe (s) plant community Burbank loamy sand (Ba) - with shrub-steppe (s) plant community Rupert sand (Rp) in 200 East (e) - with shrub-steppe (s) plant community Rupert sand (Rp) outside 200 East - with shrub-steppe (s) plant community Assumes discharge directly to the river, no release or vadose zone modeling is required, so	Best Estimate (mm/yr) Description Description Description Description Description Description Description Description Deviation (mm/yr) Description Deviation (mm/yr) Description Description Deviation (mm/yr) Description De

3.3.2 Operational Recharge Class

This field defines the recharge classes to be used for simulations for the time period during and after site operations, prior to any site remediation. Once again, the source of this information comes directly from the vadose zone data package (Last et al. 2004). This generally assumes that the site is covered by native soils or backfilled soils with or without vegetation; asphalt, buildings, concrete, or gravel covers. Table 3.10 lists the Operational Recharge Classes used for the 2004 Composite Analysis.

Table 3.10. Operational Recharge Classes for the 2004 Composite Analysis

Recharge Class Code	Description	Best Estimate (mm/yr)	Estimated Standard Deviation (mm/yr)	Minimum (mm/yr)	Maximum (mm/yr) ^(a)
Eb-dn	Ephrata stony loam (Eb), disturbed (d) – with no (n) vegetation	17	8.5	8.5	34
El-dn	Ephrata sandy loam (El), disturbed (d) – with no (n) vegetation	17	8.5	8.5	34
Ba-dg	Burbank loamy sand (Ba), disturbed (d) – with cheatgrass (g) plant community	26	13.0	13.0	52
Ba-dn	Burbank loamy sand (Ba), disturbed (d) – with no (n) vegetation	53	26.5	26.5	101
Rpe-dn	Rupert sand (Rp) in 200 East, disturbed (d) – with no (n) vegetation	44	22	22	88
Rp-dn	Rupert sand (Rp) outside 200 East, disturbed (d) – with no (n) vegetation	44	22	22	88
G-dn	Gravel surface (G), disturbed – with no (n) vegetation	89	44.5	44.5	101
ABC	Soil Surface covered by Asphalt, Building, or Concrete	0.1	0.05	0.05	0.2
River	Assumes discharge directly to the river, no release or vadose zone modeling is required, so recharge rates are not applicable.	NA	NA	NA	NA

⁽a) Note: the maximum recharge was truncated at the mean extended winter precipitation value of 101 mm/yr. NA = Not applicable.

3.3.3 Interim Remedial Actions (IRA-1 and IRA-2)

Interim remedial actions (IRA) have been identified or proposed for some sites. Currently, GOSPL is configured to handle two different interim remedial action events (IRA-1 and IRA-2). For these particular sites, three additional fields have been defined (Year Interim Remedial Action Complete, Interim Remedial Action Type, and Interim Barrier/Soil Cover Type) for each remedial action event defined. The primary source of this information was from Maxfield (1979) or the WIDS database (via the Hanford Site Waste Management Units Report [DOE 2003]). An example for the BC cribs and trenches is shown in Table 3.11, with the fields in that table as defined below.

3.3.3.1 Year Interim Remedial Action Complete (year IRA-1 complete; year IRA-2 complete)

This field defines the year that the interim remedial action was completed.

Table 3.11. Example of Interim Remedial Actions Defined for the 2004 Composite Analysis

		IRA-1			IRA-2	
WIDS Site Code	Year Complete	Туре	Barrier/Soil Type	Year Complete	Туре	Barrier/Soil Type
216-B-14	1981	ABAR	Rp-ds			
216-B-20	1969	ABAR	G-dn	1982	ABAR	Rpe-ds

ABAR = Aggregate barrier.

IRA = Interim remedial actions.

WIDS = Waste Information Data System.

3.3.3.2 Interim Remedial Action Type (IRA-1 type, IRA-2 type)

This field defines the type of interim remedial action that was taken at the site. For the 2004 Composite Analysis, this includes: (1) remove, treat, and dispose (RTD) or (2) surface stabilization (e.g., aggregate barrier [ABAR], isolated barrier [IBAR]).

3.3.3.3 Interim Barrier/Soil Type (recharge class) (IRA-1 barrier/soil type; IRA-2 barrier/soil type)

This field, when populated, defines the recharge class to be applied to the site during the period after interim remediation and prior to any other interim remediation or final site remediation. For the 2004 Composite Analysis only three IRA recharge classes have been identified, G-dn (as described in Table 3.10) and Rp-ds and Rpe-ds (as described in Table 3.12).

3.3.4 Remediation

Some form of remediation (or no action) was identified for each site. A number of data fields were used to define the recharge classes to be used during the period following remediation and prior to the long-term post-remediation/closure design-life. The primary source of this information comes from the Hanford Disposition Baseline and Kincaid et al. (2004). These sources determined the schedule and type of remediation (e.g., engineered surface barriers) to be applied to each site for the 2004 Composite Analysis. The vadose zone data package (Last et al. 2004) describes the assumptions regarding the recharge rates to be used for barriers during the institutional control period, their design life, and after their design life. A key assumption of the 2004 Composite Analysis is that deep drainage beneath barrier side slopes and the surrounding terrain does not appreciably affect contaminant release from immediately below the barrier, nor transport in the vadose zone to the water table. This assumption is consistent with the previous composite analysis as well as recent and ongoing assessments.

3.3.4.1 Year Remedial Action Complete

This field defines the planned (or actual) year that remediation will be (or was) completed at the site. This assumes that all remedial action for that particular site is completed within a given year. For those sites slated for no further action, a value of "NA" was used, indicating that the recharge class would not change from its pre-remediation time period.

3.3.4.2 Remediation Type

This field identifies the type of remedial action planned (or completed) for the site, including: no action; decontamination and decommissioning (D&D); remove, treat, and dispose (RTD); isolated barriers (IBAR), or aggregate barriers (ABAR). This field identifies a number of different aggregate barriers defined by a unique alphanumeric code, with the same code assigned to all sites to be covered by the same aggregate barrier.

3.3.4.3 Barrier Type

This field identifies the type of barrier planned (or completed) for the site. If the remediation type is anything other than an IBAR or ABAR, then this field is blank. Otherwise this field contains either Resource Conservation and Recovery Act (RCRA) C or Hanford to designate the two types of surface barriers currently planned for Hanford waste sites.

3.3.4.4 Barrier Infiltration Class

This field assigns an infiltration (recharge) class to those sites that are to receive a surface barrier. If the remediation type (Section 3.3.6.2) is anything other than an IBAR or ABAR, then this field is blank. Otherwise this field is calculated from a lookup table of barrier infiltration classes based on the estimated barrier top-to-side slope ratio. It was developed to help address the possible effects of side slopes on barrier recharge rates. However, for the 2004 Composite Analysis it is assumed that deep drainage beneath the barrier side slopes and the surrounding terrain does not appreciably affect contaminant release and transport (Last et al. 2004). Thus far, for the baseline case of the 2004 Composite Analysis, the actual values in this field are of no consequence. These infiltration assignments that account for side slope influence may be used in a sensitivity case.

3.3.4.5 Post Remediation Recharge Classes

This field provides the recharge class to be used for the post-remediation time period (i.e., following site remediation and prior to any soil/barrier evolution/degradation). This field is calculated by combining the information from the Barrier Type and Barrier Infiltration Class, if the Barrier Type is not blank, or by modifying the information in the Pre-Operations Recharge Class to replace the suffix with "-ds" (to reflect disturbed shrub-steppe vegetation). If the VZ Template Site Type is "River," then this field is calculated as "River." The general Excel formula used to calculate this field is as follows:

$$= IF(A = "", IF(B = "River", "River", REPLACE(C, SEARCH("-", C, 1), 2, "-ds")), D\&"-"\&A)$$
 (2)

where A = Barrier Infiltration Class

B = Vadose Zone Template Type

C = Pre-Operations Infiltration Class

D = Barrier Type.

Table 3.12 lists the post-remediation recharge classes for the composite analysis. Note that for this composite analysis all sizes of RCRA C and Hanford Barriers have the same estimated recharge rates (i.e., there are no side-slope effects). Refer to the vadose zone data package (Last et al. 2004) for further discussion.

 Table 3.12.
 Post-Remediation Recharge Classes

Recharge Class Code	Description	Best Estimate (mm/yr)	Estimated Standard Deviation (mm/yr)	Minimum (mm/yr)	Maximum (mm/yr)
RCRA C-Ixx	Modified RCRA C – barrier top during design life	0.1	0.05	0.05	0.20
Hanford- lxx	Hanford Barrier – barrier top during design life	0.1	0.05	0.05	0.20
Ba-ds	Burbank loamy sand (Ba), disturbed (d) – with young shrub-steppe (s) plant community	6.0	3.0	3.0	12
Eb-ds	Ephrata stony loam (Eb), disturbed (d) - with young shrub-steppe (s) vegetation	3.0	1.5	1.5	6.0
El-ds	Ephrata sandy loam (El), disturbed (d) – with young shrub-steppe (s) vegetation	3.0	1.5	1.5	6.0
Rp-ds	Rupert sand (Rp) outside 200 East, disturbed (d) – with young shrub-steppe (s) plant community	8.0	4.0	4.0	16.0
Rpe-ds	Rupert sand (Rp) in 200 East, disturbed (d) – with young shrub-steppe (s) plant community	1.8	0.9	0.9	3.6
River	Assumes discharge directly to the river, no release or vadose zone modeling is required, so recharge rates are not applicable.	NA	NA	NA	NA
NA = Not ap	plicable.	1	ı	I	1

3.3.4.6 Post-Remediation/Barrier Design Life

This field defines the design life of the post-remediation period (i.e., that period after remediation is complete and prior to any significant degradation of the surface soils (e.g., barrier) or succession of plant communities). Table 3.13 lists the Post-Remediation/Barrier Design Life.

 Table 3.13.
 Post-Remediation/Barrier Design Life

Post-Remediation Soil Conditions (recharge classes)	Design Life (years)
Native soil with young shrub-steppe plant community (Ba-ds, Eb-ds, El-ds, Rp-ds, Rpe-ds)	30
RCRA C surface barrier	500
Hanford surface barrier	1,000
River	NA
NA = Not applicable. RCRA = Resource Conservation and Recovery Act.	

3.3.4.7 Barrier End Date

This field defines the date at which the post-remediation recharge period ends and the final long-term recharge period begins. This field is calculated by adding the Design Life to the Year Remedial Action Complete. However, if the Release Model Designation is "River," then this field is calculated as "NA," or if the Year Remedial Action Complete field is "NA," then this field is calculated as "2010." The general Excel formula used to calculate this field is as follows:

$$= IF(A = "River", "NA", IF(B = "NA", 2010, B + C))$$
(3)

where

A = Release Model Designation

B = Year Remedial Action Complete

C = Post-remediation/Barrier Design Life.

3.3.4.8 Final Long-Term Recharge Class

This field defines the final long-term recharge class to be used for the final simulation period. This field is calculated as being equal to the Pre-Operational Infiltration Class.

4.0 Conclusions and Recommendations

A composite analysis is required by U.S. Department of Energy (DOE) Order 435.1 to ensure public safety through the management of active and planned low-level radioactive waste disposal facilities associated with the Hanford Site. Kincaid et al. (2004) indicated that the System Assessment Capability (SAC) (Kincaid et al. 2000; Bryce et al. 2002; Eslinger 2002a, 2002b) would be used for the analysis. They also identified 1,046 waste sites from the 2,730 WIDS sites and several existing and future storage sites for inclusion in the 2004 Composite Analysis. Each of these sites will be handled as an individual release or storage site whenever inventory and release data permit.

A number of pieces of information, such as the site identification, coordinates, release model, hydrogeologic column (template), remediation action, infiltration class, and the start time and stop time of a simulated problem, are needed for the numerical assessment. The ESD keyword file was designed to contain this common information. Generally, if information is needed by one or more module of the suite of codes used by SAC, it is entered in the ESD keyword file. A number of the ESD keywords are generated from general information on the waste site, its operational/disposal history, and its environmental settings (past, current, and future). To facilitate the generation of these ESD keyword input files, a master spreadsheet termed the Geographic and Operational Site Parameters List (GOSPL) was assembled. It can generally be subdivided into three main sections: Site-Specific Parameters, Model-Specific Instructions, and Remediation/Infiltration Assumptions. This report briefly describes each of the key data fields, including the source(s) of data, and provides the inputs to be used for the 2004 Composite Analysis.

This master spreadsheet was originally developed for the initial assessments conducted using the SAC to lock down the site-specific location and facility design parameters as well as the key model assumptions for each assessment. GOSPL has continued to evolve as the site information and/or assessment basis has changed. It is recommended that a complete restructuring of GOSPL be developed to interactively retrieve data directly from the record databases (e.g., WIDS) and to streamline the selection of sites and model assumptions.

5.0 References

BHI. 1998. Hanford Site Atlas. BHI-01119, Rev. 1, Bechtel Hanford Inc., Richland, Washington.

Bryce RW, CT Kincaid, PW Eslinger, and LF Morasch (eds.). 2002. An Initial Assessment of Hanford Impact Performed with the System Assessment Capability. PNNL-14027, Pacific Northwest National Laboratory, Richland, Washington.

Cantrell KJ, RJ Serne, and GV Last. 2003a. *Hanford Contaminant Distribution Coefficient Database and Users Guide*. PNNL-13895, Rev. 1, Pacific Northwest National Laboratory, Richland, Washington.

Cantrell KJ, RJ Serne, and GV Last. 2003b. Applicability of the Linear Sorption Isotherm Model to Represent Contaminant Transport Processes in Site-Wide Performance Assessments – A White Paper. CP-17089, Fluor Hanford, Inc., Richland, Washington.

Comprehensive Environmental Response, Compensation, and Liability Act. 1980. Public Law 96-150, as amended, 94 Stat. 2767, 42 USC 9601 et seq.

DOE. 2003. *Hanford Site Waste Management Units Report*. DOE/RL-88-30, Rev. 12, U.S. Department of Energy, Richland, Washington (http://apweb02.rl.gov/rapidweb/phmc/cp/wids/index2.cfm.cfm?FileName=/docs/5/docs/R188-30_R11.pdf)

DOE Order 435.1. 1999. *Radioactive Waste Management*. U.S. Department of Energy, Washington, D.C. Available on the Internet at http://www.hanford.gov/wastemgt/doe/psg/pdf/doe0435.pdf

Eslinger PW, DW Engel, LH Gerhardstein, CA Lo Presti, WE Nichols, and DL Strenge. 2002a. *User Instructions for the Systems Assessment Capability, Rev. 0, Computer Codes, Volume 1: Inventory, Release, and Transport Modules.* PNNL-13932, Volume 1, Pacific Northwest National Laboratory, Richland, Washington.

Eslinger PW, C Arimescu, DW Engel, BA Kanyid, and TB Miley. 2002b. *User Instructions for the Systems Assessment Capability, Rev. 0, Computer Codes, Volume 2: Impacts Modules*. PNNL-13932, Volume 2, Pacific Northwest National Laboratory, Richland, Washington.

Hajek BF. 1966. Soil Survey Hanford Project in Benton County, Washington. BNWL-243, Pacific Northwest Laboratory, Richland, Washington.

Kincaid CT, MP Bergeron, CR Cole, MD Freshley, NL Hassig, VG Johnson, DI Kaplan, RJ Serne, GP Streile, DL Strenge, PD Thorne, LW Vail, GA Whyatt, and SK Wurstner. 1998. *Composite Analysis for Low-Level Waste Disposal in the 200 Area Plateau of the Hanford Site*. PNNL-11800, Pacific Northwest National Laboratory, Richland, Washington.

Kincaid CT, PW Eslinger, WE Nichols, AL Bunn, RW Bryce, TB Miley, MC Richmond, SF Snyder, and RL Aaberg. 2000. *Groundwater/Vadose Zone Integration Project, System Assessment Capability (Revision 0), Assessment Description, Requirements, Software Design, and Test Plan.* BHI-01365, Draft A, Bechtel Hanford, Inc., Richland, Washington.

Kincaid CT, RW Bryce, and JW Buck. 2004. *Technical Scope and Approach for the 2004 Composite Analysis of Low-Level Waste Disposal at the Hanford Site*. PNNL-14372, Pacific Northwest National Laboratory, Richland, Washington.

Last GV, EJ Freeman, KJ Cantrell, MJ Fayer, GW Gee, WE Nichols, and BN Bjornstad. 2004. *Vadose Zone Hydrogeology Data Package for the 2004 Composite Analysis*. PNNL-14702, Rev. 0, Pacific Northwest National Laboratory, Richland, Washington.

Mann FM. 2003. Annual Summary of the Immobilized Low-Activity Waste Performance Assessment for 2003, Incorporating the Integrated Disposal Facility Concept. DOE/ORP-2000-19, Revision 3, U.S. Department of Energy, Richland, Washington.

Maxfield HL. 1979. *Handbook - 200 Areas Waste Sites*. RHO-CD-673, Volumes I, II, and III, Rockwell Hanford Operations, Richland, Washington.

Resource Conservation and Recovery Act. 1976. Public Law 94-580, as amended, 90 Stat. 2795, 42 USC 6901 et seq.

Riley RG and C Lo Presti. 2004. *Release Model Data Package for the 2004 Composite Analysis*. PNNL-14760, Rev. 0, Pacific Northwest National Laboratory, Richland, Washington.

Appendix

Geographic and Operational Site Parameters for Waste Sites To Be Simulated in the 2004 Composite Analysis

s	0 (20)	5 - S	ָּתְ יִת	v	a c	×	\$	ы	٨	s	1 4 0 1 0 1 4 61) 기 개 시 이 개 이 개 시 이 개 이 개 시 기 기 기 기 기 기 기 기 기 기 기 기 기 기 기 기 기 기
r Radioactive Process Sewer	***************************************	line	1438.0	4		(7)	¥ Z	Kiver	Kiver	CL-8-00L	1944 KIVE	
Burial Grounc Trench Radioactive Process Sewer	565290.00 144369.00 565437.00 144568.00 565342.19 144504.94	point point line/poly	30.5	3.0	3.0	999.000 92.903 99.900	4 4 4	Soil-Debns Liquid Liquid	116C-4 100C-4	100-B-3 100-B-5 100-B-8	Eb-s 1952 Eb-dn 1 Eb-s 1954 Eb-dn 1 Eb-s 1944 Eb-dn 1	1952 1956 1968
French Drair Radioactive Process Sewer	565392.50 143951.97 565387.81 143991.48	point line/poly		Andrew Company	0.0	0.292 99.900	4 4	Liquid Liquid	100C-4	100-0-6	Eb-s 1960 Eb-dn 1969 Eb-s 1952 Eb-dn 1969	69
Trench Trench Trench Cob French Drair Crib Crib Crib Tourist Trench	565588.56.145293.56 565413.19.144571.23 565365.00.144527.44 565289.53.14470.98 565287.56.144370.98 565287.44.145234.60 565287.44.145284.91 56589.06.145284.91 565997.2 5659702. 5659702. 5659702. 5659702. 5659702. 5659702.	polygon polygo	112.8 22.9 3.0 3.0 3.7 3.7 8.2 152.4	2 2 2 2 3 3 3 3 5 0 6 8 4 4 4 8 8 8 8 8 8 8 8 8 8 8 8 8 8 8	4.6 6.12 6.13 6.14 6.46 6.46 6.46 6.46 6.46 6.46 6.46	1718.706 69.677 6.039 65.902 53.226 7.387 7.887 2322.376	~ ~ ~ ~ ~ ~ <u>\$</u> ~	Liquid Liquid Liquid Liquid Liquid Liquid River River	11664 11664 11664 11664 11664 11664 11664 11664 11664	116-B-1 116-B-3 116-B-4 116-B-6 116-B-6 116-B-6 116-B-7 116-B-7	Ebs 1990 Ebdn 1 Ebs 1996 Ebdn 1 Ebs 1997 Ebdn 1 Ebs 1990 Ebdn 1 Ebs 1995 Ebdn 1 Ebs 1995 Ebdn 1	1968 1968 1968 1968 1968 1968 1972
Crib Bunal Grounc Bunal Grounc Bunal Grounc Bunal Grounc Bunal Grounc Bunal Grounc Bunal Grounc	665501.75 144030.41 565501.75 144030.41 565478.13 144022.31 564347.40 14478.42 565549.69 144596.83 56556.56 1446.95 565391.44 144417.39 565356.33 14437.66 565412.00 144348.20	(565695,044,145 310,112) polygon polygon polygon polygon polygon polygon polygon polygon polygon polygon polygon	6.8 33.4.8 18.3 106.7 15.2 15.2 15.2 1 15.2	2 2 2 2 2 4 2 4 4 4 4 4 4 4 4 4 4 4 4 4	6.03 6.03 6.03 6.15 6.16 6.16 6.16 6.16	83.613 34.188 16.225 16.225 8941.916 23.258 13.935 5.950	4444444	Liquid Liquid Soli-Debris Soli-Debris Soli-Debris Soli-Debris Soli-Debris Soli-Debris Soli-Debris Soli-Debris Soli-Debris	11 11 11 11 11 11 11 11 11 11 11 11 11	116-C-2A 116-C-2C 118-B-1 118-B-2 118-B-4 118-B-4 118-B-6 118-B-6	Ebs 1952 Eb-dn 1969 Ebs 1952 Eb-dn 1969 Ebs 1944 Eb-dn 1975 Ebs 1952 Eb-dn 1960 Ebs 1956 Eb-dn 1960 Ebs 1956 Eb-dn 1953 Ebs 1955 Eb-dn 1953 Ebs 1950 Eb-dn 1953 Ebs 1950 Eb-dn 1953	669 669 666 660 653 658 653
Reactor Storage Burial Grounc Reactor Storage Frountal Burial Grounc French Drair French Drair French Drair French Drair	5652819 144512.2 56552919 144630.98 565575 44 443911.3 565537 42 144004.13 56537 44 14388 48 565719.81 145480.98 56538 94 443846.78 573745.19 15124.19 573745.5 15124.5 573818.5 1513.86	nogylog nogylog nogylog nogylog nogylog nogylog thiog thiog thiog thiog	7.3 155.4 16.0 6.1 6.1	3.7 121.9 7.6 8.2 6.1	3.048	3948.379 3948.379 18952.20 6038.698 92.888 131.179 0.999 740.075	4 4 4 4 4 5 4 4 4 4 4 4 8 8 8 8 8 8 8 8	Reactor Block/Soil-Debris Soil-Debris Reactor Block/Soil-Debris Soil-Debris River Soil-Debris Liquid Liquid Liquid Liquid Liquid Soil-Debris Soil-Debris		118-B-8 118-B-9 118-C-3 118-C-4 118-C-4 100-D-23 100-D-24 100-D-24	1954 ABC 1950 Eb-dn 1952 ABC 1954 River 1953 Eb-dn 1959 El-dn 1959 El-dn 1951 El-dn 1951 El-dn 1951 El-dn	1966 1965 1969 1969 1969 1967 1967
Burial Ground Burial Ground Burial Ground Burial Ground Burial Ground Burial Ground Radoactive Process Process Unit/Plani	573857.38 15.422.53 574039.06 15.1546.05 573848.8 15.1552.88 573852.00 15.1507.50 573852.00 15.1507.77 574000.71 15.1493.63 ###################################	polygon polygon polygon polygon polygon me me me me me me me me me me me me me	152 280 21.3 21.3 24.7 57.0	15.2 73.0 7.3 69.5 11.9	6.1 12.2 5.2 6.3 0.5	200000000	4444444	Soil Debris Soil Debris Soil Debris Soil Debris Soil Debris Soil Debris Cement	1160-4 1160-4 1160-4 1160-4 1160-4 1000-4 1160-4	100-D-32 100-D-43 100-D-43 100-D-45 100-D-45 100-D-53 100-D-53	1956 El-dn 1955 El-dn 1953 El-dn 1953 El-dn 1950 El-dn 1960 El-dn 1969 El-dn	1955 1965 1965 1965 1960 1960
r Radioactive Process r Outfall Trench Crib Couffall Slorage Trench	572625.00 151569.45 572625.00 151569.45 573861.25 151588.91 573819.38 151513.67 573502.19 152319.13 573502.19 152319.13 573502.19 152319.13 573502.19 152319.13 573502.10 152319.13 573502.10 152319.13 573502.10 1515954.1 573502.1 573502.1 573954.1 573954.1 57395.1 57	Ine polygon	400 39.6 3.0 18.3 137.2	8 0 0 0 0 1 4	4 4 6 6 7 7 9 9 9 9 9 9 9 9 9 9 9 9 9 9 9 9	1528.000 9.990 120.774 92.903 120.774 133.7803781 0.999 4856.228	₹ ₹ 4 4 4 ₹ 4 4	River River Liquid Liquid Liquid River Soil-Debris Liquid	River 1160-4 1160-4 1160-4 1160-4 1160-4 1160-4	106-D-60 106-D-8 116-D-14 116-D-8 116-D-8 116-D-8 116-D-8-1%2	River 1949 River River 1949 River El-s 1950 El-dn River 1960 El-dn El-s 1950 El-dn El-s 1950 El-dn	1968 1968 1967 1969 1975 1969
Trench Cnb r Outfall Trench Cnb Bunal Grount Bunal Grount	(574063) 251605) 251605) (574063) (5740	(574063 679,152 251,605). (574083,679,152 347,690). polygon. polygon. polygon. polygon. polygon.	18.3 3.0 8.2 15.2 13.0 13.0	12.2 3.0 3.0 14.3 109.7	0.1 0.2 1.1.	222,967 35.11734925 46.452 15677,388 33445,095	442444	Liquid Liquid River Liquid Soll-Debris	1160-4 1160-4 1160-4 1160-4 1160-4	116-DR-4 116-DR-5 116-DR-6 116-DR-6 116-DR-8 118-D-1	Els 1955 El-dn River 1950 River 1953 El-dn Els 1953 El-dn Els 1953 El-dn Els 1944 El-dn Els 1944 El-dn Els 1944 El-dn Els 1944 El-dn El-dn Els 1944 El-dn El	1956 1966 1964 1964 1964 1967

Laboratory	1 U € 1 U € 1Z U	Dolygon	1	W	a a	₩ 2	V	1	R Liquid	100D-4	122-DR-1	El-s 1	O O 는 O I E O I 표 O I E O I I	
	573757.75 151240.20	nogylod	61.0			20	9	4	Soil-Debris	1000-4	132-DR-2	\rightarrow	ABC	
French Drair	580490.19 147590.94	point				0.9 0.65		4 4	Liquid	1167-4	100-F-10		5 6 4 6	
i	280480.44 147850.00	nuio di	7 8166		Andreas aliana a may are	8		. 4	ping.	100F	100-F-19	•	5	
	580871.00 147790.78	point	7.51 77			666.0		4	Liquid	116F-4	100-F-23	_	Rp-dn	
l	580864.81 147825.23	point				0	9 Animal Waste	4	Liquid	116F-4	100-F-24			and the same of th
1	580925.06 148040.36	point		+		1.5 7.82		4	Lidnia	4 100	100-1-23		2 4	
Unplanned Release	580913.94.148056.19	polyaon	49.0	19.0		889.310		1 4	Liquid	100F-4	100-F-33		1952 Rp-dn 1971	
		2						-					 - -	
Laboratory	580600.56 147613.91		45.87	9.75	17.68	447.233	3	4 	Soil-Debris/Liquid	1001-4	100-1-36	Kp-s	1944 ABC 1973	-
												\rightarrow		
French Drain	580712.81 147677.92					0.999		4	Lidaid	4	100-1-37		1969 Kp-dn 1969	
Unplanned Release	580702.44 147672.64					0.999		4	Soil-Debris	100F-4	100-F-38	Rp-s 1	1969 Rp-dn 1969	
			2	ć		104 740			Diver	Divor	100 F.30	Diver 1	1044 Biver 1969	
rocess	***************************************			v i		rith						-		
French Drain	580490.19 147597.64	point	+			0.9 0.657	444	4.	Liquid	116F-4	100-F-9	Rp-s	1944 Rp-dn 1965	
The second second second second	5/9989.19 148050.38	polygon	1/44.0	٥	-			-	Liquid	116F-4	116-F-10	-		
	580450.88 147576.00	point			0.9144	0.9 0.83612736	9	H	Liquid	116F-4	116-F-11	+	Rp-dn	
	580963.44 148143.98		30.5	4.6		4.57			River/Liquid	River	116-F-16		River	
Trench	581147.88 147681.13	polygon	158.8	φ .	4.6	968.05		4 4	Liguid	11674	116-F-2	_	5	
	580387 63 147524 25	polygon	0.00	- 60	3.0	9.29		4	Liquid	116F-4	116-F-4		Rp-dn	
	580378.81 147504.56	polygon	3.0	3.0	2.7	9.29	C	4	Liquid	116F-4	116-F-5	<u> </u>	Rp-dn	
-	580482.50 147456.89	polygon	91.4	30.5	3.0	2787.09			Liquid	116F-4	116-F-6	_	P d	
French Drain	580355.13 147450.84	point	6.1	9.	5.1816	0.99		4 4	Liquid	116F-4	116-F-/		1960 Kp-dn 1965	
	580963.81 148107.72 E81005 56 147874 61	polygon	154.5	. 4 	3.0	35.232185,		1	New Constitution	116F-4	116-F-9		Ro-dn	
	580146.06 147239.50	polygon	182.9	152.4	6.1	2787.09	2 -	-	Soil-Debris	116F-4	118-F-1		Rp-dh	
ì	579919.44 147512.48	polygon	112.2	99.4	6.1	11148.36	2	Н	Soil-Debris	116F-4	118-F-2	\rightarrow	Rp-dn	
	580328.44 147495.78	polygon	53.3	15.2	9.4	812.902	2	4	Soil-Debris	116F-4	118-F-3			
	580303.13 147533.02	point	3.0	3.0	6. 6	9.25	0	+	Soil-Debris	116F-4	1.8-F-5	_	2 d d	
	580130.38 147112.30	polygon	121.9	61.0	5 5	7432.24	0 6	-	Soil-Debris	116F-4	118-F-6	-	Rpdn	
	580444.50 147501.94		4.88	2.44	2.44	11.90		4	Soil-Debris	100F-4	118-F-7		ABC	
	680422 60 147600 23	cocylon		1	,	4112 50		4 Reactor	tor Block/Soil-Debris	100F-4	118-F-8		ABC	
Bunal Ground	580353.31 147622.63	polygon	18.3	12.2	8.2	222.967	2	4	Soil-Debris	116F-4	132-F-5	Rp-s	1960 Rp-dn 1965	
	580881.63 147843.22	polygon				431.01	0	4 /	Soil-Debris	100F-4	141-C		ABC	
	582272.88 142762.97	point	2.4	2.4		9.0	b Low-level piutonium waste		ridnia			è	2	
	580915.00 147862.00	point	12.2	12.2		148.64	2	4	Liquid	tt	UPR-100-F-1	Rp-s	Rp-dh	
	580920.50 148035.77	point	3.0	3.0		İ		4 <	Soil-Debns	1	100-H-10	7 6 6	Rp-dn Ra-dn	
	577798.38 152505.78	polygon				0.8 0.45		4	Liquid	П	100-H-12	Ba-s	Ba-dn	
French Drair	577827.50 152514.66	polygon				1.2 1.167	2	4	Liquid	116H-4	100-H-13	Ba-s	1950 Ba-dn 1965	
	577790.06 152471.44	polygon	16.0	14.0		251.0		4 4	Soil Dahris	-	100-H-31	0 00 0 00 0 00 0 00	Ba-da	
	5////34 15/556.05	Julod				5						3	; }	-
										44011.4	100	0 00	1040 Dada da 1000 E	
Retention Basin	577879.38 152851.34		39.01	16.46	5.03	2452.540	5	4	רולמום	1	55-L-001		9	
				- 6	Ī	00 007			2010	30,00	100 1 24	Diver	1044 Biver 1060	
r Radioactive Process	#######################################	-	152.4	3.0		403.230	•	+	,	Į.	100		5	
Burial Grouns	578178 69 152578 89	vloa	100.0	15.8	4.6	1584.55	4	4	Soil-Debris	1	100-H-5		Ba-dn	
French Drair	577821.81 152540.80	polygon			-	ထ	·	4	Liquid		100-H-7		Ba-dn	
French Drair	577825.63 152554.09	polygon			-	0.9 0.65		4 4	Liquid	116H-4	100-H-8		1950 Ba-dn 1955	
French Drain	577799,44 152560.42 578088 60 152305 02	polygon	246.0	20.1	-	0	2	4	Liquid	1	116-H-1	Bas	Ba-dn	
Trench	577734.44 152407.89	point	9.1	3.0		27.87		4	Liquid	1	116-H-2	Ba-s	Ba-dn	
French Drair	577859,13 152493.09	point			4.572	0.9 0.65	7	4	Liquid	1	116-H-3	Ba-s	Ba-dh	And and a second of the second
Code	577712.81 152482.69	point	3.0	3.0	3.0	35 1173492		4 X	River	1	116-H-5	River 1	River	
Retention Basin	577879.38 152851.34	Alod	39.0	16.5	5.0	2452.64		4	Liquid	1	116-H-6	Ba-s	Ba-dn	-
Retention Basin	578086.50 152649.38	poly	194.5	86.0	7.3	16714.743	8	4	Liquid	- 1	116-H-7	Ba-s	Ba-dn	
g C	577628.50 152452.95 577555 13 152138 05	point	513.4	106.1	9.4.6	37.16	0	4 4	Soil-Debris	- !	1.8-H-1	Ba-s	Ba-dr	
Burial Ground	577338.50 152527.95	palygon	42.7	15.2		650.321		4	Soil-Debris	116H-4	118-H-2	Ba-s 1	1955 Ba-dn 1965	
Burial Ground	577840.38 152238.63	polygon	103.0	80.0	6.1	8210.00		4.	Soil-Debris		118-H-3	Ba-s	Ba-dn	
Burial Ground	577676.75 152487.30	polygon	45.7	5.0	3.0	18.0	कु स	4 4	Soil-Debris		118-H-5	Ba-s	Ba-dn	
Donal Gloune	577773 06 152521 80	nokygou	5	2	2	5759.98	- 6	4 Reac	tor Block/Soil-Debris	1	118-H-6	Ba-s	ABC	
French Drain	568684.75 146464.55	nogylod				0.5 0.16		4	Liquid		100-K-1	Eb-s	Eb-dh	-
	37 GC0244 ED 44C000 ZE					52 1815	٠.	4	bing	116K-4	100-K-14	Eb-s 1	1969 Eb-dn 1969	
rrench Urain	564541.50 146520.73				. •		·		i i					
Burial Grouns	569264 94 147015 03	nopylog	53.3	183	4 6	975.48	č	4	Soil-Debris	116K-4	100-K-2	Eb-s	1955 Eb-dn 1971	
French Drain	569192.06 146651.28	Topic Control			1.22 0	0.46 0.166	9	4	Liquid	116K-4	100-K-36	Eb-s 1	1963 Eb-dn 1963	
		-	•					-				_i		

Radioactive Process	C (1 C (1 X	S C I C	5	1902.9		a 4.6	99.900	W 4	Liquid	100K-4	100-K-56	Eb-s 195	1955 Eb-dn 1971	# IO#IO#) H
Process Unit/Plant	569234.56 146730.44		o o	0.0	6	3.1	7.306	4	Cement	100K-4	-	Eb-s 196	9 Eb-dn 1969		The state of the s
Process Unit/Plant Process Unit/Plant Unplanned Release r Radioactive Process	568697.19 146487.72 569239.06 146767.63 569254.06 147388.81 ########			19.4	4.91	Ø Ø	99 900 99 900 318 160 99 900	444	Cement Cement Soil-Debris River	100K-4 100K-4 100K-4 River	100-K-61 100-K-62 100-K-78 100-K-80	Eb-s 1960 Eb-s 1960 Eb-s 1969 River 1969	10 Eb-dn 1971 10 Eb-dn 1971 19 Eb-dn 1969 19 River 1969		
Trench	569261.06 147722.53 569797.50 147715.88	8 (569351,648,147 pol 244,796), (268750,756,147 732,450), (570247,303,148 265,777), (56993,517,147 (56963,899,147 (56963,899,147 (56963,899,147 (569437,899,147 (569437,899,147 (569837,899,147 (569837,899,147 (569837,899,147 (569837,899,147 (569837,899,147 (569837,899,147 (569837,899,147	uoB/lod uoB/lod	1219 1249.7	121.9	(g) (g)	14864 486 21520 989	4 4	ridniq Trdniq	116K4 118K4	116.K-1 116.K-2 116.K-2	EP-s - 19555	56 Eb-dn 1971		
Colb Colb Injection/Reverse Wel Retention Basin Process Unit/Plant	56901.56 146964.88 569249.88 146744.31 56902.00 146636.06 56913.00 146630.81 569165.19 146871.94 569165.13 146660.16	244.796) pol	polygon point polygon point polygon	4.9	101	7.0104 7.8 12.2 6.1 3.9 76.2	107.303011.2 116.746 24.248 24.248 27.870.912 99.900	Ž 4 4 4 4 4 4	River Liquid Liquid Liquid Liquid Liquid Soil-Debris Cernent	116K4 116K4 116K4 166K4 116K4 100K4	116-K5-1 116-KE-1 116-KE-2 116-KE-3 116-KE-4 116-KE-5 116-KE-5	River 1969 Eb-s 1955 Eb-s 1955 Eb-s 1955 Eb-s 1955 Eb-s 1965	98 River 1969 55 Eb-dn 1971 55 Eb-dn 1971 55 Eb-dn 1971 55 ABC 1974 54 ABC 1984		
Crib Injection/Reverse Wel Retention Basin Process Unit/Plant	568718.06 146478.16 568591.56 146470.45 568593.13 146668.14 568649.06 146576.28	& & &	point point polygon			7.8 12.2 3.9 76.2	116.745 5.388 13.759.312 99.900	4 4 4 4	Liquid Liquid Liquid Cement	116K4 166K4 116K4 100K4	116-KW-1 116-KW-2 116-KW-3 116-KW-4	Eb-s 1955 Eb-s 1955 Eb-s 1954 Eb-s 1955	5 Eb-dn 1971 5 Eb-dn 1970 4 Eb-dn 1970 5 ABC 1970		
Burial Grount Reactor Storage Reactor Storage French Drain	569452.31 146895.86 569184.31 146717.02 569267.75 146808.50 568644.25 146433.25 568726.44 146529.14 569419.31 146363.73	8 8 8 8 8	polygon nogylod nogylod nogylod	365.8 12.2 12.2	182.9 7.6 7.6	6.1	66890 189 5343.500 45.57.700 92.903 0.650	4 4 4 4 4 Reac	Soil-Debris Reactor Block/Soil-Debris Soil-Debris Reactor Block/Soil-Debris Soil-Debris Liquid	116K4 100K4 100K4 100K4 100K4	118-K-1 118-KE-1 118-KE-2 118-KW-1 118-KW-1 118-KW-2	Eb-s 1953 Eb-s 1955 Eb-s 1955 Eb-s 1955 Eb-s 1955	35 Eb-dn 1975 56 ABC 1971 55 Eb-dn 1971 56 Eb-dn 1971 56 Eb-dn 1971		
French Drain French Drain Unplanned Release Unplanned Release French Drain French Drain	569407.94 146376.88 568877.88 146028.83 570914.38 149306.38 571315.56 149307.34 571315.56 149307.36 57137.31 149446.73	8 8 8 8 8	polygon point polygon point	30.5	12.2	0.9 0.9	0.550 0.550 0.999 0.999 0.71.612 0.999 1.169	4 4 4 4 4 4	Liquid Liquid Liquid Liquid Liquid Liquid Liquid Liquid	116K4 1100K4 100N-4 116N-4 116N-4 116N-4	120-KE-3 120-KW-2 120-K-1 100-N-1 100-N-29 100-N-54 100-N-55	Ebs 1955 Ebs 1955 Ebs 1965 Ebs 1964 Ebs 1964 Ebs 1964 Ebs 1995	5 Eb-dn 1971 5 Eb-dn 1970 5 ABC 2000 5 Eb-dn 1993 1 G-dn 1987 7 Eb-dn 1997 7 Eb-dn 1997 75 Eb-dn 1997		
Onplanned retrease French Drair Radioactive Process Radioactive Process Radioactive Process Reactor Crib		9 (571737.021,150 polygon 105,953), (571315.717,149 782,670), (57140.081,149 735,544) (571408.083,149 706,327), (571408.083,149 706,327),	nopyi	38.1		3.7	0 995 99 900 99 900 99 900 19526 361 13759.312	Reactor	I ©	1160 1000 1000 1000 1160 1160 1160 1160	100.N-62 100.N-63 100.N-64 100.N-64 100.N-64		9 9 9 9 9 9 9 9 9 9 9 9 9 9 9 9 9 9 9		
Olb	571954.88 149610.30	(571552 288,149 745,912), (57176 286,149 705,384), 1507105,384, 1507105,953), (571737 021, (571737 021, (571955,532,149 681 940,190)	nogyi	76.2	73.2		5574.182		Liquid	4 N 9 1	116-N-3	Eb-s	53 Eb-dn 1991		

Pond 571325 56 149166.67 Surface Impoundment 571292.75 149210.33 French Drain 571276.38 149352.11 French Drain 571276.38 14937.17 Pond 570870.75 149317.34 Unplanned Releast 570870.75 149317.34 Unplanned Releast 571142.88 14933.77 Unplanned Releast 571142.88 149537.78 Unplanned Releast 571142.98 14959.37 Unplanned Releast 57140.94 14969.33 Unplanned Releast 57140.94 14969.33 Unplanned Releast 57140.94 14969.33 Unplanned Releast 571397.13 149528.12 Unplanned Releast 571398.33 149528.12 Unplanned Releast 571398.33 1495928.12 Unplanned Releast 571398.53 149570.23	571326.56.149166.67 571292.75.149210.33 571136.13.149352.11	nolýgou	42.67	21.34 4.57	269	594.188	4	Lidnid	100N-4	120-N-1 120-N-2	Eb-s 1977 Eb-dn 1991 Eb-s 1986 ABC 1988	
.	1136.13 149352.11					10.578	4	Liquid	1014-1		2	
	1136.13 149352.11					000			116N.4	120-N-3	1963	
			10.2	2.8 2.4		28.560	4	Lidnia	4-NOI-	5-N-021	10-dil 2061	
	571276.38 149242.17			1.2	2 0.9	0.650	4	Liquid	1	120-N-7	Eb-s 1963 Eb-dn 1987	
	1551.81 148677,50	polygon			200	20000.000	4	Liquid	100N-4	130-N-1	Eb-s 1983 Eb-dn	
	0870.75 149317.84	polygon	30.5	24.4	184	743.224	A 4	River		1908-NE UPR-100-N-1		11 1111 1111 1111 1111 1111 1111 1111 1111
	1142.88 149537.78	point	3.0			9.290	4	Liquid		UPR-100-N-10	Eb-s 1975 Eb-dr	
	1142.88 149537.78	point	9.0	0.9 18.3	6	0.557	4 .	Liquid		UPR-100-N-12	Eb-s 1979 Eb-dr	
	1411.69 149614.75 1068 31 140643 88	point	15.2	15.2		232.258	4 4	Liquid		UPR-100-N-30	Eb-s 1971	
	1410.94 149699.39	point	100	4		0.999	4	Liquid		UPR-100-N-31	Eb-s 1971 Eb-dn	
	1182.19 149521.22	point			6	0.999	4 4	Liquid	T	UPR-100-N-35	Fb-s 1972 Eb-dn	
	1397.13 149628.16	point		10.3	0	0.999	4	L'au		UPR-100-N-7	Eb-s 1985	
						2.323	4	Liquid	Ť	UPR-100-N-8	Eb-s 1975 Eb-dn	
	80	39 polygon	1423.7	243.8 1.5	5 34716	160.080	4	Liquid		216-A-25	El-s 1957 ELGIN	
	387.189), (575744.373,139 040.792), (672028.010.139,	<u> </u>					- VA - Addition					
	787.710), (574185.588,140	0;					-					
	350.604), (574748.483,140	9										
	458.853), (574889.206,140 047.507),	Q 9										
	(575127.354,139 (820.184), (576090.770,139 387,189)								,			
Pond	573191.88 141319.23	polygon	85.0	3.7 2.	2.4	7231.666 44.615	4 4	Liquid Sail-Debris	200G-4 200G-4	216-N-8 600-108	ABC A	
	39874.00 140328.19	polygon				555.000		Soil-Debris	2001-4	212-N 212-P	1945 ABC	
Storage	1483.38 140331.81	polygon				555,000	4	Soil-Debris	2001-4	212-R	1945 ABC	
	59885.63 140044.59 0820 13 140370 80	Point	152.4	İ		46.452	4 4	Liquid	2001-4	216-N-2	1947 El-dn	
	19818.31 140371.34	polygon	15.2		9.0	92.903	4 4	Liquid	2001-4	216-N-3 216-N-4	1952 El-dn 1944 El-dn	
Trench	10635.19 140373.53	hogylod	24.4			11.484	4	Liquid	2001-4	216-N-5	1952 El-dn	
	71642.56 139894.81	polygon	152.4	45./	æ.	111,484	1	Liquid	2001-4	216-N-7	1952	
ed Release	575195.94 135518.42	polygon	20.0	2.0	17	40.000 17326.417 Soil	4 4 So	Soil-Debris/Liquid	200A-4	200-E-103	1969 G-dn	
	******				100	100000,000	4	Glass	216A-4	200-E-106	Rpe-s 2010 Rp-dn 2035	
	75311.06 135601.03	polygon	114.6	34.8	.,	962.350		out-Deptile Tidana	- V007	200-1-107	cp 0907	
Unplanned Release 5	575262.51 136631.02		9.14	9.14		83.540		Soil-Debris	Z00A-4	Z00-E-113	no-dy 606/	
Unplanned Release 5 Unplanned Release 5	575178.35 135870.38 575211.66 136108.92		6.84	4.6		294.400 30.301	4 4	Soil-Debris Soil-Debris	200A-4 200A-4	200-E-124 200-E-125	Rpe-s 1969 Rp-dn 1969 Rpe-s 1969 Rp-dn 1969	
i	5113.52 135641.83	polygon	306.0	30.0 12.0		9180.000		Oement/Liquic	200A-4	200-E-136	1956 ABC	
French Drain Unplanned Release	574450.19 136348.50 574622.25 136331.13	point	150.0		1.2	- ×	4 4 So	Liquid Soil-Debris/Liquid	216A-4 200A-4	200-E-4 200-E-41	Rpe-s 1958 Rp-dn 1959 Rpe-s 1969 Rp-dn 1969	
									,			
Unplanned Release 5	575401.94 135508.25	polygon	94.0	0 0.36	0.0	26000.000	4 Atmo	Atmosphere/Soil-Debris	200A-4	200-E-42	Ba-s 1985 Ba-dg 1994	
Unplanned Release	575254.12 135762.75	noblydon	-			266.6	4	Soil-Debris	200A-4	200-E-44	Rpe-s 1969 Rp-dn 1969 Rps-s 1991 Rp-dn 1991	
	75137.25 135585.36	point				066.6	4	D 10 10 10 10 10 10 10 10 10 10 10 10 10	1-0007	1007		
Unplanned Release 5	574609.38 136349.23	point				066.6	4	Liquid	200A-4	200-E-56	Rpe-s 1949 Rp-dn 1957	
Unplanned Release	574657.31 136337.25	point				666.0	4	Liquíd	200A-4	200-E-57	Rpe-s 1957 Rp-dn 1957	
										1000	0000	
Injection/Reverse Well	575022.18 135683.83	point			9.0	0.292 Stormwater Runoff	4	Liquid	216A-4	200-E-61	E d.	-
Injection/Reverse Well	575099.00 135796.00	point				0.999 Steam Condensate	4	Liquid	216A-4	200-E-62	Rpe-s 1955 Rp-dn 1996	
Injection/Reverse Well	575075.00 135714.00	point			1.2	1.169 Steam Condensate	4	Liquid	216A-4	200-E-63	Rpe-s 1955 Rp-dn 1996	3
		<u></u>										

	:					· · · · ·														
															77 Surface G-dn Stabilization					
Ba-s 1955 Ba-dn 1996	Ba-s 1996 Ba-dn 1996	Ba-s 1955 Ba-dn 1996	Rpe-s 1955 Rp-dn 1997	Ba-s 1955 Ba-dn 1997	Ba-s 1955 Ba-dn 1997	Ba-s 1965 Ba-dn 1997	Ba-s 1955 Ba-dn 1996	Ba-s /955 Ba-dn 1997	Ba-s 1955 Ba-dn 1997	Rpe-s 1955 Rp-dn 1997	Rpe-s 1955 Rp-dn 1997	Rpe-s 1955 Rp-dn 1996	Rpe-s 1955 Rp-dn 1997	Rpe-s 1955 Rp-dn 1996	Rpe-s 1955 Rp-dn 1996 1997	Rpe-s 1997 Rp-dn 1997	Ba-s 1955 Ba-dn 1996	Ba-s 1969 Ba-dn 1969	Rpe-s 1949 ABC 1967 Rpe-s 1956 ABC 1956	Rpes 1977 Rp-dn 1989 Rpes 1977 Rp-dn 1989 Rpes 1953 Rp-dn 1988 Rpes 1955 Rp-dn 1955 Rpes 1955 Rp-dn 1955 Rpes 1956 Rp-dn 1987
200-E-65	200-E-67	200-E-68	200-E-69	200-E-70	200-E-71	200-E-72	200-E-73	200-E-74	200-E-75	200-E-76	200-E-77	200-E-78	200-E-79	200-E-80	200-E-81	200-E-82	200-E-84	200-E-85	201-C 202-A-WS-1	207-A-NORTH 207-A-SOUTH 207-A-SOUTH 210-M-POND 216-A-1 216-A-10
216A-4	216A-4	216A-4	216A-4	216A-4	216A-4	216A-4	216A-4	216A-4	216A-4	216A-4	216A-4	200A-4	216A-4	216A-4	216A-4	216A-4	216A-4	216A-4	200A-4 200A-4	2008-4 2008-4 2008-4 2008-4 2168-4 2168-4
Liquid	Liquid	Liquid	Liquid	Liquid	Liquid	Liquid	Liquid	Liquid	Liquid	Liquid	Liquid	Liquid	Liquid	Liquid	Liquid	Liquid	Liquid	Liquid	Cement/Liquic Soil-Debris	Liquid Liquid Liquid Liquid Liquid Liquid Liquid Liquid
4	. 4	4	4	4	4	4	4	4	4	4	4	4	4	4	4	4	4	4	4.4	4 4 4 4 4
1.131 Steam Condensate	9.990 Steam Condensate	1.131 Steam Condensate	1.327 Steam Condensate	0.636 Steam Condensate	0.292 Steam Condensate	0.636 Steam Condensate	0.636 Steam Condensate	0.636 Steam Condensate	0.636 Steam Condensate	1.767 Steam Condensate	1.131 Steam Condensate	0.999 Steam Condensate	0.636 Steam Condensate	0.999 Steam Condensate	0.999 Steam Condensate	1.478 Steam Condensate	0.636 Steam Condensate	0.999 Water	1040.514 Chemicals/Equipmen 9.990 Equipment	51 097 51 097 1. 167 450.580 83.613 1149.675
1.2		1.2	6.	6.0	6.0	6. 6.	6.0	60	6.0	5.1	1.2		0.9			1.52 1.37	0.90			3.0 2.1 3.0 2.1 3.0 4.6 13.7
	:								5 1 1 1 1 1 1 1 1 1 1 1 1 1 1 1 1 1 1 1										42.67 24.38	16.8 16.8 147.8 19.1 19.1 19.1 19.1 19.1 19.1 19.1 19
point	point	point	point	point	point	tuiod	point	point	point	point	point	point	point	point	point	point	puiod	point	polygon point	6 (574956,625,135 polygon polygon polygon polygon polygon polygon polygon 499 088). (57492,676,135 949 088). (57492,56,135 943,254).
575275.00 135620.00	575141.88 135614.28	575205.00 135555.00	574933.00 135719.00	575272.00 135601.00	575252.00 135602.00	575104.00 135513.00	575185.00 135607.00	575244.00 135552.00	574936.00 135614.00	575284.00 135903.00	575274.00 135645.00	575110.00 135736.00	575284.00 135658.00	575222.00 135656.00	575007.00 135717.00	575052.75 135814.66	574959.00 135624.00	#######################################	574591.78 136348.45 575159.13 135629.47	575568 25 136023 98 575568 38 135975.22 574457.06 136308:94 573374 56 136308:17 575521 69 136081.78 574978.25 135439:94
Injection/Reverse Well	Injection/Reverse Well	Injection/Reverse Well	Injection/Reverse Well	Injection/Reverse Well	Injection/Reverse Well	Injection/Reverse Well	Injection/Reverse Well	Injection/Reverse Well	injection/Reverse Well	Injection/Reverse Well	Injection/Reverse Well	Injection/Reverse Well	Injection/Reverse Well	Injection/Reverse Well	Injection/Reverse Well	Injection/Reverse Well	Injection/Reverse Well	Injection/Reverse Well	Process Unit/Plant Storage	

11 2				1982 AEAR RPE- 1982 AEAR RPE- 1982 ABAR RPE-
# #				7 7 7 7 7 6 6 6 6 6 6 6 6 6 6 6 6 6 6 6
41				A B B A R A B B A B B A B B A B B B B
O 10 ± 1 O 1± O1 1955 Rp-dn 1972	1956 Rp-dn 1969 1955 Rp-dn 1969 1955 Rp-dn 1956 1955 Rp-dn 1956 1956 Rp-dn 1956 1955 Rp-dn 1965 1955 Rp-dn 1969 1957 Rp-dn 1969 1957 Rp-dn 1991 1958 Rp-dn 1991 1958 Rp-dn 1991 1958 Rp-dn 1991 1958 Rp-dn 1991 1956 Rp-dn 1991 1956 Rp-dn 1981 1956 Rp-dn 1981	1964 Rp-dn 1966 1959 Rp-dn 1972 1955 Rp-dn 1972 1955 Rp-dn 1957 1965 Rp-dn 1966 1966 Rp-dn 1987	1937 Rp-dn 1989 1983 Rp-dn 1995 1966 Rp-dn 1956 1968 Rp-dn 1979 1978 Rp-dn 1974 1978 Rp-dn 1997 1978 Rp-dn 1997 1955 Rp-dn 1997 1955 Rp-dn 1997	1955 Rp-dn 1966 1955 Rp-dn 1966 1956 Rp-dn 1969 1956 Rp-dn 1956 1981 1956 Rp-dn 1956 1981 1956 Rp-dn 1956 1981 1956 Rp-dn 1956 1989 1956 Rp-dn 1956 1969 1956 Rp-dn 1956 1969 1956 Rp-dn 1956 1969 1956 Rp-dn 1956 1969 1956 Rp-dn 1957 1969 1957 Rp-dn 1957 1969 1957 Rp-dn 1957 1969 1957 Rp-dn 1957 1969 1957 Rp-dn 1957 1969
Rpe-s		A A A A A A A A A A A A A A A A A A A		X X X X X X X X X X X X X X X X X X X
216-A-15	216.4-16 216.4-17 216.4-18 216.4-19 216.4-20 216.4-20 216.4-23 216.4-23 216.4-26 216.4-26 216.4-26 216.4-26 216.4-26 216.4-26 216.4-26 216.4-26 216.4-26 216.4-26 216.4-26 216.4-26 216.4-30 216.4-30 216.4-30 216.4-30 216.4-30	216-A-31 216-A-32 216-A-33 216-A-35 216-A-36 216-A-36A	216.4-37-1 216.4-37-2 216.4-4 216.4-4 216.4-4 216.4-4 216.4-4 216.4-4 216.4-4 216.4-4 216.4-4 216.4-4 216.4-4	216-A-7 216-A-8 216-B-1-4 216-B-1-4 216-B-1-7 216-B-1-7 216-B-1-7 216-B-2 216-B-2 216-B-2 216-B-2 216-B-2 216-B-2 216-B-2 216-B-2 216-B-2 216-B-2 216-B-2 216-B-3 216-
216A-4	21644 21644 21644 21644 21644 21644 21644 21644 21644 21644 21644 21644 21644 21644 21644 21644 21644	216A-4 216A-4 216A-4 216A-4 216A-4 216A-4 216A-4 216A-4	2 16A4 2 16A4 2 16A4 2 16A4 2 16A4 2 16A4 2 16A4 2 16A4 2 16A4	21644 21644 21644 21648
R Liquid	רומהוק ר	Liquid Liquid Liquid Liquid Liquid Liquid Liquid Liquid	ridniq Fridniq	pinbij jinbij ji
M 4	4 4 4 4 4 4 4 4 4 4 4 4 4 4 4 4	4 4 4 4 4	4 4 4 4 4 4 4 4	444000000000000000000000000000000000000
5 Drainage from the 216-A-10 Process Condensate Sampler Pit	#4. The waste is acidic. Low in saft, neutral to basic Low in saft, neutral to basic Low in saft, neutral to basic Low in saft, neutral to basic			
A 0.79	16 1.1 0.894 Low in salt, n. 0.894 Low in salt, n. 0.894 Low in salt, n. 0.894 S79 1.6 58.064 1.0 59.4579 1.0 69.372744 Low in salt, n. 0.89372744 Low in salt, n. 0.897 1.167 1.0 0.9 1.167 1	65.032 1.8 2.026 2.026 607.028 1.8 404.646 810.967	1011,714 1300,643 1300,643 1600 37,161 140,599 1127,997 113,806 929,030	9 2290 780.385 780.385 594.579 594.579 594.579 64.515 64.5
13.4	5.1816 1.1828 1.	3.7	0 L G 8	4 4 4 4 4 4 8 8 8 8 8 8 8 8 8 8 8 8 8 8
*	24.4.4 7.6.7.6.7.6.7.6.9.9.9.9.9.9.9.9.9.9.9.9.	0.0 4.2 4.6 4.6 4.6 4.6 4.6 4.6 4.6 4.6 4.6 4.6	3.0 2.2 2.2 2.3 3.0 3.0 3.0 3.0 3.0 3.0 3.0 3.0 3.0 3	0 0 0 0 0 0 0 0 0 0 0 0 0 0 0 0 0 0 0
	18 24.4 6.1 6.1 1219.2 6.1 426.7	21.3 21.3 86.3 30.5 152.4	22.3.4 4.26.7 4.26.7 6.6.1 12.19 10.4.5 30.5 30.5	3.0 2.29.1 2.44.4 2.44.
point G	point point point point point point point polygou polygou point polygou point polygou point polygou point polygou point polygou point polygou	35 polygon polygon polygon polygon polygon 35 polygon 35	35 polygon polygon polygon polygon polygon polygon polygon polygon polygon polygon polygon polygon 35 35 35 35 35 35 35 35 35 35 35 35 35	35 polygon pol
s ()		(575789.401,135 661.305) (57576.467,135 (57756.467,135 (597.169) (597.169) (5900) (57578.000,135 (57578.000) (57578.000) (57578.000) (57578.000) (57578.000)	ro.	(575641.787.135 588.338). (575544.670.135 616.334)
675064.13 135527.72	575432.88 136039.22 575402.38 136036.16 575560.19 136275.81 575780.13 13627.81 575707.00 18248.50 575707.00 18248.50 575707.00 18248.38 575709.69 13553.84 575709.69 13553.84 575709.69 13553.84 575709.69 13553.84 575709.69 13553.84 575709.69 13553.84 575709.69 13553.84 575709.69 13553.84 575709.69 13553.84 575709.69 13559.77 57579.89 13859.50 575709.69 135507.75	575166.38 135483.80 57525.66 135730.81 57564.80 13558.78 57547.94 156210.16 57458.60 135596.73 575106.00 135396.03	57542.13 135678.91 57670.28 15525.66 575716.81 15528.60 575716.81 155528.60 57572.73 156187.77 575237.41 18618.47 57581.63 15564.77 575681.63 15564.73 575681.63 15564.73 575681.44 135648.02	57506,19 136043.56 575108,94 136044,02 573649.25 134404.89 57362.49,1362.20 57362.49,1362.20 57362.81 144385.50 57362.81 144385.50 57358.85 144385.30 57358.85 144385.30 57358.32 14440.32 57328.32 14440.32 57308.32 14440.32 57308.32 14440.32 57308.32 14440.3 57308.32 14440.3
French Drain	French Drair French Drair Tench Crib Crib Crib Crib Crib Crib Crib Crib	Orth Orth Prench Drair Ditch French Drair Orth Orth	Cnb Cnb Cnb Cnb Cnb Retention Basin Cnb Cnb Cnb	Crib Crib Crib Crib Crib Crib Crib Crib

Crib	574533.50 136299.98 574571 69 136304 64	polygon	15.2	3.0	3.0	46.452	*	M 4 4	F. Liquid	216A-4 216A-4		Rpe-s 19	0 0 = 1 1953 Rp-dn 19	O 1 世 C 1	ا ا ہ
45	574542 69 136292 39	point	6.4		6.0	18 581		4 4	Liquid	216A-4		Rpe-s 16	8 g	1955	1 1
Crib French Drain	574447.00 136281.13 575210.25 136475.59	polygon	5.0		3.7	- (6)	lon exchange waste from	4 4	p p p p p p p p p p p p p p p p p p p	216A-4 216A-4	216-C-7 216-C-8	Rpe-s 19	8 8 8 8 8	19984 1965 1965	ı
Taco O	474585 28 135478 14	CONTO	8 576			74.	271-CR		7	2164.4		Dro e 10	9	4082	1
Bunal Ground	574657.50	nogylod	86.3	86.3		16982.676			Soil-Debris	216A-4	218-0-9	Rpe-s 19	1985 Rp-dn 19	1986	
Storage Tunne	575259.13.135486.86	polygon	109.1	5.8	6.9	631.926	And the second s	Cen	Cement/Soil-Debris		1 1	Rpe-s 19	를 다 다	1964	
Storage Tunne	575277.31 135225.56 574600 001 125400 00	nogylod	514.5	10.4	6.7	5337.891		+		!		Rpe-s 16	유명	1996	-
Bunal Ground	574800.00 135200.00		174.0	70.07		12180.000		1.4		1.1	218-E-Melter	Rpe-s 20	를 들 등	2035	1 1
Bunal Ground	5/4382.72.135354.65	polygon	205.0	218.5	12.2	44/91.84			Giass/Soil Debris 2	216A_ILAW_C-		Kpe-s 20	Rp-dn	5035	
Burial Ground	574547.36 135354.65	polygon	205.0	218.5	12.2	44791.848	And the state of t	4	Soil-Debris 2	216A ILAW C-	218-E-LLW	Rpe-s 20	2008 Rp-dn 2035	9035	_
C	200000000000000000000000000000000000000				-	000007				1 4					
Single-Shell Tanl	5/4800.00 133400.00 575322.38 136043.30	polygon							E			Rpe-s 20	유	0861	1 1
Single-Shell Tan	575353.50 136043.38 575384.56 136043.47	polygon			F			_			ì	Rpe-s 16 Rpe-s 19	0 6 6	1980	-
Single-Shell Tan	575322.31 136074.38 676353 38 136074.45	polygon			15.24 22.9				1	1 1		Rpe-s 19	6 G	1975	1 1
Single-Shell Tanl Process Unit/Plant	575384.50 136074.55 575424.80 136030.79	polygon Polygon	6.10	4.88	1	410.433 29.729 E	quipment	2 2 2 1 1 1 1 1 1 1 1 1 1 1 1 1 1 1 1 1	Liquid/Salt Cake Cement/Liquid	241A-2 200A-2	241-A-106 241-A-431	Rpe-s 19	1957 G-dn 19 1955 ABC 19	0861	
Double-Shell Tank	575412.25 136389.28	polygon			16.764 22.9	410.433	Non-complexed waste from	2	Salt Cake	241A-2	241-AN-101	Rpe-s 19	1981 G-dn 20	2024	1
							PUREX, dilute non- complexed waste, low-level waste from B Plant,								
							decontamination waste from N Reactor, and dilute non-								
Double-Shell Tank	575379.63 136389.19	polygon			16.764 22.9	410.43	Non-complexed waste from	3	Salt Cake	241A-3	241-AN-102	Rpe-s 19	1981 G-dn 20	2024	
							Tank 241-SY-102, complexant concentrate waste, low-level waste from PUREX, complexant concentrate waste from	Arthurs Market and Market and an accommission							
Jack Hoto cities	ETECT ON 12COOD	000			16 764 22 0	440 400	Tank 241-AW-101		Sole Oslo	2414.2	241 AN 402	000	1081 0 45 2024	7600	1
COUNTY AND THE AREA	000000000000000000000000000000000000000	2			7		Tank 241-57-102, low-level waste from B Plant and dilute non-complexed waste from the 200-East Area single shell tanks, double-		0 0 0 0 0 0 0 0 0 0 0 0 0 0 0 0 0 0 0			2			
Double-Shell Tank	575412.13 136421.86	polygon		1	16.764 22.9	410.433		2	Salt Cake	241A-2	241-AN-104	Rpe-s 19	1981 G-dn 20	2024	
							double-shell sturry reed waste, low-level waste from PUREX.								
Double-Shell Tank	575379.56 136421.77	polygon			16.764 22.9	410.433	Non-complexed waste, double-shell slurry feed	2	Salt Cake	241A-2	241-AN-105	Rpe-s 19	1981 G-dn 20	2024	
Double-Shell Tank	575346.94 136421.67	polygon			16.764 22.9	410.433	waste Non-complexed waste,	2	Salt Cake	241A-2	241-AN-106	Rpe-s 19	1981 G-dn 20	2024	1
Double-Shell Tank	575346.81 136454.28	polygan			16.764 22.9	410.433	Non-complexed waste, complexant concentrate waste	m	Salt Cake	241A-3	241-AN-107	Rpe-s	1981 G-dn 20	5054	
Double-Shell Tank	575537.38 135879.66	polygon			16.764 22.9	410.433	Non-complexed waste, dilute	2	Salt Cake	241A-2		Rpe-s 19	1986 G-dn 20	2024	
Double-Shell Tank	575577.63 135879.77	polygon			16.764 22.9	410.433	Hanford facility waste, waste from PUREX, dilute non- complexed waste	2	Salt Cake	241A-2	241-AP-102	Rpe-s 19	1986 G-dn 20	,5054	
Double-Shell Tank	575537.50 135847.05	polygon			16.764 22.9	410.433	Non-complexed waste, waste from PUREX, dilute	2	Salt Cake	241A-2	241-AP-103	Rpe-s 19	1986 G-dn 20	2024	1
Double-Shell Tank	575577.69 135847.16	polygon			16.764 22.9	410.433		2	Salt Cake	241A-2	241-AP-104	Rpe-s 1986	ę.	2024	
							decontamination waste from N Reactor, dilute non-complexed waste								
Double-Shell Tank	575537.63 135796.45	polygan		-	16.764 22.9	410.433	Non-complexed waste, double-shell slurry feed	2	Salt Cake	241A-2	241-AP-105	Rpe-s 198	1986 G-dn 20	2024	
Double-Shell Tank	575577.88 135796.58	nogylod			16.764 22.9	410.433	Hanford Facility waste, non- complexed waste, dilute non- complexed waste.	2	Salt Cake	241A-2	241-AP-106	Rpe-s 198	1986 G-dn 20	2024	
Double-Shell Tank	575537.75 135763.84	polygon			16.764 22.9	410.433		2	Salt Cake	241A-2	241-AP-107	Rpe-s 19	1986 G-dn 20	2024	
Dairble Shall Tonk	474477 04 114743 07	nonhon		-	0 CC NAT A	110 123	waste, waste form PUKEX, dilute non-complexed waste		Sall Caba	2414.2	241-6D-10R	Dne e 1086	ייר יירי ט		
_															

8	10 21 30 1 30 1	1 0 I 00 C)		▼						
Double-Shell Tani	575338.88 135825.45	nogylog		410.433	7 2	Salt Cake	241A-2	241-AW-105	Rpe-s 1980 G-dn 2024	
Double-Shell Tanl	575371.50 135825.55	nobylod	16.764 22.9	410,433	7,0	Salt Cake	241A-2	241-AW-106	Rpe-s 1980 G-dn 2024	
Vingie-Vineii I ank	5/5422.19 150203.00	Lo Báro		waste concentrated just before reacting the sodium	٧		74			
Single-Shell Tank	575422.31 136172.78	nogylod	15.24 22.9	aluminate saturation 410.433 Concentrated complexant	8	Liquid/Salt Cake	241A-3	241-AX-102	Rpe-s 1966 G-dn 1980	
		-		from the evaporation of dilute complexed waste						
Single-Shell Tank	575394.75 136203.78	polygon	15.24 22.9	410.433 Concentrated complexant from the evaporation of	m	Liquid/Salt Cake	241A-3	241-AX-103	Rpe-s 1965 G-dn 1980	
Single-Shell Tanl	575394.88 136172.70	nopylog	22.	dilute complexed waste	2	Liquid/Salt Cake	241A-2	241-AX-104	1966	-
Double-Shell Tank	575312.19 136204.31	uoßkjod	16.764 22.9	410.433 Dilute complexed waster- including organic	6	Salt Cake	241A-3	241-AY-101	Rpe-s 1971 G-dn 2024	
				ethylenediaminetetra-acetic						-
				hydroxyethyk ethylenediaminetriacetic aci						
Double-Shell Tank	575312.31 136171.70	nolygon	16.764 22.9	410.433 Neutralized high-level waste	2	Salt Cake	241A-2	241-AY-102	Rpe-s 1972 G-dn 2024	
Double-Shell Tank	575412.44 136310.17	nolygon	16.764 22.9	410.433 Complexed waste, double-shell slury feed waste, non-	ю	Salt Cake	241A-3	241-AZ-101	Rpe-s 1976 G-dn 2024	
				complexed waste, water, evaporator waste, residual liquor, and complexant						-
Double-Shell Tank	575379.81 136310.09	uobkjod	16.764 22.9	410.433 Waste from PUREX, non-	က	Salt Cake	241A-3	241-AZ-102	Rpe-s 1976 G-dn 2024	
				complexed waste, complexant concentrate waste, complexed waste, residual liquor waste.						
Single-Shell Tank	575161.44 136504.28	nogylod	11.7348 22.9	410.433 Bismuth phosphate metal waste, tributyl phosphate waste, and PUREX coating	2	Liquid/Salt Cake	241A-2	241-C-101	Rpe-s 1946 G-dn 1970	
Single-Shell Tank	575182.94 136525.89	polygon	9.525 22.9	410,433 Bismuth phosphate metal	2	Liquid/Salt Cake	241A-2	241-C-102	Rpe-s 1946 G-dn 1976	
				waste, tirbutyl phosphate waste, PUREX coating waste, high-level waste, PUREX organic wash waste, supermariant containing variants waste.						
				wastes and coating wastes	. !	-				
Single-Shell Tank	575204,44 136547.50	polygon	11.7348 22.9	410.433 PUREX coating waste,	2	Liquid/Saft Cake	241A-2	241-C-103	Rpe-s 1946 G-dn 1979	
				intuty printed waste, coating waste, press, coating waste, B Plant high-level waste, B Plant waste fractionization low-level waste, PUREX studge supernatant, PUREX jow-						
			-	level waste, waste fractionization PUREX sludge PUREX organ						
Single-Shell Tank	575139.81 136525.77	nogvlod	11.7348 22.9	410.433 Metal waste, strontium- leached sluicing solids, and	7	Liquid/Salt Cake	241A-2	241-C-104	Rpe-s 1946 G-dn 1980	
		-	-	itssile material (including uranium-223) from PUREX thorium campaigns						
Single-Shell Tank	575161.31 136547.38	nogylod	11.7348 22.9	410.433 PUREX sludge supernatant enroute to B Plant, and	2	Liquid/Salt Cake	241A-2	241-C-105	Rpe-s 1946 G-dn 1979	
Single-Shell Tank	575182.81 136568.98	nogyjod	11.7348 22.9	Metal waste 410 433 Metal waste, and PUREX Plant fesion product waste	2	Liquid/Salt Cake	241A-2	241-C-106	Rpe-s 1947 G-dn 1979	
Single-Shell Tank	575118.25 136547.25	uobkjod	11,7348 22.9	410.433 Bismuth Phosphate First Cycle Waste, insoluble strontium leached, sluicing	2	Liquid/Salt Cake	241A-2	241-C-107	Rpe-s 1946 G-dn 1978	
Single-Shell Tank	575139.69 136568.86	nobylod	11.7348 22.9	solids. 410.433 Used as a primary settling tank for "In-Farm Scavenged	e o	Liquid/Salt Cake	241A-3	241-C-108	Rpe-s 1947 G-dn 1977	
				Uranium". On the ferrocyanide watch list			:			
Single-Shell Tank	575161.19 136590.47	uoßkjod	22	410.433 Used as a primary settling tank for "In-Farm Scavenged Uranium". On the ferrocyanide watch list	m or	Liquid/Salt Cake	241A-3	241-C-109		
Single-Shell Tank	575096.63 136568.73	nobílod	11.7348 22.9	410.433 Bismuth phosphate first cycle waste and B Plant	60	Liquid/Salt Cake	241A-3	241-C-110	Rpe-s 1946 G-dn 1976	
				decontamination waste. Used as a primary settling tank for "In-Farm Scavenged						
Single-Shell Tank	575118.13 136590.34	nobylod	11.7348 22.9	410.433 Bismuth phosphate first cycle waste and B Plant	က	Liquid/Salt Cake	241A-3	241-C-111	Rpe-s 1946 G-dn 1978	
				decontamination waste.						

•			-		-	•	· ·	-	2	^	s		1	# 10 #1 O #1	II.
Single-Shell Tank	575139.63 136611.95	polygon	 	ļ	11.7348 22.9	410.433	3 Bismuth phosphate first cycle waste and B Plant	3	Liquid/Salt Cake	241A-3	241-C-112	Rpe-s 19	1946 G-dn 1976		
							decontamination waste. Used as a primary settling								
			-	: \$	i	0,00	Uranium".	-	2750	2416.2	241_C_204	D. P. C.	247 G.dn 1977		
Single-Shell Tanl	575177.31 136617.45	polygon		- -	11.545824 6.1	29.18	29.186 Receiving metal waste	. 7	Liquid/Salt Cake	241A-2	241-C-202	Rpe-s	1947 G-dn 1977		
Single-Shell Tan	575156.50 136628.20 575155.69 136638.94	polygon		1	-	29.18	Receiving metal waste		Liquid/Salt Cake	241A-2	241-C-204	Rpe-s 16	F		
Process Unit/Plant	575229.55 136571.17	Polygon	9.75	7.92		77.29	5 Process Effluent		Liquid/Cement	200A-4	241-C-801	Rpe-s 18	1962 ABC 1976		
French Drair	574572.88 136394,56	point				0.999		4	Liquid	216A-4	2704-C-WS-1	Rpe-s 19	Rp-dn		
Process Unit/Plant Stack	####### ####### 576400 00 135600 00	line	62.0	3.0	4.3			4 4	Atmosphere	200A-4 200A-4	291-VTP	Rpe-s 20	2010 ABC 2035		
Stack	575230.00 136100.00						0	4 4	Soil-Debris	200A-4	296-A-13	Rpe-s 19	1955 Rp-dn 1988		
Injection/Reverse vvel Process Unit/Plant	575778.82 135834.13	polygon			10.0		7 Process Effluent	2	Cement/Liquid/Soil	200A-4	GTF	Rpe-s 18	1969 Rp-dn 1969		
Burial Grouns	576440 19 135888 02	nopylog	38	15.2	10.4	580.64		-	Soil-Debris/Cement	216A-4	GTFL	Rpe-s 19	1986 Rp-dn 1991		
Process Unit/Plant	572854.06 136354.66	point				99.900	6	4	Cement	200A-4	НММР	Rpe-s 18	R Pd		
Unplanned Release	575196.38 135977.20	point				0.999	Soil	4 4	Soil-Debris	200A-4	UPR-200-E-10	Rpe-s	1969 Rp-dn 1969		
Unplanned Release	5/5101.69 13655/.61	Tulod.				,		•	2			2	;)		
Unplanned Release	575200.69 135584.84	point				0.99		4	Liquid		UPR-200-E-114	Rpe-s	952 Rp-dn 1954		
Unplanned Release	575414.63 136173.56 575241.56 135518.59	point				0.999	50.00		ridag Cidago	200A-2 200A-4	UPR-200-E-115 UPR-200-E-117	Rpe-s	1972 Rp-dn 1972		
Unplanned Release	575401.88 136167.75	point				0.99	9 Process Effluent	2	soil-Debris/Liquid		UPR-200-E-119	Rpe-s	969 Rp-dn 1969		
						Č	A SAME ALL	-			1100 200 E 12	9	067 Br. dn 1057		
Unplanned Release Unplanned Release	575185.00.135993.50 574440.88 136294.16	point				666.0	999 Waler	1 4	Liquid	200A-4	UPR-200-E-141	Rpe-s	1984 Rp-dn 1984		
Unplanned Release	575491.00 136125.00	line	12.2	-		22.29	2.297 2.999 Process Effluent	4 4	Liquid		UPR-200-E-145 UPR-200-E-17	Rpe-s	993 Rp-dn 1993 959 Rp-dn 1959		
Unplanned Release	575568.50 135640.06	point				0.999	6	4 (Liquid		UPR-200-E-21	Rpe-s	Rp-dn		
Unplanned Release	575202.94 135599.42 575568.50 135640.06	point				0.999	3 Process Effluent	7 4	Liquid		UPR-200-E-29	Rpe-s	961 Rp-dn 1961		
Unplanned Release	575129.50 136053.91	point	4 1 1 1	6.0		0.99	9 Chemicals	4 -	Liquid	200A-4	UPR-200-E-33	Rpe-s	1964 Rp-dn 1964		
Unplanned Release Unplanned Release	575247.25 135610.08	point	7.9	7.9		57.02.7	7	1 4	Liquid		UPR-200-E-39	Rpe-s	Rp-dn		
Unplanned Release	575246.94 135608.09 575267 8R 135955 77	point				0.99	3	2	Liquid		UPR-200-E-40 UPR-200-E-42	Rpe-s	1972 Rp-dn 1972		
Unplanned Release	575699.31 136431.48	nogylod	30.5	30.5		929.03	9 Process Effluent	2 5	Pinbil	200A-2	UPR-200-E-56	Rpe-s	1979 Rp-dn 1979		
Unplanned Release	5/5121.25 136467.73	point	777	0.		66.0		2	Liquid		UPR-200-E-82	Rpe-s	Rp-dn		
Unplanned Release	575034.25 136505.58 575033 50 136368 04	point	6.1	6.1	6.1	37.16) Soil	2 2	Liquid Soil-Debris		UPR-200-E-86 UPR-200-E-99	Rpe-s	RP-da P-da		
Process Unit/Plant	575088 69 135746 95	point	3.66	3.05	2.44	11.14	0 000 leading mirrors havehorders	4 4	Cement/Liquic	200A-4	205-A LIPR-600-12	Rpe-s			
Unplanned Release	577060,44,134662.27	polygon				5	solution		2	1,007	1	2			
Burial Ground	572200.00 134320.00 570082 88 136496 39	Point				409300.000	0 Chemical Refease	4 4	Soil-Debris Liquid	216A-4 200T-4	US_Ecology 600-256	Rpe-s	1965 Kp-dn 2050 1995 Rp-dn 1995		
Burial Ground	#######################################					211676.58		4 4	Soil-Debris/Cement	2167-4	CS-Resin Ht M. store	Rp-s 20	2010 Rp-dn 2035		
Storage Bunal Ground	#######################################					211676.580	2 52	+	Soil-Debris/Cement	216T-4	ILAW-HLW-solid	Rp-s	Rodn		
Retention Basin	#######################################					2155.35		-	Liquid Soil-Debas/Cement	200T-4 216T-4	ILAW-liquid	Rp-s	2010 Rp-dn 2035 2010 Rp-dn 2035		
Bunal Ground Process Unit/Plant	575814.71 137537.73	polygan		-		06.66		4	Cement	200B-4	200_ETF	Ba-s	Ba-dn		
French Drain	573714.00 136369.00				0.3 0.6	6 0.292	2 Steam Condensate	4	Liquid	200B-4	200-E-100	Rpe-s 1	1945 Rp-dn 1998		
Unplanned Release	573560.58 136366.12		3.05	3.05	-	9.303		4	Soil-Debris	200B-4	Z00-E-11/		1969 Kp-dn 1969	:	
Unplanned Release	573751.71 137592.63		200	24.38		4876.000	.0	4	Soil-Debris	200B-4	200-E-121	E-s	1969 El-dn 1969		
Storage	573551.63 136317.22		44	20		880.000	0	4	Soil-Debris	200B-4	200-E-122	Rpe-s 1	1969 Rp-dn 1969		
Unplanned Release	#######################################		7.1	4.5		31.950	00	4	Soil-Debris	200B-4	200-E-123	Ba-s	1969 Ba-dn 1969		
Radioactive Process	575095.51 136952.84		4836	1		4836.000	0.	4	Liquid	216B-4	200-E-126	Ba-s	1945 Ba-dn 1995		
Sewer								<u> </u>			7000		1060 Da da 1060		
Radioactive Process Sewer	575535.49 138462.92		3804	~		3804.000	00	4	Liquid	716B-4	Z00-E-1Z1	N- B	606 Un-pg 606		
Unplanned Release	574077.56 137018.16				0.15	5 0.018	8	4	Soil-Debris	200B-4	200-E-128	Ba-s 1	1969 Ba-dn 1969		
									Ophyde	A BOOK	200.E.129	900	1969 Rp-dn 1969		
Unplanned Release	573638.29 136770.90			3.65		075.320	ρ.		Signal Si	1		2			
Unplanned Release	573521.51 136667.80	nogylod				666.0	0.	4	Soil-Debris	200B-4	200-E-130	Rpe-s 1	1969 G-dn 1969		
Stack	#######################################	point			61 4.3	3 14.522	2.	4	Soil-Debris	200B-4	200-E-137	El-s	1944 ABC 1998	AND ADDRESS OF THE PARTY OF THE	

15,000, 15,101, 15, 101, 15,	S	1 C = 1 C = 12 C) C = 2	9 200/00	35.	a .	→	v,	8	R L	716R-4	200-F-30	P 10 1	10 1 0 1 0 FLdn 1997	H H I I I I I I I I I I I I I I I I I I
Column C	French Drain	573650 136388	Polygon	?	0.9144 1.8	328 2.627		4	Liquid	200B-4	İ	Rpe-s 1969	Rp-dn	
Column C	Storage Tank	573569.38 137517.95	point	12.8	0			4	Liquid	2008-4	200-E-60	1977		
1982 1982														
1512 1544 15 15 15 15 15 15	Injection/Reverse Well	573643.00 136368.00	point			0.999	Steam Condensate	4	Liquid	216B-4		1945		
1981 1982	Injection/Reverse Well	573557.00 136368.00	point			0.636	Steam Condensate	4	Liquid	2168-4		1945		
1982 1982	Injection/Reverse Well	573412.00 136368.00	point				Steam Condensate	4	Liquid	2168-4		1945	.	
17.20 17.2	Injection/Reverse Well	573358.38 136368.30	point				Steam Condensate	4	Liquid	2168-4	200-E-91		,	
Fig. 15 Fig.	Injection/Reverse Well	573330.19 136401.39	point				Steam Condensate	4	Liquid	2168-4	200-E-92			
1992 1992	Injection/Reverse Well	573556.50 136375.53	point				Steam Condensate	4	Liquid	2168-4		Rpe-s 1945		
17.50.2.10.10.0.0.0.0.0.0.0.0.0.0.0.0.0.0.0.	Injection/Reverse Well	573277.50 136377.50	point			666.0	Steam Condensate	4	Liquid	216B-4		Rpe-s 1945		
1996 1996	French Drain	573433.30 136280.10	polygon				Steam Condensate	4	Liquid	216B-4				
97971 50 73 50 50 70 Proposition of the property of th	French Drain	573388.70 136446.23	nogylod				Steam Condensate	4	Liquid	2168-4	200-E-97			
1,11,11,11,11,11,11,11,11,11,11,11,11,1	French Drain	573467.20 136477.60	polygon		;	666.0	Water	4	Liquid	2168-4	200-E-98			
1,000,000 1,00	French Drain	573715.00 136369.00	nogylod			0.999	Steam Condensate	4	Liquid	200B-4	200-E-99	Rpe-s 1945		
797451 6 10325 5 Control (4.3) 4.3 4.4 1.0 2.0 2.0 2.0 4.4 1.0 2.0 2.0 3.0 </td <td>Retention Basin</td> <td>573876.81 137079.11</td> <td>nobylod</td> <td>37.</td> <td></td> <td>2811.060</td> <td></td> <td>4</td> <td>Liquid</td> <td></td> <td>207-B</td> <td>1945</td> <td></td> <td></td>	Retention Basin	573876.81 137079.11	nobylod	37.		2811.060		4	Liquid		207-B	1945		
777.26.0 (1771.0.0.0) Part (1771.0.0.0.0.0.0.0.0.0.0.0.0.0.0.0.0.0.0	e de de	573473.44 136339.66 573450.56 136339.58	point point	4 4	~ ~	18.209		4 4	Liquid		216-B-10A 216-B-10B	1949		
7777200 (1982) 1982 (1982)	French Drain	573851.00 137419.30	point				ow in salt and	4	Liquid		216-B-11A%B	1951		
1,000,000,000,000,000,000,000,000,000,0	Orib Franch Drair	573128.00 136600.14 573571 50 136392 30	polygon	89	ici ici			4 4	Liquid	216B-4 216B-4	216-B-12 216-B-13	1952		
1,14,15,10	Ditch	574584.40 137061.50 574416 BD 137088 9D						4 4	Liquid	200B-4 200B-4	216-B-2-1 216-B-2-2	1945	-4.	
1,1,1,1,1,1,1,1,1,1,1,1,1,1,1,1,1,1,1,	Ditch	574515.80 137011.90				7432.243		4 (Liquid	200B-4	216-8-2-3	1970	1 1	
1944 1973 1944	Trench	573441.10 137274.20 573441.10 137289.50				234.116		7 7	pinbi]	216B-2	216-B-36	1954	++	
Fig. 1985 Fig.	Trench	573441,10 137316,90 573441,10 137344,30				234.116		2 2	Pidniq	2168-2	216-B-38	1954	-+	
573440 to 174300 line 768 3.0 23416 2 Liquid 216B-2 216B-40 Els 1854 Elvfl 1894 Annion 573440 to 174300 ine 768 3.0 23416 2 Liquid 216B-2 216B-40 Els 1856 Elvfl 1894 57344 to 174400 ine 768 3.0 232 16 3 144id 216B-2 216B-40 Els 1896 Elvfl 1895 57344 to 174400 point 22.9 4.3 522.86 3 144id 216B-4 Els 1896 Elvfl 1895 57354 to 174400 point 22.9 4.3 522.86 3 144id 216B-4 Els 1896 Elvfl 1895 57352 to 174400 point 22.9 4.3 522.86 3 144id 216B-4 Els 1896 Elvfl 1895 57352 to 174400 point 22.9 4.3 522.86 3 144id 216B-4 Els 1896 Elvfl 1895 57352 to 174400 point 22.9 4.3 <	Trench Injection/Reverse Wel	573441.10 137377.80 573554.06 136391.08	-		33.0			24	Liquid	216B-2 266B-4	216-B-39 216-B-4			
5/334500 (37000 0) Ine 76 8 3.0 2.3416 2.2 1 kmid 2 kmid 2 kmid 2 kmid 2 kmid 2 kmid 2 kmid 2 kmid 2 kmid 2 kmid 2 kmid 2 kmid 3 kmid	Trench	573440.00 137403.00 673440.00 137430.00						2 2	Liquid	216B-2 216B-2	216-B-40 216-B-41			
5/38248 Point (15.6) 2.2.9 (15.8)	Trench	573345.00 137060.00				234 116		2 5	Liquid	2168-2	216-B-42 216-B-43			
5/324248 137661 83 point 22.9 4.3 522.56G 3 Liquid 2708-4 1955 195	8 ge 0	573624.88 137639.92				522.580		0 60	Pinb	216B-3	216-B-44	1954		
573562.3 137613 89 point 22.9 4.3 52.26G 3 Liquid 216B-3 216B-4 Els 1955 El-dn 1955 1955 El-dn 1955	Grib Grib	573624.81 137665.83 573624.75 137691.64				522.58G 522.58G			Liquid	2168-3	216-B-46	1955		
573826 19 17665 63 point 22 9 22 9 4 3 522.56 G 3 22.56 G 3 22.56 G 4 3 15 G 1 4 0 0 0 0 0 0 0 0 0 0 0 0 0 0 0 0 0 0	C C	573582.31 137613.89 573582.19 137639.80				522.580 522.580		m m	Liquid	216B-3 216B-3	216-B-47 216-B-48			
57386.31 137691 50 point 22.9 4.3 1.5 7.624 High saft, neutral to basic 4 Liquid 216B-3	Crib Injection/Reverse Wel	573582.19 137665.63 573781.06 136732.14			4.3	ļ <u>l</u>		2 3	Liquid	267B-2	216-B-49 216-B-5			
573691.50 Polygon 228.6 3.0 696.773 Polygon 216B-3 216B-	Crib	573582.13 137691.50		22.	4.3		3 3 3 3 3 3 3 3 3 3 3 3 3 3 3 3 3 3 3 3	4.0	Liquid	2168-4	216-B-50			
573631 50 136495,38 polygon 228.6 3.0 4 Liquid 216B-4 216B-45 El-s 1967 El-dn 573488.50 137578.56 100 ygon 105.0 64.0 15 6720 000 yaste storage tank 4 Liquid 216B-4 216B-4 216-B-57 El-s 1967 El-dn 573833.00 138617.61 polygon 12.9 6.1 3.7 743.224 4 Liquid 216B-4 216-B-59 El-s 1967 El-dn 573828.00 138647.65 138490.00 point and a second and	French Drain	573866.31 137611.94	point			-		2	רולמום	2-9017	10-0-0			
573833 00 138647.61 polygon 121.9 6.1 3.7 743.224 Onth Color of the Color o	Corb	573091.50 136495.38 573498.50 137578.55	polygon	i		696.773 6720.000	Waste storage tank condensate from the In Tani		Liquid	2168-3 2168-4	216-B-55 216-B-57			
573828 00 136645,86 polygen 40.0 30.0 3.0 1200 000 4 Liquid 21684 216-8-598 El-s 1914 El-dn 573472.63 136403,03 point 48.8 23.0 0.2 0.018 4 Liquid 25684 216-B-6 El-s 1945 El-dn 573380.00 136480.00 line 4.9 12.2 2.4 4,670 4 Liquid 216-B-6 El-s 1957 El-dn 573380.00 136480.00 line 2.0 <td< td=""><td>Trench</td><td></td><td>polygon</td><td></td><td></td><td>743.224</td><td>Solidification (ITS) #2</td><td>4</td><td>Liquid</td><td>216B-4</td><td>216-B-59</td><td>1967</td><td>퉏</td><td></td></td<>	Trench		polygon			743.224	Solidification (ITS) #2	4	Liquid	216B-4	216-B-59	1967	퉏	
573380.00 136480.00 line 4.9 12.2 24 4.670 4 Liquid 21684 216-8-60 Els 1967 El-dn 316-8-60 Els 1967 El-dn 316-8-60 Els 1973 El-dn	Retention Basin		polygon		3.0	-		4 4	Liquid	216B-4 266B-4	216-B-59B 216-B-6	1974	투투	
10. 10. 10. 10. 10. 10. 10. 10. 10. 10.	Crib	1 1	iii e		12.2			4	Liquid	2168-4	216-B-60	1967	투	

	g Tank Ground Ground Ground		P	7.074	`-			4	lionid	100	216-B-63	200	700		
		(573987,626,13 040,299), (574148,745,1? 138,194),			<u>v</u>		107:070		5 5 1			-			
		040.299), (574148.745,13 138.194),	37											-	
Column C		138.194),	21												
Column C															
The control of the		(574825,853,13	92		-			_					-		
Column C		(674870 721 13	ŗ												
Colored Miles Colored Mile		066.813).													-
Column C		(574128.350,15	25											-	
The control of the		285.037),													
Colored Colo		(5/3934,599,1,	/6					-							
1979 1979		37392.94	point	3.7	3.7	1.2	13.376	2		216B-2	216-B-7A%B		두	7	- +
1985 1985		8 137504.94	polygon	3.7	3.7	2.1	13.376	2		216B-2	216-B-8		Ę.	3	
1985 1985		5 136850.03	polygon	59.1	19.5		7			216B-2	216-8-9	_	는 다		
1975 1975		0 137594.50	polygon	12.6	1.9	2.8	ĕ			7-9917	Z16-BY-201		5		
Column C	Srounc						241-BY	Tank Farm and the						-	
Column C	Srounc						W HB	ste Line, includes							
Column C	Srounc						ninate,	sodium, aldminum,							
1,12,10, 10, 10, 10, 10, 10, 10, 10, 10, 10,	Sround	, coote	-	746.9	6173		376		Soil-Debrie		218-E-10	۲	E	80	
1971 1972	Stoung	11 13/25/.51	nogyiod	362.4	17.7	1	4414 753	4	Soil-Debris	1	218-E-12A	+	두		
1975 1975		1 135003.18	polygon	1258 8	698.0		878649 081	4	So	ļ.,	218-E-12B	+	튭	8	
1985 1985	Prount	0 137077.88	nopylod	164.9	134.4		22164.901	4			218-E-2	-	튭	53	
1979-1971-1979-1979-1979-1979-1979-1979	Bround	3 136989.91	polygon	97.5	14.0		1367.533	4	Soil-Debris	216	218-E-2A		두	09	-
1979 1979	Srounc	0 136890.73	polygon	237.7	61.0		14492.875	4	Soil-Debris	2 1	218-E-4		- - - - - - - - - - - - - - - - - - -	9 :	
Column C	Srounc	3 137079.63	polygon	102.0	63.1	1	6432.746	7	Soll-Debns	, ,	218-E-5	1	5 5	o o	
1985 1985		14 137087.56	polygon	9.00	30.5		27.000	*	Soil Debus	1	218-F-7		- -	25	
1979-1971-1979-1979-1979-1979-1979-1979		14 136362.23	point	424.0	15.1	-	4273 540	7	Soil-Debris	10	218-E-8	+	듬금	66	
1985 1985		5 137078 23	nokoon	130.1	30.5	+	3966 960	4	Soil-Debris	2	218-E-9	÷	El-dn	899	
1985 1985		0 136630 00	100				5590.000	4	Cement	200B-4	221-B	-	ABC	35	
1985 1985		8 136464 95	point				4.670	4	Liquid	216B-4	221-B_SDT	-	타라	50	.
1985 1985		5 136464 91	point	5.39		1	. —	4	Soil-Debris	200B-4	221-B-WS-2	-	ABC	52	-
1979 1978 1978 1978 1979	1	4 136393.42	nopylod	0.09				*		200B-4	224-B	•	ABC	9,	- -
1777 1772	ĺ	4 137268.00	polygon			i .		2		2418-2	241-B-101	` †	년 연	74	
1781 1782 188 1892 1		1 137298.48	polygon				410.433	2	Liquid/Salt Cake	2418-2	241-B-102	+		98	
17.10.1.0.0.0.0.0.0.0.0.0.0.0.0.0.0.0.0.		5 137328.95	polygon				5	2	Liquid/Salt Cake	2418-2	241-B-103	+	5		
1788.13 (17728) Opportuge (17728) Opportuge (17728) 2.2. (According 10.24)		4 137267.94	nolygon			- 1	9		Liquid/Salt Cake	2418-2	241-8-104	-	- - - - - -	2	
17.10.2.2.2.2.2.2.2.2.2.2.2.2.2.2.2.2.2.2.		8 137298.39	polygon			- 1	0	2	Liquid/Salt Cake	2418-2	241-8-105	-	٠. ا ا	7	
17.10 17.1		11 137328.86	polygon			- 1	5 ;	2	Liquid/Saft Cake	2418-2	241-6-106		5 6	, ,	
1,2,2,2,2,2,2,2,2,2,2,2,2,2,2,2,2,2,2,2		0 137267.84	polygon	-			9	2	Liquid/Saff Cake	2416-2	241-0-107	÷	5 6		
STATEON STATEON STATE STATEON STATE		18 137298.33	polygon				6.	2	Liquid/Saft Cake	2416-2	241-6-108	-	5 6	,	-
STATION OF TAXADATA Displayers STATION OF TAXADATA STATION		11 137328.78	polygon					2	Liquid/Salt Cake	2418-2	241-B-109	- -	5 6		
1. 1. 1. 1. 1. 1. 1. 1.		50 137267.75	polygon					7	Liquid/Salt Cake	241B-2	241-B-111	÷	5 6	- 92	
11		14 13/298.23	polygon			- 1		2	Liquid/Salt Cake	241B-2	241-B-112	÷	G-dn	4	
11.5 6.1 29.16 29.10		4 137350 43	polydou				29 186	2	Liquid/Saft	241B-2	241-B-201		6-d		-
17.7.7.7.8 (17.7.7.9.4) Polygon 11.5 (6.1) 29.16 LiquidSali Calet 2418-20, 2418-304 Eb.1 (20.1.0		6 137359 42	polygon				29.186	2	Liquid/Salt	241B-2	241-8-202	-	g-dn	7	
11,27,27,25 17,27,	i	8 137359.34	polygon					2	Liquid/Salt	2418-2	241-B-203	÷	Fg		
61 2016 States 2016 States	i	6 137359.42	polygon				29.186	2	Liquid/Salt Cake	2418-2	241-B-204	-	등 ()		
57.5556.1 (17747) 59.0000-1 57.555. (17757) 57.555. (17757		36707.	point	5.8			23	2		2418-2	241-8-361	_	5 E	75	
573265 13 1737 13 (1990) Polygon 8.5 22.9 (10424) 2. Lighted and Care (1992) 2. Lighted and Care (1992) <td></td> <td>15 137316.91</td> <td>polygon</td> <td></td> <td></td> <td>- 1</td> <td>2 3</td> <td></td> <td>Liquid/Sall</td> <td>2416-2</td> <td>241-67-101</td> <td>_</td> <td>5 6</td> <td></td> <td></td>		15 137316.91	polygon			- 1	2 3		Liquid/Sall	2416-2	241-67-101	_	5 6		
579256 (17377 RB) Changes (1852) 20.223 20.203 20.223		13 137347.39	polygon			- 1		7	Liquid/Sall	241B-2	241-BX-103	÷	6		
CFAREACO (1771) Composition CASA (1771		37377	polygon					2	liquid/Salt	2418-2	241-BX-104		ę	30	
1,000,000 1,00		37310	polygon				2 5		Salt	2418-2	241-BX-105		P-G	08	
\$5.22.99. \$10.43.33 \$2.2.90 \$10.40.33	i	37377	polygon			1		2	0	2418-2	241-BX-106	+	G-d		
575.88 19 137247 2 polygon 9.5 2.9 410.433 2 Liquid/Salf Cark 241.BX-119 E18 1990 G-n 575.88 19 137247 2 polygon 9.5 2.9 410.433 2 Liquid/Salf Cark 241.BX-119 E18 1990 G-n 575.86 18 13737 6 polygon 9.5 2.9 410.433 2 Liquid/Salf Cark 241.BX-110 E18 1990 G-n 575.86 13737 6 polygon 1.5 2.9 410.433 2 Liquid/Salf Cark 241.BX-110 E18 1990 G-n 575.86 1374 6 polygon 1.2776 2.29 410.433 2 Liquid/Salf Cark 241.BX-110 E18 1950 G-n 575.86 1374 8 polygon 11.2776 2.29 410.433 2 Liquid/Salf Cark 241.BX-110 E18 1950 G-n 575.86 1374 8 polygon 11.2776 2.29 410.433 2 Liquid/Salf Cark 241.BX-110 E18 1950 G-n 575.86 1374 8 polygon 11.2776 2.29 410.433 2 Liquid/Salf Cark 241.BX-110 E18 1950 G-n 575.86 1374 8 polygon 11.2776 2.29 410.433 2 Liquid/Salf Cark 241.BX-110 E18 1950 G-n 575.86 1375 0 polygon 11.2776 2.29 410.433 2 Liquid/Salf Cark 241.BX-110 E18 1950		37316	polygon					2	Liquid/Salt C	241B-2	241-BX-107	-	Ę.	7	
573667 81 137316 67 polygon 9 5 22.9 410.433 2 Liquid5al Cake 2419-2 24.1427.10 E1-9 90.0-0-0-0-0-0-0-0-0-0-0-0-0-0-0-0-0-0-0	i	9 137347.25	polygon						Liquid/Salt C	241B-2	241-BX-108		등 (74	
5736576 17700 2.9 4104433 2 LiqquidSalt Cake 241B-2 241B-1 2 241B-1 241B-1 2 241B-1 2 241B-1 2 241B-1 2 241B-1 <t< td=""><td></td><td>13 137377.69</td><td>polygon</td><td>4</td><td></td><td></td><td>9</td><td>2</td><td>Liquid/Salt</td><td>2418-2</td><td>241-07-109</td><td>, ,</td><td>5 {</td><td>77</td><td></td></t<>		13 137377.69	polygon	4			9	2	Liquid/Salt	2418-2	241-07-109	, ,	5 {	77	
5/35657/5 6/37657/4 <t< td=""><td></td><td>31 137316.67</td><td>palygon</td><td></td><td></td><td>- 1</td><td>410.433</td><td>7</td><td>Liquid/Sall</td><td>2416-2</td><td>241-BX-111</td><td>-</td><td>5 6</td><td>72</td><td></td></t<>		31 137316.67	palygon			- 1	410.433	7	Liquid/Sall	2416-2	241-BX-111	-	5 6	72	
57/580/58 100 year 11.2776 2.9 410 433 2 Liquidishi Care 241B-2 241B-2 <th< td=""><td></td><td>75 137347.16</td><td>polygon</td><td></td><td>-</td><td></td><td>410.433</td><td></td><td>Liquid/Saft</td><td>2418-2</td><td>241-BX-112</td><td><u> </u></td><td>-FP-0</td><td></td><td></td></th<>		75 137347.16	polygon		-		410.433		Liquid/Saft	2418-2	241-BX-112	<u> </u>	-FP-0		
5756565 517490 70 70 70 70 70 70 70		37371	polygon		-		410 433	2	Liquid/Salt	241B-2	241-BY-101	÷	G-d	7.1	
57,0505, 56 57,0505, 57 57,0505, 57 57,0505, 57 57,0505, 57 57,0505, 57 57,0505, 57 57,0505, 57 57,0505, 57 57,0505, 57 57,0505, 57 57,0505, 57 57,0505, 57 57,0505, 57 57,0505, 57 57,0505, 57 57,0505, 57 57,0505, 57 57,0505, 57 57,0505, 57	İ	37400	polygon				2		Liquid/Salt	2418-2	241-BY-102	i-	G-da	17.1	
573628 63 137466 61 Polygen 112776 22.9 410.433 2 Liquidisal Cake 241B-2 2 24.48Y-106 Els 1950 G-dn Flat State Cake 241B-2 2 24.48Y-106 Els 1950 G-dn Flat State Cake 241B-2 2 24.48Y-106 Els 1950 G-dn Flat State Cake 241B-2 2 24.48Y-106 Els 1950 G-dn Flat State Cake 241B-2 2 24.48Y-106 Els 1950 G-dn Flat State Cake 241B-2 2 24.48Y-106 Els 1950 G-dn Flat State Cake Cather Cake Cather Cake Cather		5 137530 86	napylog		=======================================		10	2	Liquid/Salt	241B-2	241-BY-103		- F	73	
573628 66 137499 67 112776 22.9 410.433 2 LiquidSalt Cake 2418-2 24.18-7.106 Els 1951 G-dn 1950		33 137468.61	polydon		<u> </u>	1	10	2	Liquid/Salt	241B-2	241-BY-104		- -		
573628 50 13753077 polygon 112776 229 410.433 2 LiquidSalt Cake 241B-2 241B-7108 Els 1953 G-dn 190ygon 112776 229 410.433 2 LiquidSalt Cake 241B-2 241B-7108 Els 1953 G-dn 241B-7107 Els 1950 G-dn 190ygon 112776 229 410.433 2 LiquidSalt Cake 241B-2 241B-7108 Els 1950 G-dn 241B-7108 Els 1950 El-dn 241B-7108		137499	polygon				10	2	Liquid/Salt	241B-2	241-BY-105	Ξ	-6-6 -6-0	74	
673597.56 137468.52 polygon 11.2776 22.9 410.433 2 Liquid/Salt Cake 241B-2 241-B-710 Ess 950 G-700 573597.56 137468.52 polygon 11.2776 22.9 410.433 2 Liquid/Salt Cake 241B-2 241-B-710 Els 1951 G-40 57356.50 137468.42 polygon 11.2776 22.9 410.433 2 Liquid/Salt Cake 241B-2 241-B-710 Els 1951 G-40 57356.50 137468.42 polygon 11.2776 22.9 410.433 2 Liquid/Salt Cake 241B-2 241-B-710 Els 1951 G-40 57346.51 13750.65 point 11.2776 22.9 410.4433 2 Liquid/Salt Cake 241B-2 241-B-711 Els 1951 G-40 57342.75 1366.51 13750.65 point 11.2776 22.9 410.433 2 Liquid/Salt Cake 241B-2 241-B-711 Els 1954 G-40 57342.75 1366.52 point 2 Liquid/Salt Cake 241B-2 241-B-711 Els 1954 Els 195		50 137530.77	polygon				9	2	Liquid/Salt	2418-2	241-BY-106	-	9 9		
673597 50 137489 58 Polygon 11 2776 2.9 4104433 2 LiquidSali Cake 24 HB-2 24 LHB-2 24 LHB-2 24 LHB-2 24 HB-2 24 HB-2 <td></td> <td>137468</td> <td>polygon</td> <td></td> <td>-</td> <td></td> <td>0</td> <td>2</td> <td>Liquid/Salt</td> <td>241B-2</td> <td>241-BY-107</td> <td></td> <td>5</td> <td>(4</td> <td></td>		137468	polygon		-		0	2	Liquid/Salt	241B-2	241-BY-107		5	(4	
57359.7 8.1 37530, 67 Polygon 11,2776 2.9 410,433 2 LiquidSali Cake 241B-2	!	137499	polygon		1		õ	2	Liquid/Salt	241B-2	241-BY-108		5	7)	-
57366.6 to 137468.42 polygon 11,2776 2.9 4 10,433 2 LiquidSalt Cake 241B-2 241-B7-110 Els 1951 G-dn 67366.6 st 137468.42 polygon 11,2776 2.2.9 410,433 2 LiquidSalt Cake 241B-2 241-B7-112 Els 1945 G-dn 67346.5 st 13750.6 s		137530	polygon		-		0.	2	4	241B-2	241-BY-109	+-	Ę :	6	
67/3566.38 137480.52 Polygon 11.2776 22.93 410.4433 2 Liquid/Sail Cake 241B-2 24.1B-2 2		50 137468.42	polygon		-	- !	9	2	Liquid/Salt Cake	2418-2	× 13	+	F 4	77	
773566.23 17350.56 Polygon 11,2776 22.9 4 Lighted Sall-Lake 2 Lighted Sall-Lake 3 Lighted Sall-Lake 3 Lighted Sall-Lake		38 137499.52	polygon		=		0	7	Liquid/San Cake	7-9147	241-01-111	+) 5 6	75	
573422 75 154455.22 point 0.83 4 certification of the control of th		31 137530.58	polygon		=		9	7	Cloudy San Cake	ĺ	P DI ANT FILTE	, ,	080	98	
573496 at 18643.34 point 20849 4 Liquid 2000-2 UPR-200-E-106 E-18 1952 E-dram 573496 at 18643.34 point 27349.34 4 Liquid 2000-2 UPR-200-E-106 E-18 1962 E-dram 57346 at 18726.25 point 0.999 Chemicals 4 Soli-Debris 2000-2 UPR-200-E-106 E-18 1969 E-dram 57316 at 18726.25 point 27340.44 2 Liquid 2000-2 UPR-200-E-106 E-18 1969 E-dram 5732 at 18726.27 point 0.999 Process Effuent 4 Liquid 2000-2 UPR-200-E-106 E-18 1969 E-dram 5732 at 18726.14 point 15.2 Liquid 2000-2 UPR-200-E-106 E-18 1969 E-dram 5732 at 18726.14 point 15.2 Liquid 2000-2 UPR-200-E-116 E-18 1966 E-dram 5732 at 18726.14 point 15.2 Liquid 2000-2 UPR-200-E-116 E-18 1966 E-dram		75 136465.22	point			0.8	0.493	4	Cemenveldula	i	100 200 E 4	2	2 -	48	
S73656.25 373461.55 Doint 2008-4 O.999 Chemicals 4 Soli-Defins 2008-4 O.87200-E.106 E.s. 955 E-dn S7384.54 37245.00 Doint 2008-4 O.899 Chemicals 4 E-dn S7384.55 37256.25 37256.25 37256.25 O.899 Chemicals 4 E-dn S7385.85 37256.25 37256.25 37256.25 O.899 Chemicals 4 E-dn S7385.85 37256.25 37256.25 37256.25 O.899 Chemicals 2008-2 O.899 Chemicals 2008		94 136443.34	point				0.999	4	+	ı	UFR-200-E-1	2 4	5 -	45	
\$7514494 \$17245,00 point \$17545,00 \$2000-100 E18 \$150 E18		25 137461.55	point				187				UPP-200-E-103	2 1	5 6	69	
\$73356.25 point 2.059.7 boint 2.059.7 boint 2.059.7 boint 2.059.2 UPR-200E-109 Et-s 1969 Et-dn 57356.25 137519.02 boint 2.059.2 Upgrad 2.050E-109 Et-s 1955 Et-dn 573256.25 137519.02 boint 15.2 boint 15.2 boint 15.2 boint 2.008.4 UPR-200E-110 Et-s 1955 Et-dn 573257.56 137489.6 Et-dn 573257.56 137489.6 Et-dn 57359.5 Et-dn 57		94 137245.00	point			-	8 8		_	i	IIPR-200-E-108	, <u>u</u>	- E-	53	
5/3819 06 13/308/78 point 2/187/18 2 Liquid 2006-2 UPR-200-E-110 E-Is 1956 E-Idn 6/1959 E-Idn 2006-2 UPR-200-E-110 E-Is 1956 E-Idn 6/1950 E-Idn <th< td=""><td>-</td><td>25 137256.25</td><td>point</td><td></td><td></td><td></td><td>0.999</td><td>,</td><td></td><td></td><td>UPR-200-E-109</td><td>i H</td><td>F</td><td>69</td><td></td></th<>	-	25 137256.25	point				0.999	,			UPR-200-E-109	i H	F	69	
\$73565.28 2737519.02 573219.25 137005.14 573219.2		06 137309.78	point				27.877	7		i	UPR-200-E-103	, v	5	55	
573219.25 137005.14 Polygon 15.2 0.999 Process Effluent 4 Liquid 200B-2 UPR-200-E-115 Ets 155 El-dn 57359.75 56 137499.63 point 2 Liquid 200B-2 UPR-200-E-113 Ets 1955 El-dn 1955 El-dn 57359.75 48 13749.68 point 0.999 Chemicals 2 Liquid 200B-2 UPR-200-E-113 Ets 1955 El-dn 57353.54 4 136479.58 point 0.999 Chemicals 4 Soil-Debris 200B-4 UPR-200-E-140 Ets 1969 El-dn 57353.54 4 136479.58 point 0.999 Chemicals 0.999 Chemicals 4 Soil-Debris 200B-4 UPR-200-E-140 Ets 1969 El-dn		25 137519.02	point				666	7	DIND!		**************************************	1 1	5 5	20	
Release 573597 56 13499.63 2 Liquid COURT		25 137005.14	Polygon,	15.2			666	s Effluent	Liquid		UFR-200-E-112	2	; ; ; ;	1 To 1 To 1 To 1 To 1 To 1 To 1 To 1 To	
Point Color Color <th< td=""><td>Release</td><td>56 137499.63</td><td>point</td><td></td><td></td><td></td><td>0.999</td><td>7</td><td>Cidnio</td><td>i</td><td>UPP 200 E 133</td><td>2 1</td><td>- -</td><td>7</td><td></td></th<>	Release	56 137499.63	point				0.999	7	Cidnio	i	UPP 200 E 133	2 1	- -	7	
0.999 Chemicals 673535.44 136479.58 point 0.999 Chemicals 4 Soil-Debits 20054 UPR-2005-1-140 E1-5 FLe 1954 E1-4n 2005 E1-4n 2005-1 10-2-2005-2 E1-4n 2005 E1-4n 2005-2 E1-4n 2	Release	94 137347.28	point				999		Pindnia	-	OPR-200-E-133	,	5 1	99	
0000 1100 1100 1100 1100 1100 1100 110	Release	44 136479.58	point				999	als	Sall-Debns		OPK-200-E-140	2	5 1	500	
	Soloser	58 116446 NS	tuior				000		ניייטין		- FIRE CAG	1	5		

Unplanned Release	573371.94 136439.94	s ()	9	30.5	30.5	4 5 929.030 Chemicals	N 4	CC I	200B-4	9 UPR-200-E-55	G ≥ 1 O O EI-S 1969 EI-	O 파 이 파 이 파 이 파 이 파 이 파 이 파 이 파 이 파 이 파
Unplanned Release	573765.94 137225.80	point				999	2	Liquid		UPR-200-E-6	1954	
Unplanned Release	573682.44 136647.95	point				2.787	2 6	Liquid	200B-2 2008-2	UPR-200-E-7 UPR-200-E-73	El-s 1954 El- El-s 1954 El-	E-dn 1954 E-dn 1954
Unplanned Release	573750.19 137197.64	Liod Liod				4.645 Process Effluent		-Debris/Liquid			1954	1964 in 1964
Unplanned Release	573765.94 137225.80	point	_	30.5	15.2	464,515 Process Effluent	2	Liquid	200B-2	UPR-200-E-75	El-s 1954 El-	El-dn 1954
Unplanned Release	573798.63 136448.77	point				666.0	2	Liquid			1946	
Unplanned Release Unplanned Release	573675.19 136951.19 573857.50 137180.38	point point		61.0	7.6	18.000	2 2	Liquid	2008-2	UPR-200-E-79	El-s 1953 El-	El-dn 1953
Unplanned Release Unplanned Release	573594.44 136441.86 573232.88 136266.20	point			6.0	0.999	4 0	Liquid			1953	
Unplanned Release	573488.25 136443.84	point		15.2	15.2 4.6	232 256	4	Liquid			El-s 1972 El	3-dn 1972
Unplanned Release Unplanned Release Surface Impoundment	573439.19 1363.79.17 573608.25 137603.31 575845.36 137131.37	point point polygon		69	4.5 396	925.278 7106.990	4 2 4	Liquid	2008-2 200E-4	UPR-200-E-9 200-E-17	El-s 1955 El- Ba-s 1994 Ba	1955 E-dn 1955 1994 Ba-dn 1994
Pond	-	76573.279,136 poly.	uoß			161874.258	4	Liquid	200E-4	4	1945	Ba-dn 1994
		897,929), (577146,946,136 803.501), (577144,931,136 (577134,931,136 (577135,474,136 424.325), (57659,956,136,677.477), (577137,770,136,777,477), (577137,770,136,777,477), (577137,770,136,777,477), (577137,770,136,777,477), (577137,770,136,777,477), (577137,770,136,777,477), (5771477), (5751477), (5751477), (5751477), (5751477), (5751477), (5751477), (5751477), (5751477), (57514777), (5751477), (5751477), (5751477), (5751477), (5751477), (57514777), (57514777), (57514777), (57514777), (57514777), (575147777), (57514777), (57514777), (57514777), (57514777), (57514777), (57514777), (57514777), (57514777), (57514777), (57514777), (57514777), (57514777), (57514777), (57514777), (57514777), (575147777), (575147777), (5751477777), (5751477777777), (575147777777777777777777777777777777777										
Girch		(5/55/3.2/9,136 897,929) line				1783.738	4	Liguid			Ba-s 1945	a-dn 1964
Ditch	576130.00 136660.00 575824.88 136691.31	ine poly		1127.8	4.6 2.4 6.1	5156.119 6879.656	4 4	Liquid	200E-4 200E-4	216-B-3-2 216-B-3-3	Ba-s 1964 Ba-s 1970	Ba-dn 1970 Ba-dn 1994
D D D D D D D D D D D D D D D D D D D		6 (97173-48-999 136 (9773-48-999 136 (9773-48-999 136 (9773-48-99) 136 (9773-48-99) 136 (9771-98-08-136 (9771-98-08-136 (9771-98-08-136) 136 (9771-98-08-136) 136 (9771-98-08-136) 136	5 5 5 5			*DDCCOPTO*						
Poud	577486.94 138462.98 5 (67) (57) (57) (57) (57) (57) (57) (57) (5	(577352,848.136 poly) 580,281), 577599.160,136 577509.0 (577603,00,1363 43,590), (577352,848,136 (577352,848,136 (577352,848,136 (577352,848,136	polygon			40468,564	4	Liquid	200E-4	216-B-3B_RAD	Ba-s 1983 Ba	Ba-dh 1985
Pond	567775	560.281), 775759 917,136 polygon 337.817), 6777578 56.136 577.817.815 57.016), (57781.805.135 57.016), (57781.805.135 667.243), (57781.905.135 667.243), (57781.905.135 78.77.817.817.815	uoō			165921.114	4	Liquid		AD	1985	1
Surface Impoundment	576365.10 137417.77		polygon	121.92 60	960.96	7432,244 Water	4	Liquid	200E-4	600-214	Ba-s 1990 A	ABC .1990
Landfill (Lined Pond Storage	568866.06 134533.88 567112.06 135927.22 ##################################	(lod	polygon	432.8 22 182.9 1	15.2 6.1	98941.738 2787.091 0.999	4 4 4	Soil-Debris Liquid Soil-Debris	216S-4 200S-4 200S-4	600-148 200-W-PP 200-W-104	Rp-s 1996 Rp Rp-s 1984 Rp Rp-s 1969 A	Rp-dn 2014 Rp-dn 1995 ABC 1969
Unplanned Release	567305.88 133933.69	Ajod .	polygon	12.2	2.4	29.729 Chemical Release	. 4	Soil-Debris	200S-4	200-W-15	Rp-s 1969 Rp	Rp-dn 1969
Unplanned Release	567287.94 134069.08	I		84.0 6	68.0	5712.000	4	Liquid	200S-4	200-W-22	1952	Rp-dn 1983
Radioactive Process Sand Filter	567616.20 134858.80 567481.80 133973.40	line		646.0 26.0	8.0 26.0 4.0	5168.00C 676.00C		Liquid uid/Soil-Debris	200S-4 216S-4	200-W-42 200-W-43	Rp-s 1952 Rp Rp-s 1952 Rp	Rp-dn 1988 Rp-dn 1987
Sand Filter Laboratory	567688.13 135206.73 567419.14 133881.97	(lod	uo.			856.194 4865.590	4 4	Liquid/Soil-Debris Soil-Debris	2008-4	200-W-44 200-W-69	1945 1951 2000	KP-dn 1991 ABC 2024 ARC 2004
Unplanned Release	#######################################	point				666.0		Elquid Soil and Linuid	2002	200-W-76	1951	ABC 1951
Storage	***************************************	_					• —			-	****	

1 1 1						
#1 						
Rp-s 1969 Rp-dn 1969	Rp-s 1952 ABC 1967 Rp-s 1953 ABC 1965	RPs 1951 Rpdn 1954 Rps 1952 Rpdn 1994 Rps 1949 Rpchn 1996 Rps 1951 Rpdn 1991 Rps 1951 Rpdn 1991 Rps 1952 Rpchn 1991 Rps 1954 Rpchn 1995	Rp.s. 1954 Rp-dn 1954 Rps 1952 Rp-dn 1972 Rps 1951 Rp-dn 1952 Rps 1957 Rp-dn 1952 Rps 1957 Rp-dn 1955 Rps 1957 Rp-dn 1975	Rps 1951 Rp-dn 1954	Rps 1954 Rp-dn 1954 Rps 1952 Rp-dn 1984	Rps 1952 Rp-dn 1972 Rps 1954 Rp-dn 1970 Rps 1957 Rp-dn 1967 Rps 1999 Rp-dn 1967 Rps 1973 Rp-dn 1992 Rps 1984 Rp-dn 1995 Rps 1953 Rp-dn 1956 Rps 1953 Rp-dn 1956
0 200-W-87	202-S 203-S_%_205-S	207-5 207-0 207-0 207-2 216-5-19/2 216-5-10P 216-5-10P 216-5-11	216-5-12 216-5-13 216-5-14 216-5-14 216-5-16 216-5-16P	216-5-17	216.S-18 216.S-19	216-S-20 216-S-21 216-S-23 216-S-23 216-S-25 216-S-3 216-S-3 216-S-3
2008-4	2005.4	2005.4 2005.4 2005.4 2005.4 2005.4 2005.4 2005.4	2005;4 2165;4 2165;4 2005;4 2005;4 2005;4 2005;4	2005-4	2005.4	2165.4 2165.4 2165.4 2165.4 2165.4 2165.4 2165.4
R Soil-Debris	Cement	Liquid Liquid Liquid Liquid Liquid Liquid Liquid Liquid	Liquid Liquid Liquid Liquid Liquid Liquid Liquid	Liquid	Liquid	Liquid Liq Liquid Liquid Liquid Liq Liq Liq Liq Liq Liq Liq Liq Liq Liq
W 4	4 4	4 4 4 4 4 4	4 4 4 4 4	4	4 4	444444
334.451	6885,101 5712,000	1570,061 2832,800 185,806 334,451 1255,010 20234,282 6082,827	167.225 148.645 148.645 16.286 1114.837 125452.550	84983.990	174,193	334,451 232,256 32,516 334,451 334,451 534,192 92,903 0,456
- a -	25.0	3.0	0.66 1	3.0	<u> </u>	6 1 8 3 7 1 6 9 1 0 8 1 0 8 1 0 8 1 0 8 1 0 8 1 0 8 1 0 8 1 0 8 1 0 1 0
4.0 4.14	68.00	39.6 37.5 12.2 1.2 1.2 61.0	12.2	292.0	φ.	12.2 15.2 1.1 1.0 3.0 3.0 3.0 0.8
36.58	142.3 84.00	39.6 775.0 27.4 685.8 152.4	27.4 12.2 30.5 10.7 4.4.4	292.0	8	27.4 15.2 30.5 109.7 128.0 30.5
Polygon	nogylod nogylod	polygon polygon polygon polygon me 34.641, (566461.584,133 polygon 34.641, (56646.144,133 (56646.144,133 (56658.32.447,133 (56658.32.447,133 (56658.32.133	(566547.73) (566547.72) (566547.72) (565501.899.133 (566461.594.133 (566461.594.133 (56658.497,133 polygon (565317.076.133 (565317.076.133 (565317.238.133 (547.133 polygon (565317.238.133 (565317.976.133 (565317.976.133 (565317.976.133 (565317.976.133 (565317.976.133 (565317.976.133 (565317.976.133 (565317.976.133 (565317.976.133 (565317.976.133 (565317.976.133 (565317.976.133 (56317.976.133 (56517.976.133 (56317.976.133 (56317.976.133 (56317.976.133 (56317.976.133 (56317.976.133 (56317.976.133 (56317.976.133 (56317.976.133 (56317.976.133 (56317.976.133 (56317.976.133	(565023 990,133 123044), (564992 104,133 225.25.3), (565014 87,133 309.553), (56501270,133 polygon 508.444), (565102.383,133 472.774), (56580.282,133 318.745), (56590.595,945,133	(566274.33 132.828). (565326.672.133 258.754). (565301.270.133 508.444). (565702.379.133 polygon. 290.572). (567724.693,133 (567724.693,133 (567724.693,133 (567724.693,133 (567724.693,133 (567724.693,133 (567724.693,133	114.820), (56.708.008.133, (56.708.008.133, (56.709.008.008.008.008.008.008.008.008.008.0
S67478.27 135251.17	567279.13 133972.78 567287.97 134069.07	566978.44.133891.94 566978.44.13362.40 566979.94.134260.25 5666979.94.134266.16 566407.75 566407.75 566407.75 566407.75 566407.76 566407	197007, (5665477, (566547, 566537, 56	(5650235 (125,044) (564991, (564991, (565991, (565901, (565101, (5	165793) (566273) (566276) (566276) (566301.2 (566301.2 (566301.2 (566301.2 (566301.2 (566301.2 (567602.2 (567602.2 (567762.2 (667553 69 133916.75 667553 69 133916.75 566611.38 13409.23 667608 44 13399.03 66769 69 13428.22 66669 69 13428.22 66669 69 13438.06 66689 25 134456.61
ە. Unplanned Release	Process Unit/Plant Process Unit/Plant	Retention Basin Retention Basin Retention Basin Crib Dirch Pond Pond	Trench Crib Trench Pond Ditch Pond	Pond	Terich Pond	Orib Orib Orib Orib Orib Orib French Diair

Scrib	566430.38 133440.17	5 (566390.601,133.polygon	lygon	64.0 A	64.0 4	d 9.7	4097.024	V 4	Liquid	2168-4	216-S-5	Rp-s 1954 Rp-dn 1957	H D)
		(566473.862,133 481.228) (566474.403.133 403.919 / KAGARR 070,133												
Odib	568216.75 133595.77		polygon	64.0	64.0	6.	4097.024	4	Liquid	2165.4	216-5-6	Rp-s 1954 Rp-dn 1972		
Crib Crib Crib Corb Pond	567168.25.134176.48 566825.6.14222.89 567175.84.13448.103 56704.13.134161.38 567243.19.135001.94 566346.75.134604.44	(566173.257,132 (566173.257,132 (566173.257,132 (566061.531,134 750.348) (56472.53.386,134 (56414.565.134	uobkjod uobkjod uobkjod uobkjod uobkjod	200 200 200 4 19 0 23 8	8 9 0 1 2 2 3 1 2 4 6 1 2 2 3 1 2 3	9.9.	464.515 464.515 836.127 152.000 202.900 121405.693	4 4 10 4	Liquid Liquid Liquid Liquid Liquid Liquid	2165.4 2165.4 2165.4 2165.2 2165.2 2005.4	216-5-7 216-5-8 216-5-8 216-0-1%2 216-U-10	Rps 1956 Rp-dn 1965 Rps 1951 Rpd 1952 Rps 1965 Rp-dn 1969 Rps 1952 Rp-dn 1969 Rps 1951 Rp-dn 1965 Rps 1944 Rp-dn 1986		
Ditch Gnb Ditch	565805.94 134729.88 567592.31 134501.55 567392.31 35369.77 567033.24 135347.11	324.272), (566052.17,134 (566051.7,134 (566051.7,134 (566051.531,134 (565051.2,134 (565420.112,134 (5652.20%), (56552.0%), (5656420.112,134 (56651.23,33), (56661.123,134 (56661.123,134 (56661.123,134 (56661.123,134 (56661.123,134 (56661.123,134 (56661.123,134 (56661.123,134 (56661.123,134 (56661.123,134 (56661.123,134 (56661.123,134 (56661.123,134 (56661.123,134 (56661.123,134 (56661.123,134 (56661.123,134 (56661.123,134 (56661.123,134 (566611.123,134 (56661.123,134	line polygon ine	1374.6 30.5 61.0 1731.3	6.00 0.00 1.4.00 1.4.00	w w	2094 964 92 903 371 612 4224.270	* 4 4 4	Liquid Liquid Liquid Liquid	2005.4 2165.4 2165.4 2005.4	216-U-17 216-U-13 216-U-14	Rps 1944 Rp-dn 1957 Rps 1960 Rp-dn 1988 Rps 1952 Rp-dn 1956 Rps 1944 Rp-dn 1996		
Trench Crib Crib French Drain	567410.56 135115.97 567235.63 134861.31 567839 38 134903.33 566844.75 134927.89	(5661, 206, 134 (56642, 036, 134 (56642, 036, 134 (56642, 036, 134 (56642, 112, 134 (5663, 1388)	uobiqod uobiqod uobiqod uobiqod	6.1 7.9.9 45.7	6.1 58.2 3.0 3.6576	6.6 576 1.8	37 161 4649 054 139 355 2 627 Received nitrate containing conclensate from the 24 1-U-	4 4 4 4	Liquid Liquid Liquid Liquid	2165.4 2165.4 2165.4 2165.4 2165.4	216-U-16 216-U-16 216-U-17 216-U-3	Rps 1957 Rp-dn 1957 Rps 1984 Rp-dn 1967 Rps 1988 Rp-dn 1994 Rps 1946 Rp-dn 1975		
Injection/Reverse Well French Drair Trench T	567579.38 135109.22 56750.25 13511.05 667615.25 135121.19 567674.19 135269.73 56761.144 135269.73 56761.144 135203.77 56762.1 13400.56 5665976.21 13400.56 56656.50 13509.73 56656.50 13509.73	(566720,135460)	point point point polygon polygon polygon line point ine	12.2 22.9 22.9 48.8 1066.8 4.3	27432 27432 3.046 13.2 3.0 15.2 3.0 15.2 4.1 15.2 6.4 1.3 6.4 1.2 0.6	22.9 0.1 7432 1.3 70.48 0.9 3.0 1816 0.8 45.7 0.2 0.6	10-Tank 0 005 1 316 0 657 148 645 69 677 7 43 224 1952, 240 1972, 240 0 016 971 766	4 4 4 4 4 4 4 4 4	ridniq pindin pi	21654 21654 21654 21654 21654 21654 21654 21654 21654 21654 21654 20054 20054	216-U-4 216-U-48 216-U-48 216-U-4 216-U-7 216-U-7 216-U-9 216-U-9 216-U-9 216-Z-10 216-Z-10 216-Z-10 216-Z-10 216-Z-10	RP-5 1947 Rp-dn 1955 Rp-8 1955 Rp-dn 1970 Rp-8 1960 Rp-dn 1970 Rp-8 1952 Rp-dn 1957 Rp-8 1952 Rp-dn 1957 Rp-8 1952 Rp-dn 1950 Rp-8 1952 Rp-dn 1960 Rp-8 1949 Rp-dn 1969 Rp-8 1949 Rp-dn 1969 Rp-8 1949 Rp-dn 1969 Rp-8 1949 Rp-dn 1969 Rp-8 1949 Rp-dn 1945 Rp-8 1959 Rp-dn 1945		
Crib French Drair French Drair French Drair Crib Trench Ditch	566365 06 135422 84 566498 13 135582 03 56647 88 1 135582 03 56643 06 13591 34 56643 06 13591 34 56643 06 13596 59 566540 06 135286 48 566598 90 135296 89	(5666 10, 135090)	polygon point point point polygon polygon polygon ine	91.4 6.54.9 6.3.1 8.42.8	6.1 3.0 3.0 3.0 1.2 0 0	8 4 4 6 4 8 8 8 8 9 9 9 9 9 9 9 9 9 9 9 9 9 9 9	557,416 0,657 0,657 0,657 433,096 192,309	4 4 4 4 4 - 4	ridniq Indin Indin Indiniq Indiniq Indiniq Indiniq Indiniq Indiniq Indiniq Indiniq Indiniq Indiniq Ind	2165.4 2165.4 2165.4 2165.4 2165.4 2165.1 2005.4	216-2-12 216-2-13 216-2-14 216-2-16 216-2-16 216-2-18 216-2-19	RPs 1959 Rp-dn 1973 RPs 1949 Rp-dn 1995 Rps 1949 Rp-dn 1995 Rps 1949 Rp-dn 1995 Rps 1964 Rp-dn 1977 Rps 1967 Rp-dn 1977 Rps 1967 Rp-dn 1968 Rps 1967 Rp-dn 1968		
Tilefield	566549.00 135418.91	(566640,135290) (566590,135090;	nogyjou	84.0	35.0 5	8.9	2940.000	-	Liquid/Soil-Debris	216S-1	216-Z-1A	Rp-s 1949 Rp-dn 1969		

11 11 12 13		1978 RTD														
TH III		Q L		and the second of the second o												
0 0 0 0 0 0 0 0 0 0 0 0 0 0 0 0 0 0 0	96661	1995 1959 1945 1947 1946 1946 1962 1962 2070 1958 1958 1958 1958 1958 1958 1958	1967	1980	080	1976	9/6	1979	1976	1974	0	1980	1980	1980	1980	1980
0 QQ 1 Pb-0	1981 Rp-dn 11	A A A B B B B B B B B B B B B B B B B B	ABC	1953 G-dn 1	는 등 등 등 등 등 등	5 5 6 0	6 6	1952 G-dn 1	년 년	1952 G-dn 1	년 연	p p	1954 G-dn 1	1955 G-dn 1	1955 G-dn 1	₽ F
이 56 	R 8			X D C	+ -			Rp-s 19				8-48	Rp-s	Rp-s	Rp-s	Rp-s 1954
216-2-1D	216-2-20	216-2-21 216-2-3 216-2-4 216-2-4 216-2-6 216-2-7 216-2	233-5	241-S-101	241-5-103	241-5-105	241-S-106	241-S-108 241-S-109	241-S-110	241-5-111	241-SX-101	241-SX-102	241-SX-103	241-SX-104	241-SX-105	241-SX-106
2002	2165.4	20054 2165-1 2165-4 2165-4 2165-4 2165-1 2165-1 2165-4 216	2008-4	241S-2	2418-2	2415-2	2415-2	241S-2 241S-2	2418-2	2415-2	2418-3	241S-2	2415-2	241S-2	241S-2	2415-2
pinbil B	Liquid	Liquid Liquid Liquid Liquid Liquid Liquid Liquid Liquid Liquid Soil-Debris/Cement Cement Cement Cement	Cement	Liquid/Salt Cake	Liquid/Salt Cake	Liquid/Salt Cake	Liquid/Salt Cake	Liquid/Salt Cake	Liquid/Salt Cake	Liquid/Salt Cake Liquid/Salt Cake	Liquid/Salt Cake	Liquid/Salt Cake	Liquid/Salt Cake	Liquid/Salt Cake	Liquid/Salt Cake	Liquid/Salt Cake
W-	4	4-444-4-4444	4	4 7 0	7 77	7 7	7 7	2 2	2	7 7		ر. د	2 2	2 and	8	× × z
u											REDOX high-level waste and ion exchange waste, evaporator bottoms, partial neutralization feed, and	REDOX high-level waste, carbonate waste, carbonate waste, concrete ion exchange waste, evaporator bottoms, and partial neutralization feet	3 REDOX high-level waste, concrete, coating waste, evaporator bottoms, organic wash waste, and partial	neutralization leek REDOX high-level waste and ion exchange waste, double-shell slurry feed, and	evaporator bottoms. REDOX high-level waste and ion exchange waste, double-shell slurry feed, evaporator bottoms, and	pandia neutrialization feet Hanford laboratory waste, Pacific Northwest Laboratory waste, REDOX and waste fractionization ion exchange waste, evaporator bottoms, B Plant low level waste, PUREX low level
1579.352	1411.197	1728,060 19320 18206 18206 141063 16206 1003353 231885.890 1097,530 1097,530 195,534	295.649	410.433	410.433	410.433	410.433	410.433	410.433	410.433	410.433 RE an ev ev ne	410.433 RE ca lor	410.433 RE co ev ev	410.433 RE an do	410.433 RE an an do	Pa
0		1.2		22 2	7 27	22 22	22	22.9	22	22	22	22.9	22.9	22.9	22.9	22.9
0 0		76 4.6 5.5 2.4 2.1 2.4 6.4 6.4 2.3 5.8 5.8	6.8	3.185648	3.185648	3.185648	3.185648	13.185648	3.185648	3.185648	15.3924	15.3924	15.3924	15.3924	15.3924	15.3924
v	3.0	41.6 3.0 4.3 4.3 4.3 4.3 4.3 4.3 2.0 2.0 2.0 3.0 4.3 2.0 3.0 4.3 3.0 4.3 3.0 4.3 3.0 4.3 3.0 4.3 3.0 4.3 3.0 4.3 3.0 4.3 3.0 4.3 3.0 4.3 3.0 4.3 3.0 4.3 3.0 4.3 3.0 5 2.0 5 2.0 5 2.0 5 3 5 3 3 5 3 5 3 5 3 5 3 5 3 5 3 5 3	11.3	53.5												44
1295.4	463.0	41.6 20.1 3.0 3.0 64.0 64.0 774.1 774.1 774.1 774.1 774.1 774.1 776.1 8.6 6.0 6.0 6.0 6.0 77.1 77.1 77.1 77.1 77.1 77.1 77.1 77	26.2	150.0						100						
9 eu iiie	0 0 4 4 0 0 0 0 0 0 0 0 0 0 0 0 0 0 0 0	polygon polygo	polygon	polygon polygon	polygon	polygon polygon	nogylod	polygon	nogylod	polygon polygon	polygon	polygon	polygon	polygon	polygon	uoßigod
(566600, 135900) (566600, 135900) (566610, 135800) (566610, 135700) (566700, 135700)	8 (566577 112,135) II 351 828). 351 828). 246.819). (566564 8673.4 864.247). (566598 815.134 857.760). (566604 680.135 05.889). (566604 680.135 269.122). (566625 762,135 355.071).	351.828)														
0 5 2 2 3 2 3 2 3 3 3 3 3 3 3 3 3 3 3 3 3	"	135523.36 135429.19 135942.70 135942.77 135926.88 135926.88 135926.19 135170.69 135170.69 13506.49 13506.49 13506.49	134010.74	135657.23	134502.97	134471.95 134471.89	134471.81	134440.80	134409.78	134409.72	134297.64	134297.56	134297.48	134266.56	134266.48	134266.41
3) 566644.14	566607.75 135230.80	566842.06 1 566578.81 1 566558.31 1 566557.09 1 566579.06 1 566700.56 1 566700.56 1 566700.06 1 566700.06 1 566700.07 1 566700.07 1 566758.00 1 56758.03 1 567588.03 1 567588.03 1 567588.03 1 56758.03 1 56758.03 1 56758.0	567343.87 134010.74	566472.83 135657.23 566835.13 134503.05	566804.06	566835.19 566804.13.1	566773.06	566804.19	566835.38	566804.31	566835.63	566804,56 134297	566773.50 134297.48	566835.75 134266.56	566804.63 134266.48	566773.56 134266.41
Ditch	Crit	Pond Cirib Cirib Cirib Cirib Cirib Cirib Cirib Cirib Cirib Surial Grounc Process Unit/Plant Process Unit/Plant Process Unit/Plant Process Unit/Plant		Process Unit/Plant Single-Shell Tant								Single-Shell Tank	Single-Shell Tank	Single-Shell Tank	Single-Shell Tank	Single-Shell Tank

	200S-4 UPR-200-W-101 Rps 1957 Rp-dn 1957	Liquid	543,463 Reclaimed acid 4	1.8	line 27.4 point 7.6	170.69 1576.33	Unplanned Release 567558.63 135170.69 Unplanned Release 566532.31 135576.33	Unplai
	20054 296-5-1 Rp-s 1950 ABC 1976 20054 296-5-12 Rp-s 1952 ABC 2014 20054 296-5-13 Rp-s 1952 ABC 2014 20054 296-5-13 Rp-s 1952 ABC 2014 20054 296-5-21 Rp-s 1952 ABC 2014 20054 296-U-10 Rp-s 1952 ABC 1916 20054 UPR-200-W-10 Rp-s 1952 Rp-dn 1952	Atmosphere Atmosphere Atmosphere Atmosphere Atmosphere Atmosphere Atmosphere Atmosphere Atmosphere	0,100 1,124 1,124 1,124 1,124 1,124 42,028 0,999 Soil	1.1	point 19.5 point 1.1 point	963.16 014.39 879.77 8926.13 189.77 189.77	Stack 56743.24 133963.16 Stack 567288.88 134014.33 Stack 56744.31 133926.13 Stack 56742.39 133926.13 Stack 56723.38 135197.11 Unplanned Release 566773.44 134281.44	Stack Stack Stack Stack Stack Unplan
	2005-4 291-5-1 Rps 1952 ABC 2014 2005-4 291-b-1 Rps 1945 ABC 1945 2005-4 291-b-1 Rps 1945 Rps 1945 2005-4 293-S Rps 1958 ABC 1967	Atmosphere Cement Atmosphere Cement	14.301 13.866 14.301 25.117 43.107	5.49 4.27 60.96 4.27 4.28	polygon 61.0 Polygon 5.79 Polygon 8.23 Polygon 8.84	1029.64 1181.27 1173.77 1003.61	Stack Process Unit/Plant 567531.56 134029 64 Stack Sta	Stack Proces Stack Proces
	2005.4 2718-S Rps 1952 ABC 1952 2005.4 276-S Rps 1952 ABC 1967 2005.4 276-U Rps 1952 ABC 1967 2005.4 2904-SA Rps 1956 ABC 1976	Cement Cement Cement	16.260 4 4 330.800 6 5.954 4 4	3.8 2.4 13.1 10.7 16.5 2.4 2.4 2.1	polygon 4.3 polygon 17.7 polygon 20.1 polygon 2.4	1965.99 1011.97 1066.92 1946.03	Process Unit/Plant 567265.29 133965.99 Process Unit/Plant 567283.91 134011.97 Process Unit/Plant 567261.67 133946.03 Process Unit/Plant 567261.67 133946.03	Proces Proces Proces
	241-U-361 241-WR-VAULT 241-Z-361 241-Z-8 2711-S	Liquid Liquid Liquid Oement	784 845 2 39 019 4 4 670 4		point 39.0 point 8.5 point 12.2 polygon 4.3	008.25 305.16 5514.86 652.72 (034.35		Settlin Receiv Settlin Settlin
	RPs 1949 G-dn RPs 1947 G-dn RPs 1947 G-dn RPs 1956 G-dn RPs 1956 G-dn RPs 1956 G-dn RPs 1956 G-dn	Lqquid/Saft Cake Lqquid/Saft Cake Lqquid/Saft Cake Lqquid/Saft Cake Lqquid/Saft Cake Lqquid/Saft Cake Lqquid/Saft Cake Lqquid/Saft Cake	410.433 2 2 4 10.433 2 2 4 10.433 2 2 9 166 2 9 166 2	11,7348 22.9 11,7348 22.9 11,7348 22.9 11,548872 6.1 11,548872 6.1 11,5 6.1	uobkjod uobkjod uobkjod uobkjod uobkjod uobkjod uobkjod	042.77 0012.45 0012.38 0050.31 0035.09 004.61	Singe-Shell and 566142 153012427 5501245 55019 55109 55109 55101 56109 55109 5	6 6 6 6 6 6 6 6 6 6 6 6 6 6 6 6 6 6 6
	2415-2 24-1-1-103 Rps 1947 G-dn 1978 2415-2 24-1-1-104 Rps 1947 G-dn 1978 2415-2 24-1-105 Rps 1947 G-dn 1977 2415-2 24-1-107 Rps 1948 G-dn 1977 2415-2 24-1-107 Rps 1948 G-dn 1970	Liquid/Salt Cake Liquid/Salt Cake Liquid/Salt Cake Liquid/Salt Cake Liquid/Salt Cake	410.433 2 410.433 2 410.433 2 410.433 2	11,7348 22.9 11,7348 22.9 11,7348 22.9 11,7348 22.9	polygon polygon polygon	135103.72 13673.41 135073.33 135073.25 13542.92		Single Single Single
	241-SY-103 Rp-s	Salt Cake	410.433 Supernatant containing 3 complexed waste and double-shell sturr	16.383 22.9	nogylod	525.14	Double-Shell Tank 566899.06 134525.14	Double
-	2415-2 241-5Y-102 Rps 1977 G-dn 2024	Salt Cake	410.433 Supermatant containing 2 partial neutralization feed, double-shell slurny feed, double-shell slurny, and noncomplexed waster	16.383 22.9	nobylod		Double-Shell Tank 566866.38 134557.67	Double
	241-SY-101 Rp-s 1977 G-dn	Salt Cake	410.433 Double-shell slurry, and radioactive mixed waste		polygon	1557.75	Double-Shell Tank 566899.00 134557.75	Double
	241-SX-402 Rp-s 1954 ABC	Cement	80.300			244.87		Proces
	2415-2 241-SX-115 Rp-s 1958 G-dn 1965 2008-4 241-SX-401 Rp-s 1954 ABC 1975	Liquid/Salt Cake Cement	410.433 REDOX high-level waste 2 and supernatant containing REDOX high-level waste 80.300	15.3924 22.9	polygon 11.0	1173.16	Single-Shell Tank 566773.81 134173.16 Process UnivPlant 566731.86 134270.81	Single
	241S-2 241-SX-114 Rp-s 1957 G-dn 1972	Liquid/Salt Cake	410.433 REDOX high-level waste and and ion exchange waste, and	15.3924 22.9	polygon	1173.23	Single-Shell Tank 566804.88 134173.23	Single
	2415-2 241-SX-113 Rp-s 1958 G-dn 1962	Liquid/Salt Cake	and Supernatant containing REDOX high-level waste 410.433 REDOX high-level waste. 2	15.3924 22.9	polygon	1173.31	Single-Shell Tank 566835.94 134173.31	Single
	2415-2 241-5X-112 Rp-s 1956 G-dn 1969	Liquid/Saft Cake	and supernatant containing REDOX high-level waste and REDOX ion exchange 410.433 REDOX high-level waste 2	15.3924 22.9	nogýlod	1204.23	Single-Shell Tank 566773.69 134204.23	Single
	2415-2 241-SX-111 Rp-s 1956 G-dn 1974	Liquid/Salt Cake	low-level waste, ion exchange waste, evaporator bottoms, and 224-U waste 410,433 REDOX high-level waste 2	15.3924 22.9	uobiqod	1204.31	Single-Shell Tank 566804.81 134204.31	Single
	241S-2 241-SX-110 Rp-s 1960 G-dn 1976	Liquid/Saft Cake	410.433 REDOX high-level waste. 2 concrete. Pacific Northwest Laboratory waste, B Plant Invalance waste and Invalance waste and Invalance waste.	15.3924 22.9	nogylod	4204.39	Single-Shell Tank 566835.88 134204.39	Single
1	1955 G-dn	Liquid/Salt Cake	410.433 REDOX high-level waste 2 and supernation containing REDOX high-level waste	15.3924 22.9	nogylod	2 € 1 2 0! 0 0 0 1235.33	1	Single

Refeasing Refeas	point point line line line line line line line line		39.6 3.0 3.0 7.2 5.5 5.5	2 999 2 2 955 6 1952.246 1952.246 1570.061 0 999 4048.856 233.280.50il	40444	Figure Fi	2005.4 U 2005.4 U 2005.4 U 2005.4 U 2005.4 U 2005.4 U 2005.4 U 2005.4 U 2005.4 U 2005.4 U 2005.4 U	UPR-200-W-130 UPR-200-W-132 UPR-200-W-138 UPR-200-W-159 UPR-200-W-159	Rps 1967 Rpdn 1967 Rps 1956 Rpdn 1966 Rps 1953 Rpdn 1953 Rps 1953 Rpdn 1954 Rps 1952 Rpdn 1955 Rps 1952 Rpdn 1965		
	point ine point ine polygon point po			240 256 356 356 356	1444				RP-s 1953 RP-s 1953 RP-s 1952 RP-s 1985		
	polygon polygon point			240 356 356 356	. 4 4				RP-s 1953 RP-s 1952 RP-s 1985		
	polygon line line line line point			356 356 356	4			JPR-200-W-15	Rp-s 1952 Rp-dn Rp-s 1985 Rp-dn		
	point point			356				PR-200-W-159	Rp-s 1985 Rp-dn		
	polygon point			356	4						
	polygon point			80	4			PR-200-W-163	Rp-s 1952 Rp-dn		
	point point point point point point point point point point point polygan point poin					Soil-Debris/Liquid			Rp-dn		
	point point point point point point point point point point polygan polygan point point point point point point point point point point line point poi			4.645		Liquid			1953 Rp-dn		
	point point point point point point point polygon point polygon point polygon point line line point point point point point point point line point point line point point line point point line point point line point point line line point line point line line point line point line line point line point line line point line line point line line point line line line point line line line line line line line line			92.903		Liguid			1953 Rp-dn		
	point point point point point point polygon point point point point point point point point line line point line line point line line point line line line line line line line line			0.999		Liquid	Π		Rp-s 1954 Rp-dn		
	point point polygon polygon point polygon point point point polygon point polygon point line point poi			13.500	2	Liquid	200S-2	UPR-200-W-33	Rp-s 1955 Rp-dn 1955		
	point polygon polygon point point point point point point point point line point poi			55.00					in-dr ccs	-	
	polygon polygon point polygon point point point point point point point point point point point point			46.452	4	Liquid		4 - 4	1954 Rp-dn		
	point point point point point point point point point point point point point point point line point p			464.515	2 2	- Find	200S-2	UPR-200-W-49	Rp-s 1958 Rp-dn 1958 Rp-s 1958 Rp-dn 1958		
	point polygon point polygon point polygon point point point point point point point point line point pinet point principle point principle point principle point principle point principle point principle point principle point principle point point point principle point point principle point poi			003.33							
	point point point point point point point point point point line point p			0.999 Process Effluent	Soil-I	Soil-Debris/Liquid	2008-2	UPR-200-W-52	Rp-s 1958	-	
	point point line line point line line point line line point line point line point principle line line line point principle line line line line line line line li			125452.550		Liquid	Ī		1965 Rp-dn		
	point point line line point line line line line line line line line					100	1		0		-
	point point line point point line point point point point point			0.999 Process Effluent	Š	Soil-Debns	2008-2	UPK-200-W-6	Kp-s 1850 Kp-dn 1850		
	point point line line line line line line line line										
	point ine line loot to point loot loot loot loot loot loot loot lo			18.581		Liquid	H		Rp-s 1966 Rp-dn		
	point line point point point point point			99 900 Chemicals		Liquid			Rp-s 1969 Rp-dn		
	point point point point point point			99.900 Chemicals	2	Liquid	2008-2	UPR-200-W-71	Rp-s 1974 Rp-dn 1974		
	point point miod		_								
	point			0.010	4	Liquid			1976 Rp-dn		
	point		21.3	455.225 Chemicals	2	Soil-Debris	200S-2	UPR-200-W-75	Rp-s 1969 Rp-dn 1969		
	a opidoe		2 048	3.716 Chemicals	_	lionic			1978 Ro-dn		1
	nogylod	129.5	30.5	3948.379		Soil-Debris/Liquid+AH738			1950 Rp-dn		
				9000		Liouid	T		1980 Rp-dn		
	point			0.999 Chemicals	4	Soil-Debris	2005-4	UPR-200-W-83	Rp-s 1969 Rp-dn 1969		
	point		-	2.787 Chemicals	4	Liquid	2005-4	UPR-200-W-87	Rp-s 1969 Rp-dn 1969		
	point			6.503 Chemicals	4	Soil-Debris	2002-4	UPR-200-W-90	Rp-s 1969 Rp-dn 1969		
		(100 001	-	Pino.	1		Po-e 1051 Po-do		
	polygon	93.60	39.6	127,051	4	Liquid	2005-4	UPR-200-W-96	Rp-s 1969 Rp-dn 1969		
	ine	61.0	35.4	2155.351		Liquid			Rp-s 1995 Rp-dn		
1		2,4	7.0	999.000 Process Effluent		Liquia vil-Debrie			Rp-s 1944 G-dn		
	iobliod	7.0	2	underground lines							
				90	-	ionid/Coil Debrie	216T-4	200-10/45	Rn.e 1949 Ro-dn 1979		
Sand Filter 56/690.60 136911.80		33.5	15.2	796.016	4 CIQUI	ar Soir-Debits	4-1017		010		
Crib 566741.30 136656.90		3.7	3.7 7.9	13.378 Process Effluent	4 4	Liquid	216T-4	200-W-52	Rp-s 1948 Rp-dn 1955 Rp-s 1998 Rp-dn 1998		
Unplanned Release 566908.42 134952.81	nolygon		18.00	1800.000 501		200	1 20				
1 1 1 1 1 1 1 1 1 1 1 1 1 1 1 1 1 1 1	voint		-	. 666 0	4	Liquid	200T-4	200-W-9	Rp-s 1994 G-dn 1994		
2								1			
Unplanned Release 566419.25 136621.70	nogylod	6.10	3.05	18.581'Soil	4 —— W	Soil-Debris	2001-4	200-W-90	Kp-s 1909 Kp-du 1909		
Detention Pasin 566069 06 136705 03	polygon	75.0	37.5	2811.060	4	Liquid	200T-4	Z07-T	Rp-s 1944 Rp-dn 1995		
Process Unit/Plant 565897.25 135829.48	nogylod	12.5	5.8	72.371	4	Liquid	200T-4	213-W	Rp-s 1988 Rp-dn 1988		
Ditch 567551.31 137102.70	nogylod	556.3	0.9 3.0	2162.783	4	Liquid	216T-4	216-T-1	Rp-s 1944 Rp-dn 1995		
Trench 567353.81 136843.33	point	15.2	3.0 1.8	46.452	4	Liquid	2167-4	216-T-10	Rp-s 1951 Rp-dn 1957 1972	RTD	1972 RTD
Trench 567359.81 136841.92	point	15.2	3.0 1.8	46.452	4	Liquid	216T-4	216-T-11	Rp-s 1951 Rp-dn 1957 1972	RTD	1972 RTD
							1 1010	246 T 43			
Trench 566992.63 136737.05	polygon	4.6	3.0 2.4	13.935	4	Liquid	2161-4	216-1-12	Kp-s 1954 Kp-dn 1954		

Trench	1 C € 1 C € 1Z C) € 566948.13 136839.00	o l o	83.8	3.0		255.483	2	R Liquid	216T-2	216-T-14	D = O O = O = O = O = P P P P P P P P P	祖の祖の祖
T	20007E 60 10000E 0E		0 00	6		607 330	c		0.15T	24 F 240		
	00.0000 100000	noggiod	8			200,463	7	בולחום	7-1917	61-1-917	75-87 Ap-dn 46-87	
Trench	567003.00 136836.09	polygon	83.8	3.0		255.483	2	Liquid	216T-2	216-T-16	Rp-s 1954 Rp-dn 1954	
Trench	567018.25 136836.16	polygon	83.8	3.0		255.483	2	Líquid	216T-2	216-T-17	Rp-s 1954 Rp-dn 1954	
Crib	566949.38 136460.19	polygon	9.1	9.1	4.6	83.613	2	Liquid	216T-2	216-T-18	Rp-s 1953 Rp-dn 1953	To the state of th
						•						
Crib	566849.44 135974.00	polygon	118.9	25.9		3079.736	4	Liquid	216T-4	216-T-19	Rp-s 1951 Rp-dn 1980	
Injection/Reverse Wel Trench	567588.88 136781.89 567119.19 136074.44	point	3.0	3.0	22.9 0.2	0.018	4 4	Liquid	266T-4 216T-4	216-T-2 216-T-20	Rp-s 1945 Rp-dn 1950 Rp-s 1952 Rp-dn 1952	
Trench	566555.31 136118.70	line	73.2	3.0	3.0	222.967	2	Liquid	216T-2	216-T-21	Rp-s 1954 Rp-dn 1954	
Trench	566555.25, 136146.13	line	73.2	3.0	3.0	222.967	2	Liquid	216T-2	216-T-22	Rp-s 1954 Rp-dn 1954	
Trench	566555.19 136173.56	line	73.2	3.0	3.0	222.967	7	Liquid	2161-2	216-T-23	Rp-s 1954 Rp-dn 1954	
Trench	566555.00 136201.03	line	73.2	3.0	3.0	222.967	2	Liquid	216T-2	216-T-24	Rp-s 1954 Rp-dn 1954	
Trench	566545.88 136228.47	ine.	54.9	3.0	3.0	167.225	2	Liquid	216T-2	216-T-25	Rp-s 1954 Rp-dn 1954	
Crib	566932.06 136398.72	polygon	9.1	9.1	9.7	83.613	8	Liquid	216T-3	216-T-26	Rp-s 1955 Rp-dn 1956	
Crib	566932.50 136372.83	polygon	9.1	9.1	4.6	83.613	4	Liquid	216T-4	216-T-27	Rp-s 1965 Rp-dn 1965	
Crib	566932.50 136347.16	polygon	9.1	9.1	4.6	83.613	4	Liquid	2161-4	216-T-28	Rp-s 1960 Rp-dn 1966	
French Drain	567705.25 136913.95	point	=		0.2	0.018	4	Liquid	216T-4	216-T-29	Rp-s 1949 Rp-dn 1964	
Injection/Reverse Well	567260.94 136670.61	point			62.8 0.3	0.050	2	Liquid	266T-2	216-T-3	Rp-s 1945 Rp-dn 1946	
French Drair Crib	566868.44 136144.98 566719.31 13696.13	point	20.7	6.4	7.9	0.657	4 2	Liquid	216T-4 216T-2	216-T-31 216-T-32	Rp-s 1954 Rp-dn 1962 Rp-s 1946 Rp-dn 1952	
Crib	567461.50 136898.14	polygon	9.	1.5	3.3	13.935	4	Liquid	216T-4	216-T-33	1963 Rp-dn	
Crib	567265.25 137110.86 567168.44 137107.81	polygon	61.0	3.0	8 9 8	557.418 418.064	4 4	Liquid	216T-4 216T-4	216-T-34 216-T-35	1966 Rp-dn 1967 Rp-dn	
Orib Ditch	566702.00 136595.95 566762.14 136960.00	polygon line	48.8	3.0	9.	148.645. 631.741	4	Liquid	216T-4 200T-4	216-T-36 216-T-4-1D	Rp-s 1967 Rp-dn 1973 Rp-s 1944 Rp-dn 1972	
Ditch Pond	566758.43 137042.02 566533.00 137099.09 406.606)	line 9 (566438.727,137 point 406.606),	533.4 548.6	182.9	1.2	1300.643 100335.286	4 4	Liquid	200T-4 200T-4	216-T-4-2 216-T-4A	Rp-s 1972 Rp-dn 1995 Rp-s 1944 Rp-dn 1972	
	(566430.678,137 (188.657), (566453.819,137 063.507) (566555,441.137	678,137 819,137 441,137										
	029-298), (566653-038,137 .043.384),	038,137										
	(566712.401,137 160.098).	(566712.401,137 160.098).										
	(56542, 285.867) (568523	361,137										
	(566438.727,137	727,137										
Pond	566522.63 137271.25	point				6100.000	4	Liquid	2007-4	216-T-4B	Rp-s 1972 Rp-dn 1995	
Trench	566666.50 136727.09	nogylod	15.2	3.0	3.7	46.452	2	Liquid	216T-2	216-T-5	Rp-s 1955 Rp-dn 1955	
Crib	567188.31 136663.17	polygon	39.5	16.9	7.6	667.260	2	Liquid	216T-2	216-T-6	Rp-s 1946 Rp-dn 1951	
Crib	566685.00 136659.56	polygon	94.5	25.6		2419.195	2	Liquid	216T-2	216-T-7	Rp-s 1948 Rp-dn 1955	The state of the s
Crib	567650.75 136726.91	uobklod		1.1		390.960	4	Liquid		216-T-8	1950 Rp-dn 1951	
Trench	567348.25 136844.84	point	15.2	3.0	8.	46.452	4				. Rp-s 1965 Rp-dn 1969 1972 RTD	1972 RTD

199.3 199.3 198.8 198.8 267.9 267.9 267.9 267.9 267.9 11.6 22.9 11.6 22.9 11.7 22.9 11.6 22.9 11.7 22.9 11.7 22.9 11.7 22.9 11.8 22.9 11.7 22.9 11.8 22.9 11.8 22.9 11.7 22.9 11.7 22.9 11.8 22.9 11.8 22.9 11.8 22.9 11.8 22.9 11.8 22.9 11.8 22.9 11.8 22.9 11.8 22.9 11.8 11.8 22.9 11.8 11.	139.3 25686.297 158.8 28609.064 340.0 182213.800 453.0 226500.000 453.0 226500.000 267.9 73495.595 158.5 29951.940 360.1 364625.560 360.1 364625.560 11.6 22.9 410.433 11.7 22.9 410.433 11.7 22.9 410.433 11.6 22.9 410.433 11.6 22.9 410.433 11.6 22.9 410.433 11.6 22.9 410.433 11.6 22.9 410.433 11.6 22.9 410.433 11.6 22.9 410.433 11.6 22.9 410.433 11.6 22.9 410.433 11.7 22.9 410.433 11.8 22.9 410.433 11.6 22.9 410.433 11.7 22.9 410.433 11.8 22.9 410.433 11.8 22.9 410.433 11.8 22.9 410.433 11.8 22.9 410.433 11.8 22.9 410.433 11.8 22.9 410.433 11.8 22.9 410.433 11.8 22.9 410.433		╼╸┃╸╽╶┈╎╴┃╴ ┃╽╴┃╶╶╿╌┃╌┷╌╌╴╽╢╌┈╢┆╏╺┞╪╫┼┼┼┼╢	RPs 1944 RPs 1946 RPs
Column C	156.8 28509.04 158.8 28509.064 158.8 28509.064 155.4 33924.475 283.5 21676.580 453.0 226500.000 21.0 4.3 33924.14 18.3 18.3 1098.114 11.7 22.9 410.433			RP-8 1960 RP-9
Column C	158.8 25686.297 340.0 1822 i 3802.4475 283.5 2167.580 453.0 226500.000 21.0 4.3 3990.114 18.3 18.3 19.3 10.98.114 11.7 22.9 410.433 11.7 22.9 410.433 11.7 22.9 410.433 11.7 22.9 410.433 11.7 22.9 410.433 11.7 22.9 410.433 11.7 22.9 410.433 11.7 22.9 410.433 11.7 22.9 410.433 11.7 22.9 410.433 11.7 22.9 410.433 11.7 22.9 410.433 11.8 6.1 29.186 7.6 6.1 29.186 7.6 6.1 29.186 7.6 6.1 29.186			RPS 1946 G-G-G-G-G-G-G-G-G-G-G-G-G-G-G-G-G-G-G-
The color of the	158.8 28599.064 340.0 182213.800 155.4 33924.475 283.5 21676.580 453.0 226500.000 21.0 4.3 29951.940 360.1 36.4 22.9 410.433 11.7 22.9 410.433 11.7 22.9 410.433 11.7 22.9 410.433 11.7 22.9 410.433 11.6 22.9 410.433 11.6 22.9 410.433 11.6 22.9 410.433 11.7 22.9 410.433 11.6 22.9 410.433 11.7 22.9 410.433 11.6 22.9 410.433 11.7 22.9 410.433 11.6 22.9 410.433 11.7 22.9 410.433 11.7 22.9 410.433 11.8 6.1 29.186 7.6 6.1 29.186 7.6 6.1 29.186			RP-8 1957 RP-dn RP-8 1957 RP-dn RP-8 1957 RP-dn RP-8 1957 RP-dn RP-8 1960 RP-dn RP-8 1964 RP-dn RP-8 1966 G-dn
Colored Colo	158.8 28509.064 155.4 33924.475 283.5 226500.000 283.5 226500.000 283.5 226500.000 283.5 226500.000 283.5 226500.000 283.6 22651.940 283.6 22651.940 283.6 22651.940 283.6 22651.940 283.6 22651.940 283.6 22651.940 283.6 22651.940 283.6 22651.940 283.6 22651.940 283.6 22651.940 283.6 22651.960 283.6 22651.9			Rps 1954 Rpd
Column C	340.0 182213.800 155.4 33924.475 283.5 21676.580 453.0 226500.000 267.9 73495.595 158.5 29651.940 360.1 364625.560 116. 22.9 410.433 117. 22.9 410.433 117. 22.9 410.433 118. 22.9 410.433 119. 22.9 410.433 117. 22.9 410.433 118. 22.9 410.433 119. 22.9 410.433 111. 22.9 410.433 111. 22.9 410.433 112. 22.9 410.433 113. 22.9 410.433 114. 6.1 22.166 115. 6.1 22.916 116. 22.9 410.433 117. 22.9 410.433 118. 6.1 22.916 119. 6.1 22.916 111. 6. 12.9 22.916 111. 6. 12.9 23.166 111. 6. 12.9 410.433 111. 6. 12.9 410.433 111. 6. 12.9 410.433 111. 6. 22.9 410.433 111. 6. 12.9 23.166 111. 6. 12.9 410.433 111. 6. 12.9 410.433 111. 6. 12.9			RP-8 1957 RP-9
1869-06-1-174-17-18-2-1-1-17-18-2-1-1-17-18-2-1-1-17-18-2-1-1-17-18-2-1-1-17-18-2-1-1-17-18-2-1-1-17-18-2-1-1-17-18-2-1-1-1-17-18-2-1-1-1-17-18-2-1-1-1-1-1-1-1-1-1-1-1-1-1-1-1-1-1-	155.4 33924.475 283.5 21676.580 267.9 73495.595 158.5 23951.940 360.1 364625.560 116.22.9 410.433 117.22.9 410.433 117.22.9 410.433 117.22.9 410.433 117.22.9 410.433 117.22.9 410.433 118.22.9 410.433 117.22.9 410.433 118			RP-5 1957 RP-dn RP-5 1957 RP-dn RP-5 1970 RP-dn RP-5 1961 RP-dn RP-5 1944 RP-dn RP-5 1944 RP-dn RP-5 1946 RP-dn
Section Sect	453.0 226500.000 267.9 73495.595 158.5 29951.940 360.1 364625.560 21.0 4.3 5334.000 21.0 4.3 18.3 18.3 1098.114 11.7 22.9 410.433 11.7 22.9 410.433 11.7 22.9 410.433 11.7 22.9 410.433 11.7 22.9 410.433 11.6 22.9 410.433 11.6 22.9 410.433 11.6 22.9 410.433 11.6 22.9 410.433 11.7 22.9 410.433 11.6 22.9 410.433 11.7 22.9 410.433 11.8 61 29.196 11.9 61 29.196 11.1 61 29.196 11.1 61 29.196 11.1 61 29.196 11.1 61 29.196 11.1 61 29.196 11.1 61 29.196 11.1 61 29.196 11.1 61 29.196 11.1 61 29.196			RPs 1961 RPs 1961 RPs 1961 RPs 1961 RPs 1961 RPs 1961 RPs 1961 RPs 1964 RPs 1964 RPs 1966 RPs
Section Sect	267.9 72495.595 158.5 29951.940 360.1 364625.560 4.3 9.990 4.3 9.990 4.3 9.990 11.6 22.9 410.433 11.7 22.9 410.433 11.7 22.9 410.433 11.7 22.9 410.433 11.7 22.9 410.433 11.7 22.9 410.433 11.7 22.9 410.433 11.6 22.9 410.433 11.6 22.9 410.433 11.6 22.9 410.433 11.6 22.9 410.433 11.6 22.9 410.433 11.6 22.9 410.433 11.7 22.9 410.433 11.8 6.1 29.186 7.6 6.1 29.186 7.6 6.1 29.186 7.6 6.1 29.186			RPs 1967 RP RP RP RP RP RP RP RP RP RP RP RP RP
Section Sect	158.5 29651.940 364625.560 360.1 364625.560 360.1 364625.560 360.1 364625.560 360.1 364625.560 360.1 364625.560 360.1 364625.560			RP-5 1961 RP-6 RP-5 1967 RP-6 RP-5 1967 RP-6 RP-5 1944 RP-6 RP-5 1944 RP-6 RP-7 1946 RP-6 RP-8 1946 RP-6
Secretar Secretary Secreta	210			RPS 1967 RP-day RPS 1967 RP-day RPS 1967 RP-day RPS 1945 G-day RPS
1985 1982	21.0 5334.000 21.0 4.3 9990 11.5 22.9 410.433 11.7 22.9 410.433 11.7 22.9 410.433 11.7 22.9 410.433 11.7 22.9 410.433 11.6 22.9 410.433 11.6 22.9 410.433 11.6 22.9 410.433 11.6 22.9 410.433 11.6 22.9 410.433 11.6 22.9 410.433 11.7 22.9 410.433 11.8 6.1 29.186 11.9 6.1 29.186 11.9 6.1 29.186 11.9 6.1 29.186 11.9 6.1 29.186 11.9 6.1 29.186 11.9 6.1 29.186			RPs 1986 RP day RPs 1986 RP day RPs 1986 RP day RPs 1986 G-day RPs
STATE STAT	21.0 4.3 9.900 18.3 18.3 10.98.114 11.6 22.9 410.433 11.7 22.9 410.433 11.7 22.9 410.433 11.7 22.9 410.433 11.7 22.9 410.433 11.7 22.9 410.433 11.6 22.9 410.433 11.6 22.9 410.433 11.6 22.9 410.433 11.6 6.1 29.186 11.5 6.1 29.186 11.5 6.1 29.186 11.5 6.1 29.186 11.5 6.1 29.186 11.5 6.1 29.186 11.5 6.1 29.186 11.5 6.1 29.186			RPs 1944 RP RP RP RP RP RP RP RP RP RP RP RP RP
1975 1975	18.3 18.3 1098.114 11.6 22.9 410.433 11.7 22.9 410.433 11.7 22.9 410.433 11.7 22.9 410.433 11.7 22.9 410.433 11.7 22.9 410.433 11.6 22.9 410.433 11.6 6.1 29.186 11.5 6.1 29.186 11.5 6.1 29.186 11.5 6.1 29.186 11.5 6.1 29.186 11.5 6.1 29.186 11.5 6.1 29.186 11.5 6.1 29.186 11.5 6.1 29.186			R R R R R R R R R R R R R R R R R R R
Section Sect	22.9 410.433 22.9 410.433			7 7 7 7 7 7 7 7 7 7 7 7 7 7 7 7 7 7 7
696771 64 10 10 10 10 10 10 10 10 10 10 10 10 10	22.9 410.433 22.9 410.433			R R R R R R R R R R R R R R R R R R R
1	22.9 410.433 22.9 410.433			RPS 1946 G-G RPS 1946 G-G RPS 1946 G-G RPS 1947 G-G RPS 1947 G-G RPS 1947 G-G RPS 1945 G-G RPS 1
6667700 5667700 <t< td=""><td>22.9 410.433 22.9 410.433 22.9 410.433 22.9 410.433 22.9 410.433 22.9 410.433 22.9 410.433 22.9 410.433 22.9 410.433</td><td></td><td></td><td>RPs 1947 G-dn RPs 1946 G-dn RPs 1945 G-dn RPs 1946 G-dn RPs 1946 G-dn RPs 1946 G-dn RPs 1946 G-dn RPs 1946 G-dn RPs 1946 G-dn RPs 1946 G-dn RPs 1946 G-dn</td></t<>	22.9 410.433 22.9 410.433 22.9 410.433 22.9 410.433 22.9 410.433 22.9 410.433 22.9 410.433 22.9 410.433 22.9 410.433			RPs 1947 G-dn RPs 1946 G-dn RPs 1945 G-dn RPs 1946 G-dn RPs 1946 G-dn RPs 1946 G-dn RPs 1946 G-dn RPs 1946 G-dn RPs 1946 G-dn RPs 1946 G-dn RPs 1946 G-dn
696217.05 Colonization Colonization <td>22.9 410.433 22.9 410.433 22.9 410.433 22.9 410.433 22.9 410.433 22.9 410.433 22.9 410.433 22.9 410.433</td> <td></td> <td></td> <td>RP-s 1945 G-dn RP-s 1945 G-dn RP-s 1944 G-dn RP-s 1946 G-dn RP-s 1946 G-dn RP-s 1952 G-dn</td>	22.9 410.433 22.9 410.433 22.9 410.433 22.9 410.433 22.9 410.433 22.9 410.433 22.9 410.433 22.9 410.433			RP-s 1945 G-dn RP-s 1945 G-dn RP-s 1944 G-dn RP-s 1946 G-dn RP-s 1946 G-dn RP-s 1952 G-dn
96677 51 31871 52 9 1014 5	22.9 410,433 22.9 410,433 22.9 410,433 22.9 410,433 22.9 410,433 22.9 410,433 22.9 410,433 22.9 410,433			RP-8 1949 G-dn RP-8 1944 G-dn RP-8 1946 G-dn RP-8 1946 G-dn RP-8 1952 G-dn
966776 51 51 51 51 51 51 51 51 51 51 51 51 51	22.9 410.433 6.1 29.186 6.1 29.186 6.1 29.186 6.1 29.186 6.1 29.186 7.22.9 410.433		++	Rp-s 1945 G-dn Rp-s 1946 G-dn Rp-s 1952 G-dn
Secretaria Deliyopa	6.1 29.186 6.1 29.186 6.1 29.186 6.1 29.186 6.1 29.186 7.2 410.433	+		Rp-s 1952 G-dn
6667468 91 159610 2 100 0 0 0 0 0 0 0 0 0 0 0 0 0 0 0 0 0 0	6.1 29.186 6.1 29.186 6.1 29.186 2.2 9 410.433 2.2 9 410.433			Rp-s 1952 G-dn
Colorador Colo	6.1 29.186 6.1 29.186 22.9 410.433 72.9 410.433		H	Rp-s 1952 G-dn
6667.54 (1987) Characterists Charact	22.9 410.433 22.9 410.433 22.9 410.433			Rp-s 1946 G-dn
17. 22.9 40.433 2. 1. 1. 2. 2. 40.433 2. 2. 1. 2. 40.433 2. 2. 2. 2. 2. 2. 2.	22.9 410.433 22.9 410.433	Cake		Rp-s 1949 G-dn
6667548 8 136716 6700 6700 6871 8 136716 2117K-161 RP-1 1950 C-1		Cake	+-	Rp-s 1950 G-dn Rp-s 1950 G-dn
66674.28 15616.50 100/gan 147 22.9 410.433 2 10µµ/5316.044 241172 241174.106 Rps 1920 Gan 147 22.9 10µµ/5316.044 241172 241174.106 Rps 1920 Gan 147 22.9 10µµ/5316.044 241172 241174.106 Rps 1920 Gan 147 22.9 10µµ/5316.044 241172 241174.106 Rps 1920 Gan 147 22.9 10µµ/5316.044 241172 241174.107 Rps 1920 Gan 147 22.9 10µµ/5316.044 241172 241174.107 Rps 1920 Gan 147 22.9 10µµ/5316.044 241172 241174.107 Rps 1920 Gan 147 22.9 10µµ/5316.044 241172 241174.107 Rps 1920 Gan 147 22.9 10µµ/5316.044 241172 241174.107 Rps 1920 Gan 147 22.9 10µµ/5316.044 241172 241174.107 Rps 1920 Gan 147 22.9 10µµ/5316.044 241172 241174.117 Rps 1920 Gan 147 241174.118 Rps 1920 Gan 147 241174.118 Rps 1920 Gan 147 241174.118 Rps 1920 Gan 147 241174.118 Rps 1920 Gan 147 241174.118 Rps 1920 Gan 147 241174.118 Rps 1920 Gan 147 241174.118 Rps 1920 Gan 147 241174.118 Rps 1920 Gan 147 241174.118 Rps 1920 Gan 147 241174.118 Rps 1920 Gan 147 241174.118 Rps 1920 Gan 147 241174.118 Rps 1920 Gan 147 241174.118 Rps 1920 Gan 147 1920	22.9 410.433		H	Rp-s 1950 G-dn
14 22.9 4.104.33 2.1 1.0 1.0 2.1	22.9 410.433 22.9 410.433	-		Rp-s 1952 G-dn Rp-s 1952 G-dn
5969/14 130 100 100 100 100 14 12.29 4 (1.53 1.50 1.00	22.9 410.433			Rp-s 1952 G-dn
666774 41 13271 94 polygon 14.5 229 410433 2 Liquid/Salt Cark 24172 2417X-111 RPs 1990 G-d-d-d-d-d-d-d-d-d-d-d-d-d-d-d-d-d-d-d	22.9 410.433			Rp-s 1949 G-dn
Septimore Sept	22.9 410.433	-		Rp-s 1950 G-dn
566742 69 13624 17 Polygon 14,2 29,9 4104dSalf Carke 24117.2 24117.4 14,7 13 14,0 22.9 410433 2 LiquidSalt Carke 24117.2 241.1 14.7 14,1 RPs 1952 G-dn 566742.69 136249.03 2 LiquidSalt Carke 2411.2 241.1 14.7 14.6 22.9 410433 2 LiquidSalt Carke 2411.2 241.1 14.7 15.9 Cod 566742.63 13220.1 Polygon 14.3 22.9 410433 2 LiquidSalt Carke 2411.2 241.1 14.7 17.1 RPs 1952 G-dn 566742.63 13220.01 Polygon 14.3 22.9 410433 2 LiquidSalt Carke 241.7 241.7 241.7 17.1 RPs 1952 G-dn 566742.63 136445.6 241.2 241.7 14.1 14.0 30.0 30.0 30.0 40.0 30.0 40.0 30.0 40.0 30.0 40.0 30.0 40.0 30.0 40.0 30.0 40.0 30.0	22.9 410.433	+		Rp-s 1950 G-dn
666742 69 136249 03 polygon 14.2 22.9 4 10433 2 Liquid/Salt Cake 24172 2417X115 R-s 1952 G-dn 568040 366742 69 136249 03 366742 69 136249 03 2 Liquid/Salt Cake 2417 2 2417X115 R-s 1952 G-dn 568742 63 136241 367542 63 136240 17 367542 63 136241 367542 63 136241 367542 63 136241 367542 63 136241 367542 63 136241 367542 63 136241 367542 63 136241 367542 63 136241 367542 63 136241 367542 63 136241 367542 63 136241 367542 63 136241 367542 63 136241 367542 63 136241 367542 63 136719	22.9 410.433 22.9 410.433		+	Rp-s 1952 G-dn Rp-s 1952 G-dn
667/34 25 30000 C 667/34 25 30000 C	22.9 410.433			Rp-s 1952 G-dn Rp-s 1952 G-dn
566742.63 36284.1 Polygon 11.0 3.0 5.5 33.445 2 Liquid/Salt Cake 241-7.718 Rps 1952 G-dn 566774.23 36844.58 polygon 11.0 3.0 5.5 410.433 2 Liquid/Salt Cake 241-7.12 241-77-102 Rps 1953 G-dn 566774.25 36446.50 polygon 13.6 22.9 410.433 2 Liquid/Salt Cake 241-77-102 Rps 1953 G-dn 566773.44 36384.41 polygon 13.6 22.9 410.433 2 Liquid/Salt Cake 241-77-102 Rps 1953 G-dn 566773.44 36384.41 polygon 13.6 22.9 410.433 2 Liquid/Salt Cake 241-77-102 Rps 1953 G-dn 566742.50 136024.50 polygon 13.6 22.9 410.433 2 Liquid/Salt Cake 241-77-103 Rps 1953 G-dn 566742.50 136024.50 polygon 14.0 22.9 410.433 2 Liquid/Salt Cake 241-77-103 Rps 1953 G-dn 566742.50 136024.50 polygon 14.0 22.9 410.433 </td <td>22.9 410.433</td> <td> - </td> <td>H</td> <td>Rp-s 1952 G-dn</td>	22.9 410.433	-	H	Rp-s 1952 G-dn
666773.31 136446.58 polygon 13.6 22.9 410.433 2 Liquid/Salt Cake 2417-2 24177-101 Rps 1953 G-dn 566742.51 136446.50 566773.31 136446.50 polygon 13.6 22.9 410.433 2 Liquid/Salt Cake 2417-2 24177-102 Rps 1953 G-dn 566773.81 136446.50 566773.31 136416.50 polygon 13.6 22.9 410.433 2 Liquid/Salt Cake 2417-2 24177-102 Rps 1953 G-dn 566773.41 136384.41 566772.38 13654.44 polygon 13.6 22.9 410.433 2 Liquid/Salt Cake 2417-2 24177-105 Rps 1953 G-dn 566773.50 136024.50 56672.3.6 136024.50 polygon 4 561.433 2 Liquid/Salt Cake 2417-2 24177-105 Rps 1953 G-dn 56677.81 565673.50 136024.50 polygon 56345.000 4 Soil-Debris 2007-4 RNWSF Rps 1988 Rp-dn 567548.81 567548.81 136719.16 polygon 60.0 18.3 1098.114 Barrels/Drums/Buckets/Cans 4 Soil-Debris 2007-4 RWSF Rps 1985 Rp-dn 567548	3.0 5.5 33.445		+	Rp-s 1952 G-dn Rp-s 1949 G-dn
Septimentary	12 5 27 0 410 423	İ		Ro-e 1953 G-dn
666773.31 136415.60 polygon 13.6 22.9 410.433 2 Liquid/Salt Cake 241172 24177-104 Rps. 1933 G-dn 666773.41 136415.42 polygon 13.6 22.9 410.433 2 Liquid/Salt Cake 24177-106 Rps. 1933 G-dn 666742.38 136384.33 polygon 13.6 22.9 410.433 2 Liquid/Salt Cake 2417-2 24177-106 Rps. 1933 G-dn 566742.38 136384.33 polygon 14.0 22.9 410.433 2 Liquid/Salt Cake 2417-2 24177-106 Rps. 1933 G-dn 566673.50 136024.50 polygon 4 Soil-Debris 2007-4 RMVSF Rps. 1988 Rp-dn 567548.81 136719.16 polygon 60.0 18.3 1098.114 Barrels/Douns/Buckets/Cans 4 Soil-Debris 2007-4 TRUSAF Rps. 1985 Rp-dn	6 22.9 410.433			Rp-s 1953 G-dn
566773.44 136384.41 polygon 13.6 22.9 410.433 2 Liquid/Salt Cake 24.17-105 Rps. 1983 G-dn 566742.38 136384.33 polygon 14.0 22.9 410.433 2 Liquid/Salt Cake 24.17-106 Rps. 1983 G-dn 565673.50 136024.50 polygon 56345.000 4 Soll-Debris 2007-4 RMWSF Rps. 1988 Rp-dn 567548.81 136719.16 polygon 60.0 18.3 1098.114 Barrelis/Drums/Buckets/Cans 4 Soll-Debris 2007-4 TRUSAF Rps. 1985 Rp-dn	6 22.9 410.433 6 22.9 410.433	2.42.2		Rp-s 1953 G-dn Rp-s 1953 G-dn
956/73.50 35024.50 polygon 18.3 1098.114 Barrels/Drums/Buckets/Cans 4 Soil-Debris 2007-4 Riving Rp-6 1988 Rp-6n 567548.81 36718.16 polygon 60.0 18.3 1098.114 Barrels/Drums/Buckets/Cans 4 Soil-Debris 2007-4 TRUSAF Rp-s 1985 Rp-6n 567548.81 36718.16 polygon 60.0 18.3 1098.114 Barrels/Drums/Buckets/Cans 4 Soil-Debris 2007-4 TRUSAF Rp-s 1985 Rp-6n 2007-4 TRUSAF Rp-s 2007-4 TRUS	6 22.9 410.433			Rp-s 1953 G-dn
567548.81 136719.16 polyton 60,0 18.3 1098.114 Barrels/Drums/Buckets/Cens 4 Soil-Debris 2001-4 TRUSAF Rp-s	0 22.9 410.433 56345.000			Rp-s 1988 Rp-dn
567548.81 135719.16 polyaon 60.0 18.3 1098.114 Barrels/Drums/Buckets/Cans 4 Soli-Debris 2007-4 TRUSAF Rp-s				
567548.81 136719.16 polygon 60.0 18.3 1098.114 Barnels/Drums/Buckets/Cans 4 Solt-Debris 2007-4 TRUSAF Rp-s				
56/548/81 136/19/19 16 10.0 10.0 10.0 10.0 10.0 10.0 10.0 1	And Chatalandhan a Chalana Chatalana	Ochice		
	10.3	Silva Casa		}
Release 566744.06 136186.31 point 30.5 38.1 1161.288 2 Liquid 2007-2	38.1	Liquid		Rp-s 1954
ed Release 566744.06 136186.31 point 30.5 38.1 1161.288 2 Liquid	56345,000 18.3 1098,114 Barrels/Drums/Buckets/Cans 38.1 1161.288		N [N .N]	

it tt	į						:		!		:		:	!					
# の #1 の #1		- 1					* : : : : : : : : : : : : : : : : : : :	1							.		:		
O ± 1 O 1# O1 Rp-dn 1971	Kp-dn 1953	Rp-s 1975 Rp-dn 1975	Kp-s 1954 Kp-dn 1954	Rp-s 1952 Rp-dn 1952	1973 Rp-dn 1973 1947 Rp-dn 1947 1953 Rp-dn 1953	1954 Rp-dn 1954	Rp-s 1954 G-dn 1954	1955 Rp-dn 1955	Rp-dn 1954	Rp-dn 1950 ABC 1982	ABC 1984	G-dn 1966	1945 Rp-dn 1945	1969 Rp-dn 1969	Rp-dn 1998 Rp-dn 1975 Rp-dn 1986	Rp-s 1969 Rp-dn 1969	Rp-s 1969 Rp-dn 1969	G-dn 1998 Rp-dn 1966 Rp-dn 1988 Rp-dn 1989 Rp-dn 1995 Rp-dn 1995 Rp-dn 1995 Rp-dn 1995 Rp-dn 1996 ABC 1998 ABC 1999 ABC 1999 ABC 1990 ABC 1990 ABC 1990 ABC 1990 ABC 1990 ABC 1990 ABC 1990 ABC 1990	
10 5 10 10 5 1 29 Rp-s 1971 Rp-dn		: :		;	5 5 5 8 8 8	R P-s		8. 8.	14 Rp-s 1954	5 Rp-s 1950 35 Rp-s 1982	1984 Rp-s 1984	17 Rp-s 1966	Rp-s	Rp-s 1969	Rp-s 1979 Rp-s 1954 Rp-s 1983	Rp-s 1969	Rp-s 1969	RPs 1995 RPs 1965 RPs	
UPR-200-W-129	UPR-200-W-1	UPR-200-W-134	UPR-200-W-135	UPR-200-W-14	UPR-200-W-150 F UPR-200-W-2 F UPR-200-W-21 F	UPR-200-W-28	UPR-200-W-29	UPR-200-W-38	UPR-200-W-44	UPR-200-W-5 UPR-200-W-85	UPR-200-W-88	UPR-200-W-97	UPR-200-W-98	WRAP	300_RLWS 300_RRLWS 300_VTS	300-121	300-123	300-16 300-214 300-224 300-24 300-25 300-25 300-25 300-26 300-26 300-26 300-26 300-26 300-26 300-26 300-39 300-30 300-40 300-40	
2001-2		2007-4	2001-2	2007-4	2001-2 2001-4 2001-2	200T-2	200T-2	2001-2	2001-4	2001-2	200T-4	2001-2	2001-2	2001-4	300R-4 300R-4 300R-4	316R-4	316R-4	31684 31684 31684 30088 300884 30088 3008	
R Liquid	Liquid	Soil-Debris	Liquid	Liquid	Liquid Liquid Liquid	Liquid	Liquid	Liquid	Soil-Debris	Liquid	Liquid	Liquid	Liquid	Cement	Liquid Liquid Cement	Liquid	Fidnid	Sol-Debris Liquid Liquid Liquid Sol-Debris Cement Sol-Debris Liquid Sol-Debris Liquid Liquid Sol-Debris Sol-Debris Sol-Debris Sol-Debris Sol-Debris Sol-Debris Sol-Debris Sol-Debris Sol-Debris Sol-Debris Liquid Liquid Liquid Liquid Liquid	
×			7	4	242	2				2 4		2	2	ms/Buckets/Cans 4	hent 4	4	densate 4	er Runoff	_
6660	666.0	0.999 Barrels/Drums/Buckets/Cans	9 9 9 0	666.0	0.999 0.999 1337.804	278.709	696,773	371.612	46.452 Soil	0.999	. 666.0	666.0	666.0	4459.346 Barrels/Drums/Buckets/Cans	256.032 374.172 8844.370 Soil/Equipment	7 1.473 Water	0.369 Steam Condensate	442.2 50il 346.386 82.296 12.1920 25.71.830 99.900 Chemicals 4422.510 450.000 0.999 2800.000 350.000 0.999 Soil 1055.000 5644.505 275.922 Equipment 158.813 1.486 Stormwater 1.4	
9 1 9			-		27.4	- 0	22.9	: :	6.1			6.0		61.0	0.3 0.3 85.34	1.37	69.0	15.2 0.3 0.5 0.5 20.0 1.0 1.0 6.5 6.5 6.5 1.0 1.0 1.0 1.0 1.0 1.0 1.0 1.0 1.0 1.0	
- -			12.2		48.8	30.5	30.5		9.7				:	73.2	853.4 1247.2 103.63	:		22.9 274.3 243.6 71.5 30.0 30.0 30.0 168.0 116.8 27.4 116.8	
point G	point_	point	point	point	point point	point	polygon	point		point	point	point	point	polygon	line line polygon	polygon .	point	point point polygon polygon polygon polygon polygon polygon polygon polygon polygon polygon	_
0.00							:	:											
566804.88 136246.78	567101.50 136094.02	566241,19 136258.17	567119.19 136074.44	566938.25 136540.31	566773.38 136415.56 567520.00 136745.00 567577.75 136822.78	567064.19 136107.53	566907.88 136595.58	567603.00 136840.58	#######################################	567064.31 136088.02 567513.06 136923.69	568024.44 136021.83.	566902.81 136595.44	567510.69 136736.73	565882.69 136553.25	594156.94 115933.27 ######## 593295.31 116400.06	594334.75 115664.34	593961.75 116052.34	593775.44 116075.94 594192.19 115607.46 ####################################	
Unplanned Release	Unplanned Release	Unplanned Release	Unplanned Release	Unplanned Release	Unplanned Release Unplanned Release Unplanned Release	Unplanned Release	Unplanned Release	· Unplanned Release	Unplanned Release	Unplanned Release Unplanned Release	Unplanned Release	Unplanned Release	Unplanned Release	Process Unit/Plant	Radioactive Process Radioactive Process Process Unit/Plant	French Drain	French Drain	Unplanned Releast Trench Radioactive Process Trench Unplanned Releast Unplanned Releast Unplanned Releast Unplanned Releast Unplanned Releast Unplanned Releast Unplanned Releast Unplanned Releast Unplanned Releast Unplanned Releast Unplanned Releast Unplanned Releast French Drain	

Storage	1 0 % 1 0 % 12 U I S U I S U I	s O	Polygon	13.65504 10	S 1 D 1 D 1 D 1 D 1 D 1 D 1 D 1 D 1 D 1	14.840 Barrels/Drums/Buckets/Cans	S 1 S I ns/Buckets/Cans 4	Soil and Liquid	300R-4	9 303-M-SA	Rp-s 1983 ABC 1987	다. H (O위)이제
											000	
Process Unit/Plant	594012.88 116273.00	ď	Polygon			99.900 Chemicals	4	Cement	300R-4	303-M-UOF	1983 ABC	
Storage	593723.38 116159.29	ď	Polygon	36.8808	11.5824 5.4864	427.168 Chemicals	*	Soil and Liquid	300R-4	305-B_SF	Rp-s 1978 ABC 1978	
Retention Basir Process Unit/Plant	594163.31 115909.95 594148.88 115693.64	<u> </u>	polygon Point	8.5 4.2672	5.2 2.7 4.2672 4.8768	44 222 18.209 Chemicals	4 4	Liquid	300R-4 316R-4	307_RB 309-WS-1	Rp-s 1953 Rp-dn 2005 Rp-s 1961 ABC 1969	
		<u></u>									-	-
_	-											
Process Unit/Plant	594127.63 115705.52	<u>a</u>	Point	7.9735681 4.8249841	249841 4.8768	38.462 Equipment	4	Cement	316R-4	309-WS-2	Rp-s 1960 ABC 1969	
Storace	593877 56 116107 71		Polygon			99,900 Barrels/Drums/Buckets/Cans	ns/Buckets/Cans 4	Soil and Liquid	300R-4	313_ESSP	Rp-s 1969 ABC 1969	
		-								1		
Pond	594283.63 116106.10	6 (594161.253,116 polygon 208.892), (59429.780,116	olygon	182.9		32000.000	4	Liquid	300R-4	316-1	Rp-s 1943 Rp-dn 1975	
		(594438.307,116 (170.505),									-	
		(594191.295,116 006.943),										
Pond	594238.69 116566.36	(594161,253,116 208.892) 7 (594331,491,116 polygon	olygon	189.0	182.9	40000.000	4	Liquid	300R-4	316-2	Rp-s 1949 Rp-dn 1974	
		724.613), (594131.211.116 642.832), (594126.204,116										
		492.622), (594166.260,116, 389.144), (594379.892.116										
		392.482), (594379.892.116, 554.375),										
Trench	594273.63 115861.58 590974.44 121671.41	(594331.491,116 724.6131 polygon point	oolygon	182.9	3.0 6.1	557.418 62.802	4 4	Liquid	316R-4 616P-4	316-3	Rp-s 1953 Rp-dn 1963 Rp-s 1948 Rp-dn 1956	
Trench		5 (594114.705,116.pc 392.304). (594105.094,116 887.288)	oolygou	467.9	3.0 3.7	1426.062	寸	Liquid	316K-4	6-912	E	
		(593992.961,116 (887.288),										
		(593992.951,116, 392.304), (594114.705.116.										
Process Unit/Plant	593983.22 115804.51	392.304) P	Polygon			99,900 Chemicals	4	Cement/Liquid	300R-4	325_WTF	Rp-s 1969 ABC 1969	
Drain/Tile Field Trench	594641.25 115364.73 594592.13 115395.33	ā. š	polygon point		2.1	831.109 99.900 Animal Waste	4	ridniq Fidniq	316R-4 316R-4	331_LSLDF 331_LSLT2	Rp-s 1970 Rp-dn 1974 Rp-s 1966 Rp-dn 1974	
Storage	594003.44 116284.65	a	Polygon			99.900 Barrels/Drun	Barrels/Drums/Buckets/Cans 4	Liquid	300R-4	333_ESHWSA	Rp-s 1964 ABC 1964	
Storage	593907.44 116149.45	į ū	Polygon			99,900 Chemicals	4	Sail-Debris	300R-4	3712_USSA	Rp-s 1961 ABC 1961	
Unplanned Releass Unplanned Releass Unplanned Releass Unplanned Releass Unplanned Releass Unplanned Releass Unplanned Releass Unplanned Releass	59447.31 115927.14 593942.5 115786.88 59471.00 115925.57 594024.81 115789.26 594290.13 116037.09 594290.13 116037.09	X & & & & & & & & & & & & & & & & & & &	point point point polygon polygon point	12.2	0.9	3.7 0 999 0 587 3.716 240,686 0 999 0 999	444444	ridnig ridnig ridnig ridnig ridnig ridnig ridnig ridnig	300R4 300R4 300R4 300R4 300R4 300R4	UPR-300-1 UPR-300-10 UPR-300-11 UPR-300-2 UPR-300-34	Rps 1969 Rp-dn 1969 Rps 1977 Rp-dn 1977 Rps 1977 Rp-dn 1977 Rps 1979 Rp-dn 1979 Rps 1974 Rp-dn 1977 Rps 1973 Rp-dn 1977 Rps 1973 Rp-dn 1977	

Rp-s	JPR-300-45 Rp-s 1985 Rp-dn 1985	RP-S	Rp-S	JPR-300-FF-1 Rp-s 1945 Rp-dn 1990	4843 Rp-s 1986 Rp-dn 1997			600-117 Rp-s 1994 ABC 2020	600-58 Rp-s 1988 Rp-dn 2020	600-59 Rp-s 1976 Rp-dn 1976	600-259 Rp-s 1984 Rp-dn 1994	 Rp-s		Rp-s	Rp-s	618-2 Rp-s 1951 Rp-dn 1954	Rp-s 1954 Rp-dn	Rp-s 1955 Rp-dn	Rp-s 1945	618-7 Rp-s 1960 Rp-dn 1973	Rp-s 1954	618-9 Rp-s 1950 Rp-dn 1956
	300R-4	- 		٠.	4000 4			300R-4	616M-4	600M-4	600P-4	 316R-4	616P-4	616M-4	316R-4	316R-4	316R-4	316R-4	316R-4	316R-4	316R-4	316R-4
Liquid	Liquid	Liquid	Liquid	Soil-Debris	Soil-Debris		1	Cement	Liquid	Soil-Debris	Soil-Debris	Soil-Debris	Soil-Debris	Soil-Debris/Cemen	Soil and Liquic	Soil-Debris	Soil-Debris	Soil-Debris	Soil-Debris	Soil-Debris	Soil-Debris	Soil-Debris
25.948	666.0	666.0	7.432	0.999	148,645 Dangerous and mixed alkali	metal wastes including mixed	sodium waste	16187.430 4	6,999	27.877	625.000	 3299.915993	23225.761	34838.641	580.644	6990.954	6243.084	12172.846	5376.000	43736.522	5574.183	687.483
7			6.1 0.5		12.2		٠	91.4	4.6	4.6	25.0	45.7	152.4	114.3	15.2 7.62		51.2 4.572				30.5	
polygon	point	point	point 1.2	ž.	polygan 12.2			polygon 143.3		oolygon 6.1	25.0	polygon 97.5	polygon 152.4				polygon 121.9				polygon 182.9	
s ()	8		00	point	8			od .		 . 8		 - 8	. 6				. 6	od	. 00	00		<u></u>
593891.69 116112.02	593895.88 116107.51	594000,00 115760,00	594161,88 115662.42	594152.06 116283.70	587150,38,123340,51			593723.23 117350.94	589348.04 127925.03	 589323.19.127908.42	591500.00 121500.00	 594020.94 116233.76	590834.00 121723.23	588977.31 127263.38	592879.63 116237.92	594020.63 116360.76	593961,75 116367.56	593929.31 117011.69	594184,06 116830,02	593222.88 116585.24	593820.06 116409.59	592821 50 116325 00
Unplanned Release	Unplanned Release	Unblanned Release	Unplanned Release	Unplanned Release	Storage			Process Unit/Plant	French Drain	Storage	Laboratory	Burial Ground	Bunal Ground	Burial Ground	Bural Ground	Burial Ground	Burial Ground	Burial Ground	Burial Ground	Bunal Ground	Burial Ground	Burnal Ground

Distribution

	. of pies			. of pies	
CU	pies		Co	pics	
ON	ISITE		8	Fluor Hanford, Inc.	
2	DOE Office of River Protection			J. V. Borghese	E6-35
				F. M. Coony	E6-35
	R. M. Yasek	H6-60		B. H. Ford	E6-35
	R. W. Lober	H6-60		T. W. Fogwell	E6-35
				R. Jackson	E6-35
9	DOE Richland Operations Office	2		V. J. Rohay	E6-35
				L. C. Swanson	E6-35
	B. L. Charboneau	A6-33		M. E. Todd-Robertson	E6-35
	B. L. Foley	A6-38			
	J. P. Hanson	A5-13		Stoller	
	R. D. Hildebrand	A6-38			
	J. G. Morse	A6-38		R. G. McCain	B2-62
	K. M. Thompson	A6-38			_
	S. H. Wisness	A3-04	50	Pacific Northwest National I	Laboratory
	DOE Public Reading Room (2)	H2-53			***
				R. L. Aaberg	K3-54
5	Bechtel Hanford Inc.			C. Arimescu	K6-04
		***		M. P. Bergeron	K9-36
	P. G. Doctor	H9-01		B. N. Bjornstad	K6-81
	K. R. Fecht	H9-04		R. W. Bryce	E6-35
	K. A. Gano	H6-60		A. L. Bunn	K6-85
	J. K. Linville	H0-23		K. J. Cantrell	K6-81
	S. G. Weiss	H0-23		Y. J. Chien	K6-81
_				R. L. Dirkes	K6-75
9	CH2M HILL Hanford Group, In	ıc.		J. L. Downs	K6-85
		F/ 25		D. W. Engle	K5-12
	F. J. Anderson	E6-35		P. W. Eslinger	K6-04
	A. J. Knepp	H6-03		M. J. Fayer	K9-33 K9-36
	M. N. Jarayssi	H6-03		E. J. Freeman	K9-36 K9-33
	F. M. Mann	E6-35		M. D. Freshley	K9-33 K9-33
	W. J. McMahon	E6-35		G. W. Gee	K9-33 K6-81
	C. W. Miller	H6-62 E6-35		T. J Gilmore D. G. Horton	K6-81
	D. A. Myers	H6-62		C. T. Kincaid	K9-33
	C. D. Wittreich	H8-44		G. V. Last (5)	K6-81
	M. I. Wood	По-44		C. A. LoPresti	K5-12
2	Fluor Federal Services			W. J. Martin	K6-81
2	FIUOT FEUETAL SERVICES			T. B. Miley	K6-04
	R. Khaleel	E6-17		C. J. Murray	K6-81
	R. J. Puigh	E6-17		C. J. Iviuitay	1001
	IX. J. I UIKII	LU-I/			

No. of Copies		No. of Copies	
B. A. Napier	K3-54	D. L. Strenge	K3-54
W. E. Nichols	K9-33	M. B. Triplett	K6-04
G. W. Patton	K6-75	P. D. Thorne (5)	K9-33
J. V. Ramsdell, Jr.	K3-54	A. L. Ward	K9-33
S. P. Reidel	K6-81	M. D. White	K9-36
M. C. Richmond	K9-33	M. D. Williams	K9-36
R. G. Riley	K6-96	S. K. Wurstner	K9-36
M. L. Rockhold	K9-36	S. B. Yabusaki	K9-36
R. J. Serne	P7-22	Hanford Technical Library (2)	H2-53

Groundwater Data Package for the 2004 Composite Analysis

P. D. Thorne

August 2004

Prepared for the U.S. Department of Energy under Contract DE-AC06-76RL01830

DISCLAIMER

This report was prepared as an account of work sponsored by an agency of the United States Government. Neither the United States Government nor any agency thereof, nor Battelle Memorial Institute, nor any of their employees, makes any warranty, express or implied, or assumes any legal liability or responsibility for the accuracy, completeness, or usefulness of any information, apparatus, product, or process disclosed, or represents that its use would not infringe privately owned rights. Reference herein to any specific commercial product, process, or service by trade name, trademark, manufacturer, or otherwise does not necessarily constitute or imply its endorsement, recommendation, or favoring by the United States Government or any agency thereof, or Battelle Memorial Institute. The views and opinions of authors expressed herein do not necessarily state or reflect those of the United States Government or any agency thereof.

> PACIFIC NORTHWEST NATIONAL LABORATORY operated by **BATTELLE** for the UNITED STATES DEPARTMENT OF ENERGY under Contract DE-AC06-76RL01830

> > Printed in the United States of America

Available to DOE and DOE contractors from the Office of Scientific and Technical Information, P.O. Box 62, Oak Ridge, TN 37831-0062;

ph: (865) 576-8401 fax: (865) 576-5728 email: reports@adonis.osti.gov

Available to the public from the National Technical Information Service. U.S. Department of Commerce, 5285 Port Royal Rd., Springfield, VA 22161 ph: (800) 553-6847

> fax: (703) 605-6900 email: orders@ntis.fedworld.gov online ordering: http://www.ntis.gov/ordering.htm



Groundwater Data Package for the 2004 Composite Analysis

P. D. Thorne

August 2004

Prepared for the U.S. Department of Energy under Contract DE-AC06-76RL01830

Pacific Northwest National Laboratory Richland, Washington 99352

Summary

A composite analysis is required by U.S. Department of Energy (DOE) Order 435.1 to ensure public safety through the management of active and planned low-level radioactive waste disposal facilities associated with the Hanford Site. The original composite analysis performed in 1998 must be revised because of updated waste site information, updated performance assessments and environmental impact statements, changes in inventory estimates for key sites and constituents, and a change in the definition of offsite receptors.

Beginning in fiscal year 2003, the DOE Richland Operations Office initiated activities, including the development of data packages, to support the composite analysis. This report presents data and interpreted information that supports the groundwater module for the composite analysis. The objective of the groundwater module is to predict movement of radioactive and chemical contaminants through the aquifer to the Columbia River or other potential discharge locations. Future contaminant concentrations in groundwater also need to be known for any location where groundwater may be acquired from water-supply wells. For the composite analysis, this includes all areas outside of the "Core Zone" surrounding the 200 Areas. The Core Zone is assumed to remain under institutional control for the foreseeable future and it is assumed that water supply wells in this zone will be prohibited.

The groundwater module will provide estimates of contaminant concentrations over the time period of the analysis within the unconfined aquifer underlying the Hanford Site outside of the Core Zone. These concentrations will provide the basis for the estimated impact to human health and supplemental ecosystem risk. The groundwater module will also provide predictions of contaminant mass and volumetric flux to the Columbia River over time for the period of analysis. The groundwater prediction for the composite analysis will be for radionuclide contaminants. Chemical contaminants will be simulated as an additional effort to provide perspective to stakeholders, regulators, and Tribal Nations.

This report presents data and information that supports the groundwater module. The conceptual model of groundwater flow and transport at the Hanford Site is described and specific information applied in the numerical implementation module is provided.

Contents

Sum	ımary	·	iii
1.0	Intro	oduction	1.1
	1.1	Purpose	1.1
	1.2	Scope	1.1
	1.3	Requirements/Assessment Basis	1.2
2.0	Bac	kground	2.1
	2.1	Implementation Model	2.1
	2.2	Uncertainty	2.2
	2.3	Continuing Model Improvements	2.2
	2.4	Interaction with Other SAC Modules	2.2
3.0	Mod	lel Input Parameter Requirements	3.1
4.0	Data	Gathering Methods	4.1
5.0	Data	and Information for the Groundwater Module	5.1
	5.1	Groundwater Flow System	5.1
	5.2	Hydrogeologic Units of the Unconfined Aquifer System	5.3
	5.3	Boundary Conditions 5.3.1 Columbia River Boundary 5.3.2 Yakima River Boundary 5.3.3 Natural Surface Recharge at Upper Boundary 5.3.4 Recharge Along Western Model Boundary and Basalt Subcrops. 5.3.5 Artificial Recharge at Upper Boundary 5.3.6 Lower Model Boundary 5.3.7 Discharge from Onsite Wells	5.12 5.13 5.15 5.16 5.17
	5.4	Hydraulic Property Parameters	5.18

	5.5 Contaminant Transport Parameters	5.21
	5.6 Contaminant Data for Groundwater	5.24
6.0	References	6.1
	Figures	
1.1	Location of the Core Zone	1.2
5.1	Extent of Regional and Local Groundwater Flow Systems Beneath the Hanford Site	5.2
5.2	Schematic Cross Section of the Pasco Basin	5.3
5.3	Cross-Sections Showing Distributions of Hydrogeologic Units Below the Maximum Water Table Elevation Along A-A' and B-B'	5.4
5.4	Distribution of Hydrogeologic Units at the Top of the Model	5.5
5.5	Distribution of Hydrogeologic Units Present at the Water Table for 1944 Conditions	5.6
5.6	Distribution of Boreholes Used to Determine Hydrogeologic Structure for the Composite Analysis Groundwater Model	5.8
5.7	Groundwater Model Grid and Lateral Boundary Conditions	5.9
5.8	Hanford Site and Outlying Areas Water Table Map, March/April 2000	5.11
5.9	Estimates of Natural Recharge Based on 1979 Vegetation and Land-Use Patterns Without Considering Anthropomorphic Alternation	5.14
5.10	Artificial Discharges to the Unconfined Aquifer from 1943 to 1998	5.16
5.11	Hydraulic Conductivity Distribution for Units at Top of Model	5.19
5.12	Cross Section of Model Along A-A' Showing Distribution of Hydrogeologic Units and Hydraulic Conductivity	5.20
5.13	Cross Section of Model Along B-B' Showing Distribution of Hydrogeologic Units and Hydraulic Conductivity	5.21

Tables

4.1	Summary of Groundwater Data and Information Supporting the Composite Analysis Groundwater Model	4.1
5.1	Fluxes from Four Recharge Sources Resulting from Transient Calibration	5.15
5.2	Ranges of Hydraulic Property Values Applied to Each Composite Analysis Model Unit	5.18
5.3	Dispersivity Values Used in the Composite Analysis Groundwater Transport Model	5.22
5.4	Half-Lives and Specific Activities for Radioactive Contaminants	5.23
5.5	Distribution Coefficients and Effective Retardation Factors	5.23

1.0 Introduction

This report presents data and interpreted information that supports the groundwater module of the System Assessment Capability (SAC) as applied to the Hanford Site Composite Analysis.

The composite analysis is an assessment of the cumulative impact from all sources of radioactive contamination, including present and future low-level waste disposal facilities, on the radiation dose to future members of the public (Kincaid et al. 2004). At the Hanford Site, a composite analysis is required for continued disposal of radioactive waste at several existing and planned facilities that are critical for site cleanup.

The SAC is an integrated assessment tool that includes several linked computer models designed to simulate the movement of contaminants from waste sites through the vadose zone, groundwater, and Columbia River to receptors. It also incorporates modules that calculate the risks to human health and the environment. Background information on the development of the SAC is presented in *Preliminary System Assessment Capability Concepts for Architecture, Platform and Data Management* and Kincaid et al. (2000). A discussion of an initial assessment performed with the SAC is presented in Bryce et al. (2002).

1.1 Purpose

The objective of the groundwater module is to predict movement of radioactive and chemical contaminants through the aquifer to the Columbia River or other potential discharge locations. Future contaminant concentrations in groundwater also need to be known for any location where groundwater may be acquired from water-supply wells. For the composite analysis, this includes all areas outside of the "Core Zone" surrounding the 200 Areas (Figure 1.1). The Core Zone is assumed to remain under institutional control for the foreseeable future, and it is assumed that water supply wells in this zone will be prohibited (Kincaid et al. 2004).

The groundwater module will provide estimates of contaminant concentrations over the time period of the analysis within the unconfined aquifer underlying the Hanford Site outside of the Core Zone. These concentrations will provide the basis for the estimated impact to human health and supplemental ecosystem risk. The groundwater module will also provide predictions of contaminant mass and volumetric flux to the Columbia River over time for the period of analysis. The groundwater prediction for the composite analysis will be for radionuclide contaminants. Chemical contaminants will be simulated as an additional effort to provide perspective to stakeholders, regulators, and Tribal Nations.

1.2 Scope

The scope of the groundwater module is limited to the unconfined aquifer system within sediments overlying the Columbia River Basalts. The unconfined aquifer system includes some aquifer sediment that is locally confined beneath relatively extensive Ringold Formation mud units. However, the permeable Ringold sediment is interconnected on a site-wide scale. Confined aquifers within the

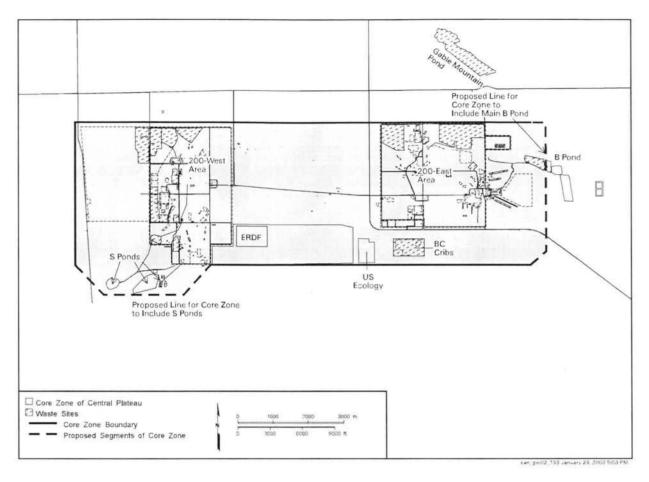


Figure 1.1. Location of the Core Zone

Columbia River Basalt are not included in the scope of composite analysis simulations. However, potential impacts from groundwater contaminants within the basalt-confined aquifers have been considered in other studies (Spane and Webber 1995; Thorne 1998; Newcomer et al. 2002). Although some Hanford Site contaminants have been found within the basalt-confined aquifers, the concentrations are much lower than those found in the overlying sedimentary aquifer. Therefore, the maximum impact is predicted without including the small mass of contaminants in the basalt-confined aquifer system. Groundwater simulations will extend through the year 3035, thereby including the 1,000 years following an assumed Hanford Site closure date of 2035 as required by U.S. Department of Energy (DOE) Order 435.1 (Kincaid et al. 2004).

1.3 Requirements/Assessment Basis

The objectives, requirements, assessment basis, and scope of the composite analysis are presented in Kincaid et al. (2004). They also describe the modified data quality objectives process applied to the composite analysis.

2.0 Background

Data presented in this report supports a conceptual model of groundwater flow. The conceptual model is a working description of the characteristics and processes that describe the dynamics of the physical and chemical hydrogeologic system. The conceptual model must be consistent with available data and understanding. Assumptions are made to define the conceptual model where information is lacking. However, assumptions must also be consistent with available data and understanding of the groundwater flow system.

2.1 Implementation Model

An "implementation model" was developed based on the conceptual model and incorporated simplifications where needed and appropriate. For example, groundwater-river interactions have been implemented in the model using a specified-head boundary where head in the Columbia River does not change over time. The simplification of the boundary condition would be part of the description of the implementation model. However, the actual groundwater-river interactions, which are affected by both annual and daily fluctuations of river stage, are described in the conceptual model. This simplification is appropriate because only long-term transport to the river is being evaluated in the composite analysis and the effect of short-term river-stage fluctuations is expected to be small. Assumptions, parameters, and even processes in an implementation model may conflict with the available information regarding local details. This is part of the spatial and temporal aggregation process associated with choosing the appropriate simplifications needed to model complex systems (Cole et al. 2001a).

The groundwater flow model used to simulate contaminant transport for the composite analysis is based on the three-dimensional model presented in Cole et al. (2001b). This Hanford site-wide groundwater model has evolved over the past 30 years. A two-dimensional model was initially developed in the 1970s. In the 1980s, work began on building two- and three-dimensional models using the Coupled Fluid, Energy, and Solute Transport (CFEST) code (Gupta 1997). Historical development and earlier calibrations of the CFEST model are described in Chapter 5 of Evans et al. (1989) and in Wurstner et al. (1995). The CFEST code was also used to implement the groundwater flow and transport model used for the composite analysis.

For the composite analysis, the model grid used to simulate transport was refined to reduce errors caused by "numerical dispersion" and permit the use of lower values for hydrodynamic dispersion parameters. The model was calibrated to transient head conditions using an automated inverse modeling technique as described in Cole et al. (2001b). Calibration of the model matched model-predicted hydraulic heads to historical observations of hydraulic head from 1944 through 1996. The transient calibration process included the discharge of large volumes of wastewater to a variety of waste facilities during this period, which caused changes in hydraulic head over parts of the Hanford Site. This artificial recharge to the aquifer raised the water table and created groundwater mounds near discharge facilities. In 1988, the change in Hanford's mission from weapons production to environmental restoration resulted in a reduction in wastewater discharges and significant declines in hydraulic heads.

2.2 Uncertainty

Uncertainties in the conceptual model arise from a lack of information concerning features and events, or a lack of understanding of the processes controlling groundwater flow and transport. It is important to understand these uncertainties and their potential impact on model results. Additional uncertainty arises from simplifications in developing the implementation model. Cole et al. (2001a) provides a detailed discussion of sources of uncertainty in the Hanford site-wide groundwater model. Specific sources of uncertainty pertaining to various components of the groundwater model are discussed in Chapter 5.

2.3 Continuing Model Improvements

Improvements continue to be made in the site-wide groundwater model. These improvements are aimed at quantifying uncertainty within the model and improving model accuracy as recommended by an outside review panel in 1998 (Cole et al. 2001a). The review panel recommended that the concept of uncertainty be acknowledged and that a new modeling framework be established that is stochastic rather than purely deterministic. The panel also requested an assessment of the relative importance of uncertainties due to alternative model structures and constructs of processes (e.g., different zonation, different boundary conditions, large-scale features, stresses, chemical reactions) and due to variations in parameter values. Based on the panel's recommendations, a strategy was devised for assessing model uncertainty through the development and calibration of alternative conceptual models, where the calibration is based on the transient changes in hydraulic heads since the start of Hanford operations. Cole et al. (2001a) presents the proposed strategy for assessing model uncertainty. The model used for the composite analysis is a revision of the "baseline" model resulting from transient calibration. Additional "alternative" conceptual models have been developed that consider hydraulic interactions with the underlying basaltconfined aquifers (Vermeul et al. 2001) and that also include a geologically based zonation of hydraulic properties within the Hanford formation (Unit 1) and the middle Ringold Formation (Unit 5) (Vermeul et al. 2003).

2.4 Interaction with Other SAC Modules

The vadose zone module of SAC provides contaminant flux out of the vadose zone as input to the groundwater module. Water fluxes from large volume waste sites to the water table are also calculated in the vadose zone module. This helps account for the time delay between disposal to the ground and recharge of the aquifer. The input volumes from this artificial recharge are added to natural recharge to define the specified flux boundary at the top of the groundwater model.

Contaminant flux out of the groundwater module is used as input to the Columbia River module and concentrations in groundwater at specified locations are used in the risk module. The groundwater module will provide predictions of contaminant mass and volumetric flux to the Columbia River over time for the period of analysis. The groundwater module will also provide estimates of contaminant concentrations over the time period of the analysis within the unconfined aquifer. These concentrations are used in the Human Health Risk Assessment and Supplemental Ecological Risk Assessment modules.

3.0 Model Input Parameter Requirements

The groundwater flow and transport model required the following types of data and information:

- Model structure (geometry) Three-dimensional model layers representing major hydrogeologic units.
- **Hydraulic property distributions** Estimates of horizontal and vertical hydraulic conductivity, specific storage, and specific yield for each of the hydrogeologic units.
- Boundary conditions Definitions of each model boundary as specified head, specified flux, head-dependent flux, or no flow. This includes the top and bottom surfaces of the model domain as well as the lateral boundaries.
- **Transport properties** Distributions of effective porosity, dispersivity, radioactive decay coefficients, and retardation factors for sorbed contaminants.
- Initial conditions Distributions of hydraulic head and contaminant concentrations at the start of the simulation period.
- Inputs and withdrawals Inputs and withdrawals of water volume and contaminant mass (or activity) at specific locations and times during the simulation period. This includes pumping from wells, natural and artificial recharge to the aquifer, and contaminant inputs. Some of the water volume inputs are included in boundary conditions.

4.0 Data Gathering Methods

Data and information supporting the groundwater conceptual model are available in several different documents and electronic databases. Where possible, applicable documents and files containing the data and information are described and referenced rather than listing all information in this data package. Table 4.1 lists pertinent data files. The files are available on the CD distributed with this report. Documents supporting the conceptual model are cited throughout Chapter 5 and are listed in Chapter 9. All elevations in the data tables are based on the NAVD88 sea-level datum. All lateral locations are based on the NAD83 datum and expressed in state plane coordinates (m) for FIPSZONE 4602. Some older documents (pre-1995) may use a different reference datum.

A distinction is made between data and interpreted information as recommended by the Groundwater Modeling Project Peer Review Panel (DOE 1999). For example, measured contaminant concentrations in groundwater samples are data, but plume maps or grids of interpolated contaminant concentrations in the aquifer are interpreted information.

Table 4.1. Summary of Groundwater Data and Information Supporting the Composite Analysis Groundwater Model (files are on the CD distributed with this report)

Description	Value or File Name	File Type
Elevation of the bottom of the model domain	bndbot_CA.dat	ascii grid file
Interpreted elevation for the top of each hydrogeologic unit at wells	geo_CA.xls	EXCEL file
Elevation grids for the top of each hydrogeologic unit applied in the model	u*_top_elev.dat	ascii grid file
Grid node and element locations	elem_nod_CA.xls	EXCEL file
Fluxes at constant flux boundaries	Table 5-1	table in text
Specified-head condition for Columbia River	col_river_CA.dat	text file
Specified-head condition for Yakima River	yak_river_CA.dat	text file
Natural recharge from precipitation	n_rech79_CA.dat	ascii grid file
Artificial recharge/discharge	a_rech_CA.xls	EXCEL file
Hydraulic conductivity for each model node	nod_K_CA.dat	text file
Specific storage applied to model units	Table 5.2	table in text
Specific yield applied to model units	Table 5.2	table in text
Anisotropy (Kz/Kx) applied to model units	Table 5.2	table in text
Porosity – Hanford Gravels (Unit 1) ^(a)	0.25	·
Porosity – Ringold Gravels (Units 5, 7, 9) ^(a)	0.1	
Longitudinal dispersivity	Table 5.3	table in text
Transverse dispersivity	Table 5.3	table in text
Radionuclide half-life/specific activity	Table 5.4	table in text
Distribution coefficients for sorbed contaminants (linear sorption isotherm)	Table 5.5	table in text
(a) Total and effective porosity assumed to be equal.		

5.0 Data and Information for the Groundwater Module

This section describes the conceptual model of groundwater flow and transport at the Hanford Site. Supporting data and interpreted information are presented or referenced. It also provides specific information that defines the implementation model. The three-dimensional Hanford site-wide groundwater flow model described in Cole et al. (2001b) was used as a basis for the SAC simulations. However, to support the required transport simulations, a refined model grid was used.

5.1 Groundwater Flow System

Both local and regional groundwater flow systems exist beneath the Hanford Site. The regional aquifer system is composed of saturated transmissive units within the Columbia River Basalt Group and extends from western Idaho through eastern Washington and northeastern Oregon (Figure 5.1). Basalt-confined aquifers within the regional groundwater flow system beneath the Hanford Site are grouped into three separate hydrogeologic units corresponding to three distinct basalt formations (DOE 1989; Cole 2001b). From lowest to highest in elevation, these are the Grande Ronde, the Wanapum, and the Saddle Mountains (Figure 5.1). The basalt-confined aquifers are composed of the brecciated tops of individual basalt flows and sedimentary interbeds between basalt flows. Sediments within the basalts are collectively referred to as the Ellensburg Formation. These aquifers are confined by the relatively impermeable interiors of basalt flows. The local flow system exists within fluvial, lacustrine, and glaciofluvial sediment that have been deposited on top of the Columbia River Basalts within the Pasco Basin. Figure 5.2 shows a cross section of the basalt formations and sediment accumulated within the Pasco Basin. The local aquifer system provides a pathway for transport of contaminants released from past, present, and future site activities. This uppermost saturated zone is termed the unconfined aquifer system, although locally confined conditions may exist in certain areas.

The regional basalt-confined aquifers were excluded from the implementation model because they are generally isolated from contaminants by low-permeability basalt confining layers. Although there is some hydraulic communication between the basalt-confined and unconfined sedimentary flow systems and Hanford Site contaminants have been found within the basalt-confined aquifers, the concentrations are much lower than those found in the overlying sedimentary aquifer (Hartman 2003). The potential for contaminant transport through the confined aquifer has been evaluated by Thorne (1998) and found to present a small risk compared to the potential for contaminant transport in the local unconfined aquifer system. Additional information on the basalt-confined regional aquifer system and communication between the aquifer systems is available in Spane and Vermeul (1994), Spane and Webber (1995), Graham et al. (1984), and Gephardt et al. (1979).

Only the local Pasco Basin unconfined aquifer system that lies west and south of the Columbia River and east and north of the Yakima River were included in the composite analysis groundwater model. The unconfined aquifer system also extends beneath these rivers and exists on both sides of the rivers. However, the model implementation assumes no communication under the rivers. For the Columbia River,

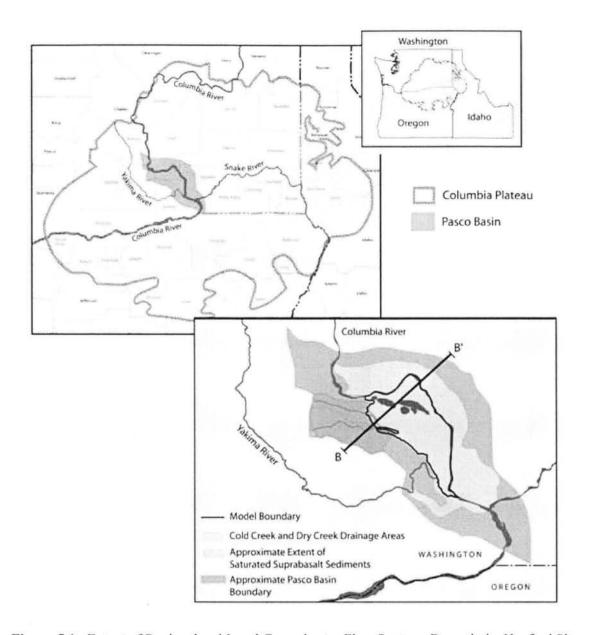


Figure 5.1. Extent of Regional and Local Groundwater Flow Systems Beneath the Hanford Site

this is consistent with the river being a regional discharge area for the aquifer system. For the Yakima River, it is consistent with the very limited extent of the unconfined aquifer system on the opposite side of the river. Additional information on these two rivers and their implementation as boundaries of the groundwater model domain is presented below.

Limiting the groundwater implementation model to the supra-basalt sediment introduces uncertainty because interaction with deeper basalt-confined aquifers is ignored. The nature and significance of this information is being evaluated through the development and calibration of alternative conceptual models as part of a separate groundwater model development task (Vermeul et al. 2001, 2003).

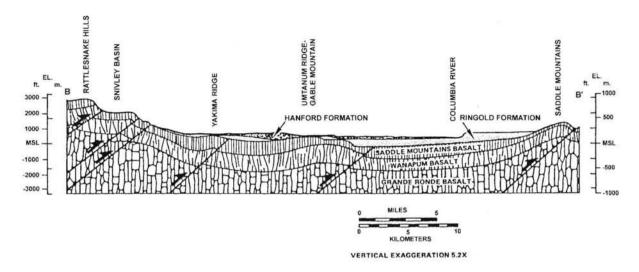


Figure 5.2. Schematic Cross Section of the Pasco Basin (see Figure 5.1 for location)

5.2 Hydrogeologic Units of the Unconfined Aquifer System

Distinct hydrogeologic units within the sediment overlying the basalt bedrock can be correlated between boreholes over distances of several kilometers. The hydrogeologic structure of the groundwater model was designed to reflect differences in hydraulic properties of sediment such as effective porosity and hydraulic conductivity. These properties are related to sediment texture, which is a function of grain-size distribution, sorting, and consolidation/cementation. In developing the three-dimensional model, an effort was made to identify major textural units that influence groundwater flow directions and contaminant transport on a site-wide scale. Delineation of textural units was based primarily on the stratigraphy and sediment facies described by Lindsey (1995).

For the implementation model, sediment overlying the basalt bedrock was grouped into nine major hydrogeologic units. Seven of these units are found below the water table and compose the modeled aquifer system. Units 2 and 3 are above the water table in this implementation of the model. The nine hydrogeologic model units are:

- Unit 1 Hanford formation and the underlying, texturally similar, coarse-grained multilithic facies
 of the Cold Creek Unit (pre-Missoula gravels).
- Unit 2 Fluvial/eolian facies of the Cold Creek Unit.
- Unit 3 Calcic paleosol sequence of the Cold Creek Units.
- Unit 4 Silt and clay facies of the Upper Ringold Unit.
- Unit 5 Lindsey's (1995) Ringold gravel units E and C, also includes sand facies of the Upper Ringold Unit where it directly overlies the other E and C gravel units.

- Unit 6 Fine-grained overbank and paleosol deposits that vertically separate Lindsey's (1995) unit B from overlying unit C in the eastern part of the Hanford Site.
- Unit 7 Lindsey's (1995) Ringold gravel units B and D.
- Unit 8 Lower Ringold mud unit (Lindsey 1995).
- Unit 9 Lindsey's (1995) Ringold unit A, a gravel and sand facies that is dominated by sand in the western part of the Pasco Basin.

Cross sections of the model units are shown in Figure 5.3. Cross section locations are shown on Figure 5.4. Figure 5.4 also shows the units present at the top of the groundwater model, which is slightly higher than the maximum historical water table at each location. Figure 5.5 shows the units present at the water table for 1944 (pre-Hanford) conditions.

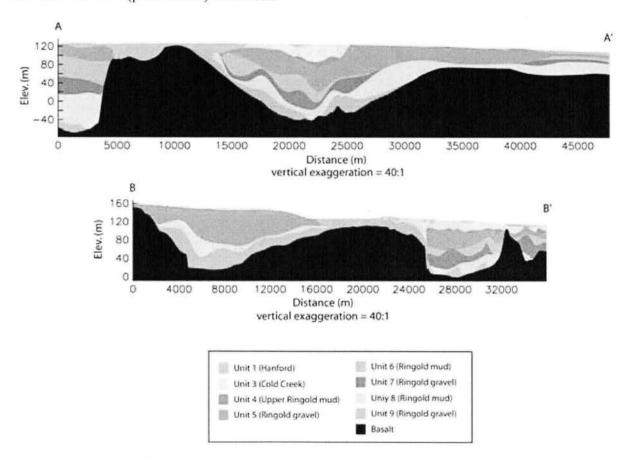


Figure 5.3. Cross-Sections Showing Distributions of Hydrogeologic Units Below the Maximum Water Table Elevation Along A-A' and B-B' (see Figure 5.4 for transect locations)

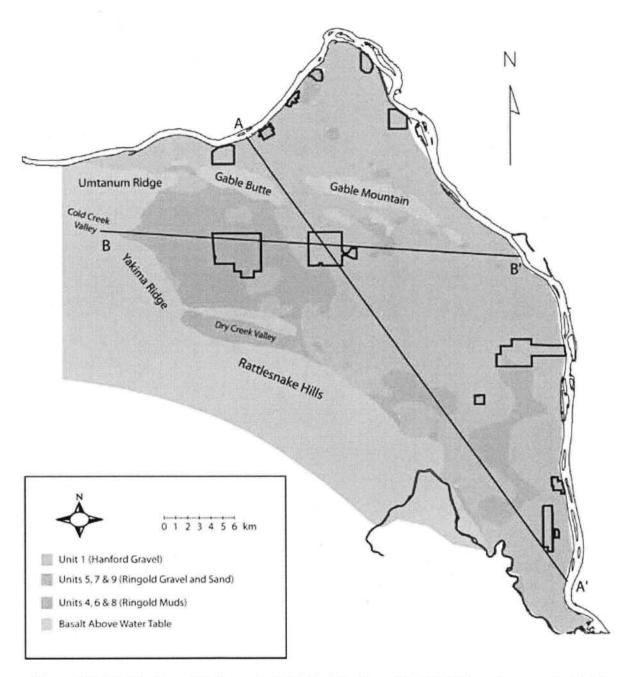


Figure 5.4. Distribution of Hydrogeologic Units at the Top of the Model (maximum water table)

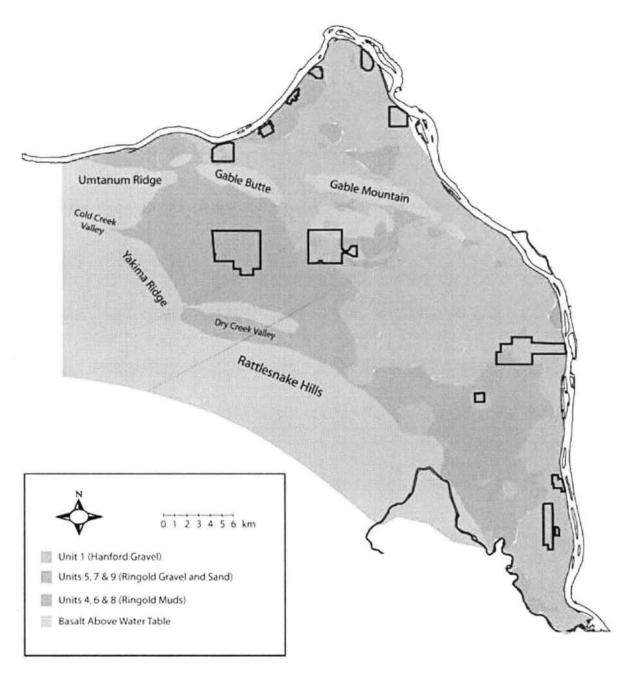


Figure 5.5. Distribution of Hydrogeologic Units Present at the Water Table for 1944 (pre-Hanford) Conditions

In subsequent model implementations (Vermeul et al. 2003), the coarse-grained multilithic facies of the Cold Creek Unit (pre-Missoula gravels) were included in model unit 3 and are found below the water table. This later implementation was still undergoing calibration refinement at the time of the SAC simulations. Information on the geologic setting and additional details on the grouping of sediment for the model units is provided in Cole et al. (2001a). Classification of Ringold Formation sediment into different facies associations based on geologic characteristics and depositional environment is discussed in Lindsey (1995). The depositional environment, facies classifications, and depositional environments of post-Ringold sediment including the Cold Creek Unit and the Hanford formation are discussed in DOE (2002).

Unit top elevations and thicknesses, as well as the elevation for the top of basalt, which forms the base of the groundwater flow model, are primarily based on data from boreholes. The unit geometry information is in the form of unit elevation grids, which are based on "unit picks" for each well used in the interpretation. The unit picks are listed in the file geo_CA.xls, which is on the CD provided with this report. Files containing grids that define elevations for the top and bottom of each of the model units are also provided. Borehole data that are the basis for the unit picks include descriptions of borehole samples (cuttings), particle size analyses of samples, and geophysical logs. Figure 5.6 shows the distribution of wells used for defining model unit geometries.

Sources of uncertainty arising from the borehole data used for defining unit picks include the following:

- Differences in drilling techniques
- Differences in procedures for describing sediments
- Differences in knowledge or training of person making the descriptions
- Losses of coarse-grained particle fraction caused by drilling
- Vertical density of samples
- Quality of geophysical logs

In addition, there is uncertainty in the spatial geometry and continuity of model units that arises from the spatial distribution of borehole data and the lack of knowledge concerning unit configuration below the surface. Differences in hydraulic properties caused by differences in texture, sorting, cementation, and compaction also occur within major units defined for the model. These differences are another source of model uncertainty.

5.3 Boundary Conditions

The conceptual model of groundwater flow beneath the Hanford Site includes several important flow-system boundaries. These include the top and bottom surfaces of the model domain as well as the lateral boundaries. The flow system is bounded by the Columbia River on the north and east and by the Yakima River and basalt ridges on the south and west, respectively. It is bounded below by the Columbia River Basalt formations. Groundwater recharge and discharge takes place at the river boundaries, at the top of the model, and at the bottom of the model. There are also boundaries within the model where basalt

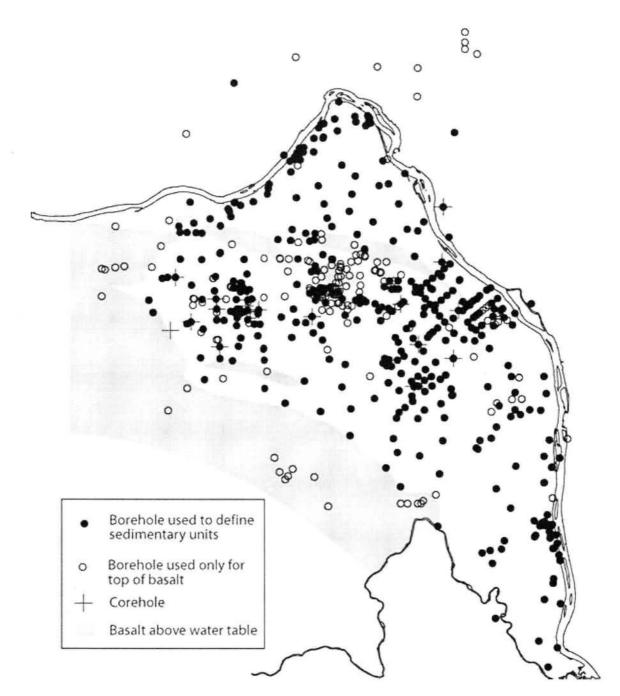


Figure 5.6. Distribution of Boreholes Used to Determine Hydrogeologic Structure for the Composite Analysis Groundwater Model

subcrops above the water table. However, the implementation model assumes that no flow takes place at the bottom of the model or at the boundaries formed by basalt subcrops within the model domain.

For each boundary in the implementation model, a spatial geometry is needed as well as a definition as being a specified head, specified flux, head-dependent flux, or no flow boundary. Parameters defining the flux at boundaries are also needed. The lateral boundary conditions implemented in the groundwater model are illustrated in Figure 5.7 together with the model grid used for the SAC simulations.

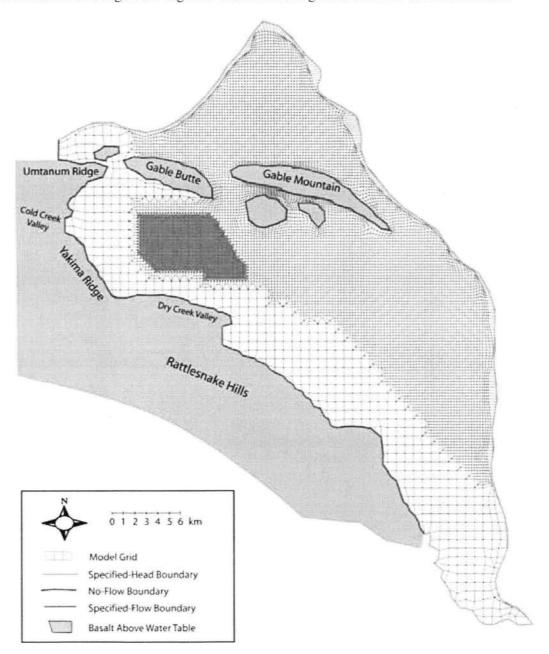


Figure 5.7. Groundwater Model Grid and Lateral Boundary Conditions

5.3.1 Columbia River Boundary

The Columbia River is assumed to represent a point of regional discharge for the unconfined aquifer system. Interpreted water-table elevation contours (Figure 5.8) support this assumption. The amount of groundwater discharging to the river is a function of the local hydraulic gradient between the groundwater elevation adjacent to the river and the river-stage elevation. This hydraulic gradient is highly variable because the river stage is affected by releases from upstream dams. For the section of river below the 300 Area, it is also affected by releases from McNary Dam, below the Hanford Site, because the McNary pool backs up into this area. All available data indicate that groundwater from the shallow flow system discharges to the Columbia River from both banks. The width of the river varies from approximately 300 to 1,000 meters at the Hanford Site. Transects of the river bottom elevation have been measured about every kilometer. The maximum depth of the Columbia River in the area adjacent to the Hanford Site is about 11 meters.

The flow rate of the Columbia River in the Hanford Reach fluctuates significantly and is controlled primarily by releases from dams. There are both seasonal and daily fluctuations in flow, which also cause fluctuations in river stage. Seasonal flows typically peak from April through June, during spring runoff from snowmelt, and are lowest from September through October. The seasonal change in average water level is up to about 2 meters. Daily fluctuations in discharge are caused by releases from dams based on demand for power production. Because of these changes in flow, the river stage varies significantly over a short time period. Vertical fluctuations of more than 1.5 meters during a 24-hour period are common along the Hanford Reach (Dirkes and Hanf 1996).

For the composite analysis implementation model, short-term fluctuations of river stage are not considered. These fluctuations are not expected to have a significant effect on model predictions. Near the river, daily fluctuations may be important because of bank storage effects. River water moving into and out of the aquifer would dilute the concentration of contaminants in the groundwater and may cause contaminants to move some distance downstream parallel to the river before leaving the aquifer. Sampling tubes have recently been installed at multiple depths along the 100 Area shoreline to increase the understanding of the groundwater/river interface (Peterson et al. 1998; Hartman and Peterson 2003). These tubes monitor conditions within or very close to the interface between groundwater and river water. Effects of river stage changes on groundwater near the river have been simulated by using a crosssectional pathline model near the 100-N Area (Peterson and Connelly 2001). This work showed a delay in contaminants reaching the river because each particle takes a circuitous route rather than moving directly to the riverbank. Movement of water in and out of the aquifer can also increase the release of sorbed contaminants in sediment near the Columbia River as river water moves in and out of the contaminated material. However, these effects are only significant locally, close to the river, and are not expected to have an effect on the long-term predictions of contaminant transport from the Central Plateau to the Columbia River.

The implementation model represents the Columbia River as a prescribed-head boundary. Flow from the aquifer to the river is controlled by the relative heads between the river and aquifer and the hydraulic conductivity of the sediments in contact with the river. To approximate the river boundary conditions, water-surface elevations for the Hanford Reach of the Columbia River were generated using the Modular Aquatic Simulation System 1D (MASS1). The MASS1 simulations are described in detail in Appendix C

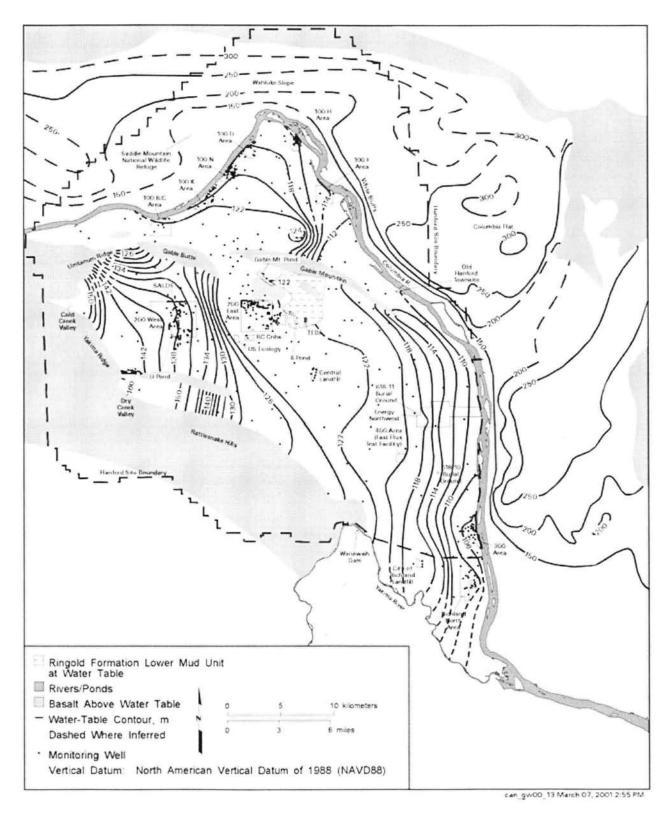


Figure 5.8. Hanford Site and Outlying Areas Water Table Map, March/April 2000 (Hartman et al. 2001)

of Cole et al. (2001b). The geometry and prescribed-head boundary condition of the Columbia River boundary as applied in the composite analysis model is contained in the file col_river_CA.dat, which is on the CD provided with this report.

5.3.2 Yakima River Boundary

The Yakima River follows the southwestern boundary of the Hanford Site for about 2 kilometers (Figure 5.8), then flows southwest of Richland, partially defining the southern extent of the groundwater model domain. Surface runoff from approximately one-third of the Hanford Site is drained by the Yakima River system. The Yakima River carries much less flow than the Columbia River. The average flow, based on nearly 60 years of records, is about 104 m³/s, compared to 3,360 m³/s for the Columbia River.

River stage of the Yakima is generally higher than the water table of the adjacent unconfined aquifer (Figure 5.8). Therefore, the Yakima River represents a potential source of recharge to the aquifer in the southwestern portion of the Hanford Site. As part of a study of groundwater chemistry of the Pasco Basin (Ebbert et al. 1991), the U.S. Geological Survey found evidence that the Yakima River recharges into the unconfined aquifer adjacent to the Hanford Site. This conclusion was based on a comparison between the chemical composition of river water, groundwater from a well completed in the Saddle Mountains Basalt, and groundwater from an offsite well completed in the unconfined aquifer (Ringold Formation) near the river. The recharge rate from the river is controlled by the hydraulic conductivity of sediment adjacent to the river and the head difference between the river and aquifer. The rate of recharge at this boundary is uncertain because of a lack of wells and a corresponding lack of information concerning hydraulic properties and water-level elevations near the river.

To help define aquifer interaction with the Yakima River, river-stage elevation and water levels in an adjacent well were monitored at a location just below Horn Rapids Dam. As reported in Thorne et al. (1993), water levels in the unconfined aquifer at this well showed very little response to changes in river stage. However, the water level of the unconfined aquifer does respond to the filling of a canal (the Horn Rapids Ditch) between the well and the river. The observed response indicates that at this location the Yakima River is isolated from the aquifer by relatively low-permeability sediment. The section of the Yakima River below Horn Rapids Dam flows through flood plain sediment that mainly consists of fine-grained overbank and oxbow lake deposits. The adjacent canal is within the more permeable sediment lying above the water table.

The implementation model represents the Yakima River as a prescribed-head boundary. Flow to the aquifer is controlled by the relative heads between the river and aquifer and the hydraulic conductivity of the sediment in contact with the river. To approximate the river boundary conditions, water-surface elevations for the lower reach of the Yakima River were generated using the MASS1 (Cole et al. 2001b). Results of the MASS1 modeling provided the historical Yakima River stages that were averaged for the model boundary. Seasonal river-stage fluctuations are not expected to significantly affect model predictions. The geometry and prescribed-head boundary condition of the Yakima River boundary as applied in the composite analysis model is contained in the file yak_river_CA.dat, which is on the CD provided with this report.

Flooding of the Yakima River also presents a potential for recharge events to the unconfined aquifer. There have been fewer than 20 major floods on the Yakima River since 1862 (DOE 1988). The development of irrigation reservoirs within the Yakima River Basin has considerably reduced the flood potential of the river. The southern border of the Hanford Site could be susceptible to a 100-year flood on the Yakima River. However, because these events would be infrequent and not greatly influence average patterns of groundwater flow and transport, the potential impact of increased recharge from Yakima flood events has not been considered in the implementation model.

5.3.3 Natural Surface Recharge at Upper Boundary

Natural recharge from precipitation falling on the Hanford Site is highly variable both spatially and temporally, ranging from near zero to more than 100 mm/yr depending on climate, vegetation, and soil texture (Gee et al. 1992; Fayer and Walters 1995). Areas with shrubs and fine-textured soil like silt loams tend to have low recharge rates, while areas with little vegetation and coarse-textured soil, such as dune sands, tend to have high recharge rates. Recharge is also generally higher near the basalt ridges because of greater precipitation and runoff.

Fayer and Walters (1995) developed estimates of natural recharge for 1992 conditions. Distributions of soil and vegetation types were mapped first. A recharge rate was then assigned to each combination on the basis of data from lysimeters, tracer studies, neutron probe measurements, and computer modeling. Estimated recharge rates for 1992 were found to range from 2.6 to 127 mm/yr, and the total volume of natural recharge from precipitation over the Hanford Site was estimated to be 2.35 x 10⁴ m³/d. This value is of the same order of magnitude as the artificial recharge to the 200-Area waste disposal facilities during 1992 and approximately six times less than peak discharges to these facilities during the 1960s. Uncertainty in the recharge estimates results from gaps in data and incomplete consideration and understanding of processes involved. These uncertainties are discussed in Fayer and Walters (1995) and Cole et al. 2001a.

To support the Hanford site-wide groundwater model, recharge was also calculated for 1979 vegetation/land-use patterns (Fayer et al. 1996). The 1992 estimates were affected by vegetation changes resulting from a fire in the southern part of the Hanford Site. Anthropomorphic alteration of soil and vegetation (e.g., gravel-covered tank farms; subsoil sand brought to the surface in many waste disposal areas) was not accounted for because it is not expected to remain over the time scale of the model simulations. A map of recharge based on 1979 conditions is shown in Figure 5.9. The recharge estimates applied in the model were scaled to 171% of the values shown in Figure 5.9 based on model calibration (Cole et al. 2001b). Natural recharge applied to the model was assumed to be constant over time. The recharge information is contained in the file called n_rech_CA.dat, which is on the CD provided with this report. This file represents a regular grid with a 50-meter by 50-meter spacing. The recharge values are in millimeters per year.

The estimated recharge rates applied in the composite analysis model do not reflect historical 1979 recharge rates. Rather, they reflect the distribution of recharge estimated using the current climate, the Hajek (1966) soil map, and the 1979 vegetation/land-use patterns. Exactly when these estimated rates apply to the water table depends on the propagation of the diffused pressure wave through the unsaturated zone, which varies as a function of precipitation intensity and duration, atmospheric conditions, initial

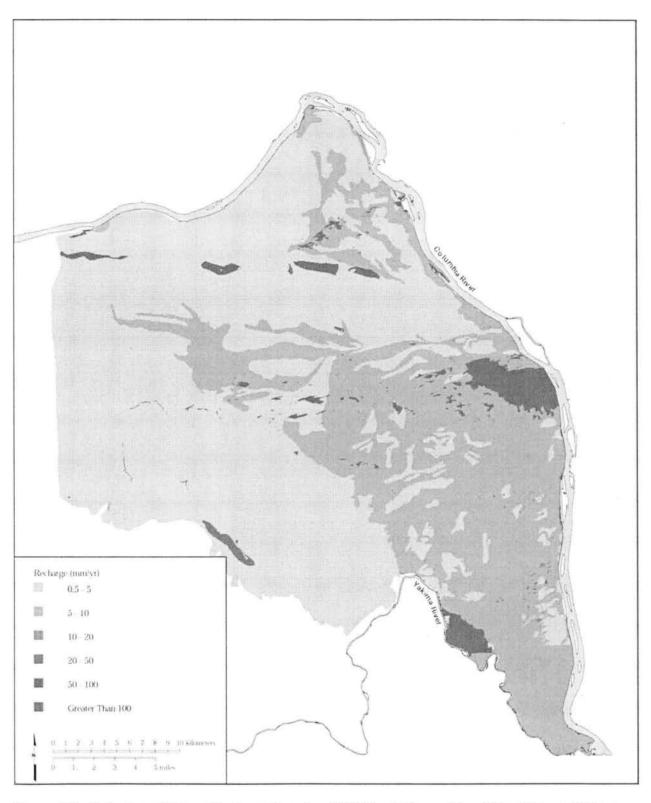


Figure 5.9. Estimates of Natural Recharge Based on 1979 Vegetation and Land-Use Patterns Without Considering Anthropomorphic Alternation

water content, type of topsoil, geostratigraphy, and vadose zone thickness across the site. At this point, very little is known quantitatively about most of these characteristics and the complex relationships between them across the site.

5.3.4 Recharge Along Western Model Boundary and Basalt Subcrops

Two main sources of natural recharge occur along the western model boundary. These are infiltration from stream flow or runoff that originates outside the domain and flows into the model domain, and lateral subsurface flow from outside the model domain. Springs contribute to both these sources. Cushing and Vaughan (1988) indicated that there may be more than 100 springs and spring locations in the higher elevations to the west of Hanford, but only two (Snively and Rattlesnake) appeared to be significant. Flow from both of these springs is thought to originate from basalt-confined aquifers. Studies of Rattlesnake Springs indicate that baseflow is 864 m³/d and can range up to 1,340 m³/d in winter. Baseflow for Snively Springs was estimated to be 432 m³/d.

To approximate the groundwater flux entering the model domain, both prescribed head and prescribed flux boundary conditions were defined in the implementation model. Prescribed-head boundary conditions were used in previous steady-state calibration of the model (Cole et al. 1997) to estimate boundary fluxes entering into the aquifer system from the Cold Creek and Dry Creek Valleys as well as along the Rattlesnake Hills. These calculated fluxes provided the initial estimates of boundary fluxes used in the transient inverse calibration. The boundary recharge fluxes are summarized in Table 5.1 and compared with the volume of natural recharge from the surface. The boundary fluxes and natural surface recharge were scaled as parameters in the inversing process together with the hydraulic properties of conductive hydrogeologic units to achieve the best match to observed hydraulic head data over the transient calibration period. The inverse calibration process and results are described in more detail in Cole et al. (2001b). The recharge from the Dry Creek Valley boundary was insensitive in the inversing and was, therefore, fixed at the initial value.

Table 5.1. Fluxes from Four Recharge Sources Resulting from Transient Calibration (Cole et al. 2001b)

Recharge Area	Initial Values	Transient Calibration ^(a)
Cold Creek Valley	2,881 m ³ /d	6,021 m ³ /d
Dry Creek Valley	1,207 m ³ /d	1,207 m ³ /d
Rattlesnake Hills	3,104 m ³ /d	13,566 m ³ /d
Surface natural recharge	$8.47 \times 10^6 \mathrm{m}^3/\mathrm{yr}$	$1.45 \times 10^7 \mathrm{m}^3/\mathrm{yr}$
(a) Values applied in composi	te analysis groundwater model.	

Lateral perimeter boundary segments not identified as constant-head boundaries in Figure 5.6 were defined as no-flow boundaries in the model. Except the short segment between Umtanum Ridge and the Columbia River, these boundaries represent basalt rising above the water table. For the segment between Umtanum Ridge and the Columbia River, flow is assumed to be predominantly toward the river and little flow is expected across the boundary. Inflow from precipitation on Rattlesnake Mountain is accounted

for by the Rattlesnake Hills constant-flux boundary (Figure 5.7). No-flow boundaries also occur within the model domain where basalt subcrops above the water table.

There is uncertainty in the boundary fluxes because they were not measured independently. There is an ongoing effort to independently estimate the runoff and potential underflow for these boundaries (Waichler et al. 2004). Also, the applied recharge is constant over time, whereas actual recharge events are episodic. Potential runoff from elevated basalt areas along part of the western boundary and within the model domain, such as Gable Mountain, was not accounted for in the current model. However, it is known that some runoff does occur.

5.3.5 Artificial Recharge at Upper Boundary

Artificial recharge from wastewater disposal is important information for groundwater modeling at Hanford because the volumes of artificial recharge since 1944 have been significantly greater than the volume of recharge from natural sources. Over the past 50 years, the large volume of wastewater discharged to disposal facilities at the Hanford Site has significantly affected groundwater flow and contaminant transport in the unconfined aquifer. As shown in Figure 5.10, the annual volume of artificial recharge has decreased significantly since 1985.

Artificial recharge information for the groundwater flow model is contained in the EXCEL file a_rech_CA.xls, which is on the CD provided with this report. This file lists the estimated volume of artificial recharge over time for each wastewater discharge site. The values are based on data presented in quarterly discharge reports for Hanford facilities. The file also includes net recharge at the North Richland well field where water is pumped from the Columbia River into recharge basins and then a smaller volume is extracted from nearby wells.

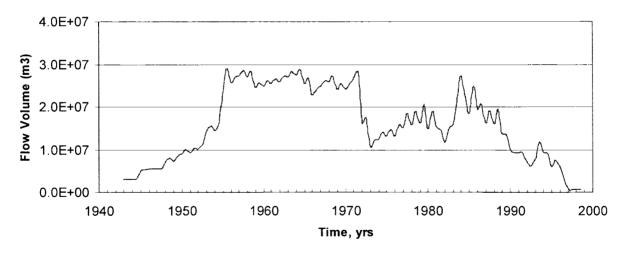


Figure 5.10. Artificial Discharges to the Unconfined Aquifer from 1943 to 1998

Uncertainties in the volume and timing of artificial recharge arise from uncertainty in the available discharge records and from simplification concerning delivery of water from the discharge point to the aquifer. The artificial recharge sources included in the current composite analysis model are based on information reported in a series of internal reports on effluent discharges and solid waste management

issued by the Hanford Operations Contractor. Because of incomplete records, only about 80% of the sources are known with some accuracy. It is also possible that a significant volume of artificial recharge occurred through leaks in the water distribution system, but has not been accounted for in the model. The model also does not account for evaporation from surface ponds and ditches. Uncertainties also exist in the spatial location and timing of recharge arrival at the water table. The flux of artificial recharge to groundwater model nodes beneath each disposal facility is calculated in the composite analysis vadose zone module using a simple one-dimensional unsaturated flow model (Last et al. 2004).

Future land use on the Hanford Site is another source of uncertainty in predicted future artificial recharge. Previous analyses of post-Hanford Site unconfined aquifer conditions have considered land uses such as large-scale irrigation on the Hanford Site that could significantly alter the long-term behavior of the unconfined aquifer beneath the Hanford Site. The potential for large-scale agricultural irrigation on the Hanford Site in the future was examined for the composite analysis. Consultations with staff from the Agricultural Research Service at the Agricultural Experiment Station in Prosser, Washington, resulted in the conclusion that the prospect of large-scale irrigation occurring on the Hanford Site is unlikely because of limitations on regional water resources (Kincaid et al. 1998).

5.3.6 Lower Model Boundary

Interflow (recharge and discharge) between the basalt-confined aquifer system and the unconfined aquifer system is known to occur (Graham et al. 1984; DOE 1988; Jensen 1987). However, it is postulated to be small relative to the large volume of artificial recharge during the Hanford Site operational period. Lower artificial recharge volumes during the past decade and predicted for future Hanford Site conditions make interflow with the underlying basalt aquifers a more significant component of groundwater flow in the future.

The composite analysis groundwater model assumes that the lower boundary of the sedimentary aquifer system is the top of the underlying basalt bedrock and that the basalt is impermeable. Hydraulic interaction between the unconfined aquifer system and the underlying basalt-confined aquifers is being investigated as an alternative conceptual model (Vermeul et al. 2001). For additional information on mechanisms of potential interaction between the aquifers and volumes estimated through calibration of an alternative conceptual model, see Vermeul et al. (2001).

The geometry of the lower impermeable boundary applied in the composite analysis model is defined by the grid file "bnd bot CA.dat" and can be found on the CD provided with this report.

5.3.7 Discharge from Onsite Wells

Wells used for water supply on the Hanford Site and the adjacent Arid Lands Ecology Reserve are described in Poston et al. (2000). Within the Hanford Site boundary, only the Fast Flux Test Facility water supply wells are accounted for in the composite analysis groundwater model. The volume of withdrawal at the other Hanford Site wells is too low to affect model results. Other water-supply wells located south of the Hanford Site, but within the model domain were also accounted for in the flow model. Extraction volumes for wells are listed as negative values in the file "a_rech_CA.xls," which lists the artificial recharge applied in the model.

5.4 Hydraulic Property Parameters

Hydraulic properties needed for the groundwater model include spatial distributions of hydraulic conductivity, specific storage, and specific yield for each of the hydrogeologic units. In addition, the distribution of vertical anisotropy of hydraulic conductivity was needed. Ranges and values for these parameters applied to each of the hydrogeologic units in the composite analysis groundwater model are listed in Table 5.2. Ranges given for hydraulic conductivity reflect the spatial variability resulting from calibration of the groundwater flow model (see Cole et al. 2001b for details) rather than probability distributions. Single values were applied for the other parameters.

Table 5.2. Ranges of Hydraulic Property	Values Applied to Each	Composite Analysis Model Unit

Unit	Minimum Kx (m/d)	Maximum Kx (m/d)	Specific Yield	Storage Coefficient	Anisotropy (Kz/Kx)
1	1.6	29843	0.07	1E-06	0.1
2	NA	NA	NA	NA	NA
3	14.2	190.5	0.1	1E-06	0.1
4	0.005	0.005	0.05	1E-06	0.1
5	0.09	3817	0.212	1E-06	0.1
6	0.01	0.10	0.05	1E-06	0.1
7	0.008	85.7	0.1	1E-06	0.1
8	0.00005	0.00005	0.05	1E-06	0.1
9	0.008	210.8	0.1	1E-06	0.1

Hydraulic conductivity and specific yield values applied in the implementation model resulted from a three-dimensional transient inverse calibration of the flow model described in Cole et al. (2001b). This calibration was recommended by an external peer review panel and was performed using UCODE, a universal inverse modeling code developed jointly by the U.S. Geological Survey and the International Groundwater Modeling Center of the Colorado School of Mines. See Cole et al. (2001b) for additional details on the calibration procedure and information on UCODE and its application to the inverse transient calibration.

The calibration period was 1943 through 1996. During this period of time, large volumes of wastewater were discharged to a variety of waste facilities resulting in large water-table changes over much of the Hanford Site. The discharges created significant groundwater mounds (in excess of 20 meters) under waste management facilities in the central part of the site. Since 1988, the mission of the Hanford Site has changed from producing weapons to restoring the environment, and wastewater discharges have declined significantly, which has caused significant water-table declines. The transient inverse calibration was implemented with the CFEST code, which is the forward model whose parameters are estimated by UCODE. The transient inverse calibration uses over 76,000 water-level measurements taken in about 1,200 wells at the Hanford Site since the mid-1940s. The initial baseline transient inverse calibration effort (Cole et al. 2001b) significantly improved the capability of the baseline model over the prior model to simulate historical trends in water-table changes over the entire site for the entire 1943-1996 period of

calibration, most notably the historical trends of water-table changes and mound building observed near major discharge facilities in the 200 West Area.

Figure 5.11 shows the hydraulic conductivity distribution that resulted from the calibration process for sediment at the top of the model. The top of the model represents the maximum water table at each location over the calibration period. Figures 5.12 and 5.13 show cross sections through the model that compare unit definition with the calculated hydraulic conductivities. Cross section locations are shown on Figure 5.11. Files containing the hydraulic conductivity values for each model node (node_K_CA.dat) and the grid node and element locations (elem nod CA.dat.) are on the CD provided with this report.

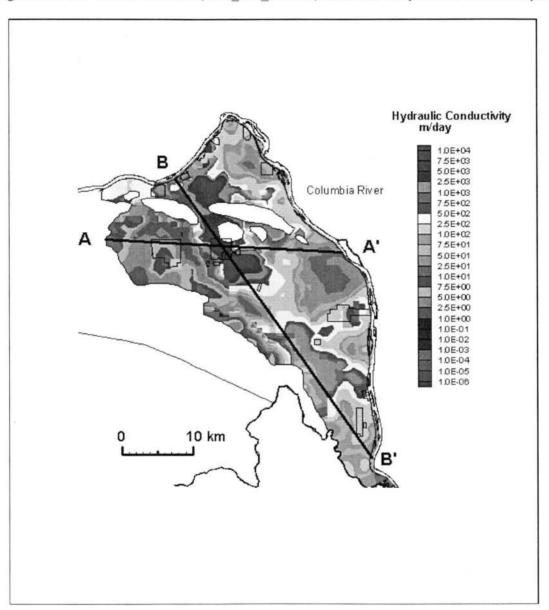


Figure 5.11. Hydraulic Conductivity Distribution for Units at Top of Model (maximum water table)

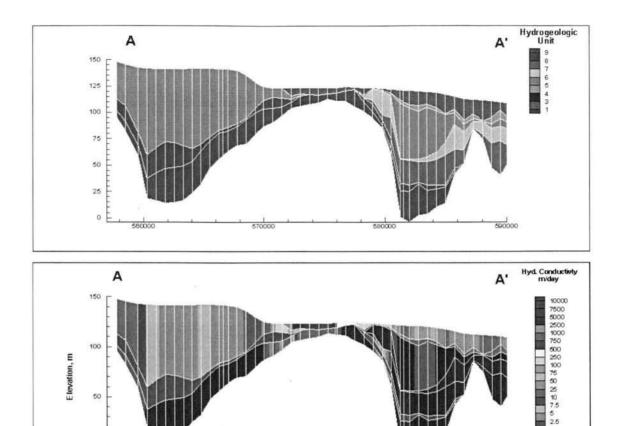
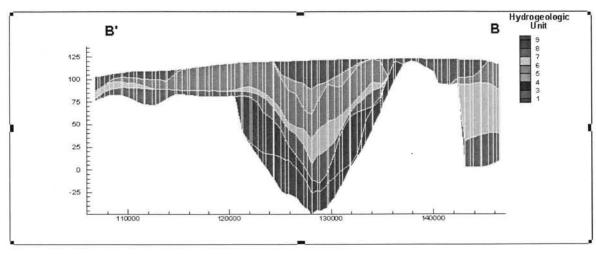


Figure 5.12. Cross Section of Model Along A-A' Showing Distribution of Hydrogeologic Units (top) and Hydraulic Conductivity (bottom)

0.1 0.01 0.001 0.0001 1E-05 1E-06

Values for specific storage and anisotropy were set as constants for each of the model units as specified in Table 5.2. These values were based on data on aquifer tests and on knowledge of sediment characteristics. Because the aquifer is predominantly unconfined, errors in the specific storage values applied in the model are not expected to have a significant effect on predicted hydraulic head or contaminant transport. Errors in the estimated vertical anisotropy may affect the vertical flow of groundwater within the model.

Hydraulic property data from aquifer tests are available for wells within the model domain. These data are useful for qualitative comparison with hydraulic property values resulting from model calibration. The aquifer test data are described in Thorne and Newcomer (1992), Thorne et al. (1993, 1994), Wurstner et al. (1995), and Cole et al. (2001a). A database for aquifer hydraulic properties derived from aquifer tests is under development (Thorne and Newcomer 2002).



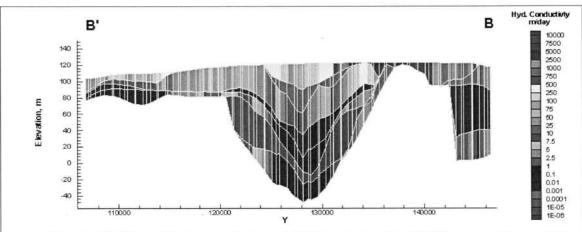


Figure 5.13. Cross Section of Model Along B-B' Showing Distribution of Hydrogeologic Units (top) and Hydraulic Conductivity (bottom)

5.5 Contaminant Transport Parameters

Contaminant transport through groundwater was modeled based on the discharge velocity field calculated by the groundwater flow model and specified transport properties. The initial conditions assumed that concentrations of modeled contaminants were negligible in 1944, prior to the start of Hanford Site operations. Transport properties used in the model include the following:

- Porosity
- Dispersivity
- Radioactive decay coefficients (or half-lives)
- · Retardation factors for sorbed contaminants

Porosity (equivalent to effective porosity) was assumed to be 0.25 for the Hanford formation and Cold Creek gravel unit sediment. For the Ringold gravels, a porosity of 0.1 was assumed. These values

are in the ranges from measurements for Ringold and Hanford formation gravel sediment (Wurstner et al. 1995) and are also reasonable based on values from the literature (Freeze and Cherry 1979).

Values for longitudinal dispersivity, I_{L_i} and transverse dispersivity, I_{T_i} used in the groundwater transport model are listed in Table 5.3. Dispersivity is a scale dependent parameter and can only be determined from inverse modeling of tracer tests on the scale of interest. Because very few such large-scale tracer tests have been conducted and none have been conducted at the Hanford Site, the dispersivity values used in the groundwater transport model were not based on Hanford Site data. However, I_L for the Hanford formation and Cold Creek gravel unit is in the range of 60 to 120 meters determined by Van der Kamp et al. (1994) for a plume that moved 7.7 kilometers at an average pore velocity of 380 meters per year. By comparison, the distance moved by the tritium plume from 200 East Area to the Columbia River was about 14 kilometers at a velocity of about 800 meters per year (Freshley and Graham 1988).

Table 5.3. Dispersivity Values Used in the Composite Analysis Groundwater Transport Model

Sediment Type	I _L (m)	I _T (m)
Hanford/Pre-Missoula Gravels (unit 1)	62.5	12.5
Ringold Gravels (units 5, 7, and 9)	30	6

Dispersivity values used in the Hanford site-wide groundwater model also satisfy the following constraints:

- The grid Peclet number, P_e =(grid spacing)/ I_L must be less than 4 for acceptable solutions in finite element simulations (Campbell et al. 1981). The 30-meter longitudinal dispersivity value meets this criterion for the 83-meter grid spacing, which is used where most contaminant transport from the 200 West Area occurs. The 62.5-meter longitudinal dispersivity value meets this criterion for the 250- by 250-meter grid spacing, which is used where most contaminant transport from the 200 East Area occurs. A larger value was not selected because large values of I_L are not conservative in transport calculations.
- At the grid scale, the flow system is homogeneous. Heterogeneities at scales less than 150 meters are uncharacterized and the maximum selected I_L of 62.5 m is less than this distance.
- The ratio of $I_L/I_T = 5$ is within the suggested range of 1 to 24 cited by Walton (1985) and 5 to 20 indicated by Freeze and Cherry (1979).

The U.S. Environmental Protection Agency (Mills et al. 1995) indicates that "A rough estimate of longitudinal dispersivity in saturated porous media may be made by setting I_L equal to 10% of the mean travel distance." The distance from the closest source in the 200 East Area to the Columbia River is about 17 kilometers. Using the 10% rule-of-thumb would suggest a value of 1,700 meters for I_L for this simulation. However, this is much larger than the scale of uncharacterized heterogeneity within the model. Also, large values of dispersivity are not conservative in that they tend to reduce maximum contaminant concentrations too much at smaller distances. Using the 62.5-meter value for I_L , estimates of concentration at 625 meters from the source should be accurate and for greater distances, they should be

conservative. This is also the smallest value that could be used with the grid spacing selected and meet the condition for the Peclet number described above.

Decay of radioactive constituents is controlled by the specific activity, which is related to the half-life of the radioactive isotope. Consistent values are used in all of the SAC modules and are listed in Table 5.4.

Retardation of sorbed contaminants was calculated based on a linear isotherm model. The distribution coefficients (K_d) assigned to each contaminant are listed in Table 5.5. These values were consistently used in all SAC modules. The K_d was treated as a stochastic parameter for the non-zero K_d contaminants in the assessment. Therefore, the minimum, maximum, and type of population distribution for each parameter is also listed. The K_d values used for groundwater transport assume low ionic strength and near neutral acidity with low organic content.

Table 5.4. Half-Lives and Specific Activities for Radioactive Contaminants

Contaminant	Half-Life (Y)	Specific Activity (Ci/g)
Tritium	12.3	9.681E+3
Tc-99	2.13E+5	1.697E-2
I-129	1.70E+7	1.632E-4
U-238	4.51E+09	3.363E-7
Sr-90	28.9	1.366E+2
Cs-137	30.2	8.706E+1
Pu-239/240	2.44E+04	6.209E-2

Table 5.5. Distribution Coefficients and Effective Retardation Factors

Waste Chemistr	y/Source Catego	ry 6: Low Organ	ic/Low Salt/Near	Neutral - Groundwater
	Best	Min	Max	
Element	$K_d (mL/g)$	K_d (mL/g)	K_d (mL/g)	Probability Distribution
Tritium	0	0	0	NA
Technetium	0	0	0.1	Ln normal
Iodine	0.2	0	2	Ln normal
Uranium	0.8	0.2	4	Ln normal
Strontium	22	10	50	Ln normal
Cesium	2,000	200	10,000	Ln normal
Plutonium	600	200	2,000	Ln normal
Carbon Tetrachloride	0.2	0.1	0.6	Ln normal
Chromium	0	0	0.3	Ln normal
Ln normal = Natural lo	og (base-e) norma	al distribution.		

5.6 Contaminant Data for Groundwater

A large amount of historical data is available on the concentration of contaminants in groundwater at the Hanford Site. These data are mostly contained in the Hanford Environmental Information System database. Data have been assessed and presented in annual reports for the past several years. The most recent annual report summarizing the groundwater data sampling conducted in 2002 is Hartman et al. (2003). Background information on the methods used in groundwater monitoring effort is given in Hartman (2000). Additional data have been collected on samples from sampling tubes installed at the bank of the Columbia River in recent years. These data and information on the sampling tubes are presented in Peterson et al. (1998) and Hartman and Peterson (2003).

Groundwater contaminant data were not used directly in the composite analysis groundwater model. However, they were used for a general understanding of the groundwater flow system. They are also used in "history matching" to evaluate groundwater transport model results.

For history matching of the composite analysis model results, the contaminant observations have been analyzed geostatistically. This analysis is presented by Murray et al. (2004). The purpose of that analysis was to generate maps and statistics that quantify the contamination in the groundwater, based on the historical groundwater concentration data for multiple points in time. The maps and statistics could then be used for verification of the composite analysis model results. The results generated from the study include several quantitative summaries of contaminant distribution, e.g., the location of the center of mass of contaminant plumes and the total mass of contaminants in the plume, and are collectively referred to as history matching data. A primary goal of the history matching study was to use geostatistical and Monte Carlo methods that allow one to provide an estimate of the uncertainty in the history matching data generated by the study. The scope of the analysis was restricted to four radioactive contaminants with a wide distribution at the site: tritium, technetium-99, iodine-129, and uranium. All four are current contaminants of concern at the site that will be examined in detail by the composite analysis (Kincaid et al. 2004, Table A.4). Results were generated for two time periods, fiscal years 2001 and 1992. In order to support the geographic scope of the composite analysis, the geostatistical analysis covered the entire Hanford Site, including the 200 West and 200 East Areas in the Central Plateau, and the 100 Areas and 300 Area in the Columbia River corridor. History matching data are currently being generated for several chemical contaminants of concern. Those contaminants are nitrate, carbon tetrachloride, and chromium.

6.0 References

Bryce RW, CT Kincaid, PW Eslinger, and LF Morasch. 2002. An Initial Assessment of Hanford Impact Performed with the System Assessment Capability. PNNL-14027, Pacific Northwest National Laboratory, Richland, Washington.

Campbell JE, DE Longsine, and M Reeves. 1981. "Distributed velocity method of solving the convective-dispersion equation: 1. Introduction, mathematical theory, and numerical implementation." *Adv. Water Resources* 4:102.

Cole CR, SK Wurstner, MP Bergeron, MD Williams, and PD Thorne. 1997. Three-Dimensional Analysis of Future Groundwater Flow Conditions and Contaminant Plume Transport in the Hanford Site Unconfined Aquifer System: FY 1996 and 1997 Status Report. PNNL-11801, Pacific Northwest National Laboratory, Richland, Washington.

Cole CR, MP Bergeron, CJ Murray, PD Thorne, SK Wurstner, and P Rogers. 2001a. *Uncertainty Analysis Framework Hanford Site-Wide Groundwater Flow and Transport Model*. PNNL-13641, Pacific Northwest National Laboratory, Richland, Washington.

Cole CR, MP Bergeron, SK Wurstner, PD Thorne, S Orr, and MI McKinley. 2001b. *Transient Inverse Calibration of Hanford Site-Wide Groundwater Model to Hanford Operational Impacts* — 1943 to 1996. PNNL-13447, Pacific Northwest National Laboratory, Richland, Washington.

Cushing CE and BE Vaughan. 1988. "Springs and streams in shrub-steppe balance and change in a semi-arid terrestrial ecosystem." *Developments in Agricultural and Managed-Forest Ecology 20*, WH Rickard et al. (eds.), Elsevier Science Publishers, New York.

Dirkes RL and RW Hanf (eds.). 1996. *Hanford Site Environmental Report for Calendar Year 1995*. PNNL-11139, Pacific Northwest National Laboratory, Richland, Washington.

DOE. 1988. Consultation Draft, Site Characterization Plan, Reference Repository Location, Hanford Site, Washington. DOE/RW-0164, Vols. 1 and 2, U.S. Department of Energy, Richland Operations Office, Richland, Washington.

DOE. 1999. Selection and Review of a Site-Wide Groundwater Model at the Hanford Site. DOE/RL-2000-11, U.S. Department of Energy, Richland Operations Office, Richland, Washington.

DOE. 2002. Standardized Stratigraphic Nomenclature for Post-Ringold Formation Sediments Within the Central Pasco Basin. DOE/RL-2002-39, U.S. Department of Energy, Richland Operations Office, Richland, Washington.

DOE Order 435.1. 1999. *Radioactive Waste Management*. U.S. Department of Energy, Washington, D.C. Available on the Internet at http://www.hanford.gov/wastemgt/doe/psg/pdf/doeo435.1.pdf

Ebbert JC, SE Cox, and BW Drost. 1991. "The Effects of Lining Irrigation Canals on Nitrate Concentrations in Ground Water." In *Proceedings of the Conference on Nonpoint Source Pollution: The Unfinished Agenda for the Protection of Our Water Quality.* Tacoma, Washington.

Evans JC, RW Bryce, and DR Sherwood. 1989. *Hanford Site Ground-Water Monitoring for January Through June 1988*. PNL-6886, Pacific Northwest Laboratory, Richland, Washington.

Fayer MJ and TB Walters. 1995. Estimated Recharge Rates at the Hanford Site. PNL-10285, Pacific Northwest Laboratory, Richland, Washington.

Fayer MJ, GW Gee, ML Rockhold, MD Freshley, and TB Walters. 1996. "Estimating recharge rates for a groundwater model using a GIS." *J. Environ. Qual.* 25:510-518.

Freeze RA and JA Cherry. 1979. Groundwater. Prentice-Hall, Inc., Englewood Cliffs, New Jersey.

Freshley MD and MJ Graham. 1988. Estimation of Ground-Water Travel Time at the Hanford Site: Description, Past Work and Future Needs. PNL-6328, Pacific Northwest Laboratory, Richland, Washington.

Gee GW, MJ Fayer, ML Rockhold, and MD Campbell. 1992. "Variations in Recharge at the Hanford Site." *Northwest Science* 66:237-250.

Gephart RE, RC Arnett, RG Baca, LS Leonhart, and FA Spane, Jr. 1979. *Hydrologic Studies Within the Columbia Plateau, Washington: An Integration of Current Knowledge*. RHO-BWI-ST-5, Rockwell Hanford Operations, Richland, Washington.

Graham MJ, GV Last, and KR Fecht. 1984. An Assessment of Aquifer Intercommunication in the B Pond, Gable Mountain Pond Area. RHO-RE-ST-12P, Rockwell Hanford Operations, Richland, Washington.

Gupta SK. 1997. Draft User's Manual, CFEST-96 Flow and Solute Transport, Constant/Variable Density, Computationally Efficient, and Low Disk PC/Unix Version. Consultant for Environmental System Technologies, Irvine, California.

Hajek BF. 1966. Soil Survey Hanford Project in Benton County, Washington. BNWL-243, Battelle Northwest Laboratory, Richland, Washington.

Hartman MJ (ed.). 2000. Hanford Site Groundwater Monitoring: Setting, Sources, and Methods. PNNL-13080. Pacific Northwest National Laboratories.

Hartman MJ, LF Morasch, and WD Webber (eds.). 2001. *Hanford Site Groundwater Monitoring for Fiscal Year 2000*. PNNL-13404, Pacific Northwest National Laboratory, Richland, Washington.

Hartman MJ, LF Morasch, and WD Webber. 2003. *Hanford Site Groundwater Monitoring for Fiscal Year 2002*. PNNL-14187, Pacific Northwest National Laboratory, Richland, Washington.

Hartman MJ and RE Peterson. 2003. *Aquifer Sampling Tube Results for Fiscal Year 2003*. PNNL-14444, Pacific Northwest National Laboratory, Richland, Washington.

Jensen EJ. 1987. An Evaluation of Aquifer Intercommunication Between the Unconfined and Rattlesnake Ridge Aquifers on the Hanford Site. PNL-6313, Pacific Northwest Laboratory, Richland, Washington.

Kincaid CT, MP Bergeron, CR Cole, MD Freshley, NL Hassig, VG Johnson, Dl Kaplan, RJ Serne, GP Streile, DL Strenge, PD Thorne, LW Vail, GA Whyatt, and SK Wurstner. 1998. *Composite Analysis for Low-Level Waste Disposal in the 200-Area Plateau of the Hanford Site*. PNNL-11800, Pacific Northwest National Laboratory, Richland, Washington.

Kincaid CT, PW Eslinger, WE Nichols, AL Bunn, RW Bryce, TB Miley, MC Richmond, SF Snyder, and RL Aaberg. 2000. System Assessment Capability (Revision 0); Assessment Description, Requirements, Software Design, and Test Plan. BHI-01365, Draft A, Bechtel Hanford, Inc., Richland, Washington.

Kincaid CT, RW Bryce, and JW Buck. 2004. *Technical Scope and Approach for the 2004 Composite Analysis of Low Level Waste Disposal at the Hanford Site*. PNNL-14372, Pacific Northwest National Laboratory, Richland, Washington.

Kipp KL and RD Mudd. 1974. Selected Water Table Contour Maps and Well Hydrographs for the Hanford Reservation, 1944-1973. BNWL-B-360, Battelle Northwest Laboratory, Richland, Washington.

Last GV, GW Gee, EJ Freeman, WE Nichols, KJ Cantrell, BN Bjornstad, and MJ Fayer. 2004. *Vadose Zone Hydrogeology Data Package for the 2004 Composite Analysis*. PNNL-XXXXX, Pacific Northwest National Laboratory, Richland, Washington.

Lindsey KA. 1995. Miocene- to Pliocene-Aged Suprabasalt Sediments of the Hanford Site, South-Central Washington. BHI-00184, Rev. 0, Bechtel Hanford, Inc., Richland, Washington.

Mills DB, DB Porcella, MJ Ungs, SA Gherini, KV Summers, L. Mok, GL Rupp, GL Bowie, and DA Haith. 1985. *Water Quality Assessment: A Screening Procedure for Toxic and Conventional Pollutants (Revised 1985) Part II.* EPA/600/6-85/002b, Environmental Research Laboratory Office of Research and Development, U.S. Environmental Protection Agency, Athens, Georgia.

Murray CJ, Y-J Chein, and PD Thorne. 2004. A Geostatistical Analysis of Historical Field Data on Tritium, Technetium-99, Iodine-129, and Uranium. PNNL-14618, Rev. 0, Pacific Northwest National Laboratory, Richland, Washington.

NAD83. 1983. North American Datum of 1983.

NAVD88. 1988. North American Vertical Datum of 1988.

Newcomer DR, EC Thornton, and TL Liikala. 2002. *Groundwater Chemistry and Hydrogeology of the Upper Saddle Mountains Basalt-Confined Aquifer South and Southeast of the Hanford Site*. PNNL-14107, Pacific Northwest National Laboratory, Richland, Washington.

Peterson RE, JV Borghese, and DB Erb. 1998. Aquifer Sampling Tube Installation Completion Report: 100 Area and Hanford Townsite Shorelines. BHI-01153, Bechtel Hanford Inc., Richland, Washington.

Peterson RE and MP Connelly. 2001. Zone of Interaction Between Hanford Site Groundwater and Adjacent Columbia River. PNNL-13674, Pacific Northwest National Laboratory, Richland, Washington.

Poston TM, RW Hanf, and RL Dirkes. 2000. *Hanford Site Environmental Report for Calendar Year 1999*. PNNL-13230, Pacific Northwest National Laboratory, Richland, Washington.

Spane FA Jr. and VR Vermeul. 1994. Summary and Evaluation of Hydraulic Property Data Available for the Hanford Site Upper Basalt Confined Aquifer System. PNL-10158, Pacific Northwest Laboratory, Richland, Washington.

Spane FA Jr. and WD Webber. 1995. *Hydrochemistry and Hydrogeologic Conditions Within the Hanford Upper Basalt Confined Aquifer System*. PNL-10817, Pacific Northwest Laboratory, Richland, Washington.

Thorne PD. 1998. *Upper Basalt-Confined Aquifer System in the Southern Hanford Site*. PNNL-12067, Pacific Northwest National Laboratory, Richland, Washington.

Thorne PD and DR Newcomer. 2002. Prototype Database and User's Guide of Saturated Zone Hydraulic Properties for the Hanford Site. PNNL-14058, Pacific Northwest National Laboratory, Richland, Washington.

Thorne PD and DR Newcomer. 1992. Summary and Evaluation of Available Hydraulic Property Data for the Hanford Site Unconfined Aquifer System. PNL-8337, Pacific Northwest National Laboratory, Richland, Washington.

Thorne PD, MA Chamness, FA Spane, Jr., VR Vermeul, and WD Webber. 1993. *Three-Dimensional Conceptual Model for the Hanford Site Unconfined Aquifer System, FY 93 Status Report.* PNL-8971, Pacific Northwest Laboratory, Richland, Washington.

Thorne PD, MA Chamness, VR Vermeul, QC MacDonald, and SE Schubert. 1994. *Three-Dimensional Conceptual Model for the Hanford Site Unconfined Aquifer System: FY 1994 Status Report.* PNL-10195, Pacific Northwest Laboratory, Richland, Washington.

Van der Kamp G, LD Luba, JA Cherry, and H Maathuis. 1994. "Field Study of a Long and Very Narrow Contaminant Plume." *Ground Water* 32(6):1008-1016.

Vermeul VR, CR Cole, MP Bergeron, PD Thorne, and SK Wurstner. 2001. Transient Inverse Calibration of Sitewide Groundwater Model to Hanford Operational Impacts from 1943 to 1996 – Alternative Conceptual Model Considering Interaction with Uppermost Basalt Confined Aquifer. PNNL-13623, Pacific Northwest National Laboratory, Richland, Washington.

Vermeul VR, MP Bergeron, CR Cole, CJ Murray, WE Nichols, TD Scheibe, PD Thorne, SR Waichler, and Y Xie. 2003. *Transient Inverse Calibration of the Site-Wide Groundwater Flow Model (ACM-2): Progress Report.* PNNL-14398, Pacific Northwest National Laboratory, Richland, Washington.

Waichler SR, MS Wigmosta, and A Coleman. 2004. *Natural Recharge to the Unconfined Aquifer System on the Hanford Site from the Greater Cold Creek Watershed*. PNNL-14717, Pacific Northwest National Laboratory, Richland, Washington.

Walton WC. 1985. Practical Aspects of Groundwater Modeling. Second Edition, National Water Well Association, Worthington, Ohio.

Williams BA, BN Bjornstad, R Schalla, and WD Webber. 2000. Revised Hydrogeology for the Suprabasalt Aquifer System, 200-East Area and Vicinity, Hanford Site, Washington. PNNL-12261, Pacific Northwest National Laboratory, Richland, Washington.

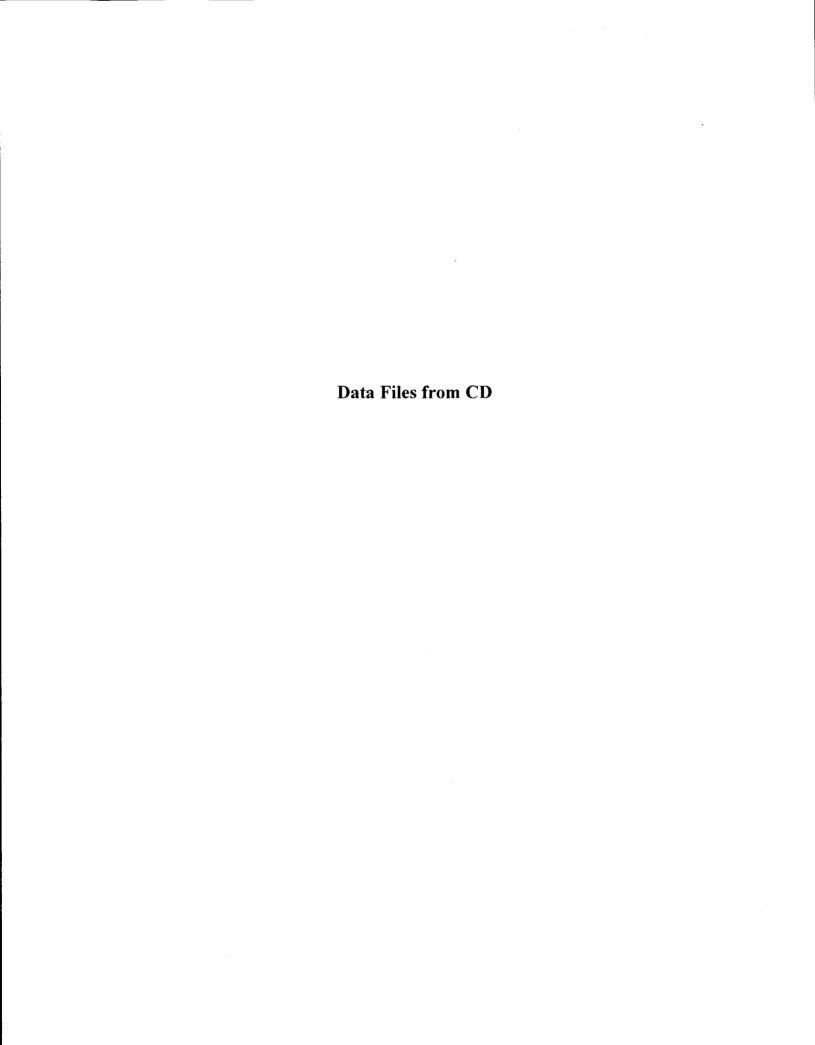
Williams BA, BN Bjornstad, R Schalla, and WD Webber. 2002. Revised Hydrogeology for the Suprabasalt Aquifer System, 200-West Area and Vicinity, Hanford Site, Washington. PNNL-13858, Pacific Northwest National Laboratory, Richland, Washington.

Wurstner SK, PD Thorne, MA Chamness, MD Freshley, and MD Williams. 1995. Development of a Three-Dimensional Ground-Water Model of the Hanford Site Unconfined Aquifer System: FY 1995 Status Report. PNL-10886, Pacific Northwest Laboratory, Richland, Washington.

Distribution

No Co	. of pies			. of pies	
ON	ISITE		8	Fluor Hanford, Inc.	
2	DOE Office of River Protection			J. V. Borghese	E6-35
				F. M. Coony	E6-35
	R. M. Yasek	H6-60		B. H. Ford	E6-35
	R. W. Lober	H6-60		T. W. Fogwell	E6-35
				R. Jackson	E6-35
9	DOE Richland Operations Office			V. J. Rohay	E6-35
				L. C. Swanson	E6-35
	B. L. Charboneau	A6-33		M. E. Todd-Robertson	E6-35
	B. L. Foley	A6-38			
	J. P. Hanson	A5-13		Stoller	
	R. D. Hildebrand	A6-38			D0 (0
	J. G. Morse	A6-38		R. G. McCain	B2-62
	K. M. Thompson	A6-38			
	S. H. Wisness	A3-04	51	Pacific Northwest National Labora	tory
	DOE Public Reading Room (2)	H2-53			
				R. L. Aaberg	K3-54
5	Bechtel Hanford Inc.			C. Arimescu	K6-04
				M. P. Bergeron	K9-36
	P. G. Doctor	H9-01		B. N. Bjornstad	K6-81
	K. R. Fecht	H9-04		R. W. Bryce	E6-35
	K. A. Gano	H6-60		A. L. Bunn	K6-85
	J. K. Linville	H0-23		K. J. Cantrell	K6-81
	S. G. Weiss	H0-23		Y. J. Chien	K6-81
				R. L. Dirkes	K6-75
9	CH2M HILL Hanford Group, Inc.			J. L. Downs	K6-85
				D. W. Engle	K5-12
	F. J. Anderson	E6-35		P. W. Eslinger	K6-04
	A. J. Knepp	H6-03		M. J. Fayer	K9-33
	M. N. Jarayssi	H6-03		E. J. Freeman	K9-36
	F. M. Mann	E6-35		M. D. Freshley	K9-33
	W. J. McMahon	E6-35		G. W. Gee	K9-33
	C. W. Miller	H6-62		T. J. Gilmore	K6-81
	D. A. Myers	E6-35		D. G. Horton	K6-81
	C. D. Wittreich	H6-62		C. T. Kincaid	K9-33
	M. I. Wood	H8-44		G. V. Last (5)	K6-81
				C. A. LoPresti	K5-12
2	Fluor Federal Services			W. J. Martin	K6-81
				T. B. Miley	K6-04
	R. Khaleel	E6-17		C. J. Murray	K6-81
	R. J. Puigh	E6-17		B. A. Napier	K3-54
				W. E. Nichols	K9-33

No. of Copies		No. of Copies	
G. W. Patton	K6-75	M. B. Triplett	K6-04
J. V. Ramsdell, Jr.	K3-54	P. D. Thorne (5)	K9-33
S. P. Reidel	K6-81	A. L. Ward	K9-33
M. C. Richmond	K9-33	M. D. White	K9-36
R. G. Riley	K6-96	M. D. Williams	K9-36
M. L. Rockhold	K9-36	S. K. Wurstner	K9-36
R. J. Serne	P7-22	S. B. Yabusaki	K9-36
D. L. Strenge	K3-54	Hanford Technical Library (2)	H2-53



a_rechCA

	ANNUAL D	ANNUAL DISCHARGE VOLUMES IN	OLUMES	EN N												
Site	1944	1945	\perp	1947	1948	1949	1950	1951	1952	1953	1954	1955	1956	1957	1958	1959
216-U-1%2-Fast	3.68E-08			3.67E-08	3.68E-08	3.67E-08	3.67E-08	8.12E+00	8.14E+00	8.12E+00	8.12E+00		8.14E+00	8.12E+00	8.12E+00	8.12E+00
100-B-5	6.14E-07			6.12E-07	6.14E-07	6.12E-07	6.12E-07	6.12E-07	6.14E-07	6.12E-07	2.37E+04		2.42E+04	4.32E+02	4.13E+01	2.20E+01
100-D-3	2.90E-08			2.90E-08	2.90E-08	2.90E-08	2.90E-08	2.90E-08	2.90E-08	2.90E-08	2.90E-08		1.22E-05	7.56E-05	3.35E-04	1.19E-03
100-D-32	5.10E-09	_		5.09E-09	5.10E-09	- 1	5.09E-09	5.09E-09	5.10E-09	5.09E-09	5.09E-09			5.09E-09	1.24E-07	2.66E-06
100-D-40	3.57E-09	-	_	3.56E-09	3.57E-09		3.56E-09	3.56E-09	3.57E-09	3.56E-09	3.56E-09			8.85E-06	3.91E-05	1.40E-04
100-D-47	1.21E-07	_		1.21E-07	1.21E-07	1.21E-07	1.21E-07	1.21E-07	1.21E-07	1.21E-07		_		2.99E-04	1.32E-03	4.72E-03
100-F-25	2.26E-13	2.26E-13 2.		2.26E-13	2.26E-13	,	2.26E-13	2.26E-13	2.26E-13	2.26E-13		_		2.60E+01	2.60E+01	2.59E+01
100-H-10	2.73E-13		3.71E-13	3.7 IE-13	2.73E-13	2.38E+UI	2.31E+U1	2.50E+UI	2.51E+UI	4.31E+U1	1 305+00	4.27E+01	3.68E±01	5.31E+U1	7.31E+01	Z.50E+U I 7 63E+01
100-H-7	1.53E-18			1.52E-18	1.53E-18		2.50E+01	2.50E+01	2.51E+01	2.50E+01	2.50E+01	_	2.51E+01	2.50E+01	2.50E+01	2.50E+01
100-H-8	3.38E-18		_	3.37E-18	3.38E-18	2.44E+01	2.50E+01	2.50E+01	2.51E+01	2.50E+01	2.50E+01	2.50E+01	2.51E+01	2.50E+01	2.50E+01	2.50E+01
100-H-9	1.55E-19	1.55E-19 1.	_	1.55E-19	1.55E-19	2.47E+01	2.50E+01	2.49E+01		2.50E+01	2.50E+01	2.49E+01		2.50E+01	2.50E+01	2.49E+01
100-K-2	5.24E-08			5.23E-08	5.24E-08	l i	5.23E-08			5.23E-08				1.15E-06	2.10E-05	1,27E-04
100-K-5	1.70E-10	-		1.70E-10	1.70E-10		1.70E-10	- 1		1.70E-10	_			1.82E+01	1.82E+01	1.82E+01
100-N-60	2.02E-06	_		2.01E-06	2.02E-06	- 1	2.01E-06	2.01E-06	2.02E-06	2.01E-06	_			2.01E-06	2.01E-06	2.01E-06
100-N-66	9.69E-11	_	_	9.93E-11	9.96E-11	9.93E-11	9.93E-11	- 1		9.93E-11	\rightarrow	_	9.96E-11	9.93E-11	9.93E-11	9.93E-11
116-B-1	1.89E-07	L	i_	1.88E-07	5.36E+03	3.32E+03	8.45E+02			9.34E+04	_			3.01E+02	2.30E+02	1.74E+02
116-8-2	1.33E-10			1.05E+02	1.09E+01	5.64E+00				1./6E+00	_			1.31E+00	1.31E+00	1.31E+00
110-B-3	4.43E-U9	7 04 E-US 4.	4.42E-U9	4.42E-U9	4.43E-US	4.42E-U9	4.4ZE-U9	4.42E-U9	7.59E-06	4.83E-U3	2.38E-UZ	1.03E-U	1.00E-U1	3.04E-U1	3.04E-01	3.70E-01
116-B-4	2.01E-13	_		2.01E-13	2.01E-13		4 24F+02			5.7F+02		_1_		5 27E+02	5.31E+01	5.30E+01
116-B-6B	1.88E-11	\perp		1.88E-11	1.88E-11	1.88E-11	4.19E-09	_		9.21E-01			4.22E-01	3.92E-01	2.43E-01	2.43E-01
116-C-1	5.33E-08	1	1	5.31E-08	5.33E-08	5.31E-08				3.92E+05		<u>i </u>	1	1.06E+06	5.71E+05	2.31E+05
116-C-2A	1.90E-10		Ļ.,	1.90E-10	1.90E-10	1.90E-10	1.90E-10	1		4.18E+02			4.19E+02	4.18E+02	4.18E+02	4.17E+02
116-C-2C	2.22E-11			2.21E-11	2.22E-11	2.21E-11	2.21E-11	2.21E-11		4.18E+02				4.18E+02	4.18E+02	4.16E+02
116-D-1A	1.32E-06			1.31E-06	1.76E-01	1.56E+01				2.33E+01	_	-		4.52E+00	4.52E+00	4.07E+00
116-D-1B	5.19E-10	5.18E-10 5.	5.18E-10	5.18E-10	5.19E-10	5.18E-10	5.18E-10	5.18E-10	5.19E-10	3.76E+02	5.34E+02	5.33E+02	5.36E+02	5.34E+UZ	5.34E+02	5.33E+02
116-DR-3	2.01E-U0			2.00E-00	2.01E-U0		2.38E+04			2.28F-11					2.39E+01	1.62E+01
116-F-1	4.32E-10	1		4.31E-10	4.32E-10	4.31E-10	4.31E-10	1	1_	3.46E+02	_			8.11E+03	8.12E+03	8.10E+03
116-F-10	3.87E-16	\perp	3.86E-16	3.86E-16	2.04E+01	2.22E+01	2.22E+01	2.22E+01	2.23E+01	2.22E+01	2.22E+01	2.22E+01	2.23E+01	2.22E+01	2.22E+01	2.22E+01
116-F-11	4.32E-17	Ш		4.31E-17	4.32E-17	4.31E-17				1.39E+01				1.54E+01	1.54E+01	1.54E+01
116-F-2	1.27E-12			1.27E-12	5.01E+03	2.97E+03				1.61E+05	6.95E+03	-	- 1	4.80E+02	3.56E+02	3.17E+02
116-F-3	1.46E-12		_	1.16E+03	1.62E+03	.				7.26E+01			2.38E+01	1.60E+01	1.60E+01	1.60E+01
116-F-4	9.47E-14	_	-	9.45E-14	9.47E-14			i	_	7.06E-01	_	_	5.24E-01		4.30E-01	4.21E-01
116-F-6	5.93E-11	_		5.91E-11	5.93E-11		_			7.14E-02			1		1.22E+01	2.88E+01
116-H-1	4.66E-14		_	4.65E-14	4.66E-14					2.38E+05					4.97E+02	4.78E+02
116-H-2	8.15E-11	1		8.13E-11	8.15E-11	8.13E-11		8.13E-11	8.15E-11	4.57E+04					4.62E+04	4.61E+04
116-H-3	4.59E-19			4.58E-19	4.59E-19				- 1	2.50E+01	_		_	2.50E+01	2.50E+01	2.50E+01
116-H-7	2.29E-12			2.28E-12	2.29E-12	·		i_		8.02E+03					8.02E+03	8.01E+03
116-K-2	1.84E-U8	1.84E-08 1.	1.84E-U8	1.84E-08	1.84E-U8	1.84E-08	1.84E-08	1.84E-08	1.84E-U8	1.84E-U8	1.84E-U8	1.84E-U8	1.88E+U/	7.U2E+U/	Z.U4E+U/	1.89E+U/

	ANNOAL D	SCHARG	ANNUAL DISCHARGE VOLUMES IN													
Site	1944	1945	1946	1947	1948	1949	1950	1951	1952	1953	1954	1955	1956	1957	1958	1959
116-KE-1	4.78E-09	4.76E-09	4.76E-09	4.76E-09	4.78E-09	4.76E-09	4.76E-09	4.76E-09	4.78E-09	4.76E-09	4.76E-09	3.95E-07	4.78E+00	3.57E+01	4.76E+01	4.87E+01
116-KE-2	4.61E-15	4.60E-15	4.60E-15	4.60E-15	4.61E-15	4.60E-15	4.60E-15	4.60E-15	4.61E-15	4.60E-15	4.60E-15	1.28E+02	1.77E+02	1.76E+02	1.76E+02	1.76E+02
116-KE-3	5.65E-11	5.64E-11	5.64E-11	5.64E-11	5.65E-11	5.64E-11	5.64E-11	5.64E-11	5.65E-11	5.64E-11	1.51E-02	1.63E+01	1.67E+01	1.67E+01	1.69E+01	1.74E+01
116-KW-2	6.24E-11	6.22E-11	6.22E-11	6.22E-11	6.24E-11	6.22E-11	6.22E-11	6.22E-11	6.24E-11	6.22E-11	1.51E-02	1.63E+01	1.67E+01	1.67E+01	1.68E+01	1.68E+01
116-N-1	3.76E-10	3.75E-10	3.75E-10	3.75E-10	3.76E-10	3.75E-10	3.75E-10	3.75E-10	3.76E-10	3.75E-10	3.75E-10	3.75E-10	3.76E-10	3.75E-10	3.75E-10	3.75E-10
116-N-3	4.72E-10	4.71E-10	4.71E-10	_	4.72E-10	4.71E-10	4.71E-10	4.71E-10	4.72E-10	4.71E-10	4.71E-10	4.71E-10	4.72E-10	4.71E-10	4.71E-10	4.71E-10
116-N-4	2.06E-07	2.06E-07	2.06E-07	2.06E-07	2.06E-07	2.06E-07	2.06E-07	2.06E-07	2.06E-07	2.06E-07	2.06E-07	2.06E-07	2.06E-07	2.06E-07	2.06E-07	2.06E-07
118-B-6	8.36E-11	8.34E-11	8.34E-11	8.34E-11	8.36E-11	8.34E-11	8.34E-11	7.04E-10	3.20E-07	2.85E-06	1.49E-05	5.76E-05	1.88E-04	5.39E-04	1.42E-03	3.54E-03
118-B-7	5.02E-11	5.00E-11	5.00E-11	5.00E-11	5.02E-11	5.00E-11	5.00E-11	5.00E-11	3.81E-10	1.29E-07	1.17E-06	6.11E-06	2.43E-05	7.89E-05	2.27E-04	6.02E-04
118-B-8	0.00E+00	0.00E+00	0.00E+00		0.00E+00	0.00E+00	0.00E+00	0.00E+00	0.00E+00	0.00E+00	0.00E+00	0.00E+00	0.00E+00	0.00E+00	0.00E+00	0.00E+00
118-C-1	8.41E-08	8.39E-08	8.39E-08					8.39E-08	8.41E-08	8.39E-08	2.04E-06	4.10E-04	3.79E-03	1.98E-02	7.73E-02	2.50E-01
118-C-3	2.15E-14	0.00E+00	0.00E+00	0.00E+00	0.00E+00	0.00E+00	0.00E+00	0.00E+00	0.00E+00	0.00E+00	0.00E+00	0.00E+00	0.00E+00	0.00E+00	0.00E+00	0.00E+00
118-C-4	8.99E-15	8.86E-15	8.86E-15	8.86E-15	8.88E-15	8.86E-15	7.93E-13	1.11E-08	2.81E-06	3.06E-05	1.95E-04	9.28E-04	3.74E-03	1.30E-02	4.07E-02	1.12E-01
118-D-2	1.47E-06	1.46E-06	1.46E-06	1.46E-06	1.47E-06	1.46E-06	1.46E-06	1.74E-05	4.09E-04	2.53E-03	1.12E-02	3.99E-02	1.25E-01	3.49E-01	9.15E-01	2.30E+00
118-D-3	5.29E-07	5.27E-07	5.27E-07	Ļ.	5.29E-07	5.27E-07	5.27E-07	5.27E-07	5.29E-07	5.27E-07	5.27E-07	5.27E-07	5.29E-07	5.27E-07	1.28E-05	2.68E-04
118-D-4	3.41E-07	3.40E-07	3.40E-07	3.40E-07	3.41E-07	3.40E-07	3.40E-07	3.40E-07	3.41E-07	3.40E-07	3.40E-07	6.10E-06	1.37E-04	8.44E-04	3.73E-03	1.33E-02
118-DR-2	1.96E-11	2.01E-11	2.01E-11	2.01E-11	2.01E-11	2.00E-11	1.98E-11	8.87E-12	0.00E+00	0.00E+00	0.00E+00	0.00E+00	0.00E+00	0.00E+00	0.00E+00	0.00E+00
118-F-1	6.20E-11	6.18E-11	6.18E-11	6.18E-11	6.20E-11	6.18E-11	6.18E-11	6.18E-11	6.20E-11	6.18E-11	2.45E-07	5.88E-04	2.87E-02	1.90E-01	8.08E-01	2.74E+00
118-F-4	3.84E-13	3.83E-13	3.83E-13	3.83E-13	3.84E-13	8.09E-10	2.13E-06	9.09E-05	6.18E-04	2.63E-03	9.01E-03	2.67E-02	6.86E-02	1.39E-01	2.20E-01	2.84E-01
118-F-8	0.00E+00	0.00E+00	0.00E+00	0.00E+00	0.00E+00	0.00E+00	0.00E+00	0.00E+00	0.00E+00	0.00E+00	0.00E+00	0.00E+00	0.00E+00	0.00E+00	0.00E+00	0.00E+00
118-H-1	7.43E-13	7.41E-13	7.41E-13	7.41E-13	7.43E-13	1.71E-01	2.14E+01	1.96E+02	5.67E+02	9.15E+02	1.10E+03	1.18E+03	1.21E+03	1.21E+03	1.22E+03	1.22E+03
118-H-6	0.00E+00	0.00E+00	0.00E+00		0.00E+00					$\overline{}$	0.00E+00	0.00E+00	0.00E+00			0.00E+00
118-K-1	8.79E-06	8.76E-06	8.76E-06		8.79E-06	8.76E-06	-	8.76E-06	8.79E-06	8.76E-06	8.76E-06	3.39E-05	1.51E-03			1.45E-01
118-KE-1	7.98E-12	7.96E-12	1.13E-11		2.72E-11	2.72E-11	2.72E-11	2.72E-11	2.72E-11	2.72E-11	2.71E-11	2.67E-11	1.22E-11	0.00E+00		0.00E+00
118-KW-1	6.43E-12	6.46E-12	2.32E-11	Щ.	2.33E-11	2.32E-11	2.32E-11	2.32E-11	2.33E-11	2.32E-11	2.32E-11	2.28E-11	1.04E-11	0.00E+00		0.00E+00
118-KW-2	1.62E-13	1.61E-13	1.61E-13	1.61E-13	1.62E-13	1.61E-13	1.61E-13	1.61E-13	1.62E-13	1.61E-13	1.61E-13	1.61E-13	1.10E-09	2.41E-07		2.23E-05
200-E-100	4.35E-06	1.52E+00			E+00			\rightarrow	-		4.39E+00	4.38E+00	4.40E+00	4.39E+00	_	4.37E+00
200-E-102	1.57E-04	1.56E-04		$\overline{}$							1.56E-04		1.57E-04	1.56E-04	_	4.24E+02
200-E-103	0.00E+00	0.00E+00		\rightarrow	9				\rightarrow		0.00E+00		0.00E+00	0.00E+00	_	0.00E+00
200-E-107	0.00E+00	0.00E+00	_		00+		- 1	_			0.00E+00		0.00E+00	0.00E+00	0.00E+00	0.00E+00
200-E-25	1.19E-08	1.19E-08	1.19E-08	\rightarrow	1.19E-08	1.19E-08	_	1.19E-08	1.19E-08	1.19E-08	1.19E-08	1.19E-08	1.19E-08	1.19E-08	1.19E-08	1.19E-08
200-E-28	2.70E-10	2.69E-10			F.1						2.69E-10	2.69E-10	2.70E-10	2.69E-10	2.69E-10	2.69E-10
200-E-41	0.00E+00	0.00E+00	-		9	\rightarrow	_	-	_	-	0.00E+00	0.00E+00	0.00E+00	0.00E+00	0.00E+00	0.00E+00
200-E-54	4.57E-07	4.56E-07	4.56E-07		E-07				\rightarrow	4.56E-07	4.56E-07	4.56E-07	4.57E-07	4.56E-07	4.56E-07	4.56E-07
200-E-55	1.73E-06	1.73E-06	1.73E-06	1.73E-06	1.42E-01	4.33E+00	4.38E+00	4.38E+00	4.39E+00	4.38E+00	4.38E+00	4.38E+00	4.38E+00	4.37E+00	4.37E+00	4.37E+00
200-E-56	3.14E-07	3.13E-07	3.13E-07		3.14E-07	3.13E-07	3.13E-07	3.13E-07	3.14E-07	3.13E-07	3.13E-07	3.13E-07	3.14E-07	3.13E-07	3.13E-07	3.13E-07
200-E-57	4.44E-06	4.42E-06	4.42E-06	4.42E-06	4.44E-06	4.42E-06	4.42E-06	4.42E-06	4.44E-06	4.42E-06	4.42E-06	4.42E-06	4.44E-06	3.32E+00	4.92E+01	1.23E+01
200-E-60	4.09E-13	4.08E-13	4.08E-13	4.08E-13	4.09E-13	4.08E-13	4.08E-13	4.08E-13	4.09E-13	4.08E-13	4.08E-13	4.08E-13	4.09E-13	4.08E-13	4.08E-13	4.08E-13
200-E-61	0.00E+00	0.00E+00			:						0.00E+00	0.00E+00	0.00E+00	0.00E+00 0.00E+00		0.00E+00
200-E-62	0.00E+00	0.00E+00		_	0.00E+00	0.00E+00	0.00E+00	0.00E+00		0.00E+00	0.00E+00	0.00E+00	0.00E+00	0.00E+00 0.00E+00	0.00E+00	0.00E+00
200-E-63	0.00E+00	0.00E+00	0.00E+00 0.00E+00	0.00E+00	0.00E+00	E+00 0.00E+00 0.00E+00 0.00E+00	0.00E+00	0.00E+00	0.00E+00	0.00E+00 0.00E+00	0.00E+00	0.00E+00	0.00E+00	0.00E+00	0.00E+00 0.00E+00 0.00E+00 0.00E+00 0.00E+00	0.00E+00]

	ANNUAL D	ANNUAL DISCHARGE VOLUMES IN M	E VOLUME	SINM						-						
Site	1944	1945	1946	1947	1948	1949	1950	1951	1952	1953	1954	1955	1956	1957	1958	1959
200-E-64	0.00E+00	0.00E+00	0.00E+00	0.00E+00	0.00E+00	0.00E+00	0.00E+00	0.00E+00	0.00E+00	0.00E+00	0.00E+00	0.00E+00	0.00E+00	0.00E+00	0.00E+00	0.00E+00
200-E-65	4.16E-07	4.15E-07		4.15E-07	4.16E-07	4.15E-07	4.15E-07	4.15E-07	4.16E-07	4.15E-07	4.15E-07	4.15E-07	4.16E-07	4.15E-07	4.15E-07	4.15E-07
200-E-67	0.00E+00	0.00E+00		0.00E+00 0.00E+00	0.00E+00	0.00E+00	0.00E+00	0.00E+00	0.00E+00	0.00E+00	0.00E+00	0.00E+00	0.00E+00	0.00E+00	0.00E+00	0.00E+00
200-E-68	4.16E-07	4.15E-07	4.15E-07	4.15E-07	4.16E-07	4.15E-07	4.15E-07	4.15E-07	4.16E-07	4.15E-07	4.15E-07	4.15E-07	4.16E-07	4.15E-07	4.15E-07	4.15E-07
200-E-69	0.00E+00	0.00E+00	0.00E+00	0.00E+00	0.00E+00	0.00E+00	0.00E+00	0.00E+00	0.00E+00	0.00E+00	0.00E+00	0.00E+00	0.00E+00	0.00E+00	0.00E+00	0.00E+00
200-E-70	3.41E-05	3.40E-05	3.40E-05	3.40E-05	3.41E-05	3.40E-05	3.40E-05	3.40E-05	3.41E-05	3.40E-05	3.40E-05	3.40E-05	3.41E-05	3,40E-05	3.40E-05	3.40E-05
200-E-71	2.64E-05	2.63E-05	2.63E-05	2.63E-05	2.64E-05	2.63E-05	2.63E-05	2.63E-05	2.64E-05	2.63E-05	2.63E-05	2.63E-05	2.64E-05	2.63E-05	2.63E-05	2.63E-05
200-E-72	3,41E-05	3.40E-05	3.40E-05	3.40E-05	3.41E-05	3.40E-05	3.40E-05	3.40E-05	3.41E-05	3.40E-05	3.40E-05	3.40E-05	3.41E-05	3.40E-05	3.40E-05	3.40E-05
200-E-73	5.86E-07	5.84E-07	5.84E-07	5.84E-07	5.86E-07	5.84E-07	5.84E-07	5.84E-07	5.86E-07	5.84E-07	5.84E-07	5.84E-07	5.86E-07	5.84E-07	5.84E-07	5.84E-07
200-E-74	3.41E-05	3.40E-05	3.40E-05	3.40E-05	3.41E-05	3.40E-05	3.40E-05	3.40E-05	3.41E-05	3.40E-05	3.40E-05	3.40E-05	3.41E-05	3.40E-05	3.40E-05	3.40E-05
200-E-75	3.41E-05	3.40E-05	3.40E-05	3.40E-05	3.41E-05	3.40E-05	3.40E-05	3.40E-05	3.41E-05	3.40E-05	3.40E-05	3.40E-05	3.41E-05	3.40E-05	3.40E-05	3.40E-05
200-E-76	0.00E+00	0.00E+00	0.00E+00	0.00E+00	0.00E+00	0.00E+00	0.00E+00	0.00E+00	0.00E+00	0.00E+00	0.00E+00	0.00E+00	0.00E+00	0.00E+00	0.00E+00	0.00E+00
200-E-77	0.00E+00	0.00E+00	0.00E+00	0.00E+00	0.00E+00	0.00E+00	0.00E+00	0.00E+00	0.00E+00	0.00E+00	0.00E+00	0.00E+00	0.00E+00	0.00E+00	0.00E+00	0.00E+00
200-E-78	0.00E+00	0.00E+00	0.00E+00	0.00E+00 0.00E+00 0.00	0.00E+00	0.00E+00	0.00E+00	0.00E+00	0.00E+00	0.00E+00	0.00E+00	0.00E+00	0.00E+00	0.00E+00	0.00E+00	0.00E+00
200-E-79	0.00E+00	0.00E+00	0.00E+00	0.00E+00 0.00E+00 0.00	0.00E+00	0.00E+00	0.00E+00	0.00E+00	0.00E+00	0.00E+00	0.00E+00	0.00E+00	0.00E+00	0.00E+00	0.00E+00	0.00E+00
200-E-80	0.00E+00	0.00E+00	0.00E+00 0.00E+00 0.00	0.00E+00	0.00E+00	0.00E+00	0.00E+00	0.00E+00	0.00E+00	0.00E+00	0.00E+00	0.00E+00	0.00E+00	0.00E+00	0.00E+00	0.00E+00
200-E-81	0.00E+00			0.00E+00 0.00E+00	0.0	0.00E+00	0.00E+00	0.00E+00	0.00E+00	0.00E+00	0.00E+00	0.00E+00	0.00E+00	0.00E+00	0.00E+00	0.00E+00
200-E-82	0.00E+00	0.00E+00	0.00E+00	0.00E+00 0.00E+00	0.00E+00	0.00E+00	0.00E+00	0.00E+00	0.00E+00	0.00E+00	0.00E+00	0.00E+00	0.00E+00	0.00E+00	0.00E+00	0.00E+00
200-E-84	9.44E-07	9.42E-07	9.42E-07	9.42E-07	9.44E-07	9.42E-07	9.42E-07	9.42E-07	9.44E-07	9.42E-07	9.42E-07	9.42E-07	9.44E-07	9.42E-07	9.42E-07	9.42E-07
200-E-85	0.00E+00	0.00E+00	0.00E+00	0.00E+00	0.00E+00	0.00E+00	0.00E+00	0.00E+00	0.00E+00	0.00E+00	0.00E+00	0.00E+00	0.00E+00	0.00E+00	0.00E+00	0.00E+00
200-E-88	6.55E-04	6.53E-04	6.53E-04	6.53E-04	6.55E-04	6.53E-04	6.53E-04	6.53E-04	6.55E-04	6.53E-04	6.53E-04	6.53E-04	6.55E-04	6.53E-04	6.53E-04	6.53E-04
200-E-89	1.01E-03	1.01E-03	1.01E-03	1.01E-03	1.01E-03	1.01E-03	1.01E-03	1.01E-03	1.01E-03	1.01E-03	1.01E-03	1.01E-03	1.01E-03	1.01E-03	1.01E-03	1.01E-03
200-E-90	8.26E-04	8.23E-04	8.23E-04	8.23E-04	8.26E-04	8.23E-04	8.23E-04	8.23E-04	8.26E-04	8.23E-04	8.23E-04	8.23E-04	8.26E-04	8.23E-04	8.23E-04	8.23E-04
200-E-91	2.29E-05	2.29E-05	2.29E-05	2.29E-05	2.29E-05	2.29E-05	2.29E-05	2.29E-05	2.29E-05	2.29E-05	2.29E-05	2.29E-05	2.29E-05	2.29E-05	2.29E-05	2.29E-05
200-E-92	1.84E-03	1.84E-03	1.84E-03	1.84E-03	1.84E-03	1.84E-03	1.84E-03	1.84E-03	1.84E-03	1.84E-03	1.84E-03	1.84E-03	1.84E-03	1.84E-03	1.84E-03	1.84E-03
200-E-93	1.04E-03	1.04E-03	1.04E-03	1.04E-03	1.04E-03	1.04E-03	1.04E-03	1.04E-03	1.04E-03	1.04E-03	1.04E-03	1.04E-03	1.04E-03	1.04E-03	1.04E-03	1.04E-03
200-E-94	6.55E-04	6.53E-04	6.53E-04	6.53E-04	6.55E-04	6.53E-04	6.53E-04	6.53E-04	6.55E-04	6.53E-04	6.53E-04	6.53E-04	6.55E-04	6.53E-04	6.53E-04	6.53E-04
200-E-95	1.35E-05	2.65E+00	4.38E+00	4.37E+00	4.40E+00	4.38E+00	4.38E+00	4.37E+00	4.40E+00	4.39E+00	4.39E+00	_	4.40E+00	4.39E+00	4.39E+00	4.37E+00
200-E-97	1.10E-05	2.71E+00	4.39E+00			- 1	4.39E+00	4.37E+00	4.40E+00	4.39E+00	4.39E+00		4.40E+00	4.39E+00	4.39E+00	4.37E+00
200-E-98	1.33E-04	1.32E-04	1.32E-04		3.70E+00		3.69E+00	3.69E+00		3.69E+00	3.69E+00		3.70E+00	3.69E+00	3.69E+00	3.68E+00
200-E-99	8.07E-06	8.05E-06	6.74E-01		4.42E+00	4.42E+00	4.42E+00	4.41E+00	4.43E+00	4.42E+00	4.42E+00	_	4.43E+00	4.42E+00	4.42E+00	4.42E+00
200-W-22	2.24E-06	2.24E-06	2.24E-06	2.24E-06	2.24E-06	2.24E-06	2.24E-06	2.24E-06	2.24E-06	2.24E-06	2.24E-06	2.24E-06	2.24E-06	2.24E-06	2.24E-06	2.24E-06
200-W-42	2.03E-05	2.03E-05	2.03E-05	2.03E-05	2.03E-05	2.03E-05	2.03E-05	2.03E-05	2.03E-05	2.03E-05	2.03E-05	2.03E-05	2.03E-05	2.03E-05	2.03E-05	2.03E-05
200-W-52	1.13E-08	1.12E-08	1.12E-08		2.66E+03	1.19E+04	1.19E+04	1.19E+04	1.20E+04	1.19E+04	1.19E+04	1.19E+04	3.15E+03	1.35E+03	7.15E+02	4.87E+02
200-W-9	1.66E-11	1.65E-11	1.65E-11	1.65E-11	1.66E-11	1.65E-11	1.65E-11	1.65E-11	1.66E-11	1.65E-11	1.65E-11	1.65E-11	1.66E-11	1.65E-11	1.65E-11	1.65E-11
2101-M-POND	2.04E-02	2.03E-02	2.03E-02	2.03E-02	2.04E-02	2.03E-02	2.03E-02	2.03E-02	2.04E-02	7.59E+02	2.60E+04	2.59E+04	2.60E+04	2.60E+04	2.60E+04	2.59E+04
216-A-10	1.74E-05	1.74E-05	1.74E-05	1.74E-05	1.74E-05	1.74E-05	1.74E-05	1.74E-05	1.74E-05	1.74E-05	1.74E-05	1.74E-05	1.10E+05	6.03E+04	1.47E+04	7.61E+03
216-A-11	4.19E-07	4.17E-07	4.17E-07	4.17E-07	4.19E-07	4.17E-07	4.17E-07	4.17E-07	4.19E-07	4.17E-07	4.17E-07	4.17E-07	4.19E-07	4.09E+00	5.90E+00	5.89E+00
216-A-12	7.14E-09	7.12E-09	7.12E-09	7.12E-09	7.14E-09	7.12E-09	7.12E-09	7.12E-09	7.14E-09	7.12E-09	7.12E-09	7.12E-09	3.66E+00	5.57E+00	5.57E+00	5.56E+00
216-A-13	1.87E-06	1.86E-06	1.86E-06	1.86E-06	1.87E-06	1.86E-06	1.86E-06	1.86E-06	1.87E-06	1.86E-06	1.86E-06	1.86E-06	1.87E-06	1.86E-06	1.86E-06	1.86E-06
216-A-14	6.90E-07	6.88E-07	6.88E-07	6.88E-07	6.90E-07	6.88E-07	6.88E-07	6.88E-07	6.90E-07	6.88E-07	6.88E-07	6.88E-07	6.90E-07	6.88E-07	6.88E-07	6.88E-07

	ANNUAL D	ANNUAL DISCHARGE VOLUMES IN M	: VOLUME	SINM												
Site	1944	1945	1946	1947	1948	1949	1950	1951	1952	1953	1954	1955	1956	1957	1958	1959
216-A-15	2.51E-08	2.51E-08	2.51E-08	2.51E-08	2.51E-08	2.51E-08	2.51E-08	2.51E-08	2.51E-08	2.51E-08	2.51E-08	3.88E+02	5.58E+02	5.56E+02	5.56E+02	5.55E+02
216-A-16	5.19E-08	5.18E-08	5.18E-08	5.18E-08	5.19E-08	5.18E-08	5.18E-08	5.18E-08	5.19E-08	5.18E-08	5.18E-08	5.18E-08	5.19E-08	1.90E+00	8.75E+00	8.74E+00
216-A-17	2.43E-06	2.42E-06	2.42E-06	2.42E-06	2.43E-06	2.42E-06	2.42E-06	2.42E-06	2.43E-06	2.42E-06	2.42E-06	2.42E-06	2.43E-06	2.42E-06	2.42E-06	4.04E+00
216-A-2	9.87E-05	9.84E-05	9.84E-05	9.84E-05	9.87E-05	9.84E-05	9.84E-05	9.84E-05	9.87E-05	9.84E-05	9.84E-05	9.84E-05	9.87E-05	9.84E-05	9.84E-05	9.84E-05
216-A-20	1.47E-05	1.46E-05	1.46E-05	1.46E-05	1.47E-05	1.46E-05	1.46E-05	1.46E-05	1.47E-05	1.46E-05	1.46E-05	1.46E-05	3.62E+02	1.20E+02	6.36E+01	4.33E+01
216-A-21	2.57E-04	2.56E-04	2.56E-04	2.56E-04	2.57E-04	2.56E-04	2.56E-04	2.56E-04	2.57E-04	2.56E-04	2.56E-04	2.56E-04	2.57E-04	2.56E-04	2.56E-04	5.90E+03
216-A-22	2.07E-04	2.06E-04	2.06E-04	2.06E-04	2.07E-04	2.06E-04	2.06E-04	2.06E-04	2.07E-04	2.06E-04	2.06E-04	2.06E-04	2.07E-04	2.06E-04	2.06E-04	2.06E-04
216-A-23A	3.23E-05	3.22E-05	3.22E-05	3.22E-05	3.23E-05	3.22E-05	3.22E-05	3.22E-05	3.23E-05	3.22E-05	3.22E-05	3.22E-05	3.23E-05	3.22E-05	3.22E-05	3.22E-05
216-A-23B	3.55E-05	3.54E-05	3.54E-05	3.54E-05	3.55E-05	3.54E-05	3.54E-05	3.54E-05	3.55E-05	3.54E-05	3.54E-05	3.54E-05	3.55E-05	3.54E-05	3.54E-05	3.54E-05
216-A-24	6.98E-02	6.96E-02	6.96E-02	6.96E-02	6.98E-02	6.96E-02	6.96E-02	6.96E-02	6.98E-02	6.96E-02	6.96E-02	6.96E-02	6.98E-02	6.96E-02	1.90E+05	3.80E+05
216-A-25	2.33E-11	1.98E-11	1.98E-11	1.98E-11	1.98E-11	1.98E-11	1.98E-11	1.98E-11	1.98E-11	1.98E-11	1.98E-11	1.98E-11	1.98E-11	6.35E-09	3.60E+06	8.20E+06
216-A-26	2.14E-06	2.13E-06	2.13E-06	2.13E-06	2.14E-06	2.13E-06	2.13E-06	2.13E-06	2.14E-06	2.13E-06	2.13E-06	2.13E-06	2.14E-06	2.13E-06	2.13E-06	2.13E-06
216-A-26A	2.18E-06	2.17E-06	2.17E-06	2.17E-06	2.18E-06	2.17E-06	2.17E-06	2.17E-06	2.18E-06	2.17E-06	2.17E-06	2.17E-06	2.18E-06	2.17E-06	2.17E-06	2.17E-06
216-A-27	6.62E-04	6.60E-04	6.60E-04	6.60E-04	6.62E-04	6.60E-04	6.60E-04	6.60E-04	6.62E-04	6.60E-04	6.60E-04	6.60E-04	6.62E-04	6.60E-04	6.60E-04	6.60E-04
216-A-28	1.27E-03	1.26E-03	1.26E-03	1.26E-03	1.27E-03	1.26E-03	1.26E-03	1.26E-03	1.27E-03	1.26E-03	1.26E-03	1.26E-03	1.27E-03	1.26E-03	1.26E-03	1.26E-03
216-A-3	1.88E-06	1.87E-06	1.87E-06	1.87E-06	1.88E-06	1.87E-06	1.87E-06	1.87E-06	1.88E-06	1.87E-06	1.87E-06	1.87E-06	1.88E-06	1.87E-06	1.87E-06	1.94E+02
216-A-30	1.78E-01	1.77E-01	1.77E-01	1.77E-01	1.78E-01	1.77E-01	1.77E-01	1.77E-01	1.78E-01	1.77E-01	1.77E-01	1.77E-01	1.78E-01	1.77E-01	1.77E-01	1.77E-01
216-A-31	0.00E+00	0.00E+00	0.00E+00	0.00E+00	0.00E+00	0.00E+00	0.00E+00	0.00E+00	0.00E+00	0.00E+00	0.00E+00	0.00E+00	0.00E+00	0.00E+00	0.00E+00	0.00E+00
216-A-32	0.00E+00	0.00E+00	0.00E+00	0.00E+00	0.00E+00	0.00E+00	0.00E+00	0.00E+00	0.00E+00	0.00E+00	0.00E+00	0.00E+00	0.00E+00	0.00E+00	0.00E+00	0.00E+00
216-A-35	0.00E+00	0.00E+00	0.00E+00	0.00E+00	0.00E+00	0.00E+00	0.00E+00	0.00E+00	0.00E+00	0.00E+00	0.00E+00	0.00E+00	0.00E+00	0.00E+00	0.00E+00	0.00E+00
216-A-36A	1.28E-02	1.27E-02	1.27E-02	1.27E-02	1.28E-02	1.27E-02	1.27E-02	1.27E-02	1.28E-02	1.27E-02	1.27E-02	1.27E-02	1.28E-02	1.27E-02	1.27E-02	1.27E-02
216-A-36B	1.14E-02	1.13E-02	1.13E-02	1.13E-02	1.14E-02	1.13E-02	1.13E-02	1.13E-02	1.14E-02	1.13E-02	1.13E-02	1.13E-02	1.14E-02	1.13E-02	1.13E-02	1.13E-02
216-A-37-1	2.41E-05	2.41E-05	2.41E-05		2.41E-05	2.41E-05	2.41E-05	2.41E-05	2.41E-05	2.41E-05	2.41E-05	2.41E-05	2.41E-05	2.41E-05	2.41E-05	2.41E-05
216-A-37-2	4.32E-03				4.32E-03	4.31E-03	4.31E-03	4.31E-03	4.32E-03	4.31E-03	4.31E-03	4.31E-03	4.32E-03	4.31E-03	4.31E-03	4.31E-03
216-A-39	0.00E+00	_			0.00E+00	0.00E+00	0.00E+00	0.00E+00	0.00E+00	0.00E+00	0.00E+00	0.00E+00	0.00E+00	0.00E+00	0.00E+00	0.00E+00
216-A-4	4.77E-04	4.76E-04	4.76E-04	4.76E-04	4.77E-04	4.76E-04	4.76E-04	4.76E-04	4.77E-04	4.76E-04	4.76E-04	4.76E-04	1.24E+03	1.36E+03	2.75E+03	4.45E+02
216-A-40	0.00E+00				+00	0.00E+00		1		-				0.00E+00		0.00E+00
216-A-41	0.00E+00	-	0.00E+00	- 1	00+	0.00E+00	-+	0.00E+00	_	- 4	_			0.00E+00		0.00E+00
216-A-45	4.36E-03	4.35E-03	4.35E-03	\rightarrow	4.36E-03	4.35E-03	\rightarrow	4.35E-03	4.36E-03	4.35E-03	4.35E-03	4.35E-03		4.35E-03	4.35E-03	4.35E-03
216-A-5	9.88E-03	9.86E-03	9.86E-03	9.86E-03	9.88E-03	9.86E-03	9.86E-03	9.86E-03	9.88E-03	9.86E-03	9.86E-03	9.86E-03	1	1.39E+05	2.49E+05	3.30E+05
216-A-6	7.10E-03	7.09E-03	7.09E-03	7.09E-03	7.10E-03	7.09E-03	7.09E-03	7.09E-03	7.10E-03	7.09E-03	7.09E-03	7.09E-03	1.30E+05	4.18E+05	7.68E+05	6.34E+05
216-A-7	2.42E-05	2.41E-05	2.41E-05	2.41E-05	2.42E-05	2.41E-05	2.41E-05	2.41E-05	2.42E-05	2.41E-05	2.41E-05	- 1	2.42E-05	2.41E-05	9.74E+00	9.72E+00
216-A-8	6.79E-05	6.77E-05	6.77E-05	6.77E-05	6.79E-05	6.77E-05	6.77E-05	6.77E-05	6.79E-05	6.77E-05	6.77E-05	- 1	4.33E+05	2.44E+05	1.29E+05	4.70E+04
216-A-9	5.64E-03	5.63E-03	5.63E-03	5.63E-03	5.64E-03	5.63E-03	5.63E-03	5.63E-03	5.64E-03	5.63E-03	5.63E-03		4.91E+05	2.72E+05	8.74E+04	3.17E+04
216-B-10A	8.67E-03	8.65E-03	8.65E-03	8.65E-03	8.67E-03	8.65E-03	8.65E-03	2.72E+03	2.76E+03	1.04E+03	5.63E+02	3.42E+02	2.67E+02	2.00E+02	1.74E+02	1.19E+02
216-B-10B	2.05E-05	2.05E-05	2.05E-05	2.05E-05	2.05E-05	2.05E-05	2.05E-05	2.05E-05	2.05E-05	2.05E-05	2.05E-05	2.05E-05	2.05E-05	2.05E-05	2.05E-05	2.05E-05
216-B-11A%B	1.51E-03	1.51E-03	1.51E-03	1.51E-03	1.51E-03	1.51E-03	1.51E-03	1.51E-03		8.27E+03	7.34E+03	1.33E+03	2.20E+02	1.13E+02	7.37E+01	4.62E+01
216-B-12	4.51E-04	4.50E-04	4.50E-04	4.50E-04	4.51E-04	4.50E-04	4.50E-04	4.50E-04	_	8.88E+04	1.03E+05	7.96E+04	7.89E+04	1.15E+04	2.35E+03	1.20E+03
216-B-13	1.32E-05	1.32E-05	1.32E-05	1.32E-05	1.32E-05	1.32E-05	1.32E-05	1.32E-05	9.19E-03	6.17E-01	6.89E-01	6.89E-01	6.91E-01	6.89E-01	6.89E-01	6.89E-01
216-B-14	5.34E-04	5.33E-04	5.33E-04	5.33E-04	5.34E-04	5.33E-04	5.33E-04	5.33E-04	5.34E-04	5.33E-04	5.33E-04	5.33E-04	5.34E-04	5.33E-04	5.33E-04	5.33E-04
216-B-15	8.07E-04	8.05E-04	8.05E-04	8.05E-04	8.07E-04	8.05E-04	8.05E-04	8.05E-04	8.07E-04	8.05E-04	8.05E-04	8.05E-04	8.07E-04	8.05E-04	8.05E-04	8.05E-04

	ANNUAL D	ANNUAL DISCHARGE VOLUMES IN M	: VOLUME	SINM												
Site	1944	1945	1946	1947	1948	1949	1950	1951	1952	1953	1954	1955	1956	1957	1958	1959
216-B-16	4.95E-02	4.93E-02	4.93E-02	4.93E-02	4.95E-02	4.93E-02	4.93E-02	4.93E-02	4.95E-02	4.93E-02	4.93E-02	4.93E-02	4.95E-02	4.93E-02	4.93E-02	4.93E-02
216-B-17	1.93E-03	1.92E-03	1.92E-03	1.92E-03	1.93E-03	1.92E-03	1.92E-03	1.92E-03	1.93E-03	1.92E-03	1.92E-03	1.92E-03	1.93E-03	1.92E-03	1.92E-03	1.92E-03
216-B-18	3.59E-02	3.58E-02	3.58E-02	3.58E-02	3.59E-02	3.58E-02	3.58E-02	3.58E-02	3.59E-02	3.58E-02	3.58E-02	3.58E-02	3.59E-02	3.58E-02	3.58E-02	3.58E-02
216-B-19	3.56E-02	3.55E-02	3.55E-02	3.55E-02	3.56E-02	3.55E-02	3.55E-02	3.55E-02	3.56E-02	3.55E-02	3.55E-02	3.55E-02	3.56E-02	3.55E-02	3.55E-02	3.55E-02
216-B-20	7.54E-03	7.52E-03	7.52E-03	7.52E-03	7.54E-03	7.52E-03	7.52E-03	7.52E-03	7.54E-03	7.52E-03	7.52E-03	7.52E-03	7.54E-03	7.52E-03	7.52E-03	7.52E-03
216-B-21	7.66E-03	7.64E-03	7.64E-03	7.64E-03	7.66E-03	7.64E-03	7.64E-03	7.64E-03	7.66E-03	7.64E-03	7.64E-03	7.64E-03	7.66E-03	7.64E-03	7.64E-03	7.64E-03
216-B-22	9.63E-03	9.61E-03	9.61E-03	9.61E-03	9.63E-03	9.61E-03	9.61E-03	9.61E-03	9.63E-03	9.61E-03	9.61E-03	9.61E-03	9.63E-03	9.61E-03	9.61E-03	9.61E-03
216-B-23	6.86E-04	6.84E-04	6.84E-04	6.84E-04	6.86E-04	6.84E-04	6.84E-04	6.84E-04	6.86E-04	6.84E-04	6.84E-04	6.84E-04	6.86E-04	6.84E-04	6.84E-04	6.84E-04
216-B-24	3.05E-04	3.04E-04	3.04E-04	3.04E-04	3.05E-04	3.04E-04	3.04E-04	3.04E-04	3.05E-04	3.04E-04	3.04E-04	3.04E-04	3.05E-04	3.04E-04	3.04E-04	3.04E-04
216-B-25	2.38E-03	2.37E-03	2.37E-03	2.37E-03	2.38E-03	2.37E-03	2.37E-03	2.37E-03	2.38E-03	2.37E-03	2.37E-03	2.37E-03	2.38E-03	2.37E-03	2.37E-03	2.37E-03
216-B-26	5.65E-04	5.63E-04	5.63E-04	5.63E-04	5.65E-04	5.63E-04	5.63E-04	5.63E-04	5.65E-04	5.63E-04	5.63E-04	5.63E-04	5.65E-04	5.63E-04	5.63E-04	5.63E-04
216-B-27	8.58E-05	8.56E-05	8.56E-05	8.56E-05	8.58E-05	8.56E-05	8.56E-05	8.56E-05	8.58E-05	8.56E-05	8.56E-05	8.56E-05	8.58E-05	8.56E-05	8.56E-05	8.56E-05
216-B-28	8.38E-05	8.36E-05	8.36E-05	_	8.38E-05	8.36E-05	8.36E-05	8.36E-05	8.38E-05	8.36E-05	8.36E-05	8.36E-05	8.38E-05	8.36E-05	8.36E-05	8.36E-05
216-B-29	1.17E-03	1.17E-03	1.17E-03	1.17E-03	1.17E-03	1.17E-03	1.17E-03	1.17E-03	1.17E-03	1.17E-03	1.17E-03	1.17E-03	1.17E-03	1.17E-03	1.17E-03	1.17E-03
216-B-3	3.39E-07	3.38E-07	3.38E-07	3.38E-07	3.35E+04	1.09E+06	1.73E+06	3.26E+06	2.72E+06	1.48E+06	1.07E+06	8.26E+05	5.71E+06	1.09E+07	7.19E+06	4.68E+06
216-B-30	2.27E-03	2.26E-03	2.26E-03	2.26E-03	2.27E-03	2.26E-03	2.26E-03	2.26E-03	2.27E-03	2.26E-03	2.26E-03	2.26E-03	2.27E-03	2.26E-03	2.26E-03	2.26E-03
216-B-31	1.43E-03	1.42E-03	1.42E-03	1.42E-03	1.43E-03	1.42E-03	1.42E-03	1.42E-03	1.43E-03	1.42E-03	1.42E-03	1,42E-03	1.43E-03	1.42E-03	1.42E-03	1.42E-03
216-B-32	3.38E-05	3.37E-05	3.37E-05	3.37E-05	3.38E-05	3.37E-05	3.37E-05	3.37E-05	3.38E-05	3.37E-05	3.37E-05	3.37E-05	3.38E-05	3.37E-05	3.37E-05	3.37E-05
216-B-33	4.55E-04	4.54E-04	4.54E-04	4.54E-04	4.55E-04	4.54E-04	4.54E-04	4.54E-04	4.55E-04	4.54E-04	4.54E-04	4.54E-04	4.55E-04	4.54E-04	4.54E-04	4.54E-04
216-B-34	1.51E-03	1.50E-03	1.50E-03	1.50E-03	1.51E-03	1.50E-03	1.50E-03	1.50E-03	1.51E-03	1.50E-03	1.50E-03	1.50E-03	1.51E-03	1.50E-03	1.50E-03	1.50E-03
216-B-35	3.97E-03	3.96E-03	3.96E-03	3.96E-03	3.97E-03	3.96E-03	3.96E-03	3.96E-03	3.97E-03	3.96E-03	3.96E-03	3.34E+00	2.13E+02	1.21E+02	7.90E+01	5.88E+01
216-B-36	1.19E-08	1.19E-08	1.19E-08	1.19E-08	1.19E-08	1.19E-08	1.19E-08	1.19E-08	1.19E-08	1.19E-08	1.19E-08	7.96E+02	2.54E+02	1.31E+02	9.05E+01	5.86E+01
216-B-37	1.09E-03	1.08E-03	1.08E-03	1.08E-03	1.09E-03	1.08E-03	1.08E-03	1.08E-03	1.09E-03	1.08E-03	1.69E+03	1.34E+03	3.06E+02	1.65E+02	1.05E+02	6.91E+01
216-B-38	2.27E-03	2.26E-03	2.26E-03	2.26E-03	2.27E-03	2.26E-03	2.26E-03	2.26E-03	2.27E-03	2.26E-03	2.26E-03	3.25E+02	2.40E+02	1.27E+02	_	6.19E+01
216-B-39	2.80E-04	2.79E-04	2.79E-04	2.79E-04	2.80E-04	2.79E-04	2.79E-04	2.79E-04	2.80E-04	2.79E-04	2.79E-04	4.30E+02	2.38E+02	1.27E+02	8.56E+01	6.21E+01
216-B-4	2.35E-05	2.34E-05	2.34E-05	2.34E-05	2.35E-05	2.34E-05	2.34E-05	2.34E-05	2.35E-05	2.34E-05	2.34E-05	2.34E-05	2.35E-05	2.34E-05	2.34E-05	2.34E-05
216-B-40	2.96E-06	2.95E-06	2.95E-06	2.95E-06	2.96E-06	2.95E-06	2.95E-06	2.95E-06	2.96E-06	2.95E-06	2.95E-06	5.25E+02	2.46E+02	1.27E+02	8.10E+01	5.93E+01
216-B-41	9.09E-07	9.07E-07	9.07E-07	9.07E-07	9.09E-07	9.07E-07	9.07E-07	9.07E-07	9.09E-07	9.07E-07	9.07E-07	-	2.37E+02	1.23E+02	8.25E+01	6.36E+01
216-B-42	3.74E-06	3.73E-06	3.73E-06	3.73E-06	3.74E-06	3.73E-06	3.73E-06	3.73E-06	3.74E-06	3.73E-06	3.73E-06	3.95E+02	2.40E+02	1.27E+02	7.92E+01	6.09E+01
216-B-43	3.96E-03	3.95E-03	3.95E-03	3.95E-03	3.96E-03	3.95E-03	3.95E-03	3.95E-03	3.96E-03	3.95E-03	3.95E-03	3.95E-03	2.59E+02	2.69E+02	1.76E+02	1.27E+02
216-B-44	2.78E-03	2.77E-03	2.77E-03	2.77E-03	2.78E-03	2.77E-03	2.77E-03	2.77E-03	2.78E-03	2.77E-03	2.77E-03	1.33E+03	1.55E+03	5.87E+02	3.39E+02	2.00E+02
216-B-45	3.96E-09	3.95E-09	3.95E-09	3.95E-09	3.96E-09	3.95E-09	3.95E-09	3.95E-09	3.96E-09	3.95E-09	3.95E-09	3.95E-09	2.31E+03	6.03E+02	3.03E+02	1.83E+02
216-B-46	1.25E-06	1.24E-06	1.24E-06	1.24E-06	1.25E-06	1.24E-06	1.24E-06	1.24E-06	1.25E-06	1.24E-06	1.24E-06	1.28E+03	2.69E+03	6.24E+02	3.30E+02	2.27E+02
216-B-47	6.03E-07	6.01E-07	6.01E-07	6.01E-07	6.03E-07	6.01E-07	6.01E-07	6.01E-07	6.03E-07	6.01E-07	6.01E-07	6.01E-07	1.19E+03	5.43E+02	2.82E+02	1.94E+02
216-B-48	3.75E-08	3.74E-08	3.74E-08	3.74E-08	3.75E-08	3.74E-08	3.74E-08	3.74E-08	3.75E-08	3.74E-08	3.74E-08	3.74E-08	1.57E+03	5.51E+02	2.92E+02	1.84E+02
216-B-49	8.29E-07	8.26E-07	8.26E-07	8.26E-07	8.29E-07	8.26E-07	8.26E-07	8.26E-07	8.29E-07	8.26E-07	8.26E-07	1.27E+03	2.70E+03	6.49E+02	3.25E+02	1.93E+02
216-B-5	7.80E-06	9.13E+03	1.37E+04		7.86E+01	2.80E+00	1.29E+00	8.13E-01	4.84E-01	4.07E-01	2.42E-01	2.42E-01	1.84E-01	1.10E-01	1.10E-01	1.10E-01
216-B-50	3.12E-08	3.11E-08	3.11E-08	3.11E-08	3.12E-08	3.11E-08	3.11E-08	3.11E-08	3.12E-08	3.11E-08	3.11E-08	3.11E-08	3.12E-08	3.11E-08	3.11E-08	3.11E-08
216-B-51	1.57E-08	1.57E-08	1.57E-08	1.57E-08	1.57E-08	1.57E-08	1.57E-08	1.57E-08	1.57E-08	1.57E-08	1.57E-08	1.57E-08	1.57E-08	1.57E-08	1.57E-08	1.57E-08
216-B-52	9.12E-05	9.10E-05	9.10E-05	9.10E-05	9.12E-05	9.10E-05	9.10E-05	9.10E-05	9.12E-05	9.10E-05	9.10E-05		9.12E-05	9.10E-05	9.10E-05	9.10E-05
216-B-53A	3.75E-05	3.74E-05	3.74E-05	3.74E-05	3.75E-05	3.74E-05	3.74E-05	3.74E-05	3.75E-05	3.74E-05	3.74E-05	3.74E-05	3.75E-05	3.74E-05	3.74E-05	3.74E-05

	ANNUAL D	ANNUAL DISCHARGE VOLUMES IN M	VOLUME	SINM												
Site	1944	1945	1946	1947	1948	1949	1950	1921	1952	1953	1954	1955	1956	1957	1958	1959
216-B-53B	3.31E-04	3.30E-04	3.30E-04	3.30E-04	3.31E-04	3.30E-04	3.30E-04	3.30E-04	3.31E-04	3.30E-04	3.30E-04	3.30E-04	3.31E-04	3.30E-04	3.30E-04	3.30E-04
216-B-54	4.62E-04	4.61E-04	4.61E-04	4.61E-04	4.62E-04	4.61E-04	4.61E-04	4.61E-04	4.62E-04	4.61E-04	4.61E-04	4.61E-04	4.62E-04	4.61E-04	4.61E-04	4.61E-04
216-B-55	1.61E-07	1.60E-07	1.60E-07	1.60E-07	1.61E-07	1.60E-07	1.60E-07	1.60E-07	1.61E-07	1.60E-07	1.60E-07	1.60E-07	1.61E-07	1.60E-07	1.60E-07	1.60E-07
216-B-57	1.16E-05	1.15E-05	1.15E-05	1.15E-05	1.16E-05	1.15E-05	1.15E-05	1.15E-05	1.16E-05	1.15E-05	1.15E-05	1.15E-05	1.16E-05	1.15E-05	1.15E-05	1.15E-05
216-B-58	1.89E-04	1.89E-04	1.89E-04	1.89E-04	1.89E-04	1.89E-04	1.89E-04	1.89E-04	1.89E-04	1.89E-04	1.89E-04	1.89E-04	1.89E-04	1.89E-04	1.89E-04	1.89E-04
216-B-59	9.48E-07	9.45E-07	9.45E-07	9.45E-07	9.48E-07	9.45E-07	9.45E-07	9.45E-07	9.48E-07	9.45E-07	9.45E-07	9.45E-07	9.48E-07	9.45E-07	9.45E-07	9.45E-07
216-B-6	4.20E-03	1.89E+02	1.21E+03	1.29E+03	1.29E+03	1.29E+03	3.21E+02	1.18E+02	5.21E+01	4.50E+01	2.07E+01	2.07E+01	1.81E+01	1.00E+01	1.00E+01	1.00E+01
216-B-60	1.12E-07	1.11E-07	1,11E-07	1.11E-07	1.12E-07	1.11E-07	1.11E-07	1.11E-07	1.12E-07	1.11E-07	1.11E-07	1.11E-07	1.12E-07	1.11E-07	1.11E-07	1.11E-07
216-B-62	2.57E-06	2.56E-06	2.56E-06	2.56E-06	2.57E-06	2.56E-06	2.56E-06	2.56E-06	2.57E-06	2.56E-06	2.56E-06	2.56E-06	2.57E-06	2.56E-06	2.56E-06	2.56E-06
216-B-63	1.89E-03	1.89E-03	1.89E-03	$\overline{}$	1.89E-03	1.89E-03	1.89E-03	1.89E-03	1.89E-03	1.89E-03	1.89E-03	1.89E-03	1.89E-03	1.89E-03	1.89E-03	1.89E-03
216-B-7A%B	9.28E-05	9.25E-05	5.85E+02	4.22E+03	8.99E+03	4.86E+03	6.09E+03	6.77E+03	1.99E+03	7.27E+03	1.63E+03	4.26E+02	1.66E+02	8.74E+01	5.49E+01	3.84E+01
216-B-8	2.45E-06	2.45E-06	2.45E-06	2.45E-06	4.87E+03	6.75E+03	8.72E+03	7.04E+03	4.55E+03	2.18E+03	5.96E+02	1.39E+02	6.78E+01	4.42E+01	3.26E+01	2.34E+01
216-B-9	2.47E-03	2.47E-03	2.47E-03	2.47E-03	2.47E-03	2.31E+03	1.20E+04	8.71E+03	3.87E+03	1.99E+03	1.02E+03	7.94E+02	5.09E+02	5.07E+02	2.83E+02	2.63E+02
216-BY-201	1.26E-09	1.26E-09	1.26E-09	1.26E-09	1.26E-09	1.26E-09	1.26E-09	1.26E-09	1.26E-09	1.26E-09	1.26E-09	2.84E+01	7.17E+00	1.61E+00	7.68E-01	5.22E-01
216-C-1	1.10E-04	1.10E-04	1.10E-04	1.10E-04	1.10E-04	1.10E-04	1.10E-04	1.10E-04	-	6.95E+03	4.55E+03	-	4.06E+03	1.17E+03	2.95E+02	1.45E+02
216-C-10	2.31E-08	2.30E-08	2.30E-08	2.30E-08	2.31E-08	2.30E-08	2.30E-08	2.30E-08	2.31E-08	2.30E-08	2.30E-08	2.30E-08	2.31E-08	2.30E-08	2.30E-08	2.30E-08
216-C-2	8.49E-05	8.46E-05	8.46E-05	8.46E-05	8.49E-05	8.46E-05	8.46E-05	8.46E-05	8.49E-05	8.46E-05	8.46E-05	8.46E-05	8.49E-05	8.46E-05	8.46E-05	8.46E-05
216-C-3	7.15E-05	7.13E-05	7.13E-05	7.13E-05	7.15E-05	7.13E-05	7.13E-05	7.13E-05	7.15E-05	2.80E+03	1.19E+03	3.77E+02	1.38E+02	6.89E+01	5.08E+01	3.26E+01
216-C-4	1.61E-04	1.60E-04	1.60E-04	1.60E-04	1.61E-04	1.60E-04	1.60E-04	1.60E-04	1.61E-04	1.60E-04	1.60E-04	1.60E-04	1.61E-04	1.60E-04	1.60E-04	1.60E-04
216-C-6	6.59E-07	6.57E-07	6.57E-07	6.57E-07	6.59E-07	6.57E-07	6.57E-07	6.57E-07	6.59E-07	6.57E-07	6.57E-07	6.57E-07	6.59E-07	6.57E-07	6.57E-07	6.57E-07
216-C-8	1.87E-04	1.87E-04	1.87E-04	1.87E-04	1.87E-04	1.87E-04	1.87E-04	1.87E-04	1.87E-04	1.87E-04	1.87E-04	1.87E-04	1.87E-04	1.87E-04	1.87E-04	1.87E-04
216-C-9	2.90E-01	2.90E-01	2.90E-01	2.90E-01	2.90E-01	2.90E-01	2.90E-01	2.90E-01	2.90E-01	2.90E-01	1.73E+04	9.43E+04	9.47E+04	9.44E+04	5.14E+04	2.79E+04
216-N-2	1.37E-09	1.36E-09	1.36E-09	5.78E+03	1.16E+03	2.57E+02	1.16E+02	7.71E+01	6.23E+01	4.02E+01	3.52E+01	\rightarrow	2.11E+01	2.06E+01	2.06E+01	2.06E+01
216-N-3	1.52E-05	1.51E-05	1.51E-05	1.51E-05	1.52E-05	1.51E-05	1.51E-05	1.51E-05	5.51E+03	1.18E+03	1.98E+02		6.74E+01	5.28E+01	3.52E+01	3.16E+01
216-N-4	1.72E-11	5.84E+04	1.32E+05	1.04E+05	1.22E+05	1.17E+05		1.65E+05	7.25E+04	1.67E+04	6.58E+03	2.89E+03	2.55E+03	1.20E+03	1.20E+03	9.89E+02
216-N-5	1.51E-05	1.51E-05	1.51E-05	1.51E-05	1.51E-05	1.51E-05	1.51E-05	1.51E-05	5.51E+03	1.18E+03	1.98E+02	1.03E+02	6.74E+01	5.28E+01	3.52E+01	3.16E+01
216-N-6	1.46E-11	6.33E+04	1.33E+05	1.04E+05	1.22E+05	1.17E+05	1.37E+05		7.12E+04	1.51E+04	5.77E+03	2.50E+03	2.20E+03	1.03E+03	1.03E+03	8.49E+02
216-N-7	1.52E-05	1.52E-05	1.52E-05	1.52E-05	1.52E-05	1.52E-05	1.52E-05		5.51E+03	1.18E+03	1.98E+02	1.03E+02	6.74E+01	5.28E+01	3.52E+01	3.16E+01
216-S-1%2	1.68E-05	1.67E-05	1.67E-05	1.67E-05	1.68E-05	1.67E-05	1.67E-05	1.67E-05	1.68E-05	1.67E-05	5.07E+03	4.94E+04	3.32E+04	1.34E+04	7.72E+03	5.47E+03
216-S-10P	6.76E-07	6.75E-07	6.75E-07	6.75E-07	6.76E-07	6.75E-07	6.75E-07	6.75E-07	6.76E-07	6.75E-07	6.75E-07	6.75E-07	6.30E+04	1.97E+05	1.95E+05	1.92E+05
216-S-12	7.64E-07	7.61E-07	7.61E-07	7.61E-07	7.64E-07	7.61E-07	7.61E-07	7.61E-07	7.64E-07	7.61E-07	7.61E-07	7.61E-07	7.64E-07	7.61E-07	7.61E-07	7.61E-07
216-S-13	5.38E-06	5.37E-06	5.37E-06	5.37E-06	5.38E-06	5.37E-06	5.37E-06	5.37E-06	5.38E-06	9.37E+01	7.08E+02	6.23E+02	4.09E+02	2.82E+02	1.69E+02	1.19E+02
216-S-15	3.37E-07	3.36E-07	3.36E-07	3,36E-07	3.37E-07	3.36E-07	3.36E-07	3.36E-07	3.37E-07	3.36E-07	3.36E-07	3.36E-07	3.37E-07	3.36E-07	3.36E-07	3.36E-07
216-S-16P	1.66E-01	1.65E-01	1.65E-01	1.65E-01	1.66E-01	1.65E-01	1.65E-01	1.65E-01	1.66E-01	1.65E-01	1.65E-01	1.65E-01	1.66E-01	1.65E-01	1.65E-01	1.65E-01
216-S-17	2.34E-01	2.33E-01	2.33E-01	2.33E-01	2.34E-01	2.33E-01	2.33E-01	2.33E-01	2.34E-01	2.33E-01	1.07E+06	9.63E+05	6.03E+05	4.07E+05	3.12E+05	2.61E+05
216-S-19	1.73E-07	1.72E-07	1.72E-07	1.72E-07	1.73E-07	1.72E-07	1.72E-07	1.72E-07	1.73E-07	1.72E-07	1.72E-07	1.72E-07	1.73E-07	1.72E-07	1.72E-07	1.72E-07
216-S-20	2.40E-03	2.39E-03	2.39E-03	2.39E-03	2.40E-03	2.39E-03	2.39E-03	2.39E-03	2.40E-03	2.39E-03	2.39E-03	2.39E-03	2.40E-03	5.22E+03	8.40E+03	6.83E+03
216-S-21	2.23E-05	2.23E-05	2.23E-05	2.23E-05	2.23E-05	2.23E-05	2.23E-05	2.23E-05	2,23E-05	2.23E-05	2.23E-05	2.23E-05	2.23E-05	2.23E-05	2.23E-05	4.46E+03
216-S-22	1.79E-06		1.78E-06	1.78E-06	1.79E-06	1.78E-06	1.78E-06	1.78E-06	1.79E-06	1.78E-06	1.78E-06	1.78E-06	1.79E-06	1.78E-06	1.78E-06	1.78E-06
216-S-23	7.61E-04		7.58E-04	7.58E-04	7.61E-04	7.58E-04	7.58E-04	7.58E-04	7.61E-04	7.58E-04	7.58E-04	7.58E-04	7.61E-04	7.58E-04	7.58E-04	7.58E-04
216-S-25	6.27E-05	6.25E-05	6.25E-05	6.25E-05	6.27E-05	6.25E-05	6.25E-05	6.25E-05	6.27E-05	6.25E-05	6.25E-05	6.25E-05	6.27E-05	6.25E-05	6.25E-05	6.25E-05

	ANNUAL DISCHARGE VOLUMES IN M	ISCHARGE	VOLUME	SINM												
Site	1944	1945	1946	1947	1948	1949	1950	1921	1952	1953	1954	1955	1956	1957	1958	1959
216-S-26	4.08E-08	4.07E-08	4.07E-08	4.07E-08	4.08E-08	4.07E-08	4.07E-08	4.07E-08	4.08E-08	4.07E-08	4.07E-08	4.07E-08	4.08E-08	4.07E-08	4.07E-08	4.07E-08
216-S-3	6.34E-06	6.33E-06	6.33E-06	6.33E-06	6.34E-06	6.33E-06	6.33E-06	6.33E-06	6.34E-06	6.33E-06	6.33E-06	9.47E+01	7.49E+02	4.78E+02	3.42E+02	2.53E+02
216-S-4	1.50E-10	1.49E-10	1.49E-10	1.49E-10	1.50E-10	1.49E-10	1.49E-10	1.49E-10	1.50E-10	1.49E-10	1.49E-10	8.73E+01	2.64E+02	1.56E+02	8.20E+01	5 47E+01
216-S-5	9.62E-02	9.60E-02	9.60E-02	9.60E-02	9.62E-02	9.60E-02	9.60E-02	9.60E-02	9.62E-02	9.60E-02	9.60E-02	9.60E-02	2.00E+04	7.17E+05	5.21E+05	3.45E+05
216-S-6	3.16E-04	3.15E-04	3.15E-04	3.15E-04	3.16E-04	3.15E-04	3.15E-04	3.15E-04	3.16E-04	3.15E-04	3.15E-04	3.15E-04	1.37E+05	5.98E+05	2.97E+05	2.29E+05
216-S-7	3.01E-05	3.00E-05	3.00E-05	3.00E-05	3.01E-05	3.00E-05	3.00E-05	3.00E-05	3.01E-05	3.00E-05	3.00E-05	3.00E-05	3.01E-05	3.00E-05	3.70E+04	4.39E+04
216-S-9	2.96E-05	2.96E-05	2.96E-05	2.96E-05	2.96E-05	2.96E-05	2.96E-05	2.96E-05	2.96E-05	2.96E-05	2.96E-05	2.96E-05	2.96E-05	2.96E-05	2.96E-05	2.96E-05
216-SX-2	1.67E-07	1.66E-07	1.66E-07	1.66E-07	1.67E-07	1.66E-07	1.66E-07	1.66E-07	1.67E-07	5.24E-07	5.03E+03	5.91E+03	5.93E+03	5.92E+03	5.92E+03	5.91E+03
216-T-1	3.99E-12	3.98E-12	7.61E-09	2.82E-06	6.45E-05	7.37E-04	5.91E-03	3.72E-02	2.07E-01	1.03E+00	4.87E+00	2.13E+01	7.79E+01	1.89E+02	2.97E+02	3.52E+02
216-T-12	2.27E-08	2.26E-08	2.26E-08	2.26E-08	2.27E-08	2.26E-08	2.26E-08	2.26E-08	2.27E-08	2.26E-08	1.12E+03		4.39E+02	2.40E+02	1.70E+02	1.09E+02
216-T-14	6.09E-05	6.07E-05	6.07E-05	6.07E-05	6.09E-05	6.07E-05	6.07E-05	6.07E-05	6.09E-05	6.07E-05	6.07E-05	6.07E-05	6.09E-05	7.02E-01	1.27E+01	4.00E+01
216-T-15	8.46E-05	8.43E-05	8.43E-05	8.43E-05	8.46E-05	8.43E-05	8.43E-05	8.43E-05	8.46E-05	8.43E-05	8.43E-05	8.43E-05	8.03E-04	2.97E+00	1.56E+01	5.28E+01
216-T-16	2.74E-05	2.74E-05	2.74E-05	2.74E-05	2.74E-05	2.74E-05	2.74E-05	2.74E-05	2.74E-05	2.74E-05	2.74E-05	2.74E-05		2.09E+00	1.00E+01	4.89E+01
216-T-17	6.28E-09	6.26E-09	6.26E-09	6.26E-09		6.26E-09	6.26E-09	6.26E-09	6.28E-09	6.26E-09	6.26E-09	6.26E-09	6.28E-09	1.38E-06	1.66E-02	1.10E+00
216-T-18	1.33E-10	1.32E-10	1.32E-10	1.32E-10	1.33E-10	1.32E-10	1.32E-10	1.32E-10	1.33E-10	1.32E-10	3.65E+02		6.77E+01	4.56E+01	3.61E+01	2.47E+01
216-T-19	3.25E-06	3.25E-06	3.25E-06	3.25E-06	3.25E-06	3.25E-06	_	3.25E-06	3.25E-06	3.25E-06	\vdash	4.08E+03	8.09E+03	7.07E+03	4.96E+03	3.47E+03
216-T-2	2.35E-04	1.98E+02	1.11E+03	1.11E+03	1.11E+03	1.11E+03	6.06E+02	2.33E+02	1.14E+02	6.67E+01	4.15E+01	3.45E+01	2.67E+01	1.85E+01	1.85E+01	1.80E+01
216-T-20	2.47E-10	2.46E-10	2.46E-10	2.46E-10	2.47E-10	2.46E-10	2.46E-10	2.46E-10	2.47E-10	2.46E-10	2.46E-10	2.46E-10	1.93E-08	5.67E-08	1.42E-04	2.25E-04
216-T-21	7.06E-06	7.04E-06	7.04E-06	7.04E-06	7.06E-06	7.04E-06	7.04E-06	7.04E-06	7.06E-06	7.04E-06	7.04E-06	7.04E-06	7.06E-06	7.04E-06	7.04E-06	4.26E-04
216-T-22	3.06E-07	3.05E-07	3.05E-07	3.05E-07	3.06E-07	3.05E-07	3.05E-07	3.05E-07	3.06E-07	3.05E-07	3.05E-07	2.74E+01	2.57E+02	1.72E+02	1.16E+02	9.49E+01
216-T-23	5.02E-08	5.00E-08	5.00E-08	5.00E-08	5.02E-08	5.00E-08	5.00E-08	5.00E-08	5.02E-08	5.00E-08	5.00E-08	1.08E+01	2.35E+02	1.72E+02	1.13E+02	8.83E+01
216-T-24	2.34E-05	2.33E-05	2.33E-05	2.33E-05	2.34E-05	2.33E-05	2.33E-05	2.33E-05	2.34E-05	2.33E-05	2.33E-05	2.14E+01	2.68E+02	1.70E+02	1.17E+02	9.20E+01
216-T-25	1.36E-08	1.36E-08	1.36E-08	1.36E-08	1.36E-08	1.36E-08	1.36E-08	1.36E-08	1.36E-08	1.36E-08	6.68E+02	1.04E+03	2.63E+02	1.44E+02	1.02E+02	6.50E+01
216-T-26	3.17E-08	3.16E-08	3.16E-08	3.16E-08		3.16E-08	3.16E-08	3.16E-08	3.17E-08	3.16E-08		1.70E+03	4.18E+03	1.72E+03	6.93E+02	4.18E+02
216-T-27	1.62E-08	1.62E-08	1.62E-08	1.62E-08	1.62E-08	1.62E-08	1.62E-08	1.62E-08	1.62E-08	1.62E-08	1.62E-08	1.62E-08	1.62E-08	1.62E-08	1.62E-08	1.62E-08
216-T-28	1.29E-07	1.29E-07	1.29E-07	1.29E-07	1.29E-07	1.29E-07	1.29E-07	1.29E-07	1.29E-07	1.29E-07	1.29E-07	1.29E-07	1.29E-07	1.29E-07	1.29E-07	1.29E-07
216-T-29	9.91E-12	9.88E-12	9.88E-12	9.88E-12	9.91E-12	3.60E-01	4.83E+00	4.91E+00		4.92E+00		4.91E+00	4.93E+00	4.92E+00	4.92E+00	4.91E+00
216-T-3	4.38E-03		6.31E+03		4.58E+02	2.26E+02		1.06E+02		_		_	_	3.22E+01	3.22E+01	3.22E+01
216-T-32	2.84E-06	2.83E-06	2.83E-06	\rightarrow	4.14E+03	5.17E+03		7.33E+03		1.44E+03	i		_	1.73E+02	1.65E+02	1.25E+02
216-T-33	4.77E-09	4.75E-09	4.75E-09	_	4.77E-09	4.75E-09	4.75E-09	4.75E-09	4.77E-09	4.75E-09	4.75E-09	4.75E-09	4.77E-09	4.75E-09	4.75E-09	4.75E-09
216-T-34	3.01E-08	3.01E-08	3.01E-08		3.01E-08	3.01E-08	3.01E-08	3.01E-08	3.01E-08	3.01E-08	3.01E-08	3.01E-08	3.01E-08	3.01E-08	3.01E-08	3.01E-08
216-T-35	9.55E-11	9.53E-11	9.53E-11	\rightarrow	9.55E-11	9.53E-11	9.53E-11	9.53E-11	9.55E-11	9.53E-11	9.53E-11	9.53E-11	9.55E-11	9.53E-11	9.53E-11	9.53E-11
216-T-36	1.61E-09	1.60E-09	1.60E-09	1.60E-09	1.61E-09	1.60E-09	1.60E-09	1.60E-09	1.61E-09	1.60E-09	1.60E-09	1.60E-09	_	1.60E-09	1.60E-09	1.60E-09
216-T-4A	2.07E-10	2.07E-10	2.07E-10	2.07E-10	2.08E-10	2.07E-10	2.07E-10	2.07E-10	2.08E-10	2.07E-10		-		7.53E+05	1.92E+05	1.06E+05
216-T-5	1.31E-08	1.30E-08	1.30E-08	\rightarrow	1.31E-08	1.30E-08		1.30E-08	_		\rightarrow		\rightarrow	2.75E+02	1.51E+02	1.07E+02
216-T-6	2.09E-09	2.08E-09	2.08E-09	_	9.84E+03	2.42E+03		9.53E+02	_	$\overline{}$	- 1	1	\rightarrow	2.33E+02	2.33E+02	2.33E+02
216-T-7	7.39E-06	7.37E-06	7.37E-06	7.37E-06	7.39E-06			3.07E+03	7.96E+03	1.21E+04		1	- 1	4.25E+03	2.25E+03	1.69E+03
216-T-8	1.58E-06	1.58E-06	1.58E-06	1.58E-06	1.58E-06		1.58E-06	1.58E-06	1.58E-06	1.58E-06		_	\rightarrow	1.58E-06	2.34E-04	2.46E-04
216-TY-201	2.10E-08	2.09E-08	2.09E-08	2.09E-08	2.10E-08	2.09E-08	2.09E-08	2.09E-08	2.10E-08	2.09E-08	i		_	6.24E+00	6.24E+00	6.22E+00
216-U-1%2	3.56E-06	3.55E-06	3.55E-06	3.55E-06	3.56E-06	3.55E-06	3.55E-06	3.55E-06	3.56E-06	3.55E-06	3.55E-06	3.55E-06	3.56E-06	3.55E-06	3.55E-06	3.55E-06
216-U-10	3.30E-09	3.30E-09	3.30E-09	3.30E-09	3.31E-09	3.30E-09	3.30E-09	3.30E-09	3.31E-09	4.49E+04	1.07E+07	1.11E+07	1.15E+07	1.11E+07	1.05E+07	7.97E+06

	ANNUAL DISCHARGE VOLUMES IN	VOLUMES	N N N												
Site	1945	1946	\Box	1948	1949	1950	1951	1952	1953	1954	1955	1956	1957	1958	1959
216-U-12	2.88E-05	2.88E-05	_	2.89E-05	2.88E-05	2.88E-05	2.88E-05	2.89E-05	2.88E-05	2.88E-05	2.88E-05	2.89E-05	2.88E-05	2.88E-05	2.88E-05
216-U-13	5.00E-06 4.99E-06 4	4.99E-06	4.99E-06	5.00E-06	4.99E-06	4.99E-06	4.99E-06	5.00E-06	4.99E-06	4.99E-06	4.99E-06	5.00E-06	4.99E-06	4.99E-06	4.99E-06
210-0-14	01-1100	01-100		90 -10	01-110	01-110	01-1100	01-1100	01-216-10	01-110	01-316-10	01-110	01-110.0	01-100	01-316.1
216-U-15 216-U-16	7.16F-02	7.16F-02		3.00E-00 7.18E-02	7.16F-02	7.16E-02	7.16E-02	3.00E-00 7.18E-02	7.16E-02	7.16E-02	7.16E-02	3.00E-00 7.18E-02	7.16E-02	7.16E-02	7.16E-02
216-U-17	9.93E-09	9.93E-09		9.95E-09	9.93E-09	9.93E-09	9.93E-09	9.95E-09	9.93E-09	9.93E-09	9.93E-09	9.95E-09	9.93E-09	9.93E-09	9.93E-09
216-U-3	3.33E-05	3.33E-05	_	3.34E-05	3.33E-05	3.33E-05	3.33E-05	3.34E-05	3.33E-05	3.33E-05	3.33E-05	_	6.50E+01	7.74E+01	6.46E+01
216-U-4	9.94E-08	9.94E-08		9.97E-08	9.94E-08	9.94E-08	9.94E-08	6.92E-05	2.07E-02	2.41E+00	1.97E+01		2.65E+01	1.98E+01	1.89E+01
216-U-4A	1.31E-08	1.31E-08		1.31E-08	1.31E-08	1.31E-08	1.31E-08	1.31E-08	1.31E-08	1.31E-08	1.31E-08	1.31E-08	1.31E-08	1.31E-08	1.31E-08
216-U-4B	6.62E-11	6.62E-11		6.63E-11	6.62E-11	6.62E-11	6.62E-11	6.63E-11	6.62E-11	6.62E-11	6.62E-11	_	6.62E-11	6.62E-11	6.62E-11
216-U-7	1.71E-09	1.71E-09		1.71E-09	1.71E-09	1.71E-09	1.71E-09	1.71E-09	1.71E-09	1.71E-09	4.89E-07		1.18E+00	9.15E-01	5.98E-01
216-U-8	1.23E-05	1.23E-05	_	1.24E-05	1.23E-05	1.23E-05	1.23E-05	1.24E-05	1.23E-05	4.06E+03	7.31E+04	_	5.19E+04	2.88E+04	2.12E+04
216-W-LWC	4.1/E-0/ 4.16E-0/ 4	4.16E-U/	4.76E-07	4.1/E-U/	4.16E-U/	4.16E-07	4.16E-U/	4.1/E-U/ 8.36E±03	4.1bE-U/	4.1bE-U/ 2.76E±03	4.1bE-U/	4.1/E-U/	4. TDE-U/	4.1bE-U/ 8.26E+02	4.1bE-U/ 6.70E+02
216-2-10	1 17F-05	_		_i_	5.37F+01	3.70F+01	3.17F+01	2.26F+01	2.25F+01	1.80F+01	1.36F+01	_ t	_	_	8.11E+00
216-Z-12	5.55E-06		_	+	5.55E-06	5.55E-06	5.55E-06	5.57E-06	5.55E-06	5.55E-06	5.55E-06		-	+	5.55E-06
216-Z-3	1.04E-06		Ι.	1.04E-06	1.04E-06	1.04E-06	1.04E-06	1.04E-06	1.04E-06	1.04E-06	3.62E-04		3.24E+04	3.49E+04	2.43E+04
216-Z-4	2.00E-08		2.00E-08	1 1	2.00E-08	2.00E-08	2.00E-08	2.01E-08	2.00E-08	2.00E-08	9.76E-07	\perp	-	1.53E-06	1.53E-06
216-Z-5	4.16E-05			- 1	3.07E+03	2.20E+03	1.78E+03	1.18E+03	1.18E+03	8.33E+02	7.54E+02		\rightarrow	4.72E+02	4.72E+02
216-Z-6	7.79E-06			- 1	7.79E-06	7.79E-06	7.79E-06	7.81E-06	5.44E-04	7.94E-04	7.94E-04		1.62E-01	1.74E-01	1.74E-01
216-Z-7	8.67E-08			- 1	1.01E+04	1.31E+04		9.98E+03	5.96E+03	3.53E+03	2.46E+03		1.25E+03	_	8.43E+02
218-E-10	0.00E+00			_	0.00E+00	0.00E+00		0.00E+00	0.00E+00	0.00E+00	0.00E+00		0.00E+00	_	0.00E+00
218-E-Cores	4.10E-U3 4.02E-U3 3	3.95E-03	3.89E-03	3.84E-U3	3.77E-U3	3.71E-U3	3.65E-U3	3.50E-U3	3.54E-U3	3.48E-U3	3.43E-U3	3.38E-U3	3.32E-U3	3.20E-U3	3.21E-U3
218-M-3A	0.00E-02				_	0.00E+00	0.04E-02	0.01E-02	0 00F+00	_1_	0.33L-02		0.00F+00	0.00F+00	0 00F+00
218-W-3AE	0.00E+00	1.00E+00	0.00E+00 0.00E+00 0.00	E+00	0.00E+00	0.00E+00	1	0.00E+00	0.00E+00		0.00E+00	_i	_	0.00E+00	0.00E+00
218-W-4B	0.00E+00 0.00E+00 0	00+300°	0.00E+00 0.00E+00 0.00E+00		0.00E+00	0.00E+00	0.00E+00	0.00E+00	0.00E+00	0.00E+00	0.00E+00			0.00E+00	0.00E+00
218-W-4C	0.00E+00 0.00E+00 0.00E+00		0.00E+00 0.00E+00			0.00E+00	0.00E+00	0.00E+00		_	0.00E+00			_	0.00E+00
218-W-5			0.00E+00 0.00E+00	- 1	- 1	\rightarrow	0.00E+00	0.00E+00			0.00E+00	0.00E+00	0.00E+00	- 1	0.00E+00
241-A-101	0.00E+00 0.00E+00 0	0.00E+00	0.00E+00 0.00E+00 0.00E+00		0.00E+00	0.00E+00	0.00E+00	0.00E+00	0.00E+00	0.00E+00	0.00E+00	0.00E+00	0.00E+00	0.00E+00	0.00E+00
241-A-102	0.001	0.00L 100	0.00E+00					0.00E+00	0.00E+00	_	0.00F+00	_			0.00E+00
241-A-104	1.23E-05		1.23E-05			1.23E-05	1.23E-05	1.23E-05	1.23E-05	1.23E-05	1.23E-05	1.23E-05	1.23E-05	1.23E-05	1.23E-05
241-A-105	1.28E-05			1 1			1.28E-05	1.29E-05	1.28E-05		1.28E-05				1.28E-05
241-A-106	0.00E+00		0.00E+00 (- 1	\rightarrow	0.00E+00	0.00E+00	0.00E+00	$\overline{}$	0.00E+00	0.00E+00			0.00E+00
241-AN-101	0.00E+00 0.00E+00 0		0.00E+00 0.00E+00				0.00E+00	0.00E+00	0.00E+00	0.00E+00	0.00E+00	0.00E+00	0.00E+00		0.00E+00
241-AN-102		1.00E+00	0.00E+00 0.00E+00	- 1	- 1		0.00E+00	0.00E+00	0.00E+00	0.00E+00	0.00E+00				0.00=+00
241-AN-103	0.00E+00 0.00E+00 0		0.00E+00 0.00E+00	- 1			0.00E+00		0.00E+00	0.00E+00	0.00=+00	0.00=+00	0.005+00	0.00=+00	0.00=+00
241-AN-104	0.00E+00 0.00E+00 0		0.00E+00 0.00E+00				0.00=+00	0.000	0.00		0.00		0.005+00		0.001
241-AN-105	0.00E+00 0.00E+00 0.00E+00 0.00E+00 0.00E+00 0.00E+00 0.00E+00 0.00E+00 0.00E+00 0.00E+00 0.00E+00	0.00E+00	0.00E+00 0.00E+00).00E+00	0.00E+00	0.00E+00	0.00E+00	0.00E+00	0.00E+00	0.00E+00 0.00E+00 0.00E+00	0.00E+00	0.00E+00	0.00E+00		0.00E+00

	ANNUAL	ANNUAL DISCHARGE VOLUMES IN M	E VOLUME	SINM					-							
Site	1944	1945	1946	1947	1948	1949	1950	1951	1952	1953	1954	1955	1956	1957	1958	1959
241-AN-107	0.00E+00	_	0.00E+00		0.00E+00	0.00E+00	0.00E+00	0.00E+00	0.00E+00	$\overline{}$		0.00E+00	0.00E+00	0.00E+00	0.00E+00	0.00E+00
241-AP-101	0.00E+00		0.00E+00 0.00E+00 0.00E+00	0.00E+00	0.00E+00	0.00E+00	0.00E+00	0.00E+00	0.00E+00	0.00E+00	0.00E+00	0.00E+00	0.00E+00 0.00E+00	0.00E+00	0.00E+00	0.00E+00
241-AP-102	0.00E+00		0.00E+00	0.00E+00 0.00E+00 0.00E+00 0.00E+00	0.00E+00	0.00E+00	0.00E+00 0.00E+00		0.00E+00	0.00E+00	0.00E+00	0.00E+00	0.00E+00 0.00E+00 0.00E+00	0.00E+00	0.00E+00	0.00E+00
241-AP-103	0.00E+00	0.00E+00		0.00E+00 0.00E+00 0.00E+00	0.00E+00	0.00E+00	0.00E+00	0.00E+00	0.00E+00	0.00E+00	0.00E+00	0.00E+00	0.00E+00 0.00E+00	0.00E+00	0.00E+00	0.00E+00
241-AP-104	0.00E+00	0.00E+00		0.00E+00 0.00E+00	0.00E+00	0.00E+00	0.00E+00	0.00E+00	0.00E+00	0.00E+00	0.00E+00	0.00E+00	0.00E+00	0.00E+00	0.00E+00	0.00E+00
241-AP-105	0.00E+00	0.00E+00		0.00E+00 0.00E+00	0.00E+00	0.00E+00	0.00E+00	0.00E+00	0.00E+00	0.00E+00	0.00E+00	0.00E+00	0.00E+00	0.00E+00	0.00E+00	0.00E+00
241-AP-106	0.00E+00	0.00E+00		0.00E+00 0.00E+00	0.00E+00	0.00E+00	0.00E+00	0.00E+00	0.00E+00	0.00E+00	0.00E+00	0.00E+00	0.00E+00	0.00E+00	0.00E+00	0.00E+00
241-AP-107	0.00E+00		0.00E+00 0.00E+00	0.00E+00 0.00E	0.00E+00	0.00E+00	0.00E+00	0.00E+00	1 .	0.00E+00	0.00E+00	0.00E+00	0.00E+00	0.00E+00	0.00E+00	0.00E+00
241-AP-108	0.00E+00		0.00E+00 0.00E+00	0.00E+00	0.00E+00	0.00E+00	0.00E+00	0.00E+00	0.00E+00	0.00E+00	0.00E+00	0.00E+00	0.00E+00	0.00E+00	0.00E+00	0.00E+00
241-AW-101	0.00E+00		0.00E+00 0.00E+00	0.00E+00 0.00E+00	0.00E+00	0.00E+00		0.00E+00	0.00E+00	0.00E+00	0.00E+00	0.00E+00	0.00E+00 0.00E+00	0.00E+00	0.00E+00	0.00E+00
241-AW-102	0.00E+00			0.00E+00 0.00E+00	0.00E+00	0.00E+00		0.00E+00	0.00E+00		0.00E+00	0.00E+00 0.00E+00		0.00E+00	0.00E+00	0.00E+00
241-AW-103	0.00E+00	0.00E+00	0.00E+00	0.00E+00	0.00E+00	0.00E+00	0.00E+00	0.00E+00	0.00E+00	0.00E+00			0.00E+00	0.00E+00	0.00E+00	0.00E+00
241-AW-104	0.00E+00			0.00E+00 0.00E+00	0.00E+00	0.00E+00		0.00E+00					0.00E+00 0.00E+00	0.00E+00	0.00E+00	0.00E+00
241-AW-105	0.00E+00	0.00E+00		0.00E+00 0.00E+00	0.00E+00	0.00E+00	0.00E+00	0.00E+00		0.00E+00	0.00E+00		0.00E+00	0.00E+00	0.00E+00	0.00E+00
241-AW-106	0.00E+00	0.00E+00 0.00E+00	0.00E+00	0.00E+00 0.00E+00	0.00E+00	0.00E+00		0.00E+00	0.00E+00		_	0.00E+00	0.00E+00	0.00E+00	0.00E+00	0.00E+00
241-AX-101	0.00E+00		0.00E+00	0.00E+00	0.00E+00	0.00E+00			0.00E+00			0.00E+00		0.00E+00	0.00E+00	0.00E+00
241-AX-102	0.00E+00		0.00E+00	0.00E+00 0.00E+00	0.00E+00	0.00E+00	0.00E+00		0.00E+00 0.00E+00		0.00E+00	0.00E+00 0.00E+00		0.00E+00	0.00E+00	0.00E+00
241-AX-103	0.00E+00	0.00E+00	0.00E+00	0.00E+00 0.00E+00	0.00E+00	0.00E+00	0.00E+00	0.00E+00	0.00E+00	0.00E+00			0.00E+00	0.00E+00	0.00E+00	0.00E+00
241-AX-104	0.00E+00		0.00E+00	0.00E+00 0.00E+00 0.00E+00 0.00E+00	0.00E+00	0.00E+00	0.00E+00	0.00E+00	0.00E+00	0.00E+00 0.00E+00		0.00E+00	0.00E+00 0.00E+00	0.00E+00	0.00E+00	0.00E+00
241-AY-101	0.00E+00		0.00E+00 0.00E+00	0.00E+00	0.00E+00	0.00E+00	0.00E+00	0.00E+00	0.00E+00	0.00E+00	0.00E+00	0.00E+00	0.00E+00 0.00E+00	0.00E+00	0.00E+00	0.00E+00
241-AY-102	0.00E+00	0.00E+00 0.00E+00 0.00E+00 0.00E+00 0.00E+00	0.00E+00	0.00E+00	0.00E+00	0.00E+00	0.00E+00	0.00E+00	0.00E+00	0.00E+00	0.00E+00	0.00E+00 0.00E+00		0.00E+00	0.00E+00	0.00E+00
241-AZ-101	0.00E+00		0.00E+00	0.00E+00 0.00E+00 0.00E+00 0.00E+00	0.00E+00	0.00E+00	0.00E+00	0.00E+00	0.00E+00	0.00E+00	0.00E+00	0.00E+00	0.00E+00 0.00E+00	0.00E+00	0.00E+00	0.00E+00
241-AZ-102	0.00E+00		0.00E+00 0.00E+00	0.00E+00 0.00	0.00E+00	0.00E+00	0.00E+00	0.00E+00	0.00E+00	0.00E+00	0.00E+00	0.00E+00	0.00E+00	0.00E+00	0.00E+00	0.00E+00
241-B-101	4.46E-08	4.44E-08	4.44E-08	4.44E-08	4.46E-08	4.44E-08	4.44E-08	4.44E-08	4.46E-08	4.44E-08	4.44E-08	4.44E-08	4.46E-08	4.44E-08	4.44E-08	4.44E-08
241-B-102	4.45E-08	4.44E-08	4.44E-08	4.44E-08	4.45E-08	4.44E-08	4.44E-08	4.44E-08	4.45E-08	4.44E-08	4.44E-08	4.44E-08	4.45E-08	4.44E-08	4.44E-08	4.44E-08
241-B-103	4.46E-08	4.44E-08	4.44E-08	4.44E-08	4.46E-08	4.44E-08	4.44E-08	4.44E-08	4.46E-08	4.44E-08	4.44E-08	4.44E-08	4.46E-08	4.44E-08	4.44E-08	4.44E-08
241-B-104	5.93E-08			5.92E-08	5.93E-08		5.92E-08	5.92E-08	5.93E-08	5.92E-08	5.92E-08	5.92E-08	5.93E-08	5.92E-08	5.92E-08	5.92E-08
241-B-105	4.22E-05			4.21E-05	4.22E-05		4.21E-05	4.21E-05	4.22E-05	4.21E-05	4.21E-05	4.21E-05	4.22E-05	4.21E-05	4.21E-05	4.21E-05
241-B-106	3.40E-08		3.39E-08	3.39E-08	3.40E-08	- !	3.39E-08	3.39E-08	3.40E-08	3.39E-08	3.39E-08	3.39E-08	3.40E-08	3.39E-08	3.39E-08	3.39E-08
241-B-107	9.09E-08		9.06E-08	9.06E-08	9.09E-08		9.06E-08	9.06E-08	9.09E-08	9.06E-08	9.06E-08	9.06E-08	9.09E-08	9.06E-08	9.06E-08	9.06E-08
241-B-108	4.46E-08		4.45E-08	4.45E-08	4.46E-08	- 1	4.45E-08	4.45E-08	4.46E-08	4.45E-08	4.45E-08	4.45E-08	4.46E-08	4.45E-08	4.45E-08	4.45E-08
241-B-109	5.93E-08		5.92E-08	5.92E-08	5.93E-08	- 1	5.92E-08	5.92E-08	5.93E-08	5.92E-08	5.92E-08	5.92E-08	5.93E-08	5.92E-08	5.92E-08	5.92E-08
241-B-110	2.50E-11		2.49E-11	2.49E-11	2.50E-11		2.49E-11	2.49E-11	2.50E-11	2.49E-11	2.49E-11	2.49E-11	2.50E-11	2.49E-11	2.49E-11	2.49E-11
241-B-111	4.46E-08	L	4.44E-08	4.44E-08	4.46E-08	4.44E-08	4.44E-08	4.44E-08	4.46E-08	4.44E-08	4.44E-08	4.44E-08	4.46E-08	4.44E-08	4.44E-08	4.44E-08
241-B-112	5.94E-08			5.92E-08	5.94E-08		5.92E-08	5.92E-08	5.94E-08	5.92E-08	5.92E-08	5.92E-08	5.94E-08	5.92E-08	5.92E-08	5.92E-08
241-B-201	2.91E-09		2.90E-09	2.90E-09	2.91E-09	2.90E-09	2.90E-09	2.90E-09	2.91E-09	2.90E-09	2.90E-09	2.90E-09	2.91E-09	2.90E-09	2.90E-09	2.90E-09
241-B-202	2.96E-09	2.95E-09	L.	2.95E-09	2.96E-09	2.95E-09	2.95E-09	2.95E-09	2.96E-09	2.95E-09	2.95E-09	2.95E-09	2.96E-09	2.95E-09	2.95E-09	2.95E-09
241-B-203	1.62E-08			1.62E-08	1.62E-08		1.62E-08	1.62E-08	1.62E-08	1.62E-08	1.62E-08	1.62E-08	1.62E-08	1.62E-08	1.62E-08	1.62E-08
241-B-204	7.72E-09			7.70E-09	7.72E-09		7.70E-09	7.70E-09	7.72E-09	7.70E-09	7.70E-09	7.70E-09	7.72E-09	7.70E-09	7.70E-09	7.70E-09
241-BX-101	3.85E-06		ı	- 1	3.85E-06	- 1			_	3.84E-06	3.84E-06	3.84E-06	3.85E-06	3.84E-06	3.84E-06	3.84E-06
241-BX-102	3.03E-05	3.03E-05	3.03E-05	3.03E-05	3.03E-05	3.03E-05	3.03E-05	2.32E+02	7.26E+01	1.09E+01	5.33E+00	3.33E+00	2.42E+00	1.86E+00	1.49E+00	1.23E+00

.

	ANNUAL C	ANNUAL DISCHARGE VOLUMES IN	VOLUME	SINM												
Site	1944	1945	1946	1947	1948	1949	1950	1951	1952	1953	1954	1955	1956	1957	1958	1959
241-BX-103	3.64E-08	3.63E-08	3.63E-08	3.63E-08	3.64E-08	3.63E-08	3.63E-08	3.63E-08	3.64E-08	3.63E-08	3.63E-08	3.63E-08	3.64E-08	3.63E-08	3.63E-08	3.63E-08
241-BX-104	5.22E-08	5.21E-08	5.21E-08	5.21E-08	5.22E-08	5.21E-08	5.21E-08	5.21E-08	5.22E-08	5.21E-08	5.21E-08	5.21E-08	5.22E-08	5.21E-08	5.21E-08	5.21E-08
241-BX-105	5.22E-08	5.21E-08	5.21E-08	5.21E-08	5.22E-08	5.21E-08	5.21E-08	5.21E-08	5.22E-08	5.21E-08	5.21E-08	5.21E-08	5.22E-08	5.21E-08	5.21E-08	5.21E-08
241-BX-106	5.22E-08	5.21E-08	5.21E-08	5.21E-08	5.22E-08	5.21E-08	5.21E-08	5.21E-08	5.22E-08	5.21E-08	5.21E-08	5.21E-08	5.22E-08	5.21E-08	5.21E-08	5.21E-08
241-BX-107	3.64E-08	3.63E-08	3.63E-08	3.63E-08	3.64E-08	3.63E-08	3.63E-08	3.63E-08	3.64E-08	3.63E-08	3.63E-08	3.63E-08	3.64E-08	3.63E-08	3.63E-08	3.63E-08
241-BX-108	5.23E-08	5.21E-08	5.21E-08	5.21E-08	5.23E-08	5.21E-08	5.21E-08	5.21E-08	5.23E-08	5.21E-08	5.21E-08	5.21E-08	5.23E-08	5.21E-08	5.21E-08	5.21E-08
241-BX-109	6.48E-08	6.47E-08	6.47E-08	6.47E-08	6.48E-08	6.47E-08	6.47E-08	6.47E-08	6.48E-08	6.47E-08	6.47E-08	6.47E-08	6.48E-08	6.47E-08	6.47E-08	6.47E-08
241-BX-110	5.22E-08	5.21E-08	5.21E-08	5.21E-08	5.22E-08	5.21E-08	5.21E-08	5.21E-08	5.22E-08	5.21E-08	5.21E-08	5.21E-08	5.22E-08	5.21E-08	5.21E-08	5.21E-08
241-BX-111	2.40E-05	2.39E-05	2.39E-05	2.39E-05	2.40E-05	2.39E-05	2.39E-05	2.39E-05	2.40E-05	2.39E-05	2.39E-05	2.39E-05	2.40E-05	2.39E-05	2.39E-05	2.39E-05
241-BX-112	6.49E-08	6.47E-08	6.47E-08	6.47E-08	6.49E-08	6.47E-08	6.47E-08	6.47E-08	6.49E-08	6.47E-08	6.47E-08	6.47E-08	6.49E-08	6.47E-08	6.47E-08	6.47E-08
241-BY-101	6.48E-08	6.46E-08	6.46E-08	6.46E-08	6.48E-08	6.46E-08	6.46E-08	6.46E-08	6.48E-08	6.46E-08	6.46E-08	6.46E-08	6.48E-08	6.46E-08	6.46E-08	6.46E-08
241-BY-102	6.49E-08	6.47E-08	6.47E-08	6.47E-08	6.49E-08	6.47E-08	6.47E-08	6.47E-08	6.49E-08	6.47E-08	6.47E-08	6.47E-08	6.49E-08	6.47E-08	6.47E-08	6.47E-08
241-BY-103	7.54E-08	7.52E-08	7.52E-08	7.52E-08	7.54E-08	7.52E-08	7.52E-08	7.52E-08	7.54E-08	7.52E-08	7.52E-08	7.52E-08	7.54E-08	7.52E-08	7.52E-08	7.52E-08
241-BY-104	6.48E-08	6.46E-08	6.46E-08	6.46E-08	6.48E-08	6.46E-08	6.46E-08	6.46E-08	6.48E-08	6.46E-08	6.46E-08	6.46E-08	6.48E-08	6.46E-08	6.46E-08	6.46E-08
241-BY-105	4.17E-08	4.16E-08	4.16E-08		4.17E-08	4.16E-08	4.16E-08	4.16E-08	4.17E-08	4.16E-08	4.16E-08	4.16E-08	4.17E-08	4.16E-08	4.16E-08	4.16E-08
241-BY-106	5.71E-08	5.70E-08	5.70E-08	5.70E-08	5.71E-08	5.70E-08	5.70E-08	5.70E-08	5.71E-08	5.70E-08	5.70E-08	5.70E-08	5.71E-08	5.70E-08	5.70E-08	5.70E-08
241-BY-107	6.48E-08	6.46E-08	6.46E-08	6.46E-08	6.48E-08	6.46E-08	6.46E-08	6.46E-08	6.48E-08	6.46E-08	6.46E-08	6.46E-08	6.48E-08	6.46E-08	6.46E-08	6.46E-08
241-BY-108	8.61E-08	8.59E-08	8.59E-08	8.59E-08	8.61E-08	8.59E-08	8.59E-08	8.59E-08	8.61E-08	8.59E-08	8.59E-08	8.59E-08	8.61E-08	8.59E-08	8.59E-08	8.59E-08
241-BY-109	5.71E-08	5.70E-08	5.70E-08	5.70E-08	5.71E-08	5.70E-08	5.70E-08	5.70E-08	5.71E-08	5.70E-08	5.70E-08	5.70E-08	5.71E-08	5.70E-08	5.70E-08	5.70E-08
241-BY-110	4.16E-08	4.15E-08	4.15E-08	4.15E-08	4.16E-08	4.15E-08	4.15E-08	4.15E-08	4.16E-08	4.15E-08	4.15E-08	4.15E-08	4.16E-08	4.15E-08	4.15E-08	4.15E-08
241-BY-111	4.33E-08	4.32E-08	4.32E-08	4.32E-08	4.33E-08	4.32E-08	4.32E-08	4.32E-08	4.33E-08	4.32E-08	4.32E-08	4.32E-08	4.33E-08	4.32E-08	4.32E-08	4.32E-08
241-BY-112	4.17E-08	4.16E-08	4.16E-08	4.16E-08	4.17E-08	4.16E-08	4.16E-08	4.16E-08	4.17E-08	4.16E-08	4.16E-08	4.16E-08	4.17E-08	4.16E-08	4.16E-08	4.16E-08
241-C-101	1.17E-04	1.17E-04	1.17E-04	1.17E-04	1.17E-04	1.17E-04	1.17E-04	1.17E-04	1.17E-04	1.17E-04	1.17E-04	1.17E-04	1.17E-04	1.17E-04	1.17E-04	1.17E-04
241-C-102	1.17E-04	1.17E-04	1.17E-04	1.17E-04	1.17E-04	1.17E-04	1.17E-04	1.17E-04	1.17E-04	1.17E-04	1.17E-04	1.17E-04	1.17E-04	1.17E-04	1.17E-04	1.17E-04
241-C-103	1.17E-04	1.17E-04	1.17E-04	1.17E-04	1.17E-04	1.17E-04	1.17E-04	1.17E-04	1.17E-04	1.17E-04	1.17E-04	1.17E-04	1.17E-04	1.17E-04	1.17E-04	1.17E-04
241-C-104	1.17E-04	1.17E-04	1.17E-04	1.17E-04	1.17E-04	1.17E-04	1.17E-04	1.17E-04	1.17E-04	1.17E-04	1.17E-04	1.17E-04	1.17E-04	1.17E-04	1.17E-04	1.17E-04
241-C-105	1.88E-04	1.88E-04	1.88E-04	1.88E-04	1.88E-04	1.88E-04	1.88E-04	1.88E-04	1.88E-04	1.88E-04	1.88E-04	1.88E-04	1.88E-04	1.88E-04	1.88E-04	1.88E-04
241-C-106	1.04E-04	1.04E-04	1.04E-04	1.04E-04	1.04E-04	1.04E-04	1.04E-04	1.04E-04	1.04E-04	1.04E-04	1.04E-04	1.04E-04	1.04E-04	1.04E-04	1.04E-04	1.04E-04
241-C-107	1.17E-04	1.17E-04	1.17E-04	1.17E-04	1.17E-04	1.17E-04	1.17E-04	1.17E-04	1.17E-04	1.17E-04	1.17E-04	1.17E-04	1.17E-04	1.17E-04	1.17E-04	1.17E-04
241-C-108	1.04E-04	1.04E-04	1.04E-04	1.04E-04	1.04E-04	1.04E-04	1.04E-04	1.04E-04	1.04E-04	1.04E-04	1.04E-04	1.04E-04	1.04E-04	1.04E-04	1.04E-04	1.04E-04
241-C-109	1.05E-04	1.05E-04	1.05E-04	1.05E-04	1.05E-04	1.05E-04	1.05E-04	1.05E-04	1.05E-04	1.05E-04	1.05E-04	1.05E-04	1.05E-04	1.05E-04	1.05E-04	1.05E-04
241-C-110	1.17E-04	1.17E-04	1.17E-04	1.17E-04	1.17E-04	1.17E-04	1.17E-04	1.17E-04	1.17E-04	1.17E-04	1.17E-04	1.17E-04	1.17E-04	1.17E-04	1.17E-04	1.17E-04
241-C-111	1.17E-04	1.17E-04	1.17E-04	1.17E-04		1.17E-04	1.17E-04	1.17E-04	1.17E-04	1.17E-04	1.17E-04	1.17E-04	1.17E-04	1.17E-04	1.17E-04	1.17E-04
241-C-112	1.17E-04	1.17E-04	1.17E-04	1.17E-04	1.17E-04	1.17E-04	1.17E-04	1.17E-04	1.17E-04	1.17E-04	1.17E-04	1.17E-04	1.17E-04	1.17E-04	1.17E-04	1.17E-04
241-C-201	7.42E-06	7.40E-06	7.40E-06	7.40E-06	7.42E-06	7.40E-06	7.40E-06	7.40E-06	7.42E-06	7.40E-06	7.40E-06	7.40E-06	7.42E-06	7.40E-06	7.40E-06	7.40E-06
241-C-202	7.41E-06	7.39E-06	7.39E-06	7.39E-06	7.41E-06	7.39E-06	7.39E-06	7.39E-06	7.41E-06	7.39E-06	7.39E-06	7.39E-06	7.41E-06	7.39E-06	7.39E-06	7.39E-06
241-C-203	7.41E-06	7.39E-06	7.39E-06	7.39E-06	7.41E-06	7.39E-06	7.39E-06	7.39E-06	7.41E-06	7.39E-06	7.39E-06	7.39E-06	7.41E-06	7.39E-06	7.39E-06	7.39E-06
241-C-204	7.46E-06	7.44E-06	7.44E-06	7.44E-06	7.46E-06	7.44E-06	7.44E-06	7.44E-06	7.46E-06	7.44E-06	7.44E-06	7.44E-06	7.46E-06	7.44E-06	7.44E-06	7.44E-06
241-S-101	1.78E-08	1.77E-08	1.77E-08	1.77E-08	1.78E-08	1.77E-08	1.77E-08	1.77E-08	1.78E-08	1.77E-08	1.77E-08	1.77E-08	1.78E-08	1.77E-08	1.77E-08	1.77E-08
241-S-102	1.79E-08	1.78E-08	1.78E-08	1.78E-08	1.79E-08	1.78E-08	1.78E-08	1.78E-08	1.79E-08	1.78E-08	1.78E-08	1.78E-08	1.79E-08	1.78E-08	1.78E-08	1.78E-08
241-S-103	1.77E-08	1.77E-08	1.77E-08	1.77E-08	1.77E-08	1.77E-08	1.77E-08	1.77E-08	1.77E-08	1.77E-08	1.77E-08	1.77E-08	1.77E-08	1.77E-08	1.77E-08	1.77E-08

	ANNUAL D	ISCHARGE	ANNUAL DISCHARGE VOLUMES IN M	SINM												
Site	1944	1945	1946	1947	1948	1949	1950	1951	1952	1953	1954	1955	1956	1957	1958	1959
241-S-104	4.46E-09	4.44E-09	4.44E-09	4.44E-09	4.46E-09	4.44E-09	4.44E-09	4.44E-09	4.46E-09	4.44E-09	4.44E-09	4.44E-09	4.46E-09	4.44E-09	4.44E-09	4.44E-09
241-S-105	1.78E-08	1.77E-08	1.77E-08	1.77E-08	1.78E-08	1.77E-08	1.77E-08	1.77E-08	1.78E-08	1.77E-08	1.77E-08	1.77E-08	1.78E-08	1.77E-08	1.77E-08	1.77E-08
241-S-106	1.77E-08	1.77E-08	1.77E-08	1.77E-08	1.77E-08	1.77E-08	1.77E-08	1.77E-08	1.77E-08	1.77E-08	1.77E-08	1.77E-08	1.77E-08	1.77E-08	1.77E-08	1.77E-08
241-S-107	1.62E-08	1.61E-08	1.61E-08	1.61E-08	1.62E-08	1.61E-08	1.61E-08	1.61E-08	1.62E-08	1.61E-08	1.61E-08	1.61E-08	1.62E-08	1.61E-08	1.61E-08	1.61E-08
241-S-108	1.62E-08	1.61E-08	1.61E-08	1.61E-08	1.62E-08	1.61E-08	1.61E-08	1.61E-08	1.62E-08	1.61E-08	1.61E-08	1.61E-08	1.62E-08	1.61E-08	1.61E-08	1.61E-08
241-S-109	1.62E-08	1.62E-08	1.62E-08	1.62E-08	1.62E-08	1.62E-08	1.62E-08	1.62E-08	1.62E-08	1.62E-08	1.62E-08	1.62E-08	1.62E-08	1.62E-08	1.62E-08	1.62E-08
241-S-110	1.67E-08	1.67E-08	1.67E-08	1.67E-08	1.67E-08	1.67E-08	1.67E-08	1.67E-08	1.67E-08	1.67E-08	1.67E-08	1.67E-08	1.67E-08	1.67E-08	1.67E-08	1.67E-08
241-S-111	1.59E-08	1.58E-08	1.58E-08	1.58E-08	1.59E-08	1.58E-08	1.58E-08	1.58E-08	1.59E-08	1.58E-08	1.58E-08	1.58E-08	1.59E-08	1.58E-08	1.58E-08	1.58E-08
241-S-112	1.63E-08	1.63E-08	1.63E-08	1.63E-08	1.63E-08	1.63E-08	1.63E-08	1.63E-08	1.63E-08	1.63E-08	1.63E-08	1.63E-08	1.63E-08	1.63E-08	1.63E-08	1.63E-08
241-SX-101	2.10E-08	2.10E-08	2.10E-08	2.10E-08	2.10E-08	2.10E-08	2.10E-08	2.10E-08	2.10E-08	2.10E-08	2.10E-08	2.10E-08	2.10E-08	2.10E-08	2.10E-08	2.10E-08
241-SX-102	1.98E-08	1.98E-08	1.98E-08	1.98E-08	1.98E-08	1.98E-08	1.98E-08	1.98E-08	1.98E-08	1.98E-08	1.98E-08	1.98E-08	1.98E-08	1.98E-08	1.98E-08	1.98E-08
241-SX-103	1.98E-08	1.98E-08	1.98E-08	1.98E-08	1.98E-08	1.98E-08	1.98E-08	1.98E-08	1.98E-08	1.98E-08	1.98E-08	1.98E-08	1.98E-08	1.98E-08	1.98E-08	1.98E-08
241-SX-104	1.64E-08	1.63E-08	1.63E-08	1.63E-08	1.64E-08	1.63E-08	1.63E-08	1.63E-08	1.64E-08	1.63E-08	1.63E-08	1.63E-08	1.64E-08	1.63E-08	1.63E-08	1.63E-08
241-SX-105	1.65E-08	1.65E-08	1.65E-08	1.65E-08	1.65E-08	1.65E-08	1.65E-08	1.65E-08	1.65E-08	1.65E-08	1.65E-08	1.65E-08	1.65E-08	1.65E-08	1.65E-08	1.65E-08
241-SX-106	2.08E-08	2.07E-08	2.07E-08	2.07E-08	2.08E-08	2.07E-08	2.07E-08	2.07E-08	2.08E-08	2.07E-08	2.07E-08	2.07E-08	2.08E-08	2.07E-08	2.07E-08	2.07E-08
241-SX-107	5.58E-09	5.56E-09	5.56E-09	5.56E-09	5.58E-09	5.56E-09	5.56E-09	5.56E-09	5.58E-09	5.56E-09	5.56E-09	5.56E-09	5.58E-09	5.56E-09	5.56E-09	5.56E-09
241-SX-108	7.70E-10	7.68E-10	7.68E-10	7.68E-10	7.70E-10	7.68E-10	7.68E-10	7.68E-10	7.70E-10	7.68E-10	7.68E-10	7.68E-10	7.70E-10	7.68E-10	7.68E-10	7.68E-10
241-SX-109	1.28E-09	1.27E-09	1.27E-09	1.27E-09	1.28E-09	1.27E-09	1.27E-09	1.27E-09	1.28E-09	1.27E-09	1.27E-09	1.27E-09	1.28E-09	1.27E-09	1.27E-09	1.27E-09
241-SX-110	4.66E-11	4.65E-11	4.65E-11	4.65E-11	4.66E-11	4.65E-11	4.65E-11	4.65E-11	4.66E-11	4.65E-11	4.65E-11	4.65E-11	4.66E-11	4.65E-11	4.65E-11	4.65E-11
241-SX-111	2.24E-09	2.24E-09	2.24E-09	2.24E-09	2.24E-09	2.24E-09	2.24E-09	2.24E-09	2.24E-09	2.24E-09	2.24E-09	2.24E-09	2.24E-09	2.24E-09	2.24E-09	2.24E-09
241-SX-112	1.56E-08	1.56E-08	1.56E-08	1.56E-08	1:56E-08	1.56E-08										
241-SX-113	1.28E-08	1.27E-08	1.27E-08	1.27E-08	1.28E-08	1.27E-08	1.27E-08	1.27E-08	1.28E-08	1.27E-08	1.27E-08	1.27E-08	1.28E-08	1.27E-08	1.27E-08	1.27E-08
241-SX-114	3.15E-11	3.14E-11	3.14E-11	3.14E-11	3.15E-11	3.14E-11	3.14E-11	3.14E-11	3.15E-11	3.14E-11	3.14E-11	3.14E-11	3.15E-11	3.14E-11	3.14E-11	3.14E-11
241-SX-115	1.23E-08	1.23E-08	1.23E-08	1.23E-08	1.23E-08	1.23E-08	1.23E-08	1.23E-08	1.23E-08	1.23E-08	1.23E-08	1.23E-08	1.23E-08	1.23E-08	_	1.23E-08
241-SY-101	0.00E+00	0.00E+00	0.00E+00	0.00E+00	0.00E+00	0.00E+00	0.00E+00	0.00E+00	0.00E+00	0.00E+00	0.00E+00	0.00E+00	0.00E+00	0.00E+00	0.00E+00	0.00E+00
241-SY-102	0.00E+00	0.00E+00	0.00E+00	0.00E+00	0.00E+00	0.00E+00	0.00E+00	0.00E+00	0.00E+00	0.00E+00	0.00E+00	0.00E+00	0.00E+00	0.00E+00	0.00E+00	0.00E+00
241-SY-103	0.00E+00	0.00E+00	0.00E+00	0.00E+00	0.00E+00	0.00E+00	0.00E+00	0.00E+00	0.00E+00	0.00E+00	0.00E+00	0.00E+00	0.00E+00	0.00E+00	0.00E+00	0.00E+00
241-T-101	5.36E-16	5.35E-16	5.35E-16	5.35E-16	5.36E-16	5.35E-16	5.35E-16	5.35E-16	5.36E-16	5.35E-16	5.35E-16	5.35E-16	5.36E-16	5.35E-16	5.35E-16	5.35E-16
241-T-102	5.01E-09	5.00E-09	5.00E-09	5.00E-09	5.01E-09	5.00E-09	5.00E-09	5.00E-09	5.01E-09	5.00E-09	5.00E-09	5.00E-09	5.01E-09	5.00E-09	5.00E-09	5.00E-09
241-T-103	3.76E-09	3.75E-09	3.75E-09	3.75E-09	3.76E-09	3.75E-09	3.75E-09	3.75E-09	3.76E-09	3.75E-09	3.75E-09	3.75E-09	3.76E-09	3.75E-09	3.75E-09	3.75E-09
241-T-104	5.36E-09	5.34E-09	5.34E-09	5.34E-09	5.36E-09	5.34E-09	5.34E-09	5.34E-09	5.36E-09	5.34E-09	5.34E-09	5.34E-09	5.36E-09	5.34E-09	5.34E-09	5.34E-09
241-T-105	5.35E-09	5.34E-09	5.34E-09	5.34E-09	5.35E-09	5.34E-09	5.34E-09	5.34E-09	5.35E-09	5.34E-09	5.34E-09	5.34E-09	5.35E-09	5.34E-09	5.34E-09	5.34E-09
241-T-106	7.06E-06	7.04E-06	7.04E-06	7.04E-06	7.06E-06	7.04E-06	7.04E-06	7.04E-06	7.06E-06	7.04E-06	7.04E-06	7.04E-06	7.06E-06	7.04E-06	7.04E-06	7.04E-06
241-T-107	4.02E-16	4.01E-16	4.01E-16	4.01E-16	4.02E-16	4.01E-16	4.01E-16	4.01E-16	4.02E-16	4.01E-16	4.01E-16	4.01E-16	4.02E-16	4.01E-16	4.01E-16	4.01E-16
241-T-108	5.01E-09	5.00E-09	5.00E-09	5.00E-09	5.01E-09	5.00E-09	5.00E-09	5.00E-09	5.01E-09	5.00E-09	5.00E-09	5.00E-09	5.01E-09	5.00E-09	5.00E-09	5.00E-09
241-T-109	5.02E-09	5.00E-09	5.00E-09	5.00E-09	5.02E-09	5.00E-09	5.00E-09	5.00E-09	5.02E-09	5.00E-09	5.00E-09	5.00E-09	5.02E-09	5.00E-09	5.00E-09	5.00E-09
241-T-110	4.02E-16	4.01E-16	4.01E-16	4.01E-16	4.02E-16	4.01E-16	4.01E-16	4.01E-16	4.02E-16	4.01E-16	4.01E-16	4.01E-16	4.02E-16	4.01E-16	4.01E-16	4.01E-16
241-T-111	5.02E-09	5.00E-09	5.00E-09	5.00E-09	5.02E-09	5.00E-09	5.00E-09	5.00E-09	5.02E-09	5.00E-09	5.00E-09	5.00E-09	5.02E-09	5.00E-09	5.00E-09	5.00E-09
241-T-112	5.35E-09	5.34E-09		5.34E-09	5.35E-09	5.34E-09	5.34E-09	5.34E-09	5.35E-09	5.34E-09	5.34E-09	5.34E-09	5.35E-09	5.34E-09	5.34E-09	5.34E-09
241-T-201	2.95E-10			2.94E-10	2.95E-10	2.94E-10	2.94E-10	2.94E-10	2.95E-10	2.94E-10	2.94E-10	2.94E-10	2.95E-10	2.94E-10	2.94E-10	2.94E-10
241-T-202	2.95E-10	2.94E-10	2.94E-10	2.94E-10	2.95E-10	2.94E-10	2.94E-10	2.94E-10	2.95E-10	2.94E-10	2.94E-10	2.94E-10	2.95E-10	2.94E-10	2.94E-10	2.94E-10

	ANNUAL D	ANNUAL DISCHARGE VOLUMES IN	: VOLUME:	S IN M												
Site	1944	1945	1946	1947	1948	1949	1950	1951	1952	1953	1954	1955	1956	1957	1958	1959
241-T-203	2.95E-10	2.94E-10	2.94E-10	2.94E-10	2.95E-10		2.94E-10	2.94E-10	2.95E-10	2.94E-10	2.94E-10	2.94E-10	2.95E-10	2.94E-10	2.94E-10	2.94E-10
241-T-204	2.95E-10	2.94E-10	2.94E-10	2.94E-10	2.95E-10	2.94E-10	2.94E-10	2.94E-10	2.95E-10	2.94E-10	2.94E-10	2.94E-10	2.95E-10	2.94E-10	2.94E-10	2.94E-10
241-TX-101	4.79E-09	4.78E-09	4.78E-09	4.78E-09	4.79E-09	4.78E-09	4.78E-09	4.78E-09	4.79E-09	4.78E-09	4.78E-09	4.78E-09	4.79E-09	4.78E-09	4.78E-09	4.78E-09
241-TX-102	5.09E-09	5.08E-09	5.08E-09	5.08E-09	5.09E-09	5.08E-09	5.08E-09	5.08E-09	5.09E-09	5.08E-09	5.08E-09	5.08E-09	5.09E-09	5.08E-09	5.08E-09	5.08E-09
241-TX-103	5.10E-09	5.08E-09	5.08E-09	5.08E-09	5.10E-09	5.08E-09	5.08E-09	5.08E-09	5.10E-09	5.08E-09	5.08E-09	5.08E-09	5.10E-09	5.08E-09	5.08E-09	5.08E-09
241-TX-104	5.10E-09	5.08E-09	5.08E-09	5.08E-09	5.10E-09	5.08E-09	5.08E-09	5.08E-09	5.10E-09	5.08E-09	5.08E-09	5.08E-09	5.10E-09	5.08E-09	5.08E-09	5.08E-09
241-TX-105	4.17E-09	4.16E-09	4.16E-09	4.16E-09	4.17E-09	4.16E-09	4.16E-09	4.16E-09	4.17E-09	4.16E-09	4.16E-09	4.16E-09	4.17E-09	4.16E-09	4.16E-09	4.16E-09
241-TX-106	4.25E-10	4.24E-10	4.24E-10	4.24E-10	4.25E-10	4.24E-10	4.24E-10	4.24E-10	4.25E-10	4,24E-10	4.24E-10	4.24E-10	4.25E-10	4.24E-10	4.24E-10	4.24E-10
241-TX-107	2.76E-11	2.75E-11	2.75E-11	_	2.76E-11	_	2.75E-11	2.75E-11	2.76E-11	2.75E-11	2.75E-11	2.75E-11	2.76E-11	2.75E-11	2.75E-11	2.75E-11
241-TX-108	4.17E-09	4.16E-09	4.16E-09	4.16E-09	4.17E-09	4.16E-09	4.16E-09	4.16E-09	4.17E-09	4.16E-09	4.16E-09	4.16E-09	4.17E-09	4.16E-09	4.16E-09	4.16E-09
241-TX-109	4.79E-09	4.77E-09	4.77E-09	4.77E-09	4.79E-09	4.77E-09	4.77E-09	4.77E-09	4.79E-09	4.77E-09	4.77E-09	4.77E-09	4.79E-09	4.77E-09	4.77E-09	4.77E-09
241-TX-110	4.79E-09	4.78E-09	4.78E-09	4.78E-09	4.79E-09	4.78E-09	4.78E-09	4.78E-09	4.79E-09	4.78E-09	4.78E-09	4.78E-09	4.79E-09	4.78E-09	4.78E-09	4.78E-09
241-TX-111	5.09E-09	5.08E-09	5.08E-09	5.08E-09	5.09E-09	5.08E-09	5.08E-09	5.08E-09	5.09E-09	5.08E-09	5.08E-09	5.08E-09	5.09E-09	5.08E-09	5.08E-09	5.08E-09
241-TX-112	5.09E-09	5.08E-09	5.08E-09	⊥ _	5.09E-09		5.08E-09	5.08E-09	5.09E-09	5.08E-09	5.08E-09	5.08E-09	5.09E-09	5.08E-09	5.08E-09	5.08E-09
241-TX-113	4.17E-09	4.16E-09	4.16E-09	4.16E-09	4.17E-09	4.16E-09	4.16E-09	4.16E-09	4.17E-09	4.16E-09	4.16E-09	4.16E-09	4.17E-09	4.16E-09	4.16E-09	4.16E-09
241-TX-114	4.17E-09	4.16E-09	4.16E-09	4.16E-09	4.17E-09	4.16E-09	4.16E-09	4.16E-09	4.17E-09	4.16E-09	4.16E-09	4.16E-09	4.17E-09	4.16E-09	4.16E-09	4.16E-09
241-TX-115	4.17E-09	4.16E-09	4.16E-09	4.16E-09	4.17E-09	4.16E-09	4.16E-09	4.16E-09	4.17E-09	4.16E-09	4.16E-09	4.16E-09	4.17E-09	4.16E-09	4.16E-09	4.16E-09
241-TX-116	4.17E-09	4.16E-09	4.16E-09	4.16E-09	4.17E-09	4.16E-09	4.16E-09	4.16E-09	4.17E-09	4.16E-09	4.16E-09	4.16E-09	4.17E-09	4.16E-09	4.16E-09	4.16E-09
241-TX-117	4.17E-09	4.15E-09	4.15E-09	4.15E-09	4.17E-09	4.15E-09	4.15E-09	4.15E-09	4.17E-09	4.15E-09	4.15E-09	4.15E-09	4.17E-09	4.15E-09	4.15E-09	4.15E-09
241-TX-118	4.17E-09	4.16E-09	4.16E-09	4.16E-09	4.17E-09	4.16E-09	4.16E-09	4.16E-09	4.17E-09	4.16E-09	4.16E-09	4.16E-09	4.17E-09	4.16E-09	4.16E-09	4.16E-09
241-TY-101	8.38E-12	8.36E-12	8.36E-12	8.36E-12	8.38E-12	8.36E-12	8.36E-12	8.36E-12	8.38E-12	8.36E-12	8.36E-12	8.36E-12	8.38E-12	8.36E-12	8.36E-12	8.36E-12
241-TY-102	8.38E-12	8.36E-12	8.36E-12	8.36E-12	8.38E-12	8.36E-12	8.36E-12	8.36E-12	8.38E-12	8.36E-12	8.36E-12	8.36E-12	8.38E-12	8.36E-12	8.36E-12	8.36E-12
241-TY-103	2.54E-09	2.53E-09	2.53E-09	2.53E-09	2.54E-09	2.53E-09	2.53E-09	2.53E-09	2.54E-09	2.53E-09	2.53E-09	2.53E-09	2.54E-09	2.53E-09	2.53E-09	2.53E-09
241-TY-104	1.27E-12	1.27E-12	1.27E-12		1.27E-12	1.27E-12	1.27E-12	1.27E-12	1.27E-12	1.27E-12	1.27E-12	1.27E-12	1.27E-12	1.27E-12	1.27E-12	1.27E-12
241-TY-105	5.05E-06	5.04E-06	5.04E-06	5.04E-06	5.05E-06		5.04E-06	5.04E-06	5.05E-06	5.04E-06	5.04E-06	5.04E-06	5.05E-06	5.04E-06	3.33E-01	2.37E+01
241-TY-106	3.07E-08	3.06E-08	3.06E-08	3.06E-08	3.07E-08	3.06E-08	3.06E-08	3.06E-08	3.07E-08	3.06E-08	3.06E-08	3.06E-08	3.07E-08	3.06E-08	3.06E-08	2.23E-01
241-U-101	2.07E-08	2.07E-08	2.07E-08	_	2.07E-08	2.07E-08	2.07E-08	2.07E-08	2.07E-08	2.07E-08	2.07E-08	2.07E-08	2.07E-08	2.07E-08	2.07E-08	2.07E-08
241-U-102	2.13E-08	2.13E-08	2.13E-08		2.13E-08		2.13E-08	2.13E-08	2.13E-08	2.13E-08	2.13E-08	2.13E-08	2.13E-08	2.13E-08	2.13E-08	2.13E-08
241-U-103	1.79E-08	1.79E-08	1.79E-08	1.79E-08	1.79E-08		1.79E-08	1.79E-08	1.79E-08	1.79E-08	1.79E-08	1.79E-08	1.79E-08	1.79E-08	1.79E-08	1.79E-08
241-U-104	9.82E-09	9.79E-09	9.79E-09				9.79E-09	9.79E-09	9.82E-09	9.79E-09	9.79E-09	9.79E-09	9.82E-09	9.79E-09	9.79E-09	9.79E-09
241-U-105	1.77E-08	1.77E-08	1.77E-08		1.77E-08	1.77E-08	1.77E-08	1.77E-08	1.77E-08	1.77E-08	1.77E-08	1.77E-08	1.77E-08	1.77E-08	1.77E-08	1.77E-08
241-U-106	1.77E-08	1.77E-08	1.77E-08	1.77E-08	1.77E-08	1.77E-08	1.77E-08	1.77E-08	1.77E-08	1.77E-08	1.77E-08	1.77E-08	1.77E-08	1.77E-08	1.77E-08	1.77E-08
241-U-107	1.67E-08	1.66E-08	1.66E-08	1.66E-08	1.67E-08	1.66E-08	1.66E-08	1.66E-08	1.67E-08	1.66E-08	1.66E-08	1.66E-08	1.67E-08	1.66E-08	1.66E-08	1.66E-08
241-U-108	1.89E-08	1.88E-08	1.88E-08	1.88E-08	1.89E-08	1.88E-08	1.88E-08	1.88E-08	1.89E-08	1.88E-08	1.88E-08	1.88E-08	1.89E-08	1.88E-08	1.88E-08	1.88E-08
241-U-109	1.91E-08	1.91E-08	1.91E-08	1.91E-08	1.91E-08	1.91E-08	1.91E-08	1.91E-08	1.91E-08	1.91E-08	1.91E-08	1.91E-08	1.91E-08	1.91E-08	1.91E-08	1.91E-08
241-U-110	4.53E-09	4.52E-09	4.52E-09	4.52E-09	4.53E-09	4.52E-09	4.52E-09	4.52E-09	4.53E-09	4.52E-09	4.52E-09	4.52E-09	4.53E-09	4.52E-09	4.52E-09	4.52E-09
241-U-111	1.74E-08	1.73E-08	1.73E-08	1.73E-08	1.74E-08	1.73E-08	1.73E-08	1.73E-08	1.74E-08	1.73E-08	1.73E-08	1.73E-08	1.74E-08	1.73E-08	1.73E-08	1.73E-08
241-U-112	4.17E-08	4.16E-08	4.16E-08		4.17E-08	4.16E-08	4.16E-08	4.16E-08	4.17E-08	4.16E-08	4.16E-08	4.16E-08	4.17E-08	4.16E-08	4.16E-08	4.16E-08
241-U-201	1.75E-09	1.75E-09	1.75E-09		1.75E-09	1.75E-09	1.75E-09	1.75E-09	1.75E-09	1.75E-09	1.75E-09	1.75E-09	1.75E-09	1.75E-09	1.75E-09	1.75E-09
241-U-202	1.73E-09	1.72E-09					1.72E-09	1.72E-09	1.73E-09	1.72E-09	1.72E-09	1.72E-09	1.73E-09	1.72E-09	1.72E-09	1.72E-09
241-U-203	1.73E-09	1.72E-09	1.72E-09	1.72E-09	1.73E-09	1.72E-09	1.72E-09	1.72E-09	1.73E-09	1.72E-09	1.72E-09	1.72E-09	1.73E-09	1.72E-09	1.72E-09	1.72E-09

	O INITAL	ANNIJAI DISCHARGE VOI LIMES IN M	VOLUME	R M3												
Site	1944	1945	1946	1947	1948	1949	1950	1951	1952	1953	1954	1955	1956	1957	1958	1959
241-U-204	2.00E-09		2.00E-09		2.00E-09	2.00E-09	2.00E-09	2.00E-09	_	2.00E-09	2.00E-09	2.00E-09	1		2.00E-09	2.00E-09
300-224	3.39E-07	3.38E-07	3.38E-07	3.38E-07	3.39E-07	3.38E-07	3.38E-07	3.38E-07	3.39E-07	3.38E-07	3.38E-07	3.38E-07	3.39E-07	3.38E-07	3.38E-07	3.38E-07
316-1	3.06E-12	1.55E+06 2	2.39E+06	2.38E+06	2.39E+06	1.30E+06	1.20E+06	1.20E+06	1.20E+06	1.20E+06	1.20E+06	1.20E+06	1.20E+06	1.20E+06	1.20E+06	1.20E+06
316-2	2.19E-06		2.19E-06	-	2.19E-06	6.15E+05		1.20E+06	-	1.20E+06	1.20E+06		_		-	1.20E+06
316-3	2.34E-11		2.34E-11		2.34E-11	2.34E-11	2.34E-11	2.34E-11		5.99E+04	9.10E+04	9.08E+04				9.08E+04
316-5	3.08E-10	3.07E-10	3.07E-10		3.08E-10	3.07E-10	3.07E-10				3.07E-10				3.07E-10	3.07E-10
600-148			0.00E+00		0.00E+00				L.,		0.00E+00	-				0.00E+00
600-211			4.23E-09	\vdash	4.24E-09	4.23E-09	4.23E-09	4.23E-09		4.23E-09	4.23E-09	4.23E-09			4.23E-09	4.23E-09
618-11		5.60E-11	5.60E-11		1.03E-10	3.27E-10			_		3.27E-10	3.27E-10	3.27E-10		3.27E-10	3.27E-10
GTF		0.00E+00 C	0.00E+00		0.00E+00	- 1				- 1		0.00E+00	0.00E+00			0.00E+00
GTFL					0.00E+00	0.00E+00					0.00E+00		_		_	0.00E+00
ILAW-liquid	0.00E+00	0.00E+00 C		0.00E+00	0.00E+00	0.00E+00			_		0.00E+00				0.00E+00	0.00E+00
RMWSF	0.00E+00	0.00E+00 C	0.00E+00	0.00E+00	0.00E+00	0.00E+00	0.00E+00	0.00E+00	0.00E+00	0.00E+00	0.00E+00	0.00E+00	0.00E+00 (0.00E+00 (0.00E+00	0.00E+00
UPR-100-N-1	9.22E-12	9.45E-12	9.45E-12	9.45E-12	9.47E-12	9.45E-12	9.45E-12	9.45E-12	9.47E-12	9.45E-12	9.45E-12	9.45E-12	9.47E-12	9.45E-12	9.45E-12	9.45E-12
UPR-100-N-25	4.96E-15	1	5.08E-15	_	5.10E-15	5.08E-15	5.08E-15	5.08E-15	_	5.08E-15	5.08E-15	5.08E-15	_		5.08E-15	5.08E-15
UPR-100-N-30	1.69E-13	1.68E-13	1.68E-13	1.68E-13	1.68E-13	3.46E-13	1.18E-12	1.18E-12	1.19E-12	1.18E-12	1.18E-12	1.18E-12	1.19E-12	1.18E-12	1.18E-12	1.18E-12
UPR-100-N-5	2.86E-15		2.85E-15	2.85E-15	2.86E-15	5.87E-15	2.01E-14	2.01E-14	2.02E-14	2.01E-14	2.01E-14	2.01E-14	1	1	2.01E-14	2.01E-14
UPR-200-E-1	4.80E-09	4.79E-09	4.79E-09	4.79E-09	4.80E-09	4.79E-09	2.01E-07	3.35E-03	1.09E-02	3.42E-02	7.20E-02	7.20E-02	7.20E-02	7.15E-02	7.15E-02	7.15E-02
UPR-200-E-105	8.33E-04	8.31E-04	8.31E-04	8.31E-04	8.33E-04	8.31E-04	8.31E-04	8.31E-04	8.33E-04	8.31E-04	8.31E-04	4.72E+00	9.11E+00 6	6.65E+00	5.12E+00	4.54E+00
UPR-200-E-107	4.33E-05	4.32E-05	4.32E-05	_	4.33E-05	4.32E-05	4.32E-05	4.32E-05		4.32E-05	4.32E-05	4.32E-05		_	4.32E-05	4.32E-05
UPR-200-E-108	6.35E-09		6.33E-09	_	6.35E-09	6.33E-09	6.33E-09	6.33E-09		6.33E-09	6.33E-09	6.33E-09	6.35E-09		6.33E-09	6.33E-09
UPR-200-E-109	1.12E-07	1.12E-07	1.12E-07	1.12E-07	1.12E-07	1.12E-07	1.12E-07	1.12E-07	1.12E-07	1.12E-07	1.12E-07	-			1.12E-07	1.12E-07
UPR-200-E-110	4.60E-11	4.59E-11	4.59E-11	4.59E-11	4.60E-11	4.59E-11	4.59E-11	4.59E-11	4.60E-11	4.59E-11	4.59E-11	1.35E+01			1.01E+00	5.70E-01
UPR-200-E-114	0.00E+00	0.00E+00 C	0.00E+00	0.00E+00	0.00E+00	0.00E+00				0.00E+00	0.00E+00	0.00E+00				0.00E+00
UPR-200-E-115	0.00E+00	_	J.00E+00	0.00E+00	0.00E+00					-	0.00E+00	1				0.00E+00
UPR-200-E-116		1.38E-08			1.39E-08				_	1	1.38E-08	1				1.38E-08
UPR-200-E-117		0.00E+00 0.00E+00		0.00E+00	0.00E+00			- 1			0.00E+00	- 1		- 1	1	0.00E+00
UPR-200-E-119		_			0.00E+00	_			-		0.00E+00	1	_			0.00E+00
UPR-200-E-133		7.10E-08	7.10E-08		7.12E-08	7.10E-08			$\overline{}$	1	7.10E-08	_			i	7.10E-08
UPR-200-E-141	0.00E+00	0.00E+00 0.00E+00 0.00E+00	0.00E+00	0.00E+00	0.00E+00	0.00E+00		0.00E+00			0.00E+00		0.00E+00		1	0.00E+00
UPR-200-E-145	0.00E+00 0.00E+00	0.00E+00 (J.00E+00		0.00E+00	0.00E+00		0.00E+00		0.00E+00	0.00E+00		0.00E+00			0.00E+00
UPR-200-E-21	5.31E-05	5.29E-05	5.29E-05	5.29E-05	5.31E-05	5.29E-05	5.29E-05	5.29E-05	5.31E-05	5.29E-05	5.29E-05	5.29E-05			5.29E-05	5.29E-05
UPR-200-E-26	0.00E+00	0.00E+00 0.00E+00 0.00E+00		0.00E+00 0.00	0.00E+00	0.00E+00	0.00E+00	0.00E+00	_	0.00E+00	0.00E+00	_		-	_	0.00E+00
UPR-200-E-3	3.73E-07	3.72E-07	3.72E-07	3.72E-07	3.73E-07	3.72E-07	3.72E-07	3.72E-07	3.73E-07	3.72E-07	3.72E-07	3.72E-07	3.73E-07	3.72E-07	3.72E-07	3.72E-07
UPR-200-E-38	2.14E-12	2.14E-12	2.14E-12	2.14E-12	2.14E-12	2.14E-12	2.14E-12	2.14E-12	2.14E-12	2.14E-12	2.14E-12	2.14E-12			i	2.14E-12
UPR-200-E-42			0.00E+00	_ :	0.00E+00			0.00E+00		0.00E+00	0.00E+00	0.00E+00	_	_		0.00E+00
UPR-200-E-6	6.25E-10	_	6.23E-10	- 4	6.25E-10	6.23E-10	6.23E-10	6.23E-10		6.23E-10	6.23E-10	6.23E-10	_	_	6.23E-10	6.23E-10
UPR-200-E-7	8.42E-07		8.39E-07		8.42E-07	8.39E-07	8.39E-07	8.39E-07	8.42E-07	8.39E-07	8.39E-07	6.20E+00	•		9.17E-01	7.13E-01
UPR-200-E-73	9.41E-08		9.39E-08		9.41E-08	9.39E-08	9.39E-08	9.39E-08		9.39E-08	9.39E-08	9.39E-08		_	9.39E-08	9.39E-08
UPR-200-E-74	2.67E-08		2.66E-08		2.67E-08	2.66E-08	2.66E-08	2.66E-08	_	2.66E-08	2.66E-08	2.66E-08		_	2.66E-08	2.66E-08
UPR-200-E-75	1.05E-04	1.05E-04	1.05E-04	1.05E-04	1.05E-04	1.05E-04	1.05E-04	1.05E-04	1.05E-04	1.05E-04	1.05E-04	1.05E-04	1.05E-04	1.05E-04	1.05E-04	1.05E-04

	ANNUAL E	ANNUAL DISCHARGE VOLUMES IN M	VOLUME	S IN M												
Site	1944		1946	1947	1948	1949	1950	1951	1952	1953	1954	1955	1956	1957	1958	1959
UPR-200-E-77	7.43E-09		7.41E-09	7.41E-09	7.43E-09	7.41E-09	7.41E-09	7.41E-09	7.43E-09	7.41E-09	7.41E-09	7.41E-09	7.43E-09	7.41E-09	7.41E-09	7.41E-09
UPR-200-E-78	1.65E-07	1.65E-07	1.65E-07	\Box	1.65E-07	1.65E-07	1.65E-07	1.65E-07	1.65E-07	1.65E-07	1.65E-07	1.65E-07	1.65E-07	1.65E-07	1.65E-07	1.65E-07
UPR-200-E-79	9.98E-07	9.95E-07	9.95E-07	!	9.98E-07	9.95E-07	9.95E-07	9.95E-07	9.98E-07	9.95E-07	9.95E-07	9.95E-07	9.98E-07	9.95E-07	9.95E-07	9.95E-07
UPR-200-E-80	3.67E-05	3.66E-05	3.66E-05	_ [3.67E-05	3.66E-05	3.66E-05	3.66E-05	3.67E-05	3.66E-05	3.66E-05	3.66E-05	3.67E-05	3.66E-05	3.66E-05	3.66E-05
UPR-200-E-81	1.64E-03	1.64E-03	1.64E-03		1.64E-03	1.64E-03	1.64E-03	1.64E-03	1.64E-03	1.64E-03	1.64E-03	1.64E-03	1.64E-03	1.64E-03	1.64E-03	1.64E-03
UPR-200-E-82	5.17E-07	5.16E-07	5.16E-07	_	5.17E-07	5.16E-07	5.16E-07	5.16E-07	5.17E-07	5.16E-07	5.16E-07	5.16E-07	5.17E-07	5.16E-07	5.16E-07	5.16E-07
UPR-200-E-84	4.10E-08	4.09E-08	4.09E-08	_		4.09E-08	4.09E-08	4.09E-08	4.10E-08	4.09E-08	1.75E+00	1.03E+00	5.45E-01	3.44E-01	2.68E-01	1.92E-01
UPR-200-E-85	6.90E-09	6.88E-09	6.88E-09		6.90E-09	6.88E-09	6.88E-09	6.88E-09	6.90E-09	6.88E-09	6.88E-09	6.88E-09	6.90E-09	6.88E-09	6.88E-09	6.88E-09
UPR-200-E-86	1.79E-03	1.78E-03	1.78E-03		1.79E-03	1.78E-03	1.78E-03	1.78E-03	1.79E-03	1.78E-03	1.78E-03	1.78E-03	1.79E-03	1.78E-03	1.78E-03	1.78E-03
UPR-200-E-87	9.16E-06	9.14E-06	9.14E-06			9.14E-06	9.14E-06	9.14E-06	9.16E-06	9.14E-06	9.14E-06	9.14E-06	9.16E-06	9.14E-06	9.14E-06	9.14E-06
UPR-200-E-9	1.27E-05	1.26E-05	1.26E-05	_	1.27E-05	1.26E-05	1.26E-05	1.26E-05	1.27E-05	1.26E-05	1.26E-05	1.26E-05	1.27E-05	1.26E-05	1.26E-05	1.26E-05
UPR-200-W-10	3.40E-09	3.39E-09	3.39E-09	_	3.40E-09	3.39E-09	3.39E-09	3.39E-09	3.40E-09	3.39E-09	3.39E-09	3.39E-09	3.40E-09	3.39E-09	3.39E-09	3.39E-09
UPR-200-W-100	3.98E-06	3.97E-06	3.97E-06		3.98E-06	3.97E-06	3.97E-06	3.97E-06	3.98E-06	3.97E-06	3.97E-06	3.97E-06	3.98E-06	3.97E-06	3.97E-06	3.97E-06
UPR-200-W-101	6.98E-08	6.96E-08	6.96E-08		6.98E-08	6.96E-08	6.96E-08	6.96E-08	6.98E-08	6.96E-08	6.96E-08	6.96E-08	6.98E-08	6.96E-08	6.96E-08	6.96E-08
UPR-200-W-102	1.34E-07	1.34E-07	1.34E-07	_	1.34E-07	1.34E-07	1.34E-07	1.34E-07	1.34E-07	1.34E-07	1.34E-07	1.34E-07	1.34E-07	1.34E-07	1.34E-07	1.34E-07
UPR-200-W-107	1.39E-03	1.39E-03	1.39E-03	_	1.39E-03	1.39E-03	1.39E-03	1.39E-03	1.39E-03	1.39E-03	1.39E-03	1.39E-03	1.39E-03	1.39E-03	1.39E-03	7.69E-01
UPR-200-W-115	3.11E-07	3.10E-07	3.10E-07	_+	3.11E-07	3.10E-07	3.10E-07	3.10E-07	3.11E-07	3.10E-07	3.10E-07	3.10E-07	3.11E-07	3.10E-07	3.10E-07	3.10E-07
UPR-200-W-12	5.28E-09	5.27E-09	5.27E-09		5.28E-09	5.27E-09	5.27E-09	5.27E-09	5.28E-09	5.27E-09	5.27E-09	5.27E-09	5.28E-09	5.27E-09	5.27E-09	5.27E-09
UPR-200-W-127	3.73E-10	3.72E-10	3.72E-10		3.73E-10	3.72E-10	3.72E-10	3.72E-10	3.73E-10	3.72E-10	3.72E-10	3.72E-10	3.73E-10	3.72E-10	3.72E-10	3.72E-10
UPR-200-W-128	2.60E-06	2.59E-06	2.59E-06	_	2.60E-06	2.59E-06	2.59E-06	2.59E-06	2.60E-06	2.59E-06	2.59E-06	2.59E-06	2.60E-06	2.59E-06	2.59E-06	2.59E-06
UPR-200-W-129	2.13E-09	2.13E-09	2.13E-09		E-09	2.13E-09	2.13E-09	2.13E-09	2.13E-09	2.13E-09	2.13E-09	2.13E-09	2.13E-09	2.13E-09	2.13E-09	2.13E-09
UPR-200-W-13	2.24E-07	2.23E-07	2.23E-07	_	E-07	2.23E-07	2.23E-07	2.23E-07	2.24E-07	2.23E-07	2.23E-07	2.23E-07	2.24E-07	2.23E-07	2.23E-07	2.23E-07
UPR-200-W-131	3.34E-09	3.33E-09	3.33E-09			3.33E-09	3.33E-09	3.33E-09	3.34E-09	3.33E-09	3.33E-09	3.33E-09	3.34E-09	3.33E-09	3.33E-09	3.33E-09
UPR-200-W-132	1.11E-08	1.10E-08	1.10E-08	_	1.11E-08	1.10E-08	1.10E-08	1.10E-08	1.11E-08	1.10E-08	1.10E-08	1.10E-08	1.11E-08	1.10E-08	1.10E-08	1.10E-08
UPR-200-W-135	3.28E-10	_	3.27E-10	_	E-10	3.27E-10	3.27E-10		_	3.27E-10	3.27E-10	3.27E-10	3.28E-10	9.92E-08	9.16E-04	2.53E-02
UPR-200-W-138	8.63E-11	_	8.61E-11	-+	F-11	8.61E-11	8.61E-11		_	8.61E-11	8.61E-11	8.61E-11	8.63E-11	8.61E-11	8.61E-11	8.61E-11
UPR-200-W-139	2.04E-07	_	2.03E-07		E-07	2.03E-07	2.03E-07	2.03E-07	2.04E-07	2.03E-07	2.03E-07	2.03E-07	2.04E-07	2.03E-07	2.03E-07	2.03E-07
UPR-200-W-14	1.34E-08	_	1.33E-08	\rightarrow	80-1	1.33E-08	_	1.33E-08	1.34E-08	1.33E-08	1.33E-08	1.33E-08	1.34E-08	1.33E-08	1.33E-08	1.33E-08
UPR-200-W-15	2.23E-07	\perp	2.23E-07	_	E-07	2.23E-07	_		2.23E-07	2.23E-07	2.23E-07	2.23E-07	2.23E-07	2.23E-07	2.23E-07	2.23E-07
UPR-200-W-163	1.37E-05		1.37E-05	_	E-05	1.37E-05	1.37E-05		1.37E-05	1.37E-05	1.37E-05	1.37E-05	1.37E-05	1.37E-05	1.37E-05	1.37E-05
UPR-200-W-19	7.05E-10	_	7.03E-10	-+	F-10	7.03E-10	_	_	_	7.03E-10	7.03E-10	7.03E-10	7.05E-10	7.03E-10	7.03E-10	7.03E-10
UPR-200-W-2	5.98E-11	_	5.96E-11		E-11	5.96E-11	_		5.98E-11	5.96E-11	5.96E-11	5.96E-11	5.98E-11	2.94E-09	5.35E-09	5.35E-09
UPR-200-W-20	9.44E-09		9.41E-09		E-09	9.41E-09			9.44E-09	9.41E-09	9.41E-09	9.41E-09	9.44E-09	9.41E-09	9.41E-09	9.41E-09
UPR-200-W-21	4.37E-06		4.36E-06	_	90 -	4.36E-06		4.36E-06	4.37E-06	4.36E-06	4.36E-06	4.36E-06	4.37E-06	4.36E-06	4.36E-06	4.36E-06
UPR-200-W-24	4.66E-06		_	-	90-	4.65E-06	_	Ļ		4.65E-06	4.65E-06	4.65E-06	4.66E-06	4.65E-06	4.65E-06	4.65E-06
UPR-200-W-28	8.72E-07		\rightarrow		E-07	8.70E-07	8.70E-07	8.70E-07	8.72E-07	8.70E-07	8.70E-07	8.70E-07	8.72E-07	8.70E-07	8.70E-07	8.70E-07
UPR-200-W-29	4.30E-08			_	E-08		4.29E-08	4.29E-08	4.30E-08	4.29E-08	4.29E-08	4.29E-08	4.30E-08	4.29E-08	4.29E-08	4.29E-08
UPR-200-W-32	1.05E-08		1.05E-08		-08	1.05E-08	1.05E-08		1.05E-08	1.05E-08	1.05E-08	1.05E-08	1.05E-08	1.05E-08	1.18E-06	4.08E-06
UPR-200-W-33	1.85E-09				E-09			1.84E-09	1.85E-09	1.84E-09	1.84E-09	1.84E-09	1.85E-09	1.84E-09	1.84E-09	1.84E-09
UPR-200-W-35	1.13E-10		. 1		F-10					1.13E-10	1.13E-10	1.13E-10	1.13E-10	1.13E-10	1.13E-10	1.13E-10
UPR-200-W-38	2.09E-06	2.08E-06	2.08E-06	2.08E-06	2.09E-06	2.08E-06	2.08E-06	2.08E-06	2.09E-06	2.08E-06	2.08E-06	2.08E-06	2.09E-06	2.08E-06	2.08E-06	2.08E-06

	ANNUAL D	ANNUAL DISCHARGE VOLUMES IN M ³	E VOLUME	SINM								-				
Site	1944	1945	1946	1947	1948	1949	1950	1951	1952	1953	1954	1955	1956	1957	1958	1959
UPR-200-W-39	1.89E-07	1.89E-07	1.89E-07	1.89E-07 1.89E-07 1.89E-07 1.89E-07 1.89	1.89E-07	1.89E-07	1.89E-07	1.89E-07	IE-07 1.89E-07 1.89E-07 1.89E-07 1.89E-07 1.89E-07	1.89E-07	1.89E-07	1.89E-07 1.89E-07 1.89E-07 1.89E-07 1.89E-07	1.89E-07	1.89E-07	1.89E-07	1.89E-07
UPR-200-W-49	5.16E-08	5.14E-08	5.14E-08	5.16E-08 5.14E-08 5.14E-08 5.14E-08 5.16E-08	5.16E-08	5.14E-08	5.14E-08	5.14E-08	5.14E-08 5.14E-08 5.16E-08 5.14E-08 5.14E-08 5.14E-08 5.16E-08 5.14E-08	5.14E-08	5.14E-08	5.14E-08	5.16E-08	5.14E-08	5.14E-08	5.14E-08
UPR-200-W-5	3.45E-10	3.45E-10	3.45E-10	3.45E-10 3.45E-10 3.45E-10 3.45E-10 3.45E-10 3.45E-10 3.45E-10 3.45E-10 3.45E-10 3.45E-10 3.45E-10 3.45E-10 3.45E-10 3.45E-10 3.45E-10 1.51E-08 5.69E-08 5.69E-08 4.54E-05	3.45E-10	3.45E-10	3.45E-10	3.45E-10	3.45E-10	3.45E-10	3.45E-10	1.51E-08	5.70E-08	5.69E-08	4.54E-05	5.87E-05
UPR-200-W-51	1.24E-08	1.23E-08	1.23E-08	1.24E-08 1.23E-08 1.23E-08 1.23E-08 1.24	1.24E-08	1.23E-08	1.23E-08	1.23E-08	E-08 1.23E-08 1.23E-08 1.23E-08 1.24E-08 1.24E-08 1.23E-08 1.23E-08 1.23E-08 1.23E-08 1.24E-08 1.23E-08 1.23E-08 1.23E-08 1.23E-08	1.23E-08	1.23E-08	1.23E-08	1.24E-08	1.23E-08	1.23E-08	1.23E-08
UPR-200-W-59	1.24E-05	1.23E-05	1.23E-05	1.24E-05 1.23E-05 1.23E-05 1.23E-05 1.24	1.24E-05	1.23E-05	1.23E-05	1.23E-05	$ \begin{array}{cccccccccccccccccccccccccccccccccccc$	1.23E-05	1.23E-05	1.23E-05	1.24E-05	1.23E-05	1.23E-05	1.23E-05
UPR-200-W-6	7.67E-09	7.65E-09	7.65E-09	7.67E-09 7.65E-09 7.65E-09 7.65E-09 7.67	7.67E-09		7.65E-09	7.65E-09	7.65E-09 7.65E-09 7.65E-09 7.67E-09 7.67E-09 7.65E-09 7.65E-09 7.65E-09 7.67E-09 7.65E-09 7.65E-09 7.65E-09	7.65E-09	7.65E-09	7.65E-09	7.67E-09	7.65E-09	7.65E-09	7.65E-09
UPR-200-W-61	3.21E-09	3.20E-09	3.20E-09	3.21E-09 3.20E-09 3.20E-09 3.20E-09 3.21	3.21E-09	3.20E-09	3.20E-09	3.20E-09	3.20E-09 3.20E-09 3.20E-09 3.20E-09 3.21E-09 3.20E-09 3.20E-09 3.20E-09 3.21E-09 3.20E-09 3.20E-09 3.20E-09	3.20E-09	3.20E-09	3.20E-09	3.21E-09	3.20E-09	3.20E-09	3.20E-09
UPR-200-W-82	1.39E-10	1.38E-10	1.38E-10	1.39E-10 1.38E-10 1.38E-10 1.38E-10 1.39	1.39E-10	1.38E-10	1.38E-10	1.38E-10		1.38E-10	1.38E-10	1.38E-10	1.39E-10	1.38E-10	1.38E-10	1.38E-10
UPR-200-W-87	1	3.63E-10	3.63E-10	3.64E-10 3.63E-10 3.63E-10 3.63E-10 3.64	3.64E-10	3.63E-10	3.63E-10	3.63E-10	E-10 3.63E-10 3.63E-10 3.63E-10 3.64E-10 3.63E-10 3.63E-10 3.63E-10 3.63E-10 3.64E-10 3.63E-10 3.63E-10	3.63E-10	3.63E-10	3.63E-10	3.64E-10	3.63E-10	3.63E-10	3.63E-10
UPR-200-W-95		1.60E-05	1.60E-05	1.61E-05 1.60E-05 1.60E-05 1.60E-05 1.60E-05 1.61E-05 1.60E-05 1.61E-05	1.60E-05	1.60E-05	1.60E-05	1.61E-05	1.60E-05	1.60E-05	1.60E-05	1.61E-05	1.60E-05	1.60E-05	1.60E-05	
UPR-200-W-96	4.74E-08	4.72E-08	4.72E-08	4.74E-08 4.72E-08 4.72E-08 4.72E-08 4.74	4.74E-08	4.72E-08	4.72E-08	4.72E-08	E-08 4.72E-08 4.72E-08 4.72E-08 4.74E-08 4.74E-08 4.72E-08 4.72E-08 4.72E-08 4.74E-08 4.74E-08 4.72E-08 4.72E-08 4.72E-08	4.72E-08	4.72E-08	4.72E-08	4.74E-08	4.72E-08	4.72E-08	4.72E-08
UPR-200-W-97	3.95E-10	3.93E-10	3.93E-10	3.95E-10 3.93E-10 3.93E-10 3.93E-10 3.95E-10 3.95E-10 3.95E-10 3.93E-10 3.93E-10 3.93E-10 3.95E-10 3.95E-10 3.93E-10 3.93E-10 3.93E-10 3.93E-10 3.93E-10 3.93E-10	3.95E-10	3.93E-10	3.93E-10	3.93E-10	3.95E-10	3.93E-10	3.93E-10	3.93E-10	3.95E-10	3.93E-10	3.93E-10	3.93E-10
UPR-200-W-98	7.10E-10	7.08E-10	7.08E-10	7.10E-10 7.08E-10 7.08E-10 7.08E-10 7.10	7.10E-10	7.08E-10	7.08E-10	7.08E-10)E-10 7.08E-10 7.08E-10 7.08E-10 7.08E-10 7.08E-10 7.08E-10 7.08E-10 3.45E-08 5.43E-08 5.41E-08 5.41E-08 5.41E-08	7.08E-10	7.08E-10	3.45E-08	5.43E-08	5.41E-08	5.41E-08	5.41E-08
UPR-300-4	7.22E-10	7.20E-10	7.20E-10	7.22E-10 7.20E-10 7.20E-10 7.20E-10 7.22	7.22E-10	8.35E-08	4.06E-06	7.14E-05	RE-10 8.35E-08 4.06E-06 7.14E-05 1.10E-03 1.38E-02 1.49E-01 1.29E+00 1.35E+01 3.99E+01 8.22E+01 8.63E+01	1.38E-02	1.49E-01	1.29E+00	1.35E+01	3.99E+01	8.22E+01	8.63E+01
US_Ecology	0.00E+00	0.00E+00	0.00E+00	0.00E+00 0.00E+00 0.00E+00 0.00E+00 0.00E+00 0.00E+00 0.00E+00 0.00E+00 0.00E+00 0.00E+00 0.00E+00 0.00E+00 0.00E+00 0.00E+00 0.00E+00 0.00E+00 0.00E+00 0.00E+00 0.00E+00	0.00E+00	0.00E+00	0.00E+00	0.00E+00	0.00E+00	0.00E+00	0.00E+00	0.00E+00	0.00E+00	0.00E+00	0.00E+00	0.00E+00

	1960	1961	1962	1963	1964	1965	1966	1967	1968	1969	1970	1971	1972	1973	1974	1975
-	8.14E+00	8.12E+00	8.12E+00	8.12E+00	8.14E+00	8.12E+00	8.12E+00	8.12E+00	8.14E+00	8.12E+00	8.12E+00	8.12E+00	8.14E+00	8.12	8.12E+00	8.12E+00
-	1.47E+01	1.18E+01	8.37E+00	7.83E+00	7.29E+00	5.73E+00	5.73E+00	5.73E+00	5.39E+00	4.78E+00	4.78E+00	4.78E+00	4.79E+00	4.78E+00	4.60E+00	4.45E+00
	3.73E-03	1.04E-02	2.73E-02	6.87E-02	1.71E-01	4.15E-01	9.83E-01	2.17E+00	4.22E+00	6.86E+00	9.49E+00	1.16E+01	1.31E+01	1.40E+01	1.46E+01	1.49E+01
-	1.69E-05	7.49E-05	2.69E-04	8.35E-04	2.37E-03	6.21E-03	1.57E-02	3.87E-02	9.52E-02	2.26E-01	5.00E-01	9.70E-01	1.59E+00	2.20E+00	2.69E+00	3.02E+00
-	4.37E-04	1.22E-03	3.20E-03	8.04E-03	2.00E-02	4.85E-02		2.53E-01		8.03E-01	1.11E+00	1.36E+00	1.53E+00	1.64E+00	1.70E+00	1.74E+00
			_		6.76E-01	1.64E+00	3.89E+00	8.57E+00	1.67E+01	2.72E+01	3.76E+01	4.59E+01	5.18E+01	5.53E+01	5.76E+01	5.90E+01
	_		-	$\overline{}$	2.60E+01	2.60E+01	\vdash	2.59E+01	2.60E+01	2.60E+01	2.60E+01	2.59E+01	2.60E+01	2.60E+01	2.60E+01	2.59E+01
	-	-	_	-	2.51E+01	2.50E+01	9.34E-01	1.39E-01	8.54E-02	7.18E-02	6.58E-02	6.34E-02	6.21E-02	6.19E-02	6.13E-02	6.11E-02
			-		7.93E+01	7.91E+01	7.91E+01	7.91E+01	7.93E+01	7.91E+01	7.91E+01	7.91E+01	7.93E+01	7.91E+01	7.91E+01	7.91E+01
	2.51E+01	2.50E+01	2.50E+01	2.50E+01	2.51E+01	2.50E+01	3.79E-01	4.94E-02	2.99E-02	2.50E-02	2.28E-02	2.20E-02	2.15E-02	2.14E-02	2.12E-02	2.11E-02
	=	-		2.50E+01	2.51E+01	2.50E+01	5.31E-01	7.17E-02	4.36E-02	3.65E-02	3.34E-02	3.21E-02	3.14E-02	3.14E-02	3.10E-02	3.09E-02
	2.51E+01	2.50E+01	2.50E+01	2.49E+01	2.51E+01	2.50E+01	2.44E-01	2.69E-02	1.84E-02	1.62E-02	1.50E-02	1.49E-02	1.46E-02	1.46E-02	1.46E-02	1.45E-02
	5.72E-04	2.06E-03	6.48E-03	1.85E-02	5.06E-02	1.32E-01	3.37E-01	8.15E-01	1.80E+00	3.41E+00	5.57E+00	7.90E+00	1.01E+01	1.17E+01	1.29E+01	1.37E+01
Ε.	1.83E+01	1.82E+01	1.82E+01	1.82E+01	1.83E+01	1.82E+01	1.82E+01	1.82E+01	1.83E+01	1.82E+01	1.82E+01	1.82E+01	1.83E+01	1.82E+01	2.89E+00	9.68E-01
	2.02E-06	2.01E-06	2.01E-06	1.24E-05	1.98E-02	2.39E-01	2.96E-01	2.99E-01	3.00E-01	2.99E-01	2.99E-01	2.99E-01	3.00E-01	2.99E-01	2.99E-01	2.99E-01
	9.96E-11	9.93E-11	9.90E-11	9.81E-11	0.00E+00	0.00E+00	0.00E+00	0.00E+00	0.00E+00	0.00E+00	0.00E+00	0.00E+00	0.00E+00	0.00E+00	0.00E+00	0.00E+00
	1.47E+02	1.47E+02	1.12E+02	1.06E+02	1.06E+02	1.06E+02	9.49E+01	8.81E+01	8.83E+01	8.81E+01	8.81E+01	8.81E+01	8.68E+01	8.22E+01	8.22E+01	8.22E+01
	1.28E+00	1.14E+00	1.14E+00	1.14E+00	1.15E+00	1.14E+00	1.14E+00	1.13E+00	1.10E+00	1.09E+00	1.09E+00	1.09E+00	1.10E+00	1.09E+00	1.09E+00	1.09E+00
	4.07E-01	4.06E-01	4.06E-01	4.04E-01	3.85E-01	3.84E-01	3.84E-01	3.84E-01	3.85E-01	3.84E-01	3.72E-01	3.69E-01	3.70E-01	3.69E-01	3.69E-01	3.69E-01
	2.52E+01	2.51E+01	2.51E+01	2.50E+01	2.52E+01	2.51E+01	2.51E+01	2.50E+01	2.51E+01	4.02E+00	1.34E+00	6.05E-01	5.27E-01	2.61E-01	2.61E-01	2.39E-01
	_	5.27E+02			5.28E+02	5.27E+02	5.27E+02	5.26E+02	5.27E+02	5.48E+01	1.60E+01	7.34E+00	4.65E+00	3.47E+00	2.94E+00	1.95E+00
		1.67E-01	1.67E-01	1.67E-01	1.67E-01	1.35E-01	1.34E-01	1.34E-01	1.34E-01	1.34E-01	1.34E-01	1.27E-01	1.23E-01	1.23E-01	1.23E-01	1.23E-01
		1.57E+05	4.14E+05 1.56E+05	1 1	3.02E+05	4.16E+05	4.82E+04	7.33E+04	7.64E+04	7.60E+04	1.02E+04	3.27E+03	1.38E+03	1.21E+03	6.16E+02	6.16E+02
	4.19E+02		4.18E+02	4.17E+02	4.19E+02	4.18E+02	4.18E+02	4.17E+02	4.19E+02	4.17E+02	6.01E+01	1.85E+01	9.62E+00	4.99E+00	4.60E+00	3.13E+00
		4.18E+02		4.16E+02	4.19E+02	4.18E+02	4.18E+02	4.16E+02	4.19E+02	4.17E+02	3.22E+01	8.76E+00	4.01E+00	2.39E+00	1.87E+00	1.50E+00
	_				2.21E+00	2.21E+00		2.21E+00	2.21E+00	2.21E+00	2.00E+00	1.95E+00	1.96E+00	1.95E+00	1.95E+00	1.95E+00
	_			_	5.36E+02	5.34E+02	5.34E+02	5.33E+02	8.07E+01	2.51E+01	1.17E+01	7.10E+00	5.48E+00	4.42E+00	3.00E+00	3.00E+00
	_		3.57E+02		3.39E+02	2.50E+02		2.50E+02	2.51E+02	2.50E+02	2.50E+02	2.15E+02	2.13E+02	2.13E+02	2.13E+02	2.13E+02
	_		6.71E+00		6.15E+00	4.67E+00		4.67E+00	4.68E+00	4.11E+00	3.80E+00	3.80E+00	3.81E+00	3.80E+00	3.80E+00	3.80E+00
	-	_	_		8.13E+03	8.10E+03	3.29E+03	1.68E+03	9.81E+02	9.01E+02	5.96E+02	5.96E+02	5.69E+02	4.73E+02	4.73E+02	4.73E+02
			$\overline{}$	2.22E+01	2.23E+01	2.22E+01	1.06E+00	2.95E-01	1.43E-01	1.19E-01	6.81E-02	6.53E-02	6.42E-02	4.69E-02	4.69E-02	4.69E-02
_	1.55E+01	1.54E+01	1.54E+01	1.54E+01	1.55E+01	1.54E+01	8.23E-01	2.35E-01	1.11E-01	9.57E-02	5.28E-02	5.25E-02	5.05E-02	3.77E-02	3.77E-02	3.77E-02
		2.49E+02		2.49E+02	2.34E+02	2.25E+02	2.25E+02	2.25E+02	2.26E+02	2.25E+02	2.20E+02	2.20E+02	2.20E+02	2.20E+02	2.20E+02	2.20E+02
	1.34E+01	1.31E+01	1.31E+01	1.31E+01	1.29E+01	1.23E+01	1.23E+01	1.23E+01	1.23E+01	1.23E+01	1.23E+01	1.22E+01	1.22E+01	1.21E+01	1.21E+01	1.21E+01
	3.86E-01	3.85E-01	3.85E-01	3.85E-01	3.72E-01	3.71E-01	3.71E-01	3.71E-01	3.72E-01	3.71E-01	3.69E-01	3.68E-01	3.69E-01	3.68E-01	3.68E-01	3.68E-01
	5.44E+01	7.97E+01	9.75E+01	1.08E+02	1.13E+02	1.16E+02	1.16E+02	1.15E+02	1.14E+02	1.13E+02	1.12E+02	1.12E+02	1.12E+02	1.12E+02	1.12E+02	1.12E+02
	4.72E+02	4.57E+02	4.57E+02	4.57E+02	4.56E+02	4.54E+02	4.54E+02	4.54E+02	4.55E+02	4.54E+02	4.53E+02	4.53E+02	4.54E+02	4.53E+02	4.53E+02	4.53E+02
	4.64E+04	4.62E+04	4.62E+04	4.61E+04	4.64E+04	4.62E+04	4.50E+02	5.00E+01	3.39E+01	2.94E+01	2.80E+01	2.74E+01	2.72E+01	2.69E+01	2.69E+01	2.69E+01
	2.51E+01	2.50E+01	2.50E+01	2.50E+01	2.51E+01	2.50E+01	5.24E-01	6.52E-02	4.22E-02	3.49E-02	3.20E-02	3.13E-02	3.08E-02	3.03E-02	3.03E-02	3.02E-02
	-				8.04E+03	8.01E+03	3.07E+03	1.62E+03	1.10E+03	1.04E+03	8.80E+02		8.74E+02	8.42E+02		8.42E+02
Г	2 01F+07	1 RSE+07	1 R2F+07	1 825+07	1 70E±07	1 0552107	1 01 1107	4 045 .07	1 045,07	1 000	10. 110 1	10.11.	LIL		10.101	1000

Site	1960	\rightarrow	1962	1963	1964	1965	1966	1967	1968	1969	1970	1971	1972	1973	1974	1975
116-KE-1	4.89E+01	4.88E+01	4.88E+01	4.87E+01	4.89E+01	4.88E+01	4.88E+01	4.87E+01	4.89E+01	4.88E+01	4.88E+01	4.87E+01	3.04E+01	1.78E+01	9.83E+00	8.96E+00
116-KE-2	1.77E+02	1.76E+02	1.76E+02	1.76E+02 1.76E+02	1.77E+02	1.76E+02	1.76E+02	1.76E+02	1.77E+02	1.76E+02	1.76E+02	1.76E+02	2.50E+01	7.74E+00	3.46E+00	2.22E+00
116-KE-3	1.93E+01	2.41E+01	3.58E+01	6.22E+01	1.21E+02	2.42E+02	4.74E+02	8.53E+02	1.37E+03	1.92E+03	2.42E+03	2.82E+03	3.14E+03	3.32E+03	3.49E+03	3.52E+03
116-KW-2	1.73E+01	1.84E+01	2.11E+01	2.71E+01	4.06E+01	6.82E+01	1.21E+02	2.08E+02	3.25E+02	4.51E+02	5.66E+02	6.52E+02	7.16E+02	7.72E+02	7.80E+02	8.18E+02
116-N-1	3.76E-10	3.75E-10	3.75E-10	3.43E+06	3.65E+06	3.64E+06	3.64E+06	3.63E+06	3.65E+06	3.64E+06	3.64E+06	3.63E+06	3.65E+06	3.64E+06	3.64E+06	3.63E+06
116-N-3	4.72E-10	4.71E-10	4.71E-10	4.71E-10	4.72E-10	4.71E-10	4.71E-10	4.71E-10	4.72E-10	4.71E-10	4.71E-10	4.71E-10	4.72E-10	4.71E-10	4.71E-10	4.71E-10
116-N-4	2.06E-07	2.06E-07	2.06E-07	8.23E+05	1.68E+04	1.39E+03	6.93E+02	4.43E+02	3.47E+02	2.89E+02	2.53E+02	2.07E+02	2.08E+02	2.02E+02	1.70E+02	1.70E+02
118-B-6	8.44E-03	1.87E-02	3.76E-02	6.63E-02	1.02E-01	1.35E-01	1.63E-01	1.82E-01	1.95E-01	2.03E-01	2.07E-01	2.10E-01	2.13E-01	2.13E-01	2.14E-01	2.15E-01
118-B-7	1.52E-03	3.61E-03	8.05E-03	1.63E-02	2.90E-02	4.43E-02	5.92E-02	7.12E-02	7.99E-02	8.52E-02	8.86E-02	9.07E-02	9.23E-02	9.28E-02	9.34E-02	9.37E-02
118-B-8	0.00E+00			0.00E+00 0.00E+00	0.00E+00	0.00E+00	0.00E+00	0.00E+00	0.00E+00	0.00E+00	0.00E+00	0.00E+00	0.00E+00	0.00E+00	0.00E+00	0.00E+00
118-C-1	7.25E-01	1.91E+00	4.78E+00 1.13E+01	1.13E+01	2.53E+01	5.10E+01	9.02E+01	1.38E+02	1.85E+02	2.22E+02	2.48E+02	2.65E+02	2.76E+02	2.82E+02	2.86E+02	2.89E+02
118-C-3	0.00E+00	0.00E+00	0.00E+00	0.00E+00	0.00E+00	0.00E+00	0.00E+00	0.00E+00	0.00E+00	0.00E+00	0.00E+00	0.00E+00	0.00E+00	0.00E+00	0.00E+00	0.00E+00
118-C-4	2.62E-01	5.00E-01	7.79E-01	1.03E+00	1.20E+00	1.31E+00	1.37E+00	1.40E+00	1.42E+00	1.42E+00	1.43E+00	1.43E+00	1.44E+00	1.43E+00	1.43E+00	1.43E+00
118-D-2	5.72E+00	1.39E+01	3.29E+01	7.25E+01	1.41E+02	2.29E+02	3.17E+02	3.88E+02	4.38E+02	4.68E+02	4.87E+02	4.98E+02	5.07E+02	5.10E+02	5.13E+02	5.15E+02
118-D-3	1.69E-03	7.52E-03	2.70E-02	8.38E-02	2.38E-01	6.23E-01	1.57E+00	3.88E+00	9.55E+00	2.26E+01	5.02E+01	9.74E+01	1.60E+02	2.21E+02	2.70E+02	3.03E+02
118-D-4	4.16E-02	1.16E-01	3.05E-01	7.66E-01	1.91E+00	4.63E+00	1.10E+01	2.42E+01	4.71E+01	7.65E+01	1.06E+02	1.29E+02	1.46E+02	1.56E+02	1.62E+02	1.66E+02
118-DR-2	0.00E+00	0.00E+00	0.00E+00	0.00E+00	0.00E+00	0.00E+00	0.00E+00	0.00E+00	0.00E+00 0.00E+00	0.00E+00	0.00E+00	0.00E+00	0.00E+00	0.00E+00	0.00E+00	0.00E+00
118-F-1	8.20E+00	2.08E+01	4.22E+01 6.66E+01	6.66E+01	8.62E+01	9.79E+01	1.04E+02	1.08E+02	1.10E+02	1.10E+02	1.11E+02	1.11E+02	1.11E+02	1.11E+02	1.11E+02	1.11E+02
118-F-4	3.25E-01	3.45E-01	3.56E-01	3.62E-01	3.66E-01	3.66E-01	3.67E-01	3.67E-01	3.69E-01	3.68E-01	3.68E-01	3.68E-01	3.69E-01	3.68E-01	3.68E-01	3.68E-01
118-F-8	0.00E+00	0.00E+00	0.00E+00	0.00E+00 0.00E+00	0.00E+00	0.00E+00	0.00E+00	0.00E+00	0.00E+00	0.00E+00	0.00E+00	0.00E+00	0.00E+00	0.00E+00	0.00E+00	0.00E+00
118-H-1	1.22E+03	1.22E+03	1.22E+03	1.22E+03	1.22E+03	1.22E+03	1.22E+03	1.22E+03	1.22E+03	1.22E+03	1.22E+03	1.22E+03	1.22E+03	1.22E+03	1.22E+03	1.22E+03
118-H-6	0.00E+00	0.00E+00		0.00E+00 0.00E+00	0.00E+00	0.00E+00	0.00E+00	0.00E+00	0.00E+00	0.00E+00	0.00E+00	0.00E+00	0.00E+00	0.00E+00	0.00E+00	0.00E+00
118-K-1			3.53E+00	9.19E+00	2.35E+01	5.67E+01	1.24E+02	2.34E+02	3.83E+02	5.42E+02	6.87E+02		8.86E+02		9.75E+02	9.98E+02
118-KE-1				0.00E+00 0.00E+00	0.00E+00	$\overline{}$	0.00E+00	0.00E+00	0.00E+00	0.00E+00	0.00E+00			0.00E+00	0.00E+00	0.00E+00
118-KW-1	0.00E+00	0.00E+00	- 1	0.00E+00	0.00E+00	0.00E+00	0.00E+00	0.00E+00	0.00E+00	0.00E+00	0.00E+00				0.00E+00	0.00E+00
118-KW-2	1.21E-04	5.34E-04	2.07E-03		2.45E-02	7.27E-02	1.82E-01	3.68E-01	6.14E-01	8.59E-01	1.06E+00	1.21E+00	1.31E+00	1.36E+00	1.39E+00	1.41E+00
200-E-100	4.40E+00		4.38E+00	4.37E+00	4.40E+00	4.39E+00	4.39E+00	4.37E+00	4.40E+00	4.38E+00	4.38E+00		4.39E+00	-	4.39E+00	4.38E+00
200-E-102	1.02E+02	5.30E+01	3.14E+01 2.49E+01	2.49E+01	1.81E+01	1.74E+01	1.05E+01		1.05E+01	8.39E+00	6.22E+00	6.22E+00		6.22E+00	5.99E+00	3.82E+00
200-E-103	0.00E+00	0.00E+00	0.00E+00 0.00E+00 0.00E+00	0.00E+00	0.00E+00	0.00E+00	0.00E+00		0.00E+00	0.00E+00	0.00E+00	0.00E+00		0.00E+00	0.00E+00	0.00E+00
200-E-107	0.00E+00	0.00E+00		_	0.00E+00	0.00E+00	0.00E+00	0.00E+00	0.00E+00	0.00E+00	0.00E+00	0.00E+00	0.00E+00	0.00E+00	0.00E+00	0.00E+00
200-E-25	1.19E-08	1.19E-08	1.19E-08	1.19E-08	1.19E-08	1.19E-08	1.19E-08	1.19E-08	1.19E-08	1.19E-08	1.19E-08	1.19E-08	2.47E+00	3.66E+00	3.66E+00	3.65E+00
200-E-28	2.70E-10			2.69E-10	2.70E-10	2.69E-10	2.69E-10	2.69E-10	2.70E-10	2.69E-10	2.69E-10		2.70E-10	2.69E-10	2.69E-10	2.69E-10
200-E-41	0.00E+00			0.00E+00	0.00E+00	0.00E+00	0.00E+00	0.00E+00	0.00E+00	0.00E+00	0.00E+00	_	0.00E+00	0.00E+00	0.00E+00	0.00E+00
200-E-54	4.57E-07		4.56E-07	4.56E-07	4.57E-07	4.56E-07	4.56E-07	4.56E-07	4.57E-07	4.56E-07	4.56E-07	4.56E-07	4.57E-07	4.56E-07	4.56E-07	4.56E-07
200-E-55	4.39E+00	4.38E+00	4.38E+00	4.37E+00	4.38E+00	4.37E+00	4.37E+00	4.37E+00	4.39E+00	4.40E+00	4.47E+00	4.48E+00	4.49E+00	4.48E+00	4.49E+00	4.49E+00
200-E-56	8.41E+00	7.11E+00	5.08E+00	3.89E+00	3.12E+00	2.78E+00	2.28E+00	1.91E+00	1.92E+00	1.66E+00	1.29E+00	1.29E+00	1.29E+00	1.29E+00	1.02E+00	8.69E-01
200-E-57	6.49E+00		1 1		1.78E+00	1.63E+00	1.63E+00	1.12E+00	9.91E-01	9.88E-01	9.88E-01	9.23E-01	6.12E-01	6.10E-01	6.10E-01	6.10E-01
200-E-60	4.09E-13	4.08E-13	4.08E-13	4.08E-13	4.09E-13	4.08E-13	4.08E-13	4.08E-13	4.09E-13	4.08E-13	4.08E-13			4.08E-13	4.08E-13	4.08E-13
200-E-61	0.00E+00		0.00E+00		0.00E+00	0.00E+00	0.00E+00	0.00E+00		0.00E+00	0.00E+00	0.00E+00	0.00E+00	0.00E+00	0.00E+00	0.00E+00
200-E-62	0.00E+00			0.00E+00	0.00E+00				0.00E+00	0.00E+00	0.00E+00	0.00E+00 0.00E+00 0.00E+00	0.00E+00	0.00E+00		0.00E+00
200-E-63	0.00E+00	0.00E+00 0.00E+00		0.00E+00 0.00E+00	0.00E+00	0.00E+00	0.00E+00		0.00E+00 0.00E+00	0.00E+00	0.00E+00	0.00E+00 0.00E+00 0.00E+00 0.00E+00	0.00E+00	0.00E+00	0.00E+00	0.00E+00

Site	1960	1961	$\overline{}$	1963	1964	1965	1966	1967	1968	1969	1970	1971	1972	1973	1974	1975
200-E-64	0.00E+00	0.00E+00	0.00E+00	0.00E+00	0.00E+00	0.00E+00	0.00E+00	0.00E+00	0.00E+00 0.00E+00	0.00E+00	0.00E+00	0.00E+00	0.00E+00	0.00E+00	0.00E+00	0.00E+00
200-E-65	4.16E-07	4.15E-07	4.15E-07	4.15E-07	4.16E-07	4.15E-07	4.15E-07	4.15E-07	4.16E-07	4.15E-07	4.15E-07	4.15E-07	4.16E-07	4.15E-07	4.15E-07	4.15E-07
200-E-67	0.00E+00	0.00E+00	0.00E+00	0.00E+00	0.00E+00	0.00E+00	0.00E+00	0.00E+00	0.00E+00	0.00E+00	0.00E+00	0.00E+00	0.00E+00	0.00E+00	0.00E+00	0.00E+00
200-E-68	4.16E-07	4.15E-07	4.15E-07	4.15E-07	4.16E-07	4.15E-07	4.15E-07	4.15E-07	4.16E-07	4.15E-07	4.15E-07	4.15E-07	4.16E-07	4.15E-07	4.15E-07	4.15E-07
200-E-69	0.00E+00	0.00E+00	0.00E+00	0.00E+00	0.00E+00	0.00E+00	0.00E+00	0.00E+00	0.00E+00	0.00E+00	0.00E+00	0.00E+00	0.00E+00	0.00E+00	0.00E+00	0.00E+00
200-E-70	3.41E-05	3.40E-05	3.40E-05	3.40E-05	3.41E-05	3.40E-05	3.40E-05	3.40E-05	3.41E-05	3.40E-05	3.40E-05	3.40E-05	3.41E-05	3.40E-05	3.40E-05	3.40E-05
200-E-71	2.64E-05	2.63E-05	2.63E-05	2.63E-05	2.64E-05	2.63E-05	2.63E-05	2.63E-05	2.64E-05	2.63E-05	2.63E-05	2.63E-05	2.64E-05	2.63E-05	2.63E-05	2.63E-05
200-E-72	3.41E-05	3.40E-05	3.40E-05	3.40E-05	3.41E-05	3.40E-05	3.40E-05	3.40E-05	3.41E-05	3.40E-05	3.40E-05	3.40E-05	3.41E-05	3.40E-05	3.40E-05	3.40E-05
200-E-73	5.86E-07	5.84E-07	5.84E-07	5.84E-07	5.86E-07	5.84E-07	5.84E-07	5.84E-07	5.86E-07	5.84E-07	5.84E-07	5.84E-07	5.86E-07	5.84E-07	5.84E-07	5.84E-07
200-E-74	3.41E-05	3.40E-05	3.40E-05	3.40E-05	3.41E-05	3.40E-05	3.40E-05	3.40E-05	3.41E-05	3.40E-05	3.40E-05	3.40E-05	3.41E-05	3.40E-05	3.40E-05	3.40E-05
200-E-75	3.41E-05	3.40E-05		3.40E-05	3.41E-05	3.40E-05	3.40E-05	3.40E-05	3.41E-05	3.40E-05	3.40E-05	3.40E-05	3.41E-05	3.40E-05	3.40E-05	3.40E-05
200-E-76	0.00E+00	0.00E+00	0.00E+00	0.00E+00	0.00E+00	0.00E+00	0.00E+00	0.00E+00	0.00E+00	0.00E+00	0.00E+00	0.00E+00	0.00E+00	0.00E+00	0.00E+00	0.00E+00
200-E-77	0.00E+00	_	0.00E+00	0.00E+00	0.00E+00	0.00E+00	0.00E+00	0.00E+00	0.00E+00	0.00E+00	0.00E+00	0.00E+00	0.00E+00 0.00E+00		0.00E+00	0.00E+00
200-E-78	0.00E+00	0.00E+00	0.00E+00	0.00E+00	0.00E+00	0.00E+00	0.00E+00	0.00E+00	0.00E+00 0.00E+00	0.00E+00	0.00E+00	0.00E+00	0.00E+00	_		0.00E+00
200-E-79	0.00E+00	0.00E+00	0.00E+00	0.00E+00	0.00E+00	0.00E+00	0.00E+00	0.00E+00	0.00E+00	0.00E+00	0.00E+00	0.00E+00	0.00E+00	0.00E+00	0.00E+00	0.00E+00
200-E-80	0.00E+00	0.00E+00	0.00E+00	0.00E+00	0.00E+00	0.00E+00	0.00E+00	0.00E+00	0.00E+00	0.00E+00	0.00E+00	0.00E+00		0.00E+00	0.00E+00	0.00E+00
200-E-81	0.00E+00	0.00E+00	0.00E+00	0.00E+00	0.00E+00	0.00E+00	0.00E+00	0.00E+00		0.00E+00	0.00E+00	0.00E+00		-	0.00E+00	0.00E+00
200-E-82	0.00E+00	0.00E+00	0.00E+00 0.00E+00		0.00E+00	0.00E+00	0.00E+00	0.00E+00	0.00E+00 0.00E+00 0.00E+00	0.00E+00	0.00E+00	0.00E+00	4	0.00E+00	0.00E+00	0.00E+00
200-E-84	9.44E-07	9.42E-07	9.42E-07	9.42E-07	9.44E-07	9.42E-07	9.42E-07	9.42E-07	9.44E-07	9.42E-07	9.42E-07	9.42E-07	9.44E-07	9.42E-07	9.42E-07	9.42E-07
200-E-85	0.00E+00	_			0.00E+00	0.00E+00	0.00E+00	0.00E+00	0.00E+00	0.00E+00	0.00E+00	0.00E+00	0.00E+00	0.00E+00	0.00E+00	0.00E+00
200-E-88	6.55E-04	6.53E-04	6.53E-04		6.55E-04	6.53E-04	6.53E-04	6.53E-04	6.55E-04	6.53E-04	6.53E-04	6.53E-04	6.55E-04	6.53E-04	6.53E-04	6.53E-04
200-E-89	1.01E-03	1.01E-03	1.01E-03		1.01E-03	1.01E-03	1.01E-03	1.01E-03	1.01E-03	1.01E-03	1.01E-03	1.01E-03	1.01E-03	1.01E-03	1.01E-03	1.01E-03
200-E-90	8.26E-04	8.23E-04	8.23E-04		8.26E-04	8.23E-04	8.23E-04	8.23E-04	8.26E-04	8.23E-04	8.23E-04	8.23E-04	8.26E-04	8.23E-04	8.23E-04	8.23E-04
200-E-91	2.29E-05	2.29E-05	2.29E-05		2.29E-05	2.29E-05	2.29E-05	2.29E-05	2.29E-05	2.29E-05	2.29E-05	2.29E-05	2.29E-05	2.29E-05	2.29E-05	2.29E-05
200-E-92	1.84E-03	1.84E-03	1.84E-03	1.84E-03	1.84E-03	1.84E-03	1.84E-03	1.84E-03	1.84E-03	1.84E-03	1.84E-03	1.84E-03	1.84E-03	1.84E-03	1.84E-03	1.84E-03
200-E-93	1.04E-03	1.04E-03		_	1.04E-03	1.04E-03	1.04E-03	1.04E-03	1.04E-03	1.04E-03	1.04E-03	1.04E-03	1.04E-03	1.04E-03	1.04E-03	1.04E-03
200-E-94	6.55E-04	_	_	- 1	6.55E-04	6.53E-04	6.53E-04	6.53E-04	6.55E-04	6.53E-04	6.53E-04	6.53E-04	6.55E-04	6.53E-04	6.53E-04	6.53E-04
200-E-95		_	1		4.39E+00								4.40E+00	4.38E+00	4.38E+00	4.37E+00
200-E-97		_	- 3		4.40E+00	-				_	4.38E+00			1	4.39E+00	4.37E+00
200-E-98			- 1		3.70E+00			3.69E+00	3.70E+00	3.69E+00	3.69E+00	3.69E+00	3.70E+00	_	3.69E+00	3.69E+00
200-E-99			٠. ا		4.43E+00	\rightarrow		4.42E+00			4.42E+00	4.42E+00	4.42E+00	4.42E+00	4.42E+00	4.42E+00
200-W-22	2.24E-06	2.24E-06	. !		2.24E-06	2.24E-06	2.24E-06	2.24E-06	2.24E-06	2.24E-06	2.24E-06	2.24E-06	2.24E-06	2.24E-06	2.24E-06	2.24E-06
200-W-42	\rightarrow		2.03E-05	2.03E-05	2.03E-05	2.03E-05	2.03E-05	2.03E-05	2.03E-05	2.03E-05	2.03E-05	2.03E-05	2.03E-05	2.03E-05	2.03E-05	2.03E-05
200-W-52	_	_			1.92E+02		1.07E+02	1.07E+02	1.07E+02	1.07E+02	9.37E+01	6.30E+01	6.32E+01	6.30E+01	6.30E+01	6.30E+01
200-W-9	1.66E-11		1		1.66E-11	1.65E-11	1.65E-11	1.65E-11	1.66E-11	1.65E-11	1.65E-11	1.65E-11	1.66E-11	1.65E-11	1,65E-11	1.65E-11
2101-M-POND	2.60E+04	- 1	- 1		2.60E+04		2.60E+04	2.59E+04	2.60E+04	2.60E+04	2.60E+04		2.60E+04	2.60E+04	2.60E+04	2.59E+04
216-A-10	- 1		- 1		3.76E+05	4.23E+05	2.90E+05	3.10E+05	2.61E+05	1.32E+05	6.61E+04	6.22E+04	4.42E+04	2.19E+04	1.21E+04	7.48E+03
216-A-11					5.91E+00	5.90E+00		5.89E+00	5.91E+00	5.90E+00	5.90E+00	5.89E+00	5.90E+00	2.46E+00	1.10E+00	6.65E-01
216-A-12	5.58E+00				5.58E+00	\vdash	_	5.56E+00	5.58E+00	5.57E+00	5.57E+00	5.56E+00	5.57E+00	2.30E+00	1.11E+00	5.29E-01
216-A-13	1.08E-02			_	8.89E-01			3.29E-01	2.86E-01	1.93E-01	1.93E-01	1.89E-01	1.13E-01	1.13E-01	1.13E-01	1.13E-01
216-A-14	6.90E-07	6.88E-07	6.88E-07	6.88E-07	6.90E-07	6.88E-07	6.88E-07	6.88E-07	6.90E-07	6.88E-07	6.88E-07	6.88E-07	6.90E-07	6.88E-07	6.88E-07	6.88E-07

	1975	8.27E+00	5.15E-01	4.76E-01	4.82E+00	4.64E+00	5.44E+01	2.06E-04	3.54E-05	1.58E+03	3.92E+06	2.13E-06	2.17E-06	9.93E+01	1.26E-03	8.94E+00	7.55E+04	0.00E+00	0.00E+00	0.00E+00	1.2/E-UZ 6.11E±03	2 41F-05	4.31E-03	0.00E+00	3.67E+00	0.00E+00	0.00E+00	4.33E-03	4.53E+03	2.68E+00	1.05E+04	9.72E+02	2.58E+01	2.05E-05	8.29E+00	1.63E+03	6.89E-01	4.38E+02	725
	1974		₩	4.90E-01 4	4.82E+00 4.	4.68E+00 4.	-1	2.06E-04 2		Ľ	2.10E+06 3.	_	2.17E-06 2	-	_						1.2/E-02 1	_		0.00E+00 0.	-		0.00E+00 0.			+_		\rightarrow	2.93E+01 2.			\rightarrow		1.9/E+UZ Z.	
	1973	+-	+-	⊢			\rightarrow			1		L_											ш.								-		-+		- 1	_		_	_
		9.02	0 8.07E-01	0 9.07E-01	J 4.82E+00	J 7.20E+00		3 22E 05		1	7 2.03E+06	3 2.13E-06	3 2.17E-06			- 1	1		- 1	- ⊦	1.2/E-02			0.00E+00	\rightarrow		0.00E+00			_		3 1.24E+03	1 4.17E+01		_	_		1.43E+02	
	1972	5.58E+02	1.28E+00	1.01E+00	5.18E+00	7.22E+00	9.36E+01	2.0/E-04	3.55E-05	3.16E+03	1.27E+07	2.14E-06	2.18E-06	3.82E+02	1.27E-03	1.45E+01	2.28E+05	0.00E+00	0.00E+00	0.00E+00	1.28E-02	2.10L.07	4.32E-03	0.00E+00	5.98E+00	0.00E+00	0.00E+00	1 18E+03	1.52E+04	4.60E+00	1.58E+04	1,26E+03	4.18E+01	2.05E-05	8.31E+00	3.02E+04	6.91E-01	1.43E+02	
	1971	5.55E+02	2.22E+00	1.73E+00	7.05E+00	7.20E+00	1.16E+02	2.06E-04	3.54E-05	4.64E+03	1.60E+07	2.13E-06	2.17E-06	6.70E+02	1.26E-03	1.76E+01	1.96E+05	0.00E+00	0.00E+00	0.00E+00	1.27E-UZ	2.41E-05	4.31E-03	0.00E+00	5.96E+00	0.00E+00	0.00E+00	1 20E+03	2.58E+04	4.99E+00	1.69E+04	1.46E+03	4.17E+01	2.05E-05	8.29E+00	3.17E+04	6.89E-01	8 OFF 04	- NOOL-0-
	1970		4.40E+00 2	2.87E+00 1		\vdash	\rightarrow	2.06E-04		6.24E+03 4	1.03E+07 1	2.13E-06									1.2/E-UZ		1		ii		0.00E+00			1						\rightarrow	6.89E-01 (-	
	1969	1	8.74E+00 4.4	4.32E+00 2.8			\rightarrow	2.05E-04 2.		9.83E+03 6.2	8.72E+06 1.0		2.17E-06 2.			- 1	- 1				1.2/E-02 1.			0.00E+00 0.0		- 1	0.00E+00 0.0			ı	-	\rightarrow		\rightarrow	_	\rightarrow	_	8.05E-04 8	
-	1968	-	_	└	1 1	\vdash	-+				-				_ 1									l		- 1	- 1				1				- 1				
		5.58	0 8.77E+00	4.33E+00	\vdash	-	` '	3 23E-05		1.63E+04	1.33E+07		3 2.18E-06		_				- 1		1.28E-02	1_	\perp	0.00E+00			0.00E+00			_	_	_	-	_	_	_		1.23E+U	
;	1967	5.55E+02	8.74E+00	4.32E+00	1.12E+01	1.16E+01	6.51E+02	3.22F-05	3.54E-05	1.22E+04	9.94E+06	2.13E-06	2.17E-06	4.61E+03	1.26E-03	6.08E+01	2.43E+05	0.00E+00	0.00E+00	0.00E+00	1.2/E-02 1 13E-02	2.41E-05	4.31E-03	0.00E+00	1.00E+01	0.00E+00	0.00E+00	2 49F+03	1.74E+05	8.59E+01	1.30E+04	2.67E+03	4.17E+01	2.05E-05	1.40E+01	1.39E+02	6.89E-01	8.1ZE-UZ	0.00
	1966	5.56E+02	8.75E+00 8.74E+00	4.32E+00	1.38E+01	1.16E+01	2.51E+03	2.00E-04	3.54E-05	1.26E+04	8.92E+06	2.13E-06	2.17E-06	8.00E+03	1.26E-03	1.05E+02	3.57E+05	0.00E+00	0.00E+00	0.00E+00	1.47E-02	2.41E-05	4.31E-03	0.00E+00	1.00E+01	0.00E+00	0.00E+00	3.50F+03	3.18E+04	9.99E+01	2.33E+03	3.02E+03	6.61E+01	2.05E-05	1.40E+01	1.56E+02	6.89E-01	2.39E-02	0.00L
	1965	5.56E+02	8.75E+00	4.32E+00	-		_	3.22E-04	3.54E-05	1.45E+04		2.13E-06			- 1	- 1					1.2/E-UZ	2.41E-05		0.00E+00 0.00E+00			0.00E+00	_1_	_		2.72E+03	\perp		_			6.89E-01	9.33E-04	0.00L
	1964	5.58E+02	E+00	_	1-01	_	104		E-05	1.78E+04	1.09E+07	E-06		E-04				- 1	- 1		1 14E-02	E-05	E-03	E+00			0.00E+00 C	3 5	+03	1		E+03	E+01	E-05	÷01	+05	5 5	9.34E-04	101
	1963	5.55E+02	.74E+00 {			_		3.22E-05		1.93E+04				\rightarrow	_			0.00E+00 (0.00E+00 0.00E+00	1 27F 62 4 28F 62	-		+ -		2.20E+01	0.00E+00 0.00E+00	0.00E+00 (1.49E+04	3.04E+00 2	4.50E+03 3.43E+03	5.82E+03 4			2.40E+01		6.89E-01		
	1962	5.56E+02 5	.75E+00 8			_		3.22F-05		1.85E+04 1			1			_		- 1		0.00E+00 0					1 1	1	0.00E+00 0							\rightarrow	\rightarrow		6.89E-01 6		
-	1961	5.56E+02 5.	8.75E+00 8.75E+00 8.74E+00 8.77	4.32E+00 4.32E+00			7.41E+03 1		1	2.11E+04 1.				_						4.22F 02 4		+			4.75E+01 2.		0.00E+00 U.			4.70E+00 3.	9.66E+03 6.29E+03				$\overline{}$		6.89E-01 6		
	1960	58E+02	1 1	4.33E+00 4.	-	\rightarrow		3.23F-05 3		6.72E+04 2.	_						i_			0.00E+00 0.	┵			-			0.00E+00 0.		_		1.73E+04 9.				-		6.91E-01 6		
		5.	ω.	4.	5	e,	ω, ₍			6.	7.			9	-	. 5		o	0.0) c				o.	G.	0 0	O V	4	5.	9	1					7.	9	ρ α	,
	Site	216-A-15	216-A-16	216-A-17	216-A-2	216-A-20	216-A-21	216-A-23A	216-A-23B	216-A-24	216-A-25	216-A-26	216-A-26A	216-A-27	216-A-28	216-A-3	216-A-30	216-A-31	216-A-32	216-A-35	216-A-36R	216-A-37-1	216-A-37-2	216-A-39	216-A-4	216-A-40	216-A-41	216-A-5	216-A-6	216-A-7	216-A-8	216-A-9	216-B-10A	216-B-10B	216-B-11A%B	216-B-12	216-B-13	216-B-14	7-0-1

Site	1960	1961	1962	1963	1964	1965	1966	1967	1968	1969	1970	1971	1972	1973	1974	1975
216-B-16	4.95E-02	4.93E-02	4.93E-02	4.93E-02	4.95E-02	4.93E-02	4.93E-02	4.93E-02	4.95E-02	4.93E-02	4.93E-02	4.93E-02	4.95E-02	4.93E-02	4.93E-02	1.79E+00
216-B-17	1.93E-03	1.92E-03	1.92E-03	1.92E-03	1.93E-03	1.92E-03	1.92E-03	1.92E-03	1.93E-03	1.92E-03	1.92E-03	1.92E-03	1.93E-03	1.92E-03	1.92E-03	1.92E-03
216-B-18	3.59E-02	3.58E-02	3.58E-02	3.58E-02	3.59E-02	3.58E-02	3.58E-02	3.58E-02	5.43E+00	6.27E+00	5.74E+01	8.36E+01	8.38E+01	1.03E+02	2.14E+02	2.14E+02
216-B-19	3.56E-02	3.55E-02	3.55E-02	3.55E-02	3.56E-02	3.55E-02	3.55E-02	3.55E-02	3.56E-02	3.55E-02	3.55E-02	3.55E-02	3.56E-02	3.55E-02	4.58E+00	5.67E+00
216-B-20	7.54E-03	7.52E-03	7.52E-03	7.52E-03	7.54E-03	7.52E-03	7.52E-03	7.52E-03	7.54E-03	7.52E-03	7.52E-03	7.52E-03	7.54E-03	7.52E-03	1.23E+00	2.15E+00
216-B-21	7.66E-03	7.64E-03	7.64E-03	7.64E-03	7.66E-03	7.64E-03	7.64E-03	7.64E-03	7.66E-03	7.64E-03	7.64E-03	7.64E-03	7.66E-03	7.64E-03	1.25E+00	2.19E+00
216-B-22	9.63E-03	9.61E-03	9.61E-03	9.61E-03	9.63E-03	9.61E-03	9.61E-03	9.61E-03	9.63E-03	9.61E-03	9.61E-03	9.61E-03	9.63E-03	9.61E-03	1.57E+00	2.75E+00
216-B-23	6.86E-04	6.84E-04	6.84E-04	6.84E-04	6.86E-04	6.84E-04	6.84E-04	6.84E-04	6.86E-04	6.84E-04	6.84E-04	6.84E-04	6.86E-04	6.84E-04	6.84E-04	6.84E-04
216-B-24	3.05E-04	3.04E-04	3.04E-04	3.04E-04	3.05E-04	3.04E-04	3.04E-04	3.04E-04	3.05E-04	3.04E-04	3.04E-04	3.04E-04	3.05E-04	3.04E-04	3.04E-04	5.52E-01
216-B-25	2.38E-03	2.37E-03	2.37E-03	2.37E-03	2.38E-03	2.37E-03	2.37E-03	2.37E-03	2.38E-03	2.37E-03	2.37E-03	2.37E-03	2.38E-03	2.37E-03	2.37E-03	2.84E+00
216-B-26	5.65E-04	5.63E-04	5.63E-04	5.63E-04	5.65E-04	5.63E-04	5.63E-04	5.63E-04	5.65E-04	5.63E-04	5.63E-04	5.63E-04	5.65E-04	2.07E+00	5.17E+01	1.71E+02
216-B-27	8.58E-05	8.56E-05	8.56E-05	8.56E-05	8.58E-05	8.56E-05	8.56E-05	8.56E-05	8.58E-05	8.56E-05	8.56E-05	8.56E-05	8.58E-05	8.56E-05	8.56E-05	8.56E-05
216-B-28	8.38E-05	8.36E-05	8.36E-05	8.36E-05	8.38E-05	8.36E-05	8.36E-05	8.36E-05	8.38E-05	8.36E-05	8.36E-05	8.36E-05	8.38E-05	8.36E-05	8.36E-05	3.71E-01
216-B-29	1.17E-03	1.17E-03	1.17E-03	_	1.17E-03	1.17E-03	1.17E-03	1.17E-03	1.17E-03	1.17E-03	1.17E-03	1.17E-03	1.17E-03	1.17E-03	1.17E-03	1.17E-03
216-B-3	4.52E+06	3.92E+06	2.54E+06	1.65E+06	2.31E+06	1.96E+06	1.02E+06	1.22E+06	4.62E+06	4.19E+06	3.37E+06	3.50E+06	3.90E+06	3.91E+06	3.66E+06	3.51E+06
216-B-30	2.27E-03	2.26E-03	2.26E-03	2.26E-03	2.27E-03	2.26E-03	2.26E-03	2.26E-03	2.27E-03	2.26E-03	2.26E-03	2.26E-03	2.27E-03	2.26E-03	2.26E-03	2.26E-03
216-B-31	1.43E-03	1.42E-03	1.42E-03	1.42E-03	1.43E-03	1.42E-03	1.42E-03	1.42E-03	1.43E-03	1.42E-03	1.42E-03	1.42E-03	1.43E-03	1.42E-03	1.42E-03	1.42E-03
216-B-32	3.38E-05	3.37E-05	3.37E-05	3.37E-05	3.38E-05	3.37E-05	3.37E-05	3.37E-05	3.38E-05	3.37E-05	3.37E-05	3.37E-05	3.38E-05	3.37E-05	3.37E-05	3.37E-05
216-B-33	4.55E-04	4.54E-04	4.54E-04		4.55E-04	4.54E-04	4.54E-04	4.54E-04	4.55E-04	4.54E-04	4.54E-04	4.54E-04	4.55E-04	4.54E-04	4.54E-04	4.54E-04
216-B-34	1.51E-03	1.50E-03	1.50E-03	1.50E-03	1.51E-03	1.50E-03	1.50E-03	1.50E-03	1.51E-03	1.50E-03	1.50E-03	1.50E-03	1.51E-03	1.50E-03	1.50E-03	1.50E-03
216-B-35	4.68E+01	3.63E+01	3.01E+01	_	2.12E+01	1.91E+01	\vdash	1.91E+01	1.48E+01	1.20E+01	1.20E+01	1.20E+01	1.20E+01	1.20E+01	-	7.68E+00
216-B-36	5.28E+01	3.56E+01	3.56E+01	2.95E+01	2.16E+01	2.15E+01	2.15E+01	2.00E+01	1.31E+01	1.31E+01	1.31E+01	1.31E+01	1.31E+01	1.31E+01	9.03E+00	8.14E+00
216-B-37	5.83E+01	4.70E+01	3.29E+01	3.29E+01	3.30E+01	1.96E+01	1.90E+01	1.90E+01	1.90E+01	1.90E+01	1.33E+01	1.12E+01	1.12E+01	1.12E+01	1.12E+01	1.12E+01
216-B-38	4.63E+01	4.09E+01	2.87E+01	2.87E+01	2.74E+01	1.77E+01	1.77E+01	1.77E+01	1.77E+01	1.53E+01	1.09E+01	1.09E+01	1.10E+01	1.09E+01	1.09E+01	1.09E+01
216-B-39	4.68E+01	3.83E+01	3.73E+01	2.34E+01	2.35E+01	2.34E+01	2.16E+01	1.43E+01	1.44E+01	1.43E+01	1.43E+01	1.43E+01	1.22E+01	8.90E+00	8.90E+00	8.90E+00
216-B-4	2.35E-05	2.34E-05	2.34E-05	2.34E-05	1.30E-04	1.49E-04	1.49E-04	2.60E-03	3.75E-03	3.74E-03	3.74E-03	3.74E-03	3.75E-03	3.74E-03	3.74E-03	3.74E-03
216-B-40	5.06E+01	3.72E+01	3.11E+01	3.11E+01	2.33E+01	1.90E+01	1.90E+01	1.90E+01	1.84E+01	1.17E+01	1.17E+01	1.17E+01	1.17E+01	1.17E+01	1.17E+01	1.06E+01
216-B-41	4.28E+01	4.01E+01	3.19E+01	2.50E+01	2.51E+01	2.48E+01	1.54E+01	1.54E+01	1.55E+01	1.54E+01	1.54E+01	1.12E+01	9.66E+00	9.64E+00	_	9.64E+00
216-B-42	4.72E+01	3.96E+01	2.92E+01	-	2.60E+01	1.80E+01	1.80E+01	1.80E+01	1.80E+01	1.39E+01	1.11E+01	_	1.12E+01	1.11E+01	1.11E+01	1.11E+01
216-B-43	1.09E+02	7.26E+01	7.26E+01	_	-	4.72E+01	_	3.12E+01		3.02E+01	3.02E+01	_	2.51E+01	1.94E+01	-+	1.94E+01
216-B-44	1.64E+02	1.14E+02	1.14E+02	6.92E+01	6.54E+01	6.52E+01	6.10E+01	3.79E+01	3.80E+01	3.79E+01	3.79E+01	3.79E+01	3.02E+01	2.26E+01	2.26E+01	2.26E+01
216-B-45	1.47E+02	1.10E+02	9.91E+01	6.56E+01	6.58E+01	6.56E+01	4.32E+01	3.94E+01	3.95E+01	3.94E+01	3.94E+01	2.74E+01	2.40E+01	2.39E+01	2.39E+01	2.39E+01
216-B-46	1.35E+02	1.35E+02	7.90E+01		7.92E+01	4.91E+01	4.65E+01	4.65E+01	4.66E+01	4.09E+01	2.78E+01	2.78E+01	2.78E+01	2.78E+01		2.78E+01
216-B-47	1.30E+02	1.11E+02	8.04E+01	8.04E+01	5.93E+01	4.92E+01	4.92E+01	4.92E+01	3.71E+01	3.02E+01	3.02E+01	3.02E+01	3.02E+01	3.02E+01	2.36E+01	1.88E+01
216-B-48	1.47E+02	1.01E+02	1.01E+02	6.16E+01	6.18E+01	6.16E+01	4.77E+01	3.74E+01	3.75E+01	3.74E+01	3.74E+01	3.12E+01	2.31E+01	2.30E+01	2.30E+01	2.30E+01
216-B-49	1.54E+02	1.13E+02	1.05E+02	6.66E+01	6.68E+01	6.66E+01	4.72E+01	3.95E+01	3.96E+01	3.95E+01	3.95E+01	3.15E+01	2.39E+01	2.38E+01	2.38E+01	2.38E+01
216-B-5	1.02E-01	4.27E-02	4.27E-02		4.28E-02	4.27E-02	4.27E-02	2.37E-02	1.35E-02							
216-B-50	3.12E-08	3.11E-08	3.11E-08	3.11E-08	3.12E-08	3.78E+02	5.37E+03	8.32E+03	7.51E+03	8.73E+03	8.58E+03	6.50E+03	3.79E+03	1.98E+03	1.00E+03	5.22E+02
216-B-51	1.57E-08	1.57E-08	1.57E-08	1.57E-08	1.57E-08	1.57E-08	1.57E-08	1.57E-08	1.57E-08	1.57E-08	1.57E-08	1.57E-08	4.98E-07	9.84E-07	9.84E-07	9.84E-07
216-B-52	9.12E-05	9.10E-05	9.10E-05	9.10E-05	9.12E-05	9.10E-05	9.10E-05	9.10E-05	9.12E-05	2.84E+00	9.24E+01	2.34E+02	2.97E+02	3.19E+02		3.02E+02
216-B-53A	3.75E-05	3.74E-05	3.74E-05	3.74E-05	3.75E-05	3.74E-05	3.74E-05	3.74E-05	3.75E-05	3.74E-05	3.74E-05	3.74E-05	3.75E-05	3.74E-05	3.74E-05	3.74E-05

410	4	7007	4007	2007	, ,											
210	0061	1001	7061	200	204	CORI	1900	1967	2961	1969	19/0	1971	1972	1973	1974	1975
Z16-B-53B	3.31E-04	3.30E-04	3.30E-04	3.30E-04	3.31E-04	3.30E-04	3.30E-04	3.30E-04	3.31E-04	3.30E-04	3.30E-04	3.30E-04	3.31E-04	3.30E-04	3.30E-04	3.30E-04
216-B-54	4.62E-04	4.61E-04	4.61E-04	_	4.62E-04	4.61E-04	4.61E-04	4.61E-04	4.62E-04	4.61E-04	4.61E-04	4.61E-04	4.62E-04	4.61E-04	4.61E-04	4.61E-04
216-B-55	1.61E-07	1.60E-07	1.60E-07	1.60E-07	1.61E-07	1.60E-07	1.60E-07	1.60E-07	2.04E+04	8.20E+04	8.83E+04	1.50E+05	1.48E+05	8.89E+04	8.11E+04	6.76E+04
216-B-57	1.16E-05	1.15E-05	1.15E-05	1.15E-05	1.16E-05	1.15E-05	1.15E-05	1.15E-05	1.16E-05	1.15E-05	3.98E+03	1.73E+04	1.41E+04	1.19E+04	7.15E+03	4.74E+03
216-B-58	1.89E-04	1.89E-04	1.89E-04	1.89E-04	1.89E-04	1.89E-04	1.89E-04	1.89E-04	1.89E-04	1.89E-04	1.89E-04	1.89E-04	1.89E-04	1.89E-04	1.89E-04	1.89E-04
216-B-59	9.48E-07	9.45E-07	9.45E-07	9.45E-07	9.48E-07	9.45E-07	9.45E-07	9.45E-07	9.48E-07	9.45E-07	9.45E-07	9.45E-07	9.48E-07	9.45E-07	9.45E-07	9.45E-07
216-B-6	9.83E+00		-		5.08E+00	5.07E+00	5.07E+00	3.30E+00	2.63E+00							
216-B-60	1.12E-07	1.11E-07	1.11E-07	1.11E-07	1.12E-07	1.11E-07	1.11E-07	1.11E-07	1.12E-07	1.11E-07	2.59E+00	2.35E+00	1.55E+00	1.14E+00	9.21E-01	6.80E-01
216-B-62	2.57E-06	2.56E-06	2.56E-06		2.57E-06	2.56E-06	2.56E-06	2.56E-06	2.57E-06	2.56E-06	2.56E-06	2.56E-06	2.57E-06	1.30E+04	2.68E+04	3.69E+04
216-B-63	1.89E-03	1.89E-03		1.89E-03	1.89E-03	1.89E-03	1.89E-03	1.89E-03	1.89E-03	1.89E-03	1.89E-03	1.89E-03	1.89E-03	3.33E+05	4.51E+05	3.13E+05
216-B-7A%B	2.88E+01	2.26E+01	1.84E+01	1.54E+01	1.31E+01	1.13E+01	1.27E+02	4.98E+02	1.98E+02	9.78E+01	6.12E+01	3.86E+01	3.49E+01	2.13E+01	1.97E+01	1.97E+01
216-B-8	1.85E+01					1.06E+01	8.21E+00	6.23E+00	6.25E+00	6.23E+00	6.23E+00	6.23E+00	5.86E+00	3.77E+00	3.77E+00	3.77E+00
216-B-9	2.64E+02		-	\rightarrow	:+05	1.42E+02		1.15E+02	8.01E+01	7.99E+01	7.99E+01	7.99E+01	8.01E+01	7.99E+01	7.99E+01	7.99E+01
216-BY-201	3.11E-01		-	_	_	1.11E-01	9.59E-02	9.59E-02	9.62E-02	9.59E-02	5.90E-02	5.56E-02	5.57E-02	5.56E-02	5.56E-02	5.56E-02
216-C-1	1.00E+02		- 1	3.73E+01	+01	3.25E+01	2.26E+01	2.26E+01	2.27E+01	2.16E+01	1.39E+01	1.39E+01	1.40E+01	1.39E+01	1.39E+01	1.39E+01
216-C-10	2.31E-08			2.30E-08	2.31E-08	1.09E+01	4.71E+02	1.80E+02	6.31E+01	3.29E+01	1.73E+01	1.56E+01	8.13E+00	8.11E+00	7.16E+00	4.28E+00
216-C-2	8.49E-05	8.46E-05	8.46E-05		8.49E-05	8.46E-05	8.46E-05	8.46E-05	8.49E-05	8.46E-05	8.46E-05	8.46E-05	8.49E-05	8.46E-05	8.46E-05	8.46E-05
216-C-3	3.08E+01	1.77E+01	1.77E+01	1.77E+01	1.20E+01	9.96E+00	9.96E+00	9.96E+00	9.99E+00	7.18E+00	5.84E+00	5.84E+00	5.85E+00	_	5.84E+00	5.84E+00
216-C-4	1.61E-04	1.60E-04	1.60E-04	1.60E-04	1.61E-04 (6.96E+00	2.70E+01	1.74E+01	1.23E+01	8.96E+00	6.93E+00	5.91E+00	5.17E+00	3.80E+00	3.80E+00	3.80E+00
216-C-6	6.59E-07	6.57E-07	6.57E-07	6.26E+01	1.92E+02 8	8.13E+01;	3.76E+01	2.31E+01	1.47E+01	1.12E+01	8.28E+00	8.28E+00	4.84E+00	4.73E+00	4.73E+00	4.49E+00
216-C-8	1.87E-04	1.87E-04	1.87E-04	1.87E-04	L.	1.87E-04	1.87E-04	1.87E-04	1.87E-04	1.87E-04	1.87E-04	1.87E-04	_	₩.	1.87E-04	1.87E-04
216-C-9	2.18E+04	-	-	9.43E+04 (-	9.47E+04	9.46E+04	5.01E+04	2.78E+04	1.88E+04	1.36E+04	9.86E+03	7.26E+03	5.48E+03	4.28E+03	3.45E+03
216-N-2	1.50E+01		1.26E+01	1.26E+01	1.27E+01	1.26E+01	1.14E+01	8.49E+00	8.52E+00	8.49E+00	8.49E+00	8.49E+00	8.52E+00	8.49E+00	8.49E+00	8.49E+00
216-N-3	2.95E+01		_	1.92E+01	1.79E+01	1.21E+01	1.21E+01	1.21E+01	1.21E+01	1.21E+01	1.12E+01	8.22E+00	8.24E+00	8.22E+00	8.22E+00	8.22E+00
216-N-4	5.55E+02			5.00E+02	2.46E+02	2.45E+02	2.45E+02	2.45E+02	2.46E+02	2.45E+02	1.06E+02	9.69E+01	9.72E+01	9.69E+01	9.69E+01	9.69E+01
216-N-5	2.95E+01	1.92E+01	1.92E+01	1.92E+01	1.79E+01	1.21E+01	1.21E+01	1.21E+01	1.21E+01	1.21E+01	1.12E+01	8.22E+00	8.24E+00	8.22E+00	8.22E+00	8.22E+00
216-N-6	4.75E+02	_	4.74E+02	4.28E+02 2	2.10E+02 2	2.10E+02	2.10E+02	2.10E+02	2.10E+02	2.10E+02	9.06E+01	8.28E+01	8.30E+01	8.28E+01	8.28E+01	8.28E+01
216-N-7	2.95E+01	1	- 1	- 1		1.21E+01		1.21E+01	1.21E+01	1.21E+01	1.12E+01	8.22E+00	8.24E+00	8.22E+00	8.22E+00	8.22E+00
216-S-1%2	4.04E+03	- 1		- 1	\rightarrow	ŀ			_		1.05E+03	1.05E+03	1.05E+03	8.19E+02	6.75E+02	6.75E+02
216-S-10P	1.93E+05	-+		\rightarrow	+ 05		1.93E+05	1.23E+05		8.94E+04	8.14E+04	7.49E+04	1.47E+05	2.00E+05	2.00E+05	2.00E+05
216-S-12	7.64E-07	- +		- +	_		7.61E-07	7.61E-07	7.64E-07	7.40E-05	1.28E-04	1.28E-04	1.28E-04	1.28E-04	1.28E-04	1.28E-04
216-S-13	9.73E+01	\rightarrow			+0	-	3.88E+02 ;		1.63E+02		8.45E+01	7.31E+01	6.11E+01	4.45E+01	4.45E+01	4.45E+01
216-S-15	3.37E-07							2.36E-05	5.30E-05	5.28E-05	5.28E-05	5.28E-05	5.30E-05	5.28E-05	5.28E-05	6.79E-03
216-S-16P	1.66E-01	- 1			5.86E+06	5.02E+06	3.23E+06	2.00E+06	1.53E+06	1.06E+06	8.21E+05	8.55E+05	9.80E+05	8.94E+05	7.70E+05	5.75E+05
216-S-17	2.06E+05	-		_		9.95E+04 (9.95E+04	9.95E+04	7.15E+04	6.11E+04	6.11E+04	6.11E+04	6.13E+04	6.11E+04	6.11E+04	4.58E+04
216-S-19	1.73E-07	$\overline{}$			1.73E-07	1.72E-07	1.72E-07	1.72E-07	1.73E-07	1.72E-07	3.83E-04	1.99E+02	5.77E+03	7.03E+03	7.05E+03	7.01E+03
216-S-20	6.10E+03			1.14E+04 1	1.11E+04 8	8.95E+03 (5.41E+03	4.33E+03	3.52E+03	2.94E+03	2.51E+03	2.25E+03	1.95E+03	1.68E+03	1.47E+03
216-S-21	5.54E+03		_ !	٠,		8.81E+03	1.31E+04	1.00E+04	5.67E+03	3.64E+03	2.16E+03	1.51E+03	1.10E+03	9.32E+02	7.31E+02	7.08E+02
216-S-22	1.79E-06	1.78E-06		_	90-			6.53E-04	2.53E-01	2.59E-01	2.59E-01	2.59E-01	1.44E+00	1.91E+00	1.91E+00	1.91E+00
216-S-23	7.61E-04	7.58E-04	- 1	- 1	40		7.58E-04	7.58E-04	7.61E-04	7.58E-04	7.58E-04	4.06E+03	6.69E+03	4.51E+03	2.84E+03	1.98E+03
216-S-25	6.27E-05	6.25E-05	6.25E-05	6.25E-05	6.27E-05	6.25E-05	6.25E-05	6.25E-05	6.27E-05	6.25E-05	6.25E-05	6.25E-05	6.27E-05	6.25E-05	6.25E-05	6.25E-05

Site	1960	1961	1962	1963	1964	1965	1966	1967	4068	1060	4070	4074	4072	4079	4074	4075
216-S-26	4.08E-08	4.07E-08	4.07E-08	4.07E-08	4.08E-08	4.07E-08	4 07F-08	4 07F-08	4 08F-08	4 07F-08	4 07F-08	4 07F-08	4 DRE-DR	4 07E.08	4 07E-08	A OZE OB
216-S-3	2.18E+02	1.57E+02	1.57E+02	1.11E+02	1.03E+02	1.02E+02	9.18E+01	6.51E+01	_	6.51F+01	6.51F+01	6.51F+01	4 25F+01	4 14F+01	4 14E+01	4.07 L-00
216-S-4	3.51E+01	2.98E+01	2.09E+01		1.50E+01	1.25E+01	1.25E+01	1.25E+01	+	7.52E+00	7.52E+00	7.52E+00	7.54E+00	7.52E+00	5.46F+00	4 65F+00
216-S-5	2.43E+05	2.05E+05	1.38E+05	1.38E+05	1.03E+05	8.70E+04	8.70E+04	8.48E+04	5.46E+04	5.44E+04	5.44E+04	5.44E+04	5.46E+04	4.20E+04	3.45F+04	3 45F+04
216-S-6	2.11E+05	2.03E+05	1.87E+05	1.91E+05	2.06E+05	2.26E+05	2.31E+05	2.18E+05	1.72E+05	1.31E+05	1.09E+05	8.32E+04	7.36E+04	7.52E+04	7.60E+04	6.54E+04
216-S-7	3.65E+04	3.28E+04	3.27E+04		4.18E+04	3.22E+04	1.81E+04	1.19E+04	7.36E+03	6.79E+03	4.04E+03	4.04E+03	3.57E+03	2.33E+03	2.33E+03	2.33E+03
216-S-9	2.96E-05	2.96E-05	2.96E-05	2.96E-05	2.96E-05	2.96E-05	2.96E-05	2.67E+03	1.02E+04	8.59E+03	4.63E+03	3.09E+03	1.96E+03	1.82E+03	1.12E+03	1.12E+03
216-SX-2	5.93E+03	5.92E+03	5.92E+03		5.93E+03	5.92E+03	3.88E+03	1.56E+03	9.34E+02	6.79E+02	4.52E+02	4.25E+02	2.83E+02	2.82E+02	2.60E+02	1.75E+02
216-T-1	3.65E+02	3.53E+02	3.31E+02	3.04E+02	4.12E+03	2.49E+04	2.49E+04	2.48E+04	2.50E+04	2.49E+04	3.68E+04	1.39E+04	4.32E+03	3.31E+03	3.17E+03	3.15E+03
216-T-12	1.06E+02	6.87E+01	6.50E+01	6.50E+01	4.43E+01	4.03E+01	4.03E+01	4.03E+01	3.68E+01	2.56E+01	2.56E+01	2.56E+01	2.57E+01	2.56E+01	2.56E+01	2.27E+01
216-T-14	5.20E+01	4.99E+01	4.89E+01	-	3.94E+01	3.31E+01	3.31E+01	3.31E+01	3.28E+01	2.16E+01	2.16E+01	2.16E+01	2.17E+01	2.16E+01	2.16E+01	2.05E+01
216-T-15	5.72E+01	5.23E+01	_		3.52E+01	3.51E+01	3.51E+01	3.51E+01	2.63E+01	2.28E+01	2.28E+01	2.28E+01	2.29E+01	2.28E+01	2.14E+01	1.56E+01
216-T-16	5.17E+01	5.17E+01	-+	\rightarrow	3.55E+01	3.54E+01	\vdash	3.54E+01	2.46E+01	2.30E+01	2.30E+01	2.30E+01	2.31E+01	2.30E+01	1.98E+01	1.57E+01
216-T-17	5.84E+00	6.22E+00	2.65E+01	\rightarrow	2.66E+01	2.72E+01	_	2.73E+01		2.73E+01	2.05E+01	1.96E+01	1.97E+01	1.96E+01	1.96E+01	1.96E+01
216-T-18	2.26E+01	2.02E+01	1.40E+01		1.40E+01	1.18E+01	_	8.79E+00		8.79E+00	8.79E+00	6.89E+00	5.80E+00	5.79E+00	5.79E+00	5.79E+00
216-T-19	2.53E+03	1.93E+03	1.53E+03		1.05E+03	9.32E+02	_	6.75E+04	6.59E+04	6.76E+04	3.71E+04	4.30E+04	3.89E+04	2.42E+04	1.98E+04	1.57E+04
216-T-2	1.01E+01	1.01E+01	1.01E+01		1.01E+01	6.15E+00	5.76E+00	5.76E+00	5.77E+00	5.76E+00	5.76E+00	5.76E+00	5.48E+00	4.14E+00	4.14E+00	4.14E+00
216-T-20	2.26E-04	3.94E-02	3.96E-02	3.96E-02	5.06E-02	3.45E-01	3.45E-01	3.45E-01	3.46E-01	3.45E-01	3.60E-01	5.03E-01	5.04E-01	5.03E-01	5.03E-01	5.03E-01
216-T-21	1.61E-03	1.60E-03	\rightarrow		5.05E-01	5.04E-01	6.74E+00	7.18E+00	7.20E+00	7.18E+00	7.18E+00	8.07E+00	1.23E+01	1.23E+01	1.23E+01	1.23E+01
216-T-22	6.11E+01	6.08E+01	-		3.87E+01	3.72E+01	2.46E+01	2.46E+01	2.47E+01	2.46E+01	2.46E+01	1.80E+01	1.62E+01	1.62E+01	1.62E+01	1.62E+01
216-T-23	6.70E+01	5.97E+01			4.08E+01	$\overline{}$	-	2.74E+01	2.74E+01	2.36E+01	1.79E+01	1.79E+01	1.79E+01	1.79E+01	1.79E+01	1.79E+01
216-T-24	6.28E+01	5.93E+01	4.81E+01	3.78E+01	3.79E+01	3.78E+01	2.48E+01	2.42E+01	2.42E+01	2.42E+01	2.42E+01	1.93E+01	1.60E+01	1.60E+01	1.60E+01	1.60E+01
216-T-25	6.32E+01	4.11E+01	$\overline{}$		2.65E+01	2.41E+01	2.41E+01	2.41E+01	2.20E+01	1.53E+01	1.53E+01	1.53E+01	1.53E+01	1.53E+01	1.53E+01	1.36E+01
216-T-26	2.69E+02	2.03E+02	1.54E+02	_	9.03E+01	9.01E+01	9.01E+01	8.28E+01	5.40E+01	5.39E+01	5.39E+01	5.39E+01	5.40E+01	4.46E+01	3.39E+01	3.39E+01
216-T-27	1.62E-08	1.62E-08	1.62E-08		1.62E-08	1.61E+03	2.50E+03	6.30E+02	3.47E+02	2.44E+02	1.56E+02	1.51E+02	9.92E+01	9.35E+01	9.35E+01	6.36E+01
216-T-28	1.29E-07	1.29E-07	1.29E-07	1.15E+03	1.46E+04	1.35E+04	4.79E+03	1.72E+03	9.85E+02	6.37E+02	5.42E+02	3.56E+02	3.06E+02	3.05E+02	2.02E+02	1.75E+02
216-T-29	4.93E+00	4.91E+00	_	_	1.97E+00	7.96E-01		2.32E-01	-	1.14E-01	1.14E-01	1.01E-01	6.24E-02	6.23E-02	6.23E-02	6.13E-02
216-T-3	3.23E+01	2.39E+01	-	-	1.83E+01			1.82E+01	1.83E+01	1.23E+01	1.20E+01	1.20E+01	1.20E+01	1.20E+01	1.20E+01	1.20E+01
216-T-32	9.71E+01	9.68E+01		\rightarrow	5.81E+01	_	-+	-+		3.62E+01	3.62E+01	3.62E+01	3.63E+01	3.62E+01	3.62E+01	3.62E+01
216-T-33	4.77E-09	4.75E-09		\rightarrow	6.75E+02	_	_	6.54E+01	$\overline{}$	4.05E+01	2.65E+01	2.50E+01	2.51E+01	1.70E+01	1.55E+01	1.55E+01
216-1-34	3.01E-08	3.01E-08	3.01E-08	3.01E-08	3.01E-08		\rightarrow	5.79E+03		1.12E+03	7.12E+02	4.63E+02	3.64E+02	2.71E+02	2.71E+02	1.67E+02
216-T-35	9.55E-11	9.53E-11	9.53E-11		9.55E-11	9.53E-11		1.80E+02	\rightarrow	6.51E+02	3.54E+02	2.51E+02	1.70E+02	1.50E+02	1.08E+02	1.08E+02
216-T-36	1.61E-09	1.60E-09	1	_	1.61E-09	_	- 1	1.60E-09		1.60E-09	8.24E-08	5.45E-03	1.34E-01	5.21E+00	7.73E+00	2.07E+01
216-T-4A	1.37E+05	9.28E+05	-	_	9.68E+05		\rightarrow	8.32E+05	_	7.35E+05	5.95E+05	5.04E+05	4.79E+05	3.99E+05	3.17E+05	2.73E+05
216-T-5	6.85E+01	6.62E+01	_		4.09E+01	2.78E+01	2.53E+01	2.53E+01	2.54E+01	2.30E+01	1.61E+01	1.61E+01	1.61E+01	1.61E+01	1.61E+01	1.61E+01
216-T-6	2.33E+02	1.75E+02		1.48E+02	1.48E+02	1.48E+02	1.48E+02	1.48E+02	9.99E+01	9.96E+01	9.96E+01	9.96E+01	9.99E+01	9.96E+01	9.96E+01	9.96E+01
216-T-7	1.09E+03	1.07E+03			6.14E+02	4.55E+02	3.55E+02	3.55E+02	3.56E+02	3.55E+02	2.91E+02	2.16E+02	2.16E+02	2.16E+02	2.16E+02	2.16E+02
216-T-8	2.46E-04	4.29E-02			7.04E-02			2.94E+00	2.94E+00	2.94E+00	2.94E+00	2.94E+00	2.94E+00	2.94E+00	9.73E+00	1.21E+01
216-TY-201	6.25E+00	6.24E+00			6.25E+00			2.96E+00	1.46E+00	9.40E-01	4.97E-01	4.97E-01	3.03E-01	2.72E-01	2.72E-01	1.94E-01
216-U-1%2	3.56E-06	3.55E-06	- 1		_	-	1	3.55E-06		3.55E-06	3.55E-06		3.56E-06	3.55E-06	3.55E-06	3.55E-06
216-U-10	3.48E+U6	2.15E+06	2.79E+06	2.27E+06	2.06E+06	2.22E+06	2.23E+06	2.27E+06	2.51E+06	3.25E+06	2.84E+06	2.54E+06	2.22E+06	2.24E+06	2.04E+06	3.60E+06

4.32E+03 3.30 4.99E-06 6.58 4.99E-06 6.58 1.51E-10 1.57 8.92E-02 8.93 7.16E-02 7.16 9.93E-09 9.93 7.16E-02 7.16 9.93E-09 9.93 1.20E+01 1.20 8.01E+00 2.65 7.50E+02 1.42 1.94E+02 1.42 1.94E+02 1.42 1.94E+02 1.42 1.94E+02 1.42 1.94E+02 1.42 1.94E+02 1.42 1.09E+00 0.00 0.00E+00 0.00	Site	1960	1961	1962	1963	1964	1965	1966	1967	1968	1969	1970	1971	1972	1973	1974	1975
1,0,10,0,0,0,0,0,0,0,0,0,0,0,0,0,0,0,0,	216-U-12	2.89E-05	2.88E-05	1.34E+03	-	<u> </u>	-		\vdash	_	+ -	6.56E+03	1_	+	4.32E+03	3.30E+03	2.48E+03
1816-10 1816	216-U-13	5.00E-06	4.99E-06	4.99E-06		<u> </u>	4.99E-06	4.99E-06	4.99E-06	5.00E-06	4.99E-06	4.99E-06	1 -	+	4.99E-06	6.58E-04	9.96E-04
2006-09 286-09 286-09 286-09 2006-09 286-09 236-09	216-U-14	1.51E-10	1.51E-10	1.51E-10	_	_	1.51E-10	1.51E-10	1.51E-10	1.51E-10	1.51E-10	1.51E-10	1.51E-10	1.51E-10	1.51E-10	1.51E-10	1.51E-10
935E-C9 93E-C9 9	216-U-15	3.00E-06	2.99E-06	2.99E-06	_	<u> </u>	2.99E-06	2.99E-06	3.84E-04	5.82E-04	5.80E-04	5.80E-04	5.80E-04	6.52E-02	8.92E-02	8.92E-02	8.92E-02
4.28E-01 (1.25E-01 1.25E-01 1.	216-U-16	7.18E-02	7.16E-02	7.16E-02	_	<u>.</u>		7.16E-02		7.18E-02	7.16E-02	7.16E-02	7.16E-02	7.18E-02	7.16E-02	7.16E-02	7.16E-02
1315-6-10 1125-10 1125-10 1125-10 1265-10 1265-10 1265-10 1365-10 1265	216-U-17	9.95E-09	9.93E-09	9.93E-09	1	┞	9.93E-09	9.93E-09	_	9.95E-09	9.93E-09	9.93E-09	9.93E-09	9.95E-09	9.93E-09	9.93E-09	9.93E-09
1.28E-01 12E-01	216-U-3	-		_		-	-	₩		₩-	-	1.20E+01	-	-	1.20E+01	1.20E+01	1.20E+01
1315E0 1316 3116	216-U-4		-	1.12E+01		E+00	ļ	_		-	-		+	-	3.01E+00	+_	2.66E+00
6 53E-10 62E-10 1 62E-11 62E-11 62E-11 62E-11 62E-11 20E-00 71E-00 55E-00 52E-00 55E-00 55E-00 65E-00 216-U-4A	1.31E-08	1.31E-08	1,31E-08			⊢ −	_	1.31E-08		-	+-	+	-	+-	+-	9.73E+00	
4.25E-02 4.86E-03 6.85E-03 6.85E-03 6.85E-03 6.84E-03 9.84E-03 2.85E-03 2.85E-03 6.85E-03 1.80E-03 1.80E-03 1.80E-03 2.85E-04 2.85E-04 2.85E-04 2.85E-03 6.85E-03 6.8	216-U-4B	6.63E-11	6.62E-11	6.62E-11	-	_	<u> </u>	₩		-	-	_	+	_	6.77E-01	6.48E-01	4.99E-01
C 177E-04 10E-07 418E-07 216-U-7	4.29E-01	2.87E-01	2.51E-01	<u> </u>	1	-			1	1	5.94E-02	5.92E-02	_	5.92E-02	5.92E-02	5.92E-02	
C 477E-07 41E-07	216-U-8	1.47E+04					↓					1	_	1	1.80E+03	1.80E+03	1.80E+03
8, 13E-00 8, 13E-00 8, 13E-00 8, 13E-00 8, 13E-00 8, 14E-00 14E-	216-W-LWC		4.16E-07			-	_		_	-		4.16E-07		-	4.16E-07	4.16E-07	4.16E-07
8.13E-03 3.44E-04 3.18E-04 2.45E-04 2.44E-04 1.90E-04 1.70E-04 1.70E-04 1.00E-04 1.00E-04 8.01E-03 6.01E-03 6.01E-03 7.50E-03 7.57E-03 1.40E-04 3.18E-04 3.18E-04 2.44E-04 1.90E-04 1.70E-04 1.00E-04 1.00E-04 1.00E-04 1.00E-04 3.18E-03 7.50E-03 7.57E-03 1.40E-04 3.18E-03 3.46E-04 6.44E-04 2.44E-04 1.90E-04 1.70E-04 1.00E-04 1.00E-04 1.00E-04 1.00E-04 2.44E-04 1.90E-04 1.70E-04 1.00E-04 1.00E-04 1.00E-04 1.00E-04 2.44E-04 1.90E-04 1.00E-04 1.0	216-Z-1%2	\vdash				E+02		\vdash	-						1.54E+02	₩-	1.40E+02
111E-04 6.06E-03 4.78E-03 3.81E-04 2.48E-04 6.48E-04 6.8EE-04 1.8EE-03 1.28E-03 1.48E-03 6-Z-10	-			8.11E+00	E+00	<u> </u>	₩.				_	Ь.	_	⊢	₩.	3.19E+00	
111E-04 (8 64E-04 (4 64E-04 6 44E-04 6 46E-04	216-Z-12	-			2.45E+04 .	E+04		-	1 1	1.24E+04			6.85E+03	-	_	1	6.12E+03
4.73E-04 (48E-04 0 48E-04 0 48E-04 0 48E-04 0 48E-04 0 48E-04 0 48E-05 0 48E-07 3 48E-07 3 48E-07 1 48	216-Z-3		_			E+03				1.50E+03			_	_	-		5.96E+02
4.73E-01 7.74E-01 7.74E-01 7.74E-01 7.74E-02 7.74E-02 7.74E-02 7.74E-02 7.74E-03	216-Z-4	_				E-04					3.93E-02	_			3.93E-02	3.93E-02	3.93E-02
17.74E-01 17.4E-01 17.6E-01 14.0E-01 14.0E-00	216-Z-5					E+02					-		-		Ь.	μ.	1.94E+02
7.37Fe.02 5.64Fe.02 5.64Fe.02 5.64Fe.02 5.64Fe.02 5.64Fe.03 5.64Fe	216-Z-6	_			1.48E+00	E+00									_	_	2.09E+00
0.00E+00 0.0	216-Z-7	_				E+02	-				_				5.82E+02	-	5.82E+02
8 3.17E-03 3.17E-03 3.0E-00 3.0FE-03 3.0FE-03 1.29FE-03 1.29E-03 1.28E-03 1	:18-E-10	0.00E+00			0.00E+00									: 1	_	\vdash	0.00E+00
V 142E-02 1.37E-02 1.37E-02 1.37E-02 1.37E-02 1.37E-02 1.32E-02 1.22E-02 1.	18-E-Cores	3.17E-03	3.11E-03	3.06E-03							2.72E-03		_ 1		2.54E-03	2.50E-03	2.46E-03
0.00E+00 0.00E+00	18-E-LLW				1.35E-02	1					-	-	1.18E-02	1 1	1.14E-02	-	1.10E-02
EX. DOBE-HOL 0.000E+00	:18-W-3A	_			0.00E+00							-	0.00E+00		-	⊢ ,	0.00E+00
0.00E+00 0.00E+00	18-W-3AE	\rightarrow		0.00E+00	0.00E+00	0.00E+00 C		0.00E+00	0.00E+00 (0.00E+00		0.00E+00	0.00E+00	0.00E+00	0.00E+00		0.00E+00
0.00E+00 0.00E+00	18-W-4B			0.00E+00	0.00E+00	0.00E+00 C		0.00E+00	0.00E+00	0.00E+00	_	0.00E+00	0.00E+00	0.00E+00	0.00E+00		0.00E+00
0.00E+00 0.0	18-W-4C			0.00E+00	0.00E+00	E+00		0.00E+00		0.00E+00		0.00E+00	0.00E+00	0.00E+00			0.00E+00
0.00E+00 0.0	18-W-5	0.00E+00		0.00E+00	0.00E+00	E+00		0.00E+00		0.00E+00		0.00E+00	0.00E+00	0.00E+00			0.00E+00
0.00E+00 0.00E+00	.41-A-101	0.00E+00	- 1	0.00E+00	0.00E+00	0.00E+00 C		0.00E+00		0.00E+00		0.00E+00	0.00E+00				0.00E+00
0.00E+00 0.00E+00	41-A-102	0.00E+00		0.00E+00	0.00E+00	0.00E+00 C		0.00E+00		0.00E+00		0.00E+00	0.00E+00	0.00E+00	0.00E+00	0.00E+00	0.00E+00
1.28E-05 1.23E-05 1.2	41-A-103	- 1		0.00E+00	0.00E+00	0.00E+00 C		0.00E+00		0.00E+00		0.00E+00		0.00E+00	0.00E+00	0.00E+00	0.00E+00
1.29E-05 1.28E-05 1.2	41-A-104		1.23E-05	$\overline{}$					_	\rightarrow		\rightarrow		-		1.23E-05	1.23E-05
0.00E+00 0.0	41-A-105	- 1		1.28E-05		E-05		- 1	L		_	$\overline{}$	_	-		\rightarrow	6.41E+00
0.00E+00 0.0	41-A-106				0.00E+00	9		- 1	- I	0.00E+00					- 1	\rightarrow	0.00E+00
0.00E+00 0.0	241-AN-101			0.00E+00	0.00E+00 (E+0			- 1	0.00E+00				1		_	0.00E+00
0.00E+00 0.0	241-AN-102			0.00E+00	0.00E+00	£			- 1	0.00E+00	- 1	0.00E+00	0.00E+00			_	0.00E+00
0.00E+00 0.0	241-AN-103	- 1			0.00E+00	0 1 1				0.00E+00	- 1	0.00E+00	0.00E+00			_	0.00E+00
0.00E+00 0.0	241-AN-104	- 1	- 1		0.00E+00	E+00						0.00E+00	0.00E+00			$\overline{}$	0.00E+00
0.00E+00 0.0	241-AN-105				0.00E+00	E+00			0.00E+00			0.00E+00	0.00E+00			_	0.00E+00
	241-AN-106			0.00E+00	0.00E+00 ().00E+00 (0.00E+00	0.00E+00	0.00E+00			0.00E+00	0.00E+00			0.00E+00

e di S	1960	1961	1962	1963	1964	1988	1066	1067	100	1060	1070	1074	4070	4072	707	4075
241-AN-107	0.05	000	00000		00+300	000		0011000	001100	001		5	7/6	00.700.0	+ CC C	00.0
241-AP-101	0.00E+00	- 1	0.001.00	0.005-100	0.005+00	0.00=+00		0.00	_	0.005+00	0.0001100	0.00=+00	0.00=+00	0.00E+00	0.00E+00	0.00E+00
241-AP-102	0.00E+00		0.001.00	0.001	0.001,00			0.005		0.00	0.000100	0.001	0.00=+00	0.00=+00	0.00E+00	0.00E+00
241-AP-102	0.005+00		0.005		0.00		0.005+00	0.00=+00		0.00=+00	0.00=+00	0.00=+00	0.00E+00	0.00E+00	0.00E+00	0.00E+00
241 AD 104	0.000		0.005.100	_	0.005	_		0.005+00		0.00=+00	0.00=+00	0.00=+00	0.00E+00	0.00E+00	0.00E+00	0.00E+00
244 40 405	0.005-00		0.005	0.001	0.005+00			0.00E+00		0.00E+00	0.00E+00	0.00E+00	0.00E+00	0.00E+00	0.00=+00	0.00E+00
Z41-AP-105	0.00E+00	- 1	0.00E+00		0.00E+00		- 1	0.00E+00	- 1	0.00E+00	0.00E+00	0.00E+00	0.00E+00	0.00E+00	0.00E+00	0.00E+00
241-AP-106	0.00E+00	0.00E+00 0.00E+00		0.00E+00	0.00E+00	_		0.00E+00		0.00E+00	0.00E+00	0.00E+00	0.00E+00	0.00E+00	0.00E+00	0.00E+00
241-AP-107	0.00E+00	0.00E+00 0.00E+00	0.00E+00	0.00E+00	0.00E+00	0.00E+00		0.00E+00	0.00E+00	0.00E+00	0.00E+00	0.00E+00	0.00E+00	0.00E+00	0.00E+00	0.00E+00
241-AP-108	0.00E+00	0.00E+00 0.00E+00 0.00E+00	0.00E+00		0.00E+00	0.00E+00	0.00E+00	0.00E+00	0.00E+00	0.00E+00	0.00E+00	0.00E+00	0.00E+00	0.00E+00	0.00E+00	0.00E+00
241-AW-101	0.00E+00	0.00E+00 0.00E+00	0.00E+00	0.00E+00	0.00E+00	0.00E+00	0.00E+00	0.00E+00	0.00E+00 0.00E+00	0.00E+00	0.00E+00	0.00E+00	0.00E+00	0.00E+00	0.00E+00	0.00E+00
241-AW-102	0.00E+00	0.00E+00 0.00E+00 0.00E+00 0.00E+00	0.00E+00	0.00E+00	0.00E+00	0.00E+00	0.00E+00 0.00E+00	0.00E+00	0.00E+00	0.00E+00	0.00E+00	0.00E+00	0.00E+00	0.00E+00	0.00E+00	0.00E+00
241-AW-103	0.00E+00	0.00E+00 0.00E+00	0.00E+00	0.00E+00 0.00E+00	0.00E+00	0.00E+00	0.00E+00	0.00E+00	0.00E+00	0.00E+00	0.00E+00	0.00E+00	0.00E+00	0.00E+00	0.00E+00	0.00E+00
241-AW-104	0.00E+00	0.00E+00 0.00E+00	0.00E+00	0.00E+00 0.00E+00	0.00E+00	0.00E+00	0.00E+00	0.00E+00	0.00E+00	0.00E+00	0.00E+00	0.00E+00	0.00E+00	0.00E+00	0.00E+00	0.00E+00
241-AW-105	0.00E+00		0.00E+00	0.00E+00 0.00E+00	0.00E+00	0.00E+00	0.00E+00	0.00E+00	0.00E+00	0.00E+00	0.00E+00	0.00E+00	0.00E+00	0.00E+00	0.00E+00	0.00E+00
241-AW-106	0.00E+00		0.00E+00	0.00E+00 0.00E+00	0.00E+00	0.00E+00	0.00E+00	0.00E+00	0.00E+00	0.00E+00	0.00E+00	0.00E+00	0.00E+00	0.00E+00	0.00E+00	0.00E+00
241-AX-101	0.00E+00	0.00E+00 0.00E+00	0.00E+00	0.00E+00 0.00I	0.00E+00	0.00E+00	0.00E+00	0.00E+00	0.00E+00	0.00E+00	0.00E+00	0.00E+00	0.00E+00	0.00E+00	0.00E+00	0.00E+00
241-AX-102	0.00E+00		0.00E+00	0.00E+00	0.00E+00	0.00E+00 0.00E+00		0.00E+00	0.00E+00	0.00E+00	0.00E+00	0.00E+00	0.00E+00	0.00E+00	0.00E+00	0.00E+00
241-AX-103	0.00E+00			0.00E+00	0.00E+00	0.00E+00	0.00E+00	0.00E+00	0.00E+00	0.00E+00	0.00E+00	0.00E+00	0.00E+00	0.00E+00	0.00E+00	0.00E+00
241-AX-104	0.00E+00			0.00E+00 0.00E+00	0.00E+00	0.00E+00 0.00E+00		0.00E+00	0.00E+00	0.00E+00	0.00E+00	0.00E+00	0.00E+00	0.00E+00	0.00E+00	0.00E+00
241-AY-101	0.00E+00	0.00E+00	0.00E+00		0.00E+00	0.00E+00	0.00E+00	0.00E+00	0.00E+00	0.00E+00	0.00E+00	0.00E+00	0.00E+00	0.00E+00	0.00E+00	0.00E+00
241-AY-102	0.00E+00	0.00E+00		0.00E+00	0.00E+00	0.00E+00	0.00E+00	0.00E+00	0.00E+00	0.00E+00	0.00E+00	0.00E+00	0.00E+00	0.00E+00	0.00E+00	0.00E+00
241-AZ-101	0.00E+00				0.00E+00	0.00E+00		0.00E+00	0.00E+00		0.00E+00	0.00E+00	0.00E+00	0.00E+00	0.00E+00	0.00E+00
241-AZ-102	0.00E+00				0.00E+00	0.00E+00	0.00E+00	0.00E+00	0.00E+00	0.00E+00	0.00E+00	0.00E+00	0.00E+00	0.00E+00	0.00E+00	0.00E+00
241-B-101	4.46E-08	4.44E-08	4.44E-08		4.46E-08	4.44E-08		4.44E-08	4.46E-08	4.44E-08	4.44E-08	4.44E-08	4.46E-08	4.44E-08	3.29E-06	1.03E-03
241-B-102	4.45E-08	4.44E-08	4.44E-08		4.45E-08	4.44E-08	4.44E-08	4.44E-08	4.45E-08	4.44E-08	4.44E-08	4.44E-08	4.45E-08	4.44E-08	3.29E-06	1.03E-03
241-B-103	4.46E-08	_	4.44E-08	4.44E-08	4.46E-08	4.44E-08	4.44E-08	4.44E-08	4.46E-08	4.44E-08	4.44E-08	4.44E-08	4.46E-08	4.44E-08	3.29E-06	1.03E-03
241-B-104	5.93E-08		5.92E-08	5.92E-08	5.93E-08	5.92E-08	5.92E-08	5.92E-08	5.93E-08	5.92E-08	5.92E-08	5.92E-08	5.93E-08	5.92E-08	5.92E-08	7.16E-07
241-B-105	4.22E-05		4.21E-05	4.21E-05	4.22E-05	4.21E-05	4.21E-05	4.21E-05	4.22E-05	4.21E-05	4.21E-05	7.60E-03	2.09E+00	2.21E+00	1.73E+00	1.44E+00
241-B-106	3.40E-08	3.39E-08	3.39E-08	3.39E-08	3.40E-08	3.39E-08		3.39E-08	\rightarrow	3.39E-08	3.39E-08	3.39E-08	3.40E-08	3.39E-08	3.39E-08	3.39E-08
241-B-107	9.09E-08		9.06E-08	9.06E-08	9.09E-08	9.06E-08	_	9.39E+00		3.18E+00	2.36E+00	1.86E+00	1.54E+00	1.31E+00	1.15E+00	1.04E+00
241-B-108	4.46E-08		4.45E-08	4.45E-08	4.46E-08	4.45E-08	4.45E-08	4.45E-08	4.46E-08	4.45E-08	4.45E-08	4.45E-08	4.46E-08	4.45E-08	3.30E-06	1.03E-03
241-B-109	5.93E-08	5.92E-08	5.92E-08	5.92E-08	5.93E-08	5.92E-08	5.92E-08	5.92E-08	5.93E-08	5.92E-08	5.92E-08	5.92E-08	5.93E-08	5.92E-08	5.92E-08	7.16E-07
241-B-110	2.50E-11		2.49E-11	2.49E-11	2.50E-11	2.49E-11	2.49E-11	2.49E-11	2.50E-11	2.49E-11	2.55E+01	4.20E+01	1.06E+01	5.50E+00	3.61E+00	2.62E+00
241-B-111	4.46E-08		4.44E-08	4.44E-08	4.46E-08	4.44E-08	4.44E-08	4.44E-08	4.46E-08	4.44E-08	4.44E-08	4.44E-08	4.46E-08	4.44E-08	3.29E-06	1.03E-03
241-B-112	5.94E-08		5.92E-08		5.94E-08	5.92E-08	5.92E-08	5.92E-08	5.94E-08	5.92E-08	5.92E-08	5.92E-08	5.94E-08	5.92E-08	5.92E-08	7.17E-07
241-B-201	2.91E-09		2.90E-09		2.91E-09	2.90E-09	2.10E+00	6.66E-01	3.56E-01	2.33E-01	1.71E-01	1.34E-01	1.10E-01	9.35E-02	8.20E-02	7.39E-02
241-B-202	2.96E-09		2.95E-09	2.95E-09	2.96E-09	2.95E-09	2.95E-09	2.95E-09	2.96E-09	2.95E-09	2.95E-09	2.95E-09	2.96E-09	2.95E-09	2.95E-09	2.95E-09
241-B-203	1.62E-08		1.62E-08	1.62E-08	1.62E-08	1.62E-08	1.62E-08	1.62E-08	6.68E-05	6.41E-02	1.43E-01	1.24E-01	1.04E-01	8.87E-02	7.86E-02	7.15E-02
241-B-204	7.72E-09	7.70E-09	7.70E-09	7.70E-09	7.72E-09	7.70E-09	7.70E-09	1.86E-04	2.30E-01	2.09E-01	1.53E-01	1.22E-01	1.02E-01	8.78E-02	7.80E-02	7.12E-02
241-BX-101	3.85E-06		3.84E-06	3.84E-06	3.85E-06	3.84E-06	3.84E-06	3.84E-06	3.85E-06	3.84E-06	3.84E-06	3.84E-06	3.85E-06	3.84E-06	3.84E-06	3.84E-06
241-BX-102	1.05E+00	9.00E-01	7.91E-01	7.07E-01	6.47E-01	6.06E-01	5.93E-01	6.10E-01	6.56E-01	7.10E-01	7.62E-01	7.97E-01	8.20E-01	8.28E-01	8.32E-01	8.34E-01

8K-107	0,10	0007		7	4000	7007	1007	7007	100	0007	000	3.07				, = 6,	
3.28E-08 5.28E-08 5.28E-08 5.28E-08 5.28E-08 5.21E-08	Site	Dag.	\perp	7961	1963	1964	1965	1966	1967	1968	1969	1970	1971	1972		1974	1975
4 5.22E-08 5.21E-08 5	241-BX-103	3.64E-08	_	3.63E-08	3.63E-08	3.64E-08	3.63E-08	3.63E-08	3.63E-08	3.64E-08	3.63E-08	3.63E-08	3.63E-08	3.64E-08	3.63E-08	3.63E-08	3.63E-08
5 5.22E-03 5.21E-03 5.21E-03 5.21E-03 5.21E-03 5.21E-03 5.22E-03 5.22E-03 5.21E-03 5.21E-03 5.22E-03 5	241-BX-104	5.22E-08		5.21E-08	5.21E-08	5.22E-08	5.21E-08	5.21E-08	5.21E-08	5.22E-08	5.21E-08	5.21E-08	5.21E-08	5.22E-08	5.21E-08	5.21E-08	5.21E-08
6 522E-08 521E-08 41-BX-105	5.22E-08		5.21E-08	5.21E-08	5.22E-08	5.21E-08	5.21E-08	5.21E-08	5.22E-08	5.21E-08	5.21E-08	5.21E-08	5.22E-08	5.21E-08	5.21E-08	5.21E-08	
7. 3646-08 3826-08 3826-08 3826-08 3826-08 3826-08 3826-08 3826-08 3826-08 3826-08 5262-09 5226-09 522	241-BX-106	5.22E-08		5.21E-08	5.21E-08	5.22E-08	5.21E-08	5.21E-08	5.21E-08	5.22E-08	5.21E-08	5.21E-08	5.21E-08	5.22E-08	5.21E-08	5.21E-08	5.21E-08
6 648E-0 644E-0 647E-0 647E-0 647E-0 644E-0 647E-0	241-BX-107	3.64E-08		3.63E-08	3.63E-08	3.64E-08	3.63E-08	3.63E-08	3.63E-08	3.64E-08	3.63E-08	3.63E-08	3.63E-08	3.64E-08	3.63E-08	3.63E-08	3.63E-08
9 6 48E-08 6 47E-08 6 47E-08 6 48E-08 6 47E-08 6 44E-08 6 47E-08 6	241-BX-108	5.23E-08		5.21E-08	5.21E-08	5.23E-08	5.21E-08	5.21E-08	5.21E-08	5.23E-08	5.21E-08	5.21E-08	5.21E-08	5.23E-08	5.21E-08	5.21E-08	5.21E-08
0 5.22E-08 5.21E-08 5.21E-08 5.21E-08 5.21E-08 5.21E-08 5.21E-08 5.21E-08 5.21E-09 6.21E-09 6.	241-BX-109	6.48E-08	_	6.47E-08	6.47E-08	6.48E-08	6.47E-08	6.47E-08	6.47E-08	6.48E-08	6.47E-08	6.47E-08	6.47E-08	6.48E-08	6.47E-08	6.47E-08	6.47E-08
1 2.40E-08 1.32E-08 0.45E-08 0.44E-08 0	241-BX-110	5.22E-08		5.21E-08	5.21E-08	5.22E-08	5.21E-08	5.21E-08	5.21E-08	5.22E-08	5.21E-08	5.21E-08	5.21E-08	5.22E-08	5.21E-08	5.21E-08	5.21E-08
2 648E-08 647E-08 647E-08 647E-08 644E-08 41-BX-111	2.40E-05		2.39E-05	2.39E-05	2.40E-05	2.39E-05	2.39E-05	2.39E-05	9.39E-03	1.10E+00	1.97E+00	1.77E+00	1.50E+00	Ľ	1.14E+00	1.04E+00	
6.48E-08 64E-08	241-BX-112	6.49E-08		6.47E-08	6.47E-08	6.49E-08	6.47E-08	6.47E-08	6.47E-08	6.49E-08	6.47E-08	6.47E-08	6.47E-08	6.49E-08	6.47E-08	6.47E-08	6.47E-08
2 6.48E-08 6.47E-08 6.47E-08 6.47E-08 6.47E-08 6.47E-08 6.47E-09 6.	241-BY-101	6.48E-08	L.	6.46E-08	6.46E-08	6.48E-08	6.46E-08	6.46E-08	6.46E-08	6.48E-08	6.46E-08	6.46E-08	6.46E-08	6.48E-08	6.46E-08	6.46E-08	6.46E-08
3 7.54E-08 7.52E-08 7.52E-08 7.52E-08 7.52E-08 7.52E-08 7.52E-08 7.52E-09 7.	241-BY-102	6.49E-08		6.47E-08	6.47E-08	6.49E-08	6.47E-08	6.47E-08	6.47E-08	6.49E-08	6.47E-08	6.47E-08	6.47E-08	6.49E-08	6.47E-08	6.47E-08	6.47E-08
4 6.48E-08 6.48E-09 6.48E-08 6.48E-08 6.48E-08 6.48E-08 6.48E-08 6.48E-08 6.48E-08 6.48E-08 6.48E-08 6.	241-BY-103	7.54E-08		7.52E-08	7.52E-08	7.54E-08	7.52E-08	7.52E-08	7.52E-08	7.54E-08	7.52E-08	7.52E-08	7.52E-08	7.54E-08	7.52E-08	7.52E-08	3.30E+00
5 4.17E-08 4.16E-08 6.46E-08 6.	241-BY-104	6.48E-08		6.46E-08	6.46E-08	6.48E-08	6.46E-08	6.46E-08	6.46E-08	6.48E-08	6.46E-08	6.46E-08	6.46E-08	6.48E-08	6.46E-08	6.46E-08	6.46E-08
6 5.71E.08 5.70E.08 5.70E.08 6.70E.08 6.70E.08 6.70E.08 5.70E.08 6.70E.08 6	241-BY-105	4.17E-08		4.16E-08	4.16E-08	4.17E-08	4.16E-08	4.16E-08	4.16E-08	4.17E-08	4.16E-08	4.16E-08	4.16E-08	4.17E-08	4.16E-08	4.16E-08	4.16E-08
7. 6 48E-08 6 48E-08	241-BY-106	5.71E-08		5.70E-08	5.70E-08	5.71E-08	5.70E-08	5.70E-08	5.70E-08	5.71E-08	5.70E-08	5.70E-08	5.70E-08	5.71E-08	5.70E-08	5.70E-08	5.70E-08
8 611E-08 6 59E-08 6 59E-08 6 85E-08 6 61E-08 6 57E-08 6	241-BY-107	6.48E-08		6.46E-08	6.46E-08	6.48E-08	6.46E-08	6.46E-08	6.46E-08	6.48E-08	6.46E-08	6.46E-08	6.46E-08	6.48E-08	6.46E-08	6.46E-08	6.46E-08
99 5.71E-08 5.70E-08 4.70E-08 4.70E-09 4	241-BY-108	8.61E-08		8.59E-08	8.59E-08	8.61E-08	8.59E-08	8.59E-08	8.59E-08	8.61E-08	8.59E-08	8.59E-08	8.59E-08	8.61E-08	8.59E-08	1.84E+00	4.60E+00
0 4.16E-08 4.15E-04 4.15E-08 4.15E-09 4.15E-09 4.15E-09 4.15E-09 4.15E-09 4.	241-BY-109	5.71E-08		5.70E-08	5.70E-08	5.71E-08	5.70E-08	5.70E-08	5.70E-08	5.71E-08	5.70E-08	5.70E-08	5.70E-08	5.71E-08	5.70E-08	5.70E-08	5.70E-08
1 4,33E-08 4,32E-08 4,	241-BY-110	4.16E-08		4.15E-08	4.15E-08	4.16E-08	4.15E-08	4.15E-08	4.15E-08	4.16E-08	4.15E-08	4.15E-08	4.15E-08	4.16E-08	4.15E-08	4.15E-08	4.15E-08
2 417E-08 416E-08 417E-04 117E-04 41-BY-111	4.33E-08		4.32E-08	4.32E-08	4.33E-08	4.32E-08	4.32E-08	4.32E-08	4.33E-08	4.32E-08	4.32E-08	4.32E-08	4.33E-08	4.32E-08	4.32E-08	4.32E-08	
117E-04 117E-04 <t< td=""><td>241-BY-112</td><td>4.17E-08</td><td>1</td><td>4.16E-08</td><td>4.16E-08</td><td>4.17E-08</td><td>4.16E-08</td><td>4.16E-08</td><td>4.16E-08</td><td>4.17E-08</td><td>4.16E-08</td><td>4.16E-08</td><td>4.16E-08</td><td>4.17E-08</td><td>4.16E-08</td><td>4.16E-08</td><td>4.16E-08</td></t<>	241-BY-112	4.17E-08	1	4.16E-08	4.16E-08	4.17E-08	4.16E-08	4.16E-08	4.16E-08	4.17E-08	4.16E-08	4.16E-08	4.16E-08	4.17E-08	4.16E-08	4.16E-08	4.16E-08
1.17E-04 1.04E-04	241-C-101	1.17E-04		1.17E-04	1.17E-04	1.17E-04	1.17E-04	1.17E-04	1.17E-04	1.17E-04	1.17E-04	1.17E-04	1.17E-04	1.17E-04	1.17E-04	1.17E-04	1.17E-04
1.17E-04 1.17E-04	241-C-102	1.17E-04		1.17E-04	1.17E-04	1.17E-04	1.17E-04	1.17E-04	1.17E-04	1.17E-04	1.17E-04	1.17E-04	1.17E-04	1.17E-04	1.17E-04	1.17E-04	1.17E-04
1.17E-04 1.06E-04 1.88E-04 1.86E-04 1.86E-04 1.76E-04 1.76E-04	241-C-103	1.17E-04		1.17E-04	1.17E-04	1.17E-04	1.17E-04	1.17E-04	1.17E-04	1.17E-04	1.17E-04	1.17E-04	1.17E-04	1.17E-04	1.17E-04	1.17E-04	1.17E-04
1.88E-04 1.04E-04	241-C-104	1.17E-04		1.17E-04	1.17E-04	1.17E-04	1.17E-04	1.17E-04	1.17E-04	1.17E-04	1.17E-04	1.17E-04	1.17E-04	1.17E-04	1.17E-04	1.17E-04	1.17E-04
1.04E-04 1.04E-04	241-C-105	1.88E-04		1.88E-04	1.88E-04	1.88E-04	1.88E-04	1.88E-04	1.88E-04	1.88E-04	1.88E-04	1.88E-04	1.88E-04	1.88E-04	1.88E-04	1.88E-04	1.88E-04
1.17E-04 1.17E-04	241-C-106	1.04E-04	_!	1.04E-04	1.04E-04	1.04E-04	1.04E-04	1.04E-04	1.04E-04	1.04E-04	1.04E-04	1.04E-04	1.04E-04	1.04E-04	1.04E-04	1.04E-04	1.04E-04
1.04E-04 1.04E-04	241-C-107	1.17E-04		1.17E-04	1.17E-04	1.17E-04	1.17E-04	1.17E-04	1.17E-04	1.17E-04	1.17E-04	1.17E-04	1.17E-04	1.17E-04	1.17E-04	1.17E-04	1.17E-04
1.05E-04 1.05E-04	241-C-108	1.04E-04		1.04E-04	1.04E-04	1.04E-04	1.04E-04	1.04E-04	1.04E-04	1.04E-04	1.04E-04	1.04E-04	1.04E-04	1.04E-04	1.04E-04	1.04E-04	1.04E-04
1.17E-04 1.17E-04	241-C-109	1.05E-04	_	1.05E-04	1.05E-04	1.05E-04	1.05E-04	1.05E-04	1.05E-04	1.05E-04	1.05E-04	1.05E-04	1.05E-04	1.05E-04	1.05E-04	1.05E-04	1.05E-04
1.17E-04 1.17E-04	241-C-110	1.17E-04		1.17E-04	1.17E-04	1.17E-04	1.17E-04	1.17E-04	1.17E-04	1.17E-04	1.17E-04	1.17E-04	1.17E-04	1.17E-04	1.17E-04	1.17E-04	1.17E-04
1.17E-04 1.17E-04	241-C-111	1.17E-04		1.17E-04	1.17E-04	1.17E-04	1.17E-04	1.17E-04	1.17E-04	1.17E-04	1.17E-04	1.17E-04	1.17E-04	1.17E-04	1.17E-04	1.17E-04	1.17E-04
7.42E-06 7.40E-06 7.30E-06 7.30E-06 7.30E-06 7.30E-06 7.40E-06 7.40E-08	241-C-112	1.17E-04		1.17E-04	1.17E-04	1.17E-04	1.17E-04	1.17E-04	1.17E-04	1.17E-04	1.17E-04	1.17E-04	1.17E-04	1.17E-04	1.17E-04	1.17E-04	1.17E-04
7.41E-06 7.39E-06	241-C-201	7.42E-06		7.40E-06	7.40E-06	7.42E-06	7.40E-06	7.40E-06	7.40E-06	7.42E-06	7.40E-06	7.40E-06	7.40E-06	7.42E-06		7.40E-06	7.40E-06
7.41E-06 7.39E-06 7.39E-08 7.39E-08 7.39E-08 7.39E-08 7.39E-08 7.39E-08 7.39E-08 7.39E-08	241-C-202	7.41E-06		7.39E-06	7.39E-06	7.41E-06	7.39E-06	7.39E-06	7.39E-06	7.41E-06	7.39E-06	7.39E-06	7.39E-06	7.41E-06	7.39E-06	7.39E-06	7.39E-06
7.46E-06 7.44E-06 7.46E-08 7.77E-08 1.77E-08 1.77E-08 1.77E-08 1.77E-08 1.77E-08 1.77E-08 1.77E-08 1.76E-08 1.76E-08 1.76E-08 1.76E-08 1.76E-08 1.77E-08	241-C-203	7.41E-06		7.39E-06	7.39E-06	7.41E-06	7.39E-06	7.39E-06	7.39E-06	7.41E-06	7.39E-06	7.39E-06	7.39E-06	7.41E-06	7.39E-06	7.39E-06	7.39E-06
1.78E-08 1.77E-08	241-C-204	7.46E-06		7.44E-06	7.44E-06	7.46E-06	7.44E-06	7.44E-06	7.44E-06	7.46E-06	7.44E-06	7.44E-06	7.44E-06	7.46E-06		7.44E-06	7.44E-06
1.79E-08 1.78E-08 1.78E-08 1.77E-08 1.7	241-S-101	1.78E-08		1.77E-08	1.77E-08	1.78E-08	1.77E-08	1.77E-08	1.77E-08	1.78E-08	1.77E-08	1.77E-08	1.77E-08	1.78E-08		1.77E-08	1.77E-08
1.77E-08	241-S-102	1.79E-08		1.78E-08	1.78E-08	1.79E-08	1.78E-08	1.78E-08	1.78E-08	1.79E-08	1.78E-08	1.78E-08	1.78E-08	1.79E-08		1.78E-08	1.78E-08
	241-S-103	1.77E-08		1.77E-08	1.77E-08	1.77E-08	1.77E-08	1.77E-08	1.77E-08	1.77E-08	1.77E-08	1.77E-08	1.77E-08	1.77E-08	1.77E-08	1.77E-08	1.77E-08

1975	2 51 0 0 0	1 77F-08	1.77E-08	1.61E-08	1.61E-08	1.62E-08	1.67E-08	1.58E-08	1.63E-08	1 98F-08	1.98E-08	1.63E-08	1.65E-08	2.07E-08	1.54E-04	9.82E-08	1.27E-09	4.65E-11	2.24E-09	1.56E-08	2.19E-03	3.14E-11	1.23E-08	0.00=+00	0.00E+00	2.85E+00	5.00E-09	3.75E-09	5.34E-09	5.34E-09	9.48E+01	4.01E-16	2.00 E-09	5.00E-09	4.01E-10	5.00E-09	2 94F-10	0 0 4 1 1 0 0
1974	3000	1 77F-08	1.77E-08	1.61E-08	1.61E-08	1.62E-08	1.67E-08	1.58E-08	1.63E-08	1 98F-08	1.98E-08	1.63E-08	1.65E-08	2.07E-08	3.33E-06	7.68E-10	1.27E-09	4.65E-11	2.24E-09	1.56E-08	1.36E-04	3.14E-11	1.23E-08	-		3.84E+00 ;						4.01E-16	3.00L-09	5.00E-09	4.01E-10	┸	1_	\perp
1973	00 HVV	1 77F-08	1.77E-08	1.61E-08	1.61E-08	1.62E-08	1.67E-08	1.58E-08	1.63E-08	1.98F-08	1.98E-08	1.63E-08	1.65E-08	2.07E-08	5.56E-09	7.68E-10	1.27E-09	4.65E-11	2.24E-09	1.56E-08	5.93E-06	3.14E-11	1.23E-08	_	_	5.38E+00	5.00E-09	3.75E-09	5.34E-09	_	_	4.01E-16	J.00L-09	5.00E-09	4.0 E-10	5.34F-09	2.94F-10	2 7 7 7 7 7
1972	A AGE DO	1.78F-08	1.77E-08	1.62E-08	1.62E-08	1.62E-08	1.67E-08	1.59E-08	1.63E-08	1.98E-08	1.98E-08	1.64E-08	1.65E-08	2.08E-08	5.58E-09	7.70E-10	1.28E-09	4.66E-11	2.24E-09	1.56E-08	1.28E-08	3.15E-11	1.23E-08	-	_	-	5.01E-09	3.76E-09	5.36E-09	5.35E-09	7.06E-06	4.02E-16	2.0.1	5.UZE-U9	4.02E-10	5.35F-09	2.95E-10	1 1 1
1971	4 44E 00	1 77F-08	1.77E-08	1.61E-08	1.61E-08	1.62E-08	1.67E-08	1.58E-08	1.63E-08	1.98E-08	1.98E-08	1.63E-08	1.65E-08	2.07E-08	5.56E-09	7.68E-10	1.27E-09	4.65E-11	2.24E-09	1.56E-08	1.27E-08	3.14E-11	1.23E-08	0.00E+00	0.00E+00	7.53E+00	5.00E-09	3.75E-09	5.34E-09	5.34E-09	7.04E-06	4.01E-16	2.00.	5.00E-09	4.01E-10	5.34F-09	2.94F-10	L
1970	4 44E-00	1.77F-08	1.77E-08	1.61E-08	1.61E-08	1.62E-08	1.67E-08	1.58E-08	1.63E-08	1.98E-08	1.98E-08	1.63E-08	1.65E-08	2.07E-08	5.56E-09	7.68E-10	1.27E-09	4.65E-11	2.24E-09	1.56E-08	1.27E-08	3.14E-11	1.23E-08	0.00E+00	0.00E+00	2.20E-01	5.00E-09	3.75E-09	5.34E-09	5.34E-09	7.04E-06	4.01E-16	3.00L-09	5.00E-09	01-10.4	5.34F-09	2.94F-10	1 1 1 1 1
000	4 44E-00	1.77E-08	1.77E-08	1.61E-08	1.61E-08	1.62E-08	1.67E-08	1.58E-08	1.63E-08	1.98E-08	1.98E-08	1.63E-08	1.65E-08	2.07E-08	5.56E-09	7.68E-10	1.27E-09	4.65E-11	2.24E-09	1.56E-08	1.27E-08	3.14E-11	1.23E-08	0.001+00	0.00E+00	3.52E-11	5.00E-09	3.75E-09	5.34E-09	5.34E-09	7.04E-06	4.01E-16	3.00L-03	3.00E-09	01-10	5.34F-09	2.94F-10	
1968	4 46F-09	1.78E-08	1.77E-08	1.62E-08	1.62E-08	1.62E-08	1.67E-08	1.59E-08	1.63E-08 2.10F-08	1.98E-08	1.98E-08	1.64E-08	1.65E-08	2.08E-08	5.58E-09	7.70E-10	1.28E-09	4.66E-11	2.24E-09	1.56E-08	1.28E-08	3.15E-11	1.23E-08	0.005-00	0.00E+00	5.36E-16	5.01E-09	3.76E-09	5.36E-09	5.35E-09	7.06E-06	4.02E-16	2.01	5.02E-09	4.025-10	5.35F-09	2.95F-10	0 0 0 0
1967	4 44F-09	1.77E-08	1.77E-08	1.61E-08	1.61E-08	1.62E-08	1.67E-08	1.58E-08	1.63E-08	1.98E-08	1.98E-08	1.63E-08	1.65E-08	2.07E-08	5.56E-09	7.68E-10	1.27E-09	4.65E-11	2.24E-09	1.56E-08	1.27E-08	3.14E-11	1.23E-08	0.001-00	0.00E+00	5.35E-16	5.00E-09	3.75E-09	5.34E-09	5.34E-09	7.04E-06	4.01E-16	3.00-03	5.00E-09	0 -1 0	5.34F-09	2 94F-10	1 1 1
1966	4 44F-09	1.77E-08	1.77E-08	1.61E-08	1.61E-08	1.62E-08	1.67E-08	1.58E-08	7.63E-08	1.98E-08	1.98E-08	1.63E-08	1.65E-08	2.07E-08	5.56E-09	7.68E-10	1.27E-09	4.65E-11	2.24E-09	1.56E-08	1.27E-08	3.14E-11	1.23E-08	0.00E+00	0.00E+00	5.35E-16	5.00E-09	3.75E-09	5.34E-09	5.34E-09	7.04E-06	4.01E-16	3.00F-09	3.00E-09	01-10	5.34F-09	2.94E-10	1 1 7 0 0
1965	4 44F-09	1.77E-08	1.77E-08	1.61E-08	1.61E-08	1.62E-08	1.67E-08	1.58E-08	1.63E-08	1.98E-08	1.98E-08	1.63E-08	1.65E-08	2.07E-08	5.56E-09	7.68E-10	1.27E-09	4.65E-11	2.24E-09	1.56E-08	1.27E-08	3.14E-11	1.23E-08	0.00E+00	0.00E+00	5.35E-16	5.00E-09	3.75E-09	5.34E-09	5.34E-09	7.04E-06	4.01E-16	3.00L-03	3.00E-09	4.01-10	5.34F-09	2.94E-10	1 1 1
1964	4 46F-09	1.78E-08	1.77E-08	1.62E-08	1.62E-08	1.62E-08	1.67E-08	1.59E-08	1.63E-08	1.98E-08	1.98E-08	1.64E-08	1.65E-08	2.08E-08	5.58E-09	7.70E-10	1.28E-09	4.66E-11	2.24E-09	1.56E-08	1.28E-08	3.15E-11	1.23E-08	0.00L 100	0.00E+00	5.36E-16	5.01E-09	3.76E-09	5.36E-09	5.35E-09	7.06E-06	4.02E-16	2.015	3.UZE-U9	4.02E-10	5.35E-09	2.95E-10	L
1963	4 44F-09	1.77E-08	1.77E-08	1.61E-08	1.61E-08	1.62E-08	1.67E-08	1.58E-08	1.53E-08 2.10E-08	1.98E-08	1.98E-08	1.63E-08	1.65E-08	2.07E-08	5.56E-09	7.68E-10	1.27E-09	4.65E-11	2.24E-09	1.56E-08	1.27E-08	3.14E-11	1.23E-08	0.00E+00	0.00E+00	5.35E-16	5.00E-09	3.75E-09	5.34E-09	5.34E-09	7.04E-06	4.01E-16	2.000	3.00E-09	4.01-10	5.34E-09	2.94E-10	24 170
1962	4 44F-09	1.77E-08	1.77E-08	1.61E-08	1.61E-08	1.62E-08	1.67E-08	1.58E-08	1.63E-08 2.10E-08	1.98E-08	1.98E-08	1.63E-08	1.65E-08	2.07E-08	5.56E-09	7.68E-10	1.27E-09	4.65E-11	2.24E-09	1.56E-08	1.27E-08	3.14E-11	1.23E-08	0.00E+00	0.00E+00	5.35E-16	5.00E-09	3.75E-09	5.34E-09	5.34E-09	7.04E-06	4.01E-10	5.00E-03	3.00E-U9	7.015	5.34E-09	2.94E-10	1 1 1 0 0
1961	4 44F-09	1.77E-08	1.77E-08	1.61E-08	1.61E-08	1.62E-08	1.67E-08	1.58E-08	1.53E-08 2.10E-08	1.98E-08	1.98E-08	1.63E-08	1.65E-08	2.07E-08	5.56E-09	7.68E-10	1.27E-09	4.65E-11	2.24E-09	1.56E-08	1.27E-08	3.14E-11	1.23E-08	0.00E+00	0.00E+00	5.35E-16	5.00E-09	3.75E-09	5.34E-09	5.34E-09	7.04E-06	4.01E-10	5.00E-03	3.00E-09	F.00E.10	5.34E-09	2.94E-10	0 04 1 40
1960	4 46F-09	1.78E-08	1.77E-08	1.62E-08	1.62E-08	1.62E-08	1.67E-08	1.59E-08	1.53E-08 2.10E-08	1.98E-08	1.98E-08	1.64E-08	1.65E-08	2.08E-08	5.58E-09	7.70E-10	1.28E-09	4.66E-11	2.24E-09	1.56E-08	1.28E-08	3.15E-11	1.23E-08	0.00E+00	0.00E+00	5.36E-16	5.01E-09	3.76E-09	5.36E-09	5.35E-09	7.06E-06	4.02E-15	2007	3.02E-U9	4.02E-10	5.35E-09	2.95E-10	2 OFE 10
Site	241-S-104	241-S-105	241-S-106	241-S-107	241-S-108	241-S-109	241-S-110	241-S-111	241-SX-101	241-SX-102	241-SX-103	241-SX-104	241-SX-105	241-SX-106	241-SX-107	241-SX-108	241-SX-109	241-SX-110	241-SX-111	241-SX-112	241-SX-113	241-SX-114	241-SX-115	241-SY-102	241-SY-103	241-T-101	241-T-102	241-T-103	241-T-104	241-T-105	241-1-106	241-1-10/ 241-1-10/	244 T 400	241-1-109	241-1-110 241 T 111	241-T-112	241-T-201	744 T 200

1961 1962 1963 1964 1965 1966 2.94E-10 2.94E-10 2.94E-10 2.95E-10 2.94E-10 2.94E-10	1962 1963 1964 1965 1966 2.94E-10 2.94E-10 2.94E-10 2.94E-10 2.94	1963 1964 1965 1966 2.94E-10 2.95E-10 2.94E-10 2.94E-10 2.94	1965 1966 2.94E-10 2.94E-10 2.94	1966 2.94E-10 2.94	2.94	196. 2.94E-10	- L	1968 2.95E-10	1969 2.94E-10	1970 2.94E-10	1971 2.94E-10	1972 2.95E-10	1973 2.94E-10	1974 2.94E-10	1975 2.94E-10
2.95E-10 2.94E-10 2.94E-10 2.94E-10 2.95	2.94E-10	_	2.95	2.95E-10	2.94E-10	2.94E-10	2.94E-10	2.95E-10	2.94E-10	2.94E-10	2.94E-10	2.95E-10	2.94E-10	2.94E-10	2.94E-10
5.08E-09 5.08E-09 5.08E-09 5.09E-09	5.08E-09 5.09E-09	5.09E-09	\perp	1 10	5.08E-09	5.08E-09	5.08E-09	5.09E-09	5.08E-09	5.08E-09	5.08E-09	5.09E-09	5.08E-09	5.08E-09	5.08E-09
5.08E-09 5.08E-09 5.08E-09 5.10E-09	5.08E-09 5.08E-09 5.10E-09	5.10E-09		rc.	5.08E-09	5.08E-09	5.08E-09	5.10E-09	5.08E-09	5.08E-09	5.08E-09	5.10E-09	5.08E-09	5.08E-09	5.08E-09
5.08E-09 5.08E-09 5.08E-09 5.10E-09	5.08E-09 5.08E-09 5.10E-09	5.10E-09		LΩ	1	5.08E-09	5.08E-09	5.10E-09	5.08E-09	5.08E-09	5.08E-09	5.10E-09	5.08E-09	5.08E-09	5.08E-09
4.16E-09 4.16E-09 4.16E-09	4.16E-09		4.17E-09		_	4.16E-09	4.16E-09	4.17E-09	4.16E-09	4.16E-09	4.16E-09	4.17E-09	4.16E-09	4.16E-09	4.16E-09
4.24E-10 4.24E-10 4.24E-10	4.24E-10	_	4.25E-10	- 1	_	4.24E-10	4.24E-10	4.25E-10	4.24E-10	4.24E-10	4.24E-10	4.25E-10	4.24E-10	4.24E-10	4.24E-10
2.75E-11 2.75E-11 2.75E-11	2.75E-11 2.75E-11		2.76E-11	- 1	\perp	2.75E-11	2.75E-11	2.76E-11	2.75E-11	2.75E-11	2.75E-11	2.76E-11	2.75E-11	2.75E-11	2.75E-11
4.16E-09 4.16E-09 4.16E-09	4.16E-09 4.16E-09		4.17E-09	\rightarrow	-1	4.16E-09	4.16E-09	4.17E-09	4.16E-09	4.16E-09	4.16E-09	4.17E-09	4.16E-09	4.16E-09	4.16E-09
4.79E-09 4.77E-09 4.77E-09 4.77E-09 4.79E-09	4.77E-09		4.79E-09	1	4.77E-09	4.77E-09	4.77E-09	4.79E-09	4.77E-09	4.77E-09	4.77E-09	4.79E-09	4.77E-09	4.77E-09	4.77E-09
5.08E-09 5.08E-09 5.08E-09	5.08E-09 5.08E-09		5.09E-09	1		5.08E-09	5.08E-09	5.09E-09	5.08E-09	5.08E-09	5.08E-09	5.09E-09	5.08E-09	5.08E-09	5.08E-09
5.09E-09 5.08E-09 5.08E-09 5.08E-09 5.09E-09	5.08E-09	<u> </u>	5.09E-09		5.08E-09	5.08E-09	5.08E-09	5.09E-09	5.08E-09	5.08E-09	5.08E-09	5.09E-09	5.08E-09	5.08E-09	5.08E-09
4.16E-09 4.16E-09 4.16E-09	4.16E-09 4.16E-09		4.17E-09	1		4.16E-09	4.16E-09	4.17E-09	4.16E-09	4.16E-09	4.16E-09	4.17E-09	4.16E-09	4.16E-09	4.16E-09
4.17E-09 4.16E-09 4.16E-09 4.16E-09 4.17E-09	4.16E-09 4.16E-09	1.	4.17E-09	\perp	4.16E-09	4.16E-09	4.16E-09	4.17E-09	4.16E-09	4.16E-09	4.16E-09	4.17E-09	4.16E-09	4.16E-09	4.16E-09
4.10E-09 4.10E-09 4.16E-09 4.10E-09	4.10E-09 4.10E-09 4.16E-09 4.16E-09		4.17E-08	-1		4. 10E-09	4. 10E-US	4.17E-09	4. FOE-US	4.10E-09	4. 10E-03	4.17E-09	4. 10E-09	4.10E-09	4. IOE-09
4.15E-09 4.15E-09 4.15E-09	4.15E-09 4.15E-09		4.17E-09	\perp		4.15E-09	4.15E-09	4.17E-09	4.15E-09	4.15E-09	4.15E-09	4.17E-09	4.15E-09	4.15E-09	4.15E-09
4.16E-09 4.16E-09 4.16E-09	4.16E-09		4.17E-09	ıl	1	4.16E-09	4.16E-09	4.17E-09	4.16E-09	4.16E-09	4.16E-09	4.17E-09	4.16E-09	4.16E-09	4.16E-09
8.36E-12 8.36E-12 8.36E-12	8.36E-12 8.36E-12	_	8.38E-12	- 1	[8.36E-12	8.36E-12	8.38E-12	8.36E-12	8.36E-12	8.36E-12	8.38E-12	8.36E-12	8.36E-12	8.36E-12
8.36E-12 8.36E-12 8.36E-12	8.36E-12 8.36E-12	_	8.38E-12	_1		8.36E-12	8.36E-12	8.38E-12	8.36E-12	8.36E-12	8.36E-12	8.38E-12	8.36E-12	8.36E-12	8.36E-12
2.53E-09 2.53E-09 2.53E-09	2.53E-09 2.53E-09		2.54E-09	- 1	_	2.53E-09	2.53E-09	2.54E-09	2.53E-09	2.53E-09	2.53E-09	2.54E-09	2.53E-09	2.53E-09	2.53E-09
1.2/E-12 1.2/E-12 1.2/E-12 1.2/E-12 1.2/E-12 1.2/E-12 1.2/E-12	1.2/E-12 1.2/E	1.2/E	1.2/E-1,	-+-	1.2/E-12 4.48E+00 '	1.2/E-12 3.84E+00	3.27E-12	7.2/E-12	1.2/E-12 2.66E±00	1.2/E-12 2.41E±00	7.2/E-12	7.2/E-12	1.2/E-12 1.01E+00	1.2/E-12	1.2/E-12
9.01E+00 6.06E+00 4.59E+00 3.65E	6.06E+00 4.59E+00 3.65E	3.65E	3.65E+0					_	1.70E+00	1.53E+00	1.40E+00	1.29E+00	1.20E+00	1.12E+00	1.07E+00
2.07E-08 2.07E-08 2.07E-08 2.07E-08 2.07E-08	2.07E-08 2.07E-08	ш	2.07E-08	_	2.07E-08	2.07E-08	2.07E-08	2.07E-08	2.07E-08	2.07E-08	2.07E-08	2.07E-08	2.07E-08	2.07E-08	2.07E-08
2.13E-08 2.13E-08 2.13E-08	2.13E-08 2.13E-08		2.13E-08		2.13E-08	2.13E-08	2.13E-08	2.13E-08	2.13E-08	2.13E-08	2.13E-08	2.13E-08	2.13E-08	2.13E-08	2.13E-08
1.79E-08 1.79E-08 1.79E-08	1.79E-08		1.79E-08	_	1.79E-08	1.79E-08	1.79E-08	1.79E-08	1.79E-08	1.79E-08	1.79E-08	1.79E-08	1.79E-08	1.79E-08	1.79E-08
9.79E-09 9.79E-09	9.79E-09		9.82E-09	_	9.79E-09	1.52E-06	2.85E-04	1.20E-02	3.13E-01	2.94E+00	7.43E+00	9.26E+00	9.22E+00	8.79E+00	8.33E+00
1.77E-08 1.77E-08 1.77E-08	1.77E-08 1.77E-08	_	1.77E-08	\perp	1.77E-08	1.77E-08	1.77E-08	1.77E-08	1.77E-08	1.77E-08	1.77E-08	1.77E-08	1.77E-08	1.77E-08	1.77E-08
1.//E-U8 1.//E-U8 1.//E-U8	1.//E-U8 1.//E-U8	_	1.//E-U8	\dashv	1.//E-U8	1.//E-U8	1.//E-U8	1.//E-U8	1.//E-U8	1.//E-08	1.//E-U8	1.//E-U8	1.//E-U8	1.//E-U8	1.77=-08
1.66E-08 1.66E-08 1.66E-08	1.66E-08		1.67E-08	\rightarrow	1.66E-08	1.66E-08	1.66E-08	1.67E-08	1.66E-08	1.66E-08	1.66E-08	1.67E-08	1.66E-08	1.66E-08	1.66E-08
1.88E-08 1.88E-08 1.88E-08	1.88E-08	_	1.89E-08	_	1.88E-08	1.88E-08	1.88E-08	1.89E-08	1.88E-08	1.88E-08	1.88E-08	1.89E-08	1.88E-08	1.88E-08	1.88E-08
1.91E-08 1.91E-08 1.91E-08	1.91E-08 1.91E-08	_	1.91E-08		_	1.91E-08	1.91E-08	1.91E-08	1.91E-08	1.91E-08	1.91E-08	1.91E-08	1.91E-08	1.91E-08	1.91E-08
4.52E-09 4.52E-09 4.52E-09	4.52E-09 4.52E-09	_	4.53E-(<u></u>		4.52E-09	4.52E-09	4.53E-09	4.52E-09	4.52E-09	4.52E-09	4.53E-09	4.52E-09	4.52E-09	4.52E-09
1.73E-08 1.73E-08 1.73E-08	1.73E-08 1.73E-08	[1.74E-	89		1.73E-08	1.73E-08	1.74E-08	1.73E-08	1.73E-08	1.73E-08	1.74E-08	1.73E-08	1.73E-08	1.73E-08
4.16E-08 4.16E-08 4.16E-08	4.16E-08 4.16E-08		4.17E	80		4.16E-08	4.16E-08	4.17E-08	4.16E-08	4.16E-08	4.16E-08	4.17E-08	4.16E-08	3.70E-05	3.01E-03
1.75E-09 1.75E-09 1.75E-09	1.75E-09 1.75E-09		1.75E-	8		1.75E-09	1.75E-09	1.75E-09	1.75E-09	1.75E-09	1.75E-09	1.75E-09	1.75E-09	1.75E-09	1.75E-09
1.72E-09 1.72E-09 1.72E-09	1.72E-09 1.72E-09	1.72E-09	1.73E-0	6		1.72E-09	1.72E-09	1.73E-09	1.72E-09	1.72E-09	1.72E-09	1.73E-09	1.72E-09	1.72E-09	1.72E-09
1.73E-09 1.72E-09 1.72E-09 1.72E-09 1.73E-09	1.72E-09 1.72E-09	1.72E-09	1.73E-09		1.72E-09	1.72E-09	1.72E-09	1.73E-09	1.72E-09	1.72E-09	1.72E-09	1.73E-09	1.72E-09	1.72E-09	1.72E-09

Site	1960	1961	1962	1963		1965	1966	1967	1968	1969	1970	1971	1972	1973	1974	1975
241-U-204	2.00E-09	_	2.00E-09		2.00E-09	2.00E-09	2.00E-09	2.00E-09	2.00E-09	2.00E-09	2.00E-09	2.00E-09	2.00E-09	2.00E-09	2.00E-09	2.00E-09
300-224	2.69E+02	1.20E+03	1.20E+03	1.20E+03	1.21E+03	1.20E+03	1.20E+03	1.20E+03	1.21E+03	1.20E+03	1.20E+03	1.20E+03	1.21E+03	1.20E+03	1.20E+03	1.20E+03
316-1	1.20E+06	1.20E+06	1.20E+06	1.20E+06	1.20E+06	1.20E+06	1.20E+06	1.20E+06	1.20E+06	1.20E+06	1.20E+06	1.20E+06	1.20E+06	1.20E+06	1.20E+06	1.20E+06
316-2	1.21E+06	1.20E+06	1.20E+06	1.20E+06	1.21E+06	1.20E+06	1.20E+06	1.20E+06	1.21E+06	1.20E+06	1.20E+06	1.20E+06	1.21E+06	1.20E+06	1.20E+06	1.20E+06
316-3	9.13E+04	9.10E+04	9.10E+04	9.08E+04	1.70E+04	3.58E+03	1.96E+03	1.35E+03	8.14E+02	8.07E+02	4.78E+02	4.78E+02	4.80E+02	3.13E+02	2.95E+02	2.95E+02
316-5	3.08E-10	3.07E-10	3.07E-10	3.07E-10	3.08E-10	3.07E-10	3.07E-10	3.07E-10	3.08E-10	3.07E-10	3.07E-10	3.07E-10	3.08E-10	3.07E-10	3.07E-10	6.47E+05
600-148	0.00E+00	0.00E+00 0.00E+00	_	0.00E+00	0.00E+00	0.00E+00	0.00E+00	0.00E+00	0.00E+00	0.00E+00	0.00E+00	0.00E+00	0.00E+00	0.00E+00	0.00E+00	0.00E+00
600-211	4.24E-09	4.23E-09	4.23E-09	4.23E-09	4.24E-09	4.23E-09	4.23E-09	4.23E-09	4.24E-09	4.23E-09	4.23E-09	4.23E-09	4.24E-09	4.23E-09	4.23E-09	4.23E-09
618-11	3.27E-10	3.27E-10	3.05E-09	4.28E-05	1.38E-02	1.81E-01	1.53E+00	1.05E+01	6.45E+01	2.78E+02	6.99E+02	1.08E+03	1.28E+03	1.35E+03	1.38E+03	1.39E+03
GTF	0.00E+00	0.00E+00 0.00E+00		0.00E+00	0.00E+00	0.00E+00	0.00E+00	0.00E+00	0.00E+00	0.00E+00	0.00E+00	0.00E+00	0.00E+00	0.00E+00	0.00E+00	0.00E+00
GTFL	0.00E+00	0.00E+00	0.00E+00	0.00E+00	0.00E+00	0.00E+00	0.00E+00	0.00E+00	0.00E+00	0.00E+00	0.00E+00	0.00E+00	0.00E+00	0.00E+00	0.00E+00	0.00E+00
ILAW-liquid	0.00E+00	0.00E+00		0.00E+00 0.00E+00	0.00E+00	0.00E+00	0.00E+00	0.00E+00	0.00E+00	0.00E+00	0.00E+00	0.00E+00	0.00E+00	0.00E+00	0.00E+00	0.00E+00
RMWSF	0.00E+00	0.00E+00 0.00E+00	0.00E+00		0.00E+00	0.00E+00	0.00E+00	0.00E+00	0.00E+00	0.00E+00	0.00E+00	0.00E+00	0.00E+00	0.00E+00	0.00E+00	0.00E+00
UPR-100-N-1	9.47E-12	9.45E-12	9.45E-12	9.45E-12	9.47E-12	9.45E-12	9.45E-12	9.45E-12	9.47E-12	9.45E-12	9.45E-12	9.45E-12	9.47E-12	9.43E-12	3.35E-08	8.55E-04
UPR-100-N-25	5.10E-15	5.08E-15	5.08E-15	5.08E-15	5.10E-15	5.08E-15	5.08E-15	5.08E-15	5.10E-15	5.08E-15	5.07E-15	2.12E-14	1.32E-09	1.47E-07	1.43E-06	9.66E-01
UPR-100-N-30	1.19E-12	1.18E-12	1.18E-12	1.18E-12	1.19E-12	1.18E-12	1.18E-12	1.18E-12	1.19E-12	1.18E-12	1.18E-12	4.94E-12	3.08E-07	3.34E-05	9.76E-05	1.80E-03
UPR-100-N-5	2.02E-14	2.01E-14	2.01E-14	2.01E-14	2.02E-14	2.01E-14	2.01E-14	2.01E-14	2.02E-14	2.01E-14	2.01E-14	2.01E-14	3.34E+02	6.10E+00	4.71E-01	2.29E-01
UPR-200-E-1	6.82E-02	4.83E-02	4.83E-02	4.83E-02	4.85E-02	4.83E-02	4.83E-02	3.74E-02	3.14E-02	3.14E-02	3.14E-02	3.14E-02	3.14E-02	3.14E-02	3.14E-02	3.14E-02
UPR-200-E-105	3.26E+00	3.09E+00	2.90E+00		2.05E+00	2.04E+00	1.95E+00	1.33E+00	1.33E+00	1.33E+00	1.33E+00	1.33E+00	1.32E+00	8.72E-01	8.72E-01	8.72E-01
UPR-200-E-107	4.33E-05	4.32E-05	4.32E-05		4.33E-05	4.32E-05	4.32E-05	4.32E-05	4.33E-05	4.32E-05	4.32E-05	4.32E-05	4.33E-05	4.32E-05	4.32E-05	4.32E-05
UPR-200-E-108	6.35E-09	6.33E-09	6.33E-09	6.33E-09	6.35E-09	6.33E-09	6.33E-09	6.33E-09	6.35E-09	6.33E-09	6.33E-09	6.33E-09	6.35E-09	6.33E-09	6.33E-09	6.33E-09
UPR-200-E-109	1.12E-07	1.12E-07	1.12E-07	1.12E-07	1.12E-07	1.12E-07	1.12E-07	1.12E-07	1.12E-07	1.12E-07	1.12E-07	1.12E-07	1.12E-07	1.12E-07	1.12E-07	1.12E-07
UPR-200-E-110	5.00E-01	3.01E-01	3.01E-01	2.29E-01	1.70E-01	1.70E-01	1.70E-01	1.27E-01	9.80E-02	9.77E-02	9.77E-02	9.77E-02	9.80E-02	7.15E-02	5.80E-02	5.80E-02
UPR-200-E-114	0.00E+00	0.00E+00		0.00E+00	0.00E+00	0.00E+00	0.00E+00	0.00E+00	0.00E+00	0.00E+00	0.00E+00	0.00E+00	0.00E+00	0.00E+00	0.00E+00	0.00E+00
UPR-200-E-115	0.00E+00	0.00E+00 0.00E+00		0.00E+00 0.00	0.00E+00	0.00E+00		0.00E+00	0.00E+00		0.00E+00	0.00E+00	0.00E+00	0.00E+00	0.00E+00	0.00E+00
UPR-200-E-116	1.39E-08	1.38E-08			1.39E-08	1.38E-08	1.38E-08	1.38E-08	1.39E-08	1.38E-08	1.38E-08	1.38E-08	1.39E-08	1.38E-08	1.38E-08	1.38E-08
UPR-200-E-117	0.00E+00	0.00E+00 0.00E+00	0.00E+00	0.00E+00	0.00E+00	0.00E+00	0.00E+00	0.00E+00	0.00E+00		0.00E+00		0.00E+00	0.00E+00	0.00E+00	0.00E+00
UPR-200-E-119	0.00E+00	_	0.00E+00	0.00E+00	0.00E+00		0.00E+00 0.00E+00	0.00E+00	0.00E+00 0.00E+00		0.00E+00		0.00E+00	0.00E+00		0.00E+00
UPR-200-E-133	7.12E-08	7.10E-08		7.10E-08	7.12E-08	_		7.10E-08	_		7.10E-08	7.10E-08	7.12E-08	7.10E-08		4.58E+00
UPR-200-E-141	0.00E+00	0.00E+00 0.00E+00		0.00E+00 0.00E+00	0.00E+00			0.00E+00	_		0.00E+00	0.00E+00	0.00E+00	0.00E+00	_	0.00E+00
UPR-200-E-145	0.00E+00	0.00E+00 0.00E+00	0.00E+00		0.00E+00	0.00E+00	0.00E+00	0.00E+00	0.00E+00	0.00E+00	0.00E+00	0.00E+00	0.00E+00	0.00E+00	0.00E+00	0.00E+00
UPR-200-E-21	5.31E-05	5.29E-05	5.29E-05	5.29E-05	5.31E-05	5.29E-05	5.29E-05	5.29E-05	5.31E-05	5.29E-05	5.29E-05	5.29E-05	5.31E-05	5.29E-05	6.76E-04	7.08E-03
UPR-200-E-26	0.00E+00		0.00E+00		0.00E+00	0.00E+00	-	0.00E+00	\rightarrow	0.00E+00	0.00E+00	0.00E+00	0.00E+00	0.00E+00	_	0.00E+00
UPR-200-E-3	3.73E-07		3.72E-07		3.73E-07	3.72E-07	3.72E-07	3.72E-07	3.73E-07	3.72E-07	3.72E-07	3.72E-07	3.73E-07	3.72E-07	9.39E-06	2.18E-05
UPR-200-E-38	2.14E-12		2.14E-12		2.14E-12	2.14E-12		2.14E-12	$\overline{}$	- 4	1.35E+00	6.90E-01	4.70E-01	2.81E-01	$\overline{}$	1.59E-01
UPR-200-E-42	0.00E+00	0.00E+00	0.00E+00		0.00E+00	0.00E+00	0.00E+00	0.00E+00	0.00E+00	0.00E+00	0.00E+00	0.00E+00	0.00E+00	0.00E+00	0.00E+00	0.00E+00
UPR-200-E-6	6.25E-10	6.23E-10	6.23E-10	-	6.25E-10	6.23E-10	6.23E-10	6.23E-10	6.25E-10	6.23E-10	6.23E-10	6.23E-10	6.25E-10	6.23E-10	6.23E-10	6.23E-10
UPR-200-E-7	5.49E-01	4.69E-01	3.34E-01	3.34E-01	3.16E-01	2.04E-01	2.04E-01	2.04E-01	2.04E-01	1.79E-01	1.25E-01	1.25E-01	1.25E-01	1.25E-01	1.25E-01	1.25E-01
UPR-200-E-73	9.41E-08	9.39E-08	9.39E-08	9.39E-08	9.41E-08	9.39E-08	9.39E-08	9.39E-08	9.41E-08	9.39E-08	9.39E-08	9.39E-08	9.41E-08	9.39E-08	9.39E-08	9.39E-08
UPR-200-E-74	2.67E-08	2.66E-08	2.66E-08	2.66E-08	2.67E-08	2.66E-08	2.66E-08	2.66E-08	2.67E-08	2.66E-08	2.66E-08	2.66E-08	2.67E-08	2.66E-08	2.66E-08	2.66E-08
UPR-200-E-75	1.05E-04	1.05E-04	1.05E-04	1.05E-04	1.05E-04	1.05E-04	1.05E-04	1.05E-04	1.05E-04	1.05E-04	1.05E-04	1.05E-04	1.05E-04	1.05E-04	1.05E-04	1.05E-04

Sti S	4060	4064	4062	4069	4064	4005	4000	1007	0007	4000	0207	7207	er or			
2110 100 000 1	1 40	1 147	1302	1 11 100	1 40 7	2001	200	1001	0061	EOC I	0/61	1 /81	7/61	19/3	4/6	18/2
UPR-200-E-//	7.43E-09	7.41E-09	7.41E-09	7.41E-09	7.43E-09	7.41E-09	7.41E-09	7.41E-09	7.43E-09	2.14E-07	3.48E-07	3.48E-07	3.49E-07	3.48E-07	3.48E-07	3.48E-07
UPR-200-E-78	1.65E-07	1.65E-07	1.65E-07	1.65E-07	1.65E-07	1.65E-07	1.65E-07	1.65E-07	1.65E-07	1.65E-07	1.65E-07	1.65E-07	1.65E-07	1.65E-07	1.65E-07	1.65E-07
UPR-200-E-79	9.98E-07	9.95E-07	9.95E-07	9.95E-07	9.98E-07	9.95E-07	9.95E-07	9.95E-07	1.17E-05	4.88E-05	4.88E-05	4.88E-05	4.89E-05	4.88E-05	4.88E-05	6.57E-03
UPR-200-E-80	3.67E-05	3.66E-05	3.66E-05	3.66E-05	3.67E-05	3.66E-05	3.66E-05	3.66E-05	3.67E-05	1.06E-03	1.72E-03	1.72E-03	1.72E-03	1.72E-03	1.72E-03	1.72E-03
UPR-200-E-81	1.64E-03	1.64E-03	1.64E-03	1.64E-03	1.64E-03	1.64E-03	1.64E-03	1.64E-03	1.64E-03	1.64E-03	1.64E-03	1.64E-03	1.64E-03	1.64E-03	5.10E+00	8.98E+00
UPR-200-E-82	5.17E-07	5.16E-07	5.16E-07	5.16E-07	5.17E-07	5.16E-07	5.16E-07	5.16E-07	5.17E-07	5.16E-07	5.16E-07	5.16E-07	5.17E-07	5.16E-07	5.16E-07	5.16E-07
UPR-200-E-84	1.81E-01	1.18E-01	1.18E-01	1.18E-01	7.80E-02	7.28E-02	7.28E-02	7.28E-02	7.29E-02	4.50E-02	4.50E-02	4.50E-02	4.51E-02	4.50E-02	4.50E-02	4.50E-02
UPR-200-E-85	6.90E-09	6.88E-09	6.88E-09	6.88E-09	6.90E-09	6.88E-09	6.88E-09	6.88E-09	6.90E-09	6.88E-09	6.88E-09	6.88E-09	6.90E-09	6.88E-09	6.88E-09	6.88E-09
UPR-200-E-86	1.79E-03	1.78E-03	1.78E-03	1.78E-03	1.79E-03	1.78E-03	1.78E-03	1.78E-03	1.79E-03	1.78E-03	1.78E-03	1.78E-03	1.79E-03	1.78E-03	1.78E-03	1.78E-03
UPR-200-E-87	9.16E-06	9.14E-06	9.14E-06		9.16E-06	9.14E-06	9.14E-06	9.14E-06	9.16E-06	9.14E-06	9.14E-06	9.14E-06	2.17E-04	5.00E-04	5.00E-04	5.00E-04
UPR-200-E-9	1.27E-05	1.26E-05	1.26E-05	1.26E-05	1.27E-05	1.26E-05	1.26E-05	1.26E-05	1.27E-05	1.26E-05	1.26E-05	1.26E-05	1.27E-05	1.26E-05	1.26E-05	1.26E-05
UPR-200-W-10	3.40E-09	3.39E-09	3.39E-09	3.39E-09	3.40E-09	3.39E-09	3.39E-09	2.38E-07	5.34E-07	5.33E-07	5.33E-07	5.33E-07	5.34E-07	5.33E-07	5.33E-07	1.01E-04
UPR-200-W-100	3.98E-06	3.97E-06	3.97E-06	_	3.98E-06	3.97E-06	3.97E-06	3.97E-06	3.98E-06	3.86E-04	6.66E-04	6.66E-04	6.68E-04	6.66E-04	6.66E-04	6.66E-04
UPR-200-W-101	6.98E-08	6.96E-08	6.96E-08	\rightarrow	6.98E-08	6.96E-08	6.96E-08	6.96E-08	6.98E-08	6.96E-08	6.96E-08	6.96E-08	7.56E-06	1.30E-05	1.30E-05	1.30E-05
UPR-200-W-102	1.34E-07		1.34E-07	\rightarrow	1.34E-07	1.34E-07	1.34E-07	1.34E-07	1.34E-07	1.34E-07	1.34E-07	1.34E-07	1.34E-07	1.34E-07	1.34E-07	1.34E-07
UPR-200-W-107	8.71E+03		2.01E+04		1.37E+04	1.37E+04	1.05E+04	8.80E+03	8.82E+03	8.80E+03	6.57E+03	5.61E+03	5.62E+03	5.61E+03	5.61E+03	5.61E+03
UPR-200-W-115	3.11E-07	3.10E-07	3.10E-07	3.10E-07	3.11E-07	3.10E-07	3.10E-07	3.10E-07	3.11E-07	3.10E-07	3.10E-07	3.10E-07	3.11E-07	3.10E-07	3.10E-07	3.10E-07
UPR-200-W-12	5.28E-09	5.27E-09	5.27E-09		5.28E-09	5.27E-09	3.55E-07	7.92E-07	7.95E-07	7.92E-07	7.92E-07	7.92E-07	7.95E-07	7.92E-07	1.29E-04	1.37E-04
UPR-200-W-127	3.73E-10	3.72E-10	3.72E-10		3.73E-10	3.72E-10	3.72E-10	3.72E-10	3.73E-10	3.72E-10	3.72E-10	3.72E-10	3.73E-10	3.72E-10	3.72E-10	3.72E-10
UPR-200-W-128	2.60E-06	2.59E-06	2.59E-06	2.59E-06	2.60E-06	2.59E-06	2.59E-06	2.59E-06	2.60E-06	2.59E-06	2.59E-06	2.59E-06	2.60E-06	8.89E-04	3.39E-01	9.18E-01
UPR-200-W-129	2.13E-09	2.13E-09	2.13E-09	_	2.13E-09	2.13E-09	2.13E-09	2.13E-09	2.13E-09	2.13E-09	2.13E-09	2.13E-09	2.13E-09	2.13E-09	2.13E-09	2.13E-09
UPR-200-W-13	2.24E-07	2.23E-07	2.23E-07		2.24E-07	2.23E-07	2.23E-07	1.57E-05	3.51E-05	3.50E-05	3.50E-05	3.50E-05	3.51E-05	3.50E-05	3.50E-05	2.44E-02
UPR-200-W-131	3.34E-09	3.33E-09	3.33E-09	3.33E-09	3.34E-09	3.33E-09	3.33E-09	3.33E-09	3.11E-07	5.37E-07	5.37E-07	5.37E-07	5.38E-07	5.37E-07	5.37E-07	1.53E-05
UPR-200-W-132	1.11E-08	1.10E-08	1.10E-08	1.10E-08	1.11E-08	1.10E-08	1.10E-08	1.10E-08	1.11E-08	1.10E-08	1.10E-08	9.05E-07	2.03E-06	2.03E-06	2.03E-06	2.03E-06
UPR-200-W-135	7.60E-02	8.52E-02	1.57E-01	1.57E-01	1.58E-01	1.32E-01	1.26E-01	1.26E-01	1.27E-01	1.26E-01	9.17E-02	8.45E-02	8.47E-02	8.45E-02	8.45E-02	8.45E-02
UPR-200-W-138	8.63E-11	8.61E-11	8.61E-11	_	8.63E-11	8.61E-11	8.61E-11	8.61E-11	8.04E-09	1.39E-08	1.39E-08	1.39E-08	1.39E-08	1.39E-08	1.39E-08	1.18E-06
UPR-200-W-139	2.04E-07	2.03E-07	2.03E-07		2.04E-07	2.03E-07	2.03E-07	2.03E-07	1.90E-05	3.28E-05	3.28E-05	3.28E-05	3.29E-05	3.28E-05	3.28E-05	4.21E-03
UPR-200-W-14	1.34E-08	1.33E-08	1.33E-08	_	1.34E-08	1.33E-08	1.33E-08	9.36E-07	2.10E-06	2.09E-06	2.09E-06	2.09E-06	2.10E-06	2.09E-06	2.09E-06	2.67E-04
UPR-200-W-15	2.23E-07	2.23E-07	2.23E-07	_	2.23E-07	2.23E-07	2.23E-07	1.56E-05	3.51E-05	3.50E-05	3.50E-05	3.50E-05	3.51E-05	3.50E-05	3.50E-05	2.44E-02
UPR-200-W-163	1.37E-05	1.37E-05	1.37E-05	1.37E-05	1.37E-05	1.37E-05	1.37E-05	1.37E-05	1.37E-05	1.37E-05	1.37E-05	1.37E-05	1.37E-05	1.37E-05	1.37E-05	1.37E-05
UPR-200-W-19	7.05E-10	7.03E-10	7.03E-10	_	7.05E-10	7.03E-10	7.03E-10	7.03E-10	6.56E-08	1.13E-07	1.13E-07	1.13E-07	1.14E-07	1.13E-07	1.13E-07	1.13E-05
UPR-200-W-2	5.36E-09	5.35E-09	2.78E-06	_	4.68E-06	4.67E-06	4.67E-06	4.67E-06	4.68E-06	4.67E-06	4.95E-04	5.24E-04	5.26E-04	5.24E-04	5.24E-04	5.24E-04
UPR-200-W-20	9.44E-09	9.41E-09	9.41E-09	9.41E-09	9.44E-09	9.41E-09	9.41E-09	9.41E-09	8.79E-07	1.52E-06	1.52E-06	1.52E-06	1.52E-06	1.52E-06	1.52E-06	1.98E-04
UPR-200-W-21	4.37E-06	4.36E-06	4.36E-06	4.36E-06	4.37E-06	4.36E-06	4.36E-06	4.36E-06	4.07E-04	7.02E-04	7.02E-04	7.02E-04	7.04E-04	7.02E-04	7.02E-04	2.01E-02
UPR-200-W-24	4.66E-06	4.65E-06	4.65E-06	4.65E-06	4.66E-06	4.65E-06	4.65E-06	4.65E-06	4.34E-04	7.48E-04	7.48E-04	7.48E-04	7.50E-04	7.48E-04	7.48E-04	9.79E-02
UPR-200-W-28	8.72E-07	8.70E-07	8.70E-07	8.70E-07	8.72E-07	8.70E-07	8.70E-07	8.70E-07	8.72E-07	8.46E-05	1.46E-04	1.46E-04	1.46E-04	1.46E-04	1.46E-04	1.46E-04
UPR-200-W-29	4.30E-08	4.29E-08	4.29E-08		6.84E-06	9.83E-06	9.83E-06	9.83E-06	9.85E-06	1.02E-02	1.41E-02	1.41E-02	1.41E-02	1.41E-02	1.41E-02	1.41E-02
UPR-200-W-32	2.98E-03	6.76E-03	6.76E-03		8.31E-02	8.29E-02	8.29E-02	9.13E-02	1.07E-01	1.06E-01	1.06E-01	1.06E-01	1.07E-01	1.06E-01	7.85E-02	7.83E-02
UPR-200-W-33	1.85E-09	1.84E-09	1.84E-09	1.84E-09	1.85E-09	1.84E-09	1.84E-09	1.84E-09	1.85E-09	1.84E-09	1.46E-07	3.26E-07	3.27E-07	3.26E-07	3.26E-07	3.26E-07
UPR-200-W-35	2.29E-08	3.17E-08	8.09E-05	1.75E-04	1.75E-04	1.75E-04	1.81E-02	1.83E-02	1.84E-02	1.83E-02	1.83E-02	5.28E-02	6.27E-02	6.25E-02	6.25E-02	6.25E-02
UPR-200-W-38	2.09E-06	2.08E-06	2.08E-06	2.08E-06	2.09E-06	2.08E-06	2.08E-06	2.08E-06	2.09E-06	2.08E-06	1.65E-04	3.69E-04	3.70E-04	3.69E-04	3.69E-04	3.69E-04

Site	1960	1961	1962	1963	1964	1965	1966	1967	1968	1969	1970	1971	1972	1973	1974	1975
UPR-200-W-39	1.89E-07	1.89E-07	1.89E-07	1.89E-07	1.89E-07 1.89E-07 1.89E-07 1.89E-07 1.89E-07 1.89E-07 1.89E-07 1.89E-07 1.89E-07 1.89E-07 1.89E-07 1.89E-08 3.17E-05 3.17E-05 3.17E-05 3.17E-05 3.17E-05 3.17E-05	1.89E-07	1.89E-07	1.89E-07	1.89E-07	1.84E-05	3.17E-05	3.17E-05	3.17E-05	3.17E-05	3.17E-05	3.17E-05
UPR-200-W-49	5.16E-08	5.14E-08	5.14E-08	5.14E-08	5.16E-08 5.14E-08 5.14E-08 5.14E-08 5.16E-08 5.14E-08	5.14E-08	5.14E-08	5.14E-08	5.16E-08	5.14E-08 5.16E-08 5.14E-08 5.14E-08	5.14E-08	5.14E-08	5.16E-08	5.78E-06	9.98E-06	9.98E-06
UPR-200-W-5	5.88E-05	5.88E-05 5.87E-05 5.55E-03 5.94E-03	5.55E-03		5.95E-03	5.94E-03	5.94E-03	1.10E-02	3.53E-02	1.10E-02 3.53E-02 3.52E-02		3.52E-02 3.52E-02		3.53E-02 3.52E-02	3.52E-02	3.52E-02
UPR-200-W-51	1.24E-08	1.24E-08 1.23E-08 1.23E-08 1.23E-08 1.24E-08	1.23E-08	1.23E-08	1.24E-08	1.23E-08	1.23E-08	1.23E-08 1.23E-08 1.24E-08 1.23E-08	1.24E-08	1.23E-08	1.23E-08	1.23E-08 1.23E-08 1.24E-08 1.39E-06 2.39E-06	1.24E-08	1.39E-06	2.39E-06	2.39E-06
UPR-200-W-59	1.24E-05	1.23E-05	1.23E-05	1.23E-05	1.24E-05 1.23E-05 1.23E-05 1.23E-05 1.24E-05	1.23E-05	1.23E-05	1,23E-05 1,23E-05 1,24E-05 1,23E-05 1,23E-05 1,23E-05 1,24E-05 1,23E-05 1,23E-05	1.24E-05	1.23E-05	1.23E-05	1.23E-05	1.24E-05	1.23E-05	1.23E-05	1.23E-05
UPR-200-W-6	7.67E-09	7.65E-09	7.65E-09	7.65E-09	7.67E-09 7.65E-09 7.65E-09 7.65E-09 7.67E-09	6.27E-07	1.08E-06	6.27E-07 1.08E-06 1.08E-06 1.08E-06 1.08E-06 1.08E-06 1.08E-06 1.08E-06 1.08E-06 1.08E-09 1.85E-04 1.85E-04 1.85E-04	1.08E-06	1.08E-06	1.08E-06	1.08E-06	2.84E-05	1.85E-04	1.85E-04	1.85E-04
UPR-200-W-61	3.21E-09	3.20E-09	3.20E-09	3.20E-09	3.216-09 3.206-09 3.206-09 3.206-09 3.206-09 3.216-09 3.206-09 3.206-09 3.206-09 3.206-09 3.206-09 3.206-09 3.206-09 3.206-09 3.206-09 3.206-09	3.20E-09	3.20E-09	3.20E-09	3.21E-09	3.20E-09	3.20E-09	3.20E-09	3.21E-09	3.20E-09	3.20E-09	3.20E-09
UPR-200-W-82	1.39E-10	1.38E-10	1.38E-10	1.38E-10	1.39E-10 1.38E-10 1.38E-10 1.39E-10 1.38E-10	1.38E-10	1.38E-10	1.38E-10	1.39E-10	1.38E-10	1.38E-10	1.38E-10	1.39E-10	1.38E-10	1.38E-10	1.38E-10
UPR-200-W-87	3.64E-10	3.63E-10	3.63E-10	3.63E-10	3.64E-10 3.63E-10 3.63E-10 3.64E-10	3.63E-10	3.63E-10	3.63E-10 3.63E-10 3.63E-10 3.64E-10 3.63E-10 3.6	3.64E-10	3.63E-10	3.63E-10	3.63E-10	3.64E-10	3.63E-10	3.63E-10	3.63E-10
UPR-200-W-95	1.61E-05	1.61E-05 1.60E-05 1.60E-05 1.60E-05	1.60E-05	1.60E-05	1.61E-05	1.60E-05	1.60E-05	1.60E-05 1.60E-05 1.61E-05 1.60E-05 1.60E-05 1.60E-05 1.98E-03 2.99E-03 2.99E-03	1.61E-05	1.60E-05	1.60E-05	1.60E-05	1.98E-03	2.99E-03	2.99E-03	2.99E-03
UPR-200-W-96	4.74E-08	4.74E-08 4.72E-08 4.72E-08 4.72E-08 4.74E-08	4.72E-08	4.72E-08	4.74E-08	4.72E-08	4.72E-08	4.72E-08 4.72E-08	4.74E-08	4.72E-08	4.72E-08	4.72E-08	4.74E-08	4.72E-08	4.72E-08	4.72E-08
UPR-200-W-97	3.95E-10	3.95E-10 3.93E-10 3.93E-10 3.93E-10 3.95E-10	3.93E-10	3.93E-10		3.93E-10	3.93E-10	3.93E-10 3.93E-10 3.95E-10 3.93E-10 3.93E-10 3.93E-10 3.95E-10 3.95E-10 3.93E-10	3.95E-10	3.93E-10	3.93E-10	3.93E-10	3.95E-10	3.93E-10	3.93E-10	3.93E-10
UPR-200-W-98	1.13E-05	1.13E-05 1.55E-05 1.55E-05 1.55E-05 1.55E-05	1.55E-05	1.55E-05		1.55E-05	1.55E-05		1.29E-03	1.29E-03	1.29E-03	2.01E-04 1.29E-03 1.29E-03 1.29E-03 1.29E-03 1.29E-03 1.29E-03 1.29E-03	1.29E-03	1.29E-03	1.29E-03	1.29E-03
UPR-300-4	9.54E+01	9.51E+01	9.07E+01	7.60E+01	9.54E+01 9.51E+01 9.07E+01 7.60E+01 7.60E+01 7.62E+01 7.58E+01 5.58E+01 5.58E+01 5.58E+01 5.56E+01 5.56E+01 5.56E+01 6.56E+01 6.56E+01 6.56E+01 6.56E+01 6.58E+01 6.5	7.60E+01	7.58E+01	5.56E+01	5.58E+01	5.56E+01	5.56E+01	5.56E+01	5.58E+01	4.74E+01	4.36E+01	4.36E+01
US_Ecology	0.00E+00	0.00E+00	0.00E+00	0.00E+00	0.00E+00 0.00E+00 0.00E+00 0.00E+00 0.00E+00 0.00E+00 0.00E+00 0.00E+00 0.00E+00 0.00E+00 0.00E+00 0.00E+00 0.00E+00 0.00E+00 0.00E+00 0.00E+00	0.00E+00	0.00E+00	0.00E+00	0.00E+00	0.00E+00	0.00E+00	0.00E+00	0.00E+00	0.00E+00	0.00E+00	0.00E+00

Site	9/61				1980	1981		1983	1984		1986	1987	1988	1989	_ '	1991
216-U-1%2-Fast	8.14E+00		_		00+=	8.12E+00		8.12E+00	8.14E+00	\rightarrow	8.12E+00		8.14E+00	8.12E+00	8.12E+00	8.12E+00
100-B-5	4.46E+00	_	4.45E+00	4.45E+00 4	4.46E+00	4.45E+00	4.45E+00	4.38E+00	4.37E+00	4.36E+00	4.36E+00	4.36E+00	4.37E+00	4.36E+00	4.36E+00	4.36E+00
100-D-3	1.52E+01	1.52E+01	1.53E+01	1.54E+01	1.55E+01	1.54E+01	1.55E+01	1.55E+01	1.55E+01	1.55E+01	1.55E+01	1.55E+01	1.55E+01	1.55E+01	1.55E+01	1.55E+01
100-D-32	3.25E+00	3.37E+00	3.45E+00	3.50E+00	3.54E+00	3.55E+00	3.56E+00	3.57E+00	3.58E+00	3.58E+00	3.58E+00	3.58E+00	3.59E+00	3.58E+00	3.58E+00	3.58E+00
100-D-40	1.77E+00	-	1.79E+00	1.80E+00	1.81E+00	1.81E+00	1.81E+00	1.81E+00	1.82E+00	1.81E+00	1.81E+00	1.81E+00	1.82E+00	1.81E+00	1.81E+00	1.81E+00
100-D-47	6.00E+01	6.03E+01	6.07E+01	6.09E+01 (6.12E+01	6.11E+01	6.12E+01	6.12E+01	6.14E+01	6.13E+01	6.13E+01	6.13E+01	6.15E+01	6.13E+01	6.13E+01	6.13E+01
100-F-25	1.77E+00	5.31E-01	2.48E-01	1.83E-01	1.34E-01	1.28E-01	9.16E-02	9.16E-02	9.18E-02	8.52E-02	7.77E-02	7.77E-02	7.80E-02	7.77E-02	7.77E-02	7.44E-02
100-H-10	6.13E-02	6.11E-02	6.10E-02	6.10E-02	6.11E-02	6.10E-02	6.10E-02	6.10E-02	6.11E-02	6.10E-02	6.10E-02	6.10E-02	6.11E-02	6.10E-02	6.10E-02	6.10E-02
100-H-5	7.93E+01	7.91E+01	7.91E+01	7.91E+01	7.93E+01	7.91E+01	7.91E+01	7.91E+01	7.93E+01	7.91E+01	7.91E+01	7.91E+01	7.93E+01	7.91E+01	7.91E+01	7.91E+01
100-H-7	2.12E-02	2.11E-02	2.11E-02	2.11E-02	2.11E-02	2.11E-02	2.11E-02	2.11E-02	2.11E-02	2.11E-02	2.11E-02	2.11E-02	2.11E-02	2.11E-02	2.11E-02	2.11E-02
100-H-8	3.10E-02	3.09E-02	3.09E-02	3.08E-02	3.09E-02	3.08E-02	3.08E-02	3.08E-02	3.09E-02	3.08E-02	3.08E-02	3.08E-02	3.09E-02	3.08E-02	3.08E-02	3.08E-02
100-H-9	1.45E-02	1.45E-02	1.45E-02	1.45E-02	1.45E-02	1.45E-02	1.45E-02	1.45E-02	1.45E-02	1.45E-02	1.45E-02	1.45E-02	1.45E-02	1.45E-02	1.45E-02	1.45E-02
100-K-2	1.43E+01	1.46E+01	1.48E+01		1.50E+01	1.50E+01	1.51E+01	1.51E+01	1.51E+01	1.51E+01	1.51E+01	1.51E+01	1.52E+01	1.51E+01	1.51E+01	1.51E+01
100-K-5	3.72E-01	3.26E-01	1.70E-01		1.28E-01	9.18E-02	9.18E-02	9.18E-02	7.62E-02	6.08E-02	6.08E-02	6.08E-02	6.09E-02	6.08E-02	5.57E-02	4.99E-02
100-N-60	3.00E-01	2.99E-01	2.99E-01	_	3.00E-01	2.99E-01	2.99E-01	2.99E-01	3.00E-01	2.99E-01	2.99E-01	2.99E-01	1.81E-01	1.05E-01	5.87E-02	5.37E-02
100-N-66	0.00E+00	0.00E+00	0.00E+00	-	0.00E+00	0.00E+00	0.00E+00	0.00E+00	0.00E+00	0.00E+00	0.00E+00	0.00E+00	0.00E+00	0.00E+00	0.00E+00	0.00E+00
116-B-1	8.25E+01	8.22E+01	8.22E+01	8.22E+01 8	8.25E+01	8.22E+01	8.13E+01	8.09E+01	8.11E+01	8.09E+01	8.09E+01	8.09E+01	8.11E+01	8.09E+01	8.09E+01	8.09E+01
116-B-2	1.10E+00	1.09E+00	1.09E+00	1.08E+00	1.09E+00	1.08E+00	1.08E+00	1.08E+00	1.09E+00	1.08E+00	1.08E+00	1.08E+00	1.09E+00	1.08E+00	1.08E+00	1.08E+00
116-B-3	3.70E-01	3.69E-01	3.69E-01	3.67E-01	3.66E-01	3.65E-01	3.65E-01	3.65E-01	3.66E-01	3.65E-01	3.65E-01	3.65E-01	3.66E-01	3.65E-01	3.65E-01	3.65E-01
116-B-4	1.55E-01	1.55E-01	1.55E-01	1.55E-01	1.14E-01	1.13E-01	1.13E-01	1.13E-01	1.14E-01	1.13E-01	1.05E-01	9.96E-02	9.99E-02	9.96E-02	9.96E-02	9.96E-02
116-B-5	1.96E+00	1.95E+00	1.44E+00	1.33E+00	1.33E+00	1.33E+00	1.33E+00	1.21E+00	1.11E+00	1.10E+00	1.10E+00	1.10E+00	1.11E+00	1.10E+00	1.10E+00	1.07E+00
116-B-6B	1.23E-01	1.23E-01	1.23E-01	1.23E-01	1.23E-01	1.20E-01	1.20E-01	1.20E-01	1.20E-01	1.20E-01	1.20E-01	1.20E-01	1.20E-01	1.20E-01	1.20E-01	1.20E-01
116-C-1	5.33E+02	3.61E+02	3.61E+02	3.61E+02	3.44E+02	2.61E+02	2.61E+02	2.61E+02	2.62E+02	2.61E+02	2.61E+02	2.30E+02	2.29E+02	2.28E+02	2.28E+02	2.28E+02
116-C-2A	2.59E+00	2.59E+00	2.21E+00	1.74E+00 1.74E+00	1.74E+00	1.74E+00	1.74E+00	1.57E+00	1.42E+00	1.41E+00	1.41E+00	1.41E+00	1.42E+00	1.41E+00	1.40E+00	1.33E+00
116-C-2C	1.04E+00	1.04E+00	1.04E+00	7.05E-01	7.01E-01	6.99E-01	6.99E-01	6.99E-01	6.03E-01	5.75E-01	5.75E-01	5.75E-01	5.76E-01	5.75E-01	5.75E-01	5.75E-01
116-D-1A	1.96E+00	1.95E+00	1.95E+00		1.89E+00	1.89E+00	1.89E+00	1.89E+00	1.89E+00	1.89E+00	1.89E+00	1.89E+00	1.89E+00	1.89E+00	1.89E+00	1.89E+00
116-D-1B	_	2.03E+00	1.98E+00	1.98E+00	1.98E+00	1.98E+00	1.69E+00	1.58E+00	1.59E+00	1.58E+00	1.58E+00	1.58E+00	1.59E+00	1.58E+00	1.48E+00	1.47E+00
116-DR-1%2	2.13E+02				E+02	2.03E+02	2.03E+02	2.03E+02	2.03E+02	2.03E+02	2.03E+02	2.03E+02	2.03E+02	2.03E+02	2.03E+02	2.03E+02
116-DR-3	3.61E+00	1			3.53E+00	3.52E+00	3.52E+00	3.52E+00	3.53E+00	3.52E+00	3.50E+00	-	3.46E+00	3.45E+00	3.45E+00	3.45E+00
116-F-1	4.74E+02	4.35E+02	_	4.35E+02 4	4.36E+02	4.35E+02	4.35E+02	4.29E+02	4.28E+02	4.27E+02	4.27E+02	-	4.28E+02	4.27E+02	4.27E+02	4.27E+02
116-F-10	4.70E-02	4.28E-02	4.14E-02	4.14E-02	4.15E-02	4.14E-02	4.14E-02	4.10E-02	4.03E-02	4.02E-02	4.02E-02	4.02E-02	4.03E-02	4.02E-02	4.02E-02	4.02E-02
116-F-11	3.78E-02		3.32E-02	3.32E-02	3.33E-02	3.32E-02	3.32E-02	3.27E-02	3.23E-02	3.22E-02	3.22E-02	3.22E-02	3.23E-02	3.22E-02	3.22E-02	3.22E-02
116-F-2	2.20E+02		-		2.19E+02	2.19E+02	-	2.19E+02	2.19E+02	2.19E+02	2.19E+02	2.19E+02	2.19E+02	2.19E+02		2.19E+02
116-F-3	1.22E+01	1.21E+01	1.21E+01	1.21E+01	1.22E+01	1.21E+01	1.21E+01	1.21E+01	1.21E+01	1.21E+01	1.21E+01	1.21E+01	1.21E+01	1.21E+01	1.21E+01	1.21E+01
116-F- 4	3.69E-01	3.68E-01	3.68E-01	3.68E-01	3.68E-01	3.67E-01	3.67E-01	3.67E-01	3.68E-01	3.67E-01	3.67E-01	3.67E-01	3.68E-01	3.67E-01	3.67E-01	3.67E-01
116-F-6	1.12E+02		1.11E+02	1.11E+02	1.12E+02	1.11E+02	1.11E+02	1.11E+02	1.12E+02	1.11E+02	1.11E+02	-	1.12E+02	1.11E+02	1.11E+02	1.11E+02
116-H-1	4.54E+02	4.53E+02	4.53E+02	4.53E+02 4	4.54E+02	4.53E+02	4.53E+02	4.53E+02	4.54E+02	4.53E+02	4.53E+02	4.53E+02	4.54E+02	4.53E+02	4.53E+02	4.53E+02
116-H-2	2.69E+01		2.68E+01		2.69E+01	2.68E+01	2.68E+01	2.68E+01	2.68E+01	2.68E+01	2.68E+01	2.68E+01	2.68E+01	2.68E+01	2.68E+01	2.68E+01
116-H-3	3.02E-02	3.01E-02		3.01E-02	3.02E-02	3.01E-02	3.01E-02	3.01E-02	3.01E-02	3.01E-02	3.01E-02	3.01E-02	3.01E-02	3.01E-02	3.01E-02	3.01E-02
116-H-7		8.36E+02	8.36E+02	8.36E+02 8	8.38E+02	8.36E+02	8.36E+02	8.35E+02	8.37E+02	8.35E+02	8.35E+02	8.35E+02	8.37E+02	8.35E+02	8.35E+02	8.35E+02
116-K-2	7.19E+03	7.17E+03	6.01E+03	5.04E+03 5.06	E+03	5.04E+03	4.78E+03	4.10E+03	4.11E+03	4.10E+03 4.10E+03	4.10E+03	4.10E+03	4.11E+03	3.81E+03	3.77E+03	3.77E+03

Site			1978	1979	1980	1981	1982	1983	1984	1985	1986	1987	1988	1989	1990	1991
116-KE-1	5.03E+00	5.02E+00	4.47E+00	3.04E+00	3.05E+00	3.04E+00	2.96E+00	2.19E+00	2.20E+00	2.19E+00	2.19E+00	2.19E+00	2.20E+00	1.95E+00	1.89E+00	1.89E+00
116-KE-2	1.58E+00	1.36E+00	8.30E-01	8.30E-01	8.32E-01	6.13E-01	5.26E-01	5.26E-01	5.28E-01	5.26E-01	4.85E-01	4.13E-01	4.14E-01	4.13E-01	4.13E-01	4.13E-01
116-KE-3	3.64E+03	3.63E+03 :	3.65E+03	3.70E+03	3.71E+03	3.70E+03	3.70E+03	3.72E+03	3.73E+03	3.72E+03	3.72E+03	3.72E+03	3.73E+03	3.73E+03	3.73E+03	3.73E+03
116-KW-2	8.21E+02	8.25E+02	8.40E+02	8.40E+02	8.43E+02	8.41E+02	8.49E+02	8.49E+02	8.51E+02	8.49E+02	8.49E+02	8.49E+02	8.54E+02	8.52E+02	8.52E+02	8.52E+02
116-N-1	3.65E+06	3.64E+06	3.64E+06	3.63E+06	3.65E+06	3.64E+06	3.64E+06	3.63E+06	3.65E+06	3.63E+06	1.56E+05	1.91E+04	8.75E+03	5.22E+03	4.51E+03	3.11E+03
116-N-3	4.72E-10	4.71E-10	4.71E-10	4.71E-10	4.72E-10	4.71E-10	4.71E-10	8.05E+05	8.47E+05	8.44E+05	8.44E+05	8.42E+05	8.47E+05	8.44E+05	8.44E+05	8.42E+05
116-N-4	1.70E+02		1.67E+02	1.56E+02	1.56E+02	1.56E+02	1.56E+02	1.56E+02	1.56E+02	1.56E+02	1.53E+02	1.52E+02	1.52E+02	1.52E+02	1.52E+02	1.52E+02
118-B-6	2.16E-01	2.15E-01	2.15E-01	2.15E-01	2.16E-01	2.16E-01	2.16E-01	2.16E-01	2.16E-01	2.16E-01	2.16E-01	2.16E-01	2.16E-01	2.16E-01	2.16E-01	2.16E-01
118-B-7	9.41E-02	9.40E-02	9.41E-02	9.42E-02	9.45E-02	9.42E-02	9.42E-02	9.43E-02	9.45E-02	9.43E-02	9.43E-02	9.43E-02	9.45E-02	9.43E-02	9.43E-02	9.43E-02
118-B-8			0.00E+00	0.00E+00	0.00E+00	0.00E+00	0.00E+00	0.00E+00	0.00E+00	0.00E+00	0.00E+00	0.00E+00	0.00E+00	0.00E+00	0.00E+00	0.00E+00
118-C-1	2.91E+02	2.92E+02	2.92E+02	2.93E+02	2.94E+02	2.93E+02	2.93E+02	2.93E+02	2.94E+02	2.93E+02	2.93E+02	2.93E+02	2.94E+02	2.93E+02	2.93E+02	2.94E+02
118-C-3	0.00E+00	0.00E+00 (0.00E+00	0.00E+00	0.00E+00	0.00E+00	0.00E+00	0.00E+00	0.00E+00	0.00E+00	0.00E+00	0.00E+00	0.00E+00	0.00E+00	0.00E+00	0.00E+00
118-C-4			1.43E+00	1.43E+00	1.44E+00	1.43E+00	1.43E+00	1.43E+00	1.44E+00	1.43E+00	1.43E+00	1.43E+00	1.44E+00	1.43E+00	1.43E+00	1.43E+00
118-D-2	5.17E+02		5.17E+02	5.17E+02	5.19E+02	5.18E+02	5.18E+02	5.18E+02	5.19E+02	5.18E+02	5.18E+02	5.18E+02	5.19E+02	5.18E+02	5.18E+02	5.18E+02
118-D-3	-		3.46E+02	_	3.55E+02	3.56E+02	3.57E+02	3.58E+02	3.60E+02	3.59E+02	3.59E+02	3.59E+02	3.61E+02	3.60E+02	3.60E+02	3.60E+02
118-D-4	1.69E+02	1.70E+02	1.71E+02	1.72E+02	1.72E+02	1.72E+02	1.72E+02	1.73E+02	1.73E+02	1.73E+02	1.73E+02	1.73E+02	1.73E+02	1.73E+02	1.73E+02	1.73E+02
118-DR-2	0.00E+00	0.00E+00 (0.00E+00	0.00E+00 0.00E+00	0.00E+00	0.00E+00	0.00E+00	0.00E+00	0.00E+00	0.00E+00	0.00E+00	0.00E+00	0.00E+00	0.00E+00	0.00E+00	0.00E+00
118-F-1	1.12E+02	1.11E+02	1.11E+02	1.11E+02	1.12E+02	1,11E+02	1.11E+02	1.11E+02	1.12E+02	1.11E+02	1.11E+02	1.11E+02	1.12E+02	1.11E+02	1.11E+02	1.11E+02
118-F-4	3.69E-01		3.68E-01	3.68E-01	3.69E-01	3.68E-01	3.68E-01	3.68E-01	3.69E-01	3.68E-01	3.68E-01	3.68E-01	3.69E-01	3.68E-01	3.68E-01	3.68E-01
118-F-8	0.00E+00	0.00E+00 (0.00E+00	0.00E+00	0.00E+00	0.00E+00	0.00E+00	0.00E+00	0.00E+00	0.00E+00	0.00E+00	0.00E+00	0.00E+00	0.00E+00	0.00E+00	0.00E+00
118-H-1	1.22E+03		1.22E+03	1.22E+03 1.22E	1.22E+03	1.22E+03	1.22E+03	1.22E+03	1.22E+03	1.22E+03	1.22E+03	1.22E+03	1.22E+03	1.22E+03	1.22E+03	1.22E+03
118-H-6	0.00E+00 0.00E+00		0.00E+00	0.00E+00 0.00E+00	0.00E+00	0.00E+00	0.00E+00	0.00E+00	0.00E+00	0.00E+00	0.00E+00	0.00E+00	0.00E+00	0.00E+00	0.00E+00	0.00E+00
118-K-1	1.01E+03	- 1	1.03E+03	1.03E+03 1.03E+03	1.03E+03	1.03E+03	1.03E+03	1.03E+03	1.04E+03	1.04E+03	1.04E+03	1.04E+03	1.04E+03	1.04E+03	1.04E+03	1.04E+03
118-KE-1	0.00E+00 0.00E+00		0.00E+00	0.00E+00	0.00E+00	0.00E+00	0.00E+00	0.00E+00	0.00E+00	0.00E+00	0.00E+00	0.00E+00	0.00E+00	0.00E+00	0.00E+00	0.00E+00
118-KW-1	0.00E+00		0.00E+00	0.00E+00	0.00E+00	0.00E+00	0.00E+00	0.00E+00	0.00E+00	0.00E+00	0.00E+00	0.00E+00	0.00E+00	0.00E+00	0.00E+00	0.00E+00
118-KW-2	1.43E+00	1.43E+00	1.43E+00	1.43E+00	1.44E+00	1.44E+00	1.44E+00	1.44E+00	1.44E+00	1.44E+00	1.44E+00	1.44E+00	1.44E+00	1.44E+00	1.44E+00	1.44E+00
200-E-100	4.40E+00				4.40E+00	4.38E+00	4.39E+00	4.38E+00	4.40E+00	4.39E+00	4.39E+00	4.38E+00	4.39E+00		4.39E+00	4.38E+00
200-E-102	3.84E+00		3.82E+00	3.82E+00				2.56E+00	2.56E+00		2.56E+00	2.56E+00	2.56E+00		2.56E+00	2.56E+00
200-E-103			0.00E+00	0.00E+00 0.00E+00		0.00E+00	0.00E+00	0.00E+00	0.00E+00 0.00E+00 0.00E+00		0.00E+00	0.00E+00	0.00E+00	0.00E+00	0.00E+00	0.00E+00
200-E-107					0.00E+00	0.00E+00				0.00E+00	0.00E+00	0.00E+00	0.00E+00	0.00E+00	0.00E+00	0.00E+00
200-E-25		_		_	3.67E+00	3.66E+00	3.66E+00	3.65E+00	3.67E+00	3.66E+00	3.66E+00	3.65E+00	3.67E+00	3.66E+00	3.66E+00	2.92E+00
200-E-28	2.70E-10	2.69E-10	2.69E-10	2.69E-10	2.70E-10	2.69E-10	2.69E-10	2.69E-10	2.70E-10	2.69E-10	2.69E-10	2.69E-10	2.70E-10	2.69E-10	2.64E+02	1.65E+02
200-E-41	_	_	0.00E+00	_	0.00E+00	0.00E+00	0.00E+00	0.00E+00	0.00E+00	0.00E+00	0.00E+00	0.00E+00	0.00E+00	0.00E+00	0.00E+00	0.00E+00
200-E-54		_	4.56E-07	4.56E-07	4.57E-07	4.56E-07	4.56E-07	4.56E-07	4.57E-07	4.56E-07	4.56E-07	4.56E-07	4.57E-07	4.56E-07	4.56E-07	2.08E-01
200-E-55	4.50E+00	4.49E+00	4.49E+00	4.49E+00	4.50E+00	4.49E+00	4.49E+00	4.49E+00	4.50E+00	4.49E+00	4.49E+00	4.49E+00	4.50E+00	4.49E+00	4.49E+00	4.49E+00
200-E-56	8.72E-01	8.69E-01	8.69E-01	8.69E-01	8.72E-01	7.49E-01	6.16E-01	6.16E-01	6.17E-01	6.16E-01	6.16E-01	6.16E-01	6.17E-01	6.16E-01	6.16E-01	6.16E-01
200-E-57	6.12E-01		5.57E-01	3.97E-01	3.98E-01	3.97E-01	3.97E-01	3.97E-01	3.98E-01	3.97E-01	3.97E-01	3.97E-01	3.98E-01	3.17E-01	3.04E-01	3.04E-01
200-E-60			2.25E+00	6.76E-01	3.54E-01	2.19E-01	1.76E-01	1.31E-01	1.24E-01	8.58E-02	8.58E-02	8.58E-02	6.79E-02	6.27E-02	6.27E-02	6.27E-02
200-E-61	0.00E+00		0.00E+00	0.00E+00	0.00E+00			0.00E+00			0.00E+00		0.00E+00	0.00E+00	0.00E+00	0.00E+00
200-E-62			0.00E+00		0.00E+00		0.00E+00	0.00E+00 0.00E+00		0.00E+00	0.00E+00	0.00E+00	0.00E+00	0.00E+00	0.00E+00	0.00E+00
200-E-63	00+1100															

Site	1976	1977	1978	1979	1980	1981	1982	1983	1984	1985	1986	1987	1988	1989	1990	1991
200-E-64	0.00E+00	0.00E+00 0.00E+00	0.00E+00	0.00E+00	0.00E+00	0.00E+00	0.00E+00	0.00E+00	0.00E+00	0.00E+00	0.00E+00	0.00E+00	0.00E+00	0.00E+00	0.00E+00	0.00E+00
200-E-65	4.16E-07	4.15E-07	4.15E-07	4.15E-07	4.16E-07	4.15E-07	4.15E-07	4.15E-07	4.16E-07	4.15E-07	4.15E-07	4.15E-07	4.16E-07	4.15E-07	4.15E-07	4.15E-07
200-E-67	0.00E+00			-	0.00E+00	0.00E+00	0.00E+00	0.00E+00	0.00E+00	0.00E+00	0.00E+00	0.00E+00	0.00E+00	0.00E+00	0.00E+00	0.00E+00
200-E-68	4.16E-07	4.15E-07	4.15E-07	4.15E-07	4.16E-07	4.15E-07	4.15E-07	4.15E-07	4.16E-07	4.15E-07	4.15E-07	4.15E-07	4.16E-07	4.15E-07	4.15E-07	4.15E-07
200-E-69	0.00E+00	0.00E+00	0.00E+00	0.00E+00	0.00E+00	0.00E+00	0.00E+00	0.00E+00	0.00E+00	0.00E+00	0.00E+00	0.00E+00	0.00E+00	0.00E+00	0.00E+00	0.00E+00
200-E-70	3.41E-05	3.40E-05	3.40E-05	3.40E-05	3.41E-05	3.40E-05	3.40E-05	3.40E-05	3.41E-05	3.40E-05	3.40E-05	3.40E-05	3.41E-05	3.40E-05	3.40E-05	3.40E-05
200-E-71	2.64E-05	2.63E-05	2.63E-05	2.63E-05	2.64E-05	2.63E-05	2.63E-05	2.63E-05	2.64E-05	2.63E-05	2.63E-05	2.63E-05	2.64E-05	2.63E-05	2.63E-05	2.63E-05
200-E-72	3.41E-05	3.40E-05	3.40E-05	3.40E-05	3.41E-05	3.40E-05	3.40E-05	3.40E-05	3.41E-05	3.40E-05	3.40E-05	3.40E-05	3,41E-05	3.40E-05	3.40E-05	3.40E-05
200-E-73	5.86E-07	5.84E-07	5.84E-07	5.84E-07	5.86E-07	5.84E-07	5.84E-07	5.84E-07	5.86E-07	5.84E-07	5.84E-07	5.84E-07	5.86E-07	5.84E-07	5.84E-07	5.84E-07
200-E-74	3.41E-05	3.40E-05	3.40E-05	3.40E-05	3.41E-05	3.40E-05	3.40E-05	3.40E-05	3.41E-05	3.40E-05	3.40E-05	3.40E-05	3.41E-05	3.40E-05	3.40E-05	3.40E-05
200-E-75	3.41E-05	3.40E-05		3.40E-05	3.41E-05	3.40E-05	3.40E-05	3.40E-05	3.41E-05	3.40E-05	3.40E-05	3.40E-05	3.41E-05	3.40E-05	3.40E-05	3.40E-05
200-E-76	0.00E+00	0.00E+00			0.00E+00	0.00E+00	0.00E+00			0.00E+00		0.00E+00	0.00E+00	0.00E+00	0.00E+00	0.00E+00
200-E-77	0.00E+00	0.00E+00	0.00E+00		0.00E+00	0.00E+00	0.00E+00	_	_	0.00E+00		0.00E+00	0.00E+00	0.00E+00	0.00E+00	0.00E+00
200-E-78	0.00E+00	0.00E+00 0.00E+00 0.00E+00	0.00E+00	0.00E+00	0.00E+00	0.00E+00	0.00E+00	0.00E+00	_	0.00E+00			0.00E+00	0.00E+00	0.00E+00	0.00E+00
200-E-79	0.00E+00		0.00E+00	0.00E+00	0.00E+00	0.00E+00	0.00E+00		_	0.00E+00			0.00E+00	0.00E+00	0.00E+00	0.00E+00
200-E-80	0.00E+00		0.00E+00	0.00E+00	0.00E+00	0.00E+00	0.00E+00	\rightarrow	_	0.00E+00		0.00E+00	0.00E+00	0.00E+00	0.00E+00	0.00E+00
200-E-81	0.00E+00	0.00E+00 0.00E+00 0.00E+00 0.00E+00	0.00E+00	0.00E+00	0.00E+00	0.00E+00	0.00E+00	0.00E+00		0.00E+00	0.00E+00	0.00E+00	0.00E+00	0.00E+00	0.00E+00	0.00E+00
200-E-82	0.00E+00		0.00E+00 0.00E+00 0.00E+00 0.00E+00	0.00E+00	0.00E+00	0.00E+00	0.00E+00	0.00E+00	0.00E+00	0.00E+00	0.00E+00	0.00E+00	0.00E+00	0.00E+00	0.00E+00	0.00E+00
200-E-84	9.44E-07	9.42E-07	9.42E-07	9.42E-07	9.44E-07	9.42E-07	9.42E-07	9.42E-07	9.44E-07	9.42E-07	9.42E-07	9.42E-07	9.44E-07	9.42E-07	9.42E-07	9.42E-07
200-E-85	0.00E+00	0.00E+00	0.00E+00	0.00E+00	0.00E+00	0.00E+00	0.00E+00	0.00E+00	0.00E+00	0.00E+00	0.00E+00	0.00E+00	0.00E+00	0.00E+00	0.00E+00	0.00E+00
200-E-88	6.55E-04		6.53E-04	6.53E-04	6.55E-04	6.53E-04	6.53E-04	6.53E-04	6.55E-04	6.53E-04	6.53E-04	6.53E-04	6.55E-04	1.47E-01	1.00E+01	1.17E+02
200-E-89	1.01E-03		1.01E-03	1.01E-03	1.01E-03	1.01E-03	1.01E-03	1.01E-03	1.01E-03	1.01E-03	1.01E-03	1.01E-03	1.01E-03	2.13E-01	1.12E+01	9.51E+01
200-E-90	8.26E-04	8.23E-04	8.23E-04	8.23E-04	8.26E-04	8.23E-04	8.23E-04	8.23E-04	8.26E-04	8.23E-04	8.23E-04	8.23E-04	8.26E-04	1.78E-01	1.04E+01	1.03E+02
200-E-91	2.29E-05	2.29E-05	2.29E-05	2.29E-05	2.29E-05	2.29E-05	2.29E-05	2.29E-05	2.29E-05	2.29E-05	2.29E-05	2.29E-05	8.17E-03	1.33E+00	2.30E+01	7.51E+01
200-E-92	1.84E-03	1.84E-03	1.84E-03	1.84E-03	1.84E-03	1.84E-03	1.84E-03	1.84E-03	1.84E-03	1.84E-03	1.84E-03	1.84E-03	1.84E-03	3.72E-01	1.47E+01	8.41E+01
200-E-93	1.04E-03	1.04E-03	1.04E-03	1.04E-03	1.04E-03	1.04E-03	1.04E-03	1.04E-03	1.04E-03	1.04E-03	1.04E-03	1.04E-03	1.04E-03	2.19E-01	1.14E+01	9.42E+01
200-E-94	6.55E-04	6.53E-04	_		6.55E-04	6.53E-04	6.53E-04		- 1	6.53E-04		6.53E-04	6.55E-04	1.47E-01	1.00E+01	1.17E+02
200-E-95	4.40E+00	4.38E+00		4.37E+00		4.39E+00	4.39E+00	\rightarrow	\rightarrow	4.39E+00	_	4.37E+00	4.40E+00	4.39E+00	4.39E+00	4.37E+00
200-E-97	4.39E+00	4.38E+00	4.38E+00		4.4	4.38E+00	4.38E+00		\rightarrow	4.39E+00	4.39E+00	4.37E+00	4.40E+00	4.39E+00	4.39E+00	4.37E+00
200-E-98	3.70E+00	3.69E+00		3.69E+00	3.70E+00	3.69E+00	3.69E+00		-	3.69E+00	3.69E+00	3.69E+00	3.70E+00		3.69E+00	3.69E+00
200-E-99	4.43E+00			4.42E+00 4.42E+00	4.42E+00	4.42E+00	4.42E+00	i	-+	4.42E+00	4.42E+00	4.41E+00	4.43E+00	٦.	4.42E+00	4.41E+00
200-W-22	2.24E-06			2.24E-06		2.24E-06	2.24E-06	2.24E-06	2.24E-06	2.24E-06	2.24E-06	2.24E-06	2.24E-06	2.24E-06	9.29E-05	7.01E-04
200-W-42	2.03E-05	2.03E-05	2.03E-05	2.03E-05	2.03E-05	2.03E-05	2.03E-05	2.03E-05	2.03E-05	2.03E-05	2.03E-05	2.03E-05	2.03E-05	2.03E-05	2.03E-05	2.03E-05
200-W-52	6.32E+01	6.30E+01	5.79E+01	4.12E+01	4.13E+01	4.12E+01	4.12E+01	4.12E+01	4.13E+01	4.12E+01	4.12E+01	4.12E+01	4.13E+01	4.12E+01	4.01E+01	3.39E+01
200-W-9	1.66E-11	1.65E-11	1.65E-11	1.65E-11	1.66E-11	1.65E-11	1.65E-11		1.66E-11	1.65E-11	1.65E-11	1.65E-11	1.66E-11	1.65E-11	1.65E-11	1.65E-11
2101-M-POND	2.60E+04	2.60E+04	2.60E+04	2.59E+04	2.60E+04	2.60E+04	2.60E+04	2.59E+04	2.60E+04	2.60E+04	2.60E+04	2.59E+04	2.60E+04	2.60E+04	2.60E+04	2.59E+04
216-A-10	5.11E+03	3.98E+03	2.88E+03	2.25E+03	1.86E+03	1.63E+03	1.39E+03	1.20E+03	6.52E+04	1.03E+05	8.04E+04	3.69E+04	1.51E+04	8.53E+03	5.92E+03	3.53E+03
216-A-11	3.42E-01	3.41E-01	1.85E-01	1.78E-01	1.78E-01	1.11E-01	9.66E-02	9.66E-02	9.69E-02	9.23E-02	5.49E-02	5.49E-02	5.51E-02	5.49E-02	5.49E-02	5.49E-02
216-A-12	4.43E-01	2.59E-01	2.59E-01	1.71E-01	1.34E-01	1.34E-01	1.34E-01	8.59E-02	7.30E-02	7.28E-02	7.28E-02	7.28E-02	7.30E-02	4.50E-02	4.21E-02	4.21E-02
216-A-13	1.07E-01	6.77E-02	6.77E-02	6.77E-02	6.79E-02	6.77E-02	6.77E-02	6.77E-02	4.89E-02	4.34E-02	4.34E-02	4.34E-02	4.35E-02	4.34E-02	4.34E-02	4.34E-02
216-A-14	6.90E-07	6.88E-07	6.88E-07	6.88E-07	6.90E-07	6.88E-07	6.88E-07	6.88E-07	1.02E-04	1.19E-04	1.19E-04	1.19E-04	1.19E-04	1.19E-04	9.82E-03	1.21E-02

1977	1978	1979	1980	1981	1982	1983	1984	1085	1986	1987	1088	1080	1007	1001
3.11E+00 2.66	2.66		1.89E+00	1.88E+00	_	1.14E+00	1.15E+00	1.14E+00	1.14E+00	1.11E+00	7.14E-01	7.12F-01	7 12F-01	7 12F-01
3.42E-01 3.42E-01 1.92E-01	1.92E-01	1	1.88E-01	1.87E-01	1.87E-01	1.87E-01	1.26E-01	1.08E-01	1.08E-01	1.08E-01	1.08E-01	1.08E-01	1.08E-01	1.08E-01
2.55E-01 2.55E-01	2.55E-01		2.56E-01			1.42E-01	1.43E-01	1.42E-01	1.42E-01	1.22E-01	8.47E-02	8.45E-02	8.45E-02	8.45E-02
3.28E+00 3.28E+00	3.28E+00		_	\rightarrow	\rightarrow	-	\vdash	2.33E+00	2.33E+00	2.33E+00	2.34E+00	2.33E+00	-	2.33E+00
4.64E+00 4.64E+00 4.64E+00 4 5.44E+01 4.10E+01 3.25E+01 3	3.25E+01	A 10.	4.65E+00	3.25E±01	4.59E+00	3.29E+00	3.30E+00	3.29E+00	3.29E+00	3.29E+00	3.30E+00	3.29E+00	3.29E+00	3.29E+00
2.06E-04 2.06E-04	2.06E-04	·	2.07E-04	1	+ .	_	-	2.06E-04	2.06E-04	2.06E-04	2.07E-04	2.06E-04	2.06E-04	2.06E-04
3.22E-05 3.63E-03	3.63E-03		7.07E-03	5.79E-02	7.67E-02	7.67E-02	8.63E-02	8.82E-02	8.82E-02	8.82E-02	8.01E-02	6.87E-02	6.87E-02	6.87E-02
3.54E-05 3.99E-03	3.99E-03	1-1			\vdash	\rightarrow		8.83E-02	8.83E-02	8.83E-02	8.00E-02	6.86E-02	6.86E-02	6.86E-02
1.16E+U3 1.01E+U3 8.79E+U2 7.	8.79E+02	· a	7.89E+02	6.68E+02 (6.49E+02	5.35E+02	5.36E+02	4.96E+02	4.18E+02	4.18E+02	4.19E+02	4.01E+02	\rightarrow	3.23E+02
2.13E-06 2.13E-06	2.13E-06	ان	90-1			-	-	1.79E+07 2.13F-06	2.13F-06	7.48E+04	3.0 IE+04 2 14F-06	2.44E+U4	1.99E+04	1./bE+04 2.13E-06
2.17E-06 2.17E-06 2.17E-06 2.18	2.17E-06	7	18E-06			2.17E-06	2.18E-06	2.17E-06	2.17E-06	2.17E-06	2.18E-06	2.17E-06	2.17E-06	2.17E-06
5.28E+01 5.28E+01	5.28E+01	5.3	+01				\longrightarrow	2.93E+01	2.93E+01	2.93E+01	2.06E+01	1.72E+01	1.72E+01	1.72E+01
1.26E-03 1.26E-03	1.26E-03	1.	\rightarrow		\rightarrow		_	1.26E-03	1.26E-03	1.26E-03	1.27E-03	1.26E-03	$\overline{}$	1.26E-03
6.27E+00 6.99E+00	6.99E+00	2.3		_ 1	\rightarrow			2.05E+01		1.35E+01	1.21E+01	8.32E+00		8.32E+00
4.07E+04 6.31E+04 1.26E+05 1.3	1.26E+05 1.3	<u></u>	- 1		_	1	_			4.41E+05	3.20E+05	2.96E+05		2.18E+05
	0.00E+00 0.0	0.0	- 1		0.00E+00 (- 1					0.00E+00		1	0.00E+00
0.00E+00 0.00E+00 0.00E+00 0.00E	0.00E+00 0.0	8	9	\rightarrow		- 1			_					0.00E+00
0.00E+00 0.00E+00 0.00E+00 0.00I	0.00E+00 0.00	0.0	9 5	0.00E+00 (_	_		0.00E+00		_	\rightarrow	0.00E+00
2.38F+03 1.47F+03	1.2/E-02 1 91F+03	7 5	707 	_	1.2/E-UZ 1.18F+03	1.2/E-UZ 1.00F+03	1.28E-02	1.2/E-02 7.51E+02	1.2/E-UZ 6 01E+02	1.2/E-02 6 12E+02	1.28E-UZ 6.03E+02	1.2/E-UZ 5 11E±02	1.2/E-UZ 5.11E±02	1.2/E-UZ 5.11E+02
2.00E+04 1.96E+04	1.96E+04	2.86			\perp	1	+-	+	_		4.66E+04	1.78E+04	-	2.66E+03
4.31E-03 4.31E-03	4.31E-03	4.32	E-03	\perp	\rightarrow				\vdash		1.28E+05	1.69E+05		9.23E+04
0.00E+00 0.00E+00	0.00E+00	0.0	9				1			- 1	0.00E+00	0.00E+00		0.00E+00
3.67E+00 3.67E+00 3.67E+00 3.68E	3.67E+00 3.6	3.6				- 1			\rightarrow		2.45E+00	2.44E+00		2.44E+00
0.00E+00 0.00E+00 0.00E+00 0.00E+00	0.00=+00 0.0		-	0.005+00.0	0.00=+00	0.00=+00	0.00E+00	0.00E+00	0.00E+00	0.00=+00	0.005+00 0.005+00	0.00E+00	0.00E+00	0.00E+00
4.35E-03	4.35E-03	4	E-03	-	_		1		_		4.92E+04	1.86E+04		3.61E+03
7.14E+02 7.14E+02	7.14E+02	,.	7.16E+02	5.84E+02 4		4.97E+02	4.98E+02	4.97E+02	4.97E+02	4.97E+02	4.98E+02	3.58E+02	3.50E+02	3.50E+02
2.54E+03 2.54E+03	2.54E+03	Ni.	+03						1.47E+03	-	-		1	8.93E+02
1.58E+00 1.58E+00	1.58E+00	- -	9	_			_	9.65E-01	9.65E-01	9.65E-01	9.41E-01	6.31E-01	6.31E-01	6.31E-01
5.84E+03 4.51E+03	4.51E+03	3.	:+03	\vdash	-		1.79E+03	\Box	1.29E+03		9.74E+02	9.45E+02	7.71E+02	7.71E+02
7.34E+02 7.34E+02	7.34E+02	5.	±05	7.34E+02 (\vdash			5.62E+02	$\overline{}$	5.63E+02	5.62E+02	4.90E+02	4.65E+02
2.58E+01	2.58E+01	2.5	101	-	2.58E+01 2	2.58E+01	2.59E+01	2.00E+01	1.79E+01	1.79E+01	1.79E+01	1.79E+01	1.79E+01	1.79E+01
3.46E-03 5.56E-03	5.56E-03		5.84E-01	6.86E-01	6.87E-01 1	1.21E+00	1.21E+00	1.21E+00	1.21E+00	9.89E-01	9.12E-01	9.09E-01	9.09E-01	9.09E-01
5.14E+00 5.14E+00	5.14E+00		00+		5.14E+00 5.14E+00			5.14E+00	5.14E+00	5.14E+00	3.97E+00	3.74E+00	3.74E+00	3.74E+00
3.87E+02 2.67E+02	2.67E+02		+05	•	\rightarrow		-	1.27E+02	8.96E+01	7.41E+01	7,43E+01	7.41E+01	7.41E+01	7.41E+01
5.54E-01 4.66E-01	4.66E-01		_	_		\rightarrow	\rightarrow		-	1.21E-01	1.21E-01	1.03E-01	\rightarrow	7.16E-02
2.38E+02 2.40E+02	2.40E+02			-			\rightarrow	- 1	\rightarrow		_	\rightarrow	_	2.49E+02
5.21E+01 7.76E+01 7.76E+01 7	7.76E+01 7	~ 1	7.78E+01	9.24E+01	1.37E+02 1	1.80E+02	2.09E+02	2.27E+02	2.39E+02	2.45E+02	2.46E+02	2.44E+02	2.44E+02	2.44E+02

71.0	400	4047	97.07	4070	9007	4004	4000	7007	7007	1005	1000	1007	4080	1000	1000	1001
516-B-16	A 46F+00	8 44F+00	1978 8 44F+00	19/9 2 04F+01		1961 2 83F+01	5.29F+01	-	1.40E+02	1.73E+02	2.07E+02	2.22E+02	2.23E+02	2.38E+02	2.38E+02	2.38E+02
216-B-17	1.93E-03			1.92E-03	E-03	1.92E-03	1.92E-03	-	8.30E-02	3.53E-01	8.12E+00	1.18E+01	1.31E+01	8.13E+01	8.13E+01	8.13E+01
216-B-18	2.15E+02	+	2.14E+02	1	+05	2.57E+02	2.66E+02	_	2.67E+02	2.65E+02	2.62E+02	2.60E+02	2.61E+02	2.49E+02	2.49E+02	2.49E+02
216-B-19	5.68E+00	4.28E+01	5.31E+01	5.31E+01	+01	6.35E+01	1.00E+02	1.45E+02	1.83E+02	2.08E+02	2.28E+02	2.38E+02		2.42E+02	2.42E+02	2.42E+02
216-B-20	3.04E+00	5.17E+01	5.17E+01	5.17E+01	-	7.68E+01	9.76E+01		2.22E+02	2.66E+02	2.96E+02	3.16E+02	3.27E+02	3.26E+02	3.03E+02	3.03E+02
216-B-21	3.08E+00	5.19E+01	5.19E+01	5.19E+01	L	7.71E+01	9.79E+01		2.22E+02	2.66E+02	2.96E+02	3.16E+02		3.25E+02	3.02E+02	3.02E+02
216-B-22	3.72E+00		5.70E+01		-	8.39E+01	1.06E+02		2.28E+02	2.70E+02	2.98E+02	3.17E+02		3.26E+02	3.03E+02	3.03E+02
216-B-23	6.86E-04		1.63E+01		÷02	1.18E+02	1.67E+02		2.92E+02	3.24E+02	3.45E+02	3.49E+02		3.50E+02	3.08E+02	3.08E+02
216-B-24	1.04E+01		9.30E+01		\rightarrow	1.84E+02	2.09E+02	-	2.93E+02	3.20E+02	3.38E+02		_	3.46E+02	3.06E+02	3.06E+02
216-B-25	1.10E+01	6.44E+01	7.75E+01		_	1.76E+02	2.11E+02	\rightarrow	2.91E+02	3.17E+02	3.35E+02		_	3.44E+02	3.06E+02	3.06E+02
216-B-26	2.85E+02	3.10E+02	_		\rightarrow	3.76E+02	3.79E+02	_	3.82E+02	3.80E+02	3.79E+02	3.67E+02	- 1	3.60E+02	3.10E+02	3.10E+02
216-B-27	8.58E-05	8.56E-05	_	1	5	5.42E+01	1.05E+02		2.82E+02	3.24E+02	3.47E+02	3.51E+02	- 1	3.51E+02	3.08E+02	3.08E+02
216-B-28	8.53E+00	2.86E+01	8.78E+01	1.12E+02	402	1.81E+02	2.08E+02		2.93E+02	3.20E+02	3.39E+02			3.46E+02	3.06E+02	3.06E+02
216-B-29	1.17E-03	8.71E-02		1.85E+01	+01	6.19E+01	1.01E+02	- 1	Z.53E+0Z	2.99E+02	3.28E+02			3.40E+UZ	3.12E+UZ	3.12E+U2
216-B-3	3.29E+06	3.10E+06	3.60E+06		-	4.99E+06	5.05E+06		5.44E+U5	4.8/E+Ub	1.96E+U/	2.1bE+U/	2.bUE+U/	1.535+07	3 135102	3 13 5 10
216-B-30	2.27E-03	4.42F.04	3.22E-01	2.05E+01 4.51E+01	_	0.10E+01	1 055 102	1.735+02	2 555 402	3 005 102	3 205+02			3.47 L.102	3.12E+02	3 12E+02
216-B-31	3.38E-05	1.13E-U1 5.48E-03	9.40E+00	- 1	_	4 98F+01	8 60F+01		2.33E+02 2.46F+02	2.00E+02	3.25E+02			3.46E+02	3.12E+02	3.12E+02
216-B-33	4.55E-04	1 79F-02	2 09F+00	1.07E+01	+	5.07E+01	8.39E+01		2.45E+02	2.95E+02	3.26E+02		1_	3.46E+02	3.12E+02	3.12E+02
216-B-34	1.05E-01	4.86E+00	3.66E+01	-	1+02	1.53E+02	1.94E+02		2.97E+02	3.26E+02	3.45E+02			3.49E+02	3.07E+02	3.07E+02
216-B-35	7.70E+00	7.68E+00	7.68E+00	7.68E+00	7.70E+00	7.68E+00	7.68E+00	7.68E+00	5.76E+00	5.26E+00	5.26E+00			5.26E+00	5.26E+00	5.26E+00
216-B-36	8.17E+00	8.14E+00	8.14E+00	8.14E+00	1 _	8.14E+00	8.14E+00		5.46E+00	5.45E+00		- 1	5.46E+00		5.45E+00	5.45E+00
216-B-37	1.12E+01	1.12E+01	7.46E+00	6.95E+00	00+=	6.95E+00	6.95E+00	!	6.97E+00	6.95E+00					5.29E+00	5.29E+00
216-B-38	1.02E+01	7.00E+00	7.00E+00	- 1		7.00E+00	7.00E+00		7.02E+00	7.00E+00				5.11E+00	5.11E+00	5.11E+00
216-B-39	8.92E+00	8.90E+00	8.90E+00	8.90E+00		6.80E+00	5.86E+00	_	5.87E+00	5.86E+00		- 1		5.86E+00	5.86E+00	5.86E+00
216-B-4	1.14E-02	4.37E-02	4.37E-02	4.37E-02		4.37E-02	4.37E-02	4.37E-02	4.38E-02	4.37E-02	4.37E-02	4.3/E-02	4.38E-02	4.3/E-UZ	4.3/E-U2 5 17E+00	1.10E-01
216-B-40	7.42E+00	7.40E+00	7.40E+00	7.40E+00		7.40E+00	- 1	7.40E+00	7.425+00	001100		- 1				7.17 L 00
216-B-41	9.00E+00	9.04E+00	9.04E+00	7 10F+00		7 10F+00	7 10F+00	7 10F+00	7.12E+00	7.10E+00						5.11E+00
216-B-43	1.94F+01	1.94E+01	1.94E+01	1.94E+01	1.77E+01	1.30E+01	1	1.30E+01	1.30E+01	1.30E+01	-		1	1.30E+01	1.30E+01	1.30E+01
216-B-44	2.27E+01	2.26E+01	2.26E+01	-	+01	1.43E+01	1.43E+01	1.43E+01	1.43E+01	1.43E+01	1.43E+01	1.43E+01	1.43E+01	1.43E+01	1.43E+01	1.43E+01
216-B-45	2.40E+01	2.39E+01	2.25E+01	-	-	1.52E+01	1.52E+01	1.52E+01	1.52E+01	1.52E+01	1.52E+01		\sqcup	1.52E+01	1.26E+01	1.17E+01
216-B-46	2.39E+01	1.72E+01	1.72E+01	1.72E+01	1.72E+01	1.72E+01	1.72E+01	1.72E+01	1.72E+01	1.72E+01	1.72E+01		_	1.20E+01	1.20E+01	1.20E+01
216-B-47	1.89E+01	1.88E+01	1.88E+01	1.88E+01	1.89E+01	1.88E+01	1.88E+01	1.58E+01	1.26E+01	1.25E+01	1.25E+01	1.25E+01		1.25E+01	1.25E+01	1.25E+01
216-B-48	2.31E+01	2.30E+01	2.30E+01	1.70E+01	1.48E+01	1.48E+01	1.48E+01	1.48E+01	1.48E+01	1.48E+01	1:48E+01	_	\rightarrow	1.48E+01	1.42E+01	1.16E+01
216-B-49	2.39E+01		2.38E+01	-	1.51E+01	1.51E+01	1.51E+01	1.51E+01	1.51E+01	1.51E+01	1.51E+01	- 1	_	1.51E+01	1.51E+01	1.18E+01
216-B-5	1.35E-02	1.08E-02	1.07E-02	1.07E-02	1.07E-02	1.07E-02	1.07E-02	1.07E-02	1.07E-02	1.07E-02	1.07E-02	_	_	1.07E-02	1.07E-02	1.55E-02
216-B-50	3.30E+02	1.96E+02	1.81E+02	1.06E+02	1.06E+02	9.30E+01	6.02E+01	6.02E+01	6.04E+01	5.78E+01		`.		3.48E+01	3.48E+01	3.48E+01
216-B-51	9.87E-07	9.84E-07	3.61E-04	6.10E-04	6.11E-04	6.10E-04	6.10E-04	6.10E-04	6.11E-04	6.10E-04	_		_	1.01E-02	1.01E-02	1.01E-02
216-B-52	3.03E+02	3.02E+02	3.02E+02	3.02E+02	3.03E+02	3.05E+02	`	3.21E+02	3.41E+02	3.61E+02	_			3.89E+02	3.50E+02	3.50E+UZ
216-B-53A	3.75E-05	3.74E-05	3.74E-05	3.74E-05	3.75E-05	3.74E-05	3.74E-05	3.74E-05	3.75E-05	Z./3E-U1	4.56E+UU	1.30E+01	Z.5/E+U1	3.10=+01	3.00=+01	3.00=+01

Site 216-B-53B 3, 216-B-54 4, 216-B-55 5, 216-B-57 216-B-59 216-B-59 216-B-69 216-B-60 216-B-60 216-B-60 216-B-60 216-B-60 216-B-60 216-B-60 216-B-60 216-B-60 216-B-60 216-B-60 216-B-60 216-B-60 216-B-60 216-B-60 216-B-60 216-B-60 216-B-70×R	1976 3.3.1E-04 4.62E-04 4.62E-04 5.76E+04 6.2.87E+03 9.48E-07 9.48E-0	1977 3.30E-04 3.5 4.61E-04 4.6 6.25E+04 6.6 2.64E+03 1.5 1.89E-04 1.8 9.45E-07 9.4 1.45E+00 1.4 5.74E-01 3.8 3.58E+04 2.9 3.58E+04 2.9 3.58E+04 3.7 1.13E+01 1.13E+01 3.7		40.4												
B B				n/n	1980	1981	1982	1983	1984	1985	1986	1987	1988	1989	1990	1991
a %	1 1 1 1 1 1 1 1 1 1					1				3.30E-04	3.30E-04	3.30E-04	3.31E-04	3.30E-04	3.30E-04	3.30E-04
a.%			4	+				1	_	4.61E-04	4.61E-04	4.61E-04	4.62E-04	3.97E-02		3.01E+01
u.,			6.65E+04 6.	6.93E+04 4	4.31E+04 4	4.09E+04	2.35E+04 3	3.58E+04 3	3.47E+04	1.40E+04	6.76E+03	3.48E+03	2.19E+03	1.62E+03	1.41E+03	1.01E+03
a	1 1 1 1 1 1 1		1.53E+03 1.	1.53E+03 1	1.34E+03 8	8.54E+02	8.54E+02	8.54E+02 8	8.21E+02	4.83E+02	4.83E+02	4.83E+02	4.84E+02	4.83E+02	4.83E+02	4.04E+02
a %			1.89E-04 1	<u>L</u> .		1.89E-04	1.89E-04	1.89E-04	1.89E-04	1.89E-04	1.89E-04	1.89E-04	1.89E-04	1.89E-04	1.89E-04	1.89E-04
270			9.45E-07 9				7.39E-05					1.52E-01	1.53E-01	1.52E-01	1.52E-01	1.52E-01
2%B			L .			-		1.45E+00 1					1.45E+00	1.45E+00		1.15E+00
a%	1 1			: 1	-		\perp	-					\rightarrow	1.59E-01	1.59E-01	1.59E-01
Z 70										- 1			- 1	3.12E+02	- 1	1.39E+02
				-				1				-		3.34E+05		2.68E+05
	4		1 1									-		3.92E+00		3.92E+00
				_	_	-	-	-	_		_	_	\rightarrow	2.46E+00	-+	2.46E+00
	'					_			_	- 1		_		3.62E+01	_	3.62E+01
216-BY-201 5			3.38E-02 3		_						3.38E-02			2.42E-02		2.42E-02
216-C-1 9.	9.98E+00 8.9		8.97E+00 8.97E+00	_		8.97E+00 8					6.41E+00			6.41E+00		6.41E+00
			4.20E+00 2				\vdash	\vdash		1	-	\rightarrow		1.39E+00		1.39E+00
			8.46E-05 8						<u> </u>	1 1				1.24E+02	_	1.22E+02
216-C-3 5.			3.70E+00 3.70E+00	.70E+00 ;						- 1		_		2.84E+00	_	2.84E+00
			43E+00 2		- 1		- 1						,	1.17E+00	$-\bot$	1.12E+00
		1 8			_							\rightarrow	- 1	1.69E+00		1.20E+00
216-C-8	1.87E-04 1.8		1.87E-04 1		- 1			- 1					_	3.23E-02	_	3.23E-02
216-C-9 2.	2.85E+03 2.41E+03									1		_		9.65E+02	- 1	9.23E+02
	7.19E+00 6.61E+00	1E+00 6.6	6.61E+00 6		6.63E+00 6	6.61E+00 (\rightarrow		6.61E+00	- 1	6.12E+00
		2E+00 8.2	$\overline{}$	_	-			_	_	\rightarrow	_	-+	-	6.38E+00	\rightarrow	6.38E+00
	9.72E+01 9.6		9.69E+01 5			- 1						-	_	3.04E+01		3.04E+01
				-	\rightarrow	\rightarrow	\rightarrow	_	_	_1		\rightarrow	_	6.38E+00	_	6.38E+00
	8.30E+01 8.2	8.28E+01 8.2		4.96E+01		_						_	_	2.60E+01	_	Z.50E+01
		2E+00 8.2				-	6.38E+00 t	6.38E+00 t	6.40E+00	6.38E+00	6.38E+00	6.38E+00	6.40E+00	6.38E+00	6.38E+UU	5.38E+UU
		0.735702 0.7			_	0.30E+02			1_			_	1.00	2045405	_	1 545+05
Z16-5-10F Z.	2.0 IE+U5 2.0	2.00E+05 2.00E+05		2.00E+UD	1.91E+U3 1	i_							2.00L-103	3.62F-01	_	3.62F-01
	- 1		- 1	_				_		-	1 64 1 101		1 65E±01	1 12E+01	+	1 07E±01
216-5-13 2.	7.72E+01 2.0								-	-	5.61F-02	-	1.12E-01	1.12E-01	_	1.12E-01
0		- 1				+		-		_	1.45E+05	-	1.45E+05	1.45E+05	₩	9.03E+04
				1	_	_		_			-		2.79E+04	2.78E+04		2.78E+04
	- 1					-	1	-	1	_	-	-	1.22E+04	1.01E+04	7.77E+03	6.87E+03
						\perp		_	1	_	8.41E+02	8.41E+02	7.39E+02	6.66E+02	6.66E+02	6.66E+02
					3.26E+02 3	3.26E+02	3.26E+02	3.26E+02	2.59E+02		2.12E+02	2.12E+02	2.13E+02	2.12E+02	2.12E+02	2.12E+02
		1.91E+00 2.0			\perp	\vdash		1 1			2.30E+00	2.30E+00	1.99E+00	1.87E+00	\rightarrow	1.87E+00
	1.41E+03 1.1	1.10E+03 8.33E+02	33E+02 8	8.33E+02						2.92E+02	2.92E+02		2.93E+02	2.92E+02		1.80E+02
216-S-25 2.	2.99E+04 3.59E+04 2.71E+04 2.14E+04 2.08E+04	59E+04 2.7	71E+04 2	.14E+04		2.18E+04	1.58E+04	1.15E+04 8	8.71E+03	6.87E+03	5.67E+03	4.84E+03	4.26E+03	3.85E+03	3.57E+03	3.38E+03

			9	32.07	0007	7007	0007	0007	700	4004			4000	7000	7000	1004
Site 216-8-26	19/6 4 08F-08	4 N7E-08	19/8 4 07E-08	19/9 4 07E-08	4 DRF-08	1981 4 07F-08	1982 4 07F-08	1963 4 07F-08	1 364 4 08F-08	4 07F-08	3.06E+03	3.87E+04	2.88E+04	2.07E+04	1.50E+04	1.15E+04
216-5-3			-		2.81E+01	_	-			2.76E+01	2.76E+01	1	2.77E+01	2.76E+01	2.76E+01	2.76E+01
216-S-4	+	↓_	+-	1-	E+00	+	4.65E+00	3.53E+00 ;	↓	3.10E+00	3.10E+00	3.10E+00	3.11E+00	3.10E+00	3.10E+00	3.10E+00
216-S-5		3.45E+04	3.45E+04	3.45E+04	3.46E+04	2.92E+04	2.31E+04	2.31E+04 /	2.31E+04	2.31E+04	2.31E+04	2.31E+04	2.31E+04	2.31E+04	2.31E+04	2.31E+04
216-S-6	6.37E+04	4.62E+04 4	4.62E+04	4.22E+04	3.01E+04	3.00E+04	3.00E+04	2.96E+04	1.88E+04	1.88E+04	1.88E+04	1.88E+04	1.88E+04	1.88E+04	1.38E+04	1.19E+04
216-S-7	2.24E+03	1.36E+03	1.36E+03	1.36E+03	1.36E+03	1.36E+03	1.36E+03	9.25E+02	8.25E+02	8.23E+02	8.23E+02	8.23E+02	8.25E+02	8.23E+02	8.23E+02	8.23E+02
216-S-9	9.99E+02	6.72E+02	_			4.06E+02	-	4.06E+02		4.06E+02	4.06E+02	2.82E+02	2.54E+02	2.53E+02	2.53E+02	2.53E+02
216-SX-2					E+02	1.09E+02	1.09E+02		- 1	1.04E+02	\rightarrow		7.07E+01	7.05E+01	7.05E+01	7.05E+01
216-T-1		- 1		\rightarrow	E+03	3.20E+03	3.20E+03			3.20E+03	\rightarrow	_	3.19E+03	3.43E+03	5.25E+03	4.90E+03
216-T-12		\rightarrow	1.74E+01	1.74E+01	1.74E+01	1.74E+01	1.74E+01		-+	1.73E+01	1.36E+01	_	1.36E+01	1.36E+01	1.36E+01	1.36E+01
216-T-14		_	1.49E+01	1.49E+01	1.50E+01	1.49E+01	1.49E+01	_	_	1.49E+01	1.22E+01	\rightarrow	1.19E+01	1.18E+01	1.18E+01	1.18E+01
216-T-15	_		1.56E+01	1.56E+01	E+01	-	1.56E+01	_	-	1.20E+01	_	1.20E+01	1.20E+01	1.20E+01	1.20E+U1	1.20E+01
216-T-16	\rightarrow		1.57E+01	1.57E+01	E+01	_	1.57E+01	_	-+	1.20E+01	\rightarrow	1.20E+01	1.21E+U1	1.20E+01	1.20E+01	1.20E+01
216-T-17			1.41E+01	1.41E+01	_			1_		1.41E+01			1.2/E+U1	1.1/E+U1	1.1/E+01	1.1/E+01
216-T-18		5.79E+00	5.79E+00	5.79E+00 4.30E+00	_		_		_	4.22E+00	-	4.22E+00	4.23E+UU	4.22E+00	4.44E+00	4.22E+UU
216-T-19		6.04E+03	4.05E+03	2.54E+03 2.3/	2.3/E+03				8.20E+02	8.235+02	8.23E+UZ		4.92E+02	4.916+02	4.91E+02	4.9 IETUZ
216-1-2	-	-+	4.14E+00		4.15=+00	-+	+	4. I4E+00 4		4.7 15+00	-1		4.72E+00	4.7 IE+00	4.7 IET00	4.7 IE-100
216-1-20	5.04E-01	_	5.U3E-U1	4.9ZE-U1	4.44E-U1	4.43E-U1	4.43E-U1	_	4.44E-UI	4.43E-UI	_		4.44C-01	4.43E-01	1 10E+01	1 10E+01
216-1-21 246 T 22	1.23E+01	_	1.235+01	1 255 +01	1 175+01	1 185+01	1 185101	+	-	1 18E+01	_	-	1 17E+01	1 16F+01	1 16F+01	1 03F+01
210-1-22 216-T-23	1.02E+01	1.02E+01	1.02E+01	1.25E+01	1.1/E+01	1.75F+01	1.10E-101	-	+-	1.25E+01	-	-	1.02E+01	1.02E+01	1.02E+01	1.02E+01
216-T-24	1.60F+01	_	1 60E+01	1.35E+01	1.16E+01	1,16E+01	1.16E+01	+	_	1.16E+01	1.16E+01	+	1.16E+01	1.16E+01	1.16E+01	1.08E+01
216-T-25	1.04E+01		1.04E+01	1.04E+01	1.04E+01	1.04E+01	1.04E+01	-	1.04E+01	1.04E+01	8.13E+00	8.13E+00	8.15E+00	8.13E+00	8.13E+00	8.13E+00
216-T-26	3.40E+01	3.39E+01	3.39E+01	3.39E+01	3.40E+01	3.39E+01	2.51E+01	2.36E+01	2.37E+01	2.36E+01	2.36E+01	2.36E+01	2.37E+01	2.36E+01	2.36E+01	2.36E+01
216-T-27	<u>. </u>		5.79E+01	5.28E+01	3.69E+01	3.68E+01	3.68E+01	3.68E+01	3.69E+01	3.68E+01	3.26E+01	2.50E+01	2.51E+01	2.50E+01	2.50E+01	2.50E+01
216-T-28	1.76E+02	1.75E+02	1.54E+02	1.04E+02	1.04E+02	1.04E+02	1.04E+02			8.29E+01	_	_	6.61E+01	6.59E+01	6.59E+01	6.59E+01
216-T-29	3.56E-02	3.56E-02	3.56E-02	3.56E-02	3.56E-02	3.56E-02	2.55E-02		_	2.17E-02	-	_	2.18E-02	2.17E-02	2.17E-02	2.04E-02
216-T-3	1.20E+01		1.20E+01	1.20E+01	1.29E+01	1.38E+01	1.38E+01	-	-	1.38E+01	_	-+	1.38E+01	1.38E+01	1.38E+01	1.38E+01
216-T-32	2.63E+01		2.47E+01	2.47E+01	2.48E+01	2.47E+01	2.47E+01			2.47E+01	1	\rightarrow	2.03E+01	- 1	2.02E+01	2.02E+01
216-T-33	1.55E+01		9.85E+00	9.85E+00	9.85E+00 9.87E+00	9.85E+00	9.85E+00	-	\rightarrow	6.70E+00	_1	-	6.71E+00		6.70E+00	6.70E+00
216-T-34			1.56E+02	9.64E+01	9.67E+01	9.64E+01	9.64E+01	\rightarrow	_	6.10E+01	6.10E+01		6.12E+01	6.10E+01	6.10E+01	6.10E+01
216-T-35	8.29E+01		6.77E+01	6.77E+01	5.34E+01	4.29E+01	4.29E+01	_	-+	4.29E+01	_		2.85E+01	_	2.84E+01	2.84E+01
216-T-36	2.07E+01	2.04E+01	2.00E+01	2.00E+01	2.00E+01	1.88E+01	1.39E+01	1	_	1.39E+01		_	9.86E+00		9.51E+00	9.51E+00
216-T-4A	2.22E+05	1.61E+05	1.15E+05	8.39E+04	6.37E+04	4.99E+04	4.04E+04		-	2.56E+04		\rightarrow	2.05E+04	_	1.94E+04	1.92E+04
216-T-5	1.43E+01	1.09E+01	1.09E+01	1.09E+01	1.10E+01	1.09E+01	1.09E+01	1.09E+01	1.10E+01	1.09E+01	-	_	8.63E+00		8.60E+00	8.60E+00
216-T-6	9.99E+01	9.96E+01	7.64E+01	7.62E+01	7.64E+01	7.62E+01	7.62E+01		7.64E+01	7.62E+01	\rightarrow	_	7.64E+01	7.62E+01	7.62E+01	7.62E+01
216-T-7		_	1.62E+02	1.43E+02	1.44E+02	1.43E+02	1.43E+02	$\overline{}$	1.44E+02	1.43E+02	$\overline{}$	_	1.44E+02	1.39E+02	1.16E+02	1.16E+02
216-T-8	1.22E+01		1.21E+01	1.21E+01	1.22E+01	1.21E+01	1.21E+01		1.22E+01	1.27E+01		_			1.58E+01	1.58E+01
216-TY-201	1.54E-01	1.54E-01	1.54E-01	1.54E-01	1.00E-01	9.08E-02	9.08E-02	9.08E-02	9.10E-02	9.08E-02		_		\rightarrow	5.82E-02	5.82E-02
216-U-1%2	3.56E-06	3.55E-06	3.55E-06	3.55E-06	3.56E-06	3.55E-06	7.66E-04	- 1	3.53E-02	7.74E-02	- 1	4.30E+00	- 1		1.67E+03	1.76E+03
216-U-10	5.12E+06	5.84E+06	5.35E+06	5.24E+06	5.35E+06 5.24E+06 4.26E+06	3.52E+06	2.79E+06	1.95E+06	1.46E+06	1.13E+06		8.54E+05 6.52E+05	5.23E+05	4.55E+05	3.73E+05	3.26E+05

Site	1976	1977	1978		1980	1981	1982	1983	_	1985	1986	1987	1988	1989	1990	1991
216-U-12	1.90E+03	1.50E+03	1.22E+03	1.01E+03	8.63E+02	7.68E+02	6.67E+02	5.86E+02	5.22E+02	4.60E+02	5.61E+02	1.91E+03	2.87E+03	2.38E+03	1.88E+03	1.35E+03
216-U-13	9.99E-04	9.96E-04	9.96E-04	9.96E-04	9.99E-04	9.96E-04	9.96E-04	5.75E-02	1.48E-01	1.47E-01	1.47E-01	1.47E-01	1.48E-01	1.47E-01	1.47E-01	1.47E-01
216-U-14	1.51E-10	1.51E-10	1.51E-10	1.51E-10	1.51E-10	1.51E-10	1.51E-10	1.51E-10	1.51E-10	5.60E-10	2.86E+04	4.27E+05	3.29E+05	3.31E+05	3.13E+05	2.75E+05
216-U-15	8.95E-02		8.92E-02	2.09E-01	9.17E-01	9.14E-01	9.14E-01	9.14E-01	9.17E-01	9.14E-01	9.14E-01	9.14E-01	9.17E-01	9.14E-01	9.14E-01	1.36E+00
216-U-16	7.18E-02	7.16E-02	7.16E-02	7.16E-02	7.18E-02	7.16E-02	7.16E-02	7.16E-02	7.18E-02	7.16E-02	7.16E-02	7.16E-02	7.18E-02	7.16E-02	7.16E-02	7.16E-02
216-U-17	9.95E-09		9.93E-09	9.93E-09	9.95E-09	9.93E-09	9.93E-09	9.93E-09	9.95E-09	9.93E-09	9.93E-09	9.93E-09	9.95E-09	9.93E-09	9.93E-09	9.93E-09
216-U-3	8.06E+00	7.72E+00	7.72E+00	7.72E+00	7.74E+00	7.72E+00	7.72E+00	7.72E+00	7.74E+00	7.72E+00	6.18E+00	5.55E+00	5.56E+00	5.55E+00	5.55E+00	5.55E+00
216-U-4	2.67E+00		2.66E+00	2.66E+00	2.67E+00	2.66E+00	2.37E+00	1.92E+00	1.93E+00	1.92E+00	1.92E+00	1.92E+00	1.93E+00	1.92E+00	1.92E+00	1.92E+00
216-U-4A	9.55E+00	7.09E+00	5.75E+00	5.75E+00	5.40E+00	3.47E+00	3.47E+00	3.47E+00	3.48E+00	3.47E+00	2.23E+00	2.13E+00	2.14E+00	2.13E+00	_	2.13E+00
216-U-4B	3.94E-01	3.92E-01	3.82E-01	2.38E-01	2.38E-01	2.38E-01	2.38E-01	2.38E-01	1.66E-01	1.46E-01	1.46E-01	1.46E-01	1.47E-01	1.46E-01	1.46E-01	1.46E-01
216-U-7	5.00E-02		3.65E-02	3.65E-02	3.66E-02	3.65E-02	3.65E-02	3.65E-02	3.66E-02	3.65E-02	3.04E-02	2.50E-02	2.51E-02	2.50E-02	2.50E-02	2.50E-02
216-U-8	1.80E+03	1.80E+03	1.18E+03	1.14E+03	1.14E+03	1.14E+03	1.14E+03	1.14E+03	1.14E+03	1.14E+03	1.14E+03	9.38E+02	7.95E+02	7.93E+02		7.93E+02
216-W-LWC	4.17E-07	4.16E-07	4.16E-07	4.16E-07	4.17E-07	4.16E-07	4.16E-07	3.13E+05	1.60E+05	8.18E+04	6.32E+04	5.57E+04	4.88E+04	3.51E+04	-	2.44E+04
216-Z-1%2	1.22E+02	1.22E+02	1.22E+02	1.09E+02		1.04E+02	1.04E+02	1.04E+02		9.09E+01	9.09E+01	9.09E+01	9.11E+01	9.09E+01	-	9.09E+01
216-Z-10	3.20E+00	3.19E+00		3.19E+00	3.20E+00	3.19E+00	3.19E+00	3.19E+00		3.19E+00	3.19E+00	3.19E+00	3.20E+00	3.13E+00	\rightarrow	3.09E+00
216-Z-12	4.27E+03	4.02E+03	2.60E+03	2.60E+03 2.32	2E+03	1.59E+03	1.59E+03	1.59E+03	1.53E+03	9.64E+02	9.64E+02	9.64E+02	9.66E+02	9.64E+02		6.77E+02
216-Z-3	5.71E+02	5.69E+02	5.69E+02	5.69E+02	5.71E+02	5.69E+02	5.53E+02	3.72E+02	3.73E+02	3.72E+02	3.72E+02	3.72E+02	3.73E+02	3.72E+02	3.72E+02	3.72E+02
216-Z-4	3.94E-02	3.93E-02	3.93E-02	1.88E-01	2.32E-01	2.32E-01	2.32E-01	2.32E-01	2.32E-01	2.32E-01	2.32E-01	2.32E-01	2.32E-01	2.32E-01	2.32E-01	2.32E-01
216-Z-5	1.95E+02	1	1.94E+02	1.94E+02	1.89E+02	1.41E+02	1.41E+02	1.41E+02	1.41E+02	1.41E+02	1.41E+02	1.41E+02	1.41E+02	1.41E+02	1.41E+02	1.41E+02
216-Z-6	2.09E+00	1	2.09E+00	2.09E+00	2.09E+00	2.09E+00	2.09E+00	2.09E+00	1.98E+00	1.90E+00	1.90E+00	1.90E+00	1.90E+00	1.90E+00	1.90E+00	1.90E+00
216-Z-7	4.33E+02	3.66E+02	3.66E+02	3.66E+02	E+02	2.82E+02	2.26E+02	2.26E+02		2.26E+02	2.26E+02	2.26E+02	2.27E+02	1.51E+02	1.47E+02	1.47E+02
218-E-10	0.00E+00		0.00E+00	0.00E+00 0.00E+00 0.00	00+3	0.00E+00	0.00E+00	_		0.00E+00	0.00E+00	0.00E+00	0.00E+00	0.00E+00	0.00E+00	0.00E+00
218-E-Cores	2.42E-03	2.37E-03	2.33E-03	2.29E-03	2.26E-03	2.21E-03	2.18E-03	2.14E-03	2.11E-03	2.06E-03	2.03E-03	1.99E-03	1.96E-03	1.92E-03	1.89E-03	1.85E-03
218-E-LLW	1.08E-02	1.06E-02		1.03E-02	1E-02	9.92E-03	9.75E-03	9.58E-03		9.25E-03	9.08E-03	8.92E-03	8.79E-03	8.61E-03	8.46E-03	8.31E-03
218-W-3A	0.00E+00	0.00E+00	0.00E+00	0.00E+00 0.00	00+30	0.00E+00	0.00E+00			0.00E+00	- 1	0.00E+00	0.00E+00	0.00E+00		0.00E+00
218-W-3AE	0.00E+00	0.00E+00 0.00E+00	0.00E+00	0.00E+00 0.0C	E+00	0.00E+00	0.00E+00	0.00E+00	0.00E+00	0.00E+00	- 1	0.00E+00	0.00E+00	0.00E+00	\rightarrow	0.00E+00
218-W-4B	0.00E+00	0.00E+00 0.00E+00 0.00E+00	0.00E+00	0.00E+00	0.00E+00	0.00E+00	0.00E+00		0.00E+00	0.00E+00	,	0.00E+00	0.00E+00	0.00E+00	0.00E+00	0.00E+00
218-W-4C	0.00E+00	0.00E+00 0.00E+00 0.00E+00	0.00E+00	0.00E+00 0.00	E+00	0.00E+00	0.00E+00	0.00E+00	0.00E+00	0.00E+00		0.00E+00	0.00E+00	0.00E+00	0.00E+00	0.00E+00
218-W-5	0.00E+00		0.00E+00	0.00E+00	0.00E+00		0.00E+00	_		0.00E+00	- 1	0.00E+00	0.00E+00	0.00E+00	0.00E+00	0.00E+00
241-A-101	0.00E+00	0.00E+00 0.00E+00	0.00E+00	0.00E+00	0.00E+00	0.00E+00	0.00E+00		0.00E+00	0.00E+00	- 1	0.00E+00	0.00E+00	0.00E+00	0.00E+00	0.00E+00
241-A-102	0.00E+00	0.00E+00 0.00E+00	0.00E+00		0.00E+00 0.00E+00	0.00E+00	0.00E+00		0.00E+00	0.00E+00	1	0.00E+00	0.00E+00	- 1	0.00E+00	0.00E+00
241-A-103	0.00E+00		0.00E+00	0.00E+00 0.00E+00 0.00E+00 0.00E+00	ì	0.00E+00	0.00E+00	0.00E+00	0.00E+00	0.00E+00	0.00E+00	0.00E+00	0.00E+00	- 1	0.00E+00	0.00E+00
241-A-104	1.23E-05	1.23E-05	1.23E-05	1.23E-05	1.23E-05	1.23E-05	1.23E-05		1.23E-05	1.23E-05		1.23E-05	1.23E-05	1.23E-05	1.23E-05	1.23E-05
241-A-105	5.60E+00		4.40E+00	3.97E+00	3.61E+00	3.29E+00	3.03E+00	2.81E+00	2.63E+00	2.47E+00		2.27E+00	2.24E+00	2.26E+00	2.34E+00	2.45E+00
241-A-106	0.00E+00	0.00E+00 0.00E+00	0.00E+00	0.00E+00	0.00E+00	0.00E+00	0.00E+00	0.00E+00	0.00E+00	0.00E+00		- 1	0.00E+00	0.00E+00	0.00E+00	0.00E+00
241-AN-101	0.00E+00	0.00E+00 0.00E+00 0.00E+00 0.00E+00 0.00	0.00E+00	0.00E+00	E+00	0.00E+00	0.00E+00	0.00E+00	0.00E+00	0.00E+00			0.00E+00	0.00E+00	- 1	0.00E+00
241-AN-102	0.00E+00	0.00E+00	0.00E+00	0.00E+00 0.00E+00 0.00E+00 0.00	0E+00	0.00E+00	0.00E+00	0.00E+00	0.00E+00	0.00E+00		0.00E+00	0.00E+00	1		0.00E+00
241-AN-103	0.00E+00	0.00E+00 0.00E+00 0.00E+00 0.00E+00 0.00	0.00E+00	0.00E+00	E+00	0.00E+00	0.00E+00	0.00E+00	0.00E+00	0.00E+00			0.00E+00			0.00E+00
241-AN-104	0.00E+00	0.00E+00 0.00E+00	0.00E+00	0.00E+00	0.00E+00	0.00E+00	0.00E+00			0.00E+00		- 1	0.00E+00		\rightarrow	0.00E+00
241-AN-105	0.00E+00	0.00E+00	0.00E+00	0.00E+00		0.00E+00	0.00E+00	0.00E+00		0.00E+00		0.00E+00	0.00E+00	0.00E+00		0.00E+00
241-AN-106	0.00E+00	0.00E+00 0.00E+00 0.00E+00 0.00E+00 0.00E+00	0.00E+00	0.00E+00		0.00E+00	0.00E+00	0.00E+00	0.00E+00	0.00E+00		0.00E+00 0.00E+00 0.00E+00	0.00E+00	0.00E+00	0.00E+00	0.00E+00

t

1991	0.00E+00	0.00E+00	0.00E+00	0.00E+00	0.00E+00	0.00E+00	0.00E+00	0.00E+00	0.00E+00	0.00E+00	0.00E+00	0.00E+00	0.00E+00	0.00E+00	0.00E+00	0.00E+00	0.00E+00	0.00E+00	0.00E+00	0.00E+00	0.00E+00	0.00E+00	0.00E+00	8.35E-01	8.35E-01	8.35E-01	8.35E-01	8.35E-01	8.34E-01	8.35E-01	8.36E-01	8.35E-01	8.35E-01	8.35E-01	8.36E-01	5.92E-02	5.93E-02	5.91E-02	5.92E-02	8.35E-01	8.36E-01
1990	0.00E+00 C	0.00E+00 C	0.00E+00 C	0.00E+00 C	_		0.00E+00 C	0.00E+00 C	0.00E+00 C	0.00E+00 C	0.00E+00 C	╄-	-	1	0.00E+00 C					-+	1	0.00E+00 (0.00E+00 (_	-	_	8.35E-01	_	8.34E-01	_	-	_	8.35E-01		8.36E-01	5.92E-02	5.93E-02	5.91E-02	5.92E-02	8.36E-01	8.36E-01
1989	L _	0.00E+00	0.00E+00 (0.00E+00		0.00E+00 (0.00E+00	0.00E+00	0.00E+00	0.00E+00	-	+	_	_	0.00E+00	0.00E+00	_ 1		_	_	\rightarrow	1	-	8.35E-01	8.35E-01	8.35E-01	8.35E-01	8.35E-01	8.34E-01	8.35E-01	8.36E-01	8.35E-01	8.35E-01	8.35E-01	8.36E-01	5.92E-02	5.93E-02	5.91E-02	5.92E-02	8.36E-01	8.36E-01
1988		0.00E+00	0.00E+00	0.00E+00	0.00E+00	0.00E+00	0.00E+00		0.00E+00			_	1 _	0.00E+00	0.00E+00	0.00E+00		0.00E+00	0.00E+00	_		0.00E+00	0.00E+00	8.37E-01	8.38E-01	8.37E-01	8.38E-01	8.37E-01	8.38E-01	5.93E-02	5.94E-02	5.93E-02	5.93E-02	8.41E-01	8.38E-01						
1987	0.00E+00		0.00E+00	0.00E+00	0.00E+00	0.00E+00 0.00E+00	0.00E+00	0.00E+00	0.00E+00	0.00E+00		0.00E+00			0.00E+00	0.00E+00 0.00E+00	0.00E+00	_	\rightarrow			_	ΙΞ.	8.35E-01	8.35E-01	8.35E-01	8.35E-01	8.35E-01	8.34E-01	8.35E-01	8.36E-01	8.35E-01	8.38E-01	8.35E-01	8.36E-01	5.92E-02	5.93E-02	5.91E-02	5.92E-02	1	1_
1986	0.0	0.00E+00	0.00E+00	0.00E+00	_	_	0.00E+00	0.00E+00		0.00E+00					0.00E+00	┷					0.00E+00	0.00E+00	0.00E+00	8.35E-01		8.35E-01	8.35E-01	8.35E-01	8.34E-01	8.35E-01	8.36E-01		8.42E-01	8.35E-01	8.36E-01	5.92E-02	5.93E-02	5.91E-02	1	1	8
1985	0.00E+00	0.00E+00	0.00E+00	0.00E+00	0.00E+00	0.00E+00	0.00E+00	0.00E+00	0.00E+00	_	-	+	_	1	0.00E+00	0.00E+00	-			_		0.00E+00	0.00E+00				1 8.35E-01		1 8.34E-01		1 8.36E-01	1 8.35E-01	1 8.51E-01	┡	1 8.36E-01	2 5.92E-02	2 5.90E-02	-	_	\bot	↓
1984	0.00E+00		0.00E+00	0.00E+00	0.00E+00	0.00E+00	0.00E+00	0.00E+00 0.00E+00	0.00E+00	0.00E+00		0.00E+00		0.00E+00	0.00E+00 0.00E+00	0.00E+00	0.00E+00	0.00E+00 0.00E+00		0.00E+00	0.00E+00 0.00E+00	0 0.00E+00	0 0.00E+00			_	1 8.37E-01		1 8.37E-01		1 8.38E-01		1 8.68E-01	1 8.37E-01	1 8.38E-01	2 5.93E-02	2 5.65E-02	2 5.93E-02	1		
1983	0.00	0 0.00E+00		0 0.00E+00	0 0.00E+00	0.00E+00 0.00E+00	0 0.00E+00			0 0.00E+00		0 0.00E+00		0 0.00E+00	0 0.00E+0	0 0.00E+00		0 0.00E+0	0 0.00E+0			0 0.00E+00	0 0.00E+00			L-	1 8.35E-01	<u> </u>	1 8.34E-01	<u> </u>	1 8.36E-01	_	1 8.92E-01	<u> </u>	1 8.36E-01	12 5.92E-02	Ļ.,			1	\perp
1982	0.00		0.00E+00	0 0.00E+00	0 0.00E+00		0 0.00E+00	0 0.00E+00	0 0.00E+00	0 0.00E+00	1	_			0 0.00E+00	10 0.00E+00						00 0.00E+00	00-300-00			11 8.35E-01	1 8.35E-01	1 8.50E-01	1 8.34E-01	11 8.37E-01	11 8.36E-01	11 8.35E-01	11 9.33E-01	1 8.35E-01	11 8.35E-01	32 5.93E-02	1	\perp	1	Ţ,	_
1981	0.00	+	-	00-900 000 000 000 000 000 000 000 000 0	00-300.0 OC	0.00E+00	00+300.00 OC	_	-	-				-	+-	00-900 OC	-	_			00+300.00 OC	00+300.00 00	00-300 00 0C	31 8.35E-01	31 8.34E-01	<u> </u>	31 8.33E-01	ļ.,	31 8.31E-01	31 8.40E-01	31 8.35E-01	01 8.33E-01	00 9.95E-01	01 8.35E-01	D1 8.34E-01	02 5.95E-02					
1980	000		30 0.00E+00	00-300 0C	00+300.0 OC	30 0.00E+00	00+300 0C	1				1					00-300 0C		00 0.00E+00	0.00E+00 0.00E+00 0.00E+00 0.00E+00	0.00E+00 0.00E+00 0.00E+00 0.00E+00	00 0.00E+00	00 0.00E+00	L	8.36	_	┞	8.94	01 7.95E-01	01 8.48E-01	01 8.37E-01	01 8.26E-01	00 1.09E+00	-	01 8.27E-01	↓	2.26	5.98	5 99	131	8.38
1979	0 00E+00 0 00E+00	00 0.00E+00	00 0.00E+(0.00E+00 0.00E+00	00 0.00E+00	00 0.00E+00	00 0.00E+00		0,00E+00 0,00E+00	00 0.00E+00	00 0.00F+00		- 1	0.00E+00 0.00E+00 0.00E+00	0.00E+00 0.00E+00	00 0.00E+00	0.00E+00 0.00E+00	00 0.00E+	0.00E+00 0.00E+00 0.00E+00	00 0.00E+(00 0.00E+	0.00E+00 0.00E+00 0.00E+00	0.00E+00 0.00E+00	01 8.24E-01		01 8.24E-01	↓_	00 9.35E-01	02 4.83E-01	.01 8.58E-01	.01 8.25E-01	.01 7.58E-01	00 1.21E+00	-	.01 7.59E-01	1	ــــــــــــــــــــــــــــــــــــــ			\perp	
77 1978			00 0.00E+		00 0.00E+00	00 0.00E+00	00 0.00E+00		00 0.00E+					00 0.00E+	00 0.00E+		00 0.00E+	00 0.00E+	00 0.00E+	-00 0.00E+	-00 0.00E+	00 0.00E+	-00 0.00E+	.01 7.59E-01	_	.01 7.59E-01	↓_	-00 1.00E+00	-04 2.50E-02	-01 8.78E-01	-01 7.60E-01	-02 4.73E-01	-00 1.39E+00	-	-02 4.74E-01		\perp		_		
1976 1977	0 0	0.00E+00 0.00E+00	0.00E+00 0.00E+00 0.00E+00 0.00E+00	0.00E+00 0.00E+00	0.00E+00 0.00E+00	0.00E+00 0.00E+00	-00 0.00E+00	00 0.00E+	-00 0,00E+00	-00 0.00E+00			+				+00 0.00E+00					_	+00 0.00E+00	-02 4.74E-01	-02 4.73E-01	-02 4.73E-01	-03 7.90E-02	+00 1.10E+00	-06 9.71E-04	-01 9.12E-01	-02 4.74E-01	-03 7.90E-02	+00 1.65E+00	_	-03 7.91E-02	_	\perp	\perp	\bot	1	-
19	0 00F+	0.00E+	0.00E+	0.00E+	0.00E+	0.00E+	0.00E+00	0.00E+00	0.00E+00	0.00E+00	0.00F+00	0.00F+00	0.00F+00	0.00E+00	0.00F+00	0.00E+00	0.00E+00	0.00E+00	0.00E+00	0.00E+00	0.00E+00	0.00E+00	0.00E+00	7.80E-02	7.80E-02	7.80E-02	1.29E-03	1.24E+00	3.08E-06	9.66E-01	7.81E-02	1.29E-03	2.04E+00	7.80E-02	1.29E-03	6.85E-02	2.96E-09	6.68E-02	6 67E-02	4 55E-01	8.37F-01
Site	241-AN-107	241-AP-101	241-AP-102	241-AP-103	241-AP-104	241-AP-105	241-AP-106	241-AP-107	241-AP-108	241-AW-101	241-AW-102	241-AW-103	241-AW-104	241-AW-105	241-AW-106	241-AX-101	241-AX-102	241-AX-103	241-AX-104	241-AY-101	241-AY-102	241-AZ-101	241-AZ-102	241-B-101	241-B-102	241-B-103	241-B-104	241-B-105	241-B-106	241-B-107	241-B-108	241-B-109	241-B-110	241-B-111	241-B-112	241-B-201	241-B-202	241-B-203	241-B-204	241-D-204	241-BX-101

Site	1976	1977	1978	1979	1980	1981	1982	1983	1984	1985	1986	1987	1988	1989	1990	199
241-BX-103	3.64E-08	3.11E-06	9.72E-04	2.47E-02	4.86E-01	7.93E-01	8.31E-01	8.35E-01	8.37E-01	8.35E-01	8.35E-01	8.35E-01	8.37E-01	8.35E-01	8.35E-01	8.35E-0
241-BX-104	5.22E-08	5.21E-08	3.39E-06	1.03E-03	7.80E-02	4.73E-01	7.59E-01	8.24E-01	8.36E-01	8.34E-01	8.35E-01	8.35E-01	8.37E-01	8.35E-01	8.35E-01	8.35E-0
241-BX-105	5.22E-08	5.21E-08	3.39E-06	1.03E-03	7.80E-02	4.74E-01	7.59E-01	8.24E-01	8.36E-01	8.35E-01	8.35E-01	8.35E-01	8.37E-01	8.35E-01	8.35E-01	8.35E-0
241-BX-106	5.22E-08	5.21E-08	3.39E-06	1.03E-03	7.81E-02	4.74E-01	7.60E-01	8.25E-01	8.36E-01	8.35E-01	8.35E-01	8.35E-01	8.38E-01	8.35E-01	8.35E-01	8.35E-0
241-BX-107	3.64E-08	3.11E-06	9.72E-04	2.47E-02	4.86E-01	7.94E-01	8.31E-01	8.35E-01	8.37E-01	8.35E-01	8.35E-01	8.35E-01	8.37E-01	8.35E-01	8.35E-01	8.35E-0
241-BX-108	5.23E-08	5.21E-08	3.39E-06	1.03E-03	7.81E-02	4.74E-01	7.60E-01	8.25E-01	8.36E-01	8.35E-01	8.36E-01	8.36E-01	8.38E-01	8.36E-01	8.36E-01	8.36E-01
241-BX-109	6.48E-08	6.47E-08	6.47E-08	8.05E-07	1.29E-03	7.90E-02	4.73E-01	7.58E-01	8.26E-01	8.33E-01	8.35E-01	8.35E-01	8.37E-01	8.35E-01	8.35E-01	8.35E-0
241-BX-110	5.22E-08	5.21E-08	3.39E-06	1.03E-03	7.80E-02	4.73E-01	7.59E-01	8.24E-01	8.36E-01	8.34E-01	8.35E-01	8.35E-01	8.37E-01	8.35E-01	8.35E-01	8.35E-01
241-BX-111	9.66E-01	9.14E-01	8.81E-01	8.60E-01	8.51E-01	8.42E-01	8.38E-01	8.36E-01	8.38E-01	8.35E-01	8.35E-01	8.35E-01	8.37E-01	8.35E-01	8.35E-01	8.35E-0
241-BX-112	6.49E-08	6.47E-08	6.47E-08	8.06E-07	1.29E-03	7.91E-02	4.74E-01	7.59E-01	8.27E-01	8.34E-01	8.35E-01	8.35E-01	8.38E-01	8.35E-01	8.35E-01	8.35E-0
241-BY-101	6.48E-08	6.46E-08	6.46E-08	8.05E-07	1.29E-03	7.89E-02	4.73E-01	7.58E-01	8.25E-01	8.33E-01	8.34E-01	8.34E-01	8.36E-01	8.34E-01	8.34E-01	8.34E-01
241-BY-102	6.49E-08		6.47E-08	8.06E-07	1.29E-03	7.91E-02	4.74E-01	7.59E-01	8.27E-01	8.34E-01	8.35E-01	8.35E-01	8.38E-01	8.35E-01	8.35E-01	8.35E-01
241-BY-103	4.57E+00		2.27E+00	1.80E+00	1.50E+00	1.29E+00	1.14E+00	1.03E+00	9.62E-01	9.10E-01	8.78E-01	8.58E-01	8.49E-01	8.40E-01	8.37E-01	8.36E-01
241-BY-104	6.48E-08	6.46E-08	6.46E-08	8.05E-07	1.29E-03	7.89E-02	4.73E-01	7.58E-01	8.25E-01	8.33E-01	8.34E-01	8.34E-01	8.36E-01	8.34E-01	8.34E-01	8.34E-01
241-BY-105	4.17E-08	4.16E-08		4.16E-08	3.18E-06	9.73E-04	2.51E-02	4.84E-01	7.96E-01	8.32E-01	8.35E-01	8.35E-01	8.38E-01	8.35E-01	8.35E-01	8.35E-0
241-BY-106	5.71E-08	5.70E-08	5.70E-08	5.70E-08	5.71E-08	5.70E-08	3.47E-06	1.03E-03	7.80E-02	4.73E-01	7.59E-01	8.24E-01	8.36E-01	8.35E-01	8.35E-01	8.35E-0
241-BY-107	6.48E-08	6.46E-08	6.46E-08	8.05E-07	1.29E-03	7.89E-02	4.73E-01	7.58E-01	8.25E-01	8.33E-01	8.34E-01	8.34E-01	8.36E-01	8.34E-01	8.34E-01	8.34E-01
241-BY-108	3.01E+00	2.24E+00	1.77E+00	1.47E+00	1.26E+00 1	1.11E+00	1.01E+00	9.38E-01	8.96E-01	8.66E-01	8.50E-01	8.42E-01	8.41E-01	8.37E-01	8.36E-01	8.36E-01
241-BY-109	5.71E-08	5.70E-08	5.70E-08	5.70E-08	5.71E-08	5.70E-08	3.47E-06	1.03E-03	7.80E-02	4.74E-01	7.59E-01	8.24E-01	8.36E-01	8.35E-01	8.35E-01	8.35E-0
241-BY-110	4.16E-08	4.15E-08		4.15E-08	90	9.72E-04	2.50E-02	4.83E-01	7.95E-01	8.31E-01	8.34E-01	8.34E-01	8.37E-01	8.34E-01	8.34E-01	8.34E-01
241-BY-111	4.33E-08	4.32E-08	4.32E-08	4.32E-08	4.33E-08	3.21E-06	9.73E-04	2.47E-02	4.86E-01	7.93E-01	8.31E-01	8.34E-01	8.37E-01	8.35E-01	8.35E-01	8.35E-01
241-BY-112	4.17E-08	4.16E-08	4.16E-08	4.16E-08	90	9.72E-04	2.50E-02	4.84E-01	7.96E-01	8.31E-01	8.35E-01	8.35E-01	8.37E-01	8.35E-01	8.35E-01	8.35E-01
241-C-101	1.17E-04	1.17E-04	1.17E-04	1.17E-04	8	1.17E-04	1.17E-04	1.17E-04	1.17E-04	1.17E-04	1.17E-04	1.17E-04	1.17E-04	1.17E-04	1.17E-04	1.17E-04
241-C-102	1.17E-04	1.17E-04	1.17E-04	1.17E-04	1.17E-04	1.17E-04	1.17E-04	1.17E-04	1.17E-04	1.17E-04	1.17E-04	1.17E-04	1.17E-04	1.17E-04	1.17E-04	1.17E-04
241-C-103	1.17E-04	1.17E-04	1.17E-04	1.17E-04	\$	1.17E-04	1.17E-04	1.17E-04	1.17E-04	1.17E-04	1.17E-04	1.17E-04	1.17E-04	1.17E-04	1.17E-04	1.17E-04
241-C-104	1.17E-04	1.17E-04	1.17E-04	1.17E-04	1.17E-04	1.17E-04	1.17E-04	1.17E-04	1.17E-04	1.17E-04	1.17E-04	1.17E-04	1.17E-04	1.17E-04	1.17E-04	1.17E-04
241-C-105	1.88E-04	1.88E-04	1.88E-04	1.88E-04	1.88E-04	1.88E-04	1.88E-04	1.88E-04	1.88E-04	1.88E-04	1.88E-04	1.88E-04	1.88E-04	1.88E-04	1.88E-04	1.88E-04
241-C-106	1.04E-04	1.04E-04	1.04E-04	1.04E-04	1.04E-04	1.04E-04	1.04E-04	1.04E-04	1.04E-04	1.04E-04	1.04E-04	1.04E-04	1.04E-04	1.04E-04	1.04E-04	1.04E-04
241-C-107	1.17E-04	1.17E-04	1.17E-04	1.17E-04	1.17E-04	1.17E-04	1.17E-04	1.17E-04	1.17E-04	1.17E-04	1.17E-04	1.17E-04	1.17E-04	1.17E-04	1.17E-04	1.17E-04
241-C-108	1.04E-04	1.04E-04	1.04E-04	1.04E-04	1.04E-04	1.04E-04	1.04E-04	1.04E-04	1.04E-04	1.04E-04	1.04E-04	1.04E-04	1.04E-04	1.04E-04	1.04E-04	1.04E-04
241-C-109	1.05E-04	1.05E-04	1.05E-04	1.05E-04	\$	1.05E-04	1.05E-04	1.05E-04	1.05E-04	1.05E-04	1.05E-04	1.05E-04	1.05E-04	1.05E-04	1.05E-04	1.05E-04
241-C-110	1.17E-04		1.17E-04	1.17E-04	1.17E-04	1.17E-04	1.17E-04	1.17E-04	1.17E-04	1.17E-04	1.17E-04	1.17E-04	1.17E-04	1.17E-04	1.17E-04	1.17E-04
241-C-111	1.17E-04		1.17E-04	1.17E-04	1.17E-04	1.17E-04	1.17E-04	1.17E-04	1.17E-04	1.17E-04	1.17E-04	1.17E-04	1.17E-04	1.17E-04	1.17E-04	1.17E-04
241-C-112	1.17E-04	1.17E-04	1.17E-04	1.17E-04	1.17E-04	1.17E-04	1.17E-04	1.17E-04	1.17E-04	1.17E-04	1.17E-04	1.17E-04	1.17E-04	1.17E-04	1.17E-04	1.17E-04
241-C-201	7.42E-06	7.40E-06	7.40E-06	7.40E-06	7.42E-06	7.40E-06	7.40E-06	7.40E-06	7.42E-06	7.40E-06	7.40E-06	7.40E-06	7.42E-06	7.40E-06	7.40E-06	7.40E-06
241-C-202	7.41E-06	7.39E-06	7.39E-06	7.39E-06	7.41E-06	7.39E-06	7.39E-06	7.39E-06	7.41E-06	7.39E-06	7.39E-06	7.39E-06	7.41E-06	7.39E-06	7.39E-06	7.39E-06
241-C-203	7.41E-06	7.39E-06	7.39E-06	7.39E-06	7.41E-06	7.39E-06	7.39E-06	7.39E-06	7.41E-06	7.39E-06	7.39E-06	7.39E-06	7.41E-06	7.39E-06	7.39E-06	7.39E-06
241-C-204	7.46E-06	7.44E-06	7.44E-06	7.44E-06	7.46E-06	7.44E-06	7.44E-06	7.44E-06	7.46E-06	7.44E-06	7.44E-06	7.44E-06	7.46E-06	7.44E-06	7.44E-06	7.44E-06
241-S-101	1.78E-08		1.77E-08	1.77E-08	1.78E-08	1.77E-08	1.77E-08	1.77E-08	1.78E-08	1.77E-08	1.77E-08	1.77E-08	1.78E-08	1.77E-08	1.77E-08	1.77E-08
241-S-102	1.79E-08			1	80	1.78E-08	1.78E-08	1.78E-08	1.79E-08	1.78E-08	1.78E-08	1.78E-08	1.79E-08	1.78E-08	1.78E-08	1.78E-08
241-S-103	1.77E-08	1.77E-08	1.77E-08	1.77E-08	1.77E-08	1.77E-08	1.77E-08	1.77E-08	1.77E-08	1.77E-08	1.77E-08	1.77E-08	1.77E-08	1.77E-08	1.77E-08	1.77E-08

4 08-60 1776-0		1976	1977	1978	1979	1980	1981	1982	1983	1984	1985	1986	1987	1988	1989	1990	1001
1 178E-09 177E-09 -104	1.90E-02	4.84E-01	2.79E+00	4.73E+00	5.05E+00	4.81E+00	4.52E+00	4.24E+00	4.02E+00	3.80E+00	3.62E+00	3.47E+00	3.35	3.24E+00	3.14E+00	3.07E+00	
187E-04 177E-06 177E-07 177E	S-105	1.78E-08	1.77E-08	1.77E-08	1.77E-08	1.78E-08	1.77E-08	1.77E-08	1.77E-08	1.78E-08	1.77E-08	1.77E-08	1.77E-08	_	1.77E-08	1.77E-08	1.77E-08
1822-69 1912-60 1151	S-106	1.77E-08	1.77E-08	1.77E-08	1.77E-08	1.77E-08		1.77E-08	1.77E-08	1.77E-08	1.77E-08	1.77E-08	1.77E-08	Ь.	1.77E-08	1.77E-08	1.77E-08
186E-08 186E-08 186E-08 186E-09 186E	S-107	1.62E-08	1.61E-08	1.61E-08	1.61E-08	1.62E-08		1.61E-08	1.61E-08	1.62E-08	1.61E-08	1.61E-08	1.61E-08		1.61E-08	1.61E-08	1.61E-08
160E-00 162E-00 162E	S-108	1.62E-08	1.61E-08	1.61E-08	1.61E-08	1.62E-08	1.61E-08	1.61E-08	1.61E-08	1.62E-08	1.61E-08	1.61E-08	1.61E-08	1.62E-08	1.61E-08	1.61E-08	1.61E-08
16FC-60 15FC-60 15FC	S-109	1.62E-08	1.62E-08	1.62E-08	1.62E-08	1.62E-08	1.62E-08	1.62E-08	1.62E-08	1.62E-08	1.62E-08	1.62E-08	1.62E-08	1.62E-08	1.62E-08	1.62E-08	1.62E-08
156E-08 158E-08 158E-08 158E-08 158E-08 158E-09 158E-0	S-110	1.67E-08	1.67E-08	1.67E-08	1.67E-08	1.67E-08	1.67E-08	1.67E-08	1.67E-08	1.67E-08	1.67E-08	1.67E-08	1.67E-08	1.67E-08	1.67E-08	1.67E-08	1.67E-08
135E-08 135E-09 135E	S-111	1.59E-08	1.58E-08	1.58E-08	1.58E-08	1.59E-08	1.58E-08	1.58E-08	1.58E-08	1.59E-08	1.58E-08	1.58E-08	1.58E-08	1.59E-08	1.58E-08	1.58E-08	1.58E-08
2. 1.98E-09 1.99E-09 1.99E-09 1.39E-09 1.99E-09	S-112	1.63E-08	1.63E-08	1.63E-08	1.63E-08	1.63E-08	1.63E-08	1.63E-08	1.63E-08	1.63E-08	1.63E-08	1.63E-08	1.63E-08	1.63E-08	1.63E-08	1.63E-08	1.63E-08
2. 1.98E-08 1.98E-09 1.98E-09 1.98E-09 1.98E-09 1.98E-09 1.98E-09 1.98E-09 1.28E-09	SX-101	2.10E-08	2.10E-08	2.10E-08	2.10E-08	2.10E-08	2.10E-08	2.10E-08	2.10E-08	2.10E-08	2.10E-08	2.10E-08	2.10E-08	2.10E-08	2.10E-08	2.10E-08	2.10E-08
1 198E-08 1 198E-08 1 158E-08 1 158E-08 1 158E-09 1 158E	SX-102	1.98E-08	1.98E-08	1.98E-08	1.98E-08	1.98E-08	1.98E-08	1.98E-08	1.98E-08	1.98E-08	1.98E-08	1.98E-08	1.98E-08	1.98E-08	1.98E-08	1.98E-08	1.98E-08
1466-108 1565-09 1565-09 156	5X-103	1.98E-08	1.98E-08	1.98E-08	1.98E-08	1.98E-08	1.98E-08	1.98E-08	1.98E-08	1.98E-08	1.98E-08	1.98E-08	1.98E-08		1.98E-08	1.98E-08	1.98E-08
100E-08 100E-08 207E-08 207E	5X-104	1.64E-08	1.63E-08	1.63E-08	1.63E-08	1.64E-08	1.63E-08	1.63E-08	1.63E-08	1.64E-08	1.63E-08	1.63E-08	1.63E-08		1.63E-08	1.63E-08	1.63E-08
4.88E-03 3.71E-02 5.08E-01 2.08E-03	5X-105	1.63E-08	2 07E 08	2 07E 08	1.65E-U8	20-3C4-08	2 07E 08	1.65E-08	1.65E-U8	20-3ca.r	7.07E 08	7.05E-U8	1.65E-U8	\perp	1.65E-U8	7.02E-08	1.65E-U8
148E-04 704E-03 220E-0 227E-04 577E-04 577E-04 727E-04 SX-107	4.80E-03	9.71E-02	7.95E-01	-	2.55E+00	2.58E+00	2.48E+00	2.37E+00	2.27E+00	2.17E+00	2.09E+00	2.02E+00		1.92E+00	1.88E+00	1.85E+00	
128E-09 127E-09 127E	SX-108	1.48E-04	7.04E-03	2.20E-01		5.77E+00	6.99E+00	6.90E+00	6.52E+00	6.16E+00	5.80E+00	5.50E+00	5.25E+00		4.85E+00	4.69E+00	4.56E+00
4.66E-11 4.65E-11 4	3X-109	1.28E-09	1.27E-09	1.27E-09	1.27E-09	1.28E-09	1.27E-09	1.27E-09	1.27E-09	1.28E-09	1.27E-09	1.27E-09	1.27E-09	1.28E-09	1.27E-09	7.02E-07	6.92E-06
13 (2.24E-09) 2.24E-09 (2.	SX-110	4.66E-11	4.65E-11	4.65E-11	4.65E-11	4.66E-11	4.65E-11	4.65E-11	4.65E-11	4.66E-11	4.65E-11	4.65E-11	4.65E-11	4.66E-11	4.65E-11	4.65E-11	4.65E-11
1.56E-08 1.56E-09	SX-111	2.24E-09	2.24E-09	2.24E-09	2.24E-09	2.24E-09	2.24E-09	2.24E-09	2.24E-09	2.24E-09	2.24E-09	2.24E-09	2.24E-09	2.24E-09	2.24E-09	2.24E-09	1.22E-06
13 3.10F-02 2.64E-01 9.86E-01 1.70E+00 2.04E+00 2.01E+00 1.36E-10 1.86E-00 1.88E+00 1	5X-112	1.56E-08	1.56E-08	1.56E-08	1.56E-08	1.56E-08	1.56E-08	1.56E-08	1.56E-08	1.56E-08	1.56E-08	1.56E-08	1.56E-08	1.56E-08	1.56E-08	1.56E-08	1.56E-08
3.18E-11 3.14E-11 3	5X-113	3.07E-02	2.64E-01	9.86E-01	1.70E+00	2.00E+00	2.04E+00	2.01E+00	1.96E+00	1.92E+00	1.88E+00	1.85E+00	1.83E+00	1.81E+00	1.79E+00	1.78E+00	1.78E+00
1.000E+00 0.00E+00	5X-114	3.15E-11	3.14E-11	3.14E-11	\rightarrow	3.15E-11	3.14E-11	3.14E-11	3.14E-11		3.14E-11	3.14E-11	3.14E-11	3.15E-11	3.14E-11	3.14E-11	3.14E-11
2.00E+00 0.00E+00	5X-115	0.30E-00	0.00E+00	0.39E-02		2.62E+00	0.885=+00		9. IUE+00		8.35E+00	0.97 E+00	7.65E+00		7.13E+00	0.93E+00	0.705+00
33 0.00E+00 0	SY-102	0.00E+00	0.00E+00	- 1		0.00E+00	0.00E+00	- L	0.00E+00	0.00E+00	0.00E+00	0.00E+00	0.00E+00		0.00E+00	0.00E+00	0.00E+00
2.19E+00 1.70E+00 1.35E+00 1.07E+00 6.91E-01 5.54E-01 3.53E-01 2.78E-01 2.78E-01 1.67E-01 1.27E-01 9.44E-02 6.93E-02 5.01E-09 5.00E-09 5.00E-09 5.01E-09 5.01E-09 5.01E-09 5.01E-09 5.01E-09 5.01E-09 5.01E-09 5.00E-09 5.00E-09 5.01E-09 5.	SY-103	0.00E+00	0.00E+00		-	0.00E+00	0.00E+00	0.00E+00	0.00E+00	0.00E+00	0.00E+00	0.00E+00	0.00E+00		0.00E+00	0.00E+00	0.00E+00
5.01E-09 5.00E-09	F-101	2.19E+00	1	ļ	1.07E+00	8.63E-01	6.91E-01	5.54E-01	4.43E-01	3.53E-01	2.78E-01	2.16E-01	1.67E-01		9.44E-02	6.93E-02	4.98E-02
3.76E-09 3.75E-09 3.75E-09 2.35E-06 2.35E-06 1.77E-01 9.01E-01 1.51E+00 1.59E+00 1.38E+00 1.28E+00 1.18E+00 1.11E+00	T-102	5.01E-09	5.00E-09		5.00E-09	5.01E-09	5.58E-08	1.63E-06	9.16E-06	5.34E-05	3.12E-04	1.83E-03	1.02E-02	5.01E-02	1.76E-01	3.96E-01	6.01E-01
5.36E-09 5.34E-09 6.34E-09	r-103	3.76E-09	3.75E-09	3.75E-09	2.35E-06	1.95E-04	8.63E-03	1.77E-01	9.01E-01	1.51E+00	1.59E+00	1.49E+00	1.38E+00		1.18E+00	1.11E+00	1.05E+00
5.35E-09 5.34E-09	L-104	5.36E-09	5.34E-09	5.34E-09	5.34E-09	5.36E-09	5.34E-09	5.87E-08	1.70E-06	9.74E-06	5.53E-05	3.22E-04	1.86E-03		5.06E-02	1.77E-01	3.96E-01
5.3ZE+01 3.5ZE+01 2.7DE+01 2.1SE+01 1.7TE+01 1.2DE+01 1.01E+01 0.13E+00 8.34E+00 7.0BE+00 7.0BE+00 6.7ZE+00	T-105	5.35E-09	5.34E-09	5.34E-09	5.34E-09	5.35E-09	5.34E-09	5.86E-08	1.70E-06	9.73E-06	5.53E-05	3.22E-04	1.85E-03		5.06E-02	1.77E-01	3.96E-01
4.02E-16 4.01E-16	r-106	5.32E+01	3.57E+01	2.70E+01	2.15E+01	1.77E+01	1.50E+01	1.29E+01	1.14E+01	1.01E+01	9.13E+00	8.34E+00	7.69E+00		6.72E+00	6.37E+00	6.08E+00
5.01E-09 5.00E-09 5.00E-09 5.01E-09	T-107	4.02E-16	4.01E-16	4.01E-16	4.01E-16	4.02E-16	4.01E-16	4.01E-16	4.01E-16	4.02E-16	4.01E-16	4.01E-16	4.01E-16		4.01E-16	4.01E-16	4.01E-16
5.02E-09 5.02E-09 5.00E-09	T-108	5.01E-09	1	5.00E-09	5.00E-09	5.01E-09	5.58E-08	1.63E-06	9.17E-06	5.34E-05	3.12E-04	1.83E-03	1.02E-02	5.01E-02	1.76E-01	3.96E-01	6.01E-01
4.02E-16 4.01E-16	F-109	5.02E-09		5.00E-09	5.00E-09	5.02E-09	5.58E-08	1.63E-06	9.18E-06	5.35E-05	3.12E-04	1.83E-03	1.02E-02		1.76E-01	3.96E-01	6.02E-01
5.02E-09 5.00E-09 5.00E-09 5.00E-09 5.02E-09 5.58E-08 1.63E-06 9.18E-06 5.35E-05 3.12E-04 1.83E-03 1.02E-02 5.01E-02 1.76E-01 3.95E-01 3.9	-110	4.02E-16	4.01E-16	4.01E-16	4.01E-16	4.02E-16	4.01E-16	4.01E-16	4.01E-16	4.02E-16	4.01E-16	4.01E-16	4.01E-16		4.01E-16	4.01E-16	4.01E-16
5.35E-09 5.34E-09 5.34E-09 5.34E-09 5.35E-09 5.35E-09 5.36E-09 5.34E-09 5.36E-09 0.73E-06 0.73E-06 5.53E-05 3.22E-04 1.85E-03 1.05E-02 5.05E-02 1.77E-01 1.77E-01 2.95E-10 2.94E-10 2.9	-111	5.02E-09	5.00E-09	5.00E-09	5.00E-09	5.02E-09	5.58E-08	1.63E-06	9.18E-06	5.35E-05	3.12E-04	1.83E-03	1.02E-02		1.76E-01	3.96E-01	6.02E-01
2.95E-10 2.94E-10 2.94E-10 2.94E-10 2.95E-10 2.95E-10 2.94E-10 2.94E-10 2.94E-10 2.95E-10 2.95E-10 2.94E-10 2.94E-10 3.97E-09 1.10E-07 6.22E-07	-112	5.35E-09	5.34E-09	5.34E-09	5.34E-09	5.35E-09	5.34E-09	5.86E-08	1.70E-06	9.73E-06	5.53E-05	3.22E-04	1.85E-03	-	5.05E-02	1.77E-01	3.96E-01
	1-201	2.95E-10	2.94E-10	2.94E-10	2.94E-10	2.95E-10	2.94E-10	2.94E-10	2.94E-10	2.95E-10	2.94E-10	2.94E-10	2.94E-10		1.10E-07	6.22E-07	3.54E-06

2 296E-10 246E-10 246E-10 294E-10 294E-10 294E-10 294E-10 294E-10 294E-10 294E-10 294E-10 194E-10 394E-90 195E-07 0 294E-10 294E-10 294E-10 294E-10 194E-10 194E-10 294E-10 294E-10 294E-10 294E-10 194E-10 194E-10 294E-10 194E-10 194E-10 294E-10 294E-10 294E-10 294E-10 194E-10 19	2.09E-01 2.94E-01 2.94E-01 2.04E-01 2.0	2 98E-10 2 94E-10 2 94E-10 2 94E-10 1 2 95E-10 2 94E-10 2 94E-10 2 24E-10 2 24E-10 2 24E-10 2 24E-10 2 34E-10 2 94E-10 2 94E-10 2 94E-10 1 2 94E-10 1 2 94E-10 1 2 94E-10 1 2 94E-10 1 2 94E-10 2 94E-10 1 2 94E-10 1 2 94E-10 1 2 94E-10 1 2 94E-10 1 2 94E-10 2 94E-10 1 2 94E-10	2.08E-10 2.94E-10 2.9	2.95E-10 2.95E-10		1978	1979	1980	1981	1982	1983	1984	1985	1986	1987	1988	1989	1990	199
2 306E-09 6 60E-06 5 00E-09 5 00E-09 5 0E-06 5 00E-09 5 00E-09 5 00E-09 10E-06 6 5 05E-09 5 03E-0 0 10	2006-10 306-10 306-10 206	2 808-01 0 248-01 0 2	2.08E-01 0. 294E-10 0.	2.95E-10		ļ		5E-10	2.94E-10	2.94E-10	2.94E-10	2.95E-10	2.94E-10	2.94E-10	2.94E-10	3.97E-09	1.09E-07	6.21E-07	3.54E-06
A 770-09 A	A 77E-09 A 77E-09 A 77E-09 A 77E-09 A 77E-09 A 77E-09 B 77E-09 B 77E-09 B 77E-09 B 77E-09 B 77E-09 B 72E-09	4 77E-09 4 77E-09 4 77E-09 4 77E-09 4 77E-09 4 77E-09 6 7	4.78-6.0 5.08E-09 5.08E-09 5.08E-09 5.08E-09 5.08E-09 5.08E-09 5.08E-09 5.08E-09 6.08E-09 1.71E-09 5.08E-09 5.0	LOP	Ь.	┖	_	E-10	2.94E-10	2.94E-10	2.94E-10	2.95E-10	2.94E-10	2.94E-10	2.94E-10	3.97E-09	1.09E-07	6.21E-07	3.54E-06
5 100 C-09 5 100 C-09 5 10	5 100E-09 5 500E-09	5.00E-09 5.0	5.07E-09 5.08E-09 5.08E-09 5.08E-09 5.08E-09 5.08E-09 5.08E-09 5.08E-09 5.08E-09 5.08E-09 6.08E-09 1.77E-09 5.08E-09 5.0	4.79E-09			L_	E-09	4.78E-09	4.78E-09	4.78E-09	4.79E-09	5.78E-08	1.65E-06	9.18E-06	5.35E-05	3.12E-04	1.83E-03	1.02E-02
5 10E-09 5 00E-09 5 00E-09 5 0.0E-09 5 0.0E-09 5 0.0E-09 5 0.0E-09 5 0.0E-09 6 0.0E-09 7 0.0E-0 5 0.0E-09	5 100-09 5 6080-09 5 6080-09 5 6080-09 5 6080-09 5 6080-09 5 6080-09 5 6080-09 6 7 6080-09 5 608	5 10E-05 508E-05	5.10E-09 5.08E-09 5.08E-09 5.10E-09 5.10E-09 5.08E-09 5.0	5.09E-09	<u> </u>	1	Ь.		5.08E-09	5.08E-09	5.08E-09	5.09E-09	5.08E-09	6.04E-08	1.71E-06	9.74E-06	5.53E-05	3.22E-04	1.85E-03
2.17E-09 10.0E-09 2.0E-09 2.0E-09 2.0E-09 2.0E-09 2.0E-09 3.0E-09 1.0E-09 1.17E-09 4.16E-09 4.16E	4.17E-09 4.16E-09 4.16E-09 4.16E-09 4.16E-09 4.16E-09 4.16E-09 4.16E-09 4.16E-09 4.16E-09 6.16E-09 8.16E-09 8.25E-04 4.26E-09 4.16E-09 4.1	\$\text{A10E-09} \tag{1.00E-09} \tag{1.0E-09} 1.0E-0	5.10E-09 5.0E-09 5.0E-09 5.10E-09 5.10E-09 5.0E-09 5.0E-09 5.10E-09 5.10E-09 5.10E-09 5.0E-09 5.10E-09 4.10E-09	5.10E-09		_	_	E-09	5.08E-09	5.08E-09	5.08E-09	5.10E-09	5.08E-09	6.05E-08	1.71E-06	9.75E-06	5.53E-05		1.86E-03
4.77E-09 4.17E-09 4.77E-09 4.77E-09 4.77E-09 4.77E-09 4.77E-09 4.77E-09 4.77E-09 4.72E-09 4.7	4.7E-09 4.16E-09 4.16E-09 4.16E-09 4.16E-09 4.16E-09 4.16E-09 4.16E-09 4.16E-09 6.5 61E-00 5 561E-00 7 156E-00 5 77E-00 7 24E-0 7 24E-10 4.24E-10 2.24E-10 7 156E-00 5 77E-00 7 156E-00 7	4.77E-09 4.76E-09 4.76E-09 4.76E-09 4.76E-09 4.76E-09 4.76E-09 4.76E-09 4.76E-09 6.76E-09 5.76E-09 5.76E-09 5.76E-09 6.77E-09 4.76E-09 4.76E-09 6.77E-09 4.76E-09 4.76E-09 6.77E-09 4.76E-09 4.76E-09 6.77E-09 6.7	4,775-09 4,715-09 4,7	5.10E-09			├	L.	5.08E-09	5.08E-09	5.08E-09	5.10E-09	5.08E-09	6.05E-08	1.71E-06	9.75E-06	5.53E-05		1.86E-03
4.75E-01 4.76E-01 4.76E-10 4.24E-10 4.24E-10 4.24E-10 4.24E-10 4.25E-10 4.25E-10 4.24E-10 4.25E-10 1.50E-00 1.50E-00 1.50E-00 4.75E-00 4.7	4.75E-01 4.16E-01 4.2E-01 4.2E-01 4.2E-01 4.2E-01 3.09E-00 3.09E-00 2.97E-00 2.97E-00 2.97E-00 2.97E-00 4.2E-01 4.2E-01 4.2E-01 1.5EE-00 1.5DE-00 1	4.27E-10 4.24E-10 4.24E-10 4.24E-10 4.24E-10 4.24E-10 4.24E-10 4.24E-10 4.24E-10 4.24E-10 1.24E-10 1.10E-10 1.10E-10 1.10E-10 1.10E-10 1.10E-10 1.10E-10 1.24E-10 1.10E-10 1.27E-11 1.10E-10 4.14E-10 6.14E-10 6.1	4.17E-09 4.16E-09 4.16E-09 4.16E-09 4.17E-09 1.16E-09 1.16E-09 4.17E-09 4.17E-09 4.16E-09 4.1	4.17E-09		_	_	E-09	4.16E-09	4.16E-09	4.16E-09	4.17E-09	4.16E-09	4.16E-09	4.16E-09	5.61E-08	1.55E-06	8.78E-06	5.00E-05
2.76E-17.25E-13.72E-13.72E-13.72E-10.3EE-10.89E-10.83.73E-10.92E-10.82.56E-10.82E-10.8	276E-1 276E-1 1 276E-1 1 200-20 1 16E-09 4 16E-09 4 16E-09 4 16E-09 4 16E-09 4 16E-09 4 16E-09 1 200-20 1 15E-00 1 11E-00	4.17E-09 4.16E-09 4.16E-09 4.16E-09 4.16E-09 4.16E-09 4.16E-09 4.16E-09 4.16E-09 6.16E-00 1.5E-00 1.5E-00 1.5E-00 1.5E-00 4.16E-09 4.16E-09 4.16E-09 4.16E-09 4.16E-09 4.16E-09 6.25E-0.0 1.5E-00 1.5E	2.75E4.1 2.75E4.1 2.75E4.2 4.16E-09 4.16E-09 4.16E-09 4.16E-09 4.16E-09 4.16E-09 4.16E-09 4.16E-09 4.16E-09 4.16E-09 4.16E-09 4.16E-09 4.16E-09 4.16E-09 4.16E-09 4.16E-09 4.16E-09 4.16E-09 4.17E-09 4.16E-09 4.16E-09 5.08E-09 5.08E-09 5.08E-09 5.08E-09 5.08E-09 5.08E-09 5.08E-09 5.08E-09 5.08E-09 6.04E-09 1.17E-09 4.17E-09 4.16E-09 4.1	4.25E-10					4.24E-10	4.24E-10	4.24E-10	4.25E-10	4.24E-10	4.24E-10	4.24E-10	2.21E-07	1.55E-06	8.79E-06	5.01E-05
4.79E-09 4.77E-09 4.7	4.77E-09 4.7	4.79E-09 4.77E-09 4.7	4,796_09 4,776_09	2.76E-11				1	L_	3.90E+00	3.57E+00	2.97E+00	2.50E+00	2.14E+00	1.88E+00	1.67E+00	1.50E+00	1.36E+00	1.25E+00
4.79E-09 4.77E-09 6.06E-09 6.0E-09 6.	4.78E-09 4.78E-09 4.78E-09 4.77E-09 4.77E-09 4.77E-09 4.77E-09 4.77E-09 4.77E-09 1.70E-09 1.05E-09 9.70E-09 9.7	4.79E-09 4.77E-09 4.77E-09 4.77E-09 4.77E-09 4.77E-09 4.77E-09 4.77E-09 4.72E-09 5.72E-09 5.32E-09 5.32E-09 5.32E-09 6.32E-09 6.3	4778E-09 4778E-09 4778E-09 4778E-09 4778E-09 4778E-09 4778E-09 4778E-09 6788E-09	4.17E-09			_	E-09	4.16E-09	4.16E-09	4.16E-09	4.17E-09	4.16E-09	4.16E-09	4.16E-09	5.61E-08	1.55E-06	8.78E-06	5.00E-05
4.79E-09 4.78E-09 4.78E-09 4.78E-09 4.78E-09 5.08E-09 5.08E-09 5.08E-09 5.08E-09 5.08E-09 6.04E-09 177E-09 5.08E-09	4,77E-09 4,76E-09 1,76E-09 1,7	4.77E-09 4.77E-09 4.77E-09 4.77E-09 4.77E-09 4.77E-09 4.77E-09 5.77E-09 6.37E-09 6.35E-09 1.77E-09 6.32E-09 3.22E-04 4.77E-09 6.06E-09 6.0	4778E-09 478E-09 478E-09 478E-09 478E-09 478E-09 478E-09 508E-09 416E-09 416	4.79E-09		L.	1	<u> </u>	4.77E-09	4.77E-09	4.77E-09	4.79E-09	5.77E-08	1.64E-06	9.18E-06	5.35E-05	3.12E-04	1.83E-03	1.02E-02
508E-09 508E-09 <t< td=""><td>5.09E-09 5.08E-09 6.08E-09 5.08E-09 5.08E-09 5.08E-09 6.08E-09 6.08E-09</td><td>5.08E-06 5.08E-06 5.08E-09 5.0</td><td>5 09E-09 5 08E-09 6 08E-09 4 17E-09 4 17E-09</td><td>4.79E-09</td><td><u>_</u></td><td>\perp</td><td></td><td>_</td><td>4.78E-09</td><td>4.78E-09</td><td>4.78E-09</td><td>4.79E-09</td><td>5.78E-08</td><td>1.65E-06</td><td>9.19E-06</td><td>5.35E-05</td><td>3.12E-04</td><td>1.83E-03</td><td>1.02E-02</td></t<>	5.09E-09 5.08E-09 6.08E-09 5.08E-09 5.08E-09 5.08E-09 6.08E-09	5.08E-06 5.08E-06 5.08E-09 5.0	5 09E-09 5 08E-09 6 08E-09 4 17E-09	4.79E-09	<u>_</u>	\perp		_	4.78E-09	4.78E-09	4.78E-09	4.79E-09	5.78E-08	1.65E-06	9.19E-06	5.35E-05	3.12E-04	1.83E-03	1.02E-02
608E-09 508E-09 418E-09 418E-09 <t< td=""><td>6.09E-09 5.00E-09 0.0E-09 0.0E-09 0.0E-09 0.10E-09 5.0DE-09 5.0DE-09 5.0DE-09 0.0DE-09 0.0E-09 0.17E-09 0.17E-09 0.15E-09 1.0E-09 0.10E-09 /td><td>4.17E-09 4.16E-09 4.16E-09 4.17E-09 4.17E-09 4.16E-09 4.16E-09 4.17E-09 4.16E-09 4.16E-09 4.16E-09 6.17E-09 6.1</td><td>6 708E-09 5 08E-09 4 17E-09 4 17E-09</td><td>5.09E-09</td><td></td><td></td><td><u> </u></td><td>_</td><td>5.08E-09</td><td>5.08E-09</td><td>5.08E-09</td><td>5.09E-09</td><td>5.08E-09</td><td>6.04E-08</td><td>1.71E-06</td><td>9.74E-06</td><td>5.53E-05</td><td>3.22E-04</td><td>1.85E-03</td></t<>	6.09E-09 5.00E-09 0.0E-09 0.0E-09 0.0E-09 0.10E-09 5.0DE-09 5.0DE-09 5.0DE-09 0.0DE-09 0.0E-09 0.17E-09 0.17E-09 0.15E-09 1.0E-09 0.10E-09	4.17E-09 4.16E-09 4.16E-09 4.17E-09 4.17E-09 4.16E-09 4.16E-09 4.17E-09 4.16E-09 4.16E-09 4.16E-09 6.17E-09 6.1	6 708E-09 5 08E-09 4 17E-09	5.09E-09			<u> </u>	_	5.08E-09	5.08E-09	5.08E-09	5.09E-09	5.08E-09	6.04E-08	1.71E-06	9.74E-06	5.53E-05	3.22E-04	1.85E-03
417E-09 416E-09 416E	4.17E-09 4.16E-09 4.16E-09 4.16E-09 4.16E-09 4.16E-09 4.16E-09 4.16E-09 4.16E-09 4.16E-09 6.16E-09 1.56E-09 1.56E-09 8.78E-09 4.17E-09 4.16E-09 4.16E-09 4.16E-09 4.16E-09 6.16E-09 1.56E-09 1.56E-09 8.78E-09 4.17E-09 4.16E-09 4.16E-09 4.16E-09 4.16E-09 4.16E-09 4.16E-09 4.16E-09 4.16E-09 4.16E-09 6.16E-09 1.56E-09 1.56E-09 8.78E-09 4.17E-09 4.16E-09 4.1	4.17E-09 4.16E-09 4.16E-09 4.16E-09 4.17E-09 4.16E-09 4.16E-09 4.17E-09 4.16E-09 4.16E-09 5.0E-09 1.55E-09 1.55E-09 4.16E-09 4.16E-09 4.16E-09 4.16E-09 4.16E-09 4.16E-09 6.0E-09 1.55E-09 1.55E-09 4.17E-09 4.16E-09 4.16E-09 4.16E-09 4.16E-09 6.0E-09 1.55E-09 1.55E-09 4.17E-09 4.16E-09 4.16E-09 4.16E-09 4.16E-09 6.0E-09 1.55E-09 1.55E-09 4.17E-09 4.15E-09	4.17E-09 4.16E-09 4.1	5.09E-09				_	5.08E-09	5.08E-09	5.08E-09	5.09E-09	5.08E-09	6.04E-08	1.71E-06	9.73E-06	5.52E-05	3.21E-04	1.85E-03
4.17E-09 4.16E-09	4.17E-08 4.16E-08 4.16E-08 4.16E-08 4.17E-09 4.16E-09 4.16E-09 4.16E-09 4.16E-09 4.16E-09 6.16E-09 1.56E-08 1.56E-08 1.56E-08 8.79E-08 4.17E-09 4.16E-09 4.16E-09 4.16E-09 4.16E-09 4.16E-09 6.16E-09 1.56E-09 1.56E-09 8.79E-08 4.17E-09 4.16E-09 4.16E-09 4.16E-09 4.16E-09 6.16E-09 1.56E-09 1.5	4,17E-09 4,16E-09 4,16E-09 4,16E-09 4,16E-09 4,16E-09 4,16E-09 4,16E-09 4,16E-09 4,16E-09 6,16E-09 1,16E-09 1,1	4.17E-09 4.16E-09 4.16E-09 4.17E-09 4.16E-09 4.16E-09 4.16E-09 4.17E-09 4.16E-09 4.17E-09 4.16E-09 4.1	4.17E-09				£-09	4.16E-09	4.16E-09	4.16E-09	4.17E-09	4.16E-09	4.16E-09	4.16E-09	5.61E-08	1.55E-06	8.78E-06	5.00E-05
4.17E-09 4.16E-09	4.17E-09 4.16E-09	4,17E-09 4,16E-09 4,16E-09 4,16E-09 4,17E-09 4,16E-09 4,16E-09 4,16E-09 4,16E-09 6,16E-09 1,16E-09 1,1	4.17E-09 4.16E-09 4.16E-09 4.17E-09 4.16E-09	4.17E-09			<u>l </u>	E-09	4.16E-09	4.16E-09	4.16E-09	4.17E-09	4.16E-09	4.16E-09	4.16E-09	5.61E-08	1.55E-06		5.00E-05
4.17E-09 4.16E-09 4.16E-09 4.16E-09 4.17E-09 4.16E-09 4.16E-09 4.17E-09 4.16E-09 4.16E-09 4.17E-09 4.16E-09	4/17E-09 4/16E-09	4.17E-09 4.16E-09 4.16E-09 4.16E-09 4.16E-09 4.16E-09 4.16E-09 4.16E-09 4.16E-09 4.16E-09 6.16E-09 6.06E-09 6.0	4.17E-09 4.16E-09	4.17E-09	Ь.			E-09	4.16E-09	4.16E-09	4.16E-09	4.17E-09	4.16E-09	4.16E-09	4.16E-09	5.61E-08	1.55E-06		5.00E-05
4.17E-09 415E-00 415E-00 415E-00 415E-00 415E-00 415E-00 415E-00 415E-00 415E-00 415E-00 415E-00 615E-00	417E-09 415E-09 415E-09 417E-09 415E-09 415E-09 <t< td=""><td>4/17-60 4/16-60 <t< td=""><td>4.17E-09 4.15E-09 4.15E-09</td><td>4.17E-09</td><td>_</td><td>_</td><td>L _</td><td>7E-09</td><td>4.16E-09</td><td>4.16E-09</td><td>4.16E-09</td><td>4.17E-09</td><td>4.16E-09</td><td>4.16E-09</td><td>4.16E-09</td><td>5.61E-08</td><td>1.55E-06</td><td>8.79E-06</td><td>5.00E-05</td></t<></td></t<>	4/17-60 4/16-60 <t< td=""><td>4.17E-09 4.15E-09 4.15E-09</td><td>4.17E-09</td><td>_</td><td>_</td><td>L _</td><td>7E-09</td><td>4.16E-09</td><td>4.16E-09</td><td>4.16E-09</td><td>4.17E-09</td><td>4.16E-09</td><td>4.16E-09</td><td>4.16E-09</td><td>5.61E-08</td><td>1.55E-06</td><td>8.79E-06</td><td>5.00E-05</td></t<>	4.17E-09 4.15E-09	4.17E-09	_	_	L _	7E-09	4.16E-09	4.16E-09	4.16E-09	4.17E-09	4.16E-09	4.16E-09	4.16E-09	5.61E-08	1.55E-06	8.79E-06	5.00E-05
4.17E-09 4.16E-09	4 17E-09 4 16E-09 4 17E-09 4 16E-09 4 17E-09 4 16E-09 4 17E-09 4 17E-09 4 16E-09 6 16E-09 1 16E-09	4.16E-09 6.38E-12 6.38E-12 6.38E-12 6.38E-12 6.38E-12 6.38E-12 6.38E-12 6.38E-12 6.38E-12 6.38E-12 6.38E-12 6.38E-13 6.38E-12 6.38E-13 6.38E-12 6.38E-13	4.17E-09 4.16E-09 4.16E-00 8.36E-12	4.17E-09			L	E-09	4.15E-09	4.15E-09	4.15E-09	4.17E-09	4.15E-09	4.15E-09	4.15E-09	5.60E-08	1.55E-06	8.77E-06	5.00E-05
8.38E-12 8.36E-12 8.36E-12 8.38E-12 8.36E-12 8.3	8.38E-12 8.38E-12	8 338E-12 8 36E-12 8 36E-12 8 33E-12 8 33E-12 8 35E-12 8	8.38E-12 8.38E-12	4.17E-09			_	E-09	4.16E-09	4.16E-09	4.16E-09	4.17E-09	4.16E-09	4.16E-09	4.16E-09	5.61E-08	1.55E-06	8.78E-06	5.00E-05
8.38E-12 8.38E-12 8.38E-12 8.38E-12 8.38E-12 8.38E-12 8.38E-12 8.38E-12 8.38E-12 8.38E-12 8.38E-12 8.38E-12 8.3E-12 8.3E-12 8.3E-12 8.3E-12 8.3E-13 8.3E-13 8.3E-13 9.3E-13 9.3E-13 <td> 8.38E-12 8.36E-12 8.36E-13 8.36E-13 8.36E-13 8.36E-13 8.36E-14</td> <td>838E-12 836E-12 156E-10 14E-66 136E-04 536E-03 539E-02 206E-01 636E-01 946E-01 946E-01 127E-12</td> <td>8.38E-12 8.36E-12 8.36E-12 8.36E-12 8.36E-12 8.36E-12 8.36E-12 8.36E-10 8.36E-12 8.36E-10 9.36E-10 9.36E-10</td> <td>8.38E-12</td> <td></td> <td>_</td> <td></td> <td>1_</td> <td>8.36E-12</td> <td>8.36E-12</td> <td>8.36E-12</td> <td>8.38E-12</td> <td>8.36E-12</td> <td>8.36E-12</td> <td>8.36E-12</td> <td>6.95E-10</td> <td>2.64E-07</td> <td>1.65E-06</td> <td>9.19E-06</td>	8.38E-12 8.36E-12 8.36E-13 8.36E-13 8.36E-13 8.36E-13 8.36E-14	838E-12 836E-12 156E-10 14E-66 136E-04 536E-03 539E-02 206E-01 636E-01 946E-01 946E-01 127E-12	8.38E-12 8.36E-12 8.36E-12 8.36E-12 8.36E-12 8.36E-12 8.36E-12 8.36E-10 8.36E-12 8.36E-10 9.36E-10	8.38E-12		_		1_	8.36E-12	8.36E-12	8.36E-12	8.38E-12	8.36E-12	8.36E-12	8.36E-12	6.95E-10	2.64E-07	1.65E-06	9.19E-06
2.54E-09 2.53E-09	2.54E-09 2.53E-09 2.53E-09 2.53E-09 2.53E-09 2.53E-09 2.54E-09 2.53E-09	2.54E-09 2.53E-09 2.53E-09 2.53E-09 2.53E-09 2.53E-09 2.53E-09 2.53E-09 1.4E-01 9.08E-01 3.08E-01	2.54E-09 2.53E-09 2.53E-09 2.53E-09 1.4E-09 2.54E-09 2.50E-09 1.4E-09 1.4E-09 1.55E-10 1.4E-09 1.56E-00 1.56E-00 <td< td=""><td>8.38E-12</td><td></td><td></td><td></td><td></td><td>8.36E-12</td><td>8.36E-12</td><td>8.36E-12</td><td>8.38E-12</td><td>8.36E-12</td><td>8.36E-12</td><td>8.36E-12</td><td>6.95E-10</td><td>2.64E-07</td><td>1.65E-06</td><td>9.19E-06</td></td<>	8.38E-12					8.36E-12	8.36E-12	8.36E-12	8.38E-12	8.36E-12	8.36E-12	8.36E-12	6.95E-10	2.64E-07	1.65E-06	9.19E-06
1.27E-12 1.27E-12 1.27E-12 1.27E-12 1.27E-12 1.26E-10 1.56E-10 1.76E-10	1.27E-12 1.27E-12	127E-12 127E	1.27E-12 1.27E-12 1.27E-12 1.27E-12 1.27E-12 1.27E-12 1.27E-12 1.27E-12 1.27E-12 1.27E-12 1.27E-12 1.27E-12 1.27E-12 1.27E-12 1.27E-12 1.27E-12 1.27E-12 1.27E-10 1.56E-00 1.76E-00 1.77E-00	2.54E-09		_	_		2.49E-05	4.05E-04	5.36E-03	5.39E-02	2.80E-01	6.66E-01	9.14E-01	9.84E-01	9.73E-01	9.44E-01	9.15E-0
1.66E+00 1.61E+00 1.56E+00 1.56E+00 1.56E+00 1.55E+00 1.55E+00 1.55E+00 1.55E+00 1.55E+00 1.56E+00 1.76E+00 1.76E+00 1.77E+00	1.66E+00 1.61E+00 1.56E+00	1.66E+00 1.61E+00 1.56E+00	1.66E+00 1.50E+00 1.56E+00 1.56E+00 1.55E+00 1.56E+00 1.76E+00 1.76E+00 1.76E+00 1.76E+00 1.76E+00 1.76E+00 1.76E+00 1.76E+00 1.77E+00	1.27E-12				_	5.46E-10	1.90E-07	9.76E-07	4.78E-06	2.48E-05	1.38E-04	7.83E-04	4.55E-03	2.39E-02	1.00E-01	2.81E-0
6 1,02E+00 9,80E-01 9,51E-01 9,29E-01 9,00E-01 8,92E-01 9,00E-01 8,86E-01 8,86E-01 8,80E-01 8,70E-01 8	6 1.02E+00 9.80E-01 9.51E-01 9.20E-01 9.0E-01 8.0E-01 8.0E-01 8.0E-01 8.0E-01 8.0E-01 8.0E-01 8.7E-08 1.7E-08 1.7E-08 1.0E-01 8.7E-01 8.0E-01 8.0E-01 8.0E-01 8.0E-01 8.7E-08 1.0E-08	6 1,02E+00 9,80E-01 9,51E-01 9,29E-01 9,15E-01 9,00E-01 9,20E-01 8,80E-01 8,80E-01 8,70E-08 2,70E-08 2,70E-09 2	6 1,02E+00 9.80E-01 9.51E-01 9.15E-01 9.00E-01 9.00E-01 8.00E-01 8.00E-01 8.00E-01 8.00E-01 8.00E-01 8.00E-01 8.00E-01 9.00E-01 9.	1.66E+00				00+E	1.55E+00	1.55E+00	1.55E+00	1.55E+00	1.55E+00	1.56E+00	1.56E+00	1.56E+00	1.56E+00	1.56E+00	1.56E+00
2.07E-08 2.07E-09	2.07E-08 2.07E-09 2.07E-09 2.07E-08 2.07E-08 2.07E-08 2.07E-09	2.07E-08 2.07E-08 2.07E-08 2.07E-08 2.07E-08 2.07E-08 2.07E-08 2.07E-08 2.07E-08 2.07E-08 2.07E-08 2.07E-08 2.07E-08 2.07E-09	2.07E-08 2.07E-08	1.02E+00		↓	↓	<u> </u>	9.00E-01	8.92E-01	8.86E-01	8.84E-01	8.80E-01	8.78E-01	8.77E-01	8.79E-01	8.76E-01	8.76E-01	8.76E-0
2.13E-08 2.13E-08	2.13E-08 2.13E-08 2.13E-08 2.13E-08 2.13E-08 2.13E-08 2.13E-08 2.13E-08 2.13E-08 2.13E-08 2.13E-08 2.13E-09 2.13E-09 2.13E-09 2.13E-09 2.13E-09 2.13E-09 1.79E-08 1.77E-08	2.13E-08 2.13E-08	2.13E-08 1.79E-08 1.79E-08 1.79E-08 1.79E-08 1.77E-08	2.07E-08	1			<u> </u>	2.07E-08	2.07E-08	2.07E-08	2.07E-08	2.07E-08	2.07E-08	2.07E-08	2.07E-08	2.69E-07	8.86E-06	5.37E-05
1.79E-08 1.77E-08	1.79E-08 1.77E-08	1,79E-08 1,77E-08 1,87E-08 1,87E-08	1.79E-08 1.77E-08	2.13E-08					2.13E-08	2.13E-08	2.13E-08	2.13E-08	2.13E-08	2.13E-08	2.13E-08	2.13E-08	2.77E-07	9.12E-06	5.53E-05
7.93E+00 7.54E+00 6.36E+00 6.39E+00 6.26E+00 6.18E+00 6.02E+00 6.02E+00 5.97E+00 5.95E+00 5.91E+00 5.96E+00 5.96E+00 5.96E+00 5.96E+00 5.97E+00 7.77E-08 7.77E-09 7.77E-09 7.77E-09 7.77E-09 7.77E-09 7.77E-09	7.93E+00 7.54E+00 6.36E+00 7.77E-08 7.77E-09 7.77E-09 7.77E-09	7.93E+00 7.54E+00 7.22E+00 6.34E+00	7.93E+00 7.54E+00 7.22E+00 6.54E+00 6.54E+00 6.26E+00 6.18E+00 6.08E+00 6.02E+00 6.26E+00 6.18E+00 6.08E+00 6.02E+00 6.26E+00 6.18E+00 6.02E+00	1.79E-08				E-08	1.79E-08	1.79E-08	1.79E-08	1.79E-08	1.79E-08	1.79E-08	1.79E-08	1.79E-08	1.79E-08	2.59E-07	8.22E-06
1.77E-08 1.77E-08	1.77E-08 1.77E-08	1,77E-08 1,77E-08	1.77E-08 1.77E-08	7.93E+00				E+00	6.54E+00	6.39E+00	1	6.18E+00	6.08E+00	6.02E+00	5.97E+00	5.95E+00	5.91E+00		5.88E+0
1.77E-08 1.77E-09	1.77E-08 1.88E-08	1.77E-08 1.77E-09	1.77E-08 1.77E-09 1.77E-08 1.77E-09	1.77E-08				7E-08	1.77E-08	1.77E-08	1.77E-08	1.77E-08	1.77E-08	1.77E-08	1.77E-08	1.77E-08	1.77E-08		8.14E-0
1.67E-08 1.66E-08	1.67E-08 1.66E-08	1.67E-08 1.66E-08	1.67E-08 1.66E-08	1.77E-08		1.77E-08		1.77E-08	1.77E-08	1.77E-08	1.77E-08	1.77E-08	1.77E-08	1.77E-08	1.77E-08	1.77E-08	1.77E-08	1.77E-08	2.44E-0
1.89E-08 1.88E-08 1.91E-08	1.89E-08 1.88E-08 1.91E-08	1.89E-08 1.88E-08 1.91E-08	1.89E-08 1.88E-08 1.73E-08 1.73E-08 1.73E-08 1.73E-08 1.73E-08 1.72E-08 1.72E-08	1.67E-08		1.66E-08	_	1.67E-08	1.66E-08	1.66E-08	1.66E-08	1.67E-08	1.66E-08	1.66E-08	1.66E-08	1.67E-08	1.66E-08	_	2.29E-0
1.91E-08 1.91E-09 1.91E-08 1.91E-08 1.91E-08 1.91E-09 1.91E-09 1.91E-08 1.91E-08 1.91E-09	1.91E-08 1.91E-09	1.91E-08 1.91E-09	1.91E-08 1.91E-08	1.89E-08				1.89E-08	1.88E-08	1.88E-08	1.88E-08	1.89E-08	1.88E-08	1.88E-08	1.88E-08	1.89E-08	1.88E-08		1.88E-0
4.53E-09 4.52E-09 4.52E-09 4.52E-09 6.22E-06 8.47E-04 5.53E-02 8.06E-01 2.10E+00 2.22E+00 2.10E+00 1.73E-08 1.73E-08 1.73E-08 1.73E-08 1.73E-08 1.73E-08 1.73E-08 1.73E-08 1.73E-08 1.73E-09 1.75E-07 1.75E-09	4.53E-09 4.52E-09 4.52E-09 4.52E-09 6.22E-06 8.47E-04 5.53E-02 8.06E-01 2.10E+00 2.42E+00 2.10E+00 1.77E+00 1.77E+00 1.74E-08 1.77E+00 1.75E+00	4.53E-09 4.52E-09 4.52E-09 4.52E-09 6.22E-06 8.47E-04 5.53E-02 8.06E-01 2.10E+00 2.22E+00 2.10E+00 1.77E+00 1.77E+00 1.77E+00 1.74E-08 1.77E-09 1.73E-08 1.73E-08 1.73E-08 1.73E-08 1.73E-09 1.73E-09 1.75E-00 1.75E-00 1.75E-00 1.75E-09	4.53E-09 4.52E-09 4.52E-09 6.22E-06 8.47E-04 5.53E-02 8.06E-01 2.10E+00 2.42E+00 2.29E+00 2.10E+00 2.20E+00 2.10E+00 2.20E+00 2.10E+00	1.91E-08			_	1.91E-08	1.91E-08	1.91E-08	1.91E-08	1.91E-08	1.91E-08	1.91E-08	1.91E-08	1.91E-08	1.91E-08	1.91E-08	1.91E-0
1.74E-08 1.73E-08 1.73E-09 1.75E-00 1.75E-09	1.74E-08 1.73E-08 1.73E-09 1.75E-09	1.74E-08 1.73E-08 1.73E-09	1.74E-08 1.73E-08 1.73E-09	4.53E-09				6.22E-06	8.47E-04	5.53E-02	8.06E-01	2.10E+00	2.42E+00	2.29E+00	2.10E+00	1.92E+00	1.77E+00	1.64E+00	1.53E+0
1.41E-01 1.16E+00 2.22E+00 2.38E+00 2.24E+00 2.05E+00 1.89E+00 1.75E+00 1.64E+00 1.53E+00 1.37E+00 1.37E+00 1.20E+00 1.20E+00 1.20E+00 1.20E+00 1.75E-09 1.75E-09 1.75E-09 1.75E-09 1.75E-09 1.75E-09 1.75E-09 1.75E-09 1.75E-09 1.75E-09 1.75E-09 1.75E-09 1.75E-09 1.75E-09 1.75E-09 1.75E-09 1.75E-09 1.75E-09 1.75E-09 1.72E-09 1.7	1.41E-01 1.16E+00 2.22E+00 2.24E+00 2.05E+00 1.75E+00 1.75E+00 1.64E+00 1.64E+00 1.64E+00 1.37E+00 1.37E+00 1.20E+00 1.20E+00 1.20E+00 1.75E-09	1.41E-01 1.16E+00 2.22E+00 2.24E+00 2.05E+00 1.75E+00 1.75E+00 1.55E+00 1.75E+00 1.75E+00 1.75E-09	1.4Te-01 1.16E+00 2.2ZE+00 2.38E+00 2.05E+00 1.89E+00 1.75E+00 1.64E+00 1.53E+00 1.4E+00 1.37E+00 1.37E+00 1.75E-09 1.72E-09 1.7	1.74E-08			}	1.74E-08	1.73E-08	1.73E-08	1.73E-08	1.74E-08	1.73E-08	1.73E-08	1.73E-08	1.74E-08	1.73E-08		7.98E-06
1.75E-09 1.75E-09 1.75E-09 1.75E-09 1.75E-09 1.75E-09 1.75E-09 1.75E-09 1.75E-09 1.75E-09 1.75E-09 1.75E-09 1.75E-09 1.75E-09 1.75E-09 1.75E-09 1.75E-09 1.75E-09 1.72E-09 1.7	1.75E-09 1.72E-09 1.7	1.73E-09 1.75E-09 1.7	1.73E-09 1.75E-09 1.72E-09 1.7	1.41E-01	1		_	E+00	2.05E+00	1.89E+00	1.75E+00	1.64E+00	1.53E+00	1.44E+00	1.37E+00	1.30E+00	1.25E+00		1.16E+00
1.73E-09 1.72E-09 1.72E-09 1.72E-09 1.72E-09 1.72E-09 1.72E-09 1.73E-09 1.72E-09 1.7	1.73E-09 1.72E-09 1.72E-09 1.72E-09 1.72E-09 1.72E-09 1.72E-09 1.72E-09 1.73E-09 1.72E-09 1.7	1.73E-09 1.72E-09 1.72E-09 1.72E-09 1.72E-09 1.72E-09 1.72E-09 1.72E-09 1.73E-09 1.72E-09 1.7	1.73E-09 1.72E-09 1.72E-09 1.72E-09 1.72E-09 1.72E-09 1.72E-09 1.72E-09 1.73E-09 1.72E-09 1.7	1.75E-09			1	1.75E-09	1.75E-09	1.75E-09	1.75E-09	1.75E-09	1.75E-09	1.75E-09	1.75E-09	1.75E-09	1.75E-09	1.75E-09	1.75E-09
173E-09 173E-09 173E-09 173E-09 173E-09 172E-09 172E-09 172E-09 173E-09 173E-09 173E-09 173E-09 173E-09 173E-09 172E-09 172E-09 173E-09	1.73E-09 1.72E-09 1.72E-09 1.72E-09 1.72E-09 1.72E-09 1.72E-09 1.72E-09 1.73E-09 1.73E-09 1.72E-09	1.73E-09 1.72E-09 1.72E-09 1.72E-09 1.72E-09 1.72E-09 1.72E-09 1.73E-09 1.73E-09 1.72E-09 1.72E-09 1.72E-09 1.72E-09 1.72E-09	1.73E-09 1.72E-09 1.72E-09 1.72E-09 1.73E-09 1.72E-09 1.72E-09 1.72E-09 1.73E-09 1.72E-09 1.72E-09 1.72E-09 1.72E-09	1.73E-09				1.73E-09	1.72E-09	1.72E-09	1.72E-09	1.73E-09	1.72E-09	1.72E-09	1.72E-09	1.73E-09	1.72E-09	ļ	1.72E-09
				1.73E-09	1	1.72E-09		1.73E-09	1.72E-09	1.72E-09	1.72E-09	1.73E-09	1.72E-09	1.72E-09	1.72E-09	1.73E-09	1.72E-09		1.72E-09

Site				-								_				
770	1976	1977	1978	1979	1980	1981	1982	1983	1984	1985	1986	1987	1988	1989	1990	1991
Z4 I-U-Z04	2.00E-09	2.00E-09	2.00E-09	2.00E-09	2.00E-09	2.00E-09	2.00E-09	2.00E-09	2.00E-09	2.00E-09	2.00E-09	2.00E-09	2.00E-09	2.00E-09	2.00E-09	2.00E-09
300-224	1.21E+03	1.20E+03	1.20E+03	1.20E+03	1.21E+03	1.20E+03	1.20E+03	1.20E+03	1.21E+03	1.20E+03	1.20E+03	13	1.21E+03		-	6.83E+01
316-1	4.29E+05	1.08E+05	5.72E+04	3.64E+04	2.21E+04	1.92E+04	1.31E+04	9.52E+03	9.55E+03	7.87E+03	$\overline{}$		4.23E+03	$\overline{}$	\perp	1.55E+03
316-2	3.11E+05	6.97E+04	3.83E+04	2.66E+04	1.55E+04	1.54E+04	9.92E+03	9.05E+03	9.08E+03	6.74E+03	5.59E+03	5.59E+03	5.61E+03	5.59E+03	4.06E+03	3.84E+03
316-3	2.95E+02	2.73E+02	2.00E+02	2.00E+02	2.01E+02	2.00E+02				1.59E+02		1	-	-		1.59E+02
316-5	3.36E+06	3.46E+06	3.46E+06	3.45E+06	3.46E+06	3.46E+06	3.46E+06	3.45E+06	3.46E+06	3.46E+06						2.70E+04
600-148	0.00E+00	0.00E+00	0.00E+00	0.00E+00 0.00E+00 0.00	E+00		-	0.00E+00		0.00E+00			-	\rightarrow		0.00E+00
600-211	4.24E-09	4.23E-09	4.23E-09	4.23E-09	4.24E-09	4.23E-09	4.23E-09	4.23E-09	4.24E-09	4.23E-09			4.24E-09		4.23E-09	4.23E-09
618-11	1.39E+03		1.39E+03	1.39E+03	1.40E+03	1.39E+03	1.39E+03	1.39E+03		1.39E+03	-		1.40E+03			1.39E+03
GTF	0.00E+00	0.00E+00 0.00E+00	0.00E+00 0.00E+00	0.00E+00	0.00E+00	0.00E+00 (0.00E+00	0.00E+00	0.00E+00	0.00E+00		0.00E+00	0.00E+00			0.00E+00
GTFL	0.00E+00		0.00E+00	0.00E+00		0.00E+00 (0.00E+00	0.00E+00	0.00E+00	0.00E+00		0.00E+00	0.00E+00	-	_	0.00E+00
ILAW-liquid	0.00E+00	0.00E+00	0.00E+00	0.00E+00 0.00E+00 0.00	1	0.00E+00	0.00E+00	0.00E+00	0.00E+00	0.00E+00	0.00E+00	0.00E+00		_		0.00E+00
RMWSF	0.00E+00	0.00E+00	0.00E+00	0.00E+00	E+00	0.00E+00 (0.00E+00	0.00E+00	0.00E+00	_	0.00E+00	0.00E+00	0.00E+00	0.00E+00	0.00E+00	0.00E+00
UPR-100-N-1	6.64E-02	1.32E+00		9.87E+00			2.20E+01	2.20E+01	2.64E+01	2.76E+01	2.76E+01	2.76E+01	2.77E+01	2.84E+01	2.87E+01	2.87E+01
UPR-100-N-25	5.92E-01	1.34E-01		4.63E-02	7E-02	1-	1	1_	2.05E-02	1.70E-02	1.70E-02	1.70E-02	1.70E-02	1.64E-02	1.58E-02	1.58E-02
UPR-100-N-30	5.58E-02	6.03E-01	1.26E+00	_		-	╄-	-	-	3.61E+00	3.61E+00	3.61E+00	3.62E+00	3.61E+00	3.62E+00	3.62E+00
UPR-100-N-5	1.44E-01	1.17E-01	9.60E-02	8.80E-02	7.33E-02	7.31E-02	7.29E-02	6.43E-02	6.45E-02	6.43E-02	6.43E-02	6.42E-02	6.20E-02	6.18E-02	6.18E-02	6.18E-02
UPR-200-E-1	3.14E-02	2.28E-02	2.17E-02	2.17E-02	2.18E-02	2.17E-02	2.17E-02	2.17E-02	2.18E-02	2.17E-02	2.17E-02	2.17E-02	2.18E-02	2.17E-02	2.17E-02	2.10E-02
UPR-200-E-105	8.74E-01	8.72E-01	8.72E-01	8.72E-01	8.74E-01	8.72E-01	6.36E-01	6.10E-01	6.11E-01	6.10E-01	6.10E-01	6.10E-01	6.11E-01	6.10E-01	6.10E-01	6.10E-01
UPR-200-E-107	4.33E-05	4.32E-05	4.32E-05	4.32E-05	4.33E-05	4.32E-05	4.32E-05	4.32E-05	4.33E-05	4.32E-05	4.32E-05	4.32E-05	4.33E-05	4.32E-05	4.32E-05	4.32E-05
UPR-200-E-108	2.32E-07	3.79E-07	3.79E-07	3.79E-07	3.80E-07	3.79E-07	3.79E-07	3.79E-07	3.80E-07	3.79E-07	3.79E-07	2.02E-05	2.61E-05	2.60E-05	2.60E-05	2.60E-05
UPR-200-E-109	1.12E-07	1.12E-07	1.12E-07	1.12E-07	1.12E-07	1.12E-07	1.12E-07	1.12E-07	1.12E-07	1.12E-07	1.12E-07	1.12E-07	1.12E-07	1.12E-07	1.12E-07	1.12E-07
UPR-200-E-110	5.82E-02	5.80E-02	5.80E-02	5.80E-02	5.82E-02	5.80E-02	4.20E-02	3.69E-02			3.69E-02	_	3.70E-02		_	3.69E-02
UPR-200-E-114	0.00E+00	0.00E+00	0.00E+00	0.00E+00	0.00E+00	0.00E+00	0.00E+00	0.00E+00	0.00E+00	0.00E+00	0.00E+00					0.00E+00
UPR-200-E-115	0.00E+00	0.00E+00 0.00E+00 0.00E+00	0.00E+00	0.00E+00	1				: 1	0.00E+00					0.00E+00	0.00E+00
UPR-200-E-116	1.39E-08	1.38E-08	1.38E-08	1.38E-08						1.38E-08	1.38E-08	- 1	1.39E-08	- 1	3.63E-07	1.23E-06
UPR-200-E-117	0.00E+00	0.00E+00 0.00E+00	0.00E+00	0.00E+00	0.00E+00 0.00E+00	0.00E+00					0.00E+00		0.00E+00	0.00E+00	0.00E+00	0.00E+00
UPR-200-E-119	0.00E+00	0.00E+00 0.00E+00	0.00E+00		0.00E+00 0.00E+00	0.00E+00	0.00E+00	_	-		0.00E+00		0.00E+00	0.00E+00	0.00E+00	0.00E+00
UPR-200-E-133	1.17E+00	5.96E-01	3.84E-01	2.66E-01	2.29E-01	1.71E-01	1.35E-01	1.35E-01	1.14E-01	8.06E-02			8.08E-02		4.86E-02	4.86E-02
UPR-200-E-141	0.00E+00	0.00E+00 0.00E+00	0.00E+00	0.00E+00	0.00E+00 0.00E+00		0.00E+00	0.00E+00	0.00E+00	0.00E+00	0.00E+00		0.00E+00		0.00E+00	0.00E+00
UPR-200-E-145	0.00E+00	0.00E+00 0.00E+00 0.00E+00	0.00E+00	0.00E+00	0.00E+00 0.00E+00	0.00E+00	0.00E+00	0.00E+00	0.00E+00	0.00E+00	0.00E+00	i	0.00E+00		0.00E+00	0.00E+00
UPR-200-E-21	7.09E-03	7.08E-03	7.08E-03	7.08E-03	1.00E-02	4.56E-02	4.56E-02	4.56E-02	4.58E-02	4.56E-02	4.56E-02	4.56E-02	4.58E-02		4.99E-02	5.16E-02
UPR-200-E-26	0.00E+00	0.00E+00	0.00E+00	0.00E+00	0.00E+00	0.00E+00	0.00E+00	0.00E+00	0.00E+00	0.00E+00	_	0.00E+00	0.00E+00	0.00E+00	0.00E+00	0.00E+00
UPR-200-E-3	2.19E-05	2.18E-05	2.18E-05	2.18E-05	2.19E-05	2.18E-05	2.18E-05	2.18E-05	2.19E-05	5.51E-04	1.16E-03	1.16E-03	1.16E-03	1.16E-03	1.16E-03	1.16E-03
UPR-200-E-38	1.59E-01		9.73E-02	9.11E-02	9.14E-02	9.11E-02	8.44E-02	5.34E-02	5.36E-02	5.34E-02	5.34E-02	5.34E-02	5.36E-02	5.18E-02	3.32E-02	3.32E-02
UPR-200-E-42	0.00E+00	1	0.00E+00	0.00E+00	0.00E+00	0.00E+00	0.00E+00	0.00E+00	0.00E+00	0.00E+00	0.00E+00	0.00E+00	0.00E+00	0.00E+00	0.00E+00	0.00E+00
UPR-200-E-6	6.25E-10		6.23E-10	6.23E-10	3.65E-05	7.72E-03	2.98E-02	6.25E-02	7.15E-02	7.91E-02	7.91E-02	8.11E-02	8.15E-02	8.13E-02	8.13E-02	8.14E-02
UPR-200-E-7	1.22E-01	7.94E-02	7.94E-02	7.94E-02	7.97E-02	7.94E-02	7.94E-02	7.94E-02	7.97E-02	7.94E-02	7.94E-02	7.52E-02	5.85E-02	5.83E-02	5.83E-02	5.83E-02
UPR-200-E-73	9.41E-08		9.39E-08	9.39E-08	9.41E-08	3.45E-06	6.53E-06	6.53E-06	6.55E-06	6.53E-06	6.53E-06	6.53E-06	6.55E-06	6.53E-06	6.53E-06	6.53E-06
UPR-200-E-74	2.67E-08		l		1.65E-06	1.64E-06	1.64E-06	1.64E-06	1.65E-06	1.64E-06		1.64E-06	4.95E-05	6.32E-05	6.32E-05	6.32E-05
UPR-200-E-75	1.05E-04	1.05E-04	1.05E-04	1.05E-04	1.05E-04	1.05E-04	1.05E-04	4.17E-03	7.85E-03	7.83E-03	7.83E-03	7.83E-03	7.85E-03	7.83E-03	7.83E-03	7.83E-03

1991	1.73E-04	1.67E-04	1.03E+00	8.34E-01	1.80E+00	2.08E-01	2.12E-02	6.88E-09	1.78E-03	3.78E-02	1.26E-02	2.57E-03	1.97E+00	3.61E-02	3.89E-05	2.54E+03	3.10E-07	3.74E-03	3.72E-10	2.38E-01	6.03E-07	8.63E-01	2.13E-03	7.20E-03	4.76E-02	2.16E-04	7.90E-01	5.06E-03	8.63E-01	1.37E-05	2.09E-03	1.11E-02	3.73E-02	2.81E+00	1.84E+01	4.46E-01	2.64E+01	5.56E-02	2.30E-03	5.30E-02	6.04E-01
1990	1.73E-04 1	1.67E-04	1.03E+00 1	8.34E-01 8	1.80E+00 1	3.17E-01 2	2.12E-02 2	6.88E-09	1.78E-03 1	3.78E-02 3	1.26E-02 1	_			_		3.10E-07 3	3.74E-03 3	3.72E-10 3	2.38E-01 2	6.03E-07 6			3.91E-03 7		2.16E-04 2	7.90E-01 7	_			2.09E-03 2	1.11E-02	-1	2.81E+00 2	1.84E+01 1	-	2.64E+01 2			_	6.04E-01 6
1989	1.73E-04	8.36E-05	1.03E+00 1	8.34E-01	1.80E+00 1	3.17E-01	2.12E-02	6.88E-09	1.78E-03	3.78E-02	6.33E-03			\Box	\Box	_	3.10E-07 3	3.74E-03	3.72E-10	2.38E-01 2	6.03E-07 €	8.63E-01 8				2.16E-04 2	7.90E-01 7				2.09E-03 2	1.11E-02		2.81E+00 2	1.84E+01 1	-	2.64E+01 2			_	3.14E-01 (
1988	1.74E-04	1.10E-05	1.04E+00 1	8.37E-01	1.80E+00 1	4.25E-01	2.13E-02	6.90E-09	1.79E-03	3.79E-02	8.39E-04				_	_	3.11E-07	3.75E-03	3.73E-10	2.39E-01	6.05E-07		2.13E-03			2.17E-04	7.93E-01		_		2.10E-03	1.11E-02		2.82E+00 2	1.84E+01 1		2.13E+01 2				6.01E-02
1987	1.73E-04	1.09E-05	8.09E-01	8.34E-01	2.33E+00	5.00E-01	2.38E-02	6.88E-09	1.78E-03	3.78E-02	8.37E-04	2.57E-03	1.24E-01	8.32E-03	_	-	3.10E-07	3.74E-03	3.72E-10	2.38E-01	6.03E-07	8.63E-01	1.67E-03	1.04E-03	5.85E-02	1.69E-04	6.18E-01	5.06E-03	8.63E-01	1.37E-05	1.64E-03	1.11E-02		2.21E+00	1.44E+01	_	3.64E+00	5.56E-02	2.20E-04	6.18E-02	5.99E-02
1986	1.73E-04	1.09E-05	4.49E-02	8.34E-01	2.56E+00	7.10E-01	2.88E-02	6.88E-09	1.78E-03	3.78E-02	8.37E-04	1.26E-03	1.24E-01	8.32E-03	1.34E-07	2.54E+03	3.10E-07	3.74E-03	3.72E-10	3.68E-01	2.69E-07	4.16E-01	1.02E-04	1.04E-03	5.85E-02	8.05E-06	2.88E-02	2.51E-03	4.16E-01	1.37E-05	7.71E-05	1.11E-02	1.36E-03	1.34E-01	6.70E-01	2.80E-02	3.64E+00	5.56E-02	2.20E-04	6.18E-02	5.99E-02
1985	1.73E-04	1.09E-05	4.49E-02	8.34E-01	2.56E+00	1.09E+00	2.88E-02	6.88E-09	1.78E-03	3.78E-02	8.37E-04	1.07E-04	1.24E-01	8.32E-03	1.34E-07	2.67E+03	3.10E-07	1.81E-03	3.72E-10	3.70E-01	2.13E-09	2.59E-02	1.02E-04	1.04E-03	5.85E-02	8.05E-06	2.88E-02	2.84E-04	2.58E-02	1.37E-05	7.71E-05	1.11E-02	1.36E-03	1.34E-01	6.70E-01	2.80E-02	3.64E+00	5.56E-02	2.20E-04	6.18E-02	5.99E-02
1984	1.74E-04	1.10E-05	4.50E-02	8.37E-01	2.56E+00	2.03E+00	2.89E-02	6.90E-09	1.79E-03	3.79E-02	8.39E-04	1.07E-04	1.25E-01	8.34E-03	1.34E-07	3.65E+03	3.11E-07	1.37E-04	3.73E-10	3.71E-01	2.13E-09	2.59E-02	1.02E-04	1.04E-03	5.86E-02	8.07E-06	2.89E-02	2.84E-04	2.59E-02	1.37E-05	7.73E-05	1.11E-02	1.36E-03	1.35E-01	6.71E-01	2.80E-02	3.65E+00	5.58E-02	2.21E-04	6.19E-02	6.01E-02
1983	1.73E-04	1.09E-05	4.49E-02	8.34E-01	2.58E+00	7.92E-05	2.88E-02	6.88E-09	1.78E-03	1.79E-02	8.37E-04	1.07E-04	1.24E-01	8.32E-03	1.34E-07	3.64E+03	3.10E-07	1.37E-04	3.72E-10	3.70E-01	2.13E-09	2.59E-02	1.02E-04	1.04E-03	5.85E-02	8.05E-06	2.88E-02	2.84E-04	2.58E-02	1.37E-05	7.71E-05	1.11E-02	1.36E-03	1.34E-01	6.70E-01	2.80E-02	3.64E+00	6.84E-02	2.20E-04	6.18E-02	5.99E-02
1982	1.73E-04	1.09E-05	4.49E-02	8.34E-01	3.62E+00	5.16E-07	2.88E-02	6.88E-09	1.78E-03	5.00E-04	8.37E-04	1.07E-04	1.24E-01	8.32E-03	1.34E-07	3.64E+03	3.10E-07	1.37E-04	3.72E-10	4.04E-01	2.13E-09	2.59E-02	1.02E-04	1.04E-03	5.85E-02	8.05E-06	2.88E-02	2.84E-04	2.58E-02	1.37E-05	7.71E-05	1.11E-02	1.36E-03	1.34E-01	6.70E-01	2.80E-02	3.64E+00	7.83E-02	2.20E-04	6.18E-02	5.99E-02
1981	1.73E-04	1.09E-05	4.49E-02	8.34E-01	3.62E+00	5.16E-07	2.88E-02	6.88E-09	1.78E-03	5.00E-04	8.37E-04	1.07E-04	1.24E-01	8.32E-03	1.34E-07	3.64E+03	3.10E-07	1.37E-04	3.72E-10	5.78E-01	2.13E-09	2.59E-02	1.02E-04	1.04E-03	5.85E-02	8.05E-06	2.88E-02	2.84E-04	2.58E-02	1.37E-05	7.71E-05	5.44E-03	1.36E-03	1.34E-01	6.70E-01	2.80E-02	3.64E+00	7.83E-02	2.20E-04	6.18E-02	5.99E-02
1980	1.35E-04	1.10E-05	4.50E-02	6.48E-01	3.63E+00	5.17E-07	2.89E-02	6.90E-09	1.79E-03	5.02E-04	8.39E-04	1.07E-04	1.25E-01	8.34E-03	1.34E-07	3.65E+03	3.11E-07	1.37E-04	3.73E-10	5.79E-01	2.13E-09	2.59E-02	1.02E-04	1.04E-03	5.86E-02	8.07E-06	2.89E-02	2.84E-04	2.59E-02	1.37E-05	7.73E-05	5.26E-04	1.36E-03	1.35E-01	6.71E-01	2.80E-02	3.65E+00	7.85E-02	2.21E-04	6.19E-02	6.01E-02
1979	3.48E-07	1.09E-05	4.49E-02	1.72E-03	4.84E+00	5.16E-07	2.88E-02	6.88E-09	1.78E-03	5.00E-04	8.37E-04	1.07E-04	1.24E-01	1.22E-03	1.34E-07	3.64E+03	3.10E-07	1.37E-04	3.72E-10	5.78E-01	2.13E-09	2.59E-02	1.02E-04	9.81E-04	5.85E-02	8.05E-06	2.88E-02	2.84E-04	2.58E-02	1	7.71E-05	5.24E-04	1.36E-03	1.34E-01	6.70E-01	2.80E-02	3.64E+00	7.83E-02	2.20E-04		5.99E-02
1978	3.48E-07	4.70E-06	4.49E-02	1.72E-03	4.97E+00	5.16E-07	2.88E-02	6.88E-09	1.78E-03	5.00E-04	3.60E-04	1.07E-04	1.24E-01	1.30E-05	1.34E-07	3.64E+03	3.10E-07	1.37E-04	3.72E-10	8.59E-01	2.13E-09	2.59E-02	1.02E-04	2.03E-06	5.85E-02	8.05E-06	2.88E-02	2.84E-04			7.71E-05	5.24E-04	1.36E-03	1.34E-01	6.70E-01	2.80E-02	3.64E+00	7.83E-02			5.65E-02
1977	3.48E-07	1.65E-07	4.49E-02	1.72E-03	6.28E+00	5.16E-07	2.88E-02	6.88E-09	1.78E-03	5.00E-04	1.26E-05				\rightarrow	``	3.10E-07	1.37E-04	3.72E-10	8.74E-01	2.13E-09		1.02E-04	2.03E-06	7.49E-02	8.05E-06	2.88E-02	2.84E-04			7.71E-05	5.24E-04	1.36E-03	1.34E-01	6.70E-01	2.80E-02	3.64E+00	7.83E-02	3.26E-07		3.69E-04
1976	3.49E-07	1.65E-07	4.50E-02	1.72E-03	7.32E+00	5.17E-07	3.43E-02	6.90E-09	1.79E-03	5.02E-04	1.27E-05	1.07E-04	1.90E-02	1.31E-05	1.34E-07	4.11E+03	3.11E-07	1.37E-04	3.73E-10	1.07E+00	2.13E-09	2.59E-02	1.02E-04	2.03E-06	8.47E-02	8.07E-06	2.89E-02	2.84E-04	2.59E-02	1.37E-05	7.73E-05	5.26E-04	1.36E-03	1.35E-01	6.71E-01	4.26E-03	5.51E-01	7.85E-02	3.27E-07	6.27E-02	3.70E-04
	UPR-200-E-77	UPR-200-E-78	UPR-200-E-79	UPR-200-E-80	UPR-200-E-81	UPR-200-E-82	UPR-200-E-84	UPR-200-E-85	UPR-200-E-86	UPR-200-E-87	UPR-200-E-9	UPR-200-W-10	UPR-200-W-100	UPR-200-W-101	UPR-200-W-102	UPR-200-W-107	UPR-200-W-115	UPR-200-W-12	UPR-200-W-127	UPR-200-W-128	UPR-200-W-129	UPR-200-W-13	UPR-200-W-131	UPR-200-W-132	UPR-200-W-135	UPR-200-W-138	UPR-200-W-139	UPR-200-W-14	UPR-200-W-15	UPR-200-W-163	UPR-200-W-19	UPR-200-W-2	UPR-200-W-20	UPR-200-W-21	UPR-200-W-24	UPR-200-W-28	UPR-200-W-29	UPR-200-W-32	UPR-200-W-33	UPR-200-W-35	UPR-200-W-38
Site	UPR-2	UPR-2	UPR-2	UPR-2	UPR-2	UPR-2	UPR-2	UPR-2	UPR-2	UPR-2	UPR-2	UPR-2	UPR-2	UPR-2	UPR-2	UPR-2	UPR-2	UPR-2	UPR-2	UPR-2	UPR-2	UPR-2	UPR-2	UPR-2	UPR-2	UPR-2	UPR-2	UPR-2	UPR-2	UPR-2	UPR-2	UPR-2	UPR-2	UPR-2	UPR-2	UPR-2	UPR-2	UPR-2	UPR-2	UPR-2	UPR-

Site	1976	1977	1978	1979	1980	1981	1982	1983	1984	1985	1986	1087	1088	1080	1000	1001
UPR-200-W-39	9.14E-04	5.99E-03	5.99E-03	9.14E-04 5.99E-03 5.99E-03 6.01	6.01E-03	5.99E-03	5.99E-03	5.96	6.01E-03	5.99E-03	5.99E-03	5.99E-03	7.42E-02	9.38E-02	9.38	9.38E-02
UPR-200-W-49	1.00E-05	9.98E-06	9.98E-06	1.00E-05 9.98E-06 9.98E-06 9.98E-06 1.05	1.05E-03	7.01E-03	7.01E-03	FE-03 7.01E-03 7.01E-03 7.01E-03 7.03E-03 7.01E-03 7.01E-03 7.01E-03 7.01E-03 7.01E-03 7.01E-03 7.01E-03	7.03E-03	7.01E-03	7.01E-03	7.01E-03	7.03E-03	7.01E-03	7.01E-03	
UPR-200-W-5	4.16E-02	4.68E-02	4.68E-02	4.16E-02 4.68E-02 4.68E-02 4.68E-02 4.70	4.70E-02	E-02 4.68E-02	4.68E-02	4.68E-02 4.68E-02 4.70E-02 4.68E-02 4.68E-02 4.68E-02 4.70E-02 4.56E-02 4.47E-02	4.70E-02	4.68E-02	4.68E-02	4.68E-02	4.70E-02	4.56E-02	4.47E-02	4.47E-02
JPR-200-W-51		2.39E-06	2.39E-06	2.40E-06 2.39E-06 2.39E-06 2.39E-06 2.66	2.66E-04	1.78E-03	1.78E-03	E-04 1.78E-03 1.78E-0	1.78E-03	1.78E-03	1.78E-03	1.78E-03	1.78E-03	1.78E-03	1.78E-03	1.78E-03
JPR-200-W-59	1.24E-05	1.23E-05	1.23E-05	1.24E-05 1.23E-05 1.23E-05 1.23E-05 1.72	1.72E-03	E-03 2.97E-03	2.97E-03	2.97E-03 2.97E-03 2.97E-03 2.97E-03 2.97E-03 2.69E-01 1.84E+00 1.84E+00 1.84E+00	2.97E-03	2.97E-03	2.97E-03	2.69E-01	1.84E+00	1.84E+00	1.84E+00	1.84E+00
JPR-200-W-6	1.86E-04	1.85E-04	1.85E-04	1.86E-04 1.85E-04 1.85E-04 1.86E-04 1.85E-04	1.86E-04	1.85E-04	1.85E-04	1.85E-04 1.85E-04 4.55E-03	4.55E-03	5.81E-03	5.81E-03		5.81E-03 5.83E-03	5.81E-03	5.81E-03	5.81E-03
JPR-200-W-61	3.21E-09	3.20E-09	3.20E-09	3.21E-09 3.20E-09 3.20E-09 3.20E-09 3.21E-09	3.21E-09	4.57E-07	7.90E-07	4.57E-07 7.90E-07 7.90E-07 7.92E-07 7.90E-07 7.90E-07 4.58E-05 3.05E-04	7.92E-07	7.90E-07	7.90E-07	7.90E-07	4.58E-05	3.05E-04	3.05E-04	3.05E-04
JPR-200-W-82	1.39E-10	1.38E-10	1.38E-10	1.39E-10 1.38E-10 1.38E-10 1.38E-10 1.39E-10 1.38E-10	1.39E-10	1.38E-10	1.38E-10	1.38E-10	1.39E-10	1.38E-10	1.38E-10	1.38E-10	1.39E-10	1.38E-10	1.38E-10	1.38E-10
JPR-200-W-87	3.64E-10	3.63E-10	3.63E-10	3.64E-10 3.63E-10 3.63E-10 3.63E-10 3.64E-10 3.63E-10	3.64E-10	3.63E-10	3.63E-10	3.63E-10 3.63E-10 3.64E-10 3.63E-10 3.63E-10 3.63E-10 3.64E-10 3.63E-10	3.64E-10	3.63E-10	3.63E-10	3.63E-10	3.64E-10	3.63E-10	3.63E-10	3.63E-10
JPR-200-W-95	2.99E-03	2.99E-03	2.99E-03	2.99E-03 2.99E-03 2.99E-03 2.99E-03 2.99E-03 1.89E-01 4.80E-01 4.80E-01 4.81E-01 4.80E-01	2.99E-03	1.89E-01	4.80E-01	4.80E-01	4.81E-01	4.80E-01	4.80E-01	4.80E-01	4.81E-01	4.80E-01	4.80E-01	4.80E-01
JPR-200-W-96		4.72E-08	4.72E-08	4.74E-08 4.72E-08 4.72E-08 4.72E-08 4.74	4.74E-08	4.72E-08	4.72E-08	[E-08] 4.72E-08] 4.72E-08] 4.72E-08] 7.29E-06 1.26E-05 1.	7.29E-06	1.26E-05	1.26E-05	1.26E-05	1.26E-05	1.26E-05	1.26E-05	6.34E-05
JPR-200-W-97	9.98E-08	1.43E-07	1.43E-07	9.98E-08 1.43E-07 1.43E-07 1.43E-07 1.44E-07 7.16E-05 9.81E-05 9.81E-05 9.84E-05 9.84E-05 9.81E-05 9.81E-05 9.81E-05 1.75E-03 1.13E-02 1.13E-02	1.44E-07	7.16E-05	9.81E-05	9.81E-05	9.84E-05	9.81E-05	9.81E-05	9.81E-05	1.75E-03	1.13E-02	1.13E-02	1.13E-02
JPR-200-W-98	1.29E-03	1.29E-03	1.29E-03	$\frac{1.29E-03}{1.29E-03} \ \frac{1.29E-03}{1.29E-03} \ \frac{1.26E-02}{1.20E-03} \ \frac{1.60E-02}{1.60E-02} \ 1.$	1.60E-02	1.60E-02	1.60E-02	1.60E-02	1.60E-02	1.60E-02	1.60E-02	1.60E-02	1.60E-02	1.60E-02	1.60E-02	1.60E-02
JPR-300-4	4.37E+01	4.36E+01	4.36E+01	4.37E + 01 + 3.3E + 01 + 3.3E + 01 + 3.3E + 01 + 3.3E + 01 + 3.3E + 01 + 3.3E + 01 + 3.3E + 01 + 3.37E + 0.37E +	4.37E+01	4.36E+01	4.26E+01	3.87E+01	3.88E+01	3.87E+01	3.87E+01	3.87E+01	3.88E+01	3.87E+01	3.87E+01	3.87E+01
JS Ecology	0.00E+00	0.00E+00	0.00E+00	0.00E+00 0.00E+00 0.00E+00 0.00E+00 0.00E+00 0.00E+00 0.00E+00 0.00E+00 0.00E+00 0.00E+00 0.00E+00 0.00E+00 0.00E+00 0.00E+00 0.00E+00 0.00E+00 0.00E+00	0.00E+00	0.00E+00	0.00E+00	0.00E+00	0.00E+00	0.00E+00	0.00E+00	0.00E+00	0.00E+00	0.00E+00	0.00E+00	0.00E+00

	9007	7007	7007	1007	3007	1007	7000			7000	0000
311e	0 17	0 4.0	4.0	0 43	0 145	0 445.00 0 425.00	0 100	0 125.00	- 1	2007 000-1000	7007
210-U-1702-FdSt	+	- 1			- 1	4 35E+00	0.12E+00			4 25E+00	4 35E+00
6 0 00	1.01			1 55 1 00			4 5501.00			1.000	1 54 1 +04
00-0-0	1.335+01		_1	1.05 101		1.335+01	1.335-101	- 1		1.335+01	0+140-0
100-D-32	3.59E+00	_ (- 1	3.59E+00		3.59E+00	3.59E+00			3.59E+00	3.58E+00
100-D-40	1.82E+00		1.81E+00	1.81E+00	1.82E+00	1.81E+00	1.81E+00	- 1		1.81E+00	1.81E+00
100-D-47	6.15E+01	6.13E+01	6.13E+01	6.13E+01	6.15E+01	6.13E+01	6.13E+01	6.13E+01	6.15E+01	6.13E+01	6.11E+0
100-F-25	7.45E-02	7.43E-02	7.43E-02	7.43E-02	7.45E-02	7.43E-02	7.43E-02	7.41E-02	7.39E-02	7.37E-02	7.04E-02
100-H-10	6.11E-02	6.10E-02	6.10E-02	6.10E-02	6.11E-02	6.10E-02	6.10E-02	6.10E-02	6.11E-02	6.09E-02	4.87E-02
100-H-5	7.93E+01	7.91E+01	7.91E+01	7.91E+01	7.93E+01	7.91E+01	7.91E+01	7.91E+01	7.93E+01	7.48E+01	4.40E+01
100-H-7	2.11E-02	2.11E-02	2.11E-02	2.11E-02	2.11E-02	2.11E-02	2.11E-02	2.11E-02	2.11E-02	2.11E-02	2.11E-02
100-H-8	3.09E-02	3.08E-02	3.08E-02	3.08E-02	3.09E-02	3.08E-02	3.08E-02		3.09E-02	3.08E-02	3.08E-02
100-H-9	1.45E-02	1.45E-02	1.45E-02	1.45E-02	1.45E-02	1.45E-02	1.45E-02	1.45E-02	1.45E-02	1.45E-02	1.45E-02
100-K-2	1.52E+01	1.51E+01	1.51E+01	1.51E+01	1.52E+01	1.51E+01	1.51E+01	1.51E+01	1.52E+01	1.51E+01	1.51E+01
100-K-5	5.01E-02		4.99E-02	4.99E-02	5.01E-02	4.99E-02	4.99E-02	4.97E-02	4.73E-02	4.72E-02	3.49E-02
09-N-00	3.18E-02		2.88E-02	2.13E-02	2.13E-02	2.13E-02	2.11E-02	1.95E-02	1.70E-02	1.70E-02	1.13E-02
99-N-001	0.00E+00	匚	0.00E+00	0.00E+00	0.00E+00	0.00E+00	0.00E+00	0.00E+00	0.00E+00	0.00E+00	0.00E+00
116-B-1	8.11E+01	8.09E+01	8.09E+01	8.09E+01	8.11E+01	8.08E+01	8.08E+01	8.07E+01	8.07E+01	7.83E+01	4.59E+0
116-B-2	1.09E+00	1	1.08E+00	1.08E+00	1.09E+00	1.08E+00	1.08E+00			1.05E+00	6.16E-0
116-B-3	3.66E-01	3.65E-01	3.64E-01	3.64E-01	3.65E-01	3.64E-01	3.64E-01	3.64E-01	3.64E-01	3.53E-01	2.07E-0
116-B-4	9.99E-02	9.96E-02	9.96E-02	9.95E-02	9.87E-02	9.79E-02	9.66E-02	9.48E-02	8.96E-02	8.11E-02	3.02E-02
16-B-5	1.05E+00		1.05E+00	1.05E+00	1.05E+00	1.04E+00	1.03E+00	1.01E+00	9.59E-01	8.68E-01	3.23E-0
116-B-6B	1.20E-01	1.20E-01	1.20E-01	1.20E-01	1.20E-01	1.20E-01	1.20E-01	1.20E-01	1.20E-01	1.16E-01	6.80E-02
116-C-1	2.29E+02	2.28E+02	2.28E+02	2.28E+02	2.28E+02	2.25E+02	2.21E+02	2.17E+02	2.05E+02	1.85E+02	6.90E+0
116-C-2A	1.33E+00	1.33E+00	1.33E+00	1.33E+00	1.33E+00	1.33E+00	1.33E+00	1.32E+00	1.31E+00	1.27E+00	7.41E-0
116-C-2C	5.45E-01	5.43E-01	5.43E-01	•	5.45E-01	5.43E-01	5.43E-01			5.20E-01	3.04E-01
116-D-1A	1.89E+00	1.89E+00			1.89E+00	1.88E+00	1.88E+00	1.88E+00	1.88E+00	1.88E+00	1.82E+00
116-D-1B	1.47E+00	1.47E+00	1.47E+00	1.47E+00	1.47E+00	1.47E+00	1.47E+00	1.47E+00		1.45E+00	1.40E+00
116-DR-1%2	2.03E+02	2.03E+02 2.03E+02	2.02E+02		2.02E+02		2.01E+02			2.00E+02	1.49E+02
116-DR-3	3.46E+00			3.45E+00	3.46E+00	3.45E+00					3.15E+00
116-F-1	4.27E+02		4.25E+02	4.25E+02	4.27E+02	٠,	4.25E+02	, T	4.26E+02	4.25E+02	3.27E+02
116-F-10	4.03E-02	4.01E-02		4.00E-02		4.00E-02	4.00E-02	4.00E-02		4.00E-02	3.07E-02
116-F-11	3.23E-02	3.21E-02	3.21E-02	3.21E-02	3.22E-02	3.21E-02	3.21E-02	3.21E-02	3.21E-02	3.21E-02	2.47E-02
116-F-2	2.19E+02	2.19E+02		2.19E+02		2.19E+02	2.19E+02	2.19E+02	2.19E+02	2.19E+02	1.92E+02
116-F-3	1.21E+01	1.21E+01	1.21E+01	1.21E+01	1.21E+01	1.21E+01	1.21E+01	1.21E+01	1.21E+01	1.21E+01	9.31E+00
116-F-4	3.68E-01	3.67E-01	3.67E-01	3.67E-01	3.68E-01	3.67E-01	3.67E-01	3.67E-01	3.68E-01	3.67E-01	3.41E-01
116-F-6	1.12E+02	<u> </u>	1.11E+02	1.11E+02	1.12E+02	1.11E+02	1.11E+02	1.11E+02	1.12E+02	1.11E+02	8.56E+01
116-H-1	4.54E+02	4.53E+02	4.53E+02	4.53E+02	4.54E+02	4.53E+02	4.53E+02	4.53E+02	4.54E+02		1.89E+02
116-H-2	2.68E+01	2.68E+01	2.68E+01	2.68E+01	2.68E+01	2.68E+01	2.68E+01	2.68E+01	2.68E+01	2.53E+01	1.49E+01
116-H-3	3.01E-02	3.01E-02	3.01E-02	3.01E-02	3.01E-02	3.01E-02	3.01E-02	3.01E-02		2.84E-02	1.67E-02
116-H-7	8.37E+02	8.35E+02	8 35E+02 8 35E+02	8 35E±02	9 37E103	8 35E+02	1		0011	1	Lac
		-		100.0				8.355+02		7.30E+0Z	4.b5E+UZ

Site	1992	1993	1994	1995	1996	1997	1998	1999	2000	2001	2002
116-KE-1	1.90E+00	1.89E+00	1.89E+00	1.89E+00	1.90E+00	1.89E+00	1.88E+00	1.86E+00	1.82E+00	1.82E+00	1.36E+00
116-KE-2	4.14E-01	4.13E-01	4.04E-01	3.87E-01	3.88E-01	3.87E-01	3.87E-01	3.87E-01	3.77E-01	3.76E-01	3.03E-01
116-KE-3	3.74E+03	3.73E+03	3.73E+03	3.73E+03	3.74E+03	3.73E+03	3.73E+03	3.73E+03	3.74E+03	3.73E+03	2.12E+03
116-KW-2	8.54E+02	8.52E+02	8.52E+02	8.52E+02	8.54E+02			8.52E+02		8.52E+02	
116-N-1	3.12E+03	2.45E+03	2.21E+03	2.21E+03	2.21E+03 2.21E+03	1.93E+03	1.91E+03	1.91E+03	1.75E+03	1.75E+03	1.42E+03
116-N-3	2.87E+04	3.34E+03	1.52E+03	9.11E+02	7.87E+02	5.40E+02	5.40E+02	4.95E+02	3.92E+02	3.91E+02	2.64E+02
116-N-4	1.52E+02	1.52E+02	1.52E+02	1.52E+02	1.52E+02	1.52E+02	1.52E+02	1.52E+02	ı	1.51E+02	1.39E+02
118-B-6	2.16E-01	2.16E-01	2.16E-01	2.16E-01	2.16E-01	2.16E-01	2.16E-01	2.16E-01	2.16E-01	2.16E-01	2.15E-01
118-B-7	9.45E-02	9.43E-02	9.43E-02	9.43E-02	9.45E-02	9.43E-02	9.43E-02	9.43E-02	9.45E-02	9.43E-02	9.40E-02
118-B-8	0.00E+00	0.00E+00	0.00E+00 0.00E+00	0.00E+00	0.00E+00	0.00E+00 0.00E+00 0.00E+00	0.00E+00		0.00E+00	00+300'0	
118-C-1	2.94E+02	2.94E+02	2.94E+02	2.94E+02	2.94E+02	2.94E+02	2.94E+02 2.94E+02	2.94E+02	2.94E+02 2.94E+02	2.94E+02	2.93E+02
118-C-3	0.00E+00	0.00E+00	0.00E+00	0.00E+00	0.00E+00	0.00E+00	0.00E+00	0.00E+00	0.00E+00 0.00E+00 0.00E+00 0.00E+00 0.00E+00 0.00E+00 0.00E+00 0.00E+00	0.00E+00	0.00E+00
118-C-4	1.44E+00	1.43E+00		1.43E+00	1.44E+00	1.43E+00 1.43E+00 1.44E+00 1.43E+00 1.43E+00	1:43E+00		1.44E+00		
118-D-2	5.19E+02	5.18E+02	5.18E+02	5.18E+02	5.18E+02 5.19E+02	5.18E+02	5.18E+02 5.18E+02	5.18E+02	5.19E+02	5.18E+02	5.17E+02
118-D-3	3.61E+02	3.60E+02	3.60E+02		3.61E+02	3.61E+02 3.60E+02 3.60E+02	3.60E+02				
118-D-4	1.73E+02	1.73E+02	1.73E+02	1.73E+02		1.73E+02 1.73E+02	1.73E+02		1.73E+02	1.73E+02	
118-DR-2	0.00E+00	0.00E+00	0.00E+00	0.00E+00 0.00E+00	0.00E+00	0.00E+00	0.00E+00 0.00E+00	0.00E+00	0.00E+00	0.00E+00	0.00E+00
118-F-1	1.12E+02	1.11E+02	1.11E+02	1.11E+02	1.12E+02	1.11E+02 1.12E+02 1.11E+02 1.11E+02	1.11E+02	1.11E+02	1.12E+02	1.11E+02	1.11E+02
118-F-4	3.69E-01	3.68E-01	3.68E-01	3.68E-01	3.68E-01 3.69E-01		3.68E-01 3.68E-01	3.68E-01	3.69E-01	3.68E-01	3.67E-01
118-F-8	0.00E+00	0.00E+00	0.00E+00		0.00E+00	0.00E+00 0.00E+00 0.00E+00 0.00E+00	0.00E+00		0.00E+00 0.00E+00	0.00E+00	0.00E+00
18-H-1	1.22E+03	1.22E+03	1.22E+03	1.22E+03	1.22E+03	1.22E+03	1.22E+03 1.22E+03	1.22E+03	1.22E+03	1.22E+03 1.22E+03	1.22E+03
118-H-6	0.00E+00	1	0.00E+00 0.00E+00	0.00E+00	0.00E+00	0.00E+00 0.00E+00 0.00E+00 0.00E+00	0.00E+00		0.00E+00 0.00E+00 0.00E+00	0.00E+00	0.00E+00
118-K-1	1.04E+03		1.04E+03	1.04E+03	1.04E+03	1.04E+03 1.04E+03 1.04E+03 1.04E+03 1.04E+03 1.04E+03	1.04E+03	1.04E+03	1.04E+03 1.04E+03 1.04E+03	1.04E+03	1.03E+03
118-KE-1	0.00E+00		0.00E+00	0.00E+00	0.00E+00	0.00E+00	0.00E+00	0.00E+00	0.00E+00 0.00E+00 0.00E+00 0.00E+00 0.00E+00 0.00E+00 0.00E+00 0.00E+00	0.00E+00	0.00E+00
118-KW-1	0.00E+00	0.00E+00	0.00E+00	0.00E+00	0.00E+00	0.00E+00	0.00E+00	0.00E+00	0.00E+00 0.00E+00 0.00E+00 0.00E+00 0.00E+00 0.00E+00 0.00E+00 0.00E+00 0.00E+00	0.00E+00	0.00E+00
118-KW-2	1.44E+00		1.44E+00	1.44E+00	1.44E+00	1.44E+00 1.44E+00 1.44E+00 1.44E+00 1.44E+00 1.44E+00 1.44E+00	1.44E+00	1.44E+00		1.44E+00 1.44E+00	1.43E+00
200-E-100	4.40E+00	4.39E+00	4.39E+00	4.38E+00	4.40E+00	4.39E+00 4.39E+00 4.38E+00 4.40E+00 4.39E+00 4.39E+00 1.46E+00	4.39E+00	1.46E+00	3.14E-01		
200-E-102	2.56E+00		2.56E+00	2.29E+00	2.26E+00	2.29E+00 2.26E+00 2.25E+00 2.25E+00	2.25E+00	2.25E+00	1.93E+00	1.93E+00	1.90E+00
200-E-103	0.00E+00		0.00E+00	0.00E+00	0.00E+00	0.00E+00	0.00E+00	0.00E+00	0.00E+00 0.00E+00 0.00E+00 0.00E+00 0.00E+00 0.00E+00 0.00E+00 0.00E+00 0.00E+00	0.00E+00	
200-E-107	0.00E+00	0.00E+00	0.00E+00	0.00E+00	0.00E+00 0.00E+00	0.00E+00	0.00E+00	0.00E+00		0.00E+00	
200-E-25	1.01E+00	4.34E-01	2.02E-01		8.82E-02	1.79E-01 8.82E-02 8.79E-02		8.16E-02 6.57E-02		4.25E-02	
200-E-28	3.92E+01	2.02E+01	1.09E+01	9.57E+00	6.05E+00	6.05E+00 6.03E+00 4.92E+00 4.40E+00	4.92E+00	4.40E+00	3.07E+00	3.06E+00	
200-E-41	0.00E+00	0.00E+00 0.00E+00	0.00E+00		0.00E+00	00+300'0	0.00E+00	0.00E+00	0.00E+00 0.00E+00 0.00E+00 0.00E+00 0.00E+00 0.00E+00	0.00E+00	0.00E+00
200-E-54	9.00E+01	2.23E+01	1.19E+01	8.27E+00	5.26E+00	1.19E+01 8.27E+00 5.26E+00 4.97E+00 3.50E+00	3.50E+00	3.50E+00	2.29E+00	2.28E+00	2.19E+00
200-E-55	4.50E+00	4.49E+00	4.49E+00	4.49E+00	4.50E+00	4.50E+00 4.37E+00	3.25E+00	2.23E+00			6.99E-01
200-E-56	5.48E-01	5.22E-01	5.22E-01	5.22E-01	5.24E-01	5.22E-01	5.22E-01	5.22E-01	4.63E-01	4.62E-01	3.94E-01
200-E-57	3.04E-01	3.04E-01	3.04E-01	3.04E-01	3.04E-01	3.04E-01	3.04E-01	3.04E-01	2.55E-01	2.55E-01	2.09E-01
200-E-60	6.28E-02	5.63E-02	5.36E-02	5.36E-02	5.37E-02	5.36E-02	5.36E-02	5.36E-02	5.09E-02	5.08E-02	
200-E-61	0.00E+00	0.00E+00	0.00E+00	0.00E+00	0.00E+00	0.00E+00 0.00E+00 0.00E+00 0.00E+00 0.00E+00		0.00E+00 0.00E+00	0.00E+00	0.00E+00	0.00E+00
200-E-62	0.00E+00	0.00E+00	0.00E+00	0.00E+00	0.00E+00	0.00E+00 0.00E+00 0.00E+00 0.00E+00 0.00E+00 0.00E+00	0.00E+00	0.00E+00	0.00E+00 0.00E+00 0.00E+00	0.00E+00	0.00E+00
00 1 000	CO 100 C 100										

Site	1992	1993	1994	1995	1996	1997	1998	1999	2000	2001	2002
200-E-64	0.00E+00	0.00E+00	0.00E+00	0.00E+00	0.00E+00	0.00E+00	0.00E+00	0.00E+00	0.00E+00	0.00E+00	0.00
200-E-65	4.16E-07	4.15E-07	4.15E-07	4.15E-07	4.16E-07	4.15E-07	4.15E-07	4.15E-07	4.16E-07	5.19E-05	
200-E-67	0.00E+00	0.00E+00		0.00E+00 0.00E+00 0.00E+00	0.00E+00	0.00E+00	0.00E+00	0.00E+00 0.00E+00			0.00E+00
200-E-68	4.16E-07	4.15E-07	4.15E-07	4.15E-07	4.15E-07 4.16E-07	4.15E-07	4.15E-07	4.15E-07	4.16E-07	5.19E-05	1.16E-04
200-E-69	0.00E+00	0.00E+00 0.00E+00 0.00E+00	0.00E+00	0.00E+00	0.00E+00	0.00E+00	0.00E+00	0.00E+00	0.00E+00	1	0.00E+00
200-E-70	3.41E-05		3.40E-05	3.40E-05	3.41E-05	3.40E-05	3.40E-05	3.40E-05	3.41E-05	5.70E-04	9.32E-03
200-E-71	2.64E-05	2.63E-05	2.63E-05	2.63E-05	2.64E-05	2.63E-05	2.63E-05	1	2.64E-05	4.42E-04	7.22E-03
200-E-72	3.41E-05	3.40E-05	3.40E-05	3.40E-05	3.41E-05	3.40E-05	3.40E-05	3.40E-05	3.41E-05		9.32E-03
200-E-73	5.86E-07	5.84E-07	5.84E-07	5.84E-07	5.86E-07	5.84E-07	5.84E-07	5.84E-07	5.86E-07	7.30E-05	1.63E-04
200-E-74	3.41E-05	3.40E-05	3.40E-05	3.40E-05	3.41E-05	3.40E-05	3.40E-05	3.40E-05	3.41E-05	5.70E-04	9.32E-03
200-E-75	3.41E-05	3.40E-05	3.40E-05	3.40E-05	3.41E-05	3.40E-05	3.40E-05	3.40E-05	1	5.70E-04	9.32E-03
200-E-76	0.00E+00	0.00E+00		0.00E+00	0.00E+00	0.00E+00 0.00E+00 0.00E+00 0.00E+00 0.00E+00 0.00E+00 0.00E+00	0.00E+00	0.00E+00	0.00E+00	1 -	0.00E+00
200-E-77	0.00E+00	0.00E+00 0.00E+00	0.00E+00	0.00E+00	0.00E+00	0.00E+00 0.00E+00 0.00E+00 0.00E+00 0.00E+00 0.00E+00 0.00E+00	0.00E+00	0.00E+00	0.00E+00	0.00E+00	0.00E+00
200-E-78	0.00E+00	0.00E+00 0.00E+00		0.00E+00	0.00E+00	0.00E+00 0.00E+00 0.00E+00 0.00E+00 0.00E+00 0.00E+00 0.00E+00	0.00E+00	0.00E+00	0.00E+00	0.00E+00	0.00E+00
200-E-79	0.00E+00	0.00E+00 0.00E+00	0.00E+00	0.00E+00	0.00E+00	0.00E+00 0.00E+00 0.00E+00 0.00E+00 0.00E+00 0.00E+00 0.00E+00 0.00E+00	0.00E+00	0.00E+00	0.00E+00	0.00E+00	0.00E+00
200-E-80	0.00E+00	0.00E+00 0.00E+00 0.00E+00 0.00E+00 0.00E+00 0.00E+00 0.00E+00 0.00E+00 0.00E+00 0.00E+00	0.00E+00	0.00E+00	0.00E+00	0.00E+00	0.00E+00	0.00E+00	0.00E+00	0.00E+00	0.00E+00
200-E-81	0.00E+00	0.00E+00 0.00E+00 0.00E+00 0.00E+00 0.00E+00 0.00E+00 0.00E+00 0.00E+00 0.00E+00 0.00E+00	0.00E+00	0.00E+00	0.00E+00	0.00E+00	0.00E+00	0.00E+00	0.00E+00	0.00E+00	0.00E+00
200-E-82	0.00E+00	0.00E+00 0.00E+00 0.00E+00 0.00E+00 0.00E+00 0.00E+00 0.00E+00 0.00E+00 0.00E+00 0.00E+00	0.00E+00	0.00E+00	0.00E+00	0.00E+00	0.00E+00	0.00E+00	0.00E+00	0.00E+00	0.00E+00
200-E-84	9.44E-07	9.42E-07	9.42E-07	9.42E-07	9.44E-07	9.42E-07 9.42E-07 9.42E-07 9.42E-07 9.42E-07 9.42E-07 9.42E-07	9.42E-07	9.42E-07	9.44E-07	1.18E-04	2.63E-04
200-E-85	0.00E+00	0.00E+00 0.00E+00 0.00E+00 0.00E+00 0.00E+00 0.00E+00 0.00E+00 0.00E+00 0.00E+00 0.00E+00	0.00E+00	0.00E+00	0.00E+00	0.00E+00	0.00E+00	0.00E+00	0.00E+00	0.00E+00	0.00E+00
200-E-88	3.08E+02	4.04E+02	4.29E+02	4.34E+02	4.36E+02	4.04E+02 4.29E+02 4.34E+02 4.36E+02 4.35E+02 4.35E+02 4.35E+02 4.35E+02 4.36E+02 4.35E+02	4.35E+02	4.35E+02	4.36E+02	4.35E+02	3.68E+02
200-E-89	2.09E+02		2.69E+02	2.71E+02	2.73E+02	2.57E+02 2.69E+02 2.71E+02 2.73E+02 2.72E+02	2.72E+02	2.72E+02 2.72E+02 2.73E+02 2.72E+02	2.73E+02	2.72E+02	2.30E+02
200-E-90	2.44E+02		3.25E+02	3.28E+02	3.30E+02	3.25E+02 3.28E+02 3.30E+02 3.29E+02	3.29E+02	3.29E+02	3.30E+02	3.30E+02 3.29E+02	2.78E+02
200-E-91	1.07E+02		1.18E+02	1.18E+02	1.18E+02	1.18E+02 1.18E+02 1.18E+02 1.18E+02 1.18E+02 1.18E+02 1.18E+02 1.18E+02 1.18E+02	1.18E+02	1.18E+02	1.18E+02	1.18E+02	9.97E+01
200-E-92	1.53E+02		1.82E+02	1.83E+02	1.84E+02	1.77E+02 1.82E+02 1.83E+02 1.84E+02 1.84E+02 1.84E+02	1.84E+02	1.84E+02	1.84E+02	1.84E+02	1.55E+02
200-E-93	2.05E+02	2.51E+02	2.62E+02	2.65E+02	2.66E+02	2.51E+02 2.62E+02 2.65E+02 2.66E+02 2.65E+02 2.65E+02	2.65E+02		2.66E+02	2.65E+02	2.24E+02
200-E-94	3.08E+02	3.08E+02 4.04E+02	4.29E+02	4.34E+02	4.36E+02	4.29E+02 4.34E+02 4.36E+02 4.35E+02 4.35E+02 4.35E+02	4.35E+02		4.36E+02	4.35E+02	3.68E+02
200-E-95	4.40E+00	4.40E+00 4.39E+00 4.38E+00 9.51E-01	4.38E+00	9.51E-01	1.90E-01	1.90E-01 9.13E-02	6.19E-02	6.19E-02 4.70E-02	2.87E-02	2.86E-02	2.02E-02
200-E-97	4.40E+00	4.40E+00 4.39E+00 4.39E+00 4.37E+00 4.40E+00 4.38E+00	4.39E+00	4.37E+00	4.40E+00	4.38E+00	9.54E-01	1.79E-01 8.59E-02	8.59E-02	5.46E-02	3.99E-02
200-E-98	3.70E+00	3.69E+00	3.69E+00	3.69E+00	3.70E+00	3.69E+00 3.70E+00 2.95E+00 1.66E+00 1.03E+00 6.17E-01	1.66E+00	1.03E+00	6.17E-01	4.03E-01	3.45E-01
200-E-99	4.43E+00	4.42E+00	4.42E+00	4.42E+00	4.43E+00	4.42E+00 4.42E+00 4.42E+00 4.43E+00 4.42E+00 4.42E+00 2.60E+00 1.17E+00	4.42E+00	2.60E+00	1.17E+00	6.89E-01	4.26E-01
200-W-22	7.03E-04		3.65E-03	3.65E-03 3.29E-02 3.30E-02 3.29E-02	3.30E-02	3.29E-02	3.29E-02	3.29E-02	2.43E+00	2.43E+00	2.41E+00
200-W-42	2.03E-05	2.03E-05	2.03E-05	9.30E-04	7.04E-03	7.03E-03	7.03E-03	7.04E-03	8.92E-02	8.90E-02	8.82E-02
200-W-52	3.40E+01	3.39E+01	3.39E+01	3.39E+01	3.40E+01	3.39E+01	3.39E+01	3.39E+01	2.99E+01	2.98E+01	2.98E+01
200-W-9	1.66E-11	1.65E-11	1.65E-11	1.65E-11	1.66E-11	1.65E-11	1.62E-08	1.62E-08 3.15E-08 1.07E-05	1.07E-05	3.52E-03	4.71E-03
2101-M-POND	2.60E+04	2.60E+04	2.59E+04	2.24E+04	1.00E+04	2.24E+04 1.00E+04 2.85E+03 1.60E+03 1.17E+03	1.60E+03	1.17E+03	7.59E+02	5.93E+02	4.86E+02
216-A-10	3.50E+03		2.02E+03	2.02E+03	1.30E+03	2.02E+03 2.02E+03 1.30E+03 1.24E+03 1.24E+03	1.24E+03	1.24E+03	7.60E+02	7.58E+02	7.16E+02
216-A-11	5.45E-02	- 1	3.74E-02	3.74E-02	3.75E-02	3.74E-02	3.74E-02	3.74E-02	2.66E-02	2.66E-02	2.47E-02
216-A-12	4.22E-02	4.21E-02	4.21E-02	4.21E-02	4.22E-02	4.17E-02	3.73E-02	3.73E-02	2.73E-02	2.72E-02	2.56E-02
216-A-13	4.35E-02	4.34E-02	4.34E-02	3.89F-02	3 73E-02	3 72E-02	3 72E 02	3 72E-02	3 07E_02	3 07E 02	S ROE 02
					20.10.0	7.1	3.12	20.12.0	20.0	2.01	4.00L

Site	1992	1993	1994	1995	1996	1997	1998	1999	2000	2001	2002
216-A-15	7.14E-01	7.12E-01	7.12	6.21E-01	5.67E-01	5.65E-01	5.65E-01	5.65E-01	4.43E-01	4.42E-01	4.34E-01
216-A-16	7.50E-02	7.38E-02	7.38E-02	7.38E-02	7.40E-02	7.38E-02	7.38E-02	7.38E-02	5.55E-02	5.53E-02	5.11E-02
216-A-17	8.47E-02	8.45E-02	8.45E-02	8.45E-02	8.47E-02	7.76E-02	7.42E-02	7.42E-02	5.59E-02	5.58E-02	5.12E-02
216-A-2	2.29E+00	1.98E+00	1.98E+00	1.98E+00	1.98E+00	1.98E+00	1.98E+00	1.98E+00	1.75E+00	1.75E+00	1.52E+00
216-A-20	3.30E+00	3.29E+00	3.29E+00	3.29E+00	3.15E+00	3.15E+00 3.05E+00	3.05E+00	3.05E+00	2.69E+00	2.69E+00	2.46E+00
216-A-21	2.05E+01	2.04E+01	1.77E+01	1.66E+01	1.66E+01	1.66E+01	1.66E+01	1.66E+01	1.35E+01	1.35E+01	1.21E+01
216-A-22	2.07E-04				2.07E-04	2.06E-04	2.06E-04	2.06E-04	3.79E-02	4.93E-02	4.06E-02
216-A-23A	6.89E-02	6.87E-02	6.87E-02	5.96E-02	5.82E-02	5.81E-02	5.81E-02	5.81E-02	4.94E-02	4.92E-02	4.68E-02
216-A-23B	6.88E-02				5.81E-02		5.80E-02	5.80E-02	ŀ	4.91E-02	4.67E-02
216-A-24	3.24E+02	3.23E+02			2.88E+02	. 1	2.84E+02			2.50E+02	2.12E+02
216-A-25	1.67E+04	\rightarrow	1.59E+04	- 1	1.56E+04	1.55E+04	1.54E+04			1.53E+04	1.27E+04
216-A-26	2.14E-06		2.13E-06		2.14E-06	3.46E-04	1.79E-02		1.39E-01	1.38E-01	1.34E-0
216-A-26A	2.18E-06				2.18E-06	2.17E-06	2.17E-06	2.17E-06		5.19E-04	4.30E-04
216-A-27	1.73E+01		1.72E+01		1.73E+01	1.68E+01	1.54E+01			1.14E+01	1.09E+01
216-A-28	1.27E-03	1.26E-03	1.26E-03	1.26E-03	1.27E-03	1.26E-03	1.26E-03	1.26E-03	2.34E-01	3.04E-01	2.43E-0
216-A-3	8.04E+00			2.06E+00	5.08E+00	5.08E+00 5.06E+00		4 .81E+00	5.06E+00 4.81E+00 3.37E+00	3.36E+00	3.13E+00
216-A-30	1.39E+05				2.55E+04	2.55E+04 2.54E+04	2.39E+04	1.98E+04	2.39E+04 1.98E+04 1.32E+04	1.32E+04	1.19E+04
216-A-31	0.00E+00		- 1		0.00E+00	0.00E+00 0.00E+00	0.00E+00	0.00E+00	0.00E+00 0.00E+00 0.00E+00 0.00E+00	0.00E+00	0.00E+00
216-A-32	0.00E+00		0.00E+00	0.00E+00 0.00E+00	0.00E+00	0.00E+00	0.00E+00	0.00E+00 0.00E+00 0.00E+00	0.00E+00		0.00E+00
216-A-35	0.00E+00		0.00E+00	0.00E+00 0.00E+00 0.00E+00 0.00E+00 0.00E+00 0.00E+00 0.00E+00 0.00E+00	0.00E+00	0.00E+00	0.00E+00	0.00E+00	0.00E+00		0.00E+00
216-A-36A	1.28E-02		1.2/E-02	1.2/E-02			1.2/E-02	1.27E-02	2.33E+00	3.04E+00	2.51E+00
216-A-36B	4.65E+02		4.43E+02				4.18E+02			3.72E+02	3.66E+02
216-A-37-1	1.31E+03	- 1	i	5.87E+02	5.17E+02	3.33E+02	3.33E+02	3.33E+02	1.93E+02	1.92E+02	1.85E+02
216-A-37-2	3.05E+04	1		2.80E+03	2.11E+03	2.11E+03 1.51E+03 1.24E+03 1.24E+03 7.32E+02 7.30E+02	1.24E+03	1.24E+03	7.32E+02	7.30E+02	7.30E+02
216-A-39	0.00E+00			0.00E+00	0.00E+00	0.00E+00 0.00E+00 0.00E+00 0.00E+00 0.00E+00 0.00E+00 0.00E+00	0.00E+00	0.00E+00	0.00E+00	0.00E+00	0.00=+00
216-A-4	2.45E+00	_		2.08E+00	2.08E+00	2.08E+00	2.08E+00	2.08E+00 2.08E+00	1.79E+00	1.79E+00	1.79E+00
Z16-A-40	0.00E+00	_	0.00=+00	0.00E+00 0.00E+00 0.00E+00 0.00E+00 0.00E+00 0.00E+00 0.00E+00	0.00E+00	0.00=+00	0.00E+00	0.00=+00	0.00=+00		0.00=+00
216-A-41	0.00E+00	0.00E+00		0.00=+00	0.00E+00	6.41E+00 0.00E+00 0.00E+00	0.00E+00	0.00E+00	0.00E+00		9.00E+00
216 A E	3 515+03			3 505+02	3 51E±02	3 505+02	3 50 5 10 2	3 505+02	2.13E102		2 72E±02
210-A-5 216-A-6	8 96F+02		- [-		8 32F+02	7 ROF+02			6 DOF+02	5 47F+02
216.A-7	6 33E-01		_			6 31E-01	6 31E-01			4 85F-01	4 40F-01
216-A-8						5.35F+02	5.35F+02	5.35F+02 5.35F+02		4 64F+02	4.47F+02
216-A-9	4 66F+02				4 66F+02	4 65F+02	4 65F+02	4 65F+02		4 19F+02	3 78F+02
216-B-10A	1.79E+01		1 -		1.79E+01	1.79E+01	1.79E+01			1,45E+01	1.45E+0
216-B-10B	9.12E-01			6.65E-01		+-	6.65E-01		4.78E-01	4.77E-01	3.38E-01
216-B-11A%B	3.75E+00				3.75E+00	+	3.74E+00	3.74E+00		3.07E+00 3.07E+00	2.72E+00
216-B-12	6.42E+01	4.82E+01	4.82E+01	4.82E+01	4.83E+01	4.82E+01	4.82E+01	4.82E+01	3.23E+01	3.22E+01	2.49E+01
216-B-13	7.17E-02	7.16E-02	7.16E-02	7.16E-02	6.54E-02	5.71E-02	5.71E-02	5.71E-02	4.12E-02	4.11E-02	3.64E-02
216-B-14	2.49E+02	2.18E+02	2.18E+02	2.18E+02	2.19E+02	2.18E+02	2.18E+02	2.13E+02	1.79E+02	1.79E+02	1.49E+02
740 0 45	CO. 144 C	0 175100		CO. 175 C	0 405.00	0 47E LOS 0 47E LOS 0 40E LOS 0 47E LOS	0477.00	2 125±02	4 70E±02	1 705102	1 10 1 100

Site			1994	1995	1996	1997	1998	- 1		2001	2002
216-B-16	2.38E+02	_	2.16E+02	2.16E+02	2.17E+02	2.16E+02	- 1		1.79E+02	1.79E+02	1.49E+02
216-B-17	8.37E+01		1.61E+02	1.61E+02	1.62E+02	1.61E+02			1.70E+02	1.69E+02	1.68E+02
216-B-18	2.48E+02	2.18E+02	2.18E+02	2.18E+02	2.19E+02	2.18E+02			1.80E+02	1.79E+02	1.78E+02
216-B-19	2.42E+02	2.17E+02	2.17E+02	2.17E+02	2.18E+02	2.17E+02	2.17E+02	2.12E+02	1.79E+02	1.79E+02	1.78E+02
216-B-20	3.04E+02	3.01E+02	2.37E+02	2.37E+02	2.38E+02	2.37E+02	2.37E+02	2.37E+02	1.82E+02	1.81E+02	1.54E+02
216-B-21	3.03E+02	3.01E+02	2.36E+02	2.36E+02	2.37E+02	2.36E+02	2.36E+02	2.36E+02		1.81E+02	1.54E+02
216-B-22	3.04E+02	3.01E+02	2.37E+02	2.37E+02	2.38E+02	2.37E+02			1.82E+02	1.81E+02	1.54E+02
216-B-23	3.09E+02	3.06E+02	2.33E+02	2.33E+02	2.33E+02	2.33E+02	2.33E+02			1.75E+02	1.74E+02
216-B-24	3.07E+02	3.04E+02	2.32E+02	2.32E+02	2.33E+02	2.32E+02	2.32E+02				1.74E+02
216-B-25	3.06E+02	3.04E+02	2.32E+02	2.32E+02	2.33E+02	2.32E+02	2.32E+02	2.32E+02	1.75E+02	1.75E+02	1.74E+02
216-B-26	3.11E+02	3.08E+02	2.33E+02	2.33E+02	2.34E+02	2.33E+02	2.33E+02	2.33E+02	1.76E+02	1.75E+02	1.74E+02
216-B-27	3.09E+02	3.06E+02	2.32E+02	2.32E+02	2.33E+02	2.32E+02	2.32E+02	2.32E+02	1.75E+02	1.75E+02	1.74E+02
216-B-28	3.07E+02	3.04E+02	2.32E+02	2.32E+02	2.33E+02	2.32E+02	2.32E+02	2.32E+02	1.75E+02	1.75E+02	1.74E+02
216-B-29	3.13E+02	3.10E+02	2.40E+02	2.40E+02	2.41E+02	2.40E+02	2.40E+02	2.40E+02	1.83E+02	1.82E+02	1.61E+02
216-B-3	5.89E+06	4.77E+06	5.86E+06	5.86E+06 5.46E+06 5.34E+06	5.34E+06	3.21E+06	1.40E+06	8.33E+05	4.44E+05	3.93E+05	2.35E+05
216-B-30	3.14E+02	3.11E+02	2.40E+02	2.40E+02	2.41E+02	2.40E+02	2.40E+02	2.40E+02	1.83E+02	1.82E+02	1.61E+02
216-B-31	3.13E+02	3.10E+02	2.40E+02	2.40E+02	2.41E+02	2.40E+02	2.40E+02	2.40E+02	1.83E+02	1.82E+02	1.61E+02
216-B-32	3.13E+02	3.10E+02	2.40E+02		2.41E+02	2.40E+02	2.40E+02	2.40E+02	1.83E+02	1.82E+02	1.61E+02
216-B-33	3.13E+02	3.10E+02	2.40E+02	2.40E+02	2.41E+02	2.40E+02	2.40E+02	2.40E+02	1.83E+02	1.82E+02	1.61E+02
216-B-34	3.08E+02	3.05E+02	2.32E+02	2.32E+02	2.33E+02 2.32E+02	2.32E+02	2.32E+02	2.32E+02	2.32E+02 1.75E+02	1.75E+02	1.74E+02
216-B-35	5.28E+00	5.26E+00	5.26E+00	5.26E+00	5.28E+00	5.26E+00	5.14E+00	5.05E+00	5.14E+00 5.05E+00 4.29E+00	4.28E+00	3.72E+00
216-B-36	5.46E+00	5.45E+00	5.45E+00	5.45E+00	5.46E+00	5.45E+00		5.17E+00	5.18E+00 5.17E+00 4.35E+00 4.34E+00	4.34E+00	3.77E+00
216-B-37	5.30E+00	5.29E+00	5.29E+00	5.29E+00	5.30E+00	5.29E+00	5.29E+00		5.29E+00 4.41E+00	4.40E+00	3.82E+00
216-B-38	5.12E+00	5.11E+00	5.11E+00	5.11E+00	5.11E+00 5.12E+00			5.11E+00	5.11E+00 4.32E+00		3.75E+00
216-B-39	5.87E+00	5.86E+00	5.36E+00	5.06E+00	5.08E+00	5.06E+00	5.06E+00		5.06E+00 4.30E+00	4.28E+00	3.72E+00
216-B-4	1.14E-01		1.14E-01	1.14E-01	1.14E-01	1.14E-01			8.46E-01	8.44E-01	4.01E-01
216-B-40	5.19E+00	- 1	5.17E+00	5.17E+00	5.19E+00	5.17E+00			4.36E+00		3.78E+00
216-B-41	5.04E+00		5.02E+00	5.02E+00	5.04E+00	5.02E+00			4.27E+00	4.26E+00	3.70E+00
216-B-42	5.12E+00	5.11E+00	5.11E+00	5.11E+00	5.12E+00	5.11E+00	5.11E+00	5.11E+00	4.22E+00	4.21E+00	3.77E+00
216-B-43	1.30E+01	1.10E+01	1.10E+01	1.10E+01	1.10E+01	1.10E+01	1.10E+01	1.10E+01	9.34E+00	9.31E+00	8.86E+00
216-B-44	1.43E+01	1.35E+01	1.19E+01	1.19E+01	1.20E+01	1.19E+01	1.19E+01	1.19E+01	9.77E+00	9.75E+00	8.00E+00
216-B-45	1.17E+01	1.17E+01	1.17E+01	1.17E+01	1.17E+01	1.17E+01	1.17E+01	1.17E+01	9.57E+00	9.54E+00	8.55E+00
216-B-46	1.20E+01	1.20E+01	1.20E+01	1.20E+01	1.20E+01	1.20E+01 1.20E+01	1.20E+01	1.20E+01	9.71E+00	9.69E+00	8.68E+00
216-B-47	1.26E+01	1.25E+01	1.25E+01	1.25E+01	1.26E+01	1.17E+01 1.16E+01	1.16E+01	1.16E+01	9.54E+00	9.51E+00	8.77E+00
216-B-48	1.16E+01	1.16E+01	1.16E+01	1.16E+01	1.16E+01	1.16E+01	1.16E+01	1.16E+01	9.53E+00	9.50E+00	8.97E+00
216-B-49	1.18E+01	1.18E+01	1.18E+01	1.18E+01	1.18E+01	1.18E+01	1.18E+01	1.18E+01	9.64E+00	9.61E+00	8.57E+00
216-B-5	2.33E-02	2.32E-02	2.32E-02	2.32E-02	2.33E-02	2.32E-02	2.32E-02	2.32E-02	5.33E-01	4.35E-01	0.00E+00
216-B-50	2.44E+01	2.19E+01	2.19E+01	2.19E+01	2.20E+01	2.19E+01	2.19E+01	2.19E+01	1.44E+01	1.43E+01	1.08E+01
216-B-51	1.01E-02	1.01E-02	1.01E-02	1.01E-02	1.01E-02	1.01E-02	1.01E-02	1.01E-02	2.40E-02	2.39E-02	1.66E-02
216-B-52	3.51E+02	3.48E+02	2.68E+02	2.68E+02	2 68F+02	2 68F+02	2 68F+02	2 RRE+02	OUTETO'C	2 025102	2045102
746 0 524				-		1,551	4.00L '04 4.00L '04				Z.01E+0.

Site	1992	1993	1994	1995	1996	1997	1998	1999	2000	2001	2002
216-B-53B	3.31E-04	3.30E-04	3.30E-04	3.30E-04	1.11E-01	1.11E-01 2.24E+00	9.84E+00	1.41E+01	3.18E+01	3.82E+01	3.21E+01
216-B-54	6.11E+01	8.26E+01	9.16E+01	9.94E+01	9.97E+01	9.97E+01 9.63E+01 9.30E+01 9.30E+01	9.30E+01	9.30E+01	7.74E+01	7.72E+01	5.48E+01
216-B-55	7.51E+02	5.02E+02	4.71E+02	3.00E+02	3.00E+02	2.76E+02		2.17E+02	2.17E+02 2.17E+02 1.51E+02 1.50E+02	1.50E+02	1.34E+02
216-B-57	3.86E+02	3.85E+02	3.67E+02	3.34E+02	3.08E+02	2.85E+02	2.68E+02	2.61E+02	2.68E+02 2.61E+02 2.35E+02	2.28E+02	1.98E+02
216-B-58	1.89E-04	1.89E-04	1.89E-04	9.48E-01	9.41E+00	2.06E+01	4.34E+01	4.36E+01	9.41E+00 2.06E+01 4.34E+01 4.36E+01 6.29E+01 6.27E+01	6.27E+01	3.58E+01
216-B-59	1.53E-01	1.52E-01	7.10E-01	1.06E+00	1.06E+00	1.06E+00 1.06E+00		1.06E+00	1.06E+00 1.06E+00 6.71E+00 6.69E+00	6.69E+00	4.23E+00
216-B-6	1.15E+00	1.15E+00	1.15E+00	1.15E+00	1.15E+00	1.15E+00 1.15E+00		1.15E+00 1.15E+00	1.34E+00	1.34E+00	6.29E-01
216-B-60	1.59E-01	1.59E-01	1.59E-01	1.59E-01	1.48E-01	1.36E-01	1.36E-01	1.36E-01	1.05E-01	1.05E-01	8.52E-02
216-B-62	1.39E+02	1.16E+02	6.99E+01	6.99E+01	7.01E+01	7.01E+01 6.67E+01 5.18E+01	5.18E+01	5.18E+01	5.18E+01 3.45E+01	3.44E+01	3.33E+01
216-B-63	3.48E+05	3.10E+05	1.50E+05	8.19E+04	6.17E+04	6.17E+04 4.00E+04	3.91E+04	3.09E+04	3.91E+04 3.09E+04 2.09E+04	2.08E+04	1.48E+04
216-B-7A%B	3.93E+00	3.92E+00	3.92E+00	3.92E+00 3.92E+00		3.92E+00 3.40E+00	3.40E+00	3.40E+00	3.40E+00 3.40E+00 2.53E+00	2.52E+00	1.96E+00
216-B-8	2.47E+00	2.46E+00	2.46E+00	2.46E+00 2.46E+00	2.43E+00	2.26E+00	2.26E+00	2.26E+00	2.43E+00 2.26E+00 2.26E+00 2.26E+00 1.90E+00	1.89E+00	1.65E+00
216-B-9	3.63E+01		3.62E+01 3.62E+01 3.62E+01			3.63E+01 3.62E+01 3.62E+01 3.62E+01	3.62E+01	3.62E+01	3.04E+01	3.03E+01	2.63E+01
216-BY-201	2.43E-02	2.42E-02	2.42E-02	2.42E-02	2.43E-02	2.43E-02 2.42E-02	2.42E-02	2.42E-02 2.42E-02	1.93E-02	1.92E-02	1.73E-02
216-C-1	6.42E+00	6.41E+00		6.41E+00 6.41E+00	6.42E+00	6.42E+00 6.41E+00		6.40E+00	6.41E+00 6.40E+00 5.47E+00	5.46E+00	4.58E+00
216-C-10	1.39E+00	1.39E+00	1.31E+00	1.31E+00 1.10E+00	1.10E+00	1.10E+00 1.10E+00 1.10E+00 1.10E+00	1.10E+00	1.10E+00	8.76E-01	8.73E-01	8.06E-01
216-C-2	1.22E+02	1.12E+02	1.12E+02 1.12E+02 1.07E+02		9.17E+01	9.15E+01	9.15E+01	9.15E+01	9.17E+01 9.15E+01 9.15E+01 9.15E+01 7.37E+01	7.35E+01	5.97E+01
216-C-3	2.85E+00	2.84E+00	2.84E+00	2.84E+00	2.85E+00	2.84E+00	2.84E+00	2.84E+00	2.84E+00 2.84E+00 2.84E+00 2.54E+00	2.53E+00	2.30E+00
216-C-4	1.13E+00	1.12E+00	1.13E+00 1.12E+00 1.12E+00	1.12E+00	1.13E+00	1.13E+00 1.12E+00 1.12E+00 1.12E+00	1.12E+00	1.12E+00	9.10E-01	9.08E-01	8.25E-01
216-C-6	1.20E+00	1.20E+00	1.20E+00	1.20E+00 1.20E+00 1.20E+00 1.20E+00 1.20E+00 1.20E+00 1.20E+00 1.20E+00	1.20E+00	1.20E+00	1.20E+00	1.20E+00	9.44E-01	9.42E-01	9.29E-01
216-C-8	4.28E-02	1.51E-01	1.51E-01	1.51E-01	1.52E-01 1.51E-01	1.51E-01	1.51E-01	1.51E-01 1.51E-01	2.09E-01	2.08E-01	1.39E-01
216-C-9	9.02E+02	8.29E+02		8.29E+02 8.29E+02 8.28E+02 7.51E+02	8.28E+02	7.51E+02	7.51E+02	7.51E+02	7.51E+02 7.51E+02 6.40E+02	6.38E+02	5.93E+02
216-N-2	6.13E+00	6.12E+00			6.13E+00	6.12E+00	6.12E+00	6.12E+00	6.13E+00 6.12E+00 6.12E+00 6.12E+00 5.93E+00	5.91E+00	3.73E+00
216-N-3	6.40E+00	6.40E+00 6.01E+00		5.93E+00 5.93E+00	5.95E+00	5.93E+00	5.93E+00	5.93E+00	5.95E+00 5.93E+00 5.93E+00 5.93E+00 5.69E+00	5.68E+00	3.58E+00
216-N-4	3.05E+01		2.17E+01 1.48E+01 1.48E+01	1.48E+01	1.49E+01	1.48E+01	1.48E+01	1.48E+01	1.49E+01 1.48E+01 1.48E+01 1.48E+01 5.24E+00	5.22E+00	3.30E+00
216-N-5	6.40E+00	6.01E+00	5.93E+00	5.93E+00	5.95E+00	5.95E+00 5.93E+00 5.93E+00 5.93E+00	5.93E+00	5.93E+00	5.69E+00	5.68E+00	3.58E+00
216-N-6	2.61E+01	1.86E+01	1.27E+01	1.27E+01 1.27E+01	1.27E+01 1.27E+01		1.27E+01	1.27E+01	1.27E+01 1.27E+01 4.48E+00 4.46E+00	4.46E+00	2.82E+00
216-N-7	6.40E+00	6.01E+00	5.93E+00	5.93E+00 5.93E+00	5.95E+00	5.93E+00	5.93E+00	5.93E+00	5.95E+00 5.93E+00 5.93E+00 5.93E+00 5.69E+00	5.68E+00	3.58E+00
216-S-1%2	4.63E+02	4.62E+02	4.46E+02	4.08E+02	4.09E+02	4.08E+02		4.08E+02 4.08E+02	3.50E+02	3.49E+02	2.99E+02
216-S-10P	8.76E+04	5.37E+04		3.13E+04 2.87E+04	1.65E+04	1.65E+04		1.30E+04	1.55E+04 1.30E+04 8.91E+03	8.89E+03	8.08E+03
216-S-12	3.63E-01	3.62E-01	3.62E-01	3.62E-01	3.63E-01		3.62E-01	3.62E-01	3.62E-01 3.62E-01 2.91E+00		2.56E+00
216-S-13	1.08E+01	1.07E+01	1.07E+01	1.07E+01	1.08E+01		1.07E+01	1.07E+01	1.07E+01 1.07E+01 1.07E+01 7.93E+00		6.80E+00
216-S-15	1.12E-01	1.12E-01	1.12E-01	1.12E-01	1.12E-01	1.12E-01	1.12E-01	1.12E-01	3.79E-01	3.78E-01	3.25E-01
216-S-16P	9.05E+04	9.03E+04	9.03E+04	9.03E+04	9.05E+04	9.03E+04	9.03E+04	9.03E+04 8.87E+04	6.42E+04	6.41E+04	5.54E+04
216-S-17	2.79E+04	2.78E+04	2.78E+04	2.78E+04	2.79E+04	2.78E+04		2.78E+04	2.78E+04 2.78E+04 2.27E+04	2.27E+04	2.01E+04
216-S-19	6.75E+03	4.55E+03	4.55E+03	4.55E+03 4.55E+03 4.55E+03 4.50E+03	4.50E+03	3.51E+03	3.51E+03	3.51E+03	3.51E+03 3.51E+03 2.62E+03	2.61E+03	2.32E+03
216-S-20	6.68E+02	6.66E+02		6.66E+02 6.66E+02	5.94E+02	5.94E+02 5.88E+02	5.88E+02	5.88E+02	5.88E+02 5.88E+02 4.80E+02	4.79E+02	4.79E+02
216-S-21	1.58E+02		1.55E+02	1.55E+02 1.55E+02 1.55E+02 1.55E+02 1.55E+02 1.55E+02 1.55E+02	1.55E+02	1.55E+02	1.55E+02	1.55E+02	1.17E+02	1.16E+02	1.01E+02
216-S-22	1.87E+00		1.87E+00 1.87E+00 1.87E+00	1.87E+00	1.87E+00	1.87E+00 1.87E+00	1.87E+00	1.87E+00	1.87E+00 1.87E+00 1.61E+00 1.61E+00	1,61E+00	1.37E+00
216-S-23	1.81E+02 1.80E+02	1 ROF+02	1 ROF+02 1 ROF+02		1 B1E102 1 B0E102	4 00 1.00	4 OUT 100	CO. TOO 4	4 POLITO 4 POLITO 4 325102	4 04 1 100	4 40 1.00
			1		1.011.02	1.00ETU2	1.00ETU2	1.00=102	30-13C.		1.125702

Site	1992	1993	1994	1995	1996	1997	1998	1999	2000	2001	2002
216-S-26	8.80E+03	1.24E+04	1.19E+04	9.69E+03	7.57E+03	6.03E+03	4.32E+03	4.20E+03	3.04E+03	2.90E+03	1.97E+03
216-S-3	2.29E+01	2.28E+01	2.28E+01	2.28E+01 2.28E+01	2.28E+01	2.28E+01	2.28E+01	2.28E+01	1.97E+01	1.97E+01	1.73E+01
216-S-4	3.11E+00	3.10E+00	3.10E+00	3.10E+00 3.10E+00	3.05E+00		2.84E+00		2.45E+00	2.44E+00	2.07E+00
216-S-5	2.31E+04		1.97E+04	1.97E+04	1.98E+04	1.97E+04	1.97E+04	1.97E+04			1.46E+04
216-S-6	1.19E+04	1.19E+04	1.19E+04	1.19E+04	1.19E+04	1.19E+04	1.19E+04	1.18E+04	8.63E+03	8.60E+03	7.36E+03
216-S-7	7.45E+02	6.17E+02	6.17E+02	6.17E+02 6.17E+02	6.19E+02	6.17E+02	6.17E+02	6.17E+02	4.75E+02	4.74E+02	4.18E+02
216-S-9	2.54E+02	2.53E+02	2.53E+02	2.53E+02 2.53E+02	2.40E+02	2.18E+02	2.18E+02	2.18E+02	1.67E+02	1.67E+02	1.48E+02
216-SX-2	7.07E+01	7.05E+01	7.05E+01	6.90E+01	6.06E+01	6.04E+01	6.04E+01	6.04E+01	4.83E+01	4.81E+01	4.19E+01
216-T-1	3.95E+03	3.41E+03	3.21E+03	2.87E+03		1.62E+03				6.44E+02	3.94E+02
216-T-12	1.36E+01	1.36E+01	1.36E+01	1.36E+01	1.36E+01	1.36E+01	1.36E+01	1.36E+01	1.23E+01	1.22E+01	1.22E+01
216-T-14	1.19E+01	1.18E+01	1.18E+01	1.18E+01	1.19E+01	1.18E+01	1.18E+01 1.18E+01	1.18E+01	1.08E+01	1.08E+01	1.08E+01
216-T-15	1.20E+01	1.20E+01	1.20E+01	1.20E+01	1.20E+01	1.20E+01	1.20E+01	1.19E+01	1.08E+01	1.08E+01	1.08E+01
216-T-16	1.21E+01	1.20E+01	1.20E+01	1.20E+01	1.21E+01	1.20E+01	1.20E+01 1.20E+01	1.18E+01	1.08E+01	1.08E+01	1.08E+01
216-T-17	1.17E+01	1.17E+01	1.17E+01	1.17E+01	1.17E+01	1.17E+01	1.17E+01 1.17E+01	1.17E+01		1.07E+01	1.07E+01
216-T-18	4.23E+00	3.81E+00				3.79E+00	3.79E+00 3.79E+00	3.79E+00			2.99E+00
216-T-19	4.92E+02	4.91E+02		3.49E+02	3.50E+02	3.49E+02	3.49E+02	3.49E+02			2.43E+02
216-T-2	4.72E+00	4.71E+00			4.72E+00					5.77E+00	4.59E+00
216-T-20	4.44E-01	4.16E-01	4.11E-01	4.11E-01	4.12E-01	4.11E-01	4.11E-01	4.11E-01	3.88E-01	3.87E-01	3.32E-01
216-T-21	1.11E+01	1.05E+01	1.02E+01	1.02E+01	1.02E+01	1.02E+01	1.02E+01	1.02E+01	00+38E'6	9.35E+00	9.35E+00
216-T-22	1.01E+01	1.01E+01	1.01E+01	1.01E+01	1.01E+01	1.01E+01	1.01E+01 1.01E+01	1.01E+01	9.33E+00	9.30E+00	9.29E+00
216-T-23	1.02E+01	1.02E+01			1.02E+01	1.02E+01	1.02E+01	1.02E+01	9.36E+00		9.33E+00
216-T-24	1.01E+01			1.01E+01	1.01E+01	1.01E+01	1.01E+01		- 1		9.30E+00
216-T-25	8.15E+00	8.13E+00		8.13E+00			8.13E+00				7.36E+00
216-T-26	2.37E+01	2.36E+01	2.36E+01	2.14E+01		2.13E+01	2.13E+01			1.89E+01	1.64E+0
216-T-27	2.51E+01	2.50E+01	2.50E+01		2.51E+01	2.27E+01	2.27E+01	2.27E+01		1.91E+01	1.86E+01
216-T-28	6.61E+01	6.59E+01	6.59E+01		5.63E+01		5.61E+01		٠.	- 1	4.55E+0
216-T-29	1.65E-02	1.64E-02	1.64E-02	1.64E-02		1.64E-02		1.64E-02			1.31E-02
216-T-3	1.38E+01	1.38E+01	1.38E+01	1.38E+01		1.39E+01	1.42E+01	1.42E+01		1.83E+01	1.70E+01
216-T-32	2.03E+01			2.02E+01 2.02E+01			2.02E+01 2.02E+01 2.02E+01	2.02E+01	1	1.85E+01	1.85E+01
216-T-33	6.71E+00					5.81E+00	5.81E+00 5.81E+00			5.02E+00 5.01E+00	4.88E+00
216-T-34	6.12E+01		4.79E+01	4.79E+01		4.81E+01 4.79E+01 4.79E+01	4.79E+01		\rightarrow	3.92E+01 3.91E+01	3.87E+01
216-T-35	2.85E+01			2.66E+01		2.43E+01 2.42E+01 2.42E+01	2.42E+01			2.01E+01	1.97E+01
216-T-36	9.54E+00	9.51E+00		9.51E+00 9.51E+00	9.54E+00	9.07E+00			- 1		7.09E+00
216-T-4A	1.91E+04	1.90E+04	1.90E+04		1,90E+04		1.88E+04				1.37E+04
216-T-5	8.63E+00	8.60E+00	8.60E+00	8.60E+00	8.63E+00		8.60E+00 8.60E+00	8.60E+00	7.79E+00	7.77E+00	7.76E+00
216-T-6	7.64E+01	7.07E+01	7.05E+01	7.05E+01	7.07E+01	7.05E+01	7.05E+01 7.05E+01	7.05E+01	6.70E+01		6.67E+01
216-T-7	1.17E+02	1.16E+02	1.16E+02	1.16E+02		1.17E+02 1.16E+02	1.16E+02	1.16E+02	1.04E+02	1.03E+02	1.03E+02
216-T-8	1.58E+01	1.58E+01	1.58E+01	1.58E+01	1.58E+01	1.58E+01	1.58E+01	1.58E+01	1.59E+01	1.59E+01	1.59E+01
216-TY-201	5.84E-02	5.82E-02	5.82E-02	5.82E-02	5.84E-02	5.82E-02	5.48E-02	5.42E-02	4.36E-02	4.34E-02	4.28E-02
216-U-1%2	2.51E+03		2.50E+03	2.08E+03	1.92E+03	1.92E+03	1.92E+03	1.92E+03	1.25E+03	1.25E+03	1.23E+03
216-U-10	2.77E+05		2.30E+05	2.54E+05	3.06E+05	3.65E+05	3.69E+05	3.77E+05	3.41E+05	3.28E+05	2.53E+05

Site	1992	1993	1994	1995	1996	1997	1998	1999	2000	2001	2002
216-U-12	1.28E+03	8.66E+02	8.66E+02	7.79E+02		5.54E+02	5.54E+02	5.54E+02	3.91E+02	3.90E+02	3.63E+02
216-U-13	1.48E-01	1.47E-01	1.47E-01	1.47E-01	1.48E-01	1.54E-01	1.76E-01	1.76E-01		2.25E+00 2.24E+00	1.99E+00
216-U-14	2.99E+05	2.80E+05	2.23E+05		1.47E+05 1.02E+05	6.31E+04	5.96E+04	4.65E+04	3.22E+04	3.03E+04	2.00E+04
216-U-15	1.50E+00	1.49E+00	1.49E+00	1.49E+00	1.50E+00	1.49E+00	1.49E+00	1.49E+00	1.61E+00	1.61E+00	1.41E+00
216-U-16	5.21E+01	6.55E+01	6.55E+01	1.84E+03	3.84E+03	3.83E+03	3.83E+03	3.83E+03	9.37E+03	9.35E+03	8.43E+03
216-U-17	2.98E-05	4.50E+02	1.60E+03	7.12E+02	4.38E+02	3.07E+02	2.48E+02	2.01E+02	1.50E+02	1.31E+02	1.05E+02
216-U-3	5.56E+00	5.55E+00	5.55E+00	5.55E+00	5.56E+00	5.55E+00	5.55E+00	5.55E+00		4.57E+00 4.55E+00	3.98E+00
216-U-4	1.93E+00	1.92E+00	1.92E+00	1.92E+00	1.90E+00	1.83E+00	1.83E+00	1.83E+00	2.19E+00	2.19E+00	1.99E+00
216-U-4A	2.14E+00	2.09E+00	1.60E+00	1.60E+00	1.61E+00	1.61E+00 1.60E+00	1.60E+00	1.60E+00	1.22E+00	1.21E+00	1.20E+00
216-U-4B	1.10E-01	1.05E-01	1.05E-01	1.05E-01	1.05E-01	1.05E-01	1.05E-01	1.05E-01	7.78E-02	7.76E-02	6.79E-02
216-U-7	2.51E-02	2.50E-02	2.50E-02		2.51E-02			2.50E-02		1.97E-02	1.87E-02
216-U-8	7.95E+02	7.93E+02	7.93E+02		7.95E+02	7.93E+02	7.93E+02	7.93E+02			5.42E+02
216-W-LWC	2.26E+04	1.81E+04	1.85E+04		1.23E+04	1.69E+04 1.23E+04 1.17E+04 8.22E+03	8.22E+03				5.01E+03
216-Z-1%2	8.40E+01	8.33E+01			8.35E+01	8.35E+01 8.33E+01 8.33E+01	8.33E+01	8.33E+01	7.82E+01		7.01E+01
216-Z-10	3.10E+00	3.09E+00			3.10E+00		3.09E+00	3.09E+00	3.09E+00 4.05E+00		3.59E+00
216-Z-12	6.12E+02	6.10E+02	6.10E+02					6.10E+02			3.82E+02
216-Z-3	3.73E+02	3.72E+02	3.55E+02	3.19E+02	3.20E+02	3.19E+02		3.19E+02	2.68E+02	•	2.34E+02
216-Z-4	2.32E-01	2.32E-01	2.32E-01	2.32E-01	2.72E-01	2.87E-01	2.87E-01	2.87E-01	3.56E-01	3.55E-01	3.15E-01
216-Z-5	1.41E+02	1.41E+02	1.41E+02	1.41E+02	1.41E+02	1.38E+02			1.35E+02 1.21E+02 1.20E+02	1.20E+02	1.09E+02
216-Z-6	1.90E+00	1.90E+00	1.90E+00	1.90E+00	1.90E+00	1.90E+00	1.90E+00		1.90E+00 1.75E+00	1.75E+00	1.71E+00
216-Z-7	1.47E+02	1.47E+02	1.47E+02	1.47E+02	1.47E+02	1.47E+02		1.47E+02	1.47E+02 1.47E+02 1.06E+02	1.05E+02	9.35E+01
218-E-10	0.00E+00		0.00E+00	0.00E+00	0.00E+00	0.00E+00 0.00E+00 0.00E+00 0.00E+00 0.00E+00	0.00E+00	0.00E+00	_	_	_
218-E-Cores	1.83E-03	1.79E-03	1.76E-03	1.72E-03	1.70E-03	1.66E-03	1.63E-03	1.60E-03	1.58E-03	1.54E-03	1.51E-03
218-E-LLW	8.18E-03	8.01E-03	7.87E-03	7.72E-03	7.60E-03	7.45E-03	7.31E-03	7.18E-03	7.06E-03	6.92E-03	6.77E-03
218-W-3A	0.00E+00		0.00E+00	0.00E+00	0.00E+00	0.00E+00 0.00E+00 0.00E+00 0.00E+00 0.00E+00 0.00E+00 0.00E+00 0.00E+00	0.00E+00	0.00E+00	0.00E+00		0.00E+00
218-W-3AE	0.00E+00		0.00E+00	0.00E+00	0.00E+00	0.00E+00 0.00E+00 0.00E+00 0.00E+00 0.00E+00	0.00E+00	0.00E+00	0.00E+00 0.00E+00 0.00E+00	0.00E+00	0.00E+00
218-W-4B	0.00E+00		0.00E+00	0.00E+00	0.00E+00	0.00E+00 0.00E+00 0.00E+00 0.00E+00 0.00E+00 0.00E+00 0.00E+00 0.00E+00	0.00E+00	0.00E+00	0.00E+00	0.00E+00	
218-W-4C	0.00E+00		0.00E+00	0.00E+00	0.00E+00	0.00E+00 0.00E+00 0.00E+00 0.00E+00 0.00E+00 0.00E+00 0.00E+00 0.00E+00 0.00E+00	0.00E+00	0.00E+00	0.00E+00	0.00E+00	
218-W-5	0.00E+00		0.00E+00 0.00E+00	0.00E+00	0.00E+00	0.00E+00 0.00E+00 0.00E+00 0.00E+00 0.00E+00 0.00E+00 0.00E+00	0.00E+00	0.00E+00	0.00E+00	0.00E+00	
241-A-101	0.00E+00		0.00E+00 0.00E+00		0.00E+00	0.00E+00 0.00E+00 0.00E+00	0.00E+00	0.00E+00	0.00E+00 0.00E+00 0.00E+00	0.00E+00	
241-A-102	0.00E+00		0.00E+00 0.00E+00		0.00E+00 0.00E+00	0.00E+00	0.00E+00 0.00E+00 0.00E+00 0.00E+00	0.00E+00	0.00E+00	0.00E+00	
241-A-103	0.00E+00		0.00E+00 0.00E+00		0.00E+00	0.00E+00 0.00E+00 0.00E+00 0.00E+00 0.00E+00 0.00E+00 0.00E+00	0.00E+00	0.00E+00	0.00E+00	0.00E+00	0.00E+00
241-A-104	1.23E-05				1.23E-05 1.23E-05		1.23E-05 1.23E-05		1.23E-05 1.23E-05		1.66E-01
241-A-105	2.57E+00	2.65E+00	2.72E+00		2.76E+00 2.79E+00	2.79E+00	2.79E+00 2.79E+00	2.80E+00	2.80E+00 2.81E+00	2.80E+00	
241-A-106	0.00E+00	0.00E+00			0.00E+00	0.00E+00 0.00E+00 0.00E+00 0.00E+00 0.00E+00 0.00E+00 0.00E+00	0.00E+00	0.00E+00	0.00E+00		
241-AN-101	0.00E+00	0.00E+00	0.00E+00		0.00E+00	0.00E+00 0.00E+00 0.00E+00 0.00E+00 0.00E+00 0.00E+00	0.00E+00	0.00E+00	0.00E+00		
241-AN-102	0.00E+00		0.00E+00 0.00E+00		0.00E+00	0.00E+00 0.00E+00 0.00E+00 0.00E+00 0.00E+00 0.00E+00	0.00E+00	0.00E+00	0.00E+00	0.00E+00	0.00E+00
241-AN-103	0.00E+00	0.00E+00	0.00E+00		0.00E+00	0.00E+00 0.00E+00 0.00E+00 0.00E+00 0.00E+00 0.00E+00 0.00E+00	0.00E+00	0.00E+00	0.00E+00	0.00E+00	
241-AN-104	0.00E+00	0.00E+00	0.00E+00 0.00E+00		0.00E+00	0.00E+00 0.00E+00 0.00E+00 0.00E+00 0.00E+00 0.00E+00 0.00E+00	0.00E+00	0.00E+00	0.00E+00	0.00E+00	0.00E+00
241-AN-105	0.00E+00	0.00E+00	0.00E+00	0.00E+00	0.00E+00	0.00E+00 0.00E+00 0.00E+00 0.00E+00 0.00E+00 0.00E+00 0.00E+00	0.00E+00	0.00E+00	0.00E+00	0.00E+00	0.00E+00

Site	1992	1993	1994	1995	1996	1997	1998	1999	2000	2001	2002
241-AN-107	0.00E+00 0.00E+00	0.00E+00	0.00E+00	0.00E+00	0.00E+00	0.00E+00	0.00E+00 0.00E+00	0.00E+00	0.00E+00	0.00E+00 0.00E+00	0.00E+00
241-AP-101	0.00E+00	0.00E+00	0.00E+00	0.00E+00 0.00E+00 0.00E+00 0.00E+00 0.00E+00 0.00E+00 0.00E+00 0.00E+00 0.00E+00 0.00E+00	0.00E+00	0.00E+00	0.00E+00	0.00E+00	0.00E+00	0.00E+00	0.00E+00
241-AP-102	0.00E+00	0.00E+00		0.00E+00 0.00E+00			0.00E+00	0.00E+00	0.00E+00	0.00E+00 0.00E+00 0.00E+00 0.00E+00	0.00E+00
241-AP-103	0.00E+00	0.00E+00		0.00E+00 0.00E+00	0.00E+00		0.00E+00 0.00E+00 0.00E+00	0.00E+00	0.00E+00		
241-AP-104	0.00E+00	0.00E+00	0.00E+00	0.00E+00	0.00E+00	0.00E+00 0.00E+00	0.00E+00 0.00E+00	0.00E+00	0.00E+00	0.00E+00	
241-AP-105	0.00E+00	0.00E+00	0.00E+00		0.00E+00	0.00E+00 0.00E+00 0.00E+00 0.00E+00 0.00E+00 0.00E+00	0.00E+00	0.00E+00	0.00E+00	0.00E+00	0.00E+00
241-AP-106	0.00E+00	0.00E+00	0.00E+00	0.00E+00 0.00E+00 0.00E+00 0.00E+00 0.00E+00 0.00E+00 0.00E+00 0.00E+00 0.00E+00	0.00E+00	0.00E+00	0.00E+00	0.00E+00	0.00E+00	0.00E+00	0.00E+00
241-AP-107	0.00E+00	0.00E+00	0.00E+00	0.00E+00	0.00E+00 0.00E+00	0.00E+00		0.00E+00 0.00E+00	0.00E+00	0.00E+00	0.00E+00
241-AP-108	0.00E+00	0.00E+00		0.00E+00	0.00E+00 0.00E+00	0.00E+00	0.00E+00	0.00E+00 0.00E+00	0.00E+00	0.00E+00	0.00E+00
241-AW-101	0.00E+00	0.00E+00		0.00E+00 0.00E+00 0.00E+00 0.00E+00 0.00E+00 0.00E+00 0.00E+00 0.00E+00	0.00E+00	0.00E+00	0.00E+00	0.00E+00	0.00E+00	0.00E+00	0.00E+00
241-AW-102	0.00E+00	0.00E+00		0.00E+00 0.00E+00 0.00E+00 0.00E+00 0.00E+00 0.00E+00 0.00E+00	0.00E+00	0.00E+00	0.00E+00	0.00E+00	0.00E+00		0.00E+00
241-AW-103	0.00E+00	0.00E+00	0.00E+00	0.00E+00 0.00E+00 0.00E+00 0.00E+00 0.00E+00 0.00E+00 0.00E+00	0.00E+00	0.00E+00	0.00E+00	0.00E+00	0.00E+00		0.00E+00
241-AW-104	0.00E+00	0.00E+00		0.00E+00 0.00E+00 0.00E+00 0.00E+00 0.00E+00	0.00E+00	0.00E+00	0.00E+00	0.00E+00	0.00E+00 0.00E+00		0.00E+00
241-AW-105	0.00E+00	0.00E+00		0.00E+00 0.00E+00	0.00E+00	0.00E+00 0.00E+00 0.00E+00	0.00E+00	0.00E+00	0.00E+00 0.00E+00		0.00E+00
241-AW-106	0.00E+00	0.00E+00		0.00E+00 0.00E+00 0.00E+00 0.00E+00 0.00E+00	0.00E+00	0.00E+00	0.00E+00	0.00E+00	0.00E+00		
241-AX-101	0.00E+00	0.00E+00		0.00E+00 0.00E+00 0.00E+00 0.00E+00 0.00E+00 0.00E+00 0.00E+00	0.00E+00	0.00E+00	0.00E+00	0.00E+00	0.00E+00		
241-AX-102	0.00E+00	0.00E+00	0.00E+00	0.00E+00 0.00E+00 0.00E+00 0.00E+00 0.00E+00	0.00E+00	0.00E+00	0.00E+00	0.00E+00	0.00E+00		0.00E+00
241-AX-103	0.00E+00	0.00E+00	0.00E+00	0.00E+00 0.00E+00 0.00E+00 0.00E+00 0.00E+00 0.00E+00	0.00E+00	0.00E+00	0.00E+00	0.00E+00	0.00E+00		0.00E+00
241-AX-104	0.00E+00	0.00E+00	0.00E+00	0.00E+00 0.00E+00 0.00E+00 0.00E+00 0.00E+00 0.00E+00	0.00E+00	0.00E+00	0.00E+00		0.00E+00 0.00E+00	0.00E+00	0.00E+00
241-AY-101	0.00E+00	0.00E+00	0.00E+00	0.00E+00	0.00E+00	0.00E+00 0.00E+00 0.00E+00 0.00E+00	0.00E+00		0.00E+00 0.00E+00		
241-AY-102	0.00E+00	0.00E+00	0.00E+00		0.00E+00	0.00E+00 0.00E+00 0.00E+00 0.00E+00	0.00E+00		0.00E+00		
241-AZ-101	0.00E+00	0.00E+00		0.00E+00 0.00E+00 0.00E+00	0.00E+00	0.00E+00			0.00E+00 0.00E+00		
241-AZ-102	0.00E+00	0.00E+00	0.00E+00		0.00E+00 0.00E+00	0.00E+00	0.00E+00	0.00E+00	0.00E+00	0.00E+00	0.00E+00
241-B-101	8.37E-01	8.35E-01	8.35E-01	8.35E-01	8.37E-01	8.35E-01	8.35E-01	8.35E-01	8.37E-01	8.35E-01	8.33E-01
241-B-102	8.37E-01	8.35E-01	8.35E-01	8.35E-01	8.37E-01	8.35E-01	8.35E-01	8.35E-01	8.37E-01	8.35E-01	8.32E-01
241-B-103	8.37E-01	8.35E-01	8.35E-01	8.35E-01	8.37E-01	8.35E-01	8.35E-01	8.35E-01	8.37E-01	8.35E-01	8.33E-01
241-B-104	8.37E-01	8.35E-01	8.35E-01	8.35E-01	8.37E-01	8.35E-01	8.35E-01	8.35E-01	8.37E-01	8.35E-01	8.32E-01
241-B-105	8.37E-01	8.35E-01	8.35E-01	8.35E-01	8.37E-01	8.35E-01	8.35E-01	8.35E-01	8.37E-01	8.35E-01	8.33E-01
241-B-106	8.37E-01	8.34E-01	8.34E-01	8.34E-01	8.37E-01	8.34E-01	8.34E-01	8.34E-01	8.37E-01	8.34E-01	8.32E-01
241-B-107	8.37E-01	8.35E-01	8.35E-01	\perp	8.37E-01	8.35E-01	8.35E-01	8.35E-01	8.37E-01	8.35E-01	8.33E-01
241-B-108	8.38E-01	8.36E-01	8.36E-01	8.36E-01	8.38E-01	8.36E-01	8.36E-01	8.36E-01	8.38E-01	8.36E-01	8.33E-01
241-B-109	8.37E-01	8.35E-01	8.35E-01	8.35E-01	8.37E-01	8.35E-01	8.35E-01	8.35E-01	8.37E-01	8.35E-01	8.33E-01
241-B-110	8.37E-01	8.35E-01	8.35E-01	8.35E-01	8.37E-01	8.35E-01	8.35E-01	8.35E-01	8.37E-01	8.35E-01	8.32E-0
241-B-111	8.37E-01	8.35E-01	8.35E-01	8.35E-01	8.37E-01	8.35E-01	8.35E-01	8.35E-01	8.37E-01	8.35E-01	8.33E-01
241-B-112	8.38E-01	8.36E-01	8.36E-01		8.38E-01	8.36E-01	8.36E-01	8.36E-01		8.36E-01	8.33E-01
241-B-201	5.93E-02	5.92E-02	5.92E-02	5.92E-02	5.93E-02	5.92E-02	5.92E-02	5.92E-02		5.92E-02	5.90E-02
241-B-202	5.94E-02	5.93E-02	5.93E-02	5.93E-02	5.94E-02	5.93E-02	5.93E-02	5.93E-02		5.93E-02	5.91E-02
241-B-203	5.93E-02	5.91E-02	5.91E-02	5.91E-02	5.93E-02	5.91E-02	5.91E-02	5.91E-02	5.93E-02	5.91E-02	5.90E-02
241-B-204	5.93E-02	5.92E-02	5.92E-02	5.92E-02	5.93E-02	5.92E-02	5.92E-02	5.92E-02	5.93E-02	5.92E-02	5.90E-02
241-BX-101	8.37E-01	8.35F-01	8.35F-01	8 35F-01	8 37E-01	8 35F-01	8 35F-01	8.35F-01	8.37E-01	8.35E-01	8.33E-01
				_	2	_	0.00.0	0 1000			

•

Site	1992	1993	1994	1995	1996	1997	1998	1999	2000	2001	2002
241-BX-103	8.37E-01	8.35E-01	8.35E-01	8.35E-01	8.37E-01	8.35E-01	8.35E-01	8.35E-01	8.37E-01	8.35E-01	8.33E-01
241-BX-104	8.37E-01	8.35E-01	8.35E-01	8.35E-01	8.37E-01	8.35E-01	8.35E-01	8.35E-01	8.37E-01	8.35E-01	8.32E-0
241-BX-105	8.37E-01	8.35E-01	8.35E-01	8.35E-01	8.37E-01	8.35E-01	8.35E-01	8.35E-01	8.37E-01	8.35E-01	8.33E-0
241-BX-106	8.38E-01	8.35E-01	8.35E-01	8.35E-01	8.38E-01	8.35E-01	8.35E-01	8.35E-01	8.38E-01	8.35E-01	8.33E-01
241-BX-107	8.37E-01	8.35E-01	8.35E-01	8.35E-01	8.37E-01	8.35E-01	8.35E-01	8.35E-01	8.37E-01	8.35E-01	8.33E-01
241-BX-108	8.38E-01	8.36E-01	8.36E-01	8.36E-01	8.38E-01	8.36E-01	8.36E-01	8.36E-01	8.38E-01	8.36E-01	8.33E-01
241-BX-109	8.37E-01	8.35E-01	8.35E-01	8.35E-01	8.37E-01	8.35E-01	8.35E-01	8.35E-01	8.37E-01	8.35E-01	8.33E-01
241-BX-110	8.37E-01	8.35E-01	8.35E-01	8.35E-01	8.37E-01	8.35E-01	8.35E-01	8.35E-01	8.37E-01	8.35E-01	8.32E-01
241-BX-111	8.37E-01	8.35E-01	8.35E-01	8.35E-01	8.37E-01	8.35E-01	8.35E-01	8.35E-01	8.37E-01	8.35E-01	8.33E-01
241-BX-112	8.38E-01	8.35E-01	8.35E-01	8.35E-01	8.38E-01	8.35E-01	8.35E-01	8.35E-01	8.38E-01	8.35E-01	8.33E-01
241-BY-101	8.36E-01	8.34E-01	8.34E-01	8.34E-01	8.36E-01	8.34E-01	8.34E-01	8.34E-01	8.36E-01	8.34E-01	8.32E-01
241-BY-102	8.38E-01	8.35E-01	8.35E-01	8.35E-01	8.38E-01	8.35E-01	8.35E-01	8.35E-01	8.38E-01	8.35E-01	8.33E-01
241-BY-103	8.37E-01	8.35E-01	8.35E-01	8.35E-01	8.37E-01	8.35E-01	8.35E-01	8.35E-01	8.37E-01	8.35E-01	8.32E-0
241-BY-104	8.36E-01	8.34E-01	8.34E-01	8.34E-01	8.36E-01	8.34E-01	8.34E-01	8.34E-01	8.36E-01	8.34E-01	8.32E-01
241-BY-105	8.38E-01	8.35E-01	8.35E-01	8.35E-01	8.38E-01	8.35E-01	8.35E-01	8.35E-01	8.38E-01	8.35E-01	8.33E-01
241-BY-106	8.37E-01	8.35E-01	8.35E-01	8.35E-01	8.37E-01	8.35E-01	8.35E-01	8.35E-01	8.37E-01	8.35E-01	8.32E-01
241-BY-107	8.36E-01	8.34E-01	8.34E-01	8.34E-01	8.36E-01	8.34E-01	8.34E-01	8.34E-01	8.36E-01	8.34E-01	8.32E-01
241-BY-108	8.38E-01	8.36E-01	8.36E-01	8.36E-01	8.38E-01	8.36E-01	8.36E-01	8.36E-01	8.38E-01	8.36E-01	8.33E-01
241-BY-109	8.37E-01	8.35E-01	8.35E-01	8.35E-01	8.37E-01	8.35E-01	8.35E-01	8.35E-01	8.37E-01	8.35E-01	8.33E-01
241-BY-110	8.37E-01	8.34E-01	8.34E-01	8.34E-01	8.37E-01	8.34E-01	8.34E-01	8.34E-01	8.37E-01	8.34E-01	8.32E-01
241-BY-111	8.37E-01	8.35E-01	8.35E-01	8.35E-01	8.37E-01	8.35E-01	8.35E-01	8.35E-01	8.37E-01	8.35E-01	8.32E-01
241-BY-112	8.37E-01	8.35E-01	8.35E-01	8.35E-01	8.37E-01	8.35E-01	8.35E-01	8.35E-01	8.37E-01	8.35E-01	8.33E-0
241-C-101	1.17E-04	1.17E-04	1.17E-04	1.17E-04	1.17E-04	1.17E-04	2.28E-03	1.98E-01	6.22E-01	8.00E-01	8.32E-0
241-C-102	1.17E-04	1.17E-04	1.17E-04	1.17E-04	1.17E-04	1.17E-04	2.28E-03	1.98E-01	6.23E-01	8.00E-01	8.33E-01
241-C-103	1.17E-04	1.17E-04	1.17E-04	1.17E-04	1.17E-04	1.17E-04	2.28E-03	1.98E-01	6.23E-01	8.00E-01	8.32E-0
241-C-104	1.17E-04	1.17E-04	1.17E-04	1.17E-04	1.17E-04	1.17E-04	2.27E-03	1.98E-01	6.22E-01	8.00E-01	8.32E-0
241-C-105	1.88E-04	1.88E-04	4.12E-02	4.11E-01	7.43E-01	8.25E-01	8.38E-01	8.40E-01	8.43E-01	8.40E-01	8.38E-0
241-C-106	1.04E-04	1.04E-04	1.04E-04	1.04E-04	1.04E-04	1.04E-04	1.04E-04	1.81E-03	1.98E-01	6.23E-01	7.99E-01
241-C-107	1.17E-04	1.17E-04	1.17E-04	1.17E-04	1.17E-04	1.17E-04	2.27E-03	1.98E-01	6.22E-01	7.99E-01	8.32E-0
241-C-108	1.04E-04	1.04E-04	1.04E-04	1.04E-04	1.04E-04	1.04E-04	1.04E-04	1.81E-03	1.98E-01	6.23E-01	7.98E-01
241-C-109	1.05E-04	1.05E-04	1.05E-04	1.05E-04	1.05E-04	1.05E-04	1.05E-04	1.05E-04	2.32E-03	1.99E-01	6.22E-0
241-C-110	1.17E-04	1.17E-04	1.17E-04	1.17E-04	1.17E-04	1.17E-04	2.27E-03	1.98E-01	6.22E-01	7.99E-01	8.32E-01
241-C-111	1.17E-04	1.17E-04	1.17E-04	1.17E-04	1.17E-04	1.17E-04	2.28E-03	1.98E-01	6.22E-01	8.00E-01	8.32E-0
241-C-112	1.17E-04	1.17E-04	1.17E-04	1.17E-04	1.17E-04	1.17E-04	2.28E-03	1.98E-01	6.23E-01	8.00E-01	8.33E-01
241-C-201	7.42E-06	7.40E-06	7.40E-06	7.40E-06	7.42E-06	7.40E-06	7.40E-06	1.28E-04	1.41E-02	4.42E-02	5.67E-02
241-C-202	7.41E-06	7.39E-06	7.39E-06	7.39E-06	7.41E-06	7.39E-06	7.39E-06	1.28E-04	1.41E-02	4.42E-02	5.67E-02
241-C-203	7.41E-06	7.39E-06	7.39E-06	7.39E-06	7.41E-06	7.39E-06	7.39E-06	1.28E-04	1.41E-02	4.42E-02	5.66E-02
241-C-204	7.46E-06	7.44E-06	7.44E-06	7.44E-06	7.46E-06	7.44E-06	7.44E-06	7.44E-06	1.64E-04	1.41E-02	4.40E-02
241-S-101	1.78E-08	1.77E-08	1.77E-08	1.77E-08	2.69E-07	8.47E-06	5.19E-05	3.10E-04	1.89E-03	1.08E-02	5.29E-02
241-S-102	1.79E-08	1.78E-08	1.78E-08	1.78E-08	2.70E-07	8.50E-06	5.21E-05	3.11E-04	1.90E-03	1.08E-02	5.32E-02
007 0 770											


Site	1992	1993	1994	1995	1996	1997	1998	1999	2000	2001	2002
241-S-104	3.02E+00	2.96E+00	2.92E+00	2.89E+00	2.88E+00	2.85E+00	2.84E+00	2.83E+00	2.83E+00	2.82E+00	2.81E+00
241-S-105	1.78E-08	1.77E-08	1.77E-08	1.77E-08	2.69E-07	8.47E-06	5.19E-05	3.10E-04	1.89E-03	1.08E-02	5.29E-02
241-S-106	1.77E-08	1.77E-08	1.77E-08	1.77E-08	2.68E-07	8.44E-06	5.17E-05	3.09E-04	1.89E-03	1.08E-02	5.27E-02
241-S-107	1.62E-08	1.61E-08	1.61E-08	2.37E-07	7.96E-06	4.92E-05	3.00E-04	1.79E-03	1.05E-02	5.25E-02	1.90E-01
241-S-108	1.62E-08	1.61E-08	1.61E-08	2.37E-07	7.96E-06	4.92E-05	3.00E-04	1.79E-03	1.05E-02	5.25E-02	1.90E-01
241-S-109	1.62E-08	1.62E-08	1.62E-08	2.38E-07	7.98E-06	4.93E-05	3.01E-04	1.80E-03	1.06E-02	5.27E-02	1.91E-01
241-S-110	1.67E-08	1.67E-08	1.67E-08	2.45E-07	8.22E-06	5.08E-05	3.10E-04	1.85E-03	1.09E-02	5.42E-02	1.96E-01
241-S-111	1.59E-08	1.58E-08	1.58E-08	2.33E-07	7.80E-06	4.82E-05	2.94E-04	1.76E-03	1.03E-02	5.15E-02	1.86E-01
241-S-112	1.63E-08	1.63E-08	1.63E-08	2.40E-07	8.04E-06	4.97E-05	3.03E-04	1.81E-03	1.06E-02	5.31E-02	1.93E-01
241-SX-101	2.10E-08	2.10E-08	2.10E-08	2.10E-08	2.10E-08	3.12E-07	9.88E-06	5.94E-05	3.63E-04	2.16E-03	1.21E-02
241-SX-102	1.98E-08	1.98E-08	1.98E-08	1.98E-08	1.98E-08	2.94E-07	9.33E-06	5.60E-05	3.43E-04	2.04E-03	1.14E-02
241-SX-103	1.98E-08	1.98E-08	1.98E-08	1.98E-08	1.98E-08	2.94E-07	9.33E-06	5.60E-05		2.04E-03	1.14E-02
241-SX-104	1.64E-08	1.63E-08	1.63E-08	1.63E-08	1.64E-08	1.63E-08	2.69E-07	8.15E-06	5,13E-05	3.12E-04	1.86E-03
241-SX-105	1.65E-08	1.65E-08	1.65E-08	1.65E-08	1.65E-08	1.65E-08	2.71E-07	8.23E-06	5.18E-05	3.15E-04	1.88E-03
241-SX-106	2.08E-08	2.07E-08	2.07E-08	2.07E-08	2.08E-08	3.08E-07	9.77E-06	5.87E-05	3.59E-04	2.13E-03	1.20E-02
241-SX-107	1.83E+00	1.80E+00	1.79E+00	1.78E+00	1.78E+00	1.77E+00	1.76E+00	1.76E+00	1.76E+00	1.76E+00	1.75E+00
241-SX-108	4.47E+00	4.37E+00	4.37E+00 4.30E+00	4.24E+00	4.24E+00 4.21E+00	4.17E+00	4.14E+00	4.13E+00	4.13E+00	4.11E+00	4.09E+00
241-SX-109	4.74E-05	3.04E-04	1.91E-03	1.12E-02	5.71E-02	2.05E-01	4.65E-01	7.06E-01	8.45E-01	9.02E-01	9.22E-01
241-SX-110	4.66E-11	4.65E-11	4.65E-11	4.65E-11	4.66E-11	4.65E-11	4.65E-11	4.65E-11	4.66E-11	4.65E-11	4.63E-11
241-SX-111	9.75E-06	6.00E-05	3.65E-04	2.16E-03	1.25E-02	6.08E-02	2.12E-01	4.70E-01	7.08E-01	8.40E-01	8.96E-01
241-SX-112	1.56E-08	1.56E-08	1.56E-08	1.56E-08	1.56E-08	1.56E-08	1.56E-08	2.45E-07	8.02E-06	4.94E-05	2.96E-04
241-SX-113	1.78E+00	1.77E+00	1.76E+00	1.76E+00	1.77E+00	1.76E+00	1.76E+00	1.76E+00		1.76E+00	1.75E+00
241-SX-114	3.15E-11	3.14E-11	3.14E-11	3.14E-11	3.15E-11	3.14E-11	3.14E-11	3.14E-11	1.23E-06	8.54E-06	5.13E-05
241-SX-115	6.65E+00	6.52E+00		6.37E+00	6.34E+00	6.28E+00	6.25E+00	6.23E+00	6.44E+00 6.37E+00 6.34E+00 6.28E+00 6.25E+00 6.23E+00 6.24E+00	6.21E+00	6.19E+00
241-SY-101	0.00E+00	0.00E+00	0.00E+00	0.00E+00	0.00E+00	0.00E+00	0.00E+00	0.00E+00	0.00E+00 0.00E+00 0.00E+00 0.00E+00 0.00E+00 0.00E+00 0.00E+00	0.00E+00	0.00E+00
241-SY-102	0.00E+00	0.00E+00	0.00E+00	0.00E+00	0.00E+00 0.00E+00 0.00E+00 0.00E+00 0.00E+00	0.00E+00	0.00E+00	0.00E+00	0.00E+00 0.00E+00	0.00E+00	0,00E+00
241-SY-103	0.00E+00	0.00E+00	0.00E+00	0.00E+00	0.00E+00 0.00E+00 0.00E+00	0.00E+00	0.00E+00	0.00E+00	0.00E+00	0.00E+00	0.00E+00
241-T-101	3.52E-02	2.42E-02	1.64E-02	1.09E-02	7.09E-03	4.51E-03	2.83E-03	1.75E-03	1.07E-03	6.41E-04	3.80E-04
241-T-102	7.23E-01	7.74E-01	7.95E-01	8.04E-01	8.09E-01	8.08E-01	8.08E-01	8.08E-01	8.11E-01	8.09E-01	8.06E-01
241-T-103	9.97E-01	9.52E-01	9.18E-01	8.91E-01	8.72E-01	8.53E-01	8.40E-01	8.31E-01	8.26E-01	8.19E-01	8.14E-01
241-T-104	6.04E-01	7.22E-01	7.75E-01	7.97E-01	8.07E-01	8.08E-01	8.09E-01	8.10E-01	8.12E-01	8.10E-01	8.08E-01
241-T-105	6.03E-01	7.21E-01	7.75E-01	7.96E-01	8.06E-01	8.07E-01	8.09E-01	8.09E-01		8.09E-01	8.07E-01
241-T-106	5.86E+00	5.65E+00	5.51E+00	5.39E+00	5.32E+00	5.24E+00	5.20E+00	5.16E+00	5.15E+00	5.13E+00	5.10E+00
241-T-107	4.02E-16	4.01E-16	4.01E-16	4.01E-16	4.02E-16	4.01E-16	4.01E-16	4.01E-16	4.02E-16	4.01E-16	4.00E-16
241-T-108	7.24E-01	7.75E-01	7.96E-01	8.04E-01	8.09E-01	8.08E-01	8.09E-01	8.09E-01	8.11E-01	8.09E-01	8.07E-01
241-T-109	7.24E-01	7.75E-01	7.97E-01	8.05E-01	8.10E-01	8.09E-01	8.09E-01	8.10E-01	8.12E-01	8.10E-01	8.07E-01
241-T-110	4.02E-16	4.01E-16	4.01E-16	4.01E-16	4.02E-16	4.01E-16	4.01E-16	4.01E-16	4.02E-16	4.01E-16	4.00E-16
241-T-111	7.24E-01	7.75E-01	7.97E-01	8.05E-01	8.10E-01	8.09E-01	8.09E-01	8.10E-01	8.12E-01	8.10E-01	8.08E-01
241-T-112	6.03E-01	7.21E-01	7.75E-01	7.96E-01	8.06E-01	8.07E-01	8.08E-01	8.09E-01	8.11E-01	8.09E-01	8.07E-01
241-T-201	2.13E-05	1.25E-04	7.11E-04	3.46E-03	1.24E-02	2.81E-02	4.27E-02	5.12E-02	5.51E-02	5.64E-02	5.68E-02
									The second secon		1

Site	1992	1993	1994	1995	1996	1997	1998	1999	2000	2001	2002
241-T-203	2.12E-05	1.25E-04	7.10E-04	3.46E-03	1.24E-02	2.80E-02	4.26E-02	5.11E-02	5.50E-02	5.63E-02	5.67E-02
241-T-204	2.12E-05	1.25E-04	7.10E-04	3.46E-03	1.24E-02	2.80E-02	4.26E-02	5.11E-02	5.50E-02	5.63E-02	5.67E-02
241-TX-101	5.01E-02	1.76E-01	3.96E-01	6.02E-01	7.24E-01	7.75E-01	7.96E-01	8.04E-01	8.10E-01	8.09E-01	8.07E-01
241-TX-102	1.05E-02	5.06E-02	1.77E-01	3.96E-01	6.03E-01	7.21E-01	7.75E-01	7.96E-01	8.06E-01	8.07E-01	8.06E-01
241-TX-103	1.05E-02	5.06E-02	1.77E-01	3.96E-01	6.04E-01	7.22E-01	7.75E-01	7.96E-01	8.07E-01	8.08E-01	8.07E-01
241-TX-104	1.05E-02	5.06E-02	1.77E-01	3.96E-01	6.04E-01	7.22E-01	7.75E-01	7.96E-01	8.07E-01	8.08E-01	8.07E-01
241-TX-105	3.00E-04	1.77E-03	1.00E-02	4.89E-02	1.76E-01	3.97E-01	6.03E-01	7.23E-01	7.78E-01	7.97E-01	8.03E-01
241-TX-106	3.01E-04	1.77E-03	1.01E-02	4.89E-02	1.76E-01	3.96E-01	6.03E-01	7.22E-01	7.77E-01	7.96E-01	8.01E-01
241-TX-107	1.16E+00	1.08E+00	1.02E+00	9.75E-01	9.37E-01	9.03E-01	8.78E-01	8.58E-01	8.46E-01	8.33E-01	8.23E-01
241-TX-108	3.00E-04	1.77E-03	1.00E-02	4.89E-02	1.76E-01	3.96E-01	6.03E-01	7.22E-01	7.77E-01	7.96E-01	8.02E-01
241-TX-109	5.01E-02	1.76E-01	3.96E-01	6.01E-01	7.24E-01	7.75E-01	7.96E-01	8.04E-01	8.09E-01	8.08E-01	8.07E-01
241-TX-110	5.01E-02	1.76E-01	3.96E-01	6.02E-01	7.24E-01	7.76E-01	7.97E-01	8.05E-01	8.10E-01	8.09E-01	8.07E-01
241-TX-111	1.05E-02	5.06E-02	1.77E-01	3.96E-01	6.03E-01	7.21E-01	7.75E-01	7.96E-01	8.06E-01	8.07E-01	8.06E-01
241-TX-112	1.05E-02	5.05E-02	1.76E-01	3.95E-01	6.03E-01	7.21E-01	7.74E-01	7.95E-01	8.06E-01	8.07E-01	8.06E-01
241-TX-113	3.00E-04	1.77E-03	1.00E-02	4.89E-02	1.76E-01	3.96E-01	6.03E-01	7.23E-01	7.78E-01	7.97E-01	8.02E-01
241-TX-114	3.00E-04	1.77E-03	1.00E-02	4.89E-02	1.76E-01	3.96E-01	6.03E-01	7.22E-01	7.78E-01	7.96E-01	8.02E-01
241-TX-115	3.00E-04	1.77E-03	1.00E-02	4.89E-02	1.76E-01	3.97E-01	6.03E-01	7.23E-01	7.78E-01	7.97E-01	8.03E-01
241-TX-116	3.00E-04	1.77E-03	1.00E-02	4.89E-02	1.76E-01	3.97E-01	6.03E-01	7.23E-01	7.78E-01	7.97E-01	8.03E-01
241-TX-117	3.00E-04	1.77E-03	1.00E-02	4.89E-02	1.75E-01	3.96E-01	6.02E-01	7.22E-01	7.77E-01	7.96E-01	8.02E-01
241-TX-118	3.00E-04	1.77E-03	1.00E-02	4.89E-02	1.76E-01	3.96E-01	6.03E-01	7.22E-01	7.77E-01	7.96E-01	8.02E-01
241-TY-101	5.34E-05	3.12E-04	1.83E-03	1.02E-02	5.01E-02	1.76E-01	3.96E-01	6.01E-01	7.23E-01	7.74E-01	7.93E-01
241-TY-102	5.34E-05	3.12E-04	1.83E-03	1.02E-02	5.01E-02	1.76E-01	3.96E-01	6.01E-01	7.23E-01	7.74E-01	7.93E-01
241-TY-103	8.92E-01	8.68E-01	8.52E-01	8.40E-01	8.33E-01	8.24E-01	8.19E-01	8.16E-01	8.16E-01	8.12E-01	8.09E-01
241-TY-104	5.11E-01	6.73E-01	7.54E-01	7.88E-01	8.03E-01	8.06E-01	8.08E-01	8.09E-01	8.11E-01	8.09E-01	8.07E-01
241-TY-105	1.56E+00	1.56E+00	1.56E+00	1.56E+00	1.57E+00	1.56E+00	1.56E+00	1.56E+00	1.57E+00	1.56E+00	1.56E+00
241-TY-106	8.78E-01	8.76E-01	8.76E-01	8.76E-01	8.78E-01	8.76E-01	8.76E-01	8.76E-01	8.78E-01	8.76E-01	8.73E-01
241-U-101	3.29E-04	1.96E-03	1.11E-02	5.43E-02	1.97E-01	4.50E-01	6.94E-01	8.39E-01	9.06E-01	9.29E-01	9.36E-01
241-U-102	3.39E-04	2.01E-03	1.14E-02	5.59E-02	2.02E-01	4.64E-01	7.15E-01	8.63E-01	9.33E-01	9.56E-01	9.64E-01
241-U-103	5.22E-05	3.18E-04	1.92E-03	1.10E-02	5.58E-02	2.03E-01	4.71E-01	7.27E-01	8.81E-01	9.46E-01	9.69E-01
241-U-104	5.89E+00	5.86E+00	5.86E+00	5.86E+00	5.87E+00		5.85E+00	5.85E+00	5.87E+00	5.85E+00	5.84E+00
241-U-105	5.17E-05	3.15E-04	1.90E-03	1.09E-02	5.53E-02	2.01E-01	4.66E-01	7.20E-01	8.73E-01	9.37E-01	9.60E-01
241-U-106	8.39E-06	5.21E-05	3.18E-04	1.90E-03	1.12E-02	5.56E-02	2.03E-01	4.70E-01	7.30E-01	8.79E-01	9.43E-01
241-U-107	7.89E-06	4.90E-05	2.99E-04	1.79E-03	1.05E-02	5.23E-02	1.91E-01	4.42E-01	6.86E-01	8.26E-01	8.87E-01
241-U-108	2.67E-07	8.59E-06	5.29E-05	3.16E-04	1.93E-03	1.10E-02	5.44E-02	1.96E-01	4.56E-01	7.01E-01	8.45E-01
241-U-109	2.71E-07	8.71E-06	5.36E-05	3.20E-04	1.95E-03	1.11E-02	5.52E-02	1.99E-01	4.62E-01	7.10E-01	8.56E-01
241-U-110	1.43E+00	1.35E+00	1.28E+00	1.22E+00	1.17E+00	1.12E+00	1.08E+00	1.05E+00	1.03E+00	1.00E+00	9.81E-01
241-U-111	5.07E-05	3.09E-04	1.87E-03	1.07E-02	5.42E-02	1.97E-01	4.57E-01	7.07E-01	8.56E-01	9.19E-01	9.42E-01
241-U-112	1.13E+00	1.09E+00	1.07E+00	1.05E+00	1.04E+00	1.02E+00	1.01E+00	1.00E+00	1.00E+00	9.95E-01	9.89E-01
241-U-201	1.75E-09	1.75E-09	1.75E-09	1.75E-09	1.75E-09	1.75E-09	1.75E-09	2.74E-08	8.98E-07	5.53E-06	3.32E-05
241-U-202	1.73E-09	1.72E-09	1.72E-09	1.72E-09	1.73E-09	1.72E-09	1.72E-09	2.70E-08	8.84E-07	5.44E-06	3.27E-05
241-11-203	1 735 00	4 72 00	4 72 1 00	100	Lon	1	LCT	0010			

Site	1992	<u>i</u>	1994	1995	1996	1997	1998	1999	2000	2001	2002
241-U-204	2.00E-09	2.00E-09	2.00E-09	2.00E-09	2.00E-09	2.97E-08	9.41E-07	5.66E-06	3.46E-05	2.06E-04	1.15E-03
300-224	6.13E+01	3.25E+01	3.25E+01	3.25E+01 2.49E+01	1.69E+01	1.68E+01	1.68E+01	1.63E+01	1.03E+01	1.03E+01	9.79E+00
316-1	1.55E+03	1.55E+03	1.55E+03	1.55E+03 1.55E+03 1.55E+03 1.55E+03	1.55E+03	1.55E+03	1.15E+03	1.10E+03	8.99E+02	7.87E+02	5.38E+02
316-2	3.85E+03	3.84E+03		3.84E+03 3.84E+03 3.85E+03	3.85E+03	3.64E+03	3.55E+03	3.46E+03	3.31E+03	3.19E+03	2.72E+03
316-3	1.59E+02	1.59E+02	1.59E+02	1.59E+02 1.52E+02 1.50E+02	1.50E+02	1.49E+02	1.49E+02	1.49E+02 1.49E+02	1.44E+02	1.43E+02	1.33E+02
316-5	1.80E+04	1.80E+04	1.61E+04	1.61E+04 1.21E+04 1.22E+04	1.22E+04	1.21E+04	1.13E+04	1.21E+04 1.13E+04 1.00E+04 8.98E+03	8.98E+03	8.20E+03	6.55E+03
600-148	0.00E+00	0.00E+00 0.00E+00 0.00E+00 0.00E+00 0.00E+00 0.00E+00 0.00E+00 0.00E+00 0.00E+00 0.00E+00 0.00E+00	0.00E+00	0.00E+00	0.00E+00	0.00E+00	0.00E+00	0.00E+00	0.00E+00	0.00E+00	0.00E+00
600-211	4.24E-09	4.23E-09		4.23E-09 4.23E-09 4.24E-09 9.82E+03 1.02E+05 4.19E+04 1.46E+04 7.95E+03	4.24E-09	9.82E+03	1.02E+05	4.19E+04	1.46E+04	7.95E+03	4.98E+03
618-11	1.40E+03	1.39E+03	1.39E+03	1.39E+03 1.39E+03 1.40E+03 1.39E+03 1.39E+03 1.39E+03 1.40E+03	1.40E+03	1.39E+03	1.39E+03	1.39E+03	1.40E+03	1.39E+03	1.39E+03
GTF	0.00E+00	0.00E+00 0.00E+00		0.00E+00 0.00E+00 0.00E+00 0.00E+00 0.00E+00 0.00E+00 0.00E+00 0.00E+00	0.00E+00	0.00E+00	0.00E+00	0.00E+00	0.00E+00	0.00E+00	0.00E+00
GTFL	0.00E+00	0.00E+00 0.00E+00		0.00E+00 0.00E+00 0.00E+00 0.00E+00 0.00E+00 0.00E+00	0.00E+00	0.00E+00	0.00E+00	0.00E+00	0.00E+00	0.00E+00 0.00E+00	0.00E+00
LAW-liquid	0.00E+00	0.00E+00 0.00E+00		0.00E+00 0.00E+00 0.00E+00 0.00E+00 0.00E+00 0.00E+00 0.00E+00	0.00E+00	0.00E+00	0.00E+00	0.00E+00	0.00E+00	0.00E+00	0.00E+00
RMWSF	0.00E+00	0.00E+00 0.00E+00 0.00E+00 0.00E+00 0.00E+00 0.00E+00 0.00E+00 0.00E+00 0.00E+00 0.00E+00 0.00E+00	0.00E+00	0.00E+00	0.00E+00	0.00E+00	0.00E+00	0.00E+00	0.00E+00	0.00E+00	0.00E+00
UPR-100-N-1	2.88E+01	2.87E+01	2.87E+01	2.87E+01 2.88E+01 2.88E+01 2.88E+01 2.88E+01 2.89E+01	2.88E+01	2.88E+01	2.88E+01	2.88E+01	2.89E+01	2.88E+01	2.73E+01
JPR-100-N-25	1.58E-02	1.58E-02	1.58E-02	1.58E-02	1.57E-02	1.56E-02	1.56E-02	1.56E-02	1.55E-02	1.55E-02	1.45E-02
UPR-100-N-30	3.63E+00			3.62E+00 3.62E+00 3.63E+00 3.61E+00	3.63E+00	3.61E+00	3.61E+00	3.61E+00	3.62E+00	3.61E+00	2.95E+00
UPR-100-N-5	6.20E-02	6.18E-02	6.18E-02	6.16E-02	6.15E-02	6.14E-02	6.14E-02	6.14E-02	6.14E-02	6.13E-02	5.58E-02
JPR-200-E-1	1.89E-02	1.88E-02	1.88E-02	1.88E-02	1.89E-02	1.88E-02	1.88E-02	1.88E-02	1.67E-02	1.67E-02	1.02E-02
JPR-200-E-105	6.11E-01	6.10E-01	6.10E-01	5.99E-01	5.57E-01	5.56E-01	5.56E-01	5.56E-01	4.80E-01	4.78E-01	2.56E-01
UPR-200-E-107	4.33E-05	4.32E-05	4.32E-05	4.32E-05	4.33E-05	4.32E-05	4.32E-05	4.32E-05	7.23E-03	9.62E-03	7.47E-03
JPR-200-E-108	2.61E-05	2.60E-05	2.60E-05	2.60E-05	2.61E-05	2.60E-05	2.60E-05	2.60E-05	1.93E-03	1.93E-03	1.27E-03
UPR-200-E-109	1.12E-07	1.12E-07	1.12E-07	1.12E-07	1.12E-07	1.12E-07	1.12E-07	1.12E-07	5.74E-06	1.20E-05	7.67E-06
UPR-200-E-110	3.70E-02	3.69E-02		3.51E-02	3.51E-02 3.25E-02	3.24E-02	3.24E-02	3.24E-02	2.63E-02	2.63E-02	2.26E-02
UPR-200-E-114	0.00E+00	0.00E+00		0.00E+00 0.00E+00 0.00E+00 0.00E+00 0.00E+00 0.00E+00 0.00E+00	0.00E+00	0.00E+00	0.00E+00	0.00E+00	0.00E+00	0.00E+00	0.00E+00
UPR-200-E-115	0.00E+00	0.00E+00 0.00E+00 0.00E+00 0.00E+00 0.00E+00 0.00E+00 0.00E+00 0.00E+00 0.00E+00	0.00E+00	0.00E+00	0.00E+00	0.00E+00	0.00E+00	0.00E+00	0.00E+00	0.00E+00	0.00E+00
JPR-200-E-116	1.24E-06	1.23E-06	1.23E-06	1.23E-06 1.23E-06 1.24E-06	1.24E-06	1.23E-06	1.23E-06	1.25E-06	3.38E-05	3.37E-05	2.08E-05
JPR-200-E-117	0.00E+00	0.00E+00 0.00E+00 0.00E+00 0.00E+00 0.00E+00 0.00E+00 0.00E+00 0.00E+00 0.00E+00 0.00E+00 0.00E+00	0.00E+00	0.00E+00	0.00E+00	0.00E+00	0.00E+00	0.00E+00	0.00E+00	0.00E+00	0.00E+00
JPR-200-E-119	0.00E+00	0.00E+00 0.00E+00 0.00E+00 0.00E+00 0.00E+00 0.00E+00 0.00E+00 0.00E+00 0.00E+00 0.00E+00 0.00E+00	0.00E+00	0.00E+00	0.00E+00	0.00E+00	0.00E+00	0.00E+00	0.00E+00	0.00E+00	0.00E+00
JPR-200-E-133	4.87E-02	4.86E-02	4.86E-02	4.86E-02	4.59E-02	3.97E-02	3.97E-02	3.97E-02 3.97E-02 3.97E-02 2.92E-02	2.92E-02	2.92E-02	2.81E-02
JPR-200-E-141	0.00E+00	0.00E+00 0.00E+00 0.00E+00 0.00E+00	0.00E+00	0.00E+00	0.00E+00 0.00E+00 0.00E+00 0.00E+00 0.00E+00 0.00E+00	0.00E+00	0.00E+00	0.00E+00	0.00E+00	0.00E+00	0.00E+00
JPR-200-E-145	0.00E+00		0.00E+00	0.00E+00	0.00E+00	0.00E+00	0.00E+00	0.00E+00	0.00E+00	0.00E+00	0.00E+00
JPR-200-E-21	5.18E-02	5.16E-02	5.16E-02	5.16E-02 5.16E-02 5.18E-02	5.18E-02	5.16E-02 5.16E-02 5.16E-02	5.16E-02	5.16E-02	4.69E-02	4.67E-02	4.26E-02
JPR-200-E-26	0.00E+00	0.00E+00 0.00E+00 0.00E+00 0.00E+00 0.00E+00 0.00E+00 0.00E+00 0.00E+00 0.00E+00	0.00E+00	0.00E+00	0.00E+00	0.00E+00	0.00E+00	0.00E+00	0.00E+00	0.00E+00	0.00E+00
UPR-200-E-3	1.16E-03	1.16E-03	1.16E-03	1.16E-03	1.16E-03	1.16E-03	1.16E-03	1.16E-03	8.45E-03	8.43E-03	5.91E-03
UPR-200-E-38	3.33E-02	3.32E-02	3.32E-02	3.32E-02	3.33E-02	3.32E-02	3.32E-02	3.32E-02	2.24E-02	2.24E-02	1.92E-02
UPR-200-E-42	0.00E+00	0.00E+00 0.00E+00 0.00E+00 0.00E+00	0.00E+00	0.00E+00	0.00E+00	0.00E+00 0.00E+00		0.00E+00 0.00E+00 0.00E+00	0.00E+00	0.00E+00	0.00E+00
JPR-200-E-6	8.17E-02	8.14E-02	8.14E-02	8.14E-02	8.17E-02	8.15E-02	8.15E-02	8.15E-02	8.17E-02	8.15E-02	7.04E-02
UPR-200-E-7	5.85E-02	5.83E-02	5.83E-02	5.83E-02	5.85E-02	5.83E-02	5.83E-02	5.83E-02	4.72E-02	4.71E-02	2.55E-02
UPR-200-E-73	6.55E-06	6.53E-06	9.34E-06	1.13E-05	1.13E-05	1.13E-05	1.13E-05	1.13E-05	4.26E-04	4.25E-04	2.95E-04
JPR-200-E-74	6.34E-05	6.32E-05	6.32E-05	6.32F-05	6.34F-05	6 32F-05	6 32F-05	6.32F-05	5.89F-03	5 87E-03	3 97F-03
					000			1	1		-

Site	1992	1993	1994	1995	1996	1997	1998	1999	2000	2001	2002
UPR-200-E-77	1.74E-04	1.73E-04	1.73E-04	1.73E-04	1.74E-04	1.98	2.08E-04	2.08E-04	3.19	3.18E-03	2.11E-03
JPR-200-E-78	1.67E-04	1.67E-04	1.67E-04	1.67E-04	1.67E-04		1.67E-04	1.67E-04	1	1.54E-02	1.08E-02
JPR-200-E-79	1.04E+00	1.03E+00	1.03E+00	1.	1.04E+00	1.	1.03E+00	1.03E+00	1	4.85E+00	3.20E+00
UPR-200-E-80	8.37E-01	8.34E-01	8.34E-01	8.34E-01	8.37E-01	9.55E-01	1.00E+00	1.00E+00	1.51E+01	1.51E+01	1.00E+01
JPR-200-E-81	1.80E+00	1.80E+00	1.71E+00	1.47E+00	1.48E+00	1.47E+00	1.47E+00	1.47E+00		1.22E+00	1.04E+00
UPR-200-E-82	2.07E-01	2.07E-01	1.72E-01	1.34E-01	1.34E-01	1.34E-01	1.34E-01	1.33E-01	9.57E-02	9.54E-02	9.37E-02
UPR-200-E-84	2.13E-02	2.12E-02	2.12E-02	2.12E-02	2.13E-02	2.12E-02	2.12E-02	2.12E-02	1.74E-02	1.73E-02	9.80E-03
JPR-200-E-85	6.90E-09	6.88E-09	6.88E-09	6.88E-09	6.90E-09	6.88E-09	6.88E-09	6.88E-09	3.79E-07	7.62E-07	4.19E-07
UPR-200-E-86	1.79E-03	1.78E-03	1.78E-03	1.78E-03	1.79E-03	1.78E-03	1.78E-03	1.78E-03	3.32E-01	4.31E-01	3.41E-01
UPR-200-E-87	3.79E-02	3.78E-02	3.78E-02	3.78E-02	3.79E-02	3.78E-02	3.78E-02	3.78E-02	1.91E-01	1.90E-01	1.34E-01
UPR-200-E-9	1.27E-02	1.26E-02	1.26E-02	1.26E-02	1.27E-02	1.26E-02	1.26E-02	1.26E-02	1.00E+00	9.99E-01	7.05E-01
UPR-200-W-10	2.58E-03	2.57E-03	2.57E-03	2.57E-03	2.58E-03	2.57E-03	2.57E-03	2.57E-03	2.00E-02	1.99E-02	1.76E-02
UPR-200-W-100	1.97E+00			- 1	1.97E+00	- 1	1.97E+00	1.97E+00		1.89E+01	1.65E+01
UPR-200-W-101		4.42E-02	4.42E-02	- 1	4.43E-02	4.42E-02	4.42E-02	4.42E-02	1.21E+00	1.21E+00	1.05E+00
UPR-200-W-102		3.89E-05			- 1		1.13E-04	1.13E-04	2.02E-03	2.01E-03	2.01E-03
UPR-200-W-107		2.54E+03	1	2.54E+03			2.48E+03	•	2.05E+03	2.04E+03	1.80E+03
UPR-200-W-115	3.11E-07	3.10E-07	3.10E-07	3.10E-07	3.11E-07	3.10E-07	3.10E-07	3.10E-07	9.90E-05	1.16E-04	1.16E-04
JPR-200-W-12	3.75E-03	3.74E-03	3.74E-03	3.74E-03	3.75E-03	3.74E-03	3.74E-03	3.74E-03	2.29E-02	2.29E-02	2.00E-02
UPR-200-W-127	3.73E-10	3.72E-10	3.72E-10	3.72E-10	3.73E-10	3.72E-10	3.72E-10	3.72E-10	1.19E-07	1.40E-07	1.39E-07
UPR-200-W-128	2.39E-01	2.38E-01	1.93E-01	1.82E-01	1.82E-01	1.82E-01	1.82E-01	1.82E-01	1.40E-01	1.39E-01	1.38E-01
UPR-200-W-129	6.05E-07	6.03E-07	2.71E-06	2.83E-06	2.84E-06		2.83E-06	2.83E-06	1.01E-04	1.01E-04	8.74E-05
UPR-200-W-13	8.66E-01	8.63E-01	8.63E-01	8.63E-01	8.66E-01	8.63E-01	8.63E-01	8.63E-01	1.73E+01	1.73E+01	1.53E+01
UPR-200-W-131	2.13E-03	2.13E-03	2.13E-03	2.13E-03	2.13E-03	2.13E-03	2.13E-03	2.13E-03	1.84E-02	1.83E-02	1.57E-02
UPR-200-W-132	7.22E-03	7.20E-03	7.20E-03	7.20E-03	7.22E-03	7.20E-03	7.20E-03	7.20E-03	1.94E-01	1.94E-01	1.68E-01
UPR-200-W-135	4.77E-02	4.76E-02	4.76E-02	4.76E-02	4.77E-02	4.76E-02	4.76E-02	4.76E-02	4.23E-02	4.22E-02	3.65E-02
UPR-200-W-138	2.17E-04	2.16E-04	2.16E-04	2.16E-04	2.17E-04	1	2.16E-04	2.16E-04	4.47E-03	4.46E-03	3.86E-03
UPR-200-W-139	7.93E-01	7.90E-01	7.90E-01	7.90E-01	7.93E-01	7.90E-01	7.90E-01	7.90E-01	1.83E+01	1.82E+01	1.62E+01
UPR-200-W-14	5.08E-03	5.06E-03	5.06E-03	5.06E-03	5.08E-03	5.06E-03	5.06E-03	5.06E-03	2.40E-02	2.39E-02	2.39E-02
UPR-200-W-15	8.65E-01	8.63E-01	8.63E-01	8.63E-01	8.65E-01	8.63E-01	8.63E-01	8.63E-01	1.73E+01	1.73E+01	1.53E+01
UPR-200-W-163	1.37E-05	1.37E-05	1.37E-05	6.27E-04	4.76E-03	4.74E-03	4.74E-03	4.75E-03	6.00E-02	5.99E-02	5.93E-02
UPR-200-W-19	2.10E-03	2.09E-03	2.09E-03	2.09E-03	2.10E-03	2.09E-03	2.09E-03	2.09E-03	4.55E-02	4.54E-02	4.50E-02
UPR-200-W-2	1.11E-02	1.11E-02	1.11E-02	1.11E-02	1.11E-02	1.11E-02	1.13E-02	1.22E-02	3.00E-02	2.99E-02	2.60E-02
UPR-200-W-20	3.74E-02	3.73E-02	3.73E-02	3.73E-02	3.74E-02	3.73E-02	3.73E-02	3.73E-02	8.64E-01	8.62E-01	7.62E-01
UPR-200-W-21	2.82E+00	2.81E+00	2.81E+00	2.81E+00	2.82E+00	2.81E+00	2.81E+00	2.81E+00	2.45E+01	2.44E+01	2.10E+01
UPR-200-W-24	1.84E+01	1.84E+01	1.84E+01	1.84E+01	1.84E+01	1.84E+01	1.84E+01	1.84E+01	4.27E+02	4.25E+02	3.96E+02
UPR-200-W-28	4.48E-01	4.46E-01	4.46E-01	4.46E-01	4.48E-01	4.46E-01	4.46E-01	4.46E-01	4.46E-01 4.47E+00 4.46E+00	4.46E+00	3.88E+00
UPR-200-W-29	2.64E+01	2.64E+01	2.64E+01	2.64E+01	2.64E+01	2.64E+01	2.64E+01	2.64E+01	4.93E+01	4.92E+01	4.78E+01
UPR-200-W-32	5.58E-02	5.56E-02	5.56E-02	5.56E-02	5.58E-02	5.54E-02	5.30E-02	5.30E-02	4.51E-02	4.49E-02	3.89E-02
UPR-200-W-33	2.30E-03	2.30E-03	2.30E-03	2.30E-03	2.30E-03	2.30E-03	2.30E-03	2.30E-03	6.60E-02	6.58E-02	5.70E-02
UPR-200-W-35	5.31E-02	5.30E-02	5.30E-02	5.30E-02	5.31E-02	5.30E-02	5.30E-02	5.30E-02	4.54E-02	4.53E-02	3.91E-02
00,141,000,001											

Site	1992	1993	1994	1995	1996	1997	1998	1999	2000	2001	2002
UPR-200-W-39	9.40E-02	9.38E-02	9.38E-02	9.38E-02	9.38E-02 9.40E-02	9.38E-02	9.38E-02	9.38E-02	8.19E-01	8.17E-01	7.09E-01
UPR-200-W-49	2.14E-02		2.55E-02 2.55E-02	2.55E-02	2.55E-02	2.55E-02	2.55E-02	2.55E-02	5.44E-01	5.43E-01	4.76E-01
UPR-200-W-5	4.49E-02	4.47E-02	4.47E-02	4.47E-02	4.49E-02	4.47E-02	4.47E-02	4.47E-02 4.47E-02	4.18E-02	4.17E-02	3.58E-02
UPR-200-W-51	5.42E-03	6.46E-03	6.46E-03		6.46E-03 6.47E-03 6.46E-03	6.46E-03	6.46E-03	6.46E-03	6.46E-03 6.46E-03 1.39E-01 1.38E-01	1.38E-01	1.26E-01
UPR-200-W-59	1.84E+00	1.84E+00	.84E+00 1.84E+00 1.84E+00 1.84E+00 1.84E+00 1.84E+00 1.84E+00 1.84E+00 1.94E+00 3.28E+01 3.27E+01 2.88E+01	1.84E+00	1.84E+00	1.84E+00	1.84E+00	1.94E+00	3.28E+01	3.27E+01	2.88E+01
UPR-200-W-6	5.83E-03	5.81E-03	5.81E-03	5.81E-03	5.83E-03	5.81E-03	5.81E-03	5.81E-03	5.81E-03 5.81E-03 5.83E-03 5.81E-03 5.81E-03 5.81E-03 2.59E-02 2.58E-02 2.28E-02	2.58E-02	2.28E-02
UPR-200-W-61	3.06E-04	3.05E-04	3.06E-04 3.05E-04 3.05E-04 3.05E-04 3.06E-04 3.05E-04 3.05E-04 3.05E-04 2.91E-02 2.90E-02	3.05E-04	3.06E-04	3.05E-04	3.05E-04	3.05E-04	2.91E-02	2.90E-02	2.58E-02
UPR-200-W-82	1.39E-10		1.38E-10 1.38E-10 1.38E-10 1.39E-10 1.38E-10 1.38E-10 1.38E-10 4.43E-08 5.19E-08	1.38E-10	1.39E-10	1.38E-10	1.38E-10	1.38E-10	4.43E-08	5.19E-08	5.16E-08
UPR-200-W-87	3.64E-10		3.63E-10 1.05E-07 1.21E-07 1.21E-07 1.21E-07 1.21E-07 1.21E-07 3.94E-05	1.21E-07	1.21E-07	1.21E-07	1.21E-07	1.21E-07	3.94E-05	3.93E-05	3.36E-05
UPR-200-W-95	4.81E-01	4.80E-01	4.80E-01 4.80E-01	5.37E-01	5.37E-01 7.07E-01 7.05E-01	7.05E-01	7.05E-01	7.05E-01	7.05E-01 7.05E-01 1.00E+01 1.00E+01	1.00E+01	8.87E+00
UPR-200-W-96	3.63E-04	3.62E-04	3.62E-04	3.62E-04	3.63E-04	3.62E-04	3.62E-04	3.62E-04	3.62E-04 3.62E-04 3.63E-04 3.62E-04 3.62E-04 3.62E-04 3.63E-02	3.62E-02	3.13E-02
UPR-200-W-97	1.13E-02	1.13E-02	1.13E-02 1.13E-02 1.13E-02 1.13E-02 1.13E-02 1.13E-02 1.13E-02 5.68E-02	1.13E-02	1.13E-02	1.13E-02	1.13E-02	1.13E-02	5.68E-02	5.67E-02	5.44E-02
UPR-200-W-98	1.60E-02	1.60E-02	1.60E-02 1.60E-02 1.60E-02 2.01E-02 2.16E-02 2.16E-02 2.16E-02 3.53E-02 3.52E-02	1.60E-02	2.01E-02	2.16E-02	2.16E-02	2.16E-02	3.53E-02	3.52E-02	3.05E-02
UPR-300-4	3.88E+01	3.87E+01	3.88E+01 3.87E+01 3.87E+01 3.87E+01 3.88E+01 3.81E+01 3.81E+01 3.81E+01 3.81E+01 3.75E+01 3.74E+01 3.16E+01	3.87E+01	3.88E+01	3.81E+01	3.81E+01	3.81E+01	3.75E+01	3.74E+01	3.16E+01
US Ecology	0.00E+00	0.00E+00	0.00E+00 0.00E+00 0.00E+00 0.00E+00 0.00E+00 0.00E+00 0.00E+00 0.00E+00 0.00E+00 0.00E+00 0.00E+00 0.00E+00	0.00E+00	0.00E+00	0.00E+00	0.00E+00	0.00E+00	0.00E+00	0.00E+00	0.00E+00



ncols 389 nrows 437 xllcorner 545925 yllcorner 100925 cellsize 150

NODATA value -9999

99.99122619629 103.0477981567 106.1659011841 109.3452987671 112.5878982544 115.8335037231 119.1158981323 122.4050979614 125.7238006592 129.0509033203 132.403793335 135.7653961182 139.1497955322 142.5428924561 145.9564971924 149.378692627 152.8197937012 156.2696990967 159.7368927002 163.213104248 166.7055969238 170.2071075439 173.7241973877 177.25050354 180.7919006348 184.3426971436 187.9084014893 191.483795166 195.0744018555 198.6748962402 202.2911987305 205.9178009033 209.5612030029 213.2151031494 216.887298584 220.5704040527 224,2734069824 227,9877929688 231,7241973877 235,4723052979 239.2449035645 243.0299072266 246.8421020508 250.6672973633 254.5227966309 258.3919067383 262.2951049805 266.2124023438 270.1677856445 274.138092041 278.1506958008 282.179107666 286.254486084 290.3465881348 294.4906005859 298.6523132324 302.8711853027 307.1088867188 311.4093017578 315.7297058105 320.1184082031 324.5284118652 329.012512207 333.5191955566 338.1059875488 342.717010498 347.4140014648 352.1365966797 356.9512023926 361.7932128906 366.7330932617 371.7020874023 376.7749938965 381.878692627 387.092010498 392.3382873535 397.6994018555 403.095703125 408.6122131348 414.1659851074 419.8445129395 425.5628967285 431.4100036621 437.2992858887 443.3204956055 449.3858032227 455.5864868164 461.8327026367 468.2197875977 474.6538085938 481.2388000488 487.8729858398 494.6738891602 501.5285949707 508.5690002441 515.6702270508 522.9744873047 530.3477172852 537.9354858398 545.5994262695 553.4829711914 561.448425293 569.6345825195 577.9083862305 586.4041748047 594.9937133789 603.8079223633 612.7235717773 621.8676147461 631.1220092773 640.6071166992 650.2130126953 660.0476074219 670.0142211914 680.2009887695 690.5311889648 701.0654296875 711.7545776367 722.621887207 733.6561279297 744.8311157227 756.1848754883 767.6287841797 779.2620849609 790.9196777344 802.7755737305 814.5739135742 826.5762939453 838.4221801758 850.4749145508 862.2556152344 874.2434082031 885.8239746094 897.6301879883 908.8311157227 920.2036132812 930.7899780273 941.5454101562 951.3438110352 961.2739257812 970.0784301758 978.9683227539 986.5941162109 994.2534790039 1000.554016113 1006.840026855 1011.710998535 1016.531005859 1019.893981934 1023.192993164 1024.968994141 1026.687011719 1026.767944336 1026.812011719 1025.052978516 1023.28302002 1019.513000488 1015.744018555 1009.781982422 1003.793029785 995.4575195312 987.0294799805 976.1588134766 965.0908813477 951.5662841797 937.7318725586 921.5377197266 904.9271850586 886.2033081055 866.9705810547 846.0480957031 824.5424804688 801.9398193359 778.6984863281 755.05078125 730.7340698242 706.6759033203 681.9423828125 657.9887695312 633.3804931641 609.8541259766 585.7114868164 562.733215332 539.1870117188 516.7294921875 493,7590942383 471,7301025391 449,2367858887 427,571105957 405,495300293 384.2474975586 362.6448059082 342.0202026367 321.1015930176 301.4458007812 281.5546875 263.2901000977 244.846206665 228.3874969482 211.8045043945

```
197.4797973633 183.0841064453 171.0814971924 159.0621032715 149.4151000977
139.7938995361 132.3903045654 125.0428009033 119.6493988037 114.3244018555
110.592300415 106.9233016968 104.3923034668 101.9066009521 100.0260009766
98.17017364502 96.36068725586 94.56730651855 92.32019042969 90.09049987793
87.05856323242 84.0496673584 80.09616088867 76.15377807617 71.32495117188
66.47905731201 60.93614959717 55.33372879028 49.26787185669 43.1102104187
36.68141937256 30.15494918823 23.47747039795 16.68755912781 9.835877418518
2.873790025711 -4.05509281158 -11.0827598572 -17.9501094818 -24.9365196228
-31.5464801788 -38.2313804626 -44.2858390808 -50.3932609558 -55.6049880981
-60.8479614258 -64.9250488281 -69.0006713867 -71.6436080933 -74.2450332642
-75.1661529541 -76.0116424561 -74.9846115112 -73.8533630371 -70.736000061
-67.4945373535 -62.243019104 -56.8489494324 -49.5145492554 -42.0171318054
-32.7371406555 -23.2688903809 -12.2487001419 -1.01153600216 11.49594020844
24.24910926819 37.96474838257 51.95124053955 66.58921813965 81.51734924316
96.80020904541 112.3861999512 128.0558929443 144.0372924805 159.8601989746
175.99659729 191.7373046875 207.7516021729 223.1869049072 238.8903961182
253.8867950439 269.1359863281 283.5852966309 298.2691040039 312.0905151367
326.1267089844 339.2619018555 352.5921020508 365.0026855469 377.5881958008
389.2517089844 401.0710144043 411.979095459 423.0242919922 433.1796875
443.4549865723 452.8700866699 462.3890991211 471.0841064453 479.8684997559
487.8700866699 495.9478149414 503.2874145508 510.6917114258 517.405090332
524.1726074219 530.2977905273 536.4683227539 542.0452270508 547.6597290039
552.7290039062 557.829284668 562.4312744141 567.0590209961 571.232421875
575.4268798828 579.208190918 583.0067138672 586.4291992188 589.8651733398
592.9595947266 596.0637817383 598.8588256836 601.6599731445 604.1832885742
606.7105102539 608.9907836914 611.2730712891 613.3383789062 615.4047851562
617.2816162109 619.1588134766 620.870300293 622.5817260742 624.1477050781
625.7127075195 627.1500244141 628.5856933594 629.9091186523 631.2301025391
632.453125 633.6732788086 634.8087158203 635.9409179688 637.0006713867
638.0568847656 639.0524291992 640.0438842773 640.9852294922 641.9227294922
642.8193969727 643.7122192383 644.5728149414 645.4293823242 646.2617797852
647.0900878906 647.901184082 648.7083129883 649.5043945312 650.2965698242
651.0833129883 651.866027832 652.6480712891 653.4265136719 654.2083129883
654.9865722656 655.7716064453 656.5532836914 657.3447265625 658.1329956055
658.9332275391 659.7302246094 660.5411987305 661.3491210938 662.1721801758
662.9923095703 663.8292236328 664.6630249023 665.5150146484 666.3635253906
667.2322998047 668.0966796875 668.9846191406 669.8643798828 670,7763061523
671.6715698242 672.6245727539 673.6121826172 674.6171264648
97.9592666626 101.0150985718 104.1195983887 107.2656021118 110.4726028442
113.693397522 116.9498977661 120.2162017822 123.5131988525 126.8180007935
130.1502075195 133.4891052246 136.853302002 140.2230987549 143.6165924072
147.0149993896 150.4360046387 153.8612976074 157.3083953857 160.7592926025
164.2315063477 167.7070007324 171.2035064697 174.7030029297 178.2232971191
181.74659729 185.290802002 188.8377990723 192.4062957764 195.9774932861
199.571105957 203.1674957275 206.7872009277 210.4100036621 214.0574951172
217.7084960938 221.3858032227 225.0670013428 228.7763061523 232.4900970459
```

```
236.2344055176 239.983795166 243.7660980225 247.5543060303 251.3782958984
255.2089996338 259.078704834 262.9560852051 266.8760070801 270.8046875
274.7796936035 278.7647094727 282.799987793 286.8467102051 290.9480895996
295.0621948242 299.2358093262 303.4234924316 307.6755981445 311.9433898926
316.2807006836 320.6351928711 325.0646057129 329.5126953125 334.0414123535
338.5903015137 343.225402832 347.8822937012 352.6311950684 357.4034118652
362.2735900879 367.1684875488 372.1672973633 377.1924133301 382.3270874023
387.4895935059 392.7676086426 398.0747070312 403.503112793 408.9619140625
414.5476074219 420.1646118164 425.9136962891 431.6948852539 437.6129150391
443.5635070801 449.6557922363 455.7809143066 462.0538024902 468.3605041504
474.8244934082 481.3244018555 487.9956970215 494.7070007324 501.6070861816
508.5521850586 515.703918457 522.9050292969 530.3272094727 537.80078125
545.5056762695 553.2615966797 561.2564086914 569.3007202148 577.5916748047
585.9307861328 594.5258789062 603.1682739258 612.0773925781 621.0330810547
630.266418457 639.5452270508 649.1104125977 658.7183227539 668.6177978516
678.5551757812 688.7844238281 699.0443725586 709.5900268555 720.1561889648
730.9948120117 741.8405761719 752.9359130859 764.021484375 775.3222045898
786.5924072266 798.0308837891 809.4135131836 820.9038085938 832.3087158203
843.7462158203 855.0651855469 866.3270263672 877.4390258789 888.3538208008
899.0408935547 909.391784668 919.4807739258 929.102722168 938.4124145508
947.1119995117 955.455871582 963.059387207 970.276184082 976.6445922852
982.6088867188 987.6395874023 992.2564697266 995.8654174805 999.044921875
1001.135986328 1002.762023926 1003.20098877 1003.111022949 1001.721984863
999.7277832031 996.3198242188 992.2418212891 986.6381835938 980.329284668
972.3864746094 963.7335205078 953.3419189453 942.2484130859 929.3331298828
915.7271728516 900.2791137695 884.1721801758 866.3057250977 847.8646240234
827.8740844727 807.4641113281 785.8383178711 764.0272827148 741.4016723633
718.8500976562 695.8673095703 673.1879272461 650.3693237305 628.0040283203
605.6585083008 583.8167114258 562.0297241211 540.7166748047 519.4174194336
498.5127868652 477.5595092773 456.904510498 436.1850891113 415.695098877
395.2240905762 374.9692993164 354.9296875 335.1604919434 315.8944091797
297.0143127441 278.9661865234 261.4501037598 245.0731964111 229.3612976074
215.0218048096 201.4355926514 189.3527069092 178.0525054932 168.2774963379
159.2651062012 151.7050018311 144.8578948975 139.308807373 134.3999938965
130.5527954102 127.2442016602 124.6774978638 122.5029983521 120.6843032837
119.0586013794 117.3900985718 115.6871032715 113.6066970825 111.2895965576
108.3908996582 105.1380996704 101.2507019043 97.00382995605 92.19013977051
87.09800720215 81.56529998779 75.86540985107 69.854347229 63.77322006226
57,46815872192 51.12786102295 44.61238861084 38.08237838745 31.41426086426
24.73354911804 17.97149085999 11.21940040588 4.476408004761 -2.22882509232
-8.7675743103 -15.1909999847 -21.2488498688 -27.1188907623 -32.4157600403
-37.4355697632 -41.6734199524 -45.5617408752 -48.4566001892 -50.9085617065
-52.1632118225 -52.8883094788 -52.2572097778 -51.0274887085 -48.3450317383
-45.0232200623 -40.2215805054 -34.7758903503 -27.8907394409 -20.3959007263
-11.5603504181 -2.18361496925 8.391885757446 19.41509056091 31.46843910217
43.8625793457 57.10683059692 70.58242797852 84.72866821289 99.0020904541
```

```
113.7749023438 128.5798034668 143.7265014648 158.8233947754 174.12159729
189.3114013672 204.5480957031 219.5908966064 234.5494995117 249.2704925537
263.8168029785 278.0900878906 292.116394043 305.8486938477 319.2792053223
332.4021911621 345.1809997559 357.6458129883 369.7355957031 381.5104980469
392.888885498 403.9559936523 414.6135864258 424.966796875 434.9047851562
444.5481872559 453.7767944336 462.7225952148 471.2593994141 479.5271911621
487.3960876465 495.0107116699 502.2403869629 509.2316894531 515.8551025391
522.2561035156 528.3087158203 534.1552734375 539.6744995117 545.0037841797
550.0280151367 554.8782958984 559.4456176758 563.8543701172 568.0020751953
572.0056152344 575.7686157227 579.4008178711 582.8114013672 586.1032104492
589.1912231445 592.1713867188 594.9644775391 597.6600952148 600.1854248047
602.6234741211 604.9083862305 607.1160888672 609.1879882812 611.1923217773
613.0767211914 614.9022827148 616.6223144531 618.2907714844 619.8657836914
621.395690918 622.8424072266 624.2495117188 625.5825805664 626.8811035156
628.114074707 629.3168945312 630.4622802734 631.5819091797 632.6516723633
633.6995849609 634.7047729492 635.6917114258 636.6425170898 637.5784301758
638.4843139648 639.3782958984 640.2476806641 641.1079101562 641.9484863281
642.7825927734 643.6015014648 644.4158935547 645.2194213867 646.020324707
646.8137817383\ 647.6063842773\ 648.3948974609\ 649.1840209961\ 649.9716186523
650.7612304688\ 651.5518188477\ 652.3452148438\ 653.1417236328\ 653.9417724609
654.7467041016 655.5560913086 656.3713989258 657.1917724609 658.0192260742
658.8521118164 659.6929931641 660.5399780273 661.3958129883 662.2584228516
663.1311035156 664.0112304688 664.9031982422 665.803527832 666.7194824219
667.6444091797 668.604309082 669.5941162109 670.6010131836
95,90274810791 98,9578704834 102,0445022583 105,1778030396 108,346496582
111.5476989746 114.7743988037 118.0249023438 121.2948989868 124.5842971802
127.8901977539 131.2133026123 134.5511016846 137.9044952393 141.2714996338
144.6531066895 148.0473022461 151.4553070068 154.8753967285 158.3083953857
161.7530059814 165.2102050781 168.6784973145 172.1591033936 175.6506958008
179,154296875 182.6690063477 186.1958007812 189.7339019775 193.2843933105
196.846496582 200.4214019775 204.008605957 207.6092987061 211.2229003906
214.8509979248 218.4929046631 222.1504058838 225.8227996826 229.5121002197
233.2176971436 236.9416046143 240.6831970215 244.445098877 248.2261962891
252.0296020508 255.854095459 259.7030029297 263.5752868652 267.4742126465
271.3988037109 275.3526916504 279.3346862793 283.3489074707 287.3937072754
291.4737854004 295.5874023438 299.7394104004 303.9277954102 308.157989502
312,4277038574 316,7426147461 321,1000976562 325,5065917969 329,9588928223
334.4637145996 339.0177001953 343.6279907227 348.290802002 353.0136108398
357.7922973633 362.6348876953 367.5367126465 372.5060119629 377.5379943848
382.641204834 387.8103942871 393.0544128418 398.3676147461 403.759185791
409.2229919434 414.7683105469 420.3887023926 426.0935058594 431.8760070801
437,745300293 443.6948852539 449.7340087891 455.8565063477 462.0726013184
468.3771057129 474.7814025879 481.2817993164 487.8912963867 494.6062011719
501.4413146973 508.3913879395 515.4716796875 522.674987793 530.0153808594
537.4838256836 545.0927734375 552.8331298828 560.7161865234 568.7337036133
576.8966064453 585.1975097656 593.6475830078 602.2401123047 610.9860229492
```

619.8782958984 628.9276123047 638.1259765625 647.4824829102 656.9887084961 666,651184082 676,4603271484 686,4196777344 696,5189208984 706,7578125 717.1248168945 727.6151733398 738.2166137695 748.9188232422 759.7078857422 770.5676269531 781.4827880859 792.430480957 803.3942260742 814.3436889648 825.26171875 836.1104736328 846.8707885742 857.5015869141 867.9588012695 878.1558837891 888.0936279297 897.7105712891 906.9906005859 915.8541870117 924.2979736328 932.242980957 939.6943969727 946.583190918 952.9190063477 958.6458740234 963.7728881836 968.2473754883 972.0770263672 975.1915283203 977.6041259766 979.1995239258 980.0151977539 979.8688964844 978.8513793945 976.7155761719 973.6245727539 969.3087768555 963.9722290039 957.3906860352 $949.7349853516\ 940.8698120117\ 930.8928833008\ 919.7437744141\ 907.459777832$ 893.9876098633 879.3916015625 863.5966186523 846.7573852539 828.8101196289 809.9627075195 790.2380981445 769.8466796875 748.9616088867 727.7026977539 706.346496582 684.8950805664 663.6632080078 642.5527954102 621.8167114258 601.307800293 581.1627807617 561.2542724609 541.5972900391 522.1265258789 502.7532958984 483.4858093262 464.1861877441 444.9356079102 425.5950012207 406.3244018555 387.020111084 367.8905944824 348.9054870605 330.2690124512 312.0646057129 294.424407959 277.5392150879 261.4245910645 246.3282928467 232.167098999 219.1777038574 207.2180938721 196.4611968994 186.7483062744 178.1977996826 170.6450958252 164.1770019531 158.6119995117 154.0229034424 150.1923065186 147.1782073975 144.7207946777 142.8329925537 141.2431030273 139.8688049316 138.5063934326 136.9443969727 135.1425018311 132.7929992676 130.0384063721 126.5774002075 122.6611022949 118.1235961914 113.1781997681 107.8392028809 102.1941986084 96.38453674316 90.38580322266 84.36116027832 78.22219848633 72.02539825439 65.75005340576 59.41410827637 53.01890945435 46.53966140747 40.02109909058 33.4560508728 26.90455055237 20.38364028931 13.97000980377 7.722703933716 1.702687978745 -4.01447582245 -9.36981964111 -14.2424201965 -18.6196994781 -22.3927097321 -25.5348701477 -27.8979301453 -29.4942302704 -30.1476192474 -29.9239902496 -28.6289596558 -26.3869800568 -22.9981899261 -18.6377506256 -13.1288003922 -6.67312002182 .8597750067711 9.26962184906 18.62825012207 28.75984954834 39.67789077759 51.24380874634 $63.42398834229\ 76.11860656738\ 89.26383209229\ 102.7919006348\ 116.62449646$ $130.7162017822\ 144.9833984375\ 159.3975067139\ 173.8744049072\ 188.404006958$ 202.9297943115 217.4125976562 231.7621002197 245.9815063477 260.0022888184 273.8312072754 287.4035949707 300.7392883301 313.7865905762 326.565612793 339.0293884277 351.2018127441 363.0409851074 374.5732116699 385.7607116699 396.6321105957 407.1534118652 417.3546142578 427.2048034668 436.7358093262 445.9191894531 454.7878112793 463.3157043457 471.5368041992 479.4270019531 487.020904541 494.2965087891 501.2883911133 507.9767150879 514.3958129883 520.5272827148 526.4052734375 532.0134277344 537.3842163086 542.5032958984 547.4022216797 552.0676269531 556.5297241211 560.7764282227 564.8361816406 568.6981811523 572.3884277344 575.8970947266 579.2484130859 582.4329223633 585.4732055664 588.3607177734 591.116394043 593.7327270508 596.2293701172 598.6000976562 600.8635864258 603.0147705078 605.0709228516 607.0280151367 608.9013061523 610.6876220703 612.4003295898 614.0361938477 615.6071166992 617.1099853516 618.5554199219 619.9404296875 621.2744750977 622.5551757812

```
623.791015625 624.9799804688 626.1298828125 627.239074707 628.3145751953
629.3552856445 630.3671875 631.3496704102 632.3079833984 633.2418823242
634.1558837891 635.049987793 635.9279174805 636.7899780273 637.6395263672
638.4768066406 639.3046875 640.1239013672 640.9362792969 641.742980957
642.5454101562 643.3447265625 644.1420288086 644.9384155273 645.7346191406
646.5319213867 647.3308105469 648.1325073242 648.9370117188 649.7457275391
650.5584106445 651.3764038086 652.1994018555 653.0286254883 653.8634033203
654.7053222656 655.5537109375 656.4099731445 657.2733154297 658.1453857422
659.0256958008 659.916015625 660.8162841797 661.7296142578 662.6564941406
663.6011962891 664.5667724609 665,5590820312 666.569519043
93.78286743164 96.84004974365 99.92608642578 103.0507965088 106.2030029297
109.3841018677 112.5916976929 115.8211975098 119.0714035034 122.3396987915
125.62550354 128.9272003174 132.2445068359 135.5764007568 138.9225006104
142.2821044922 145.6549987793 149.0406036377 152.4387969971 155.8489990234
159.271194458 162.7050018311 166.1502990723 169.6069030762 173.0747070312
176.5536956787 180.0438995361 183.5453948975 187.0581970215 190.5823974609
194.1183929443 197.6661987305 201.2263031006 204.7987976074 208.3842926025
211.9832000732 215.5957946777 219.2227935791 222.8648071289 226.5222015381
230.1959075928 233.8865966797 237.5950012207 241.3218994141 245.0682983398
248.8350067139 252.6230010986 256.4334106445 260.2673034668 264.125793457
268.0100097656 271.9212036133 275.8606872559 279.8298950195 283.8298950195
287.8623962402 291.9287109375 296.0303955078 300.1689147949 304.3457946777
308.5625915527 312.8210144043 317.1227111816 321.4693908691 325.862487793
330.303894043 334.7951049805 339.338104248 343.9345092773 348.5859985352
353.2943115234 358.0610961914 362.8882141113 367.7774047852 372.7301025391
377.7482910156 382.8334960938 387.9873962402 393.2114868164 398.5075073242
403.8768920898 409.3211975098 414.8416137695 420.4395141602 426.1159973145
431.8724975586 437.7099914551 443.6299133301 449.6339111328 455.7237854004
461.9024963379 468.1726989746 474.5385131836 481.00390625 487.5737915039
494.2529907227 501.045501709 507.9565124512 514.9880981445 522.1442260742
529.4259033203 536.8350830078 544.3726806641 552.0397949219 559.8375244141
567,7670288086 575.8300170898 584.0280761719 592.3629760742 600.8364868164
609.450012207 618.2050170898 627.1016845703 636.1406860352 645.3209228516
654.6414794922 664.0993041992 673.6918945312 683.4141235352 693.2612304688
703.2258300781 713.3004150391 723.4749145508 733.7388916016 744.0792236328
754.4818725586 764.930480957 775.4074707031 785.892578125 796.3646240234
806.799621582 817.1724243164 827.4548950195 837.6226196289 847.6170043945
857.378112793 866.8837280273 876.1016235352 884.991394043 893.5067749023
901.6177978516 909.2841796875 916.4829711914 923.1832275391 929.3660888672
935.0139770508 940.1013793945 944.6149902344 948.5134887695 951.7755737305
954.3366088867 956.1522827148 957.140625 957.2244873047 956.332824707 954.362121582
951.2973022461 947.0452270508 941.6544189453 935.0930175781 927.4022216797
918.6049194336 908.7210083008 897.8162231445 885.8447265625 872.8242797852
858.7366943359 843.5706176758 827.4019165039 810.2294921875 792.1868286133
773.3416748047 753.8958740234 734.0427856445 713.9478759766 693.832824707
673.7929077148 654.0396118164 634.5797729492 615.5261230469 596.8140258789
```

```
578.4536132812 560.3640136719 542.4927978516 524.7645263672 507.0752868652
489.3790893555 471.5859985352 453.6781005859 435.5960998535 417.4024047852
399.0942993164 380.7915039062 362.5444946289 344.5195922852 326.8474121094
309.6860961914 293.2119140625 277.5184020996 262.7737121582 249.0137023926
236.354598999 224.779006958 214.30909729 204.9199981689 196.5939941406
189.2994995117 182.9985961914 177.649307251 173.2075958252 169.5993041992
166,7707061768 164,5895996094 162,9709014893 161,7169952393 160,6822967529
159.6470947266 158.3941040039 156.7906951904 154.6060943604 151.841003418
148.3287963867 144.2055053711 139.4640960693 134.2510070801 128.6840057373
122.8527984619 116.9341964722 110.931098938 104.9589996338 98.96631622314
92.9577331543 86.91295623779 80.80077362061 74.63218688965 68.38778686523
62.07910919189 55.69868087769 49.30630111694 42.94866943359 36.6752204895
30.53169059753 24.5898399353 18.91999053955 13.59296989441 8.686327934265
4.265234947205 .4021970033646 -2.82746291161 -5.34869194031 -7.08364200592
-7.94587087631 -7.88495111465 -6.82526683807 -4.74839687347 -1.59089303017
2.62292098999 7.918750762939 14.2397403717 21.5695400238 29.83167076111
38.97164154053 48.90798187256 59.55955123901 70.85095214844 82.68926239014
95.01069641113 107.7240982056 120.7770004272 134.0883026123 147.6136932373
161.283493042 175.0603027344 188.8849029541 202.7292938232 216.5523986816
230.3137969971 243.9608001709 257.4667053223 270.7885131836 283.9070129395
296.7914123535 309.4332885742 321.8158874512 333.929901123 345.7618103027
357.3055114746 368.5516967773 379.4966125488 390.1343994141 400.4630126953
410.4796142578 420.183807373 429.575012207 438.6543884277 447.423614502
455.8851013184 464.0419921875 471.8981018066 479.4580993652 486.7268066406
493.7102050781 500.4140014648 506.8450927734 513.0098876953 518.9163818359
524.5712890625 529.9830932617 535.1588745117 540.1077270508 544.8366699219
549.3549194336 553.6696166992 557.7896118164 561.7219238281 565.4752197266
569.0557250977 572.4716796875 575.7288208008 578.834777832 581.7949829102
584.616394043 587.3043823242 589.8657226562 592.3057861328 594.6312866211
596.8477783203 598.9622192383 600.979675293 602.9071044922 604.7490234375
606.5115966797 608.1987915039 609.8161010742 611.3665771484 612.8552246094
614.2844848633 615.6586914062 616.9805297852 618.2534790039 619.4804077148
620.6644287109 621.8082275391 622.9149169922 623.9868164062 625.0269165039
626.0374755859 627.0211791992 627.9801025391 628.9166870117 629.8328857422
630.7307739258 631.6124267578 632.4794921875 633.3336181641 634.1768798828
635.0104980469\ 635.8359985352\ 636.6547851562\ 637.4685058594\ 638.2780151367
639.0847167969 639.8892822266 640.6932983398 641.4973754883 642.3024291992
643.1093139648 643.9187011719 644.7313232422 645.5479125977 646.3687133789
647.1945800781 648.0255737305 648.8626708984 649.7056884766 650.555480957
651.4122924805 652.2763061523 653.1483154297 654.0283203125 654.9174194336
655.8159179688\ 656.7255249023\ 657.6469116211\ 658.5830078125\ 659.5349731445
660.5031738281 661.4951782227 662.5015258789
91.57666778564 94.6741027832 97.77616119385 100.8992996216 104.0419006348
107.209197998\ 110.3993988037\ 113.6100006104\ 116.8407974243\ 120.0891036987
123.3547973633 126.6361999512 129.9329071045 133.2438964844 136.5690002441
139,9073028564 143.258605957 146.6224060059 149.9983978271 153.3863067627
```

```
156.7857971191 160.1965942383 163.6186065674 167.0514984131 170.4954071045
173.9501037598 177.4156036377 180.8917999268 184.3791046143 187.8773040771
191.3867950439 194.907699585 198.4403076172 201.9848937988 205.5419006348
209.1116027832 212.6945953369 216.2911987305 219.9022064209 223.5279998779
227.1692962646 230.8267974854 234.5012969971 238.1936035156 241.9044036865
245.6347045898 249.3854064941 253.1575012207 256.9522094727 260.7702941895
264.6133117676 268.4820861816 272.3779907227 276.3023986816 280.2565917969
284.2417907715 288.2596130371 292.3113098145 296.3984985352 300.5226135254
304.6852111816 308.8877868652 313.1318969727 317.4194030762 321.7515869141
326.1304016113 330.5571899414 335.0338134766 339.561706543 344.1429138184
348.7786865234 353.4710083008 358.2213134766 363.0314025879 367.9028015137
372.8371887207 377.8362121582 382.9012145996 388.033996582 393.236114502
398.5086975098 403.8534851074 409.2715148926 414.7640991211 420.3324890137
425.9776000977 431.7008056641 437.5029907227 443.3859863281 449.3512878418
455.4013061523 461.5386047363 467.7669067383 474.0898132324 480.5114135742
487.0364990234 493.6683959961 500.411895752 507.2690124512 514.2432861328
521.3353881836 528.5474243164 535.8795776367 543.333190918 550.9088134766
558.607421875 566.4301147461 574.3787231445 582.4539794922 590.6580200195
598.991027832 607.4547119141 616.0484008789 624.7731933594 633.6267089844
642.6088867188 651.7156982422 660.9450073242 670.2911987305 679.7504272461
689.3145141602 698.9769897461 708.727722168 718.5574951172 728.4531860352
738.4027709961 748.3903198242 758.4003295898 768.4138183594 778.4113769531
788.3717041016 798.2719116211 808.0858154297 817.7935791016 827.3394775391
836.6697998047 845.7623901367 854.5850219727 863.1024169922 871.270324707
879.0645751953 886.4506835938 893.4110717773 899.921875 905.9680786133
911.5424194336 916.6135253906 921.1804199219 925.1851196289 928.6173706055
931.3850097656 933.4498291016 934.6928710938 935.0319824219 934.362487793
932.5518188477 929.5927124023 925.3383178711 919.9196777344 913.2769165039
905.5264282227 896.7293701172 886.9124755859 876.2418823242 864.5966796875
852.0623779297 838.5532226562 824.0197143555 808.573425293 792.1010742188
774.8386230469 756.7924194336 738.2189941406 719.3220214844 700.2852172852
681.3712768555 662.6707763672 644.4124755859 626.5629272461 609.2374267578
592.309387207 575.792175293 559.5546264648 543.5073852539 527.5648803711
511.5629882812 495.4679870605 479.1796875 462.646697998 445.8207092285
428.7373962402 411.382598877 393.9096984863 376.3297119141 358.8750915527
341.6664123535 324.9010009766 308.7979125977 293.441192627 279.058807373
265.6543884277 253.3601989746 242.1369018555 231.9859008789 222.887298584
214.8052978516 207.7281036377 201.6022033691 196.4156951904 192.1293945312
188.6887969971 186.0733032227 184.1378936768 182.854095459 181.9615936279
181.3717041016 180.7597961426 179.9149017334 178.641204834 176.6361999512
173.9501953125 170.3011932373 165.9682006836 160.8887023926 155.3190002441
149.4396057129 143.3356933594 137.3119049072 131.2767028809 125.4056015015
119.5867004395 113.8098983765 108.0371017456 102.1652984619 96.23802947998
90.22013092041 84.11831665039 77.91478729248 71.6795425415 65.47039031982
59.32675933838 53.27450942993 47.39749908447 41.76483917236 36.43867111206
31.49082946777 26.9959602356 23.02730941772 19.66991996765 16.97314071655
```

```
15.042719841 13.9547996521 13.77871990204 14.60282039642 16.44457054138
19.39772987366 23.41467094421 28.54940986633 34.71236038208 41.90687942505
50.02481079102 59.01681137085 68.78095245361 79.22785949707 90.27671051025
101.8195037842 113.7991027832 126.1106033325 138.7142944336 151.5209960938
164.5001068115 177.5805969238 190.7362976074 203.9134063721 217.0865936279
230.2109069824 243.2622070312 256.2033081055 269.0032043457 281.6189880371
294.0361022949 306.2267150879 318.184387207 329.8963928223 341.3544921875
352.5480957031 363.4719848633 374.1188964844 384.4854125977 394.5667114258
404.3612976074 413.8663024902 423.0817871094 432.0068969727 440.6430053711
448.9906005859 457.0526123047 464.8306884766 472.3293151855 479.5512084961
486.5015869141 493.1848144531 499.6066894531 505.7727050781 511.6892089844
517.362487793 522.799621582 528.0073242188 532.9927978516 537.763671875
542.3270263672 546.6906738281 550.8618774414 554.8483276367 558.6566162109
562.2946777344 565.7686157227 569.0856933594 572.2515869141 575.2731933594
578.1558227539 580.9055786133 583.5280761719 586.0294189453 588.4146728516
590.6904296875 592.8615722656 594.9348144531 596.9151000977 598.8087768555
600.6204833984 602.3557739258 604.0186767578 605.614074707 607.145324707
608.6165161133 610.0305786133 611.391418457 612.7015991211 613.9645996094
615.1829223633 616.3599243164 617.4979248047 618.6002197266 619.6688232422
620.7067260742 621.7161254883 622.6995239258 623.6591186523 624.5971069336
625.5153808594 626.4163208008 627.3012695312 628.1724853516 629.0311889648
629.8795166016 630.7186279297 631.549987793 632.375 633.1951904297 634.0114746094
634.825012207 635.6369018555 636.4481201172 637.2595825195 638.0723266602
638.8867797852 639.7039794922 640.5244140625 641.3486938477 642.1773071289
643.010925293 643.8497924805 644.6945800781 645.545715332 646.4033203125
647.2678833008 648.1397705078 649.0195922852 649.9075927734 650.8046875
651.7111816406 652.6286010742 653.5571289062 654.4984741211 655.4534301758
656.4199829102 657.3972167969 658.3801879883
89.39792633057 92.49220275879 95.60175323486 98.7257232666 101.8616027832
105.0179977417 108.1937026978 111.3884963989 114.6015014648 117.8315963745
121.0781021118 124.3399963379 127.6166000366 130.9073028564 134.2115936279
137.5289001465 140.858795166 144.2010040283 147.5550994873 150.9207000732
154.2976074219 157.6855010986 161.0843048096 164.4936065674 167.9134979248
171.3439025879 174.7846069336 178.2357940674 181.6974945068 185.1696929932
188.6526947021 192.1466064453 195.6517028809 199.1683044434 202.6967010498
206.237197876 209.7904052734 213.3565979004 216.9364013672 220.5303955078
224.1392059326 227.7633972168 231.403793335 235.0610961914 238.7362060547
242.429901123 246.1430053711 249.8766937256 253.6318054199 257.4093933105
261.2106933594 265.0368041992 268.888885498 272.7683105469 276.6760864258
280.6138916016 284.5827941895 288.5842895508 292.6198120117 296.6907958984
300.798614502 304.9450073242 309.1312866211 313.3593139648 317.6303100586
321.9460144043 326.3078918457 330.7178039551 335.1770935059 339.6874084473
344.2503967285 348.8677978516 353.5409851074 358.271697998 363.0613098145
367.9115905762 372.8239135742 377.799987793 382.8410949707 387.9489135742
393.1243896484 398.3693847656 403.6848144531 409.0719909668 414.5317993164
420.0653991699 425.6738891602 431.3581848145 437.1199035645 442.9602050781
```

448.8815002441 454.8858032227 460.9764099121 467.1567077637 473.4301147461 479.800994873 486.2723083496 492.8486022949 499.5311889648 506.3236999512 513.2263793945 520.2412719727 527.3685302734 534.6088256836 541.9627075195 549.4310302734 557.0144042969 564.7141723633 572.5311279297 580.4666137695 588.5203857422 596.6942138672 604.9868774414 613.3989257812 621.9279785156 630.5734863281 639.3314819336 648.1998291016 657.1727294922 666.24609375 675.4124755859 684.6654052734 693.9954223633 703.3934936523 712.8479003906 722.3468017578 731.8762817383 741.4218139648 750.9664916992 760.4923095703 769.9807739258 779.4113769531 788.76171875 798.010925293 807.1118164062 816.0172729492 824.7041015625 833.1373291016 841.2880249023 849.1151123047 856.5985107422 863,7064208984 870,4326782227 876,7606811523 882,6848144531 888.2000732422 893.2838745117 897.9310302734 902.0885009766 905.7326049805 908.7697753906 911.140625 912.7100830078 913.3690795898 912.9760742188 911.3740844727 908.5197143555 904.2598876953 898.750793457 891.9694213867 884.0838012695 875.2294921875 865.4644165039 854.9758300781 843.6726074219 831.6422729492 818.7462158203 804.9005737305 790.1712036133 774.3870239258 757.8190917969 740.5634155273 722.8148803711 704.7708740234 686.6975708008 668.9193115234 651.5336914062 634.7631835938 618.5604858398 602.963684082 587.8557739258 573.2177734375 558.8845214844 544.7119140625 530.5932006836 516.3137207031 501.8442993164 487.0845031738 471.9536132812 456.4035949707 440.436706543 424.0209960938 407.3252868652 390.3911132812 373.4461975098 356.6494140625 340.2207946777 324.4081115723 309.3380126953 295.282989502 282.2343139648 270.2941894531 259.4216918945 249.5852966309 240.7608032227 $232.9066925049\ 226.0140991211\ 220.0310974121\ 214.9656982422\ 210.7919006348$ 207.4907989502 205.0547027588 203.3800964355 202.4358062744 201.9826049805 201.900100708 201.8273925781 201.4974060059 200.6394958496 198.8861999512 196.2557067871 192.4871063232 187.8547973633 182.3576965332 176.3186950684 170.0267944336 163.6060028076 157.4105072021 151.3603973389 145.6015930176 140.0075073242 134.5072937012 129.041595459 123.4709014893 117.8162002563 112.0274963379 106.1192016602 100.1056976318 94.03401947021 87.95099639893 81,90870666504 75,95171356201 70,13757324219 64,51909637451 59,16915130615 54.18452072144 49.61087036133 45.51261138916 41.98460006714 39.09035110474 36.9239616394 35.56446075439 35.1035118103 35.64754104614 37.22954177856 39.94784164429 43.7713508606 48.74024963379 54.77473068237 61.85581970215 69.87626647949 78.7618637085 88.40500640869 98.69725799561 109.5487976074 120.8426971436 132.5137023926 144.459197998 156.6343994141 168.9597930908 181.4029998779 193.9051055908 206.44090271 218.9656066895 231.4613037109 243.9033050537 256.258392334 268.4891052246 280.5744934082 292.4815063477 304.1948852539 315.6897888184 326.962310791 338.0022888184 348.8039855957 359,3588867188 369.6630859375 379.7107849121 389.4993896484 399.024810791 408.2861022949 417.2806091309 426.008392334 434.4685058594 442.6619873047 450.5892028809 458.2522888184 465.6530151367 472.7944030762 479.679107666 486.3114929199 492.695098877 498.8352050781 504.7365112305 510.4043884277 515.8447875977 521.0635986328 526.0670776367 530.8618774414 535.4545288086 539.8516235352 544.0604248047 548.0872192383 551.9392700195 555.6228027344 559.1450195312 562.5112915039 565.7286987305 568.8024291992 571.7387084961

```
574.5427246094 577.2200927734 579.7761230469 582.2163696289 584.5460205078
586.7708740234 588.8958740234 590.9271240234 592.8693847656 594.7288208008
596.5095214844 598.2169189453 599.8544921875 601.4273071289 602.938293457
604.3914794922 605.7896118164 607.1362304688 608.4340209961 609.6862792969
610.8953857422 612.0646972656 613.1964111328 614.2935180664 615.358215332
616.3933105469 617.4008789062 618.383605957 619.3433227539 620.2822265625
621.2022094727 622.1055297852 622.9935913086 623.8684082031 624.7313842773
625.5842895508 626.428527832 627.2653808594 628.0963745117 628.9227294922
629.7454223633 630.5656738281 631.3845214844 632.2028198242 633.021484375
633.8416137695 634.6635742188 635.4882202148 636.3159790039 637.1480102539
637.9843139648 638.825378418 639.6719970703 640.5244750977 641.3831176758
642.2482910156 643.1204223633 643.9998168945 644.8870239258 645.7822875977
646.6862792969 647.599609375 648.5228881836 649.4567871094 650.4016113281
651.3576049805 652.3209838867 653.2929077148 654.2753295898
87.18527984619 90.29528808594 93.41062164307 96.53273010254 99.6643371582
102.8127975464 105.976600647 109.1574020386 112.3544998169 115.5673980713
118.7957992554 122.0386962891 125.2958984375 128.5666046143 131.8504943848
135.1470947266 138.4559936523 141.7767028809 145.1089935303 148.4524993896
151.8070068359 155.1721038818 158.5476074219 161.9335021973 165.329498291
168.7355041504 172.1515960693 175.5776977539 179.0137939453 182.4600067139
185.9165039062 189.3834075928 192.8609008789 196.349395752 199.849105835
203.3603973389 206.8836975098 210.4192962646 213.9678955078 217.5299072266
221.1060028076 224.6967926025 228.3029022217 231.925201416 235.5643005371
239.2210998535 242.8964996338 246.5914001465 250.3067016602 254.0435943604
257.8030090332 261.5862121582 265.3941955566 269.2282104492 273.0895080566
276.9794006348 280.8991088867 284.8500061035 288.8334960938 292.8510131836
296.9039001465 300.9937133789 305.121887207 309.2900085449 313.4993896484
317.7517089844 322.0484008789 326.391204834 330.7813110352 335.2206115723
339.7105102539 344.2525939941 348.8482971191 353.499206543 358.2067871094
362.9726867676 367.7981872559 372.6849060059 377.6340942383 382.6473083496
387.7255859375 392.8706054688 398.0830993652 403.3645019531 408.7156066895
414.137512207 419.6311035156 425.1973876953 430.8374938965 436.5527954102
442.3450927734 448.2164001465 454.1693115234 460.2069091797 466.3322143555
472.5491943359 478.8602905273 485.2695007324 491.7780151367 498.3891906738
505.1030883789 511.9213867188 518.8441162109 525.8720703125 533.0051879883
540.2442016602 547.5894165039 555.0418701172 562.6016845703 570.2700805664
578.0468139648 585.9326782227 593.9263916016 602.0280151367 610.2351074219
618.5465698242 626.9586791992 635.4688110352 644.0714111328 652.7620849609
661.5338745117\ 670.3803710938\ 679.2927856445\ 688.262512207\ 697.2786865234
706.330078125 715.4044799805 724.4879760742 733.5662841797 742.6226196289
751.6411743164 760.6040039062 769.4907226562 778.2817993164 786.9409179688
795.4290161133 803.7150268555 811.7623291016 819.5452270508 827.0317993164
834.2064819336 841.0391845703 847.5338745117 853.6834716797 859.4885253906
864.9583129883 870.0667724609 874.8261108398 879.162902832 883.0720825195
886.4260253906 889.1801757812 891.1483154297 892.2310180664 892.2119750977
890,9237060547 888.2672729492 884.018371582 878.4180297852 871.36328125
```

```
863.2518920898 854.2841796875 844.4896240234 834.2490234375 823.3112792969
811.9583129883\ 799.8939819336\ 786.8834838867\ 772.9876708984\ 757.778503418
741.8599853516 725.2769775391 708.2407836914 690.9893188477 673.7564086914
657.0208740234 640.9370727539 625.617980957 611.0015869141 597.1456298828
583.8289794922 571.1328125 558.7797241211 546.5092163086 534.2354125977
521.6326904297 508.7420043945 495.4844970703 481.7396850586 467.5581970215
452.7579956055 437.3046875 421.412109375 405.0273132324 388.5557861328
372.0732116699 355.849609375 340.2525939941 325.3995056152 311.6708984375
298.9981079102 287.4197998047 276.8847961426 267.3446044922 258.7773132324
251.1078948975 244.3567962646 238.4405059814 233.4192047119 229.2662963867
226.0090942383 223.6806945801 222.18800354 221.5783996582 221.5489044189
222.0814971924 222.6495056152 223.0482025146 222.7837982178 221.3901977539
218.9393005371 214.9611053467 209.9779052734 203.8318023682 197.0995941162
190.2472991943 183.3614959717 177.021697998 170.9696044922 165.4358062744
160.178894043 155.0222930908 149.9340057373 144.671005249 139.2884063721
133.7176971436 127.9908981323 122.1958999634 116.304901123 110.3436965942
104.4154968262 98.54724121094 92.79804992676 87.18187713623 81.79371643066
76.7903137207 72.16031646729 67.91795349121 64.20807647705 61.0584602356
58.61634063721 56.90938186646 56.08041000366 56.27894973755 57.53911972046
59.99835968018 63.59463882446 68.41493988037 74.32792663574 81.34706878662
89.3141784668 98.16011047363 107.7470016479 117.9466018677 128.6649932861
139.7552947998 151.1674957275 162.7736968994 174.5516967773 186.407699585
198.3303985596 210.2563934326 222.1759033203 234.0442047119 245.8619995117
257.6198120117 269.2784118652 280.7958068848 292.1614074707 303.354888916
314.3599853516 325.1565856934 335.7414855957 346.1088867188 356.2528076172
366.1693115234 375.8536071777 385.3031921387 394.5147094727 403.4859924316
412.2153015137 420.7012939453 428.9431152344 436.9401855469 444.6931152344
452.2016906738 459.4678955078 466.4926147461 473.278503418 479.8275146484
486.1431884766 492.2284851074 498.087890625 503.7250976562 509.1453857422
514.3532104492 519.3541870117 524.1538085938 528.7578735352 533.1723022461
537.4030761719 541.4567260742 545.3391113281 549.0565795898 552.6149902344
556.0208129883 559.2791748047 562.3964233398 565.3773193359 568.227722168
570.9522705078 573.5567016602 576.0454711914 578.4240722656 580.6973876953
582.8707275391 584.9487915039 586.9373779297 588.8411865234 590.6655273438
592.4144897461 594.0932006836 595.705078125 597.2545776367 598.7446289062
600.1790161133 601.5604248047 602.8922729492 604.1771240234 605.4179077148
606.6171875 607.7780761719 608.9027709961 609.9942016602 611.0545043945
612.0863037109 613.0916137695 614.0729980469 615.0322875977 615.9716796875
616.8930053711\ 617.7982788086\ 618.6889038086\ 619.5670166016\ 620.4337768555
621.2910766602 622.1400146484 622.9821777344 623.8187255859 624.6508789062
625.479675293 626.3065185547 627.132019043 627.9572143555 628.7828979492
629.6101074219 630.4392700195 631.2711791992 632.1065063477 632.9459228516
633.7894897461 634.6381225586 635.4921264648 636.3519287109 637.2180175781
638.0903930664 638.9697265625 639.8560791016 640.7501831055 641.6522216797
642.5623779297 643.4813842773 644.4094848633 645.3469238281 646.2932128906
647.2487792969 648.2105102539 649.17578125 650.1458740234
```

```
84.98314666748 88.0904083252 91.20559692383 94.32675170898 97.45449829102
100.5951004028 103.7484970093 106.9166030884 110.0989990234 113.2959976196
116.5071029663 119.7321014404 122.9704971313 126.2219009399 129.4859008789
132,7621002197 136,050201416 139,3497009277 142,6605072021 145,9819946289
149.3141021729 152.6566009521 156.0090942383 159.3715057373 162.7436065674
166.1253967285 169.5167999268 172.9178009033 176.3283996582 179.7485961914
183.1784973145 186.6183929443 190.0684051514 193.5287017822 196.9996948242
200.4817047119 203.9750061035 207.4799957275 210.9971923828 214.5272064209
218.0704956055 221.6277008057 225.1994018555 228.7864074707 232.3894042969
236.0092010498 239.6466064453 243.3025054932 246.9779968262 250.6737976074
254.391204834 258.1311035156 261.8947143555 265.6831970215 269.4975891113
273.3393859863 277.2096862793 281.1097106934 285.0409851074 289.004699707
293.0022888184 297.0354003906 301.1050109863 305.2130126953 309.3604125977
313.5491027832 317.7803039551 322.0556945801 326.3764038086 330.7443847656
335.1607971191 339.6272888184 344.1452941895 348.7163085938 353.3416137695
358.0228881836 362.7611999512 367.5582885742 372.4154052734 377.3338012695
382.3146972656 387.3594055176 392.4689025879 397.6444091797 402.8866882324
408.196685791 413.5752868652 419.0234985352 424.5421142578 430.1323852539
435.7958068848 441.5342102051 447.3497009277 453.2449951172 459.2226867676
465.2861022949 471.4375 477.6802062988 484.015411377 490.4460144043 496.9718933105
503.5946044922 510.3139953613 517.1306152344 524.0441894531 531.0554199219
538.1641235352 545.3709106445 552.67578125 560.0795288086 567.5811767578
575.1815795898 582.8790283203 590.6729736328 598.5609741211 606.5416259766
614.6107788086 622.7659301758 631.0012817383 639.3128051758 647.6931762695
656.1365966797 664.6345214844 673.178527832 681.7590942383 690.3654785156
698.9866943359 707.6102294922 716.2232055664 724.8109741211 733.3599853516
741.853515625 750.2750244141 758.6060180664 766.8237304688 774.9047241211
782.8002929688 790.4542236328 797.8612060547 805.0021972656 811.8665161133
818.4296875 824.7009887695 830.6743774414 836.3693237305 841.8035888672
846.9639282227 851.8596801758 856.4268188477 860.6439208984 864.391784668
867.5997924805 870.0767822266 871.6843261719 872.1646728516 871.309387207
868.9257202148 864.7501220703 859.0023803711 851.5662231445 843.0872802734
834.0081787109 824.2728881836 814.1812744141 803.6660766602 793.1547241211
782.1486206055 770.2122192383 757.2094726562 742.5336303711 727.0770874023
711.2000732422 694.8718261719 678.2291259766 661.6641845703 645.8695068359
631.0355834961 617.1837768555 604.1859130859 591.9852294922 580.4412841797
569.7202758789 559.4185180664 549.0875854492 538.6420288086 527.6964111328
516.3458862305 504.5346069336 492.2002868652 479.4625854492 465.9363098145
451.4143066406 436.2290039062 420.404296875 404.3367004395 388.1130981445
372.0086975098 356.4682922363 341.7384033203 328.3500061035 316.1097106934
304.8829040527 294.6571044922 285.3994140625 277.0510864258 269.5215148926
262.8312988281 256.903503418 251.8177947998 247.5738983154 244.2516937256
241.9181060791 240.5520935059 240.2104949951 240.6578979492 241.8403930664
243.2250976562 244.5372009277 245.066192627 244.1437072754 241.8385925293
237.7207946777 232.2485046387 225.2667999268 217.587097168 209.9886932373
202.5814971924 196.0086975098 190.0227050781 184.8023071289 180.012802124
```

```
175.3052978516 170.6434020996 165,737197876 160,6295013428 155.2601013184
149.7117004395 144.1587982178 138.4786987305 132.617401123 126.7733001709
121.0546035767 115.4119033813 109.7642974854 104.3078994751 99.32736968994
94.67517089844 90.26125335693 86.2978515625 82.89015960693 80.12242126465
77.99054718018 76.69677734375 76.47260284424 77.36486816406 79.50888824463
82.87217712402 87.52601623535 93.35418701172 100.3355026245 108.3128967285
117.1770019531 126.7782974243 136.9562072754 147.6011047363 158.5518951416
169.7449035645 181.0574951172 192.458694458 203.87109375 215.2796020508
226.6403045654 237.9429016113 249.1605072021 260.298614502 271.3588867188
282.3062133789 293.1076965332 303.7525939941 314.2250061035 324.5155029297
334.6086120605 344.503112793 354.1944885254 363.6796875 372.9559020996
382.0208129883 390.8721008301 399.5079956055 407.9262084961 416.125793457
424.104888916 431.8633117676 439.399597168 446.7143859863 453.8070068359
460.6788024902 467.3299865723 473.7627868652 479.9782104492 485.979309082
491.7681884766 497.3485107422 502.7235107422 507.8973999023 512.8740234375
517.6583251953 522.2548828125 526.669128418 530.9061279297 534.9711303711
538.8701171875 542.608215332 546.19140625 549.6248168945 552.9144287109
556.0648193359 559.0817260742 561.9697265625 564.7340087891 567.3792114258
569.9102172852 572.3314819336 574.6480712891 576.8646240234 578.9860839844
581.0170288086 582.9625854492 584.8272705078 586.6162109375 588.3331298828
589.9827270508 591.5681762695 593.0938720703 594.5625 595.9776000977 597.3416748047
598.6580810547 599.9293212891 601.1580810547 602.3472290039 603.4990844727
604.6162719727\ 605.7014770508\ 606.7567749023\ 607.7847900391\ 608.7874145508
609.7670898438 610.7255249023 611.6651000977 612.5872802734 613.4940795898
614.3870849609 615.2681274414 616.1383056641 616.9995727539 617.8530273438
618.700012207 619.541809082 620.3795776367 621.2144165039 622.0474243164
622.8792724609 623.7111206055 624.5437011719 625.3778076172 626.2141113281
627.0531005859 627.8955078125 628.7421264648 629.5928955078 630.4487304688
631.3098754883 632.1768798828 633.0499267578 633.9293212891 634.8154296875
635.7084960938 636.6087036133 637.5166015625 638.4323120117 639.3560791016
640.2880249023 641.2282104492 642.1757202148 643.1306152344 644.0897216797
645.0532226562 646.0230712891
82.7663192749 85.87734985352 88.99195098877 92.1096496582 95.23307037354
98.36681365967 101.5106964111 104.6672973633 107.8361968994 111.0183029175
114.2132034302 117.4207992554 120.6410980225 123.8735961914 127.1182022095
130.3744049072 133.641998291 136.9205932617 140.2100067139 143.5097045898
146.8197021484 150.1394958496 153.4691009521 156.8081054688 160.1564941406
163.5140991211 166.8809051514 170.2568054199 173.6417999268 177.0359954834
180.4394989014 183.8522949219 187.2747039795 190.7068939209 194.1492004395
197.6016998291 201.0650024414 204.5393066406 208.025100708 211.5229949951
215.0334014893 218.5567932129 222.0941009521 225.6455993652 229.2124023438
232,7949981689 236,3941955566 240,0110931396 243,6463928223 247,3011016846
250.9761962891 254.6726989746 258.3916931152 262.1343994141 265.9017944336
269.6951904297 273.5156860352 277.3646850586 281.2434082031 285.1531982422
289.0953063965 293.0712890625 297.0822143555 301.129699707 305.2150878906
309.3398132324 313.5051879883 317.712890625 321.9641113281 326.2604980469
```

330.6032104492 334.9939880371 339.4339904785 343.9248046875 348.467590332 353.0639953613 357.7152099609 362.4224853516 367.187286377 372.0108032227 376.8941040039 381.8385009766 386.8447875977 391.9143066406 397.0476989746 402.2457885742 407.5094909668 412.8393859863 418.2366027832 423.7019042969 429.2366027832 434.8422851562 440.520690918 446.2741088867 452.1046142578 458.0151977539 464.007598877 470.0848999023 476.2478027344 482.4988098145 488.837890625.495.2665100098.501.7839050293.508.3908081055.515.0867919922 521.8720703125 528.7462768555 535,709777832 542.7622070312 549.9036865234 557.1334228516 564.4514160156 571.8557128906 579.3455200195 586.9179077148 594.5714111328 602.3015136719 610.1054077148 617.977722168 625.9135742188 633.9069213867 641.9509277344 650.0380249023 658.1599731445 666.3082885742 674.4724121094 682.6431884766 690.8082885742 698.957824707 707.0775146484 715.1569824219 723.1801147461 731.1353759766 739.0042724609 746.7750854492 754.4412231445 761.9395751953 769.1978759766 776.2293701172 783.0258178711 789,5770263672 795,8668823242 801.9108886719 807,7014770508 813,2808227539 818.673828125 823.8801879883 828.9244995117 833.7291870117 838.2935791016 842.4652709961 846.1890258789 849.233215332 851.4788818359 852.5806884766 852.3804931641 850.4658203125 846.5842285156 840.8189086914 832.8706054688 823.9443969727 814.5770263672 804.7097167969 795.0294189453 785.1939697266 775.9326782227 766.4957275391 755.9537963867 744.0941772461 729.9146728516 714.8557739258 699.2391967773 683.2490234375 667.3303222656 651.5571289062 636.7150878906 623.1347045898 610.4152832031 598.7064208984 588.1198730469 578.3162841797 569.6876220703 561.5374755859 553.1212768555 544.4191894531 534.9475097656 524.9357299805 514.3765869141 503.3247070312 492.1901855469 480.0484008789 466.7629089355 452.5006103516 437.0719909668 421.2981872559 405.0887145996 388.8634033203 373.3877868652 358.8435058594 345.7934875488 334.0036010742 323.1028137207 313.116394043 304.1034851074 295.9363098145 288.4726867676 281.7644042969 275.6933898926 270.4083862305 265.9085083008 262.3486938477 259.8432006836 258.4288024902 258.2301940918 259.0297851562 260.8778076172 263.111907959 265.6343994141 267.220489502 267.1279907227 265.283996582 260.9324951172 254.833694458 246.6166992188 237.6179046631 228.9918060303 220.8876037598 214.1837005615 208.3903961182 203.7019958496 199.5722961426 195.3883056641 191.1737976074 186.5467071533 181.6125946045 176.4219055176 171.0446014404 165.8179016113 160.4355010986 154.7680053711 149.1089935303 143.4812011719 137.8917999268 132.2263946533 126.7204971313 121.8125991821 117.2057037354 112.6865005493 108.5286026001 104.7611999512 101.5798034668 98.89993286133 97.02925872803 96.28407287598 96.71349334717 98.4884185791 101.5539016724 106.054901123 111.7947006226 118.8050003052 126.8489990234 135.8182067871 145.5202941895 155.7512054443 166.4008026123 177.2593994141 188.2870025635 199.3278961182 210.3804931641 221.3531951904 232.2563934326 243.0460968018 253.7308044434 264.2907104492 274.740814209 285.091003418 295.3140869141 305.3909912109 315.308013916 325.0552978516 334.6246948242 344.0100097656 353.2095031738 362.2232055664 371.0476074219 379.6846008301 388.1303100586 396.3857116699 404.4475097656 412.3160095215 419.9885864258 427.4646911621 434.7430114746 441.8225097656 448.702911377 455.3833007812 461.8642883301 468.1455078125 474.2284851074 480.1135864258

```
485.8031921387 491.2984008789 496.6025085449 501.7174987793 506.6471862793
511.3945922852 515.9641113281 520.3593139648 524.5850830078 528.6458129883
532.5463256836 536.2913818359 539.8862915039 543.3358764648 546.6450195312
549.8187866211 552.8618164062 555.7786865234 558.57421875 561.2526855469
563.8184814453 566.276184082 568.6301269531 570.8848266602 573.0443725586
575.1138916016 577.0974731445 578.9998779297 580.825378418 582.5786132812
584.2630004883 585.8831176758 587.4420166016 588.9434204102 590.3900756836
591.7854003906 593.1317749023 594.4323120117 595.6892700195 596.9058227539
598.0839233398 599.2265014648 600.3358154297 601.4144287109 602.4644165039
603.4880981445 604.487487793 605.4650878906 606.4224243164 607.3618164062
608.2844238281 609.1926269531 610.0875244141 610.9710083008 611.8444213867
612.7094116211 613.5670166016 614.4187011719 615.2655029297 616.1087036133
616.94921875 617.7880859375 618.6262207031 619.4644775391 620.3037109375
621.1444702148 621.9876098633 622.8336181641 623.6831054688 624.5366210938
625.3944702148 626.2573242188 627.1254272461 627.9993286133 628.8790283203
629.7650146484 630.6574707031 631.5567016602 632.4628295898 633.3759765625
634.2963867188 635.2241821289 636.1591186523 637.1013183594 638.0493774414
639.0034790039 639.9616699219 640.9221191406 641.8856811523
80.5524597168 83.65976715088 86.77095794678 89.88529205322 93.00388336182
96.13031768799 99.26519012451 102.410697937 105.5668029785 108.7345962524
111.9140014648 115.1051025391 118.307800293 121.5220031738 124.7475967407
127.9841995239 131.2315979004 134.4895019531 137.7577972412 141.0359954834
144.3238983154 147.621307373 150.9279937744 154.2438049316 157.5684967041
160.9019927979 164.2442016602 167.5950927734 170.9546966553 174.3229064941
177.6999053955 181.0856933594 184.4804992676 187.8845062256 191.2980041504
194.7210998535 198.154296875 201.5979003906 205.0523071289 208.5178985596
211.995300293 215.4850006104 218.9875030518 222.5036010742 226.033996582
229.5792999268 233.1403045654 236.7178955078 240.3128967285 243.9263000488
247.5588989258 251.211807251 254.8860931396 258.5827941895 262.3028869629
266.0477905273 269.8183898926 273.6162109375 277.442199707 281.2977905273
285.1842041016 289.1028137207 293.0548095703 297.0416870117 301.0646972656
305,1253967285 309,2247924805 313,3646850586 317,5461120605 321,7705993652
326.0396118164 330.3544006348 334.7163085938 339.1267089844 343.5869140625
348.0983886719 352.662109375 357.2796020508 361.9519042969 366.6805114746
371.4660949707 376.3100891113 381.2132873535 386.1767883301 391.2012023926
396.2875061035 401.4361877441 406.6480102539 411.9238891602 417.2644042969
422.6706848145 428.1441040039 433.6859130859 439.2980957031 444.982208252
450,7409057617 456.5752868652 462.4881896973 468.4800109863 474.5531005859
480.7070007324 486.9429931641 493.2604064941 499.6597900391 506.1402893066
512.7020874023 519.3444213867 526.0673828125 532.8701782227 539.7529296875
546.7138061523 553.7529296875 560.8676147461 568.0571289062 575.3178710938
582.6483154297 590.0435791016 597.5006713867 605.0139770508 612.578918457
620.1889038086 627.8377075195 635.5178222656 643.2213745117 650.9404296875
658.665222168 666.3873291016 674.0958251953 681.7819824219 689.4337158203
697.0421142578 704.5936279297 712.079284668 719.4846191406 726.8018798828
734.0223999023 741.0963745117 747.9672851562 754.637512207 761.0927734375
```

767.3308105469 773.334777832 779.1345214844 784.7360229492 790.1906738281 795.5302124023 800.7786865234 805.9686889648 811.033203125 815.9630737305 820.6129760742 824.8923950195 828.6060791016 831.5963745117 833.536315918 834.2194824219 833.0728149414 829.7114868164 823.9918823242 815.515625 806.0092163086 796.1516723633 786.1074829102 776.9445800781 768.1754150391 760.6533203125 753.3555908203 744.6591186523 734.0324707031 720.6597900391 705.9691772461 689.9376220703 673.6801757812 658.7302246094 644.0737304688 630.170715332 617.7066040039 605.7855834961 594.9586181641 585.9127197266 577.959777832 571.4544067383 565.5559082031 559.0236206055 551.8980712891 543.7014770508 534.7830810547 525.2178955078 515.4163208008 505.9395141602 495.4638977051 483.6810913086 470.5042114258 455.3830871582 439.6221008301 423.1885070801 406.5765075684 391.1748046875 376.9312133789 364.2294921875 352.8846130371 342.3198852539 332.5249938965 323.6889038086 315.6408996582 308.1593933105 301.3035888672 294.9574890137 289.2915039062 284.345703125 280.3351135254 277.4410095215 275.7861938477 275.5310058594 276.5981140137 279.0517883301 282.3333129883 286.2354125977 289.2273864746 290.4143981934 289.3280029297 284.7210998535 277.6236877441 267.8181152344 257.0210876465 247.0113983154 238.0735931396 231.3265075684 226.0010986328 222.0639038086 218.8054962158 215.2891998291 211.5444946289 207.0818939209 202.1889038086 197.1248931885 191.9745025635 187.0776977539 182.0505065918 176.7783966064 171.4382019043 165.8222045898 160.1582946777 154.5532073975 149.1040039062 144.2445983887 139.6925048828 135.2449951172 130.966003418 126.7356033325 122.9428024292 119.6533966064 117.1051025391 115.7110977173 115.5895996094 116.9102020264 119.6552963257 123.964302063 129.6575927734 136.7160949707 144.904296875 154.0520935059 163.9425048828 174.3139038086 185.0335998535 195.871307373 206.7698059082 217.582901001 228.2998962402 238.8520965576 249.2485046387 259.4693908691 269.5264892578 279.4216003418 289.172088623 298.8012084961 308.2896118164 317.6285095215 326.8082885742 335.8232116699 344.6684875488 353.338104248 361.8374023438 370.169708252 378.3330078125 386.329498291 394.1578063965 401.8183898926 409.3095092773 416.6307983398 423.7804870605 430.7573852539 437.5600891113 444.1871032715 450.6376037598 456.9101867676 463.0049133301 468.9205932617 474.657989502 480.216796875 485.5986022949 490.803894043 495.8348999023 500.6931152344 505.3815917969 509.9024963379 514.2595214844 518.4556274414 522.4948730469 526.3812255859 530.1187744141 533.7117919922 537.1646728516 540.4819946289 543.6679077148 546,7271118164 549,6633300781 552,4813232422 555,1848754883 557,7783203125 560,2653198242 562.6503295898 564.9370727539 567.1301879883 569.2332763672 571.2509765625 573.1873168945 575.0465698242 576.832824707 578.5501708984 580.2020263672 581.7924804688 583.3242797852 584.8012695312 586.2257080078 587.6008911133 588.9290771484 590.2133789062 591.455871582 592.6596069336 593.8264770508 594.9594116211 596.0603027344 597.1318969727 598.1760864258 599.1953735352 600.1915283203 601.1666259766 602.1223754883 603.0610961914 $603.9840087891\ 604.8931274414\ 605.7896728516\ 606.6755981445\ 607.5520019531$ 608.4204101562 609.2819824219 610.1381225586 610.9896240234 611.8380126953 612.6840820312 613.5286865234 614.3729248047 615.2174072266 616.0629272461 $616.9102783203\ 617.7600708008\ 618.6129150391\ 619.4691162109\ 620.3294067383$

```
621.1939697266 622.0637207031 622.9384765625 623.8187866211 624.705078125
625.5972900391 626.4957275391 627.4005737305 628.3120117188 629.2299804688
630.1547241211 631.0861206055 632.0236206055 632.9672851562 633.9163208008
634.8698730469 635.8267822266 636.7868041992 637.7509155273
78.33276367188 81.43824005127 84.5458984375 87.65511322021 90.76796722412
93.8871307373 97.01306152344 100.1480026245 103.2919006348 106.4461975098
109.6106033325 112.785697937 115.9713973999 119.1678009033 122.3747024536
125.5921020508 128.8197021484 132.0572052002 135.3045043945 138.5612945557
141.8273925781 145.1026000977 148.386505127 151.6790924072 154.9801940918
158.2897033691 161.6074066162 164.933303833 168.2675018311 171.6098022461
174.9602966309 178.3191070557 181.6864013672 185.0621948242 188.4468994141
191.8406066895 195.2436981201 198.6564941406 202.0794067383 205.5126953125
208.9571075439 212.412902832 215.8807983398 219.3612976074 222.8551940918
226.3630065918 229.8856964111 233.4239044189 236.9785003662 240.5503997803
244.1403961182 247.7496948242 251.3789978027 255.0294952393 258.7023010254
262.3984985352 266.1191101074 269.8653869629 273.6384887695 277.4397888184
281.2702941895 285.1314086914 289.0244140625 292.9505004883 296.9110107422
300.907409668 304.9407958984 309.0126037598 313.1241149902 317.2767028809
321.4717102051 325.7103881836 329.9941101074 334.3240966797 338.7015991211
343.1279907227 347.604309082 352.1318054199 356.7117004395 361.3452148438
366.033203125 370.7768859863 375.5768127441 380.434387207 385.3497924805
390.3243103027 395.3581848145 400.4522094727 405.6068115234 410.8229064941
416.1011962891 421.4426879883 426.8483886719 432.3198852539 437.8584899902
443.4661865234 449.1437988281 454.8937988281 460.7160949707 466.6129150391
472.5834960938 478.6290893555 484.7488098145 490.9431152344 497.2107849121
503.5520019531 509.9653930664 516.451171875 523.0078125 529.6351928711
536.3311767578 543.0955200195 549.924987793 556.8186035156 563.7725830078
570,7847290039 577.8500976562 584.9655151367 592.1251220703 599.3240966797
606.5560913086\ 613.8146972656\ 621.0928955078\ 628.3826293945\ 635.6766967773
642.9655761719 650.2426147461 657.4965209961 664.7213134766 671.9047241211
679.041809082\ 686.1193847656\ 693.1337280273\ 700.0706787109\ 706.9260864258
713.6878051758 720.3239135742 726.7965698242 733.0969848633 739.2039794922
745.1218261719 750.8302001953 756.3759765625 761.7659301758 767.0731201172
772.3115234375 777.5581054688 782.8436279297 788.1264038086 793.4235839844
798.5311279297 803.3671875 807.7387695312 811.4611206055 814.2719116211
816.0112304688 815.8734741211 813.6563110352 808.5883789062 800.2476806641
789,9567871094 778.8020019531 768.1893920898 760.1359863281 753.8386230469
748.8754272461 744.0966186523 737.2744750977 728.3709716797 716.8063964844
702.0994262695 684.3270263672 667.0308227539 652.9791259766 640.9442749023
629.1196289062\ 617.045715332\ 604.7083740234\ 593.8588867188\ 585.8466796875
580.2457885742 576.1909790039 572.2946166992 567.5927734375 561.6419067383
554.4252929688 546.295715332 537.25 528.3060302734 520.0706176758 511.4930114746
502.4736022949 491.0846862793 476.5476989746 460.0598144531 442.3681945801
425.486114502 410.4957885742 397.1575927734 384.8232116699 373.4083862305
362.9059143066 353.2012939453 344.5252990723 336.5311889648 328.9508972168
321.8280029297 315.0354919434 308.8031921387 303.2037963867 298.5380859375
```

```
295.029510498 292.8947143555 292.3259887695 293.3662109375 296.1346130371
300.1734008789 305.2976074219 310.1235961914 313.5942077637 313.7803955078
309.1953125 300.558807373 288.7912902832 276.1098022461 264.1364135742
254.4156036377 247.5699005127 243.0417938232 240.1602020264 237.7241973877
234.9794006348 231.3896026611 226.8820953369 221.8347015381 216.9015960693
212.1143035889 207.5850067139 203.2339935303 198.8569030762 193.9956054688
188.1511993408 182.1058959961 176.5767059326 171.4692993164 166.6918029785
162.2673034668 158.1840057373 153.9806060791 149.188293457 144.5054931641
140.3397064209 137.1315002441 134.9994049072 134.1632995605 134.9221038818
137.216506958 141.3302001953 146.9561004639 154.1510009766 162.5605010986
171.9904022217 182.1721954346 192.7550048828 203.6181945801 214.466293335
225.2731933594 235.862197876 246.2537994385 256.3741149902 266.2567138672
275.8911132812 285.3060913086 294.5185852051 303.5520935059 312.4432983398
321.1781921387 329.7662963867 338.1969909668 346.4775085449 354.5934143066
362.5459899902 370.3403015137 377.9901123047 385.4924926758 392.8512878418
400.0640869141 407.1343994141 414.0591125488 420.8388977051 427.4710083008
433.9548034668 440.287902832 446.4685974121 452.4953918457 458.3662109375
464.0804138184 469.6359863281 475.0332946777 480.2708129883 485.3499145508
490.2695922852 495.0320129395 499.637298584 504.0881958008 508.3858947754
512.5336303711 516.5333862305 520.3889770508 524.1032714844 527.6801757812
531.1231079102 534.4359741211 537.6226806641 540.6870727539 543.6328735352
546.4641113281 549.1842041016 551.7971191406 554.3062744141 556.7155761719
559.0286254883 561.2493286133 563.3812255859 565.4282836914 567.3947143555
569.283996582 571.100402832 572.8474121094 574.5288696289 576.1481933594
577.7088012695 579.2136230469 580.6655883789 582.0676269531 583.4224243164
584.7321777344 585.9998779297 587.227722168 588.4182739258 589.5737304688
590.696472168 591.7888183594 592.8532104492 593.891418457 594.9058837891
595.8983154297 596.8707275391 597.8248291016 598.7625732422 599.6854248047
600.5952758789 601.4932861328 602.3814086914 603.2604980469 604.1322021484
604.9974975586 605.8577880859 606.7139892578 607.5673828125 608.4187011719
609.2689819336 610.1190185547 610.9696044922 611.8214111328 612.6751098633
613.5313110352 614.3906860352 615.2534790039 616.1204223633 616.9916992188
617.8679199219 618.7490844727 619.6358032227 620.5280761719 621.4262084961
622.3303222656 623.2404174805 624.1566772461 625.0792236328 626.0076293945
626,9420776367 627.8818969727 628.8270874023 629.7766113281 630.7302246094
631.6868286133 632.6448974609 633.6055297852
76.11372375488 79.2149887085 82.31754302979 85.4214630127 88.5280380249
91.63941955566 94.75640869141 97.88072967529 101.012802124 104.1537017822
107.3035964966 110.4632034302 113.6323013306 116.8113021851 120 123.1985015869
126.40650177 129.6239013672 132.8506011963 136.0861968994 139.3305969238
142.5836029053 145.8450012207 149.1145935059 152.3921966553 155.6777038574
158.9710998535 162.2720947266 165.5807952881 168.8972015381 172.2214050293
175.5532073975 178.8928985596 182.2406005859 185.596496582 188.9608001709
192.3338012695 195.7158050537 199.1071014404 202.5081939697 205.9194030762
209.341293335 212.7745056152 216.2194061279 219.6766967773 223.1470947266
226.6313018799 230.1300048828 233.6441040039 237.1743927002 240.7218017578
```

244.2872009277 247.8715057373 251.4757995605 255.1009979248 258.7484130859 262.4187927246 266.1135864258 269.8337097168 273.5805053711 277.3550109863 281.1585998535 284.9923095703 288.8575134277 292.7554931641 296.6874084473 300.6546020508 304.6582946777 308.699798584 312.7804870605 316.9013977051 321.0639953613 325.2694091797 329.5188903809 333.8135986328 338.1549072266 342.5437011719 346.9814147949 351.4688110352 356.0072937012 360.5975952148 365.2409973145 369.9378967285 374.6895141602 379.496307373 384.3591003418 389.2782897949 394.2546081543 399.2883911133 404.3804016113 409.5310058594 414.7410888672 420.0114135742 425.3431091309 430.7370910645 436.1950073242 441.7172851562 447.3057861328 452.9606018066 458.6831054688 464.4728088379 470.3305053711 476.2553100586 482.2473144531 488.3052978516 494.4289855957 500.6171875 506.8693847656 513.1838989258 519.5601196289 525.9956054688 532.4895019531 539.0385742188 545.641418457 552.2935180664 558.9926757812 565.7337036133 572.512878418 579.3245239258 586.1633911133 593.0228881836 599.8969726562 606.7781982422 613.6591796875 620.5327148438 627.3900146484 634.2244262695 641.0264892578 647.7902832031 654.5059814453 661.1694946289 667.7708129883 674.3073120117 680.7694702148 687.1555175781 693.4625854492 699.6594238281 705.7062988281 711.6060791016 717.3430175781 722.9204101562 728.3272094727 733.6008911133 738.7512817383 743.8552856445 748.9423217773 754.1171875 759.4326782227 764.8850097656 770.5244140625 776.0827026367 781.4118041992 786.3920288086 790.8323974609 794.6359863281 797.5894165039 798.9843139648 798.6478271484 795.2122802734 787.9608764648 777.3900146484 762.4083251953 749.0261230469 744.2553100586 742.8413696289 741.3311767578 739.4500732422 734.8046264648 728.0869140625 720.1699829102 706.5598144531 682.8790283203 660.6118164062 650.1248779297 643.8555297852 635.3773803711 623.8635864258 608.0131835938 594.1420898438 587.9506225586 585.8596191406 584.7022705078 583.1118774414 579.7457275391 574.5468139648 567.5833129883 559,5250244141 550.5350952148 541.9848022461 534.3270874023 527.7415161133 523.9116821289 516.830078125 501.6856079102 482.7745056152 462.3237915039 443.9096069336 431.3522949219 420.6994018555 408.2095947266 395.8630981445 385,2261962891 375.5956115723 366.9327087402 358.9327087402 351.1524047852 343.6278076172 336.1729125977 329.1192932129 322.6430053711 317.0642089844 312.6794128418 309.7543945312 308.5367126465 309.1614074707 311.770690918 316.1752929688 322.2481994629 329.2486877441 337.066192627 340.6838989258 335.0690917969 323.673614502 309.4078979492 294.1762084961 279.6405944824 268.3605957031 262.403503418 259.5372009277 258.2012939453 257.0292053223 254.8524017334 251.2951049805 245.908203125 240.1190032959 235.433807373 231.242401123 227.029006958 223.4351959229 221.2019042969 217.7993927002 210.5256958008 202.878692627 198.1217956543 194.1206970215 189.112701416 184.5359039307 181.7292022705 178.3856964111 172.3578033447 165.9447021484 160.9371948242 157.1112976074 154.1959991455 152.5388946533 152.5755004883 154.3441009521 158.1647033691 163.7554016113 171.1094970703 179.8419952393 189.6439056396 200.2097930908 211.0950927734 222.1517028809 233.0646057129 243.7931060791 254.1772003174 264.2344055176 273.9184875488 283.2679138184 292.299407959 301.0505065918 309.5609130859 317.8586120605 325.9894104004 333.9538879395 341.7731933594 349.446685791 356.9885864258 364.3782958984

```
371.6047058105 378.6896057129 385.6549072266 392.4979858398 399.2203979492
405.8215026855 412.3055114746 418.6697998047 424.9139099121 431.0354003906
437.0327148438 442.9034118652 448.6447143555 454.2549133301 459.7308959961
465.0712890625 470.2735900879 475.3369140625 480.2593994141 485.0409851074
489.6807861328 494.1794128418 498.5367126465 502.7543029785 506.8328857422
510.7749938965 514.5819702148 518.2570800781 521.8024291992 525.2213745117
528.516784668 531.6920776367 534.7504882812 537.6953735352 540.5300292969
543.2576293945 545.8817138672 548.4052734375 550.8319091797 553.1646118164
555.4069824219 557.5623779297 559.6342773438 561.6262207031 563.541809082
565.3847045898 567.1586303711 568.8665771484 570.5125732422 572.0991821289
573.6301269531 575.1074829102 576.5347900391 577.9141235352 579.2484130859
580.5396118164 581.7905273438 583.0034179688 584.1806030273 585.3242797852
586.4368896484 587.5203857422 588.5772705078 589.6093139648 590.6187133789
591.6071777344 592.5767822266 593.5288696289 594.4656982422 595.3883056641
596.2987060547 597.1981201172 598.0880126953 598.9697265625 599.8444213867
600.7133178711 601.5776977539 602.4384155273 603.2965698242 604.1530761719
605.0087890625 605.8645019531 606.7208862305 607.5786743164 608.4387207031
609.3012084961 610.1668701172 611.036315918 611.9094848633 612.7871704102
613.6696777344 614.5571899414 615.4498901367 616.3480224609 617.2517700195
618.1610717773 619.076171875 619.9970703125 620.9235839844 621.8555297852
622.7927856445 623.7349243164 624.6815185547 625.6317749023 626.5855102539
627.5416259766 628.5001220703 629.4614257812
73.89514160156 76.99105072021 80.0881729126 83.18560791016 86.28513336182
89.38847351074 92.49622344971 95.61009216309 98.73037719727 101.8582992554
104.994102478 108.1384963989 111.2913970947 114.4533004761 117.6241989136
120.8041000366 123.9927978516 127.1903991699 130.3966064453 133.6112060547
136.834197998 140.0652008057 143.3041992188 146.5507965088 149.8050994873
153,066696167 156,3358001709 159,6119995117 162,895401001 166,1860046387
169.483795166 172.7886962891 176.1009063721 179.4203948975 182.7476043701
186.0825042725 189.4253997803 192.7765960693 196.1363983154 199.5050964355
202.8831939697 206.271194458 209.6694946289 213.078704834 216.49949646
219.9322967529 223.3780059814 226.8372039795 230.3106994629 233.7993927002
237.3040008545 240.8255004883 244.3647003174 247.9226989746 251.5003051758
255.0986938477 258.7189025879 262.3619995117 266.0291137695 269.7213134766
273.4396972656 277.1856079102 280.9601135254 284.7643127441 288.599609375
292.4671020508 296.3680114746 300.3035888672 304.2750854492 308.2836914062
312.3305053711 316.4169921875 320.5440063477 324.7130126953 328.924987793
333.1812133789 337.4826049805 341.8304138184 346.2254943848 350.6690063477
355.1618041992 359.7048950195 364.2988891602 368.9447937012 373.6430969238
378.3944091797 383.1991882324 388.0581054688 392.9713134766 397.9395141602
402.962890625 408.0421142578 413.1777038574 418.370513916 423.6207885742
428.9302062988 434.298614502 439.7276000977 445.216796875 450.7674865723
456.378692627 462.0513916016 467.7840881348 473.5770874023 479.4288024902
485.3388977051 491.3056030273 497.3283996582 503.4049987793 509.5346984863
515.7144165039 521.9431762695 528.2172241211 534.5346069336 540.8909301758
547.2830810547 553.7061157227 560.1555786133 566.625793457 573.111328125
```

```
579.6052246094 586.1013793945 592.592590332 599.071105957 605.5302734375
611.9614257812 618.3588256836 624.7125244141 631.0192260742 637.2681274414
643.4589233398 649.5808105469 655.6369018555 661.6166992188 667.5266723633
673.367980957 679.1129150391 684.7166748047 690.1967773438 695.545715332
700.7673950195 705.8594970703 710.8482055664 715.732421875 720.6022949219
725.4467773438 730.4603271484 735.6226806641 741.1041870117 746.9805297852
752.8939208984 758.7255859375 764.2536010742 769.2102050781 773.6967773438
777.3743286133 780.137878418 781.9158935547 780.954284668 776.2337036133
766.5593261719 748.7459106445 733.9694213867 733.792175293 738.3493041992
740.4987792969 740.6583862305 737.4536132812 731.8300170898 726.8577270508
715.9061889648 689.9384765625 664.5942993164 656.9426269531 653.5189819336
646.1290283203 636.0228881836 618.1343994141 602.2493896484 597.390625
596.9891967773 596.6401977539 596.0344848633 593.8850097656 589.4381713867
583.4146118164 575.7288208008 566.919128418 558.2255249023 549.2177734375
543.7138061523 544.2114257812 542.3154907227 528.7360229492 508.8984985352
487.4873046875 467.8829040527 457.199005127 448.1188049316 434.2253112793
420.5158996582 409.424987793 399.8568115234 391.1895141602 382.9753112793
374.8999938965 366.8400878906 358.6044921875 350.5730895996 343.0686035156
336.4714050293 331.0304870605 327.1228027344 324.9794921875 324.9143066406
326.9587097168 331.2539978027 337.7106018066 345.7164916992 356.6864929199
363.1590881348 357.128112793 344.9111938477 330.6614074707 314.7518005371
298.7615966797 285.5246887207 279.0181884766 276.2775878906 274.8890075684
274.0621032715 271.8655090332 268.4914855957 262.815612793 256.9884033203
253.1504058838 249.8289031982 246.1981964111 243.220703125 242.7893066406
240.7966003418 232.6448059082 223.945602417 220.2357940674 217.2583007812
212.0328063965 207.2312011719 205.3388061523 202.8571929932 195.9954986572
188.3690948486 182.5648956299 177.8733978271 173.7129058838 171.0057067871
170.1533050537 171.1876983643 174.7140045166 180.2297058105 187.8596038818
197.0399932861 207.3168945312 218.3511962891 229.5646972656 240.8392028809
251.8020935059 262.4401855469 272.5874023438 282.282409668 291.4937133789
300.2764892578 308.6698913574 316.7225952148 324.500213623 332.0307922363
339.3785095215 346.5479125977 353.5840148926 360.4815979004 367.2770080566
373.9352111816 380.4447021484 386.8259887695 393.1146850586 399.3006896973
405.3915100098 411.3879089355 417.2939147949 423.1055908203 428.8229064941
434.4426879883 439.9630126953 445.3803100586 450.69140625 455.8938903809
460.9836120605 465.9588012695 470.8153991699 475.5526123047 480.166809082
484.6581115723 489.0238952637 493.2650146484 497.379486084 501.3691101074
505.2333068848 508.9743041992 512.592590332 516.0908813477 519.4708251953
522,7352294922 525,8862304688 528,9268188477 531,8594970703 534,6873779297
537.4130859375 540.0396118164 542.569519043 545.0059204102 547.3515014648
549.609375 551.782409668 553.8739013672 555.88671875 557.8245239258 559.6901245117
561.4871826172 563.2188720703 564.8884887695 566.4990234375 568.0532836914
569.5543212891 571.0045776367 572.4069824219 573.7634887695 575.0770874023
576.349609375 577.5836791992 578.7814941406 579.9453125 581.0770874023
582,1793823242 583,2540893555 584,3032836914 585,3289794922 586,3333129883
587.3176879883 588.2841796875 589.2343139648 590.1697998047 591.0919799805
```

```
592,0029296875 592,9033813477 593,7951049805 594,6790771484 595,5568237305
596,4291992188 597.2974853516 598.1624755859 599.0255126953 599.8869018555
600.7479858398 601.6091918945 602.4713745117 603.3350830078 604.201171875
605.0698242188 605.9417114258 606.8173217773 607.6967773438 608.5806884766
609.4692993164 610.3626708984 611.2612915039 612.1649780273 613.07421875
613.9885253906 614.9083251953 615.8333740234 616.763671875 617.6989135742
618.6387939453 619.5828857422 620.5310058594 621.4822998047 622.4365234375
623.3928222656 624.3502807617 625.3096923828
71.67626953125 74.76775360107 77.85856628418 80.94921112061 84.04119873047
87.13598632812 90.23430633545 93.33750915527 96.44608306885 99.56114959717
102.6829986572 105.8124008179 108.9494018555 112.0945968628 115.2478027344
118.4094009399 121.5791015625 124.7571029663 127.9430007935 131.1369018555
134.3385925293 137.5478057861 140.7644958496 143.9884033203 147.2194061279
150.4573059082 153.7021026611 156.9535980225 160.211807251 163.4765930176
166,7480010986 170.0260925293 173.3108062744 176.6022949219 179.9008026123
183.2062988281 186.5191040039 189.8394927979 193.1676940918 196.504196167
199.8491973877 203.2032012939 206.566696167 209.9402008057 213.3242950439
216.7196960449 220.1268005371 223.5464019775 226.9792938232 230.4263000488
233.8880004883 237.3656005859 240.8596038818 244.3712005615 247.9011993408
251.4506988525 255.0205993652 258.6119995117 262.2258911133 265.863494873
269.5257873535 273.2139892578 276.929107666 280.6723937988 284.4448852539
288.2479858398 292.082611084 295.9501037598 299.8514099121 303.7879943848
307.7608032227 311.7710876465 315.8198852539 319.9083862305 324.037689209
328.2088928223 332.4229125977 336.6809997559 340.983795166 345.332611084
349.7279968262 354.1711120605 358.6622924805 363.2026977539 367.7926940918
372.432800293 377.1235046387 381.8652954102 386.6583862305 391.5032043457
396.3999023438 401.3489990234 406.3505859375 411.4053039551 416.5133972168
421.6755981445 426.8918151855 432.1632080078 437.4891052246 442.8703918457
448.3062133789 453.7968139648 459.341003418 464.9385070801 470.5877990723
476.2882080078 482.0378112793 487.8356018066 493.6791992188 499.5672912598
505.4967041016 511.4659118652 517.4705810547 523.5089111328 529.5756225586
535.6677246094 541.779296875 547.9063720703 554.0422973633 560.1818237305
566.3176269531 572.4434204102 578.551574707 584.6350097656 590.6865234375
596.6978149414 602.6630249023 608.5737304688 614.4254760742 620.2103881836
625.9271850586 631.5687255859 637.1381225586 642.6301269531 648.0518188477
653.4063110352 658.6749267578 663.8295288086 668.8826904297 673.8289794922
678.6770019531 683.4262084961 688.0900268555 692.6741943359 697.2241210938
701.7396240234 706.4094848633 711.2421875 716.5573120117 722.5380859375
728,7197265625 735,0255126953 740,9937133789 746,1389770508 750,7681884766
754.4033203125 758.016418457 762.5062866211 765.5574951172 765.746887207
760.0360717773 744.0114135742 732.2794799805 739.2407226562 750.9857788086
755.8441162109 756.4362792969 753.1624755859 747.5615234375 741.4901123047
731.9774169922 716.8560180664 700.2689819336 686.1994018555 674.1638183594
664.4251098633 654.4293823242 640.9110717773 628.7855834961 621.989074707
618.1356201172 614.4586181641 611.575378418 610.3204956055 607.6533203125
602,5659790039 595,5385131836 586,8977050781 576,7293701172 563,361328125
```

```
555.3408813477 559.3486938477 563.4069824219 556.8942871094 542.7355957031
524.3192138672 506.3503112793 493.612487793 481.0577087402 464.1543884277
447.9241943359 436.271697998 426.8366088867 417.8664855957 409.1465148926
400.5772094727 391.9028015137 382.6241149902 373.3749084473 364.7244873047
356.9679870605 350.3013000488 345.1152954102 341.8049926758 340.6249084473
341,7431945801 345,2314147949 351,0209960938 358,4577026367 367,548614502
373.1933898926 370.1057128906 362.4794921875 353.9143066406 342.5618896484
327.1411132812 311.8991088867 300.6928100586 292.8682861328 288.1507873535
284.9034118652 281.6546020508 278.5144958496 275.0780029297 272.053894043
269.9973144531 268.1617126465 266.0624084473 264.2601928711 263.4151916504
261.1299133301 255.0099029541 248.3923034668 244.6157989502 241.2200927734
236.3652954102 231,7135009766 228.6802978516 225.3143005371 219,7364044189
213.0299072266 205.9727020264 199.4465026855 193.758605957 189.6470031738
187.7611999512 188.0386962891 191.0736999512 196.5124969482 204.4891052246
214.2756958008 225.1240997314 236.6804962158 248.2707061768 259.7536010742
270.7557067871 281.2634887695 291.1346130371 300.4191894531 309.1109924316
317.2811889648 324.9906921387 332.3048095703 339.3056030273 346.0353088379
352,5682067871 358,9234008789 365,1530151367 371,2626953125 377,2844848633
383.2012939453 389.0143127441 394.7224121094 400.3335876465 405.8634033203
411.3309936523 416.7326965332 422.0689086914 427.3369140625 432.537689209
437.6666870117 442.7203979492 447.6948852539 452.5862121582 457.3909912109
462.104309082 466.7232971191 471.2434997559 475.6628112793 479.9772949219
484.1856994629 488.2850036621 492.274810791 496.1531982422 499.920501709
503.5758972168 507.1207885742 510.5551147461 513.8811035156 517.0996704102
520.2133178711 523.2235107422 526.1326904297 528.9431152344 531.6569213867
534.2766113281 536.8043823242 539.2426757812 541.5941162109 543.8607788086
546.045715332 548.151184082 550.1801147461 552.1353759766 554.0198974609
555.8366699219 557.588684082 559.2789916992 560.9105224609 562.4860229492
564.0081176758 565.4796142578 566.9027709961 568.2802734375 569.6143188477
570.9072265625 572.1610107422 573.3782958984 574.5609741211 575.7113037109
576.8311767578 577.9232177734 578.9888916016 580.0305175781 581.0498046875
582.048828125 583.0288696289 583.9923095703 584.9401855469 585.8745117188
586.7963256836 587.7073974609 588.6088867188 589.5023193359 590.3884887695
591.2691040039 592.1447753906 593.0170288086 593.8862304688 594.7537231445
595.6201171875 596.486328125 597.3530273438 598.2208862305 599.0905151367
599.9624023438 600.837097168 601.7150878906 602.5966796875 603.482421875
604.3723144531 605.2667236328 606.1658935547 607.0700073242 607.9791259766
608.8933105469 609.8125 610.7368164062 611.6657714844 612.5996704102 613.5380249023
614.4805297852\ 615.4268188477\ 616.3762817383\ 617.328918457\ 618.2836303711
619.2401123047 620.1984863281 621.1586914062
69.46324157715 72.54656982422 75.63037109375 78.71341705322 81.79725646973
84.88316345215 87.9716796875 91.06413269043 94.16092681885 97.26320648193
100.3712005615 103.4858016968 106.6072006226 109.7358016968 112.8718032837
116.015296936 119.1662979126 122.324798584 125.4907989502 128.6640930176
131.8446044922 135.0321960449 138.2266998291 141.4279022217 144.6358032227
147.8500976562 151.0708007812 154.2976989746 157.5307006836 160.7698059082
```

164.0149993896 167.266204834 170.5236053467 173.7870941162 177.0567932129 180.3329925537 183.6157989502 186.9053955078 190.2021026611 193.5063018799 196.8182067871 200.1383056641 203.4669952393 206.8047943115 210.1522979736 213.5099945068 216.8786010742 220.2586975098 223.6510009766 227.0561981201 230.4750976562 233.908706665 237.3574981689 240.8226928711 244.3050994873 247.8054962158 251.3251037598 254.8648071289 258.4255981445 262.0085144043 265.6146850586 269.2450866699 272.9009094238 276.583190918 280.2930908203 284.0315856934 287.799987793 291.599395752 295.4306945801 299.2952880859 303.1940917969 307.1282958984 311.0989074707 315.1070861816 319.1538085938 323,2401123047 327.3669128418 331.5353088379 335.74609375 340.0003051758 344.2984924316 348.6418151855 353.0304870605 357.4656982422 361.9476013184 366.4768981934 371.053894043 375.6789855957 380.3522949219 385.0741882324 389.8447875977 394.6643066406 399.5327148438 404.4504089355 409.4172058105 414.433807373 419.4996032715 424.6153869629 429.7803039551 434.9949951172 440.2579956055 445.5700073242 450.9289855957 456.3351135254 461.7858886719 467.2811889648 472.8181152344 478.3959960938 484.011505127 489.6636047363 495.3482971191 501.0639038086 506.8057861328 512.571472168 518.3557128906 524.1549072266 529.9630126953 535.7755126953 541.5853881836 547.387512207 553.1738891602.558.9381103516.564.6724853516.570.3696289062.576.022277832 581.6221923828 587.1638183594 592.637878418 598.0421142578 603.3668212891 608.6140136719 613.7747192383 618.8574829102 623.8555908203 628.7821044922 633.6353759766 638.4138793945 643.0977172852 647.7039794922 652.2219848633 656.6723022461 661.0609130859 665.3859863281 669.6781005859 673.9102783203 678.0745239258 682.3137817383 686.49609375 691.3115234375 696.7766723633 703.0341186523 709.8914794922 716.3170776367 721.7681274414 725.9732055664 728.9340209961 732.3068847656 738.0576171875 743.5635986328 747.6071777344 747.1782226562 735.7451171875 728.1270141602 740.4672241211 756.3724975586 762.0872802734 762.7310791016 759.3950805664 753.236328125 745.9628295898 738.9066772461 736.6602783203 731.3068847656 712.9749755859 693.3947143555 682.0797729492 673.2233276367 665.7307128906 658.4318237305 649.7418823242 640.9047241211 632.0828857422 625.6182250977 624.1442871094 624.5003051758 $622.7014160156\ 618.9406738281\ 612.9395751953\ 603.3629760742\ 588.147277832$ 575.8176269531 577.4509887695 581.7949829102 579.8847045898 573.5457763672 560.9697875977 545.5399780273 531.0017700195 515.2880859375 496.3489990234 478.3182067871 465.7499084473 455.6358947754 445.7974853516 436.6268920898 427.5400085449 418.1564025879 408.0155029297 397.8460083008 388.2943115234 379.416809082 371.5168151855 365.1090087891 360.5676879883 358.2125854492 358.0599975586 360.2302856445 364.5013122559 370.2143859863 375.9401855469 379.9630126953 380.0700073242 377.4939880371 375.3713989258 369.4541931152 356.1991882324 340.3883056641 325.0611877441 311.8953857422 302.924987793 296.899810791 292.2658081055 289.1307067871 287.6560058594 286.7679138184 285,9690856934 285,3008117676 284,5274047852 283,3366088867 281,3966064453 278.6599121094 275.1140136719 271.3102111816 267.9472045898 264.3688964844 260.6592102051 256.6513061523 252.4324951172 248.1775054932 244.2061004639 239.2169036865 231.3692932129 223.1248016357 215.3589935303 209.3665924072 205.9859924316 205.1448974609 207.7772979736 213.1629943848 221.6188049316

```
232.1620025635 243.6063995361 255.6381072998 267.5220947266 279.1120910645
290.0598144531 300.3445129395 309.8609008789 318.6577148438 326.7648010254
334.2565002441 341.2273864746 347.7456970215 353.9252929688 359.8078918457
365.4971008301 371.0065002441 376.4146118164 381.7150878906 386.9559936523
392.1214904785 397.2434082031 402.2878112793 407.2426147461 412.1326904297
416.9930114746 421.8117980957 426.5905151367 431.3291015625 436.0264892578
440.6777038574 445.2777099609 449.8226928711 454.3064880371 458.7257995605
463.0739135742 467.3482055664 471.5421142578 475.6536865234 479.6771850586
483.6117858887 487.4523925781 491.199005127 494.8479003906 498.399810791
501.8522033691 505.2067871094 508.4624023438 511.62109375 514.682800293
517.6499023438 520.5233154297 523.3049926758 525.9963989258 528.5996704102
531.116394043 533.5487060547 535.8980712891 538.1671142578 540.3571166992
542,4710083008 544,5106201172 546,4788208008 548,3776855469 550,2103881836
551.9791870117 553.6870727539 555.3366699219 556.9307250977 558.4716186523
559.9619140625 561.4041137695 562.8004150391 564.1531982422 565.4647216797
566.7369995117 567.9724121094 569.1727905273 570.3405151367 571.4774169922
572.5855102539 573.6671142578 574.7238769531 575.7578735352 576.770690918
577.7642822266 578.7404174805 579.7006225586 580.6461791992 581.5792236328
582.5004882812 583.4118041992 584.3142700195 585.2092895508 586.0977783203
586.9810180664 587.8599853516 588.7357788086 589.6091918945 590.4812011719
591.3524169922 592.223815918 593.0958251953 593.9692993164 594.8446044922
595.7224121094 596.6030273438 597.4868774414 598.3745117188 599.2659912109
600.1616821289 601.0620117188 601.9666748047 602.8762207031 603.7905273438
604,7095947266 605.6334228516 606.5618896484 607.4948120117 608.4321289062
609.3734741211 610.3184814453 611.266784668 612.2180786133 613.1718139648
614.1275024414 615.084777832 616.0429077148 617.0023193359
67.24919891357 70.32804107666 73.40455627441 76.47955322266 79.55484008789
82.63137817383 85.70983886719 88.79128265381 91.87622833252 94.96563720703
98.05992889404 101.1598968506 104.2657012939 107.3779983521 110.4968032837
113.6223983765 116.7547988892 119.8940963745 123.0402984619 126.1931991577
129.3527984619 132.5189056396 135.69140625 138.8701934814 142.0549926758
145.245803833 148.4423980713 151.6448059082 154.8527984619 158.0662994385
161.2852935791 164.5097961426 167.7398071289 170.9752960205 174.2164001465
177.4633026123 180.7160949707 183.9750061035 187.2402954102 190.5122070312
193.7910003662 197.0771942139 200.3712005615 203.6732940674 206.9842071533
210.304397583 213.6343994141 216.974899292 220.3265991211 223.6900939941
227.0662994385 230.4557952881 233.8594970703 237.2783050537 240.7129058838
244.1645050049 247.6336975098 251.1217041016 254.6293029785 258.1577148438
261.7077026367 265.2804870605 268.8770141602 272.4982910156 276.1455078125
279.8197021484 283.5217895508 287.253112793 291.0144958496 294.8071899414
298.6321105957 302.4903869629 306.3829040527 310.3109130859 314.2750854492
318.2767944336 322.3164978027 326.3955078125 330.5144042969 334.6742858887
338.8756103516 343.1192932129 347.4059143066 351.7362060547 356.1104125977
360.5292053223 364.9927978516 369.5017089844 374.0557861328 378.6553955078
383,3004150391 387,9910888672 392,7272033691 397,5090026855 402,3359069824
407.2083129883 412.1254882812 417.087890625 422.0943908691 427.1452026367
```

432.2388916016 437.3756103516 442.5534057617 447.7719116211 453.0289001465 458.3233947754 463.6528015137 469.0158081055 474.408996582 479.8306884766 485.2768859863 490.7453918457 496.2312927246 501.7316894531 507.2409973145 512.7551879883 518.2681274414 523.7747802734 529.2678833008 534.7416992188 540.1881713867 545.6008300781 550.9711914062 556.2921142578 561.555480957 566.7537841797 571.8803100586 576.9270019531 581.8897705078 586.7609863281 591.5410766602 596.2241210938 600.8167724609 605.3173217773 609.7382202148 614.0872802734 618.3615112305 622.5462036133 626.6688232422 630.7313842773 634.7626953125 638.7797241211 642.7744140625 646.7758789062 650.6781005859 654.4575805664 658.0330200195 661.1994018555 664.850402832 669.1505126953 674.9525146484 683.0772094727 690.8134155273 696.1621704102 699.2583007812 700.2697143555 701.4331054688 704.3604125977 707.8322753906 710.9912719727 711.7633056641 706.7780761719 704.0670776367 712.200012207 722.5916748047 729.5247192383 732.0634155273 728.4708862305 722.5014038086 718.6657104492 717.3740234375 719.6326293945 719.3411865234 711.549621582 700.9849243164 693.957824707 689.1527099609 685.5405273438 680.3826293945 671.5994262695 659.8801269531 646.6212158203 636.7064819336 634.3759155273 638.133972168 646.9315185547 654.5526123047 654.8358764648 649.584777832 641.0723876953 629.0241699219 611.8928833008 598.1984863281 595.135925293 593.4680786133 585.3004150391 573.2412719727 560.4072875977 546.0084838867 530.1787719727 514.1331787109 498.4888916016 484.6726074219 474.437713623 465.3872070312 455,2897949219 444,8405151367 434,5953063965 424,4349975586 414,2182922363 404.3273925781 395.2177124023 387.500213623 381.8783874512 378.225189209 376.3116149902 376.3434143066 378.5040893555 382.2470092773 387.0918884277 391.4353942871 392.2883911133 391.5317077637 390.2533874512 385.6081848145 376.0953063965 363.1209106445 348.6672058105 334.8642883301 324.1723937988 316.7037963867 312.0321044922 308.8978881836 305.2734985352 302.0668945312 300.2380981445 299.0505981445 297.9007873535 296.2107849121 293.634185791 291.0161132812 288.9042053223 287.1650085449 285.570892334 283.6932983398 282.4585876465 280.4652099609 276.5320129395 272.4519958496 269.4216003418 265.2579040527 257.9555053711 249.0158996582 238.845993042 230.2364044189 225.0576934814 222.9263000488 225.0350952148 230.5144958496 239.524307251 250.957901001 263.0606079102 275.5054016113 287.5573120117 299.1137084961 309.8566894531 319.7974853516 328.8363952637 337.0523071289 344.478302002 351.217590332 357.3727111816 363.0372924805 368.3345031738 373.3283996582 378,1283874512 382.7672119141 387.324005127 391.8052978516 396.2560119629 400.673614502 405.079498291 409.4519042969 413.7828979492 418.0755004883 422.3395080566 426.5852050781 430.8251953125 435.0521850586 439.2612915039 443.4482116699 447.6098937988 451.7395019531 455.830291748 459.8771972656 463.8735046387 467.8147888184 471.6943054199 475.5086975098 479.2521972656 482.9219970703 486.5134887695 490.024810791 493.4525146484 496.7958068848 500.0524902344 503.2228088379 506.3056945801 509.3023071289 512.2125244141 515.0377807617 517.7789916992 520.4373168945 523.0139770508 525.5104980469 527.9279785156 530.2678833008 532.5314941406 534.7205810547 536.8366699219 538.8818969727 540.8577880859 542.766784668 544.6112060547 546.3931884766 548.1154174805 549.7800292969 551.3895874023 552.9467163086 554.4536132812

```
555,9124755859 557,3259277344 558,6956176758 560,0241088867 561,3131713867
562.5653076172 563.7822265625 564.9661254883 566.1187744141 567.2424926758
568.3389282227 569.4102783203 570.458190918 571.4846191406 572.4910888672
573.4796142578 574.4514160156 575.4083251953 576.3518066406 577.2833251953
578.2042236328 579.1157226562 580.0189819336 580.9155883789 581.8062744141
582.6923828125 583.5745239258 584.4539794922 585.3314819336 586.2078857422
587.083984375 587.9603881836 588.8377075195 589.7166137695 590.5974731445
591.4810180664 592.3673706055 593.2572021484 594.1505737305 595.0479125977
595.9494018555 596.8552246094 597.7653198242 598.6801147461 599.5993041992
600.5230712891 601.4514160156 602.383972168 603.3206787109 604.2614135742
605.2056884766 606.1533203125 607.1038208008 608.0568237305 609.0117797852
609.9686279297 610.9266967773 611.8859863281 612.8463745117
65.04573822021 68.11408996582 71.18228149414 74.24875640869 77.31494903564
80.38179016113 83.44982910156 86.52008056641 89.59298706055 92.66954040527
95.75009155273 98.83545684814 101.9259033203 105.0218963623 108.1238021851
111.2316970825 114.345703125 117.4661026001 120.5925979614 123.7251968384
126.8639984131 130.0088043213 133.1593933105 136.3157958984 139.4777069092
142.6450958252 145.8179016113 148.995803833 152.1788024902 155.3666992188
158.5596923828 161.7575073242 164.9602966309 168.1678924561 171.3804931641
174.5980987549 177.8209991455 181.0491943359 184.2830963135 187.5227966309
190.7686004639 194.0209960938 197.2801971436 200.5467987061 203.821105957
207.1036987305 210.3952941895 213.6963043213 217.0072937012 220.3291931152
223.6625061035 227.008102417 230.3666992188 233.7391052246 237.1260986328
240.5287017822 243.9476928711 247.3840026855 250.8385009766 254.3123016357
257.8063049316 261.3214111328 264.8587036133 268.4191894531 272.0038146973
275.6137084961 279.2496948242 282.9130859375 286.6046142578 290.325592041
294.0766906738 297.8591918945 301.6737976074 305.5217895508 309.4036865234
313.320892334 317.2738952637 321.2637023926 325.2911071777 329.3568115234
333.4614868164 337.6061096191 341.7908935547 346.0166015625 350.2836914062
354.5924987793 358.9431152344 363.3362121582 367.7716064453 372.2495117188
376.7697143555 381.3323974609 385.9370117188 390.5838928223 395.2720947266
400.0018920898 404.7721862793 409.583404541 414.4336853027 419.3236083984
424.2510986328 429.2160949707 434.2164001465 439.2517089844 444.3190917969
449.4179077148 454.544708252 459.6983032227 464.874786377 470.0723876953
475.2864990234 480.5148010254 485.7518005371 490.9946899414 496.236907959
501.4750061035 506.7015075684 511.9119873047 517.0980834961 522.2542724609
527.3717041016 532.4439086914 537.4619750977 542.4185180664 547.3051147461
552.1137695312 556.8375854492 561.4680175781 566.0009765625 570.4279785156
574.7504882812 578.9608154297 583.0690917969 587.0708007812 590.986328125
594.8239135742 598.5864257812 602.2523803711 605.8679199219 609.4310302734
613.0009155273 616.5908203125 620.2147827148 623.9273071289 627.5413818359
631.1151733398 634.2255249023 636.6080932617 638.9038696289 641.3137817383
645.3297729492 653.0383911133 661.1077880859 665.9180297852 668.6804199219
669.1633911133 668.4000244141 667.8256835938 667.974609375 668.9338989258
670.4774780273 671.2351074219 672.1947021484 674.283203125 677.0806274414
682.9771728516 687.0001220703 683.4827270508 679.3502807617 679.826171875
```

```
682.6541137695 685.6967163086 688.3720703125 691.3950805664 692.8668212891
692.3994140625 691.434387207 690.2822265625 686.6109008789 678.6525268555
667.5026855469 653.3792724609 642.3076171875 639.7518920898 645.2067871094
661.7222900391 678.6525268555 684.3021240234 685.1854858398 686.7294921875
677.9653930664 645.1124267578 612.7636108398 606.2169799805 606.6561889648
600.9611816406 593.1190795898 583.766418457 572.8126220703 561.8073730469
549.0603027344 531.5686035156 514.7412109375 504.0823974609 494.9684143066
483.7929077148 472.808807373 462.895690918 453.1234130859 442.6689147949
432.3089904785 422.7526855469 414.3440856934 408.0678100586 403.3297119141
399.7528076172 397.883392334 397.8319091797 399.7325134277 403.5307922363
407.0950927734 407.4092102051 406.0026855469 403.2771911621 399.2030029297
393.5851135254 385,3825073242 374,3323059082 361,8976135254 351,0616149902
342.199798584 336.4179992676 332.062713623 325.1213989258 319.0846862793
315.9041137695 313.4841918945 311.4018859863 309.1506958008 306.4956970215
304.1758117676 303.0616149902 302.3728942871 302.0057983398 302.2958068848
304.411895752 305.6480102539 303.1422119141 299.8644104004 297.7255859375
294.4408874512 288.4635009766 279.1560974121 266.3539123535 254.4304046631
245.6936035156 241.9532012939 243.8439025879 249.8394012451 259.729888916
271.5979003906 283.9849853516 296.4941101074 308.4686889648 319.7585144043
330.1441040039 339.5793151855 348.0299987793 355.547088623 362.2037963867
368.0982055664 373.3656921387 378.1010131836 382.4614868164 386.5078125
390.3843994141 394.112701416 397.8031921387 401.446685791 405.1102905273
408.7742004395 412.4696960449 416.1734924316 419.8989868164 423.6182861328
427.3150024414 431.0133056641 434.7365112305 438.4715881348 442.2098083496
445.9512939453 449.6915893555 453.4237976074 457.1370849609 460.8277893066
464.4862060547 468.108795166 471.6864013672 475.2163085938 478.6903076172
482.1066894531 485.458190918 488.7439880371 491.9584960938 495.1017150879
498.1694946289 501.162902832 504.0791931152 506.9198913574 509.6838989258
512.3728027344 514.9863891602 517.526184082 519.9923706055 522.3862304688
524.7080078125 526.9592285156 529.1400756836 531.2526245117 533.2971801758
535.276184082 537.1903076172 539.042175293 540.8333740234 542.5662841797
544.2426757812 545.8651733398 547.4357299805 548.9567260742 550.4301147461
551.858215332 553.2431030273 554.5866699219 555.8911743164 557.1583862305
558.3905029297 559.5891723633 560.7567138672 561.8947753906 563.0054931641
564.0905151367 565.1516723633 566.1909179688 567.2098999023 568.2100830078
569,1934814453 570.1611938477 571.1151123047 572.0565185547 572.9865722656
573.9069824219 574.8187255859 575.7230834961 576.6212158203 577.5140991211
578.4027709961 579.2883300781 580.1713867188 581.0529785156 581.9337768555
582.8145751953 583.6959838867 584.5784912109 585.4628295898 586.3491821289
587.2384033203 588.1306152344 589.0261230469 589.9251708984 590.8281860352
591.7352294922 592.646484375 593.5620117188 594.4818115234 595.4058837891
596.3344116211 597.2669067383 598.2036132812 599.1439208984 600.087890625
601.0350952148 601.9852905273 602.9379882812 603.8928833008 604.8494873047
605.8076171875 606.766784668 607.7265014648 608.6870727539
62.84070968628 65.90463256836 68.96478271484 72.02214813232 75.07888031006
78.13561248779 81.19296264648 84.25173950195 87.31247711182 90.37603759766
```

```
93.44283294678 96.51361846924 99.58869171143 102.6686019897 105.7536010742
108.84400177 111.9397964478 115.0411987305 118.1482009888 121.2608032227
124.3788986206 127.5025024414 130.6313934326 133.7655029297 136.9046936035
140.0487976074 143.1976928711 146.3511962891 149.5093994141 152.6719055176
155.8388977051 159.0101013184 162.1856994629 165.3654937744 168.5496063232
171.7380981445 174.9311065674 178.1287994385 181.3312988281 184.5388946533
187.7518005371 190.9703979492 194.1949005127 197.4259033203 200.6638031006
203.908996582 207.1620941162 210.4235992432 213.6941070557 216.974395752
220.2649993896 223.566696167 226.8802032471 230.2062988281 233.5458068848
236.8995056152 240.2682952881 243.6529998779 247.0545959473 250.4739074707
253.9118041992 257.3693847656 260.8475952148 264.3472900391 267.8695068359
271.4151916504 274.9852905273 278.5808105469 282.2026977539 285.8521118164
289.5296020508 293.2365112305 296.9735107422 300.741607666 304.541595459
308.3745117188 312.2409973145 316.141998291 320.0780944824 324.0501098633
328.05859375 332.1044006348 336.1878051758 340.3095092773 344.4696960449
348.6690063477 352.9072875977 357.1852111816 361.5025024414 365.8593139648
370.2554016113 374.6907958984 379.1651000977 383.6781005859 388.229095459
392.8178100586 397.4432983398 402.1052856445 406.8023071289 411.533996582
416.2984924316 421.0953979492 425.9223937988 430.7785949707 435.6612854004
440.5692138672 445.4989013672 450.4487915039 455.4147033691 460.3944091797
465.383392334 470.3786010742 475.3746948242 480.3680114746 485.3522033691
490.3230895996 495.2731933594 500.1973876953 505.0874938965 509.9371948242
514.7376098633 519.4818115234 524.1604003906 528.7658081055 533.2888793945
537.7219238281 542.0562744141 546.2841796875 550.3994750977 554.3947753906
558.2689208984 562.016418457 565.6442260742 569.1519165039 572.5582885742
575.8771972656 579.1096191406 582.2495117188 585.3292236328 588.3510742188
591.3986206055 594.5015258789 597.7318115234 601.1704711914 604.6624755859
608.2659301758\ 611.245300293\ 613.328918457\ 614.2531738281\ 613.2150268555
612.9743041992 616.0355224609 620.6552124023 625.2770996094 629.5659790039
633.5358276367 634.9906005859 632.188293457 629.8732910156 632.2830810547 636.8125
638.9727783203 639.9136962891 641.5681152344 642.3276977539 642.1818237305
642.321472168 641.0045776367 640.3469238281 641.3690795898 643.9490966797
647.6118164062 651.6392822266 654.2637939453 656.6997070312 659.9848022461
662.083190918 662.3123168945 660.3323974609 656.5374755859 650.5693969727
642.4791259766 635.9453735352 634.6397705078 639.0833740234 650.1254272461
662.3922119141 670.1353149414 676.9317016602 687.1334838867 685.0175170898
657,704284668 627,3563842773 617,0164794922 615,3947143555 611,9349975586
607.7332763672 602.4801025391 595.6765136719 587.0059204102 576.0571289062
562.3856811523 548.0797729492 536.0452270508 525.132019043 514.3754272461
504.2849121094 494.870513916 485.5820007324 475.6507873535 465.912109375
457.5267944336 450.0646972656 443.532409668 437.9999084473 433.548614502
430.3630981445 428.8698120117 428.7626953125 428.6969909668 428.1307983398
425.7611083984 422.169708252 418.6979064941 416.4159851074 415.1229858398
412.3070068359 404.5775146484 393.6405029297 382.6968078613 371.8091125488
361.1525878906 351.9791870117 344.7943115234 339.5441894531 336.4278869629
333.9169006348 330.8922119141 328.2410888672 326.6590881348 325.6315002441
```

```
324.1907958984 322.859588623 321.7580871582 322.8800048828 328.8835144043
334.3211975098 334.190612793 332.5952148438 332.0704040527 330.4233093262
325.986907959 316.0401000977 299.0185852051 281.6037902832 267.4295043945
260.3851928711 264.266998291 272.9767150879 283.2609863281 294.9815979004
306.9981994629 319.0567932129 330.5289916992 341.2951965332 351.0568847656
359.8243103027 367.5072937012 374.2038879395 379.9624023438 384.9172058105
389.1986999512 392.9327087402 396.2799987793 399.3288879395 402.2264099121
405.0163879395 407.8063964844 410.6036987305 413.4677124023 416.3861999512
419.3797912598 422.4341125488 425.5483093262 428.699005127 431.8667907715
435.0609130859 438.2892150879 441.550201416 444.8416137695 448.1585083008
451.4985961914 454.8512878418 458.2060852051 461.5566101074 464.8941040039
468.2124023438 471.5029907227 474.7608947754 477.9786987305 481.1524047852
484.2755126953 487.3452148438 490.3565063477 493.3077087402 496.1951904297
499.0185852051 501.775604248 504.4666137695 507.0907897949 509.6487121582
512.1403808594 514.5662841797 516.9268188477 519.2222290039 521.4525756836
523.6187744141 525.7205810547 527.7593994141 529.7354736328 531.6505126953
533.5053710938 535.3018798828 537.041809082 538.7268066406 540.3590087891
541.9403076172 543.4727783203 544.9583740234 546.3991088867 547.796875
549.1539916992 550.4719848633 551.7529296875 552.9985961914 554.2111816406
555.3922119141 556.5435791016 557.6674194336 558.7653808594 559.8391113281
560.890625 561.9213256836 562.9329833984 563.9271850586 564.9055786133
565.8693847656 566.8203125 567.7595825195 568.6885986328 569.6085205078
570.5206298828 571.4259033203 572.3256835938 573.2208251953 574.1121826172
575.0009155273 575.8878173828 576.7733764648 577.6586303711 578.544128418
579.430480957 580.3181762695 581.207824707 582.0997924805 582.9946289062
583.8922729492 584.7935791016 585.6983032227 586.6068725586 587.5194091797
588.4359741211 589.3566894531 590.2816162109 591.2103881836 592.143371582
593.0802001953 594.0208129883 594.9647216797 595.9119873047 596.8621826172
597.8150024414 598.7700195312 599.7269287109 600.6853027344 601.6447753906
602.6052246094 603.5662841797 604.5278930664
60.65065002441 63.70209121704 66.75279998779 69.80088043213 72.84770965576
75.89402008057 78.94032287598 81.98742675781 85.03578948975 88.08625030518
91.13921356201 94.19542694092 97.25518798828 100.3190994263 103.387298584
106.4601974487 109.537902832 112.6205978394 115.7081985474 118.8007965088
121.898399353 125.0009002686 128.1082000732 131.220199585 134.3367004395
137.4575958252 140.5827941895 143.712097168 146.8453979492 149.9826965332
153.1237030029 156.2684020996 159.4169006348 162.5690002441 165.7247009277
168.8842010498 172.0475006104 175.2145996094 178.3858947754 181.5614013672
184.7415008545 187.9264068604 191.116394043 194.3119049072 197.5133972168
200.721206665 203.9358978271 207.1580963135 210.3881988525 213.6269073486
216.8748931885 220.1327972412 223.4013061523 226.6813049316 229.9732971191
233.2781982422 236.5968933105 239.9300994873 243.278793335 246.6437072754
250.0258026123 253.4261016846 256.8452148438 260.2843933105 263.7442016602
267.2258911133 270.7301940918 274.2582092285 277.8106079102 281.3886108398
284.9927978516 288.6242980957 292.2839050293 295.9725036621 299.6907958984
303.4397888184 307.2200927734 311.0325927734 314.8778076172 318.7565002441
```

322.6691894531 326.6166992188 330.5992126465 334.6173095703 338.671295166 342.7615966797 346.8882141113 351.0515136719 355.2513122559 359.4877929688 363,7605895996 368,0697021484 372,4143981934 376,794708252 381,2095947266 385.6589050293 390.141204834 394.6561889648 399.2020874023 403.7785949707 408.3832092285 413.0155944824 417.6730041504 422.3544921875 427.0570068359 431.7791137695 436.516998291 441.2688903809 446.0303039551 450.7990112305 455.5694885254 460.3393859863 465.1021118164 469.8546142578 474.5895996094 479.3031005859 483.9867858887 488.6359863281 493.2413024902 497.797088623 502.2933044434 506.7232971191 511.0766906738 515.3463134766 519.521484375 523.5947875977 527.5565795898 531.3984985352 535.1132202148 538.6923828125 542.1343994141 545.4323730469 548.5944213867 551.6182250977 554.5241699219 557.3267211914 560.0333251953 562.6458740234 565.1907958984 567.6450805664 570.1301269531 572.6442871094 575.3676147461 578.3900146484 581.6226806641 585.2186889648 588.3779907227 590.8350830078 591.2335205078 587.4962768555 583.4050292969 581.7631835938 582.2105102539 585.325378418 590.3148803711 597.5137939453 602.5958251953 599.6574707031 596.6666870117 601.3577880859 606.8681030273 607.4437866211 606.8685302734 609.6663818359 611.1090698242 $606.9290771484\ 602.9182739258\ 603.5581054688\ 605.7255249023\ 606.0537719727$ 606,900390625 609,9719848633 613.2252807617 612.9569702148 613.4434204102 617.9655761719 622.0302124023 622.8704223633 622.387878418 623.0159912109 623.2042236328 622.5567016602 622.3145141602 623.0637817383 625.5095214844 628.3677978516 633.0062866211 640.2484741211 648.5899047852 661.7144165039 667.076171875 652.1196899414 633.4403076172 624.4094848633 620.0900268555 617.5858154297 616.2196044922 614.9763793945 612.0739135742 605.4506835938 596.5687866211 587.7874755859 577.862487793 565.8715820312 554.1198120117 544.3399047852 535.4771728516 526.4241943359 517.5753173828 508.202911377 499.4465942383 492.974395752 487.2116088867 481.1575012207 475.7579956055 471.5639953613 468.4229125977 466.8114013672 464.491394043 459.5358886719 453.9366149902 448.462890625 444.3164978027 441.9649963379 440.8406066895 441.7762145996 441.1026000977 435.1358032227 426.4287109375 416.8815002441 405.1088867188 390.1794128418 376.0758972168 367.9325866699 363.2226867676 359.2182922363 356.4415893555 352.9352111816 350.2307128906 349.9753112793 349.8481140137 348.2043151855 346.4067077637 344.8583984375 346.8109130859 356.262298584 366.0802001953 369.3308105469 369.625793457 370.1784973145 368.6151123047 364.9071960449 356.6937866211 339.5358886719 319.007598877 299,1536865234 286.0385131836 289.0730895996 299.5718078613 309.3736877441 320.2948913574 331.5607910156 342.7139892578 353.4389038086 363.4014892578 372.3811035156 380.3062133789 387.107208252 392.861114502 397.6258850098 401.5419006348 404.7564086914 407.4047851562 409.6781921387 411.6632080078 413.5463867188 415.3565063477 417.236114502 419.1716918945 421.2452087402 423.4248046875 425.7396850586 428.1604919434 430.6850891113 433.2894897461 435.9592895508 438.683807373 441.4471130371 444.2612915039 447.129486084 450.0473937988 453.0085144043 456.0042114258 459.0192871094 462.0498962402 465.0828857422 468.1142883301 471.1322937012 474.1335144043 477.1075134277 480.0516052246 482.9570922852 485.8221130371 488.6394042969 491.4083862305 494.1236877441 496.7856140137 499.3901977539 501.9388122559 504.4291992188

```
506.862487793 509.237487793 511.5551147461 513.8143920898 516.0161132812
518.1591186523 520.2440795898 522.270324707 524.2387695312 526.1491088867
528.0029296875 529.8004760742 531.5438842773 533.2338867188 534.8728027344
536.4619140625 538.0032958984 539.4984741211 540.9497070312 542.358581543
543.7269897461 545.0568237305 546.3496704102 547.6077270508 548.8325195312
550.0258789062 551.1896972656 552.3256835938 553.4354858398 554.5211181641
555.583984375 556.6259765625 557.6486206055 558.6533203125 559.6416015625
560.6151733398 561.5753173828 562.5234985352 563.4608154297 564.3887939453
565.3082885742 566.2208862305 567.1273193359 568.0288085938 568.9260864258
569.8203735352 570.7124023438 571.6030273438 572.4926757812 573.3823852539
574.2725830078 575.1638793945 576.0568237305 576.9517822266 577.8491821289
578.7495727539 579,6530151367 580.5598144531 581.4702148438 582.3842773438
583.3021850586 584.2241210938 585.1499023438 586.0797119141 587.0133056641
587.9506835938 588.8917236328 589.8361206055 590.7838134766 591.7343139648
592.6873779297 593.6428833008 594.6002807617 595.559387207 596.5197143555
597.4807739258 598.4426879883 599.4047241211 600.3671875
58,45864868164 61,50585174561 64,54792785645 67,58599090576 70,62259674072
73.65812683105 76.69313049316 79.72828674316 82.76409912109 85.80132293701
88.84037017822 91.88195800781 94.92639923096 97.97425842285 101.0258026123
104.0812988281 107.1409988403 110.2050018311 113.2733001709 116.3460998535
119.4233016968 122.5047988892 125.5905990601 128.6804962158 131.7743988037
134.8722991943 137.9738006592 141.078994751 144.1876983643 147.299697876
150.4149017334 153.5332946777 156.6546936035 159.7792053223 162.9066009521
166.0370941162 169.1707000732 172.3074951172 175.4476013184 178.591293335
181.7386016846 184.8898925781 188.045501709 191.2055969238 194.370803833
197.5413970947 200.7178039551 203.9006958008 207.0904998779 210.287902832
213.4933013916 216.7075958252 219.9311981201 223.1651000977 226.4096984863
229.6661071777 232.9347991943 236.2167053223 239.5126037598 242.8233032227
246.1497039795 249.4927978516 252.8531036377 256.2318115234 259.6296081543
263.0474853516 266.4862060547 269.9468078613 273.4299926758 276.9368896484
280.4679870605 284.0245056152 287.6069030762 291.2163085938 294.853302002
298.5187072754 302.2131958008 305.9375915527 309.6924133301 313.478302002
317.2956848145 321.1452941895 325.0274047852 328.9425964355 332.8908996582
336.8728942871 340.8883972168 344.9378051758 349.020904541 353.1377868652
357.2880859375 361.4718017578 365.6881103516 369.9370117188 374.2171936035
378.528503418 382.8695068359 387.2395935059 391.6369018555 396.0607910156
400.5089111328 404.9801025391 409.4718933105 413.9829101562 418.5100097656
423.0513000488 427.6029968262 432.162689209 436.7261047363 441.2903137207
445.8500061035\ 450.4020080566\ 454.9401855469\ 459.4605102539\ 463.9559936523
468.422088623 472.8505859375 477.236114502 481.5694885254 485.8442993164
490.0506896973 494.1812133789 498.2253112793 502.1752929688 506.0202026367
509.7518005371 513.359375 516.8342895508 520.167175293 523.3494873047
526.3773803711 529.2443847656 531.9561157227 534.5131835938 536.9315185547
539.2255859375 541.4080200195 543.4976196289 545.4899902344 547.3715209961
549.2277832031 551.0535888672 553.1105957031 555.5197753906 558.3626708984
561,80078125 565,4901733398 569,6655273438 571,5266113281 568,1256103516
```

563.6044921875 561.8217163086 561.1577148438 559.7186279297 561.2971191406 568.4865112305 575.1934204102 575.7280883789 575.7335205078 580.3403930664 583.7703857422 579.8499145508 575.9439086914 580.3347167969 584.7059936523 582.3815917969 579.2711791992 579.3029174805 580.6696166992 580.9122924805 580.4744262695 580.2009277344 580.4581298828 581.2630004883 583.573425293 586.9934082031 590.2938842773 591.5192260742 592.4232177734 593.9722290039 596.4600830078 599.1528930664 601.819519043 604.4202880859 606.3189697266 608.2003173828 611.3269042969 616.4948730469 622.0299072266 625.0344238281 626.1964111328 624.1992797852 621.1054077148 619.3065795898 617.7965698242 617.3626708984 618.2415771484 620.3547973633 620.9072265625 617.2449951172 611.3093261719 604.6821899414 597.1317138672 588.9876708984 580.2816772461 571.5675048828 563.0913696289 554.5905761719 546.1021118164 537.0446777344 529.1149902344 524.6903076172 521.1848144531 516.848815918 513.2280273438 511.7103881836 511.117401123 511.1332092285 507.9247131348 497.7065124512 487.0708007812 481.937286377 480.8445129395 483.1452941895 484.3649902344 479.1221923828 471.7585144043 465.3933105469 458.9483947754 452.7056884766 443.2315979004 427.8551940918 411.3179931641 398.2681884766 388.8593139648 381.7052001953 376.9151916504 374.6452026367 373.7536010742 373.4171142578 373.2518920898 372.9016113281 372.6882019043 373.483001709 378.4970092773 390.1282043457 402.8164978027 411.4782104492 415.4652099609 413.1965026855 408.2395935059 404.6541137695 400.4234924316 394.9284057617 381.9093933105 353.166809082 327.8348999023 324.283996582 330.8131103516 338.6481933594 348.0043029785 357.7925109863 367.7680053711 377.3060913086 386.229095459 394.1593017578 401.0794067383 406.8330993652 411.5268859863 415.1784057617 417.9588928223 420.0098876953 421.4964904785 422.6155090332 423.4841003418 424.2948913574 425.100402832 426.0389099121 427.1126098633 428.3898010254 429.8468017578 431.4973144531 433.312286377 435.2770996094 437.3688049316 439.5639038086 441.8421020508 444.1731872559 446.5718078613 449.0461120605 451.5892944336 454.1982116699 456.8588867188 459.5578918457 462.2874145508 465.0364074707 467.7976989746 470.5607910156 473.3196105957 476.0650939941 478.7922058105 481.4931030273 484.1642150879 486.7990112305 489.395111084 491.9479064941 494.4562988281 496.9171142578 499.330291748 501.6940917969 $504.008605957\ 506.2732849121\ 508.487701416\ 510.6512145996\ 512.7636108398$ 514.8237304688 516.8314819336 518.7858886719 520.6871948242 522.5349121094 524.330078125 526.0729980469 527.7650756836 529.4072875977 531.0015258789 532.5490112305 534.0515136719 535.5108032227 536.928527832 538.3065185547 539.6461791992 540.9495849609 542.2183227539 543.4539794922 544.6586303711 545.8336181641 546.9805908203 548.1016235352 549.1981201172 550.2717895508 551.32421875 552.3571166992 553.3717041016 554.3698120117 555.352722168 556.3217773438 557.2783813477 558.2239990234 559.1597290039 560.0866699219 561.0062255859 561.9193115234 562.8270263672 563.7302856445 564.6301269531 565.5272827148 566.4226074219 567.3168945312 568.2108154297 569.1049194336 569.9998779297 570.8961791992 571.7943725586 572.6948242188 573.5977172852 574.5034790039 575.4124755859 576.3248901367 577.2407836914 578.1604003906 579.0836791992 580.010925293 580.9417724609 581.8765258789 582.8148193359 583.7565917969 584.7017822266 585.6500854492 586.6013183594 587.5551757812

```
588.5114135742 589.4697265625 590.4296264648 591.3908081055 592.3530883789
593.3161010742 594.2794799805 595.2432861328 596.2067260742
56.28594970703 59.31887817383 62.35055160522 65.37867736816 68.40469360352
71.42915344238 74.45253753662 77.47551727295 80.49857330322 83.52240753174
86.5474319458 89.57434082031 92.60341644287 95.63527679443 98.67008972168
101.7082977295 104.75 107.795501709 110.8445968628 113.8976974487 116.954498291
120.0151977539 123.079498291 126.1474990845 129.2189941406 132.2937927246
135.3719024658 138.4530029297 141.5370941162 144.6239013672 147.713394165
150.8054962158 153.8999938965 156.9969024658 160.0962982178 163.1979064941
166.3020019531 169.408493042 172.5175933838 175.6293945312 178.7440948486
181.8618927002 184.9832000732 188.1080932617 191.2371063232 194.3706054688
197.5090026855 200.6526947021 203.8023986816 206.9584960938 210.1215057373
213.2922973633 216.471206665 219.6591033936 222.8565979004 226.0644989014
229.2832946777 232.5140991211 235.7574005127 239.0142059326 242.2850952148
245.571105957 248.8728942871 252.1912994385 255.5272979736 258.8815917969
262.2550048828 265.6485900879 269.0628051758 272.4988098145 275.9572143555
279.4389038086 282.9446105957 286.475189209 290.0311889648 293.613494873
297.2226867676 300.8594055176 304.5242004395 308.2177124023 311.9403991699
315.6926879883 319.4750061035 323.287902832 327.1311950684 331.0056152344
334.9107055664 338.8469848633 342.8142089844 346.8124084473 350.8411865234
354.9005126953 358.9894104004 363.1079101562 367.2547912598 371.4296875
375.6310119629 379.8581848145 384.1091003418 388.3829956055 392.6773071289
396.9909057617 401.3207092285 405.6654968262 410.0215148926 414.3869934082
418.7575073242 423.1310119629 427.5024108887 431.8689880371 436.2249145508
440.5671081543 444.8887023926 449.1860961914 453.4515991211 457.6809082031
461.8651123047 465.9992980957 470.0733032227 474.0813903809 478.012298584
481.859588623 485.6109924316 489.2597961426 492.7929992676 496.2031860352
499,4772033691 502.6069946289 505.5804138184 508.3890075684 511.0259094238
513.4846191406 515.7692871094 517.8806762695 519.8345947266 521.6442260742
523.3270263672 524.9276123047 526.3986816406 527.7471923828 528.9962768555
530.0745849609 531.3792114258 532.9354858398 535.1469726562 538.2363891602
541.9362792969 547.440612793 551.0391235352 548.9713745117 545.599609375
545.132019043 544.1702270508 538.9265136719 535.6021118164 540.1812744141
546.9061279297 551.1517944336 554.2473144531 557.4119262695 557.5939941406
549.6038208008 543.5576171875 549.8939819336 558.0856933594 559.9442749023
559.9160766602 559.8568115234 559.3732299805 558.8701782227 557.883972168
555.2484741211 553.7147827148 556.6635742188 560.2827148438 561.7396240234
562.8176879883 564.0120239258 565.7271118164 567.4724121094 570.0955810547
573.7982177734 577.463684082 580.7697753906 583.2808227539 586.303527832
589.5115966797 593.205078125 595.0305786133 587.6959228516 582.5009155273
590.973815918 601.3120117188 605.8234863281 608.1450805664 610.1970825195
612.7794799805 617.3472900391 621.0673217773 620.7689208984 618.2573242188
614.1533813477 609.1633911133 605.720703125 600.9788208008 594.1112060547
586.276184082 577.6715087891 569.2725219727 560.1165771484 552.4807739258
549.6879882812 548.3073120117 545.7904052734 544.3635864258 545.4608154297
546.8109130859 548 544.8997192383 531.6934204102 518.6469116211 515.4912719727
```

```
517.2930297852 523.3065185547 526.2097167969 514.6682739258 500.6608886719
493.812286377 488.9165039062 485.6216125488 479.6592102051 466.449798584
450.8562011719 435.6044006348 421.3768920898 408.9744873047 400.4872131348
398.6624145508 399.0087890625 396.7947998047 395.3830871582 396.8340148926
400.2860107422 404.7514953613 411.9401855469 424.0093078613 437.2171020508
449.3581848145 456.387298584 451.8406982422 444.469909668 441.807800293
440.9119873047 446.4556884766 442.6127929688 408.9031982422 374.4616088867
364.6947937012 365.3966064453 369.4176940918 376.6796875 384.6315002441
393.167388916 401.3905944824 409.1141967773 415.9100036621 421.7284851074
426.3594970703 429.9189147949 432.3768005371 433.9450073242 434.754486084
435.0006103516 434.908203125 434.5976867676 434.3118896484 434.0833129883
434.0869140625 434.3002929688 434.8063049316 435.5628051758 436.583190918
437.8269958496 439.2705993652 440.8855895996 442.6391906738 444.5051879883
446.4371032715 448.4569091797 450.5679931641 452.7676086426 455.0495910645
457,4024963379 459.8071899414 462.259185791 464.7431945801 467.2543945312
469.7788085938 472.312713623 474.8435974121 477.3685913086 479.8770141602
482.3669128418 484.829498291 487.2637939453 489.6630859375 492.0274047852
494.3521118164 496.6380004883 498.8819885254 501.0848999023 503.2448120117
505.3619995117 507.4346923828 509.4627990723 511.4442138672 513.3787841797
515.2647094727 517.1024169922 518.8903198242 520.6295776367 522.3200073242
523.9630737305 525.5593261719 527.1104736328 528.6177978516 530.0828857422
531.5073852539 532.8928222656 534.2407226562 535.5529174805 536.8306884766
538.0759887695 539.2902832031 540.4752807617 541.6326293945 542.763671875
543.870300293 544.953918457 546.0162963867 547.0587158203 548.0828857422
549.0900878906 550.0819702148 551.0596923828 552.0247192383 552.9780883789
553.9213867188 554.8557128906 555.7822265625 556.7017211914 557.6154785156
558.5247192383 559.4299926758 560.3322753906 561.2324829102 562.1314086914
563.0296020508 563.9276733398 564.8264160156 565.7261962891 566.6276245117
567.5308837891 568.436706543 569.3452148438 570.2565917969 571.171081543
572.0891113281 573.0104980469 573.9354858398 574.8643188477 575.7966918945
576.7327270508 577.6721801758 578.6151123047 579.5614013672 580.5106811523
581.4630126953 582.4179077148 583.3751220703 584.3344726562 585.2955932617
586.2581787109 587.2218017578 588.1862792969 589.1513061523 590.1165161133
591.0816040039 592.0468139648
54.11106872559 57.14009094238 60.16265106201 63.17998886108 66.19508361816
69.20816040039 72.21968841553 75.23026275635 78.2403793335 81.25064849854
84.26154327393 87.27365112305 90.28733825684 93.30313110352 96.32128143311
99.34219360352 102.3659973145 105.3928985596 108.422996521 111.4562988281
114.4928970337 117.5327987671 120.5757980347 123.6219024658 126.6709976196
129.7229003906 132.7776031494 135.8347015381 138.8943023682 141.9561004639
145.0200042725 148.0859069824 151.1535949707 154.2232055664 157.2944030762
160.3672943115 163.4420013428 166.5184020996 169.596496582 172.6766967773
175,758895874 178.8433990479 181.9304962158 185.0202941895 188.1134033203
191.2098999023 194.3103027344 197.4151000977 200.5247039795 203.6398010254
206.7606048584\ 209.8880004883\ 213.0223999023\ 216.1645965576\ 219.3150939941
222.4747009277 225.6439971924 228.8238067627 232.0146942139 235.2176971436
```

```
238.4333953857 241.6625976562 244.9060058594 248.1645050049 251.4387969971
254.7299041748 258.0382995605 261.3651123047 264.7107849121 268.0762939453
271.4621887207 274.8695983887 278.2990112305 281.7510986328 285.2265930176
288.7261962891 292.2504882812 295.8001098633 299.3753967285 302.9772033691
306.6057128906 310.2614135742 313.9446105957 317.6557006836 321.3948974609
325.1622924805 328.9578857422 332.7818908691 336.6340942383 340.5145874023
344.4227905273 348.3586120605 352.3214111328 356.3107910156 360.3257141113
364.3656921387 368.429107666 372.5152893066 376.6221008301 380.7485046387
384.891998291 389.050994873 393.2225952148 397.4049987793 401.5945129395
405.7887878418 409.983795166 414.1766967773 418.3626098633 422.5382080078
426.6979064941 430.838104248 434.9520874023 439.0357055664 443.0816040039
447.0846862793 451.0368041992 454.9320068359 458.7607116699 462.5162963867
466.1879882812 469.7684936523 473.2460021973 476.612487793 479.8551940918
482.9653015137 485.9294128418 488.7377929688 491.3771972656 493.8375854492
496.1104125977 498.187713623 500.0729980469 501.7666931152 503.287902832
504.654296875 505.8901977539 507.0412902832 508.0382080078 508.8817138672
509.4934082031 509.798614502 510.1748046875 510.6617126465 511.8982849121
514.3281860352 517.4932861328 521.7680053711 524.7545166016 523.8225708008
521.6845703125 520.3489990234 517.5612792969 512.526184082 507.5768127441
505.4856872559 507.1965942383 513.6019897461 518.4813842773 516.374206543
511.1809997559 506.2976074219 505.2726135254 511.9931030273 521.4625854492
529.1948852539 534.4652709961 536.2222290039 535.7811889648 534.794921875
534.1896972656 535.2407836914 537.4984130859 540.9539794922 543.3197021484
542.2476806641 540.606628418 540.9442138672 542.6071777344 544.6909790039
547.3654785156 550.4334716797 553.6218261719 556.4055175781 558.825378418
561.2543945312 563.8973999023 567.73828125 569.3875732422 565.0278930664
563.8198242188 572.8958129883 584.1245117188 588.4415283203 590.0546875
593.3707885742 597.7711181641 603.8917236328 610.1489257812 614.2000732422
616.6533813477 617.750793457 617.7678833008 617.0106811523 614.1970214844
609.7807006836\ 603.1260986328\ 593.3991088867\ 583.5894165039\ 574.2382202148
566.4559936523 563.3739013672 562.1030273438 560.7930297852 560.6201171875
561.450012207 561.921875 561.7396240234 557.9810180664 548.3073730469
539.1608886719 536.7667236328 538.3228759766 542.8419189453 543.9453125
535.7625732422 525.4323730469 519.4188842773 515.6663208008 512.9329223633
508.6279907227 500.2395019531 490.1359863281 481.6376953125 469.7735900879
448.7742919922 431.366394043 429.3467102051 429.7344055176 420.5322875977
413.525390625 419.2893981934 429.0932922363 435.0891113281 441.3330993652
451.234588623 461.9271850586 471.4761047363 477.1954040527 475.8413085938
472.4533081055 472.1878967285 473.4844055176 476.1187133789 470.1965026855
445.0968933105 417.5414123535 405.1149902344 400.9671020508 401.6424865723
406.0210876465 411.8559875488 418.6509094238 425.4096984863 431.8591003418
437.445892334 442.1076049805 445.5629882812 447.920501709 449.1271972656
449.4078063965 448.9090881348 447.8500061035 446.4782104492 444.9468078613
443.5198974609 442.2503051758 441.3075866699 440.6796875 440.4310913086
440.5212097168 440.9442138672 441.6560058594 442.6188049316 443.7966918945
445.1477050781 446.6361999512 448.2083129883 449.8840942383 451.6683959961
```

```
453.5551147461 455.5419006348 457.6123962402 459.7500915527 461.946685791
464.1889038086 466.4688110352 468.7746887207 471.099609375 473.4331054688
475.7697143555 478.1003112793 480.4208068848 482.7239074707 485.0064086914
487.263092041 489.4921875 491.6901855469 493.8564147949 495.988494873
498.0862121582 500.1481933594 502.1737060547 504.1611938477 506.109588623
508.0170898438 509.8825073242 511.7038879395 513.4810180664 515.2122192383
516.8983154297 518.5388183594 520.1348266602 521.6870727539 523.1970214844
524.6657714844 526.0949707031 527.4860229492 528.8402709961 530.1594848633
531,4450073242 532,698425293 533,9212036133 535,1151123047 536,2813720703
537.4218139648 538.5375976562 539.6306152344 540.7020263672 541.7537231445
542,7866821289 543.8026733398 544.8029785156 545.7891235352 546.7620239258
547.7233276367 548.6740112305 549.6154174805 550.5485229492 551.474609375
552.3944702148 553.3095092773 554.2202148438 555.1276855469 556.0327758789
556.9362182617 557.838684082 558.7409057617 559.643371582 560.5468139648
561.4514160156 562.3579101562 563.2666015625 564.1777954102 565.0916748047
566.0087890625 566.9290161133 567.8524780273 568.7794799805 569.7100219727
570.6441040039 571.5817260742 572.5228271484 573.4672241211 574.4146728516
575.3654785156 576.3190917969 577.2753295898 578.2338867188 579.1947021484
580.1572875977 581.1212768555 582.0866699219 583.0529174805 584.0197143555
584.9868164062 585.953918457 586.9207763672 587.88671875
51.95996856689 54.97303009033 57.98429870605 60.99113082886 63.99499893188
66.99640655518 69.99579620361 72.99373626709 75.99067687988 78.98725128174
81.98384094238 84.98107910156 87.97927856445 90.97899627686 93.98046112061
96,98406982422 99,98993682861 102,9983978271 106,0093994141 109,0231018066
112.0395965576 115.0587005615 118.0804977417 121.1047973633 124.1315994263
127.160697937 130.1920013428 133.2252960205 136.2604980469 139.2973022461
142.3356933594 145.37550354 148.416595459 151.4588012695 154.5021057129
157.5464019775 160.591796875 163.6381072998 166.6855926514 169.7342071533
172.7841033936 175.8354034424 178.8885040283 181.9434051514 185.0005950928
188.0603942871 191.1230010986 194.1891021729 197.258895874 200.3329925537
203.411895752 206.49609375 209.5863037109 212.6829071045 215.786605835
218.8981933594 222.0180969238 225.1472015381 228.2861022949 231.4355010986
234.596206665 237.7689056396 240.9541931152 244.1531066895 247.366104126
250.5941925049 253.8379974365 257.0982971191 260.3757019043 263.6711120605
266.9851989746 270.3186035156 273.6719970703 277.0462036133 280.4417114258
283.8591003418 287.2990112305 290.7619934082 294.2485046387 297.759185791
301.2940979004 304.8539123535 308.4386901855 312.0488891602 315.6845092773
319.3458862305 323.0328979492 326.745513916 330.4837036133 334.2473144531
338.0360107422 341.849609375 345.687286377 349.5488891602 353.4331970215
357.3398132324 361.266998291 365.2139892578 369.1787109375 373.1600952148
377.1552124023 381.1628112793 385.1792907715 389.2030029297 393.229888916
397.2579040527 401.2821044922 405.299987793 409.3062133789 413.2976074219
417.2680053711 421.2141113281 425.1286010742 429.0079040527 432.8436889648
436.6319885254 440.3630981445 444.0322875977 447.62890625 451.1473083496
454.5752868652 457.9068908691 461.1283874512 464.2330932617 467.2059936523
470.0397033691 472.7174072266 475.2309875488 477.563293457 479.7056884766
```

```
481.6447143555 483.3736877441 484.8922119141 486.2008056641 487.3222961426
488.2750854492 489.0928039551 489.8304138184 490.4187011719 490.912689209
491.0635986328 490.8804016113 490.3728942871 489.6162109375 489.5570983887
490.7874145508 493.0874938965 495.9448852539 498.1318969727 498.3171081543
496.5314941406 493.1604003906 488.9551086426 485.4508056641 481.5285949707
474.4732971191 470.3208007812 476.712310791 482.4273986816 475.5804138184
467.6647949219 468.1307983398 472.4926147461 478.6221923828 487.1376037598
498.2456054688 507.7578125 511.186706543 511.6827087402 510.9610900879
511.100189209 516.2166748047 522.0700073242 525.3052978516 526.4096069336
523.662902832 520.5457763672 520.6021118164 522.0659179688 524.0620727539
526.4152832031 528.4177856445 530,1619262695 531.9033203125 533.5316162109
535,1762695312 537,219909668 541,0303955078 544,5081176758 546,1256103516
549,7642822266 557.1658935547 564.4885253906 565.4334716797 565.5330810547
570.1627197266 576.7838745117 584.3618774414 592.0726928711 599.4177856445
605.9468994141 611.8015136719 615.9332275391 616.5709838867 615.9771118164
616.1660766602 612.6356201172 602.9877929688 590.5322875977 579.4224853516
571.6430053711 568.4055175781 567.9766845703 568.1132202148 568.0725708008
567.0266723633 565.2089233398 562.6536254883 559.2913818359 555.0277099609
551.4088745117 549.9830932617 549.9782714844 550.8699951172 550.7122802734
547.9990844727 544.198425293 540.5579833984 537.4016113281 534.4583129883
531.4033813477 528.1580200195 524.2506713867 523.4227294922 516.3685302734
489.4854125977 463.9819030762 460.4198913574 459.4366149902 443.5046081543
431.6393127441 440.8566894531 455.0625 460.954498291 465.7569885254 472.9482116699
479,9991149902 485.4317016602 489.3569030762 492.0344848633 493.9489135742
496.599609375 497.5885925293 493.5461120605 484.4093933105 470.0740966797
454.2005004883 442.5527038574 435.0639953613 432.841003418 434.4346008301
438.0202026367 443.111114502 448.4104919434 453.6546020508 458.0828857422
461.6520080566 463.9374084473 465.1213989258 465.0372924805 464.0076904297
462.1390991211 459.7132873535 457.0288085938 454.2424926758 451.6871032715
449.3883972168 447.5412902832 446.1130065918 445.162109375 444.6383056641
444.5163879395 444.75 445.2799072266 446.0703125 447.0602111816 448.216003418
449.466796875 450.8399963379 452.3319091797 453.941986084 455.6624145508
457.4812927246 459.3765869141 461.3439025879 463.3652954102 465.4363098145
467.5414123535 469,6763000488 471.8276062012 473.9920043945 476.1578979492
478.3229064941 480.4775085449 482.6203918457 484.7441101074 486.8482971191
488.9277954102 490.9830932617 493.0104980469 495.0107116699 496.9807128906
498.9208068848 500.8281860352 502.7020874023 504.5397033691 506.3402099609
508.100402832 509.8204956055 511.4978942871 513.1334838867 514.7263793945
516.2777709961 517.7880859375 519.2587890625 520.6906738281 522.0855102539
523,444519043 524,7691040039 526.0607910156 527.3209838867 528.5510864258
529.7526245117 530.9268188477 532.075378418 533.1998291016 534.3012695312
535,3814086914 536.4415283203 537.4829711914 538.5073242188 539.5159301758
540.5098266602 541.4904785156 542.4592285156 543.417175293 544.3654785156
545.3054199219 546.2377929688 547.1638183594 548.0844726562 549.0006713867
549.9133911133 550.823425293 551.7313232422 552.6381835938 553.5443725586
554.4508056641 555.3577880859 556.2659301758 557.1757202148 558.0874023438
```

```
559.0015258789 559.9182128906 560.8377075195 561.7603759766 562.6862182617
563.6154174805 564.5479736328 565.4840698242 566.4235839844 567.3665161133
568.3126220703 569.2619018555 570.2141723633 571.1693725586 572.1273193359
573.0875854492 574.0501098633 575.0144042969 575.9802856445 576.9475097656
577.9157104492 578.8845825195 579.8538208008 580.8231811523 581.7924804688
582.7612915039 583.7296142578
49.80654907227 52.81610107422 55.81787109375 58.81319046021 61.80554962158
64.79501342773 67.78201293945 70.76708221436 73.75066375732 76.73332214355
79.71547698975 82.69772338867 85.68036651611 88.66394805908 91.64866638184
94.63494873047 97.62291717529 100.6128997803 103.6048965454 106.5989990234
109,5952987671 112.5938034058 115.5942993164 118.5970001221 121.6015014648
124.6079025269 127.6158981323 130.6253967285 133.6363067627 136.6483001709
139.6613006592 142.6750946045 145.6896057129 148.7046966553 151.7200927734
154.7359924316 157.7521972656 160.7687072754 163.7855987549 166.8027954102
169.820602417 172.8388977051 175.8580932617 178.87840271 181.8999938965
184.9232025146 187.9483032227 190.9757995605 194.0059967041 197.0395050049
200.0765991211 203.1179046631 206.1638946533 209.2153015137 212.2725067139
215.3363037109 218.4071044922 221.4857940674 224.5727996826 227.6690979004
230.7749938965 233.891494751 237.0191040039 240.1585998535 243.3106994629
246.4761962891 249.6557006836 252.8500061035 256.0595092773 259.2853088379
262.5278015137 265.7878112793 269.0657043457 272.362487793 275.6784057617
279.0143127441 282.3703918457 285.7474975586 289.1458129883 292.5658874512
296.0079956055 299.4726867676 302.9598083496 306.469909668 310.0029907227
313.5592041016 317.1383972168 320.7406921387 324.365814209 328.0137939453
331.6841125488 335.3764953613 339.0905151367 342.825592041 346.5806884766
350.3552856445 354.1480102539 357.9577941895 361.7825012207 365.6209106445
369.4703979492 373.3291015625 377.1939086914 381.0624084473 384.9309082031
388.7966003418 392.655090332 396.5032043457 400.3359069824 404.1492919922
407.9378051758 411.6972961426 415.4212036133 419.1051940918 422.741607666
426.3254089355 429.8481140137 433.3039855957 436.6832885742 439.979309082
443.1809997559 446.2810058594 449.2669067383 452.1303100586 454.8569946289
457.437713623 459.8564147949 462.1026000977 464.1593017578 466.0151977539
467.6561889648 469.0725097656 470.2619934082 471.2226867676 471.9796142578
472.5495910645 472.9938964844 473.3688964844 473.6940002441 474.0768127441
474.1319885254 473.7850036621 472.554107666 470.0321960449 467.9111938477
467.2601013184 468.362487793 472.1523132324 475.7489013672 476.2568054199
473.7460021973 467.3840942383 461.4555053711 460.499786377 459.8186950684
455.0309143066 451.3364868164 454.3655090332 457.8098144531 454.7503051758
451.9071960449 453.5609130859 457.5427856445 461.9544067383 467.6138000488
475.120300293 482.311706543 486.2600097656 487.8877868652 487.7788085938
488.3602905273 492.1039123535 496.3164978027 499.2012023926 500.471496582
500.0338134766 499.5090026855 500.5874023438 502.3883056641 504.2987060547
506.1867980957 507.962890625 508.9858093262 508.7226867676 508.6932983398
510.2496032715 512.3449707031 514.1641845703 516.3120727539 518.4019165039
522.0980834961 529.8839111328 536.1049804688 535.5036010742 535.5466918945
542.444519043 552.1693725586 561.3767700195 569.8245849609 576.7122802734
```

```
583.2272949219 590.4243164062 595.8552246094 596.5548706055 598.887512207
609.9354248047 616.1370849609 606.1290893555 589.4498291016 574.0709228516
564.3355102539 565.0274047852 569.1541137695 570.8762207031 570.2537231445
566.3186035156 561.5407714844 558.128112793 556.2111816406 554.8695068359
554.1853027344 554.2421264648 554.0181274414 553.9514770508 554.4909057617
554.6936035156 554.5701904297 553.4229125977 551.5300292969 550.0770874023
549.3856811523 549.3201293945 548.7780151367 548.2448730469 540.9102172852
518.9887695312 496.3949890137 486.8203125 479.3457946777 465.6216125488
456.5853881836 461.9010009766 471.9231872559 477.94140625 482.7784118652
488.5364074707 493.8418884277 497.9218139648 501.8940124512 505.5812072754
509.0571899414 512.2706298828 512.2431030273 507.3937072754 500.1310119629
490.3753967285 480.0310974121 470.8617858887 463.0049133301 459.6553955078
459.6397094727 461.8505859375 465.5687866211 469.7578125 473.9472961426
477.4078063965 479.9703063965 481.1903991699 481.2085876465 479.8953857422
477.5397949219 474.2780151367 470.4404907227 466.4111022949 462.3677062988
458.6834106445 455.3938903809 452.6821899414 450.5116882324 448.9190063477
447.8422851562 447.2399902344 447.0516967773 447.2085876465 447.6614990234
448.3446960449 449.2119140625 450.1888122559 451.2976989746 452.5378112793
453.9039001465 455.3937072754 456.9891052246 458.6723937988 460.4342041016
462.2605895996 464.1429138184 466.0689086914 468.0310974121 470.0187072754
472.0256958008 474.0425109863 476.0646972656 478.0844116211 480.0982971191
482.1005859375 484.0892944336 486.0603027344 488.0127868652 489.9440002441
491.8532104492 493.7387084961 495.5989990234 497.4320983887 499.2362976074
501.0089111328 502.7481079102 504.4512939453 506.1173095703 507.7441101074
509.3320007324 510.8800048828 512.3889770508 513.8596191406 515.2927856445
516.6898193359 518.0520019531 519.3806152344 520.6771240234 521.9426879883
523.1787719727 524.3870239258 525.5682983398 526.7241821289 527.8560791016
528.9655151367 530.053527832 531.1215820312 532.171081543 533.2034301758
534.2197265625 535.2213745117 536.2095947266 537.1857299805 538.1506958008
539,1058959961 540.0523071289 540.991027832 541.9230957031 542.8494873047
543.7711791992 544.6890869141 545.6038818359 546.5167236328 547.4279174805
548.3383178711 549.2485961914 550.1594238281 551.0709838867 551.9841918945
552.8989868164 553.8161010742 554.7357177734 555.6580200195 556.583190918
557.5115966797 558.4431762695 559.378112793 560.31640625 561.2579956055
562.2028808594 563.1511230469 564.1024169922 565.0568237305 566.0139160156
566.9736938477 567.9359130859 568.900390625 569.8668212891 570.834777832
571.8040771484 572.774597168 573.7457885742 574.7175292969 575.6892700195
576.6611938477 577.6326904297 578.6032714844 579.5723876953
47.68154144287 50.67345809937 53.6630897522 56.64739990234 59.62794113159
62.60517883301 65.5795211792 68.55149078369 71.52147674561 74.49008178711
77.45764923096 80.42476654053 83.391746521 86.3591003418 89.32702636719
92.29596710205 95.26602935791 98.23751831055 101.2105026245 104.1850967407
107.1612014771 110.1390991211 113.1184997559 116.0995025635 119.0819015503
122.0655975342 125.0503997803 128.0361938477 131.0229034424 134.0101013184
136.9978027344 139.9857025146 142.9738006592 145.961807251 148.9496002197
151.9371032715 154.9243011475 157.9111938477 160.8975982666 163.883605957
```

```
166.8694000244 169.8549957275 172.8406066895 175.8262939453 178.8125 181.7993927002
184.7872009277 187.7763977051 190.7673034668 193.7602996826 196.7559051514
199.7545928955 202.7568969727 205.7631988525 208.7742004395 211.7904968262 214.8125
217.841003418 220.8766021729 223.9199066162 226.971496582 230.0321044922
233.1022949219 236.1829071045 239.2745056152 242.3778076172 245.4933013916
248.6219940186 251.7642059326 254.9207000732 258.0921936035 261.2791137695
264.482208252 267.7020874023 270.9390869141 274.1940002441 277.467010498
280.7587890625 284.0696105957 287.3999938965 290.75 294.1202087402 297.5105895996
300.9215087891 304.3528137207 307.8048095703 311.2773132324 314.7702941895
318.2835083008 321.8168945312 325.3699951172 328.9426879883 332.5340881348
336.1441040039 339.7715148926 343.415802002 347.0755004883 350.749786377
354.4364013672 358.1340942383 361.8400878906 365.5527954102 369.2684936523
372.9851989746 376.6986083984 380.4063110352 384.1032104492 387.7867126465
391.4508972168 395.0927124023 398.7055969238 402.2861938477 405.8272094727
409.325012207 412.7712097168 416.1617126465 419.4869995117 422.7426147461
425.9175109863 429.0065917969 431.9974975586 434.8843078613 437.6525878906
440.2961120605 442.7980041504 445.1509094238 447.3355102539 449.3435974121
451.1541137695 452.7587890625 454.1373901367 455.2846984863 456.1896972656
456.8541870117 457.2947998047 457.525604248 457.6246032715 457.6326904297
457.6758117676 457.9335021973 458.0151977539 457.8312072754 456.6918029785
453.4339904785 449.8810119629 447.4350891113 447.1871032715 451.7939147949
456.4417114258 456.7022094727 453.7160949707 445.8948974609 438.925201416
440.0177001953 442.2731933594 440.8288879395 439.4595031738 439.9038085938
441.2381896973 443.1572875977 445.4605102539 447.2951965332 449.4135131836
451,4248962402 453,7471008301 456,5134887695 459,5401000977 462,9407043457
465,4899902344 466,3153076172 466,8403930664 467,9082946777 469,2857055664
471.2708129883 473.2717895508 475.7166137695 478.2875061035 480.683013916
482.891998291 484.4424133301 485.6964111328 487.344909668 488.2164001465
486.6922912598 485.3938903809 487.2276000977 489.4410095215 489.4425964355
489.775604248 490.9393005371 493.7886047363 500.9645080566 507.0570983887
506.3695068359 506.7752990723 515.5076904297 526.5778198242 535.491027832
543.7111206055 549.5216064453 555.0748901367 562.3297119141 568.1091918945
569.0311279297 572.3466796875 590.8286132812 605.4998779297 597.2274780273
581.5354003906 565.9124145508 555.0485839844 559.0004272461 566.3471069336
568.7293701172 567.7968139648 562.0579833984 555.6967773438 552.4069824219
551,1900024414 551.0203857422 551.5194702148 552.4025878906 552.8673706055
553.1395874023 554.262512207 555.9431152344 557.6868896484 558.1333007812
557.8806762695 558.2443847656 559.3814697266 561.2039794922 562.5635986328
561.5551147461 554.3651123047 539.3978881836 521.0432739258 505.7080078125
493.2579956055 483.9349060059 479.3024902344 479.7486877441 483.6229858398
488.3576049805 493.422088623 498.3009033203 502.8009033203 506.7229919434
510.6791992188 514.4868774414 517.7741699219 520.1741943359 520.1354980469
516.7360229492 511.6494140625 505.0621948242 497.8770141602 490.8815917969
484.5436096191 481.5799865723 480.8865966797 482.2161865234 485.0021972656
488.3554077148 491.779510498 494.5321960449 496.3428039551 496.6245117188
495.6617126465 493.1304931641 489.4887084961 484.8086853027 479.520904541
```

```
474.1770019531 468.9324951172 464.2156066895 460.0390930176 456.5657958984
453.7619934082 451.6167907715 450.0820922852 449.0721130371 448.5396118164
448.3819885254 448.5603942871 448.9848022461 449.6164855957 450.3615112305
451.2521972656 452.2773132324 453.4392089844 454.729309082 456.1346130371
457.6318969727 459.2164916992 460.8699035645 462.5874938965 464.3530883789
466.1628112793 468.0026855469 469.8692016602 471.7507019043 473.6445922852
475.5411071777 477.4386901855 479.3297119141 481.2135925293 483.0848999023
484.9436950684 486.7861022949 488.6123962402 490.4193115234 492.2063903809
493.9703979492 495.7101135254 497.4218139648 499.1041870117 500.7535095215
502.3692016602 503.9483032227 505.491394043 506.996887207 508.4661865234
509.8989868164 511.297088623 512.6610717773 513.9926147461 515.2924804688
516.5623779297 517.803527832 519.0172729492 520.2047119141 521.3671875
522.5059814453 523.6223754883 524.7177734375 525.7933959961 526.8505249023
527.8903198242 528.9141235352 529.9232177734 530.9188232422 531.9019165039
532.8740234375 533.8358764648 534.7888793945 535.7338867188 536.6721191406
537.6041870117 538.5314941406 539.4545898438 540.3745117188 541.2918701172
542.2077026367 543.1223754883 544.0366821289 544.9512939453 545.8665771484
546.783203125 547.7014770508 548.6217041016 549.5443115234 550.4694213867
551.3975219727 552.3286132812 553.2628173828 554.2001953125 555.1409912109
556.0850219727 557.0322265625 557.9827270508 558.9362792969 559.8928222656
560.8521728516 561.8142089844 562.7786865234 563.7454223633 564.7141113281
565.6845092773 566.6563720703 567.6292724609 568.6030883789 569.5775146484
570.5521240234 571.5267944336 572.5012207031 573.4750976562 574.4481811523
575.4204101562
45.55408859253 48.54293823242 51.52272033691 54.49483108521 57.46327972412
60.42802047729 63.38946914673 66.34809112549 69.30431365967 72.25863647461
75.21147155762 78.16332244873 81.11451721191 84.06553649902 87.01661682129
89.96814727783 92.92027282715 95.87326049805 98.82718658447 101.7822036743
104.7382965088 107.695602417 110.6539001465 113.6132965088 116.573600769
119.5346984863 122.4963989258 125.4586029053 128.4210968018 131.383605957
134.3460998535 137.308303833 140.2700042725 143.2310943604 146.19140625
149.1508026123 152.1091003418 155.06640625 158.0225982666 160.9776000977
163.9317016602 166.8847045898 169.8368988037 172.7884063721 175.7393035889
178.6900939941 181.6408996582 184.5919952393 187.5437927246 190.4967041016
193.4510955811 196.4075012207 199.3661956787 202.3278961182 205.2929992676
208.2621002197 211.2357025146 214.2144012451 217.1988067627 220.1894989014
223.1871032715 226.192199707 229.2055053711 232.2276000977 235.2590026855
238.3005065918 241.3527069092 244.4161071777 247.491394043 250.5792999268
253.6802062988 256.7947998047 259.923614502 263.0671081543 266.2257995605
269.400390625 272.5909118652 275.7981872559 279.0221862793 282.2636108398
285.5223999023 288.7991027832 292.0935974121 295.4061889648 298.7367858887
302.0856933594 305.4525146484 308.8371887207 312.2396850586 315.6597900391
319.0969848633 322.5510864258 326.0213928223 329.5078125 333.0089111328
336.5245056152 340.0528869629 343.5934143066 347.1438903809 350.702911377
354.267791748 357.8366088867 361.4061889648 364.9739074707 368.5358886719
372.0891113281 375.6290893555 379.1523132324 382.6536865234 386.1293945312
```

```
389.5734863281 392.9820861816 396.3486022949 399.6684875488 402.9345092773
406.1416931152 409.2817077637 412.3489990234 415.3341064453 418.2305908203
421.0278015137 423.7184143066 426.2897033691 428.7334899902 431.0347900391
433.183807373 435.1630859375 436.9617004395 438.5609130859 439.9491882324
441.1091918945 442.0320129395 442.7059936523 443.1292114258 443.3059997559
443.2430114746 443.009185791 442.6387023926 442.3799133301 442.3692932129
442.5769042969 443.2412109375 443.4895935059 442.5852050781 440.4808959961
436.6272888184 434.6093139648 438.3471984863 442.3323059082 441.3818054199
438.1344909668 434.2072143555 430.8576965332 429.3911132812 428.9559936523
428.4242858887 428.4216003418 430.2352905273 432.5425109863 433.7874145508
435.0362854004 436.7662963867 437.9032897949 438.7868041992 439.5950012207
440.9317932129 442.6578063965 444.4299926758 446.2376098633 447.4794921875
448.0260925293 447.9648132324 448.1487121582 449.5822143555 451.7969970703
453.6130981445 455.816986084 459.0505981445 461.6760864258 462.4043884277
462.7889099121 464.4129943848 465.7856140137 465.6130981445 465.5273132324
467.1665039062 468.8360900879 469.0463867188 469.7278137207 472.0906066895
475.7135925293 480.6330871582 484.916595459 485.9324951172 487.9508972168
494.6052856445 502.1541137695 507.154510498 512.5894165039 520.4691162109
528.7036743164 535.4591064453 540.7567138672 543.7786865234 547.7465820312
556.5709838867 565.2255249023 569.1326293945 568.3773193359 561.2141723633
555.186706543 557.6394042969 562.135925293 564.276184082 563.7152709961
559.9213256836 555.6270751953 552.3259887695 550.4465942383 549.4481811523
549.1904907227 549.9926757812 550.5618286133 550.7640991211 551.7573242188
552.6791992188 553.9063110352 555.3165283203 556.1444702148 556.6729736328
558.046875 560.8264770508 564.6868896484 570.0654907227 568.853515625
552.2581176758 530.3950195312 513.643371582 501.1813964844 494.0008850098
490.9122009277 490.5953979492 492.1434936523 495.1376953125 499.2423095703
502.9831848145 506.4808044434 509.8919067383 513.4580078125 517.2274169922
520.4476928711 522.7252807617 523.3204956055 521.4473266602 518.3787841797
514.0979003906 509.2484130859 504.3322143555 499.7948913574 497.371887207
496.5867919922 497.7168884277 500.1438903809 503.2529907227 506.3601074219
508.8317871094 510.1765136719 509.7814025879 507.9359130859 504.3971862793
499.5361938477 493.4447021484 486.684387207 480.0645141602 473.7149963379
468.075592041 463.1406860352 459.0458068848 455.7275085449 453.1601867676
451.2640991211 449.9519042969 449.1505126953 448.7604064941 448.7233886719
448.9530029297 449.3960876465 449.9631958008 450.6776123047 451.5338134766
452.5278015137 453.6563110352 454.9012145996 456.2445068359 457.6769104004
459.1842956543 460.7583007812 462.3862915039 464.0614013672 465.7727050781
467.5141906738 469.2767028809 471.0553894043 472.8427124023 474.6351013184
476.4266967773 478.2155151367 479.9971923828 481,770690918 483.5331115723
485.2832946777 487.0190124512 488.7385864258 490.4396057129 492.1195068359
493.7752990723 495.4046936035 497.0042114258 498.5726928711 500.1075134277
501.6083984375 503.0743103027 504.5061035156 505.9039001465 507.2688903809
508.6021118164 509.9046936035 511.1781005859 512.4232177734 513.6416015625
514.8344116211 516.0026245117 517.1475830078 518.270690918 519.3729248047
520.4556274414 521.5197753906 522.5668945312 523.5980224609 524.6143188477
```

```
525.6170043945 526.6071777344 527.5861206055 528.5548706055 529.5144042969
530.4658203125 531.4099731445 532.3480834961 533.2808837891 534.2094116211
535.1343994141 536.0568237305 536.9771118164 537.8963012695 538.8148193359
539.7333984375 540.6525268555 541.5726928711 542.4943847656 543.4179077148
544,3436889648 545.2719726562 546.2028808594 547,1369018555 548.0739135742
549.0140991211 549.9575195312 550.9041137695 551.8540039062 552.8070068359
553,7631225586 554.7222290039 555.6840820312 556.6486206055 557.6157226562
558.5848999023 559.5562133789 560.5291748047 561.5037841797 562.4796142578
563.4562988281 564.4337158203 565.411315918 566.3890991211 567.3668212891
568.3438720703 569.3204956055 570.2954711914 571.2683105469
43.45973968506 46.42929840088 49.39609909058 52.35668182373 55.31274032593
58.26472854614 61.21300888062 64.15808105469 67.1003036499 70.0401763916
72.97808074951 75.91452789307 78.84980773926 81.78441619873 84.71855926514
87.65263366699 90.58674621582 93.52123260498 96.45612335205 99.39160919189
102.3276977539 105.2643966675 108.2015991211 111.1393966675 114.0775985718
117.0161972046 119.9548034668 122.8935012817 125.8319015503 128.7698974609
131.7073059082 134.6437988281 137.5794067383 140.5135955811 143.4465026855
146.3778991699 149.3076019287 152.2355041504 155.161605835 158.0859069824
161.0084075928 163.9290924072 166.8480987549 169.7655029297 172.6815948486
175.596496582 178.5104980469 181.4239044189 184.3368988037 187.25 190.1634979248
193.0778961182 195.9934997559 198.9107971191 201.8303070068 204.7525939941
207.6781005859 210.6074066162 213.5410003662 216.4795074463 219.4234924316
222,3735961914 225,3303070068 228,2942962646 231,2660064697 234,2462005615
237.2353973389 240.2342987061 243.2431945801 246.2628936768 249.2937927246
252.3367004395 255.3916931152 258.4596862793 261.5407104492 264.6355895996
267.7445068359 270.8678894043 274.0060119629 277.1592102051 280.3276977539
283.5116882324 286.7113037109 289.9266052246 293.1575927734 296.404296875
299.666595459 302.9443969727 306.2373046875 309.5452880859 312.8678894043
316.2048950195 319.5556030273 322.919708252 326.296295166 329.6846923828
333.0834960938 336.4920043945 339.9081115723 343.330291748 346.7561035156
350,18359375 353,6094055176 357,0310058594 360,4444885254 363,8468017578
367.2333068848 370.6007995605 373.9437866211 377.2589111328 380.5398864746
383,7832946777 386.9820861816 390.1325073242 393.2268066406 396.2608032227
399,2257080078 402.1167907715 404.9241027832 407.6424865723 410.2603149414
412.7719116211 415.1630859375 417.4278869629 419.5487060547 421.5184020996
423.3167114258 424.9353027344 426.3523864746 427.5606079102 428.5383911133
429.2836914062 429.7756958008 430.0224914551 430.0089111328 429.7473144531
429.2774047852 428.6235046387 428.0089111328 427.5620117188 427.7453918457
429.1901855469 430.7988891602 432.3357849121 432.2991943359 428.1310119629
424.6635131836 426.9231872559 429.5143127441 427.3081970215 424.6279907227
425.5335083008 426.0891113281 422.0620117188 418.1687927246 417.6654968262
418.8601989746 422.4448852539 425.8041992188 425.245513916 424.1694030762
425.0069885254 425.7423095703 426.1593017578 426.4371032715 427.3891906738
428.5137023926 428.8228149414 429.3453063965 430.4428100586 431.1636962891
430.6737976074 430.3924865723 431.7582092285 433.6210021973 434.0523071289
434.9436950684 438.1982116699 440.9966125488 440.9847106934 440.6516113281
```

```
442.2796936035 444.2503051758 445.7358093262 447.1993103027 448.7539978027
450.2030944824 451.1492919922 452.6848144531 456.3225097656 460.404296875
463.1041870117 465.6380004883 468.5723876953 472.0663146973 476.2156982422
479.7921142578 480.5535888672 482.6556091309 491.7752990723 501.7405090332
507.1915893555 511.7585144043 516.951171875 521.7526245117 520.4990844727
521.9744873047 537.3154296875 551.416809082 554.082824707 552.7354125977
552.0330810547 551.8361206055 553.3635253906 554.8555297852 554.6361083984
553.2691040039 550.5720214844 546.992980957 543.4904174805 541.1884765625
541.7421264648 543.5067138672 544,6707763672 545.017578125 543.6566772461
542.4437866211 543.5491943359 545.3522949219 546.1837158203 547.6195068359
550.4022216797 554.5537719727 564.1293945312 567.4472045898 549.5308227539
526.8300170898 512.5623779297 502.5187988281 497.4755859375 495.6465148926
495.0733947754 495.746307373 497.5090942383 500.0215148926 502.2944030762
504.8120117188 507.5986022949 510.6846923828 514.0557861328 517.2266235352
519.8084716797 521.3947753906 521.2387695312 519.930480957 517.1838989258
513.8651733398 510.7329101562 507.8591918945 506.479309082 506.2344055176
507.5739135742 510.0603027344 513.2219848633 516.3231811523 519.0435791016
520.4163208008 519.7791137695 517.4564819336 512.8958129883 506.8017883301
499.349395752 491.2127990723 483.524597168 476.3406066895 470.0065917969
464.5707092285 460.0328063965 456.388885498 453.5238952637 451.4010925293
449.8753967285 448.9034118652 448.3469848633 448.1676025391 448.2528991699
448.5653991699 448.9981079102 449.5851135254 450.3099975586 451.1763000488
452.1748046875 453.2936096191 454.5096130371 455.8186950684 457.2026977539
458.6572875977 460.1671142578 461.7282104492 463.3272094727 464.9612121582
466.6185913086 468.2969970703 469.986907959 471.6870117188 473.3895874023
475.0942077637 476.7951965332 478.4926147461 480.1824951172 481.8645935059
483.5354919434 485.1943054199 486.837310791 488.462890625 490.0668945312
491.6476135254 493.2008972168 494.7257995605 496.2190856934 497.6810913086
499.1099853516 500.5071105957 501.8721008301 503.2066040039 504.5111083984
505.787109375 507.0356140137 508.2580871582 509.4554138184 510.62890625
511.7796020508 512.9088134766 514.0173950195 515.1066894531 516.1779174805
517.2319946289 518.2700805664 519.2935791016 520.3034057617 521.3007202148
522.2863769531 523.2617797852 524.2280273438 525.1857910156 526.1362304688
527.0803222656 528.0189208984 528.9530029297 529.8831787109 530.8107299805
531.7357788086 532.6594848633 533.5825195312 534.5051879883 535.4282836914
536.3522949219 537.2775878906 538.2047119141 539.1339111328 540.0654296875
540.9995117188 541.9365234375 542.8765258789 543.8195800781 544.7659301758
545.7153930664 546.6680908203 547.6239013672 548.582824707 549.5446166992
550.5092773438 551.4766845703 552.446472168 553.4185791016 554.3928222656
555.3687744141 556.3463745117 557.3253173828 558.3051757812 559.2858276367
560.266784668 561.2479858398 562.2291259766 563.209777832 564.1898803711
565,169128418 566,147277832 567,1240234375
41.36285018921 44.32975006104 47.28631973267 50.23403930664 53.17744064331
56.11640167236 59.05128860474 61.98254013062 64.91055297852 67.83577728271
70.75859069824 73.67946624756 76.59871673584 79.51679229736 82.43390655518
85,35043334961 88,26651000977 91,18244171143 94,09828186035 97,01421356201
```

```
99.93020629883 102.8463973999 105.7626037598 108.6789016724 111.5951004028
114.511100769 117.4268035889 120.3419036865 123.256401062 126.1698989868
129.0823059082 131.9933013916 134.9026947021 137.8103942871 140.716003418
143.6195068359 146.5207061768 149.4194946289 152.3157958984 155.2093963623
158.1006011963 160.9891967773 163.8753051758 166.7590026855 169.6403961182
172.5198059082 175.3972930908 178.2731933594 181.1477966309 184.0213928223
186.8943023682 189.766998291 192.6398010254 195.5131072998 198.3874053955
201.2633056641 204.1410980225 207.0213012695 209.9046020508 212.7913970947
215.6822052002 218.5776977539 221.478302002 224.3845977783 227.2971954346
230.2165985107 233.1434020996 236.0782012939 239.0213012695 241.9734039307
244.9349975586 247.9066925049 250.8887023926 253.8816986084 256.8858032227
259.9017944336 262.9298095703 265.9702148438 269.0231933594 272.0892028809
275.1682128906 278.2605895996 281.3662109375 284.4854125977 287.6177062988
290.7634887695 293.9223937988 297.0945129395 300.2791137695 303.4765014648
306.6859130859 309.9071960449 313.1398010254 316.3833007812 319.6366882324
322.8995056152 326.170501709 329.4487915039 332.7322998047 336.0197143555
339.30859375 342.5968017578 345.8811950684 349.1592102051 352.4270935059
355.6816101074 358.9184875488 362.1339111328 365.3233032227 368.4826965332
371.6065063477 374.690612793 377.7290039062 380.7172851562 383.6487121582
386.5184020996 389.3187866211 392.0445861816 394.6870117188 397.2401123047
399,6939086914 402.041809082 404.2715148926 406.3754882812 408.3385925293
410.1512145996 411.7961120605 413.2619018555 414.5314941406 415.5935058594
416.433807373 417.0461120605 417.4182128906 417.5539855957 417.4403991699
417.0927124023 416.5003051758 415.6807861328 414.6785888672 413.4108886719
412.9836120605 414.5454101562 416.4573059082 417.1449890137 416.4937133789
414.1686096191 411.8428955078 412.0443115234 412.5845031738 411.5690917969
411.1055908203 412.4442138672 413.0072937012 410.8305969238 408.2708129883
407.8179016113 409.0426940918 411.7799987793 413.9436950684 413.6422119141
412.8247070312 413.3168029785 413.9731140137 414.065612793 413.8741149902
413.7395935059 413.6825866699 413.8507995605 414.3077087402 415.008392334
415.5155029297 415.2727050781 415.1639099121 416.1481933594 417.3999023438
418.0849914551 419.0786132812 421.2059936523 423.0221862793 423.0145874023
422.874206543 424.0385131836 425.7680053711 427.2016906738 428.7759094238
430.8786010742 432.9223937988 434.4876098633 436.3551940918 439.0584106445
441.8021850586 444.337310791 447.0238037109 449.8960876465 453.3754882812
458.2651062012 461.716796875 461.4378967285 461.9429016113 466.8989868164
472.7565917969 476.195098877 479.9822998047 486.0104064941 492.9978942871
499.5714111328 508.8862915039 522.6724853516 535.6359863281 541.5266723633
541.0142822266 535.5164794922 530.9520874023 534.9876708984 541.2830810547
543.2163085938 543.0966796875 541.9445800781 537.5161743164 528.9307250977
522.416015625 524.661315918 529.9086914062 533.3912963867 533.6478881836
527.92578125 521.9052124023 521.1937866211 522.9221801758 525.479675293
527,9625854492 528.8524780273 529.4647827148 531.2039794922 529.7017822266
520.2321777344 508.8193054199 501.1701049805 496.1706848145 494.037902832 493.5
493.5119018555 493.845489502 494.4679870605 495.3363037109 496.12890625
497.4425964355 499.5721130371 502.1766052246 505.0726928711 508.1917114258
```

```
511.5274963379 514.3621826172 515.6381225586 515.6890869141 514.3521728516
512.4340820312 510.4331970215 508.7663879395 508.5707092285 509.2818908691
510.9942932129 513.7827148438 517.3278198242 520.8884887695 524.3657836914
526.3524780273 526.1030883789 523.734375 518.173828125 510.6861877441
502.0212097168 492.6943969727 484.1423950195 476.3980102539 469.7193908691
464.0498046875 459.361907959 455.5806884766 452.6199951172 450.395111084
448.7941894531 447.7387084961 447.1138916016 446.8566894531 446.8695983887
447.1010131836 447.4577026367 447.9605102539 448.5983886719 449.3706970215
450.2773132324 451.2998962402 452.4208068848 453.6317138672 454.9193115234
456.2759094238 457.6900939941 459.1553039551 460.6615905762 462.2033081055
463.7720947266 465.3633117676 466.9700012207 468.5888977051 470.2143859863
471.8445129395 473.4750976562 475.104888916 476.7309875488 478.3518981934
479.9653015137 481.5690002441 483.1600952148 484.736114502 486.2933959961
487.8293151855 489.3405151367 490.8251037598 492.2804870605 493.7063903809
495.1015014648 496.4664916992 497.8015136719 499.1076965332 500.3859863281
501.637512207 502.8635864258 504.0650939941 505.2434082031 506.3994140625
507.5343017578 508.6489868164 509.7448120117 510.8226928711 511.8836975098
512.928894043 513.9594726562 514.9763183594 515.9807128906 516.9733276367
517.9556884766 518.928527832 519.8928833008 520.8496704102 521.799987793
522.7446289062 523.684387207 524.6201782227 525.5529174805 526.4830932617
527.4116821289 528.3391723633 529.2662963867 530.1936035156 531.1215820312
532.05078125 532.981628418 533.9144287109 534.8493041992 535.7868041992
536.7271118164 537.6702270508 538.6165161133 539.5659179688 540.518371582
541.4741821289 542.4331054688 543.3950195312 544.3599243164 545.3275756836
546.2979736328 547.2709960938 548.2462158203 549.2235717773 550.2028198242
551.1837158203 552.166015625 553.1494140625 554.1334838867 555.1182250977
556.1030883789 557.0880126953 558.0725708008 559.0565795898 560.0399169922
561.0220947266 562.0021972656 562.9793701172
39.30364990234 42.24959182739 45.19232177734 48.12802124023 51.05847167969
53.98414993286 56.90536880493 59.82258987427 62.73616027832 65.64655303955
68.55409240723 71.4592590332 74.36232757568 77.26376342773 80.16374206543
83.06266021729 85.96063232422 88.8579788208 91.754737854 94.65110015869
97.54704284668 100.4425964355 103.3377990723 106.2325973511 109.1268997192
112.020401001 114.9132003784 117.8050003052 120.6955032349 123.5847015381
126.4721984863 129.3576965332 132.2411956787 135.1222991943 138.0009002686
140.8766937256 143.74949646 146.6194000244 149.4859924316 152.3493041992
155.2093963623 158.0661010742 160.9194946289 163.7696990967 166.6168060303
169.4609985352 172.3023071289 175.1410980225 177.9774932861 180.81199646
183.6448059082 186.4761047363 189.3065032959 192.1361999512 194.9656982422
197.7955932617 200.6260986328 203.4577941895 206.2911071777 209.1266021729
211.9647064209 214.8061065674 217.6510009766 220.5003051758 223.3542022705
226.213394165 229.0782928467 231.9496002197 234.8274993896 237.7127075195
240.6056060791 243.5068054199 246.4163970947 249.3352050781 252.2631988525
255.2010955811 258.1489868164 261.1072998047 264.0761108398 267.0557861328
270.0463867188 273.0480957031 276.0607910156 279.0848083496 282.1198120117
285.165802002 288.2226867676 291.2901916504 294.3680114746 297.4560852051
```

300.5538024902 303.6608886719 306.7768859863 309.9013061523 313.0332946777 316.1723022461 319.3171081543 322.466796875 325.6195983887 328.7739868164 331.9277954102 335.0787963867 338.2239990234 341.3609008789 344.4856872559 347.5953979492 350.6854858398 353.7528076172 356.7922973633 359.8005065918 362.7717895508 365.7025146484 368.5863952637 371.4195861816 374.1953125 376.9094848633 379.5539855957 382.1246948242 384.612487793 387.012512207 389.3146057129 391.5133056641 393.5960083008 395.5567932129 397.379486084 399.0573120117 400.5704956055 401.9107055664 403.059387207 404.0078125 404.7431945801 405.2630004883 405.5570068359 405.6395874023 405.486907959 405.1430053711 404.5396118164 403.7080993652 402.6106872559 400.8352050781 399.8132019043 401.1453857422 402.5952148438 401.6236877441 400.0745849609 399.7390136719 399.2517089844 397.9201965332 397.0123901367 397.5892944336 398.753692627 399.0784912109 399.036895752 399.1028137207 399.0534057617 399.1597900391 399.7168884277 400.6983032227 401.4898071289 401.6693115234 401.6810913086 402.2242126465 402.6839904785 402.645690918 402.1960144043 401.2218017578 400.4410095215 400.7782897949 401.4731140137 401.7892150879 402.0422973633 402.1789855957 402.4106140137 402.9197998047 403.6762084961 404.7626953125 405.9039001465 406.80859375 407.4677124023 407.687286377 407.9379882812 408.7166137695 409.7939147949 410.6279907227 411.8677062988 414.2507019043 416.8651123047 418.9672851562 420.8027038574 422.0351867676 423.3399047852 425.9765014648 428.9403991699 431.1693115234 433.9296875 439.2792053223 443.6271057129 443.9060058594 443.4159851074 443.8062133789 444.9450073242 446.3200073242 449.3851928711 455.4494018555 464.3828125 479.5578918457 495.1228942871 503.2197875977 509.3510131836 514.7515258789 515.4304199219 507.3020935059 500.6913146973 508.6332092285 518.5662231445 520.8060302734 519.8585205078 518.8676147461 515.021484375 503.7106933594 494.9786987305 499.412902832 507.0705871582 511.9211120605 512.4517822266 503.3489990234 493.8576965332 492.0867004395 494.0397033691 498.3198852539 501.904510498 501.1940917969 497.7019958496 490.3356933594 483.6648864746 483.1643981934 484.2836914062 484.1034851074 483.8056030273 484.2231140137 484.6777954102 485.1863098145 485.3685913086 485.2549133301 485.0942993164 484.6030883789 484.8417053223 486.3055114746 488.3948974609 490.8406982422 493.9515991211 497.9107055664 501.7261962891 503.9034118652 505.1076965332 505.0011901855 504.0701904297 502.707611084 501.9397888184 503.2652893066 505.3664855957 507.7114868164 510.4431152344 513.8474731445 517.8543701172 522.4812011719 526.0637817383 527.6602783203 525.559387207 519.0142822266 509.8475036621 500.0025939941 490.4229125977 481.6596069336 473.9664001465 467.3133850098 461.7600097656 457.1234130859 453.4281921387 450.5043029785 448.330291748 446.7479858398 445.7166137695 445.0913085938 444.8340148926 444.8261108398 445.0350952148 445.3569030762 445.8214111328 446.4072875977 447.124786377 447.9703063965 448.9301147461 449.9820861816 451.1229858398 452.3364868164 453.6191101074 454.9567871094 456.3465881348 457.7763061523 459.2431945801 460.7370910645 462.2558898926 463.7911071777 465.3414916992 466,9002075195 468,4667053223 470.0356140137 471.6070861816 473.1767883301 474.7445068359 476.3064880371 477.8616943359 479.4061889648 480.9379882812 482.4527893066 483.9486083984 485.4211120605 486.8693847656 488.2898864746

```
489.683013916 491.0469970703 492.3829040527 493.6903991699 494.9710998535
496.2254943848 497.4549865723 498.6606140137 499.8435058594 501.004486084
502.1449890137 503.2658081055 504.3678894043 505.4523925781 506.5202941895
507.5725097656 508.6101074219 509.634185791 510.645690918 511.6455993652
512.6348876953 513.6146850586 514.5858764648 515.5493164062 516.5059814453
517.4569091797 518.4027709961 519.3444213867 520.2827148438 521.2183227539
522.1519775391 523.0844116211 524.0161743164 524.9479980469 525.8801879883
526.8135986328 527.7484130859 528.6848754883 529.6235961914 530.5646972656
531.5084838867 532.455078125 533.4047241211 534.357421875 535.3131713867
536.2722167969 537.234375 538.1995849609 539.1677856445 540.1389160156
541.112487793 542.0889282227 543.0676269531 544.0484008789 545.0311889648
546.015625 547.0015258789 547.9885864258 548.9766235352 549.9652709961
550.9542236328 551.9431762695 552.9318847656 553.9202270508 554.9077148438
555.8942260742 556.8793945312 557.8632202148 558.8450927734
37.24174118042 40.18537902832 43.11748886108 46.03964996338 48,9568901062
51.8689994812 54.77632904053 57.67927932739 60.57820892334 63.47354888916
66.3656463623 69.25493621826 72.14170074463 75.02635192871 77.90911102295
80.7903213501 83.67015075684 86.54885101318 89.4264831543 92.30325317383
95.1791229248 98.05419921875 100.9283981323 103.8016967773 106.6740036011
109.5451965332 112.4151000977 115.2835006714 118.1502990723 121.0150985718
123.8777999878 126.7380981445 129.595703125 132.4505004883 135.3020935059
138.1504058838 140.9951019287 143.8361053467 146.6732940674 149.5065002441
152.3356933594 155.1609039307 157.9819030762 160.7989044189 163.6119995117
166.4212036133 169.2266998291 172.0287017822 174.8273925781 177.6230926514
180.4160003662 183.2064971924 185.9947967529 188.7814025879 191.5664978027
194.3507995605 197.1345062256 199.9179992676 202.7019042969 205.4866027832
208.2725067139 211.0603027344 213.8502044678 216.6428985596 219.4387054443
222.2382049561 225.0419006348 227.8502044678 230.6636047363 233.4826049805
236.3074035645 239.1387939453 241.9768066406 244.8222045898 247.6748962402
250.5355072021 253.4042053223 256.2811889648 259.166809082 262.0611877441
264.9642944336 267.8764953613 270.7974853516 273.7275085449 276.6662902832
279.6138916016 282.5698852539 285.5343017578 288.5067138672 291.4869995117
294.474395752 297.4689941406 300.4700012207 303.4768981934 306.4891052246
309.5060119629 312.5263061523 315.5491943359 318.5729980469 321.5964050293
324.6170043945 327.6328125 330.6409912109 333.638885498 336.6231079102
339.5905151367 342.5369873047 345.4592895508 348.3526916504 351.2137145996
354.0372924805 356.8193969727 359.5546875 362.2390136719 364.866394043
367.4320983887 369.9296875 372.3539123535 374.6975097656 376.9548034668
379.117401123 381.1791992188 383.1299133301 384.9624938965 386.6637878418
388.225189209 389.6304931641 390.8688964844 391.9259033203 392.7896118164
393.4563903809 393.9216003418 394.1899108887 394.2717895508 394.1636962891
393.8923950195 393.4193115234 392.7720031738 391.8883056641 390.667388916
389.9273071289 390.6059875488 391.2260131836 390.3269042969 389 3940124512
389.3432006836 389.1541137695 388.0538024902 387.2651062012 387.8098144531
388.8038024902 389.0762023926 389.2338867188 389.7141113281 390.3348083496
390.8411865234 391.0960083008 391.4356994629 391.8008117676 391.9092102051
```

```
392.0758972168 392.3559875488 392.4556884766 392.3116149902 391.8656005859
391.0817871094 390.5260009766 390.7645874023 391.2883911133 391.5606079102
391.7815856934 391.9692077637 392.1632995605 392.362487793 392.7301940918
393.4508056641 394.1148986816 394.5010070801 394.757598877 394.9624023438
395,2569885254 395,7106933594 396,2320861816 396,8125915527 397,7911071777
399.3532104492 401.3460083008 403.5935058594 405.3815917969 406.0109863281
406.579498291 408.2532043457 410.3254089355 412.0382995605 414.0025939941
416.9585876465 419.5498046875 420.5559082031 420.3627929688 419.6441955566
419.4621887207 420.9993896484 424.2445068359 428.6397094727 434.5197143555
441.8558044434 447.9193115234 450.6347045898 453.1780090332 459.4018859863
463.5252990723 459.1672058105 456.4110107422 466.0927124023 475.9653930664
475.1864013672 470.258392334 466.6228942871 462.7950134277 458.0299072266
455.7908935547 459.9599914551 465.9305114746 470.3136901855 470.5628051758
463.1806030273 456.013092041 456.675994873 461.1679077148 466.525604248
470.587097168 470.954498291 467.6445007324 460.8450927734 456.4183044434
457.8507995605 462.3872070312 465.6346130371 467.162902832 468.3877868652
469.0411071777 468.9020996094 468.3277893066 468.0213012695 467.5928039551
466.6737976074 466.4794006348 467.3562927246 468.7579040527 471.0397949219
474.2117004395 477.9768066406 481.6885070801 484.3360900879 486.407989502
487.8872070312 488.2327880859 486.7553100586 486.399597168 490.316986084
494.9176940918 497.4169006348 499.320098877 501.4815063477 505.2367858887
512.0678100586 519.0181274414 524.4052734375 524.356628418 515.0277099609
502.4486999512 492.1405944824 483.266204834 475.4338989258 468.561706543
462.574798584 457.4719848633 453.2322998047 449.8056945801 447.1333007812
445.1361083984 443.7160949707 442.7973937988 442.2713928223 442.0781860352
442.1239929199 442.3599853516 442.6968078613 443.1575012207 443.7351074219
444.4320068359 445.2524108887 446.1777954102 447.19140625 448.2864990234
449.4519958496 450.6812133789 451.9648132324 453.2966003418 454.6684875488
456.075592041 457.5107116699 458.9700927734 460.4475097656 461.9403991699
463.4440002441 464.9562072754 466.4737854004 467.9948120117 469.5169067383
471.0382080078 472.5563049316 474.0686950684 475.5726013184 477.0650024414
478.5422973633 480.0020141602 481.4401855469 482.8554077148 484.2449035645
485.6083068848 486.9444885254 488.2539978027 489.537109375 490.794708252
492.0280151367 493.237701416 494.4252929688 495.5916137695 496.737701416
497.8645019531 498.9731140137 500.0642089844 501.1390991211 502.1984863281
503.2434082031 504.274810791 505.2937927246 506.3010864258 507.2977905273
508.2847900391 509.263092041 510.2334899902 511.1971130371 512.1544799805
513.1068115234 514.0546264648 514.9987792969 515.9401245117 516.8793945312
517.8170776367 518.7540283203 519.690612793 520.6275024414 521.5651855469
522.5042114258 523.4448852539 524.3875732422 525.3325805664 526.2802124023
527.2305297852 528.1837158203 529.1398925781 530.0993041992 531.0618896484
532.0275268555 532.9962768555 533.9680175781 534.9426269531 535.9199829102
536.8999023438 537.8823242188 538.8668823242 539.853515625 540.841796875
541.8316040039 542.8228149414 543.8148193359 544.8076171875 545.8009033203
546.7943115234 547.7874755859 548.7802734375 549.7723999023 550.7636108398
551.7537231445 552.7421875 553.7282104492 554.7105712891
```

```
35.22183990479 38.14287948608 41.06031036377 43.96994018555 46.87366867065
49.77198028564 52.66513824463 55.55360031128 58.43767166138 61.31779098511
64.19425201416 67.06751251221 69.93782043457 72.80560302734 75.67102050781
78.53446960449 81.39605712891 84.25608825684 87.11456298828 89.97171020508
92.82750701904 95.68206787109 98.53527832031 101.3871994019 104.2376022339
107.0864028931 109.9335021973 112.7787017822 115.6216964722 118.4623031616
121.3003005981 124.1354980469 126.9673995972 129.7958984375 132.6206970215
135.4416046143 138.2584075928 141.0709075928 143.87890625 146.6822052002
149.4808044434 152.274597168 155.0635986328 157.8477020264 160.6269989014
163.4017028809 166.1717071533 168.9373016357 171.6985931396 174.4559020996
177.2093963623 179.9593048096 182.7059936523 185.4499053955 188.1911010742
190.9302978516 193.6676025391 196.403503418 199.1383972168 201.8728027344
204.6071014404 207.341796875 210.0771026611 212.8137969971 215.5520935059
218.2926025391 221.0355987549 223.7816925049 226.5312042236 229.2846069336
232.0422058105 234.8045043945 237.5717010498 240.3444061279 243.1226959229
245.9069061279 248.6972961426 251.4940948486 254.2973022461 257.1073913574
259.9241943359 262.7478942871 265.5783081055 268.4155883789 271.2594909668
274.1098937988 276.9664916992 279.8293151855 282.6976928711 285.571685791
288.4505004883 291.3340148926 294.2215881348 297.1129150391 300.0069885254
302.9034118652 305.800994873 308.699005127 311.5956115723 314.4896850586
317.37890625 320.2614135742 323.1344909668 325.9956054688 328.8413085938
331.6689147949 334.4743041992 337.2543945312 340.0049133301 342.7222900391
345.4017944336 348.0400085449 350.6312866211 353.1722106934 355.6567077637
358.0809936523 360.4382019043 362.7242126465 364.9314880371 367.0553894043
369.0877990723 371.0234985352 372.8529968262 374.5704956055 376.1635131836
377.6258850098 378.9407043457 380.1005859375 381.0887145996 381.8938903809
382.5180053711 382.9523925781 383.2202148438 383.3288879395 383.2937011719
383.1390991211 382.8659973145 382.5118103027 382.1003112793 381.7496948242
381.5061950684 381.5309143066 381.5071105957 381.1112060547 380.8044128418
380.7475891113 380.6524047852 380.2673950195 379.9612121582 380.117401123
380.4852905273 380.654296875 380.9356994629 381.4688110352 382.0609130859
382.6214904785 382.9206848145 383.1568908691 383.3179016113 383.3637084961
383.3619995117 383.1748962402 382.904510498 382.724609375 382.5282897949
382.3434143066 382.3010864258 382.5307922363 382.8837890625 383.1373901367
383.3731994629 383.5718994141 383.6541137695 383.5538024902 383.4472961426
383.5945129395 383.7637023926 383.8469848633 383.9565124512 384.1759033203
384.4559936523 384.6062927246 384.8393859863 385.3687133789 386.0928955078
386.7225036621 387.6789855957 389.5762939453 391.1901855469 391.4931945801
391.5898132324 392.337890625 393.3745117188 394.5219116211 395.5393066406
395.8500976562 396.1560974121 397.4672851562 398.2929077148 397.7112121582
397.5494995117 399.8884887695 403.1126098633 405.5477905273 406.767791748
403.5875854492 399.4234008789 397.1864013672 397.3598937988 403.8905029297
410.7119140625 411.0273132324 412.3021850586 421.9841003418 429.9153137207
425.5730895996 417.7987976074 412.5069885254 409.4682922363 412.1062011719
416.691986084 419.812713623 422.7734985352 425.487701416 426.0892944336
422.1901855469 419.115814209 422.8565979004 428.7290039062 433.4923095703
```

```
437.0346984863.438.5690917969.438.2027893066.435.9718933105.434.7690124512
436.1344909668 439.1192016602 441.6834106445 444.1120910645 446.7387084961
447.9674072266 447.0332946777 445.7196960449 446.5242919922 447.0752868652
445.7767028809 444.3857116699 444.3982849121 445.7235107422 448.0353088379
451.1539001465 454.4024047852 457.7106018066 460.3579101562 462.3212890625
464.6155090332 465.7921142578 464.1209106445 463.8265075684 469.387512207
475.6834106445 478.3257141113 479.6521911621 480.6109008789 483.4483032227
491.417388916 500.6683044434 508.9941101074 511.8706970215 502.2572937012
489.0675964355 480.4431152344 473.1015014648 466.6019897461 461.0227966309
455,9194946289 451,5651855469 447,887512207 444,9269104004 442,628692627
440.9476928711 439.7784118652 439.0722961426 438.7080993652 438.6502075195
438.7955932617 439.1109008789 439.4991149902 439.9975891113 440.599609375
441.3121948242 442.1361083984 443.0575866699 444.0571899414 445.1329040527
446.2715148926 447.4703063965 448.7177124023 450.0114135742 451.3410949707
452.7051086426 454.0947875977 455.5089111328 456.9400939941 458.3876037598
459.8458862305 461.3146057129 462.7890014648 464.2688903809 465.7506103516
467.2331848145 468.7135009766 470.1896972656 471.6581115723 473.116607666
474.5609130859 475.9888000488 477.3963928223 478.7825927734 480.1441955566
481.4815063477 482.7927856445 484.0791931152 485.3405151367 486.5780944824
487.7925109863 488.9851989746 490.1570129395 491.3091125488 492.442199707
493.5574035645 494.6556091309 495.737701416 496.8045043945 497.8570861816
498.8962097168 499.9229125977 500.9379882812 501.9424133301 502.9371032715
503.9229125977 504.9007873535 505.8716125488 506.8360900879 507.7951965332
508.7496948242 509.7002868652 510.6477966309 511.5929870605 512.5363769531
513.4788208008 514.420715332 515.3626098633 516.3051757812 517.2487792969
518.1939086914 519.1409912109 520.0900878906 521.041809082 521.99609375
522.9531860352 523.9133300781 524.8765258789 525.8427734375 526.8123168945
527,7849121094 528.7603759766 529.7387695312 530.7199707031 531.703918457
532.6901855469 533.6787719727 534.6694946289 535.6619873047 536.6560058594
537.6514282227 538.6478881836 539.6450805664 540.6428833008 541.6409301758
542.6389770508 543.6365966797 544.6337280273 545.6298217773 546.6248779297
547.6187133789 548.6105957031 549.6008300781 550.588684082
33,19903182983 36.1180305481 39.02439880371 41.91984939575 44.80981826782
47.69403076172 50.57281112671 53.44654083252 56.31555175781 59.1802406311
62.04090881348 64.89797210693 67.75169372559 70.60246276855 73.45046234131
76.29605102539 79.13935852051 81.98062133789 84.81993103027 87.65743255615
90.49315643311 93.32718658447 96.15944671631 98.98992919922 101.8184967041
104.6449966431 107.4693984985 110.2913970947 113.1107025146 115.9272994995
118.7406997681 121.5507965088 124.3571014404 127.1595001221 129.9577026367
132.7514953613 135.5404968262 138.3246002197 141.1036071777 143.8773040771
146.6455993652 149.4082946777 152.1654968262 154.917098999 157.6629943848
160,4033966064 163,1383056641 165,8677978516 168,5921936035 171,3114929199
174.025894165 176.7357940674 179.44140625 182.1428985596 184.8408050537
187.5352020264 190.2266998291 192.9154968262 195.6020050049 198.2866973877
200.9698028564 203.6519927979 206.3334960938 209.0146942139 211.6961975098
214.3782958984 217.0612945557 219.745803833 222.4320983887 225.1206970215
```

```
227.811706543 230.5057983398 233.2030029297 235.9039001465 238.608505249
241.3173065186 244.0303039551 246.7478027344 249.4698944092 252.1967926025
254.9282989502 257.6647033691 260.4057922363 263.1516113281 265.9017944336
268.6564025879 271.4150085449 274.1776123047 276.9436035156 279.7127075195
282,484588623 285,2587890625 288,0346984863 290,8120117188 293,5896911621
296.3674926758 299.1441955566 301.9189147949 304.6901855469 307.4566955566
310.2164916992 312.9674987793 315.7073974609 318.4335021973 321.1429138184
323.8327941895 326.4996032715 329.1401062012 331.7504882812 334.3273010254
336.8664855957 339.3641967773 341.8161010742 344.2181091309 346.5653076172
348.853302002 351.0766906738 353.2307128906 355.3092041016 357.3070068359
359,2178039551 361.0357971191 362.7540893555 364.3667907715 365.8648071289
367.2419128418 368.4844055176 369.5841064453 370.524597168 371.2927856445
371.8926086426 372.3142089844 372.596496582 372.7520141602 372.8194885254
372.8324890137 372.8340148926 372.8778991699 373.0085144043 373.2503967285
373.3525085449 373.2659912109 373.0682983398 372.8063964844 372.7392883301
373.0094909668 373.3039855957 373.4189147949 373.3518981934 373.1264038086
372.9143066406 372.9556884766 373.2672119141 373.8342895508 374.4520874023
374.9728088379 375.3004150391 375.462890625 375.4966125488 375.4112854004
375.1628112793 374.6176147461 374.1055908203 373.9826049805 374.108795166
374.349395752 374.6763916016 375.1283874512 375.5349121094 375.7721862793
375.9896850586 376.3099060059 376.3640136719 375.8355102539 375.1647033691
374.8517150879 374.6773986816 374.5513000488 374.5658874512 374.7481079102
375.0148925781 375.2932128906 375.6628112793 376.2508850098 376.8613891602
377.3461914062 377.9052124023 378.7777099609 379.4888000488 379.4413146973
379.274597168 379.6489868164 380.2401123047 380.8467102051 381.129486084
380,7262878418 380.5028076172 381.053314209 381.6499023438 381.2760925293
381.0765075684 382.2471008301 383.8197021484 385.4002990723 385.1458129883
381.8268127441 377.9869995117 375.4132080078 375.333404541 377.7731933594
381.4166870117 382.9289855957 385.0512084961 390.4778137207 394.1954040527
391.6864929199 387.5633850098 384.4017028809 383.7258911133 386.1213989258
389.628112793 392.2077941895 394.0551147461 395.5479125977 396.7030029297
395.4859924316 395.1028137207 398.1763000488 401.6507873535 403.4469909668 404.75
406.0963134766 407.5327148438 408.6802978516 409.2796020508 409.1383972168
408.7265930176\ 408.291809082\ 410.3109130859\ 417.9804992676\ 423.8388977051
420.4325866699 417.2304992676 423.4213867188 428.825012207 423.9585876465
417.8309020996 418.1611938477 420.8410949707 422.8203125 425.249206543
428.7609863281 432.2838134766 434.1694030762 434.8976135254 435.2090148926
434.7763061523 433.5798034668 433.7356872559 436.797088623 440.8638916016
444.6767883301 446.9320068359 446.4429016113 447.345489502 453.4378967285
461.7141113281 469.6849975586 474.4570922852 473.2088928223 468.9732971191
464.5642089844 459.9254150391 455.4706115723 451.2677001953 447.4154968262
443.9851074219 441.1130981445 438.7755126953 437.0148925781 435.7589111328
434.9554138184 434.536895752 434.4176940918 434.548614502 434.8514099121
435.2842102051 435.7716064453 436.3440856934 437.008392334 437.7665100098
438.625793457 439.5687866211 440.5817871094 441.6603088379 442.7961120605
443.9837036133 445.2159118652 446.4879150391 447.7934875488 449.1288146973
```

```
450.4883117676 451.8692932129 453.2673034668 454.6801147461 456.1044006348
457.5383911133 458.9794921875 460.425994873 461.8754882812 463.3262939453
464.7757873535 466.221496582 467.6604919434 469.0898132324 470.5060119629
471.9064941406 473.287902832 474.6487121582 475.9862976074 477.3005981445
478.5905151367 479.8566894531 481.0993041992 482.3194885254 483.5180969238
484.696105957 485.8547058105 486.9946899414 488.1171875 489.2228088379
490.3125915527 491.3873901367 492.4479980469 493.4953918457 494.5303039551
495.5537109375 496.56640625 497.5692138672 498.5632019043 499.5490112305
500.5275878906 501.4996948242 502.4661865234 503.4278869629 504.3854980469
505.3396911621 506.2914123535 507.2409973145 508.1893920898 509.1369934082
510.0845031738 511.0322875977 511.9811096191 512.9312133789 513.8828735352
514.8366088867 515.7927246094 516.7514038086 517.7128295898 518.6771240234
519.6442871094 520.6146850586 521.5883178711 522.5648803711 523.5443725586
524.5269775391 525.5123291016 526.5004272461 527.4909057617 528.4838256836
529.4788208008 530.4757080078 531.4743041992 532.4741821289 533.475402832
534.4774169922 535.4799804688 536.4829711914 537.4860229492 538.4887695312
539.491027832 540.4926147461 541.492980957 542.4921264648 543.4896850586
544.4855957031 545.4780883789 546.4663696289
31.22215080261 34.11698150635 37.00783920288 39.89023971558 42.76615905762
45.63605117798 48.50017929077 51.35897827148 54.21271896362 57.06179046631
59.90650177002 62.74723052979 65.58422851562 68.41787719727 71.24835968018
74.07601165771 76.9009475708 79.72344207764 82.54351806641 85.36139678955
88.1770401001 90.99057006836 93.80187225342 96.61097717285 99.41773986816
102.2220993042 105.0236968994 107.8226013184 110.6184005737 113.4110031128
116,1998977661 118,9850006104 121,7658996582 124,5423965454 127,314201355
130.0809020996 132.8424072266 135.5984039307 138.3486022949 141.0928955078
143.8312072754 146.5630950928 149.2888031006 152.008102417 154.720993042
157.4275054932 160.1275939941 162.8215026855 165.5092010498 168.1909942627
170.866897583 173.5370941162 176.2019958496 178.8618011475 181.5166015625
184.1670074463 186.8130950928 189.4553070068 192.0939941406 194.7294006348
197.3621063232 199.9922943115 202.6204986572 205.2469940186 207.8721008301
210.4965057373 213.1201934814 215.7438964844 218.3677062988 220.9922027588
223.6174926758 226.2440948486 228.8721923828 231.5021972656 234.1340942383
236.7684020996 239.4049987793 242.0442962646 244.6860961914 247.3309020996
249.9783935547 252.628692627 255.2816009521 257.937286377 260.5952148438
263.2554931641 265.9176025391 268.5815124512 271.2464904785 273.9125976562
276.5790100098 279.2456054688 281.9115905762 284.5766906738 287.2398986816
289.9009094238 292.5585021973 295.2119140625 297.859588623 300.5003967285
303.1323852539 305.7538146973 308.3622131348 310.955291748 313.5302124023
316.0844116211 318.6145019531 321.1176147461 323.5902099609 326.0289916992
328.4303894043 330.7908935547 333.1062927246 335.3732910156 337.5869140625
339.7435913086 341.8377075195 343.8656005859 345.820892334 347.6990966797
349.4945068359 351.2018127441 352.8158874512 354.3310852051 355.7419128418
357.0429077148 358.2235107422 359.2789916992 360.1899108887 360.9443969727
361.540802002 361.9578857422 362.2598876953 362.4431152344 362.6098022461
362.7803039551 363.0455932617 363.4672851562 363.9902038574 364.6401977539
```

```
365.0772094727 365.0939941406 364.9578857422 364.837310791 364.9324035645
365.4468994141 366.0425109863 366.4926147461 366.6293945312 366.1166992188
365.5491027832 365.5354919434 365.8232116699 366.3244018555 366.9054870605
367.4135131836 367.7715148926 367.9867858887 367.9979858398 367.7831115723
367.3738098145 366.5701904297 365.9023132324 365.8843078613 366.203704834
366.7041931152 367.3192138672 367.9473876953 368.4731140137 368.7098999023
368.8565063477 369.2152099609 369.2413024902 368.3776855469 367.324005127
366.7414855957 366.362701416 366.1418151855 366.1210021973 366.228302002
366.5068969727 366.9620056152 367.5159912109 368.1534118652 368.7499084473
369.2922973633 369.6359863281 369.5981140137 369.3843078613 369.0918884277
368.8620910645 369.1046142578 369.4053039551 369.5509033203 369.4747009277
369.041809082\ 368.6552124023\ 368.509185791\ 368.4578857422\ 368.2612915039
368.0020141602 367.7315063477 367.5096130371 368.1664123535 368.2394104004
367.8165893555 367.1648864746 366.7401123047 366.6386108398 364.8876953125
363.9995117188 365.184387207 366.6723937988 367.1603088379 367.1571044922
367.834197998 368.5347900391 368.8815917969 369.6329040527 369.9262084961
370.4645996094 372.0685119629 373.5321044922 374.5799865723 375.6859130859
376.4473876953 377.2471008301 378.370300293 378.8410949707 377.6982116699
376.7817077637 377.946105957 380.1820983887 383.375213623 385.3399963379
383.3482055664 380.3194885254 377.2338867188 377.8839111328 389.2101135254
399.108001709 394.0924072266 389.3110961914 400.2096862793 409.6755065918
401.770111084 392.0349121094 393.1395874023 396.8348999023 398.129699707
399.6495056152 403.0942993164 405.8591918945 405.8877868652 404.9964904785
403.6619873047 402.7616882324 402.8696899414 403.3245849609 403.2835083008
404.1383056641 408.3996887207 412.3579101562 411.9375 411.799987793 415.5372009277
420.9749145508 426.7037963867 432.8128051758 440.2586975098 445.8434143066
446.4375915527 444.9068908691 442.7276916504 440.0544128418 437.5463867188
435.1423950195 433.1774902344 431.5687866211 430.4385986328 429.7077941895
429.3431091309 429.2916870117 429.4682006836 429.8422851562 430.3374023438
430.928314209 431.5472106934 432.2301025391 432.9852905273 433.8193969727
434.7381896973 435.729309082 436.7777099609 437.882598877 439.0347900391
440.232208252 441.466003418 442.7348022461 444.0307006836 445.3529052734
446.6947937012 448.0560913086 449.4316101074 450.8211975098 452.2207946777
453.6301879883 455.0459899902 456.4678039551 457.8923034668 459.3186035156
460.7432861328 462.1648864746 463.579498291 464.9851074219 466.3775939941
467.7553100586\ 469.1142883301\ 470.453704834\ 471.770690918\ 473.0657043457
474.3371887207 475.5864868164 476.8133850098 478.0191040039 479.2044067383
480.370513916 481.5181884766 482.6485900879 483.762512207 484.8606872559
485.9440917969 487.0134887695 488.0697021484 489.1135864258 490.1458129883
491.167388916 492.179107666 493.1817932129 494.1762084961 495.1632080078
496.1435852051 497.1181945801 498.0877075195 499.0528869629 500.0144958496
500.9732055664 501.9296875 502.8847045898 503.8387145996 504.7922058105
505.7459106445 506.7002868652 507.6557922363 508.6127929688 509.5715026855
510.532409668\ 511.4957885742\ 512.4619140625\ 513.4307250977\ 514.4025268555
515.3773193359 516.3551025391 517.3361206055 518.3200073242 519.3068847656
520.2968139648 521.2891845703 522.2841796875 523.2816772461 524.2813110352
```

```
525.2828979492 526.2861938477 527.291015625 528.2971191406 529.3041992188
530.3120117188 531.3201293945 532.3284301758 533.3366088867 534.3444213867
535.3515014648 536.3576049805 537.3624267578 538.3657836914 539.3676147461
540.3671264648 541.3646240234 542.3593139648
29.24209022522 32.13505172729 35.01440048218 37.881980896 40.74359130859
43.59888839722 46.44816970825 49.29180145264 52.13006973267 54.96334838867
57.79193115234 60.61616897583 63.43632888794 66.25274658203 69.06562042236
71.87525177002 74.6817779541 77.48544311523 80.286277771 83.08450317383
85.88007354736 88.67308807373 91.46349334717 94.2512512207 97.03624725342
99.81839752197 102.5975036621 105.373298645 108.1456985474 110.9142990112
113.6789016724 116.439201355 119.1948013306 121.945602417 124.6911010742
127.4309997559 130.1651000977 132.8932037354 135.6148986816 138.3300933838
141.0384979248 143.7400054932 146.4344940186 149.1217956543 151.8020019531
154.4750061035 157.1407928467 159.7993927002 162.4508972168 165.0955047607
167.7333068848 170.3643951416 172.9891052246 175.6074981689 178.2200012207
180.8267974854 183.4279937744 186.024307251 188.6156005859 191.2024993896
193.7852020264 196.3641052246 198.9396057129 201.5119934082 204.0816040039
206.6488037109 209.2140045166 211.7776031494 214.3397064209 216.900894165
219.4613037109 222.0213012695 224.5811004639 227.1410064697 229.7012023926
232.2619018555 234.8231964111 237.3852996826 239.9481048584 242.5119018555
245.0765075684 247.641998291 250.2080993652 252.7749023438 255.3419952393
257.9093017578 260.4764099121 263.0432128906 265.6088867188 268.173614502
270.7363891602 273.297088623 275.854888916 278.4096069336 280.9602050781
283.5061950684 286.0465087891 288.5804138184 291.1062927246 293.6231994629
296.1293029785 298.6228027344 301.1015014648 303.563293457 306.0056152344
308.4256896973 310.8210144043 313.1883850098 315.5252075195 317.8280029297
320.0939025879 322.3194885254 324.5011901855 326.6358032227 328.7192993164
330.7478942871 332.717010498 334.6225891113 336.4594116211 338.2226867676
339,9075927734 341.5090026855 343.0237121582 344.4465026855 345.7755126953
347.0068054199 348.1348876953 349.1564941406 350.0523071289 350.8138122559
351.4172973633 351.829498291 352.1202087402 352.2950134277 352.4840087891
352.763092041 353.1841125488 353.7969970703 354.5226135254 355.3341064453
355.9316101074 356.1084899902 356.1398010254 356.2647094727 356.5528869629
357.1176147461 357.7267150879 358.2095947266 358.3911132812 358.1000976562
357.7320861816 357.7435913086 358.0046081543 358.4937133789 359.0822143555
359.6640930176 360.1445922852 360.4671020508 360.5346984863 360.3038024902
359.8534851074 359.0775146484 358.4258117676 358.3201904297 358.5331115723
359.0244140625 359.6525878906 360.2603149414 360.7481079102 360.974609375
361.0556945801 361.1900024414 361.0309143066 360.2811889648 359.3756103516
358.7651062012 358.3460083008 358.1554870605 358.1413879395 358.2213134766
358.4656982422 358.8918151855 359.3922119141 359.9155883789 360.3970947266
360.8609924316 361.0531921387 360.9002075195 360.6052856445 360.3435058594
360.2080993652 360.325012207 360.3757019043 360.2340087891 359.9403076172
359.3909912109 358.7781066895 358.3059997559 357.93359375 357.7302856445
357.4825134277 357.1397094727 356.770111084 356.7087097168 356.8836975098
356.8627929688 356.8316955566 357.0078125 356.2814025879 354.4905090332
```

```
353.1384887695 353.7202148438 354.387298584 353.7893981934 353.4067077637
354.1235961914 355.7236938477 357.2406921387 358.0618896484 358.4585876465
358.6812133789 359.4486083984 360.2919006348 360.5451049805 360.9475097656
361.4984130859 361.7112121582 361.7366027832 360.9688110352 359.3977050781
358.5289001465 359.3099060059 361.419708252 364.3616943359 366.1513061523
365.0372009277 362.815612793 360.5053100586 361.5018005371 369.0249938965
375.7156982422 373.7218933105 372.0252075195 379.2037963867 385.1267089844
380.4478149414 374.1669921875 374.0957946777 376.0535888672 376.9324035645
377.6611022949 378.9851989746 378.854095459 374.8864135742 371.5263061523
373.4124145508 377.1106872559 379.1416931152 380.1763916016 379.9530029297
380.1420898438 382.7077941895 386.6842956543 390.6206970215 393.9418945312
395.6513061523 397.8074035645 401.8233947754 408.2434082031 416.1760864258
423.4884033203 427.30859375 428.650604248 428.6405944824 427.7793884277
426.6387023926 425.333404541 424.2833862305 423.4538879395 422.999786377
422.854309082 422.9982910156 423.3706054688 423.899810791 424.5562133789
425.2858886719 426.0650024414 426.850402832 427.6715087891 428.5458984375
429,479095459 430,483795166 431.5444946289 432.6516113281 433.8023986816
434.9920959473 436.2167053223 437.4710083008 438.7517089844 440.0544128418
441.3765869141 442.7149963379 444.0679016113 445.4331970215 446.8092956543
448.1947021484 449.588104248 450.9877929688 452.3922119141 453.7994995117
455.2077941895 456.6146850586 458.0176086426 459.4137878418 460.8005065918
462.174407959 463.5333862305 464.8742980957 466.1960144043 467.4963989258
468.7752990723 470.0321044922 471.2674865723 472.4818115234 473.6759033203
474.8507995605 476.0073852539 477.1469116211 478.2699890137 479.3775939941
480.470489502 481.5494995117 482.6153869629 483.6690063477 484.7109985352
485.7423095703 486.7637023926 487.7759094238 488.7796936035 489.7759094238
490.7652893066\ 491.7488098145\ 492.7268066406\ 493.7004089355\ 494.6700134277
495.6366882324 496.6007080078 497.5629882812 498.5239868164 499.4843139648
500.4444885254\ 501.4052124023\ 502.366607666\ 503.3293151855\ 504.2937011719
505.2600097656\ 506.2284851074\ 507.1997070312\ 508.1734924316\ 509.1500854492
510.129699707 511.1123046875 512.0980224609 513.0866088867 514.0781860352
515.0728149414 516.0698852539 517.0698242188 518.0720825195 519.0765991211
520.0831298828 521.0914916992 522.1013793945 523.1126708984 524.1251220703
525.1381835938 526.1519165039 527.1657714844 528.1796875 529.1932983398
530.2061767578 531.2183227539 532.229309082 533.2387695312 534.2465820312
535.2526245117 536.2564697266 537.2564697266 538.2515869141
27.31137084961 30.17869949341 33.04175186157 35.89577102661 38.74280166626
41.5832901001 44.41746902466 47.24573898315 50.06834030151 52.88566970825
55.69794845581 58.50558853149 61.30876922607 64.10787200928 66.90305328369
69.69460296631 72.48265838623 75.26746368408 78.04904937744 80.82760620117
83.60311889648 86.37566375732 89.14517211914 91.91165161133 94.674949646
97.4349899292 100.1915969849 102.9445037842 105.6934967041 108.4383010864
111.1787033081 113.9142990112 116.6447982788 119.3699035645 122.089302063
124.802696228\ 127.5096969604\ 130.2100067139\ 132.903503418\ 135.5897064209
138.2686004639 140.9400024414 143.6036071777 146.2593994141 148.9071960449
151.5469970703 154.1788024902 156.8025054932 159.4183044434 162.0261993408
```

164.6262969971 167.2187957764 169.8038024902 172.3813934326 174.9519958496 177.5157012939 180.0726928711 182.6233978271 185.1681060791 187.7070007324 190.2404022217 192.7686004639 195.2920074463 197.8110046387 200.3256988525 202.8365936279 205.3439941406 207.8482055664 210.349395752 212.8480987549 215.3444061279 217.8386993408 220.3311004639 222.8218994141 225.3112945557 227.7994995117 230.2864990234 232.7723999023 235.2574005127 237.741394043 240.2243041992 242.7062988281 245.1869049072 247.666305542 250.1439971924 252.6197967529 255.0935058594 257.5646057129 260.0328063965 262.4977111816 264.9585876465 267.4153137207 269.8669128418 272.3129882812 274.7528991699 277.1857910156 279.6108093262 282.0270080566 284.4331970215 286.8280944824 289.2099914551 291.5773925781 293.9281921387 296.2603149414 298.5715026855 300.8591918945 303.1211853027 305.3544921875 307.5567932129 309.7250976562 311.8568115234 313.949005127 315.9985961914 318.0028991699 319.9580078125 321.8615112305 323.708190918 325.495513916 327.2174072266 328.870300293 330.4494934082 331.9493103027 333.3688964844 334.7011108398 335.9507141113 337.109588623 338.1852111816 339.1719970703 340.0574035645 340.8443908691 341.4719848633 341.8902893066 342.187286377 342.3175964355 342.4814147949 342.7746887207 343.2163085938 343.8406982422 344.5739135742 345.3753967285 346.0603027344 346.4484863281 346.7337036133 347.1250915527 347.5768127441 348.1075134277 348.6181030273 348.9692077637 349.1679992676 349.2020874023 349.1708984375 349.2810974121 349.5398864746 350.0278015137 350.6528015137 351.2936096191 351.8876953125 352.4006958008 352.6643066406 352.5668945312 352.1463012695 351.4226074219 350.7550048828 350.4818115234 350.5776977539 351.0304870605 351.6246948242 352.1185913086 352.4768066406 352.6546020508 352.662109375 352.5303039551 352.2228088379 351.6982116699 351.1073913574 350.592590332 350.254699707 350.2012023926 350.2652893066 350.3306884766 350.4890136719 350.7921142578 351.172088623 351.5017089844 351.8116149902 352.141204834 352.3468933105 352.3768005371 352.2969055176 352.2580871582 352.2420959473 352.2976989746 352.2797851562 352.0885925293 351.6935119629 351.0126037598 350.2233886719 349.5141906738 348.979888916 348.737701416 348.6849060059 348.7495117188 348.7972106934 348.7240905762 348.6734924316 348.4177856445 348.2178039551 348.1234130859 347.6271972656 346.8819885254 346.2377929688 346.4306945801 346.746307373 346.4916992188 346.425994873 346.5882873535 347.4177856445 348.5281066895 349.4736938477 350.37890625 350.9870910645 351.665802002 351.9349975586 351.236907959 350.3147888184 349.5860900879 348.7723083496 347.8855895996 346.8497009277 345.9768981934 345.7267150879 346.1679992676 347.4159851074 349.1064147949 350.5729064941 351,228302002 351,2290039062 351.0080871582 351.5309143066 353.3916015625 355.5280151367 356.6955871582 357.8887023926 359.9447021484 361.2726135254 360.5621032715 359.0603027344 358.3124084473 357.9583129883 358.1554870605 358.0216064453 357.0815124512 354.5219116211 347.5266113281 343.0425109863 348.9971923828 356.9190063477 360.0409851074 361.2124938965 361.5456848145 361.9177856445 363.178314209 366.5534973145 374.3275146484 381.4053039551 382.0909118652 382.0452880859 385.4663085938 390.5797119141 396.5014038086 402.8648986816 408.1148071289 412.1365966797 414.2449035645 414.8204040527 $414.9780883789\ 414.6358032227\ 414.5386047363\ 414.5244140625\ 414.816986084$

```
415.3186950684 416.0203857422 416.8663024902 417.7814941406 418.7475891113
419.7341918945 420.7275085449 421.7056884766 422.6960144043 423.7142944336
424.771697998 425.8823852539 427.0350036621 428.2196960449 429.4368896484
430.6812133789 431.9515991211 433.2412109375 434.5501098633 435.8723144531
437.208404541 438.5545043945 439.9112854004 441.2760925293 442.649597168
444.029510498 445.4161987305 446.8073120117 448.2025146484 449.5992126465
450.9964904785 452.391204834 453.7817077637 455.1643981934 456.5374145508
457.8970031738 459.2419128418 460.5686035156 461.8767089844 463.1637878418
464.4305114746 465.6756896973 466.900390625 468.1050109863 469.2904968262
470.4577026367 471.6076965332 472.7413024902 473.8594970703 474.9630126953
476.0527038574 477.1293945312 478.1936950684 479.2463989258 480.2883911133
481.3203125 482.3429870605 483.3570861816 484.363494873 485.3627929688
486.3559875488 487.3435058594 488.3262939453 489.304901123 490.280090332
491.2525024414 492.2229003906 493.1917114258 494.1594848633 495.1270141602
496.0945129395 497.062713623 498.0317993164 499.0022888184 499.974609375
500.949005127 501.9256896973 502.9049072266 503.8869018555 504.8717041016
505.8594055176 506.850189209 507.8439025879 508.8406066895 509.8400878906
510.8424072266 511.8472900391 512.854675293 513.8643798828 514.8762207031
515.8898925781 516.9052124023 517.921875 518.9398803711 519.9586791992
520.9780883789 521.9979858398 523.0178222656 524.0374755859 525.0565795898
526.075012207 527.0922241211 528.108215332 529.1224975586 530.1350097656
531.1453857422 532.1533813477 533.1588745117 534.161315918
25.37718009949 28.24270057678 31.09376907349 33.93236923218 36.76456832886
39.5899810791 42.40887069702 45.22156143188 48.02833175659 50.8295211792
53.62538909912 56.41627120972 59.20238113403 61.98405838013 64.76146697998
67.53488922119 70.30444335938 73.07035064697 75.83267974854 78.59158325195
81.34703826904 84.09913635254 86.84781646729 89.59306335449 92.33471679688
95.07272338867 97.80684661865 100.5369033813 103.2627029419 105.9838027954
108.7001037598 111.4112014771 114.1166992188 116.8163986206 119.5099029541
122.1968002319 124.8768997192 127.5497970581 130.2153015137 132.8728942871
135.5225982666 138.1640930176 140.7971038818 143.4216003418 146.037399292
148.6445007324 151.2427062988 153.8320007324 156.4125061035 158.9842071533
161.5471038818 164.1013946533 166.6470947266 169.1844940186 171.7136993408
174.2348937988 176.7481994629 179.2541046143 181.7525939941 184.2442016602
186.7288970947 189.2071990967 191.6791992188 194.145401001 196.6060028076
199.0612945557 201.511505127 203.9571990967 206.3983001709 208.8352966309
211.2684020996 213.6977996826 216.1237030029 218.5464935303 220.9660949707
223.3827972412 225.7964935303 228.2075042725 230.6157073975 233.021194458
235.4237976074 237.8235015869 240.2200012207 242.6132965088 245.0030059814
247.3890075684 249.7707061768 252.1479949951 254.5202941895 256.8870849609
259.2479858398 261.6023864746 263.9497070312 266.2893066406 268.620300293
270.942199707 273.2538146973 275.5544128418 277.8427124023 280.117401123
282.3770141602 284.6200866699 286.8445129395 289.048614502 291.2301025391
293.3868103027 295.5166931152 297.6170959473 299.6860046387 301.7206115723
303.7190856934 305.6785888672 307.5969848633 309.4718017578 311.300201416
313.0797119141 314.8064880371 316.4775085449 318.0874938965 319.632598877
```

```
321.1084899902 322.5098876953 323.8346862793 325.0765991211 326.2414855957
327.3251037598 328.3414916992 329.2904968262 330.1709899902 330.9910888672
331.6485900879 332.0935058594 332.3866882324 332.474609375 332.5469055176
332.7063903809 332.9708862305 333.4324035645 334.0252990723 334.7182922363
335.4375915527 336.0936889648 336.6932067871 337.1928100586 337.6730041504
338.3062133789 338.8569030762 339.1032104492 339.291595459 339.4747924805
339.6104125977 339.7372131348 339.975189209 340.6180114746 341.4060974121
341.9869995117 342.591796875 343.4873046875 344.1917114258 344.3615112305
344.0166015625 342.9977111816 341.9588928223 341.5871887207 341.7083129883
342.4368896484 343.2450866699 343.5495910645 343.6520080566 343.7445983887
343.6932983398 343.4570922852 343.1348876953 342.7138061523 342.270904541
341.824005127 341.5866088867 341.8676147461 342.1733093262 342.1357116699
342.0863037109 342.3259887695 342.636505127 342.7965087891 342.9522094727
343.2215881348 343.5234985352 343.750213623 343.8929138184 343.988494873
344.05859375 344.2590942383 344.4169006348 344.4953918457 344.2283935547
343.2120056152 342.0202941895 341.2496948242 340.7652893066 340.6608886719
340.9230041504 341.384185791 341.7821960449 341.979095459 341.8351135254
341.2560119629 340.8255004883 340.9556884766 341.1330871582 340.9946899414
340.7757873535 340.9740905762 341.2827148438 341.6462097168 341.7232971191
340.9526977539 340.6263122559 342.0660095215 343.7661132812 344.5018005371
344.9902038574 346.192199707 346.463104248 344.3609924316 341.6383972168
339.9182128906 338.5280151367 337.2030029297 336.149597168 335.3445129395
335.0062866211 335.287902832 335.996307373 337.2616882324 339.1571960449
341.5545959473 343.3422851562 343.1080932617 341.6828918457 340.7344970703
340.6925964355 341.6856994629 342.7849121094 343.2840881348 343.559387207
343.812286377 343.9472045898 343.3370056152 342.1282958984 341.6347961426
340.9866943359 339,4309082031 336.7820129395 332.0692138672 330.5770874023
337.2142028809 344.7814941406 346.2409057617 345.5072021484 345.7474975586
346.4819946289 348.158996582 351.8652954102 358.3613891602 364.3912963867
366.4877929688 367.5545043945 370.594909668 374.3581848145 379.1925048828
385.1333007812 391.5686035156 397.7174987793 401.0213012695 402.3452148438
403.0999145508 403.470703125 404.1466064453 404.9773864746 406.0093994141
407.1958007812 408.4938049316 409.8489074707 411.1760864258 412.4703063965
413.7229003906 414.9422912598 416.1386108398 417.3244934082 418.5104064941
419.7119140625 420.949798584 422.2113037109 423.4930114746 424.7932128906
426.1101074219 427.4410095215 428.782409668 430.132598877 431.4885864258
432.8500061035 434.2161865234 435.5869140625 436.962310791 438.3421020508
439.7261962891 441.1140136719 442.5050048828 443.8978881836 445.291595459
446.683807373 448.0728149414 449.4560852051 450.8309020996 452.1948852539
453.5451965332 454.8800048828 456.1968078613 457.4949035645 458.7727050781
460.0303955078 461.2674865723 462.4848022461 463.682800293 464.862487793
466.0249023438 467.1706848145 468.3010864258 469.4166870117 470.5184936523
471.6070861816 472.6834106445 473.7481079102 474.8019104004 475.845489502
476.879699707 477.9052124023 478.9227905273 479.9331054688 480.9370117188
481.9349975586 482.9278869629 483.9165039062 484.9013061523 485.8829956055
486.8623046875 487.8396911621 488.8160095215 489.7914123535 490.7668151855
```

```
491.7423095703 492.7186889648 493.6960144043 494.674987793 495.6557922363
496.6387023926 497.6239929199 498.611907959 499.6023864746 500.5957946777
501.592010498 502.5911865234 503.5932922363 504.5982055664 505.6058959961
506.6163024902 507.6292114258 508.6442871094 509.6617126465 510.6809997559
511.7019958496 512.7244873047 513.7482910156 514.7730712891 515.7985839844
516.8245239258 517.8505859375 518.8765869141 519.9022216797 520.9271240234
521.9509887695 522.9735717773 523.9948120117 525.0142211914 526.0314941406
527.0465698242 528.0593261719 529.0676269531 530.0703125
23.49517059326 26.33374023438 29.16777038574 31.99231910706 34.80944061279
37.61957931519 40.42293167114 43.21987915039 46.01063156128 48.79555130005
51.57484817505 54.34886932373 57.11780929565 59.88198852539 62.64155960083
65.39681243896 68.14782714844 70.89485168457 73.63790130615 76.37715911865
79.1125869751 81.8443069458 84.57219696045 87.29627227783 90.01638793945
92.73245239258 95.44423675537 98.15158843994 100.8542022705 103.5518035889
106.2442016602 108.9309005737 111.6116027832 114.2860031128 116.9537963867
119.6145019531 122.2678985596 124.9135971069 127.5512008667 130.1806030273
132.8013000488 135.413192749 138.0160980225 140.6096038818 143.1938018799
145.7684936523 148.3334960938 150.8887939453 153.4344024658 155.9703063965
158.4965057373 161.0131072998 163.5202026367 166.0178985596 168.5061950684
170.9853973389 173.4557037354 175.9172973633 178.370300293 180.8150939941
183.2518005371 185.6808013916 188.1022033691 190.5162963867 192.9234008789
195.3238983154 197.7178039551 200.1056976318 202.4875030518 204.8638000488
207.2344970703 209.6000061035 211.9604034424 214.3159942627 216.6667938232
219.0130004883 221.3547058105 223.6918945312 226.0245056152 228.3527069092
230.6761016846 232.9949035645 235.3087005615 237.6174926758 239.9207000732
242.2183990479 244.5097961426 246.7949066162 249.0729980469 251.3437042236
253.6062927246 255.8605041504 258.1052856445 260.3403015137 262.5646057129
264.7774047852 266.9778137207 269.1648864746 271.337310791 273.4938964844
275.6332092285 277.753692627 279.8536987305 281.9312133789 283.9847106934
286.0116882324 288.0107116699 289.9789123535 291.9151000977 293.81640625
295.6817932129 297.5086975098 299.2958068848 301.041595459 302.7431030273
304.4002075195 306.0076904297 307.5651855469 309.0668029785 310.5093994141
311.887298584 313.1940917969 314.4291992188 315.5823974609 316.6640930176
317.6624145508 318.604309082 319.479309082 320.3229980469 321.1400146484
321.8569946289 322.4100952148 322.7135009766 322.6964111328 322.5621948242
322.4736022949 322.5008850098 322.7041015625 323.0726013184 323.5885009766
324.2532043457 325,0686035156 325.8736877441 326.4193115234 326.8877868652
327.6347961426 328.2522888184 328.4135131836 328.4648132324 328.5834960938
328.7372131348 328.8739013672 329.2114868164 330.0551147461 330.9309997559
331.3503112793 331.8806152344 333.1030883789 334.2231140137 334.6719970703
334.4778137207 333.2680969238 332.0238952637 331.6836853027 331.9285888672
332.9724121094 333.9978027344 334.1057128906 333.9859924316 334.0610046387
334.0517883301 333.8533935547 333.5296936035 333.1546936035 332.792388916
332.3562927246 332.1640930176 332.6225891113 333.166595459 333.1359863281
333.0241088867 333.2533874512 333.4726867676 333.5021057129 333.5364074707
333.7127075195 333.9642028809 334.2511901855 334.5609130859 334.753112793
```

```
334.9760131836 335.4183044434 335.8511962891 336.2851867676 336.1754150391
334.8929138184 333.4595031738 332.7561950684 332.6177978516 332.8445129395
333.2629089355 333.8147888184 334.3236083984 334.6925964355 334.7802124023
334.0840148926 333.3544921875 333.6145935059 334.087310791 334.2684936523
334.5075073242 334.8680114746 335.3200073242 336.1803894043 336.549407959
334.9194030762 333.7182006836 335.4150085449 337.5038146973 337.9635009766
338.1994018555 339.8406066895 340.3626098633 337.287689209 333.5126953125
331.386505127 329.8616943359 328.5849914551 327.608001709 326.690612793
326.1510009766 326.1146850586 326.672088623 327.8396911621 329.8366088867
333.2503967285 335.8243103027 334.9147033691 332.4548034668 330.1755981445
328.5584106445 328.6224060059 329.1532897949 328.9418029785 328.8143920898
329.3487854004 329.7980957031 329.100402832 327.9093017578 327.342590332
326.5981140137 325.1908874512 323.8738098145 322.9921875 324.304107666
330.0238037109 335.1995849609 333.8898010254 331.3974914551 331.9678039551
333.8890075684 336.8865966797 340.6177978516 344.383392334 347.8335876465
350.7932128906 353.3517150879 355.8190002441 359.5407104492 365.2347106934
371.9039916992 379.0043029785 384.9805908203 387.8713989258 389.3958129883
390.6481018066 391.6564025879 393.1929931641 394.8906860352 396.7195129395
398.6195983887 400.5120849609 402.3622131348 404.1034851074 405.721496582
407.2597045898 408.7304992676 410.1701965332 411.5809936523 412.9570007324
414.3225097656 415.7056884766 417.0952148438 418.4905090332 419.8929138184
421.2968139648 422.7049865723 424.1098022461 425.5141906738 426.9140014648
428.3117980957 429.7078857422 431.1029052734 432.4978942871 433.8934936523
435.2898864746 436.6874084473 438.0853881836 439.4834899902 440.8800048828
442.2738037109 443.6622924805 445.0439147949 446.4154968262 447.7755126953
449.120513916 450.4497070312 451.7604980469 453.0526123047 454.3244934082
455.5766906738 456.808807373 458.0220031738 459.2164001465 460.3931884766
461.553314209 462.6978149414 463.8272094727 464.9426879883 466.0448913574
467.1346130371 468.2125854492 469.2796020508 470.3362121582 471.3832092285
472.4212036133 473.4512023926 474.4736938477 475.4894104004 476.4989929199
477.5032043457 478.5026855469 479.4981994629 480.4902038574 481.4794921875
482.4666137695 483.4520874023 484.4364929199 485.4204101562 486.404296875
487.3886108398 488.3736877441 489.3601074219 490.3481140137 491.337890625
492.3298950195 493.3241882324 494.321105957 495.3205871582 496.3229064941
497.3280029297 498.3359069824 499.3467102051 500.3601989746 501.3764038086
502.395111084 503.4161071777 504.4393920898 505.4645080566 506.4914855957
507.520111084 508.549987793 509.5810852051 510.6129150391 511.6452026367
512.6777954102 513.7103881836 514.7426757812 515.7744140625 516.8051757812
517.8348999023 518.8630981445 519.8897094727 520.9141845703 521.9365844727
522.9566040039 523.9736938477 524.9879760742 525.9989013672
21.60936927795 24.44610023499 27.26769065857 30.07624053955 32.87805938721
35.67267990112 38.46033096313 41.24132919312 44.01591873169 46.78440856934
49.54703140259 52.30408096313 55.05575942993 57.80237960815 60.54407119751
63.28110122681 66.01357269287 68.74167633057 71.46547698975 74.18511199951
76.90057373047 79.61193847656 82.31912231445 85.02210235596 87.72074890137
90.41496276855 93.10453796387 95.78926849365 98.46887207031 101.1430969238
```

103.8115997314 106.4740982056 109.1302032471 111.7796020508 114.4217987061 117.056602478 119.6835021973 122.3022003174 124.912399292 127.5136032104 130.1056976318 132.6884002686 135,2613067627 137,8244018555 140.3773040771 142.9199066162 145.4521026611 147.9739074707 150.4851074219 152.9857025146 155.475692749 157.9550933838 160.4239959717 162.8825073242 165.3305969238 167.7684936523 170.1963043213 172.6141967773 175.0223999023 177.421005249 179.8103942871 182.1907043457 184.5621032715 186.9250030518 189.2794036865 191.625793457 193.9642028809 196.2951049805 198.6184997559 200.9347991943 203.2440948486 205.5466003418 207.8424987793 210.1318969727 212.4149932861 214.6918945312 216.9624938965 219.2270965576 221.4853057861 223.7375030518 225.9830932617 228.2223968506 230.4548950195 232.6804962158 234.8988037109 237.1096954346 239.3126068115 241.5072021484 243.6927947998 245.8692016602 248.0355072021 250.1912994385 252.3356933594 254.4682006836 256.5877990723 258.6937866211 260.7850036621 262.8606872559 264.9193115234 266.9598083496 268.9808044434 270.9807128906 272.9578857422 274.9106140137 276.837310791 278.7356872559 280.6046142578 282.4413146973 284.2449035645 286.0130004883 287.7448120117 289.4385986328 291.0939025879 292.7096862793 294.2844848633 295.8183898926 297.3078918457 298.7522888184 300.1484069824 301.4956970215 302.7825927734 303.9974975586 305.1422119141 306.2134094238 307.2070007324 308.1070861816 308.9374084473 309.6926879883 310.4432067871 311.2137145996 311.9910888672 312.8447875977 313.3084106445 312.9012145996 312.263092041 311.941986084 311.770690918 311.6853942871 311.7697143555 312.1010131836 312.6297912598 313.2633056641 313.9656982422 314.5969848633 315.150604248 315.8207092285 316.3230895996 316.4002990723 316.254699707 315.8435974121 315.5885925293 316.0174865723 316.7608032227 317.5903930664 318.2702941895 318.4556884766 318.828704834 320.0922851562 321.3670959473 321.9762878418 321.9848937988 321.249786377 320.5072021484 320.4838867188 320.9964904785 322.1975097656 323.2485046387 323.2979125977 323.1633911133 323.4685058594 323.7312011719 323.6300048828 323.2850036621 322.8055114746 322.3322143555 321.907409668 321.6572875977 321.7231140137 322.0531921387 322.6488952637 323.1460876465 323.224609375 323.1661071777 323.2811889648 323.3422851562 323.0986022949 322.8648986816 322.895111084 323.1141052246 323.4721984863 323.9674072266 324.7106018066 325.470703125 326.0766906738 326.0199890137 324.7943115234 323.4719848633 323.1611938477 323.6033935547 324.4967956543 325.0887145996 324.6907958984 324.2770996094 324.8693847656 325.5018920898 325.3017883301 324.6535949707 323.9885864258 323.5188903809 323.558013916 323.9263000488 324.5194091797 325.0986938477 325.6225891113 325.6614990234 324.7825927734 324.1892089844 325.1839904785 326.4682922363 327.0899963379 327.5557861328 328.5856018066 328.7045898438 326.6465148926 324.095489502 322.6278991699 321.6653137207 320.9616088867 320.2261047363 319.0573120117 318.0629882812 317.8280944824 318.2059020996 319.2125854492 320.7578125 322.7721862793 324.1366882324 323.8064880371 322.1416015625 319.6812133789 317.5487060547 317.0014953613 316.9831848145 316.609588623 316.2540893555 316.0299987793 315.9295959473 315.8439025879 315.6416931152 315.5238952637 315.2854919434 314.6268920898 314.4187927246 314.7741088867 316.0546875 319.4995117188 321.6272888184 319.4840087891 317.4826049805 319.1597900391

```
322,7734069824 327,3681945801 331,3092956543 333,2001037598 334,425201416
335.8544921875 337.4043884277 338.2842102051 342.4077148438 355.0820007324
367.7395019531 372.2893981934 373.7551879883 375.0094909668 376.0982055664
377.6789855957 379.50390625 381.8320007324 384.4285888672 387.0899963379
389.733001709 392.1813049316 394.486907959 396.6159057617 398.5520019531
400.3731994629 402.1174926758 403.825592041 405.4863891602 407.0758056641
408.6232910156 410.1690063477 411.7016906738 413.2268066406 414.7445983887
416.2532043457 417.7513122559 419.2327880859 420.7004089355 422.1553039551
423.5989990234 425.0346984863 426.4627075195 427.8864135742 429.3062133789
430.7233886719 432.1380004883 433.5505065918 434.9601135254 436.3660888672
437.766998291 439.1608886719 440.5456848145 441.9191894531 443.2793884277
444.6236877441 445.9512939453 447.2600097656 448.5497131348 449.8194885254
451.0696105957 452.300201416 453.5120849609 454.7059020996 455.8826904297
457.0433959961 458.1888122559 459.3200073242 460.4375915527 461.5425109863
462.6353149414 463.7171020508 464.7882080078 465.8494873047 466.9016113281
467.9453125 468.9811096191 470.0100097656 471.0325012207 472.0492858887
473.0609130859 474.0682067871 475.071685791 476.0721130371 477.0698852539
478.0657043457 479.0600891113 480.0537109375 481.0468139648 482.0400085449
483.0336914062 484.0284118652 485.0244140625 486.0219116211 487.0213012695
488.0228881836 489.0267028809 490.032989502 491.0419006348 492.0534973145
493.0678100586 494.0848999023 495.1047058105 496.1271057129 497.1520080566
498.1792907715 499.2087097168 500.2402038574 501.2734985352 502.3084106445
503.3447875977 504.3822937012 505.4206848145 506.4596862793 507.4991149902
508.5385131836 509.5777893066 510.616607666 511.6546020508 512.6915893555
513.7271728516 514.7612304688 515.7932739258 516.8233032227 517.8508911133
518.8759155273 519.8981933594 520.9155273438 521.926574707
19.77799034119 22.58662033081 25.39049911499 28.18453979492 30.97080993652
33.74972915649 36.5214805603 39.28638839722 42.04465103149 44.79658889771
47.54240036011 50.28239059448 53.01675033569 55.74575042725 58.46952056885
61.18830871582 63.9022102356 66.61144256592 69.31601715088 72.01609039307
74.71161651611 77.40270996094 80.08924865723 82.77123260498 85.4485168457
88.12100982666 90.78848266602 93.45072937012 96.10748291016 98.75846862793
101.4033966064 104.0418014526 106.673500061 109.297996521 111.9149017334
114.5239028931 117.1246032715 119.7165985107 122.2994995117 124.8730010986
127.4366989136 129.9904937744 132.5339050293 135.066696167 137.5886993408
140.0997924805 142.5997009277 145.0883026123 147.5655059814 150.0312957764
152.4855041504 154.9282989502 157.3596038818 159.7794036865 162.1878051758
164.5848999023 166.9707946777 169.345703125 171.7097015381 174.0628967285
176.4055938721 178.7378997803 181.0601043701 183.3724060059 185.6748962402
187.9680023193 190.2518005371 192.5265045166 194.7922973633 197.0494995117
199.2982025146 201.5386962891 203.7709960938 205.9954071045 208.211807251
210.4203948975 212.6212005615 214.8141937256 216.9992980957 219.1766967773
221.3459014893 223.5070037842 225.6596069336 227.8036956787 229.9387054443
232.0644073486 234.1802978516 236.2861938477 238.3811950684 240.4651031494
242.5370025635 244.596496582 246.6425933838 248.674697876 250.6918029785
252.6930999756 254.6775054932 256.6440124512 258.5910949707 260.5179138184
```

```
262.4226989746 264.3039855957 266.1606140137 267.9902038574 269.791809082
271.5628967285 273.3027038574 275.008392334 276.6798095703 278.3140869141
279.911895752 281.4714050293 282.9934082031 284.4782104492 285.9254150391
287.3375854492 288.7109985352 290.0469970703 291.3416137695 292.5981140137
293.7995910645 294.9281921387 295.9885864258 296.9787902832 297.8869934082
298.6849060059 299.3992919922 300.0141906738 300.6109924316 301.229888916
301.9395141602 302.974609375 303.5848999023 302.8580932617 301.8028869629
301.3046875 300.9531860352 300.5924987793 300.4086914062 300.5444030762
300.854888916 301.1770019531 301.5604858398 302.0631103516 302.6718139648
303.3707885742 303.8703918457 303.8916015625 303.504699707 302.5674133301
301.9453125 302.6238098145 303.6405944824 304.3320007324 304.7853088379
304.7633056641 304.9436950684 306.0851135254 307.3530883789 308.0310058594
308.2977905273 308.1311035156 307.9742126465 308.2925109863 309.0237121582
310.2655944824 311.3479919434 311.474609375 311.3916931152 311.8823852539
312.3599853516 312.4049072266 312.2210083008 311.7636108398 311.2275085449
310.8312072754 310.5068969727 310.1101989746 310.0780029297 311.1138000488
312.1336975098 312.0733947754 311.8203125 312.0776062012 312.1770935059
311.5212097168 310.8045959473 310.5224914551 310.5557861328 310.9482116699
311.6321105957 312.6231079102 313.5202941895 314.020111084 314.0487060547
313.2119140625 312.4655151367 312.7486877441 313.408996582 314.4030151367
314.9711914062 313.7351989746 312.5286865234 313.1795043945 314.0523986816
314.2287902832 313.8890075684 312.4580993652 311.1740112305 311.1094970703
311.4937133789 312.0776977539 312.6022949219 312.6505126953 312.5120849609
312.536895752 312.6359863281 312.7731018066 313.1517028809 313.8572998047
314.576385498 314.9772949219 314.9580078125 314.4559936523 313.7373962402
313.3490905762 313.1130065918 313.0127868652 312.6625061035 311.3948974609
310.1925048828 309.9271850586 310.2355957031 311.0440063477 311.9237976074
312.0584106445 311.9316101074 312.2980041504 311.9526062012 310.0325012207
307.9913024902 307.0784912109 306.6000976562 306.1559143066 305.6987915039
304.5899047852 303.8416137695 304.3806152344 305.2070922852 305.7618103027
306.2710876465 306.5238037109 306.9453125 307.4444885254 307.863494873
308.520904541 308.3916015625 306.4989929199 305.624206543 308.4439086914
312.9836120605 318.2679138184 322.4390869141 323.1185913086 322.6047973633
322.5456848145 322.8330993652 322.2182006836 326.6643981934 345.3811950684
363.3677978516 365.2784118652 362.4948120117 362.1879882812 362.5953063965
364.423614502 367.141204834 370.2950134277 373.7236938477 377.258392334
380.5969848633 383.5340881348 386.1470947266 388.6109924316 390.8992919922
393.0653991699 395.1376037598 397.1376953125 399.062286377 400.8778991699
402.620513916 404.3499145508 406.0497131348 407.7255859375 409.3815002441
411.0054931641 412.6069030762 414.1718139648 415.7112121582 417.2269897461
418.7229003906 420.2054138184 421.6754150391 423.1361999512 424.5882873535
426.0338134766 427.4729919434 428.9064025879 430.3340148926 431.7550048828
433.1684875488 434.5723876953 435.9655151367 437.3450927734 438 7098999023
440.0574951172 441.3873901367 442.6978149414 443.9888916016 445.2597045898
446.5111999512 447.7431945801 448.9570922852 450.1531982422 451.3327941895
452.4966125488 453.6455993652 454.7807006836 455.9028015137 457.012512207
```

```
458.1106872559 459.1980895996 460.2752990723 461.3429870605 462.4018859863
463.4526977539 464.4961853027 465.5328063965 466.5633850098 467.5885925293
468.6090087891 469.625213623 470.6379089355 471.6477050781 472.6549987793
473.6606140137 474.6647949219 475.6683044434 476.6713867188 477.6747131348
478.6785888672 479.6834106445 480.6895141602 481.6972045898 482.7066955566
483.7182922363 484.7320861816 485.7482910156 486.766998291 487.7883911133
488.812286377 489.8388061523 490.8678894043 491.8995056152 492.9334106445
493.9695129395 495.0076904297 496.0476074219 497.0892028809 498.1322937012
499.1766052246 500.2218933105 501.2679138184 502.3143005371 503.3609008789
504.407409668 505.4534912109 506.4989929199 507.5434875488 508.5867004395
509.6285095215 510.6683959961 511.7062988281 512.7418823242 513.7747802734
514.8051147461 515.8319702148 516.8560180664 517.8759765625
17.9425201416 20.74918937683 23.54017066956 26.31769943237 29.08823013306
31.85124015808 34.60691070557 37.35556030273 40.09737014771 42.83264160156
45.56155014038 48.28440093994 51.00136947632 53.71268844604 56.4185218811
59,11906814575 61.81443023682 64.50479125977 67.19019317627 69.87074279785
72.54641723633 75.21730804443 77.88330841064 80.54440307617 83.20043182373
85.85131835938 88.49681091309 91.13672637939 93.7707824707 96.39868164062
99.02011108398 101.6346969604 104.2421035767 106.8420028687 109.4337997437
112.0173034668 114.5920028687 117.1575012207 119.7135009766 122.2594985962
124.7951965332 127.3203964233 129.8345947266 132.337600708 134.8291015625
137.3088989258 139.7769012451 142.2328033447 144.6764984131 147.108001709
149.5269927979 151.9337005615 154.3278045654 156.7095031738 159.0787963867
161.4358062744 163.7805023193 166.1128997803 168.433303833 170.7418060303
173.0384979248 175.3236999512 177.5973052979 179.8598022461 182.1110992432
184.3516998291 186.5816040039 188.800994873 191.0101013184 193.209197998
195.3983001709 197.5776977539 199.7474060059 201.907699585 204.0583953857
206.1999053955 208.3320007324 210.4546966553 212.5679931641 214.6719055176
216.7660064697 218.850402832 220.9246063232 222.988494873 225.0417022705
227.0839996338 229.1147003174 231.1334991455 233.1398010254 235.133102417
237.1125946045 239.0778045654 241.0276031494 242.9615936279 244.87840271
246.7774047852 248.6571960449 250.5169067383 252.3549041748 254.1701965332
255.9611053467 257.7261962891 259.4638977051 261.1723937988 262.850189209
264.4953918457 266.1068115234 267.6820983887 269.2208862305 270.7210998535
272.1836853027 273.6076965332 274.9952087402 276.3471069336 277.666809082
278.9595947266 280.2224121094 281.4567871094 282.6575012207 283.8233032227
284.9400024414 285.9930114746 286.9768981934 287.8821105957 288.6953125
289,3959960938 289,9841918945 290,4479064941 290,8174133301 291,0758056641
291.4631958008 292.2727966309 292.7651977539 292.2190856934 291.3251953125
290.6852111816 290.1347961426 289.615814209 289.240814209 289.1395874023
289.1651000977 289.1914978027 289.1860961914 289.0238952637 289.2892150879
290.6299133301 291.7915039062 291.558807373 290.7576904297 289.9635009766
289,5635070801 290 290,7077941895 291,2236938477 291,5040893555 291,3858032227
291.4736022949 292.3261108398 293.4082946777 294.2518920898 294.7815856934
294.6086120605 294.4313964844 294.837097168 295.6337890625 296.8963012695
298.063293457 298.5462036133 298.7160949707 298.796295166 298.9483947754
```

```
299.4562072754 299.8811035156 299.8185119629 299.5433044434 299.2557983398
298.9093933105 298.4890136719 298.3138122559 298.6964111328 299.1615905762
299.2409973145 299.2159118652 299.3833007812 299.3301086426 298.653503418
297.8734130859 297.4739990234 297.3523864746 297.4072875977 297.8395080566
298.9067993164 299.7614135742 299.571685791 299.279296875 299.633392334
300.2160949707 300.729309082 300.8742980957 300.3721923828 299.7101135254
299.4569091797 299.2702026367 298.9306030273 298.7012023926 298.8138122559
298.7278137207 297.946105957 297.3546142578 297.8659057617 298.5390014648
298.4364929199 298.2673034668 298.7051086426 299.0914001465 298.6300048828
298.062286377 298.0729980469 298.3900146484 298.916809082 299.6982116699
300.666809082 301.5786132812 301.9807128906 302.2279968262 302.5025939941
302.6781921387 302.9366149902 302.9072875977 302.2941894531 301.6506958008
301.5625915527 301.8617858887 302.537109375 303.037902832 303.003692627
302.9411010742 303.233795166 303.217590332 301.9158935547 300.2385864258
299.129699707 298.2721862793 297.6211853027 296.9754943848 296.0122070312
295.5042114258 296.045501709 296.9879150391 297.7937011719 298.5385131836
299.0773010254 299.5751953125 300.0646972656 300.0101928711 299.6495056152
299.0296020508 297.8266906738 297.8692016602 300.359588623 304.0025024414
308.2095031738 311.4585876465 312.3190002441 312.0458984375 311.7124938965
311.5982971191 311.2872009277 316.0476989746 331.849395752 347.029510498
350.8139038086 349.6947021484 348.3884887695 348.1577148438 350.8052978516
354.7127990723 358.6853027344 362.8909912109 367.4403991699 371.6249084473
374.7168884277 377.3518066406 380.0907897949 382.7659912109 385.3510131836
387.8276977539 390.1387023926 392.3280944824 394.3862915039 396.3385009766
398.2661132812 400.1534118652 402.0072021484 403.8205871582 405.5736999512
407.2814025879 408.9431152344 410.5616149902 412.1408996582 413.6907958984
415.2272949219 416.7473144531 418.2525939941 419.7443847656 421.2253112793
422.6955871582 424.1565856934 425.6079101562 427.0495910645 428.4804077148
429.8995056152 431.304901123 432.6950073242 434.0683898926 435.4234008789
436.7593078613 438.0751037598 439.3707885742 440.6463012695 441.9023132324
443.1390991211 444.3576965332 445.5589904785 446.7439880371 447.9136047363
449.0686950684 450.2102966309 451.3389892578 452.4558105469 453.5611877441
454.6561889648 455.7413024902 456.817199707 457.8846130371 458.9442138672
459.9967041016 461.0426025391 462.0827941895 463.1177062988 464.1480102539
465.174407959 466.1972961426 467.2174987793 468.2352905273 469.2514953613
470.2663879395 471.2807006836 472.2945861816 473.308807373 474.3234863281
475.3391113281 476.3559875488 477.3743896484 478.3945007324 479.4166870117
480.4408874512 481.4674987793 482.4964904785 483.5278930664 484.5617980957
485.5981140137 486.6368103027 487.6777954102 488.7210083008 489.766204834
490.813293457 491.8619995117 492.9122009277 493.9635925293 495.0161132812
496.0693969727 497.1231079102 498.1771850586 499.2311096191 500.2849121094
501.3380126953 502.3902893066 503.4414978027 504.4912109375 505.5393066406
506.5852966309 507.6292114258 508.6704101562 509.7090148926 510.7445983887
511.7770996094 512.8043212891 513.8245239258
16.16313934326 18.94071960449 21.71339035034 24.47598075867 27.23055076599
29.97747993469 32.71691131592 35.44916152954 38.1743888855 40.89289093018
```

```
43.60482025146 46.31047058105 49.00997924805 51.70362091064 54.39147949219
57.0737991333 59.75064086914 62.42218017578 65.08843994141 67.74954986572
70.40545654297 73.05625152588 75.70181274414 78.34213256836 80.97705078125
83.60646820068 86.23014068604 88.84790039062 91.45941162109 94.06442260742
96.66258239746 99.25354766846 101.8368988037 104.4123001099 106.9793014526
109.5374984741 112.0865020752 114.6258010864 117.1550979614 119.6740036011
122.1819992065 124.6789016724 127.1641998291 129.637802124 132.0991973877
134.5482940674 136.9848022461 139.4084014893 141.8191070557 144.2167053223
146.6009979248 148.9720001221 151.3296051025 153.6737976074 156.0045928955
158.3220062256 160.6260070801 162.9167022705 165.1943054199 167.458694458
169.7100982666 171.9486999512 174.1746063232 176.3880004883 178.5888977051
180.7778015137 182.9546051025 185.1195983887 187.2729034424 189.4147033691
191.5451965332 193.6645050049 195.7725982666 197.8697967529 199.9559936523
202.0314025879 204.0959014893 206.149597168 208.192199707 210.2239074707
212.2442932129 214.2532958984 216.2505950928 218.2359924316 220.2088928223
222.1694030762 224.1165924072 226.0502929688 227.9696044922 229.8742980957
231.7633972168 233.6363067627 235.4920959473 237.3300933838 239.1490020752
240.9481048584 242.7257995605 244.4812011719 246.2127990723 247.9192047119
249.5988006592 251.25 252.8713989258 254.4609069824 256.0173034668 257.5380859375
259.0227050781 260.4682006836 261.8750915527 263.2406005859 264.5675048828
265.8541870117 267.1057128906 268.3233947754 269.5150146484 270.6893920898
271.8431091309 272.9800109863 274.0895996094 275.1682128906 276.2036132812
277.1836853027 278.0936889648 278.9124145508 279.629699707 280.2304077148
280.6957092285 281.012512207 281.1816101074 281.0877990723 281.0564880371
281.4613037109 281.7240905762 281.3922119141 280.774597168 280.0700073242
279.3398132324 278.7020874023 278.1702880859 277.8255004883 277.5726013184
277.3283081055 277.0469970703 276.3605957031 276.2265014648 278.0278015137
279.682800293 279.2167053223 278.224609375 277.837890625 277.6969909668
277.7684936523 278.0104980469 278.3120117188 278.5444030762 278.513885498
278.6080932617 279.2044067383 280.0404052734 280.9865112305 281.6809082031
281.4309997559 281.1376953125 281.509185791 282.2420959473 283.3817138672
284.5213012695 285.3129882812 285.7286071777 285.4360961914 285.2499084473
286.1482849121 287.1423034668 287.4690856934 287.4898071289 287.3389892578
287.044708252 286.7427062988 286.4433898926 286.0574035645 285.8039855957
285.9772033691 286.1883850098 286.2105102539 286.0082092285 285.4164123535
284.7491149902 284.3554077148 284.1152038574 283.8203125 283.8818969727
284.8594055176 285.6481933594 284.8999023438 284.384185791 285.857208252
287.5158081055 288.0250854492 287.6036987305 285.6433105469 283.9094848633
284.803314209 285.7914123535 284.5708007812 283.200592041 283.1199035645
283.3676147461 283.4408874512 283.7778930664 284.8855895996 285.7356872559
284.9645080566 284.183807373 285.1112976074 285.9193115234 284.8113098145
283.5534973145 283.5745849609 284.0020141602 284.3529052734 285.092010498
286.587890625 288.2528991699 289.2539978027 290.0277099609 290.6799926758
291.1546020508 291.6751098633 292.053314209 292.2944030762 292.4567871094
292.708190918 293.0046081543 293.4666137695 293.9180908203 294.2633056641
294.6639099121 295.0018920898 294.9655151367 294.2482910156 293.0344848633
```

```
291.8613891602 290.8175964355 290.0598144531 289.5035095215 288.963104248
288.8139038086 289.2282104492 290.0711975098 291.0090942383 291.8417053223
292.2802124023 292.4461975098 292.6279907227 292.4736022949 292.0600891113
291.6812133789 291.4937133789 292.0722961426 293.5860900879 295.7025146484
298.2431030273 300.4132080078 301.7860107422 302.4963989258 302.6496887207
303.1937866211 304.2510070801 308.3996887207 318.6477050781 329.050994873
334.486114502 336.696685791 335.7532043457 335.0751037598 338.2575073242
342.8517150879 347.2059020996 351.8583984375 357.1238098145 361.9598999023
365.219909668 367.959197998 371.0848999023 374.2015075684 377.3017883301
380.2265930176 382.8505859375 385.2633972168 387.5497131348 389.7471923828
391.9154052734 394.0306091309 396.0932922363 398.0940856934 399.9848022461
401.8078918457 403.5653076172 405.2627868652 406.907989502 408.5174865723
410.1135864258 411.6895141602 413.245300293 414.7835083008 416.3063049316
417.8143920898 419.3082885742 420.7887878418 422.2557983398 423.7088012695
425.1467895508 426.5687866211 427.9731140137 429.3590087891 430.7247924805
432.0704040527 433.3948059082 434.6987915039 435.9819946289 437.2456054688
438.4899902344 439.7164916992 440.9256896973 442.1188049316 443.2966003418
444.4602050781 445.6104125977 446.7479858398 447.8736877441 448.9885864258
450.0929870605 451.1878051758 452.2735900879 453.3511047363 454.4209899902
455.4840087891 456.5407104492 457.5917053223 458.6376037598 459.679107666
460.7166137695 461.7508850098 462.7825012207 463.8118896484 464.8395996094
465.8660888672 466.8919067383 467.917388916 468.9432067871 469.9693908691
470.9963989258 472.0246887207 473.0542907715 474.0856018066 475.1188049316
476.1539916992 477.19140625 478.2309875488 479.2728881836 480.3171081543
481.3635864258 482.412109375 483.462890625 484.5156860352 485.5701904297
486.6264038086 487.6841125488 488.7430114746 489.8031005859 490.8638916016
491.9252929688 492.9870910645 494.0488891602 495.1105041504 496.1715087891
497.2319030762 498.2911987305 499.3492126465 500.4056091309 501.4601135254
502.5123901367 503.562286377 504.6094970703 505.6536865234 506.6948852539
507.7323913574 508.7666931152 509.7966003418
14.37934970856 17.1547794342 19.91411018372 22.659740448 25.39818000793
28.1288394928 30.85189056396 33.56760025024 36.27613830566 38.97777175903
41,67264938354 44.36103820801 47.04307937622 49.71900177002 52.38890838623
55.05302047729 57.7113609314 60.36413955688 63.01134109497 65.65308380127
68.28932189941 70.92012023926 73.54537963867 76.16506195068 78.77900695801
81,38712310791 83,98914337158 86,58489990234 89,17407226562 91,75637817383
94.33148193359 96.89901733398 99.45858001709 102.009803772 104.5522003174
107.0852966309 109.6089019775 112.1222991943 114.6251983643 117.1172027588
119.5979003906 122.0669021606 124.5238037109 126.9682006836 129.3999938965
131.8186950684 134.224105835 136.6159973145 138.9940948486 141.3583068848
143.708404541 146.0444030762 148.3659973145 150.6732025146 152.9660949707
155.2445068359 157.5084991455 159.758102417 161.9933929443 164.2144927979
166.421295166 168.6141967773 170.7929992676 172.9580993652 175.1094970703
177.2474060059 179.3719940186 181.4833984375 183.5816955566 185.6672973633
187.7400054932 189.8000946045 191.8475952148 193.8827972412 195.9055938721
197.9161071777 199.9141998291 201.8999938965 203.8733062744 205.8341064453
```

```
207.7819976807 209.7171020508 211.6389007568 213.5473022461 215.4418029785
217.3220062256 219.1875 221.0377960205 222.8721008301 224.6900939941 226.4907989502
228.2736968994 230.0377044678 231.7819976807 233.5054016113 235.2070007324
236.8851928711 238.5390930176 240.1667022705 241.766998291 243.3379058838
244.8780975342 246.3856048584 247.8585968018 249.2953948975 250.6938934326
252.0527954102 253.3697052002 254.6446990967 255.8760070801 257.0660095215
258.2142028809 259.3281860352 260.412109375 261.4765930176 262.5322875977
263.577911377 264.6166992188 265.6364135742 266.6328125 267.5910949707
268.4956054688 269.3281860352 270.0674133301 270.6973876953 271.1935119629
271.540802002 271.7370910645 271.7607116699 271.5639038086 271.3446044922
271.3275146484 271.2486877441 270.8186035156 270.1944885254 269.4030151367
268.5404968262 267.791809082 267.1257019043 266.5791931152 266.1311035156
265.7554931641 265.43359375 265.1008911133 265.2094116211 266.2655944824
267.2070007324 266.9656982422 266.3847961426 266.1014099121 265.9064941406
265.7421875 265.7164001465 265.9888916016 266.3700866699 266.6068115234
266.8953857422 267.4390869141 268.154510498 268.9726867676 269.6116027832
269.6346130371 269.5863037109 269.8818969727 270.4148864746 271.1657104492
271.9841918945 272.6373901367 273.0362854004 273.004486084 273.083404541
273.8481140137 274.7630004883 275.2059936523 275.344909668 275.2587890625
275.0163879395 274.7442932129 274.3765869141 273.9255065918 273.5976867676
273.6206054688 273.734588623 273.6235961914 273.3357849121 272.7955932617
272.2239990234 271.8138122559 271.4988098145 271.254699707 271.3287963867
272.0173950195 272.6164855957 272.3591003418 272.4335021973 273.7327880859
275.1315002441 275.6460876465 275.1907043457 273.6329956055 272.4455871582
272.9194946289 273.5169067383 272.7756958008 271.8313903809 271.7150878906
272.0947875977 272.3768005371 272.8734130859 273.7080078125 274.179901123
273.6944885254 273.2676086426 273.8446960449 274.3068847656 273.5192871094
272.6019897461 272.4224853516 272.5958862305 272.7846984863 273.2590026855
274.0816040039 275.2260131836 276.4108886719 277.4973144531 278.3999938965
279.1892089844 279.9927978516 280.8499145508 281.7286071777 282.5296020508
283.1842956543 283.6086120605 283.8344116211 284.1731872559 284.8942871094
285.8143920898 286.6712036133 287.0609130859 286.7056884766 285.725402832
284.3980102539 283.2482910156 282.8779907227 282.7572937012 282.3212890625
282.0982971191 282.5575866699 283.5068054199 284.9685058594 286.1625061035
286.2189941406 285.8565979004 285.7149963379 285.5866088867 285.4950866699
285.5257873535 285.5364990234 285.8519897461 286.8995056152 288.2037963867
289.8071899414 291.5116882324 292.825012207 293.9867858887 294.8807983398
296.3479003906 299.0436096191 303.1420898438 310.300201416 317.7767944336
322.5038146973 325.5152893066 325.7045898438 325.5643920898 328.0780944824
331.8623962402 336.0658874512 340.6836853027 345.7078857422 350.5288085938
354.4070129395 357.9111938477 361.5333862305 365.2001953125 368.9902038574
372.4989013672 375.3233032227 377.837890625 380.3554992676 382.8338012695
385.2972106934 387.6918945312 389.9988098145 392.2054138184 394.2626953125
396.2121887207 398.0604858398 399.8251037598 401.5427856445 403.2213134766
404.8785095215 406.511505127 408.1227111816 409.7124938965 411.2831115723
412.8344116211 414.3666992188 415.8807983398 417.3776855469 418.8568115234
```

```
420.3179016113 421.7600097656 423.1823120117 424.5838928223 425.9639892578
427.3223876953 428.6590881348 429.9742126465 431.2684936523 432.5426940918
433.7976989746 435.0346069336 436.254486084 437.4580993652 438.646697998
439.8210144043 440.9820861816 442.1307067871 443.2676086426 444.3935852051
445.5093994141 446.6156005859 447.7130126953 448.8021850586 449.8840026855
450.9588928223 452.0277099609 453.0907897949 454.1489868164 455.2027893066
456.2526855469 457.2994995117 458.3434143066 459.3853149414 460.4254150391
461.4642944336 462.5025024414 463.5404052734 464.5783996582 465.6167907715
466.6559143066 467.696105957 468.737487793 469.7804870605 470.8252868652
471.871887207 472.920501709 473.9711914062 475.0239868164 476.0787963867
477.1357116699 478.1943969727 479.2551879883 480.3178100586 481.3819885254
482.4476013184 483.5144042969 484.5823974609 485.6510925293 486.7206115723
487.7903137207 488.8601989746 489.9299926758 490.9993896484 492.0679931641
493.1357116699 494.2022094727 495.2672119141 496.3304138184 497.3915100098
498.4501953125 499.5064086914 500.5595092773 501.6097106934 502.6565856934
503.700012207 504.737487793 505.7676086426
12.6527299881 15.39828014374 18.13879966736 20.86910057068 23.59120941162
26.3054599762 29.01198005676 31.71104049683 34.40277862549 37.0874786377
39.76523971558 42.43634033203 45.10087966919 47.75909042358 50.41106033325
53.05698013306 55.69689178467 58.33097076416 60.95919036865 63.58166885376
66.19834899902 68.80930328369 71.41438293457 74.01358795166 76.6067276001
79,19370269775 81,77426147461 84,34822845459 86,91525268555 89,47506713867
92.02732849121 94.57167816162 97.10767364502 99.63493347168 102.1529998779
104.6613998413 107.1597976685 109.6475982666 112.12449646 114.5899963379
117.0436019897 119.4850997925 121.9139022827 124.3296966553 126.7321014404
129.120803833 131.4956970215 133.8562011719 136.2021942139 138.5335998535
140.8500061035 143.1513977051 145.4376068115 147.7084960938 149.9640045166
152.2041015625 154.4286956787 156.6378936768 158.8316040039 161.0099945068
163.1730041504 165.3208007812 167.4532928467 169.5709075928 171.6734924316
173.7613983154 175.8345031738 177.8932037354 179.9375 181.9676055908 183.983505249
185.9853973389 187.9734039307 189.9476928711 191.9080963135 193.8547973633
195.7875976562 197.7068023682 199.6118927002 201.5032043457 203.3800964355
205.2427062988 207.0904998779 208.9234008789 210.7407989502 212.5426025391
214.3280029297 216.0966949463 217.8479003906 219.5812072754 221.2955932617
222.9907073975 224.6651000977 226.3182067871 227.9485015869 229.5552978516
231.1367034912 232.6918029785 234.2185058594 235.7156066895 237.1808929443
238.6130065918 240.0097961426 241.3692016602 242.6894073486 243.9680023193
245.2037963867 246.3939971924 247.5390014648 248.6363067627 249.6903076172
250.6986999512 251.674697876 252.6226959229 253.5581970215 254.4916992188
255.4250030518 256.3637084961 257.2932128906 258.2119140625 259.0935058594
259.9171142578 260.6701965332 261.3259887695 261.8604125977 262.2359008789
262.4678039551 262.5653991699 262.4917907715 262.2489929199 261.8890991211
261.5013122559 261.0452880859 260.4715881348 259.7284851074 258.7789916992
257.8091125488 256.9753112793 256.2424926758 255.5361938477 254.908706665
254.4347991943 254.1782989502 254.3569030762 254.6920013428 254.8433990479
254.9248962402 254.9553985596 254.8845977783 254.7236938477 254.4933929443
```

254.1927032471 254.0411987305 254.3249053955 254.8489074707 255.3876037598 255.9553985596 256.5440063477 257.1517944336 257.7697143555 258.337890625 258.6878051758 258.9251098633 259.1611022949 259.3976135254 259.7113037109 260.0535888672 260.3640136719 260.7041015625 261.0686035156 261.5429077148 262.1415100098 262.7110900879 263.0599060059 263.1890869141 263.1206054688 262.8966064453 262.6312866211 262.291809082 261.9768981934 261.7388000488 261.6903991699 261.6394042969 261.3840026855 261.0025024414 260.5147094727 260.0259094238 259.6022949219 259.2973022461 259.2070007324 259.3458862305 259.734588623 260.2788085938 260.8113098145 261.4656982422 262.2344055176 262.8905029297 263.2539978027 263.1754150391 262.7137145996 262.2225036621 262.033996582 261.9773864746 261.8396911621 261.8265991211 262.077911377 262.4368896484 262.7157897949 262.9111938477 263.0805969238 263.1935119629 263.2460021973 263.3281860352 263.4949035645 263.5313110352 263.2934875488 262.9183959961 262.5707092285 262.4130859375 262.5202941895 262.6943969727 262.6014099121 262.745513916 263.6419067383 264.8276977539 265.8601074219 266.9111938477 268.0033874512 269.1770935059 270.4949035645 271.7058105469 272.6883850098 273.3393859863 273.5350036621 273.8099975586 274.8020935059 275.9107055664 276.8518066406 277.5347900391 277.6207885742 277.2471923828 276.2430114746 275.2988891602 275.499206543 275.8782043457 275.5274047852 275.3276977539 275.8605957031 276.9147949219 278.7493896484 280.2214050293 279.9560852051 279.2171020508 278.9935913086 278.9829101562 279.3357849121 279.7520141602 279.6940917969 279.7179870605 280.4016113281 281.3204040527 282.4909973145 283.8670043945 285.0946960449 286.5477905273 288.0979003906 290.417388916 294.425201416 299.158203125 304.5918884277 309.7858886719 313.4937133789 316.1217956543 316.9780883789 317.5069885254 319.0961914062 321.6445922852 325.3598022461 329.7385864258 334.2611999512 338.8175964355 343.2484130859 347.5220947266 351.6860046387 355.8179016113 360.2106018066 364.2611999512 367.3328857422 370.0315856934 372.8562927246 375.6463928223 378.4321899414 381.1546020508 383.754486084 386.1951904297 388.4222106934 390.4844055176 392.412109375 394.2532043457 396.0505065918 397.8059997559 399.5296020508 401.2244873047 402.8955078125 404.5421142578 406.1651916504 407.7644958496 409.3392944336 410.8912963867 412.4216918945 413.9305114746 415.4179992676 416.883605957 418.3269042969 419.7474975586 421.1449890137 422.5195007324 423.8711853027 425.2008056641 426.5089111328 427.7966918945 429.0650024414 430.3150939941 431.5480041504 432.7648010254 433.9663085938 435.1536865234 436.3276977539 437.4892883301 438.6393127441 439.7782897949 440.9071960449 442.0264892578 443.1370849609 444.2395935059 445.3346862793 446.4230041504 447.5050964355 448.5816955566 449.6532897949 450.720489502 451.783996582 452.8440856934 453.9014892578 454.9566955566 456.0101013184 457.062286377 458.1135864258 459.1646118164 460.2155151367 461.2666931152 462.3185119629 463.3711853027 464.424987793 465.4801940918 466.5369873047 467.5953979492 468.6557006836 469.7178039551 470.7817077637 471.8475036621 472.9151000977 473.9844970703 475.0556030273 476.1282043457 477.2022094727 478.2774963379 479.3537902832 480.4309082031 481.508605957 482.5867004395 483.6650085449 484.7432861328 485.821105957 486.8984069824 487.9747924805 489.0501098633 490.1239013672 491.196105957 492.266204834 493.3340148926

```
494.3992919922 495.4617919922 496.5212097168 497.5773925781 498.6300964355
499.6788024902 500.7239990234 501.7643127441
10.92144012451 13.66456985474 16.39134979248 19.1042804718 21.8099193573
24.5076007843 27.1974697113 29.87977027893 32.55464935303 35.22232055664
37.88293075562 40.53670120239 43.1837310791 45.82424926758 48.45830917358
51.08609008789 53.70764160156 56.32307815552 58.93243026733 61.53575897217
64.13301086426 66.72424316406 69.30931091309 71.88819885254 74.46071624756
77.02674865723 79.58605194092 82.13842010498 84.68353271484 87.22110748291
89.75076293945 92.27213287354 94.78482818604 97.28840637207 99.78241729736
102.2664031982.104.7398986816.107.2024993896.109.6537017822.112.0930023193
114.5198974609 116.9341964722 119.3352966309 121.7228012085 124.0962982178
126.4555969238 128.800201416 131.1298980713 133.4443969727 135.7433929443
138.0267028809 140.2940979004 142.5453948975 144.7805023193 146.9992980957
149.2017059326 151.3874969482 153.5569000244 155.7097930908 157.846206665
159.966003418 162.0695037842 164.1564941406 166.2274017334 168.2819976807
170.320602417 172.3432006836 174.3500061035 176.3410949707 178.316696167
180.2767028809 182.221496582 184.1510009766 186.0653076172 187.9644012451
189.8484039307 191.7171936035 193.5709075928 195.4091949463 197.2321929932
199.0393981934 200.8309020996 202.6062011719 204.3650970459 206.1071929932
207.8321075439 209.5393066406 211.228302002 212.8983001709 214.5489044189
216.1791992188 217.7884979248 219.3757019043 220.9400024414 222.4799041748
223.9945068359 225.4819946289 226.941192627 228.3699951172 229.7671051025
231.1300964355 232.4573974609 233.7467041016 234.995803833 236.2024993896
237.3645019531 238.4797058105 239.5457000732 240.5623016357 241.5274963379
242.445098877 243.3141021729 244.1497039795 244.9604949951 245.7630004883
246.570098877 247.3871002197 248.2225036621 249.0621032715 249.9060974121
250.713104248 251.4461975098 252.1091003418 252.686706543 253.1259002686
253.3578033447 253.4680023193 253.537902832 253.4261932373 252.9868011475
252.3625946045 251.7281036377 251.0617980957 250.4228057861 249.5877990723
248.3251953125 247.1013946533 246.3058929443 245.645401001 244.8200073242
244.0111999512 243.3843994141 243.0592041016 243.1719970703 243.3267059326
243.316696167 243.3052062988 243.4122009277 243.588394165 243.658203125
243.584197998 243.4326934814 243.363494873 243.4727935791 243.904296875
244.7344055176 245.5827026367 246.175201416 246.6645050049 247.1981048584
247.7946929932 248.3854064941 248.7971038818 248.866104126 248.7619018555
248.7736968994 248.7713012695 248.6374969482 248.7566986084 249.3731994629
250.1316986084 250.7339935303 251.1302947998 251.2734069824 251.2675018311
251.1484985352 250.9356994629 250.6611938477 250.3497009277 250.0115966797
249.7779998779 249.895904541 249.9351043701 249.5388946533 249.0142974854
248.5225067139 248.0769042969 247.6930999756 247.4391021729 247.3939056396
247.5158996582 247.7929992676 248.4004974365 249.4589996338 250.4447937012
250.8576965332 251.0574951172 251.4624023438 251.8540039062 251.8598937988
251.5735015869 251.2319946289 251.0229034424 251.1374053955 251.6649932861
252.5722045898 253.2449035645 253.3502044678 253.0798034668 252.6903991699
252.5464019775 252.8820037842 253.2890930176 253.3874969482 253.3638000488
253.5225982666 253.4645996094 252.7315063477 252.1302947998 252.5214996338
```

```
252.7834014893 251.9909973145 251.2192993164 251.4638977051 252.3338012695
253.4044952393 254.6136932373 255.8040924072 257.0729064941 258.4200134277
259.687286377 260.7831115723 261.5853881836 262.0382080078 262.4512939453
263.1317138672 263.5900878906 263.309387207 263.2822875977 264.5693054199
265.904296875 266.2031860352 266.2666931152 266.8409118652 267.4266967773
267.612487793 267.8489074707 268.5660095215 269.6531982422 271.1957092285
272.4046020508 272.4737854004 272.1485900879 272.0914001465 272.253692627
272.7132873535 273.1975097656 273.4135131836 273.6246948242 274.2047119141
274.9772949219 275.958404541 277.1607055664 278.4312133789 280.1041870117
282.1559143066 285.1135864258 289.5358886719 294.4851989746 300.0502929688
304.767791748 307.087310791 308.4440002441 309.1010131836 309.4446105957
310.1184082031 311.6691894531 315.1442871094 319.5150146484 323.8005065918
328.2253112793 332.6622009277 337.1426086426 341.6129150391 346.0599975586
350.6343994141 354.9414978027 358.549987793 361.8102111816 365.0197143555
368,170501709 371.3192138672 374.4032897949 377.3941955566 380.145904541
382.4912109375 384.6026000977 386.6181945801 388.5505981445 390.4356994629
392.2723999023 394.071685791 395.8355102539 397.5723876953 399.2803955078
400.9602050781 402.6109924316 404.2319946289 405.8251953125 407.3924865723
408.9341125488 410.4511108398 411.9431152344 413.4104919434 414.8529968262
416,2708129883 417.6642150879 419.0339050293 420.3807067871 421.7055969238
423.0096130371 424.2939147949 425.5596923828 426.8081970215 428.0403137207
429.2571105957 430.4595947266 431.6487121582 432.8251953125 433.9901123047
435.1440124512 436.2875976562 437.4218139648 438.547088623 439.6643981934
440.7742004395 441.8771972656 442.9739990234 444.0651855469 445.1513977051
446.2331848145 447.3110961914 448.3857116699 449.4573974609 450.5268859863
451.5943908691 452.6606140137 453.7258911133 454.7905883789 455.8551025391
456,9197998047 457,9848022461 459.0505981445 460.117401123 461.1852111816
462.254486084 463.3251037598 464.3973999023 465.4713134766 466.5468139648
467.6239929199 468.7026977539 469.7828979492 470.8645019531 471.9475097656
473.0315856934 474.1166992188 475.2026062012 476.2890930176 477.3758850098
478.4630126953 479.549987793 480.6366882324 481.7229003906 482.8082885742
483.8926086426 484.9755859375 486.0568847656 487.1362915039 488.2134094238
489.2882080078 490.3601989746 491.4291992188 492.4949951172 493.5573120117
494.6159973145 495.6709899902 496.7195129395 497.7598876953
9.247881889343 11.96049976349 14.66802024841 17.36528968811 20.05427932739
22,73526954651 25,40836906433 28,07382965088 30,73175048828 33,38236999512
36.02577972412 38.66220855713 41.29174041748 43.91456985474 46.53075027466
49.14046859741 51.7437210083 54.34064865112 56.9312210083 59.51552963257
62.09349060059 64.66516113281 67.23040008545 69.78916168213 72.34124755859
74.88655090332 77.42481231689 79.95583343506 82.47926330566 84.99481964111
87.50212860107 90.000831604 92.49049377441 94.97068786621 97.44094848633
99,9008026123 102.3498001099 104.787399292 107.2132034302 109.626701355
112.0273971558 114.4148025513 116.7885971069 119.1482009888 121.4934005737
123.823600769 126.1384963989 128.4378051758 130.721206665 132.9884033203
135.2391052246 137.4730072021 139.6900024414 141.8899993896 144.0726013184
146.2378997803 148.3856964111 150.5160064697 152.6286010742 154.7236938477
```

```
156.8011016846 158.8609924316 160.9033050537 162.9282073975 164.9355926514
166.9257965088 168.8986968994 170.8545074463 172.7933044434 174.7153015137
176.6204986572 178.5090942383 180.3809967041 182.2364044189 184.075302124
185.8977966309 187.703704834 189.4931030273 191.2657928467 193.0218048096
194.7606964111 196.4824066162 198.186706543 199.8731994629 201.5413970947
203.1911010742 204.8217010498 206.432800293 208.0234985352 209.5935058594
211.1416931152 212.6676025391 214.1697998047 215.6479034424 217.099899292
218.5252075195 219.9216003418 221.2881011963 222.6224060059 223.9228973389
225.1871948242 226.4134979248 227.599105835 228.741897583 229.8390045166
230.8881988525 231.8869018555 232.8323974609 233.7245025635 234.5603027344
235.3450927734 236.0751037598 236.7713928223 237.4400024414 238.1045074463
238.7718963623 239.4611968994 240.179397583 240.9183959961 241.6876068115
242.4165039062 243.0532989502 243.6226959229 244.1015930176 244.4241943359
244.5171966553 244.4768981934 244.4624023438 244.2687072754 243.6260986328
242.7602996826 241.9541931152 241.116394043 240.4486999512 239.6432037354
238.2436065674 236.8780059814 236.0821075439 235.3963012695 234.3898925781
233.4129943848 232.6526947021 232.1351013184 231.991394043 231.9868927002
232.0308990479 232.1589050293 232.382598877 232.6856994629 232.9214019775
233.1275024414 233.2931976318 233.4235992432 233.3890991211 233.5852966309
234.5050964355 235.532699585 236.1591033936 236.6371002197 237.154800415
237.6847991943 238.3527069092 238.8265991211 238.7030944824 238.383605957
238.2359008789 238.0843048096 237.678894043 237.5478973389 238.2357025146
239.0601043701 239.5397949219 239.7803039551 239.7321929932 239.5561065674
239.3657989502 239.1273040771 238.8336029053 238.5001068115 238.0971984863
237.8428039551 238.129699707 238.3502044678 237.928894043 237.3421020508
236.8777008057 236.4821929932 236.1470947266 235.9394989014 235.8992004395
236.0175933838 236.2183990479 236.7720031738 238.0200042725 239.1531982422
239.2474975586 239.150894165 239.6985931396 240.2967987061 240.4528961182
240.4042053223 240.1943054199 240.0561065674 240.3471069336 240.9463043213
242.0565032959 242.9971923828 243.0131988525 242.6654052734 242.1483001709
241.8101959229 242.2198944092 242.7342071533 242.7360992432 242.711807251
243.2519073486 243.4685974121 242.4450073242 241.4447021484 241.9378051758
242.3567962646 241.1849060059 239.9882965088 239.8238067627 240.2890014648
241.266204834 242.5119018555 243.679901123 244.8585968018 246.0007019043
247.129196167 248.25340271 249.2398071289 250.0433959961 250.5812072754
250.866897583 250.6806945801 249.2530975342 248.541595459 250.8560028076
253.7572021484 255.3609924316 256.525604248 257.4934997559 258.2979125977
259.0776062012 259.8732910156 260.8468017578 261.900390625 262.9996948242
263.9104003906 264.433807373 264.7640075684 265.0809936523 265.4601135254
265.9460144043 266.4725952148 267.0014038086 267.5502929688 268.2554016113
269.0848083496 270.0852966309 271.3228149414 272.6817016602 274.512298584
276.8064880371 279.9840087891 284.4345092773 289.4652099609 295.4715881348
300.3230895996 301.6366882324 301.7571105957 301.970489502 302.0422973633
301.9833068848 302.8443908691 306.1040039062 310.3273925781 314.2951965332
318.4285888672 322.5982055664 326.9690856934 331.5685119629 336.2453918457
340.8996887207 345.3511962891 349.4982910156 353.3669128418 357.0215148926
```

```
360.5380859375 364.0517883301 367.4708862305 370.8219909668 373.8793029785
376.3646850586 378.5672912598 380.7048950195 382.7443847656 384.7231140137
386,6458129883 388.5228881836 390.3604125977 392.1662902832 393.9389038086
395.6778869629 397.3829040527 399.0527038574 400.6897888184 402.2966003418
403.8736877441 405.4227905273 406.9437866211 408.4378051758 409.9049072266
411.3456115723 412.7608947754 414.1512145996 415.5180053711 416.8622131348
418.1849975586 419.4877929688 420.771697998 422.037902832 423.2875976562
424.5217895508 425.7414855957 426.9475097656 428.1408996582 429.3223876953
430.4927978516 431.6528930664 432.8034057617 433.9450073242 435.0783996582
436.2041931152 437.3232116699 438.4359130859 439.5429077148 440.6448059082
441.7423095703 442.8356933594 443.9255981445 445.0126037598 446.0971984863
447.1796875 448.2607116699 449.3405151367 450.4195861816 451.4984130859
452.5770874023 453.6560058594 454.7354125977 455.815612793 456.8966064453
457.9786987305 459.0621032715 460.1467895508 461.2327880859 462.3201904297
463.408996582 464.4991149902 465.5903930664 466.6828918457 467.7763977051
468.8709106445 469.9660949707 471.061706543 472.1578063965 473.2539978027
474.350189209 475.4460144043 476.5414123535 477.6359863281 478.7296142578
479.8218994141 480.912689209 482.0015869141 483.0884094238 484.1727905273
485.2546081543 486.333404541 487.4090881348 488.4812927246 489.5498962402
490.6146850586 491.6751098633 492.7318115234 493.7831115723
7.569368839264 10.2792596817 12.97266960144 15.6522397995 18.32445907593
20.98862075806 23.64487075806 26.29339027405 28.93429946899 31.56780052185
34.19400024414 36.81307983398 39.42512130737 42.03030014038 44.62868118286
47.22039031982 49.80543899536 52.38394165039 54.95587921143 57.52130126953
60.08015060425 62.63241958618 65.17800140381 67.71684265137 70.24871063232
72.77351379395 75.29096984863 77.80087280273 80.3028717041 82.79670715332
85.28195953369 87.75826263428 90.22518920898 92.68229675293 95.12914276123
97.56519317627 99.98998260498 102.4029998779 104.8038024902 107.1918029785
109.5665969849 111.927696228 114.274597168 116.6067962646 118.9238967896
121.2255020142 123.5111999512 125.7807006836 128.033493042 130.2693023682
132.4878997803 134.6889953613 136.8722991943 139.0377044678 141.1847991943
143.3135986328 145.4239959717 147.5157928467 149.5890045166 151.6434020996
153.6791992188 155.6961975098 157.6945037842 159.6741943359 161.6352996826
163.5778045654 165.5019073486 167.4075927734 169.2951049805 171.1643981934
173.0155944824 174.8489990234 176.6643066406 178.4618988037 180.2416992188
182.003692627 183.7478027344 185.4741973877 187.1824951172 188.8728027344
190.5446929932 192.1981964111 193.8327026367 195.4483032227 197.0442962646
198.6204986572 200.1763000488 201.7111968994 203.2245941162 204.7158966064
206.1842041016 207.62890625 209.0487060547 210.4429931641 211.8099975586
213.1488037109 214.4573059082 215.7344055176 216.9774932861 218.1851959229
219.354598999 220.4839019775 221.5700073242 222.6107025146 223.6029052734
224.5437927246 225.4306030273 226.2601928711 227.0316925049 227.7424926758
228.3959960938 228.9902954102 229.5440063477 230.0666046143 230.5798950195
231.0950927734 231.6376953125 232.224395752 232.854095459 233.5386962891
234.1795959473 234.7268981934 235.2062988281 235.554901123 235.7265014648
235.6894989014 235.4768066406 235.1611022949 234.7176055908 234.0319061279
```

```
233.1307067871 232.1098022461 231.087600708 230.3489074707 229.6361999512
228.7451019287 227.7610015869 226.6154022217 225.4281005859 224.2093048096
223.0680999756 222.1531982422 221.4786071777 221.1815948486 221.1300048828
221.2174072266 221.4548034668 221.7946014404 222.2140960693 222.6266021729
223.1092987061 223.6878967285 224.1161956787 224.0973968506 224.1307983398
224.7180938721 225.5417938232 226.420501709 227.1436004639 227.4915008545
227.7483062744 228.18699646 228.488494873 228.3621063232 228.1011047363
227.9841003418 227.8977966309 227.7353973389 227.7191009521 228.0615997314
228.4279022217 228.5419006348 228.4801940918 228.2940063477 228.0446929932
227.7700042725 227.4615936279 227.0839996338 226.6575927734 226.1641998291
225.8706054688 226.1416931152 226.4250030518 226.2454071045 225.8912963867
225.533493042 225.2082977295 224.9461975098 224.7646026611 224.68409729
224.6929016113 224.7611999512 225.1020965576 225.9378051758 226.6983947754
226.796295166 226.7339935303 227.0187072754 227.3829956055 227.5641021729
227.749206543 228.1369018555 228.4402008057 228.4568023682 228.4656982422
228.741394043 229.1575927734 229.7731018066 230.288192749 230.4288024902
230.4237060547 230.4308929443 230.4302062988 230.3365936279 230.3692016602
230.992401123 231.31300354 230.603805542 229,7097015381 229.3500976562
229.0975952148 228.6571044922 228.3074951172 228.354095459 228.7877044678
229.6506958008 230.7402038574 231.8135986328 232.8085021973 233.5944976807
234.4817962646 235.7518005371 237.0431976318 237.9808044434 238.5545959473
238.7857055664 238.5688018799 237.713104248 237.6542053223 239.6840057373
242.4541931152 244.5861053467 246.3278961182 247.7536010742 248.9830932617
250.1703033447 251.3455963135 252.5570983887 253.6658935547 254.7046051025
255.6450958252 256.3555908203 257.0333862305 257.7698059082 258.482208252
259.2132873535 259.9811096191 260.7749938965 261.6146850586 262.5250854492
263.5114135742 264.6557006836 265.9880065918 267.4892883301 269.3507080078
271.5715942383 274.6304016113 279.0884094238 284.096496582 289.2995910645
293.3569946289 294.8472900391 295.1942138672 295.395111084 295.4740905762
295.5704040527 296.4136047363 298.9692993164 302.361114502 305.8280029297
309.4460144043 313.0277099609 317.0158996582 321.7803039551 326.7907104492
331.5939025879 336.2467956543 340.6759033203 344.9230041504 348.9663085938
352.8474121094 356.6719055176 360.3684082031 363.9099121094 367.1466064453
369.9039001465 372.3630065918 374.666809082 376.8374938965 378.9248962402
380.9360961914 382.896697998 384.8098144531 386.6875 388.5262145996 390.3265991211
392.0874938965 393.8081054688 395.4910888672 397.1394042969 398.7540893555
400.3374023438 401.8898925781 403.412902832 404.9070129395 406.3732910156
407.8125915527 409.2262878418 410.6153869629 411.9814147949 413.3254089355
414 6489868164 415.9531860352 417.2395019531 418.5087890625 419.7623901367
421.0010986328 422.2260131836 423.4378967285 424.6377868652 425.8262939453
427.0043945312 428.1726989746 429.3320007324 430.4829101562 431.6261901855
432.762298584 433.8920898438 435.0161132812 436.1347961426 437.2488098145
438.3586120605 439.4649047852 440.5679931641 441.6684875488 442.7666931152
443.8631896973 444.958404541 446.0526123047 447.1462097168 448.2395019531
449.3327941895 450.4263916016 451.5203857422 452.6151123047 453.7105102539
454.8068847656 455.9043884277 457.0028991699 458.1025085449 459.2031860352
```

```
460.304901123 461.4075927734 462.5112915039 463.6156005859 464.7206115723
465.8261108398 466.9317932129 468.0375976562 469.1433105469 470.2488098145
471.3536987305 472.4577941895 473.5610046387 474.6629943848 475.7633972168
476.8620910645 477.9585876465 479.0530090332 480.1448059082 481.2337036133
482.3194885254 483.4020080566 484.4807128906 485.5556945801 486.6268005371
487.6936950684 488.753692627 489.8051147461
5.948663234711 8.627582550049 11.30140018463 13.96500015259 16.62030029297
19.26754951477 21.90683937073 24.5383605957 27.16220092773 29.77857017517
32.38751983643 34.9892616272 37.5838394165 40.17142868042 42.75204086304
45.32582855225 47.89276885986 50.4529914856 53.0064201355 55.55311965942
58.09299850464 60.62609100342 63.1522102356 65.67133331299 68.18321228027
70.68775939941 73.18466186523 75.67372131348 78.15458679199 80.62698364258
83.09046173096 85.54469299316 87.98921203613 90.42357635498 92.84731292725
95.2599029541 97.66087341309 100.049697876 102.4259033203 104.7888031006
107.1380996704 109.473197937 111.7936019897 114.0988998413 116.3884963989
118.6620025635 120.9189987183 123.158996582 125.3817977905 127.5868988037
129,7738952637 131.9427032471 134.0928955078 136.2241973877 138.3365020752
140.4295043945 142.5030975342 144.5570983887 146.591506958 148.6060028076
150.6007995605 152.5758056641 154.5308990479 156.4662017822 158.3816070557
160.2774047852 162.1533966064 164.0099029541 165.8468933105 167.6645050049
169.4627075195 171.2418060303 173.0016021729 174.742401123 176.4640960693
178.1667938232 179.8502960205 181.5146942139 183.1598968506 184.7857055664
186.3919067383 187.9783935547 189.5447998047 191.0908966064 192.6161956787
194.1204986572 195.6029968262 197.0637054443 198.5014038086 199.9161071777
201.3065948486 202.6723937988 204.0121002197 205.3251953125 206.6098022461
207.8652038574 209.0888977051 210.2799987793 211.4355926514 212.554397583
213.6329040527 214.6696929932 215.6609954834 216.6047058105 217.4969024658
218.3350067139 219.1154022217 219.8350067139 220.4920959473 221.0834960938
221.6123962402 222.074798584 222.4900054932 222.8625030518 223.2198028564
223.5646057129 223.9394073486 224.3544006348 224.8356018066 225.3874969482
225.954498291 226.4517974854 226.8032989502 226.9107055664 226.8482971191
226.7404937744 226.3972015381 225.7725982666 224.9519958496 224.1172027588
223.1972961426 222.0646972656 220.9824066162 220.3502044678 219.887802124
219.6201019287 219.1396026611 217.633605957 215.9315032959 214.4494934082
213.0953979492 212.042098999 211.2574005127 210.8807983398 210.838394165
211.0034942627 211.3533935547 211.8040008545 212.349105835 212.8992004395
213.5444030762 214.3522949219 214.9821014404 214.9595947266 214.8276062012
215.0464935303 215.5346984863 216.5802001953 217.5457000732 217.7875976562
217.8188934326 218.0341949463 218.1815032959 218.1156005859 218.0030059814
217.9586029053 217.978302002 218.0890960693 218.1730957031 218.1188049316
217.9611053467 217.7117004395 217.416305542 217.1726074219 216.9058990479
216.5599975586 216.1714019775 215.6737976074 215.1589050293 214.6067047119
214.2519073486 214.462097168 214.779800415 214.8670043945 214.8356018066
214.6349945068 214.3880004883 214.182800293 214.0027008057 213.8542938232
213.7463989258 213.6634063721 213.691696167 213.9219970703 214.1286010742
214.1580047607 214.1479034424 214.1539001465 214.2276000977 214.3155975342
```

```
214.5924072266 215.4781036377 216.1929931641 215.9024963379 215.3473052979
214.7960968018 214.7035980225 215.9165039062 217.3240966797 218.1755981445
218.5404968262 218.141494751 217.5108032227 217.1734924316 217.1842956543
217.8262023926 218.4279937744 218.3067932129 217.7335968018 216.629196167
215.7597961426 216.1222991943 216.8213043213 217.2315979004 217.7480010986
218.5059967041 219.3919067383 220.3338012695 221.1952972412 221.7158050537
222.3964996338 223.7680053711 225.1945037842 226.1154022217 226.6880950928
226.9826049805 227.1363067627 227.3840026855 228.1472930908 229.6875 231.7525024414
233.9145965576 236.00050354 237.837600708 239.4799957275 241.0388946533
242.483001709.243.8899993896.245.1555023193.246.3249969482.247.3986053467
248.3123016357 249.2440948486 250.3435974121 251.4528045654 252.5108032227
253.5738067627 254.6557006836 255.7713928223 256.9361877441 258.1704101562
259.5516052246 261.0835876465 262.745513916 264.6875 266.7579040527 269.5649108887
273.8757019043 278.5014953613 282.6362915039 285.9027099609 287.8181152344
288.8380126953 289.2809143066 289.5573120117 290.0851135254 291.0979919434
292.9655151367 295.4407043457 298.2973937988 301.433013916 304.4334106445
307.9836120605 312.7510986328 317.9099121094 322.7557983398 327.5014038086
332.099395752 336.566986084 340.9189147949 345.120300293 349.2478942871
353.1742858887 356.8670043945 360.2663879395 363.308013916 366.0592956543
368.5549926758 370.8612060547 373.0600891113 375.1625976562 377.2078857422
379.1979980469 381.1478881836 383.0534973145 384.9155883789 386.7331848145
388.5057067871 390.2359008789 391.9274902344 393.5813903809 395.2009887695
396,7867126465 398.341003418 399.8642883301 401.3583984375 402.8241882324
404.2633972168 405.6773071289 407.0672912598 408.4348144531 409.7811889648
411.1079101562 412.4161987305 413.7070922852 414.9818115234 416.2414855957
417.4867858887 418.7189941406 419.9388122559 421.1470031738 422.3445129395
423.5321044922 424.7103881836 425.8800964355 427.0419006348 428.1965026855
429.3443908691 430.4863891602 431.6228027344 432.7543945312 433.8815917969
435.0050048828 436.125 437.2421875 438.3569030762 439.4696044922 440.5808105469
441.6907043457 442.7998046875 443.908203125 445.0163879395 446.1245117188
447.2327880859 448.3414916992 449.4508056641 450.5606079102 451.6712036133
452.7825012207 453.8945922852 455.0075073242 456.1211853027 457.2355957031
458.3504943848 459.4659118652 460.5816040039 461.6975097656 462.8135070801
463.9292907715 465.0445861816 466.1594848633 467.2735900879 468.3866882324
469.4985046387 470.6090087891 471.717590332 472.8243103027 473.9288024902
475.0307922363 476.1300048828 477.2261962891 478.3190002441 479.4083862305
480.4938964844 481.5752868652 482.6527099609 483.7253112793 484.7937011719
485.8565979004
4.322766780853 6.998597145081 9.65795135498 12.30358028412 14.94186019897
17.57209014893 20.1943397522 22.80879974365 25.41554069519 28.01473045349
30.6064491272 33.19086074829 35.76802062988 38.33805084229 40.90098953247
43.45695114136 46.00590896606 48.54795074463 51.08301925659 53.61117172241
56.13227844238 58.64635848999 61.15324020386 63.65288162231 66.14502716064
68.62957000732 71.10620117188 73.57469940186 76.03472137451 78.48596954346
80.9280166626 83.360496521 85.78295135498 88.19492340088 90.59590911865
92.98542022705 95.36295318604 97.72794342041 100.0799026489 102.4181976318
```

```
104,7425003052 107.0520019531 109.3463973999 111.6250991821 113.8877029419
116.1335983276 118.3622970581 120.5735015869 122.7667007446 124.9415969849
127.0977020264 129.2348022461 131.3524017334 133.4503936768 135.5283966064
137.5863037109 139.6237030029 141.6405944824 143.6369018555 145.6123046875
147.5668029785 149.50050354 151.4131011963 153.3047943115 155.1755065918
157,0252990723 158.8542022705 160.6622924805 162.4497070312 164.2164001465
165.962600708 167.6884002686 169.3937072754 171.078704834 172.7433013916
174.3876953125 176.0117034912 177.6154022217 179.1985015869 180.7611999512
182.3029937744 183.8238983154 185.3233947754 186.8014984131 188.257598877
189.6914978027 191.1026000977 192.4907073975 193.8547973633 195.1947937012
196.5095977783 197.7987060547 199.0608062744 200.2953033447 201.50050354
202.6753997803 203.8177947998 204.9264068604 205.9985046387 207.0323028564
208.0247039795 208.9734954834 209.8751983643 210.7270050049 211.525100708
212.2664031982 212.9468994141 213.5630950928 214.1123962402 214.5919036865
215.0014038086 215.337600708 215.6130981445 215.8334960938 216.0187988281
216.1768951416 216.3448944092 216.5377044678 216.8027038574 217.1683959961
217.6309967041 218.2342987061 218.5655975342 218.1128997803 217.561706543
217.6045074463 217.4120025635 216.4069976807 215.0755004883 213.7552032471
212.5677032471 211.5558013916 210.7575073242 210.5142974854 210.4792022705
210.4483032227 210.0682983398 208.68409729 206.9403991699 205.203994751
203.591506958 202.4295959473 201.5937042236 201.1938018799 201.2075042725
201.4589996338 201.8955993652 202.4765930176 203.1195983887 203.7272949219
204.3397064209 204.8746948242 205.212600708 205.1018981934 204.8578033447
204.9145050049 205.2514038086 206.0666046143 206.9273986816 207.3592071533
207.5789031982 207.8531951904 208.0715026855 208.1036987305 208.0635070801
207.9445953369 207.8466033936 207.8242034912 207.711807251 207.5328063965
207.2503051758 206.9486999512 206.6938018799 206.470993042 206.2062072754
205.8379974365 205.3928985596 204.8195037842 204.2561035156 203.7557983398
203.4488067627 203.5973052979 203.9109039307 204.1340026855 204.2947998047
204.2507019043 204.0904998779 203.904800415 203.6867980957 203.4588928223
203.2236022949 202.9983978271 202.7532043457 202.5279998779 202.2395019531
201.7230072021 201.3336029053 201.3939056396 201.5279998779 201.3816986084
201.4467926025 202.1291046143 202.7113037109 202.5534057617 202.1607971191
201.9810943604 202.3128051758 203.4134063721 204.7252044678 205.5937042236
205.8733062744 205.4476928711 204.620300293 203.6549072266 203.2897949219
204.3609924316 205.7061004639 206.2182006836 206.1226959229 205.4049987793
204.8527984619 205.18359375 205.8923034668 206.4476928711 206.9824981689
207.711807251 208.5449981689 209.4586029053 210.3278961182 210.9940948486
211.7861022949 212.9613037109 214.1681060791 215.0182952881 215.6181030273
216.0066070557 216.4723968506 217.1593017578 218.1625976562 219.7476959229
221.6638946533 223.8099975586 226.0740966797 228.1398925781 230.0650939941
231.8681030273 233.5440979004 235.1222991943 236.5742034912 237.9217987061
239.2028961182 240.4187011719 241.6784057617 243.074005127 244.4958953857
245.8766021729 247.2545928955 248.6390991211 250.0503997803 251.492401123
253.0001068115 254.6408996582 256.3948974609 258.282409668 260.3680114746
262.6189880371 265.4088134766 269.1939086914 273.125793457 276.6845092773
```

```
279.6539001465 281.5208129883 282.7466125488 283.4601135254 283.9902038574
284.7558898926 285,7828063965 287.3517150879 289.3259887695 291,7443847656
294.5166015625 297.3851928711 300.7969055176 305.1311035156 309.8843994141
314.5678100586 319.250213623 323.8698120117 328.459197998 333.0021057129
337.4602050781 341.8442077637 346.0156860352 349.9092102051 353.5223083496
356.7716064453 359.7314147949 362.3982849121 364.8333129883 367.1408996582
369.338104248 371.4685974121 373.5362854004 375.5581970215 377.530090332
379.453704834 381.3280944824 383.1527099609 384.9309997559 386.666595459
388.3612976074 390.0184936523 391.6394042969 393.2265930176 394.7810974121
396.304901123 397.799407959 399.2662963867 400.7067871094 402.1229858398
403.5158996582 404.887298584 406.2383117676 407.5704956055 408.8847045898
410.1824951172 411.4645996094 412.732208252 413.986114502 415.2273864746
416.4566955566 417.674987793 418.8830871582 420.0816955566 421.2713928223
422.452911377 423.6270141602 424.7941894531 425.9551086426 427.1102905273
428.2603149414 429.4057922363 430.5469970703 431.6848144531 432.8193054199
433.9512023926 435.0808105469 436.2084960938 437.3346862793 438.4598083496
439.5840148926 440.707611084 441.8306884766 442.9537963867 444.0769042969
445.2002868652 446.3239135742 447.4479064941 448.5722961426 449.6972045898
450.8226928711 451.9484863281 453.0747070312 454.2012023926 455.327911377
456.4545898438 457.5810852051 458.7073974609 459.8333129883 460.9585876465
462.0830078125 463.2063903809 464.3284912109 465.4491882324 466.5682067871
467.6852111816 468.8001098633 469.9125061035 471.0223083496 472.1289978027
473.2325134277 474.332611084 475.428894043 476.5210876465 477.6091918945
478.6929016113 479.7721862793 480.8440856934 481.9068908691
2,754304885864 5,398853778839 8,038334846497 10,66773986816 13,28888988495
15.90202045441 18.50716018677 21.10450935364 23.69411087036 26.27611923218
28.85061073303 31.41772079468 33.97748184204 36.53004074097 39.07537078857
41.61360931396 44.14469146729 46.66870117188 49.18556976318 51.69533920288
54.19786834717 56.69316864014 59.18104171753 61.66143035889 64.13410186768
66.59892272949 69.05555725098 71.50380706787 73.94331359863 76.3737411499
78,79469299316 81,2057723999 83,60650634766 85,99648284912 88,37510681152
90.74194335938 93.09641265869 95.43800354004 97.76614379883 100.0802993774
102.3798980713 104.6643981934 106.9332962036 109.1858978271 111.4218978882
113.6407012939 115.841796875 118.024597168 120.1889038086 122.3340988159
124.4598999023 126.5658035278 128.6515045166 130.7167053223 132.7610931396
134.7843933105 136.7864074707 138.7669067383 140.7257995605 142.6627960205
144.5778045654 146.4707946777 148.341796875 150.1905975342 152.0173950195
153.8220062256 155.604598999 157.3652038574 159.1038970947 160.8208007812
162.5157928467 164.1891937256 165.8408966064 167.471206665 169.0798034668
170.6670074463 172.2326049805 173.7765960693 175.2989959717 176.7996063232
178.2781982422 179.7348022461 181.1688995361 182.5803070068 183.9687042236
185,3338012695 186.6748962402 187,9920959473 189,2843017578 190,5514984131
191.7924957275 193.0072021484 194.1940002441 195.3526000977 196.4810028076
197.5785980225 198.6428070068 199.6726989746 200.6649932861 201.6184997559
202.5290985107 203.3952026367 204.2122955322 204.978302002 205.6882019043
206.3394012451 206.9268035889 207.4472045898 207.8963012695 208.2714996338
```

208.570098877 208.788192749 208.9322967529 209.0050964355 209.0220031738 208.9866943359 208.9402008057 208.8786010742 208.891494751 209.0146942139 209.2480926514 209.8341064453 210.0238037109 208.9615020752 207.841506958 207.9190979004 207.9243927002 206.7592926025 205.1540985107 203.5009002686 201.9967041016 201.0518035889 200.7010955811 201.116897583 201.7378997803 202.0130004883 201.745803833 200.5213928223 198.7328033447 196.6006011963 194.646697998 193.4501953125 192.7731933594 192.4828033447 192.4980926514 192.7350006104 193.2227935791 193.9358978271 194.7198944092 195.3735961914 195.8249053955 195.9143981934 195.7223052979 195.2971954346 194.9100036621 194.8988952637 195.1669006348 195.7062072754 196.3428039551 196.9485015869 197.5092010498 198.0119018555 198.4058990479 198.5816955566 198.567199707 198.3193054199 197.9362945557 197.5478057861 197.1786956787 196.9951019287 196.8395996094 196.6649932861 196.5117950439 196.350402832 196.1571960449 195.8195037842 195.3383026123 194.7015991211 194.0558013916 193.554397583 193.3247070312 193.466796875 193.8173980713 194.1464996338 194.3917999268 194.4378967285 194.3302001953 194.1448059082 193.8672943115 193.5558929443 193.1858978271 192.8175048828 192.3549957275 191.7835998535 191.0872039795 190.0673065186 189.2781066895 189.3820953369 189.6255950928 189.2931060791 189.0437011719 189.3217010498 189.6475982666 189.6732940674 189.7386016846 190.2565002441 191.0348968506 191.8231048584 192.5977020264 193.1264953613 193.2337036133 192.9613952637 192.283203125 191.0289001465 190.4167938232 191.866394043 193.7621002197 194.7220001221 195.2021026611 195.1903991699 195.1044006348 195.2761993408 195.6358032227 196.1051025391 196.6457061768 197.3840026855 198.2133026123 199.1589050293 200.1479949951 201.1190948486 202.0852966309 203.0133972168 203.8766021729 204.5955963135 205.2368927002 205.7855987549 206.4530029297 207.3318939209 208.4925994873 210.1448974609 212.0847015381 214.2413024902 216.5229034424 218.6925048828 220.783493042 222.7552947998 224.6027069092 226.3529052734 227.9895019531 229.5505065918 231.0724945068 232.608505249 234.1941986084 235.8771972656 237.5901947021 239.2957000732 241.0010070801 242.6775970459 244.3681945801 246.0796051025 247.853302002 249.7521972656 251.7808990479 253.9441986084 256.2369995117 258.6931152344 261.3884887695 264.554107666 267.8030090332 270.983001709 273.7611083984 275.5899047852 276.9216918945 277.8756103516 278.674987793 279.6329956055 280.7202148438 282.1336975098 283.8565063477 285.983795166 288.5159912109 291.350402832 294.6488037109 298.445892334 302.6216125488 306.9902954102 311.5060119629 316.0382995605 320.6307067871 325.2596130371 329.8622131348 334.457611084 338.879699707 343.0401916504 346.8837890625 350.3167114258 353.4092102051 356.201385498 358.762298584 361.1818847656 363.4749145508 365.6922912598 367.8363037109 369.9291992188 371.9656982422 373.949798584 375.8800048828 377.7568054199 379.5833129883 381.3638916016 383.1000976562 384.796295166 386.4536132812 388.0754089355 389.662689209 391.2182006836 392.7431030273 394.2395019531 395.7088012695 397.1528930664 398.5730895996 399.9711914062 401.3482971191 402.7059936523 404.0452880859 405.3674926758 406.6737060547 407.9649047852 409.2420043945 410.5061035156 411.7579040527 412.9984130859 414.2282104492 415.4482116699 416.6590881348 417.8615112305 419.0559997559 420.2434082031 421.4242858887 422.5989990234

```
423.7684020996 424.932800293 426.0928039551 427.2489013672 428.4016113281
429.5512084961 430.6983032227 431.8432006836 432.9862060547 434.1278076172
435.2680969238 436.4075012207 437.5461120605 438.6842956543 439.8222045898
440.9599914551 442.0976867676 443.2355041504 444.3734130859 445.5114135742
446.649597168 447.7878112793 448.9260864258 450.0643920898 451.2025146484
452.3403015137 453.4776916504 454.6145019531 455.7506103516 456.8858032227
458.0198974609 459.1527099609 460.2840881348 461.4136962891 462.5414123535
463.6669006348 464.7900085449 465.9104919434 467.0280151367 468.1423950195
469.2532958984 470.3605957031 471.4638977051 472.5629882812 473.6577148438
474.7479858398 475.8330993652 476.9137878418 477.988494873
1.180408000946 3.821470022202 6.446179866791 9.057383537292 11.66133022308
14.25726985931 16.84526062012 19.42543983459 21.99788093567 24.56270980835
27.1199798584 29.66982078552 32.21224975586 34.74737930298 37.27521133423
39.79581832886 42.3091583252 44.81529998779 47.31414031982 49.80570983887
52.28987884521 54.7666015625 57.23571014404 59.6971206665 62.15058898926
64.59596252441 67.0329208374 69.46124267578 71.88053894043 74.29051971436
76.69072723389 79.0807800293 81.46019744873 83.82852935791 86.18522644043
88.52977752686 90.86163330078 93.18023681641 95.48504638672 97.77546691895
100.0509033203 102.310798645 104.5546035767 106.7817993164 108.9916992188
111.1838989258 113.3578033447 115.5129013062 117.6488037109 119.7649002075
121.8609008789 123.9363021851 125.9906997681 128.0238037109 130.0352020264
132.0247039795 133.991897583 135.936706543 137.858795166 139.758102417
141.6343994141 143.4875946045 145.3175964355 147.12449646 148.9080047607
150,6683959961 152,4055023193 154.1195068359 155,8103027344 157,4781951904
159.1230010986 160.7449951172 162.3441009521 163.920501709 165.4741973877
167.0052032471 168.5135040283 169.9989929199 171.4617004395 172.9015045166
174.3182067871 175.7117004395 177.0814971924 178.4277038574 179.7498016357
181.0475006104 182.3202972412 183.5682067871 184.7902984619 185.9864959717
187.1560058594 188.2982940674 189.4122009277 190.4974060059 191.5520019531
192.575302124 193.5650024414 194.5198059082 195.436706543 196.3139953613
197.1479949951 197.9364929199 198.6750946045 199.3610992432 199.9898071289
200.5576019287 201.0596923828 201.4922027588 201.8495941162 202.1273040771
202.3229064941 202.43359375 202.4559020996 202.3880004883 202.2359008789
202.0068054199 201.7236938477 201.3950042725 201.1036071777 200.8921051025
200.7415008545 200.7554016113 200.3191986084 198.8182983398 197.3294067383
196.8704986572 196.6452941895 196.0713043213 195.0731964111 193.4886932373
191.8999938965 190.7472991943 190.5885925293 192.163192749 194.0027008057
194.9550018311 195.0316009521 193.8092041016 191.6755065918 188.6260070801
185.9273071289 185.1230926514 185.0841064453 184.9402008057 184.8771972656
184.9008026123 185.2590942383 186.2205047607 187.275604248 187.9571990967
188.2299957275 187.9853973389 187.3058013916 186.1147003174 185.1708068848
185.2312927246 185.6596069336 186.0278930664 186.5003051758 187.132598877
187.8934020996 188.707901001 189.3760986328 189.6743011475 189.6492004395
189.2935028076 188.6381988525 187.699005127 186.9658050537 187.0178985596
187.233795166 187.0574951172 186.8580932617 186.8824005127 186.8997039795
186.6887969971 186.2333068848 185.4824981689 184.6533966064 183.9125061035
```

```
183.5623931885 183.9647064209 184.6112976074 185.0220947266 185.2720947266
185.3166046143 185.1970062256 184.9716033936 184.6392974854 184.2416992188
183.7684020996 183.2424926758 182.6027984619 181.8348999023 180.953704834
179.9217071533 179.132598877 178.9743041992 178.9848022461 178.725402832
178.5041046143 178.5809020996 178.7890014648 178.887802124 179.1580047607
179.713394165 180.3218994141 180.849105835 181.2678985596 181.529296875
181.6204071045 181.5310974121 181.2250061035 180.6506958008 180.6072998047
181.8786010742 183.5283966064 184.6076965332 185.349395752 185.6755065918
185.7953948975 185.9438018799 186.1443023682 186.5063018799 187.0191040039
187.7041015625 188.5245056152 189.5063934326 190.629699707 191.853302002
192.9546966553 193.7187957764 194.3229980469 194.9199981689 195.5608062744
196.2254943848 197.0364074707 198.0711975098 199.3609008789 201.0231933594
202.9387054443 205.0787963867 207.3470001221 209.5805053711 211.7779998779
213.8598937988 215.8471984863 217.7427978516 219.554901123 221.2817993164
223.0084075928 224.811706543 226.6965026855 228.7077941895 230.7545013428
232,7893066406 234.8110961914 236.7521057129 238.6842041016 240.6284942627
242.6311950684 244.7731933594 247.0915985107 249.6593017578 252.2434997559
254.5946044922 256.9507141113 259.6803894043 262.486114502 265.2781066895
267.8313903809 269.7450866699 271.2846984863 272.512512207 273.5965881348
274.7340087891 275.912109375 277.275390625 278.8670043945 280.8068847656
283.128112793 285.7937927246 288.8182067871 292.2640991211 296.0280151367
300.0614929199 304.3241882324 308.6781921387 313.1726989746 317.7632141113
322.4140930176 327.1358032227 331.787902832 336.3017883301 340.4725036621
344.0033874512 347.1300048828 350.0140991211 352.6848144531 355.2048950195
357.5921936035 359.8915100098 362.1099853516 364.2708129883 366.3700866699
368.4125061035 370.3974914551 372.3255004883 374.2001953125 376.025604248
377.804107666 379.5398864746 381.2348937988 382.8923950195 384.5140991211
386.1026916504 387.6596069336 389.1871032715 390.686706543 392.1604003906
393.6094970703 395.0358886719 396.440612793 397.8254089355 399.191192627
400.5394897461 401.87109375 403.187286377 404.4890136719 405.7771911621
407.0527038574 408.3164978027 409.5692138672 410.8117980957 412.0447998047
413.2690124512 414.4849853516 415.6936035156 416.895111084 418.0903930664
419.2797851562 420.4639892578 421.6434020996 422.8186035156 423.9899902344
425.1581115723 426.3232116699 427.4856872559 428.6460876465 429.8045959473
430.9614868164 432.1170959473 433.2716064453 434.4254150391 435.5783996582
436.7309875488 437.8830871582 439.0349121094 440.1864929199 441.337890625
442.4890136719 443.6398925781 444.7904052734 445.940612793 447.0903015137
448.2394104004 449.3877868652 450.5353088379 451.6817932129 452.8270874023
453.9708862305 455.1133117676 456.25390625 457.3926086426 458.5291137695
459.6630859375 460.7945861816 461.9230957031 463.048614502 464.1706848145
465.2890930176 466.4035949707 467.5140075684 468.6200866699 469.721496582
470.8182983398 471.9104003906 472.9943847656 474.0687866211
-0.33685401082\ 2.272783994675\ 4.877422809601\ 7.472185134888\ 10.05881977081
12.63751983643 15.2082901001 17.77128982544 20.32654953003 22.87420082092
25.414270401 27.94687080383 30.47201919556 32.989818573 35.50022888184
38.0033416748 40.49906921387 42.98749160767 45.4684715271 47.94203948975
```

```
50.40803909302 52.86642837524 55.31702041626 57.75973892212 60.19427871704
62.6205291748 65.03811645508 67.4468536377 69.84631347656 72.23619842529
74.61605072021 76.98548126221 79.34397888184 81.69109344482 84.02628326416
86.34899902344 88.65869903564 90.9548034668 93.2367401123 95.50389862061
97.75570678711 99.99153137207 102.2108001709 104.4130020142 106.5973968506
108.7634963989 110.9108963013 113.0388031006 115.1467971802 117.2344970703
119.3013000488 121.3467025757 123.3704986572 125.3721008301 127.3511962891
129.3074951172 131.2406005859 133.1504058838 135.0364990234 136.8988037109
138,7371063232 140.5513000488 142.3412017822 144.1067962646 145.8480072021
147.5648956299 149.2574005127 150.9255065918 152.5693969727 154.1891021729
155.7846984863 157.3562011719 158.9037017822 160.4272003174 161.9268951416
163.4028015137 164.8547973633 166.2828979492 167.68699646 169.067199707
170.4230041504 171.7545928955 173.0614929199 174.3437042236 175.600692749
176.8325042725 178.0384979248 179.2185974121 180.3721923828 181.499206543
182.5988006592 183.6708984375 184.7140960693 185.728302002 186.7117004395
187.6638946533 188.5821075439 189.4656982422 190.3110046387 191.116897583
191.8791046143 192.5955963135 193.2613983154 193.8740997314 194.4279022217
194.9196929932 195.3437042236 195.696395874 195.9705963135 196.1613006592
196.2624053955 196.275894165 196.1871032715 195.9960021973 195.696395874
195.3016052246 194.8079986572 194.237701416 193.6107025146 192.9944000244
192.3560943604 191.7086029053 190.7698974609 189.096206665 187.4420928955
186.4761047363 185.9188995361 185.8849945068 185.6519012451 184.3847045898
183.0140991211 181.8659057617 181.8668060303 184.3630065918 187.3249053955
189.0579071045 189.5195007324 188.2886962891 185.7559967041 181.9508056641
178.7062072754 178.2555999756 178.7055053711 178.5760955811 178.4611968994
178.3168029785 178.512298584 179.6371002197 180.8267974854 181.4279937744
181.5249023438 181.0102996826 179.9667053223 178.1430969238 176.6237030029
176.6678009033 177.18359375 177.3936004639 177.7333068848 178.3842010498
179.2232971191 180.2259979248 181.075302124 181.4062957764 181.3264007568
180.8652954102 180.0276947021 178.717300415 177.7035064697 178.0260009766
178.5762023926 178.408706665 178.2102966309 178.3793945312 178.5437927246
178.4107971191 177.9815979004 177.195098877 176.283493042 175.3871002197
174.9335021973 175.492401123 176.3114929199 176.6721954346 176.8188018799
176.8029937744 176.6197052002 176.3516998291 175.9635925293 175.5066986084
174.9447937012 174.2987976074 173.537902832 172.6674041748 171.7543029785
170,8694000244 170.1558990479 169.7239074707 169.4738006592 169.3166046143
169.2433929443 169.2640075684 169.3946075439 169.5798034668 169.8744049072
170.2386932373\ 170.5579986572\ 170.7893981934\ 170.8867034912\ 170.883605957
170.928604126 171.1118011475 171.4232025146 171.8560943604 172.5323028564
173.5762939453 174.7628936768 175.7545928955 176.5581970215 177.0146026611
177.2384033203 177.3125 177.3748931885 177.6204986572 178.0158996582 178.6454925537
179.4570007324 180.4934997559 181.6981048584 183.0718994141 184.2794036865
184.9373931885 185.4066009521 185.9575958252 186.5930023193 187.3226013184
188.2261047363 189.3580932617 190.7182006836 192.3713989258 194.2619934082
196.3766937256 198.6291046143 200.8843994141 203.1248016357 205.2653961182
207.3336029053 209.3341064453 211.279006958 213.1446075439 215.0397949219
```

```
217.0724945068 219.2252044678 221.5393981934 223.93359375 226.3255004883
228.6472015381 230.8119049072 232.9149017334 235.0451049805 237.258605957
239.6190948486 242.1614990234 245.0375976562 247.8155975342 250.0213012695
252.1011047363 254.5733032227 257.1070861816 259.6448974609 262.0556945801
264.0770874023 265.8573913574 267.3366088867 268.673614502 269.9859008789
271,297088623 272.7329101562 274.3147888184 276.1499023438 278.2721862793
280.6893005371 283.4448852539 286.5638122559 289.9995117188 293.7325134277
297.7171020508 301.841003418 306.1402893066 310.5559082031 315.1547851562
319.9574890137 324.8107910156 329.6408081055 334.0827026367 337.7001037598
340.8644104004 343.8479003906 346.6115112305 349.225189209 351.6991882324
354.0769958496 356.3655090332 358.591796875 360.7515869141 362.8507080078
364.8883972168 366.8667907715 368.7889099121 370.6592102051 372.4800109863
374.2561035156 375.9892883301 377.6836853027 379.3407897949 380.9637145996
382.5539855957 384.1141052246 385.6453857422 387.1500854492 388.629486084
390.0856018066 391.5192871094 392.9325866699 394.3262023926 395.7018127441
397.0602111816 398.4025878906 399.7300109863 401.0434875488 402.3439025879
403.6319885254 404.9086914062 406.1748046875 407.4309082031 408.6778869629
409.9162902832 411.1467895508 412.3699951172 413.5863952637 414.7966003418
416.0013122559 417.2007141113 418.3955993652 419.5863037109 420.7732849121
421.9569091797 423.1376037598 424.3157043457 425.491607666 426.6654968262
427.8377075195 429.0085144043 430.1781005859 431.3465881348 432.5141906738
433.6810913086 434.8471984863 436.0126953125 437.1776123047 438.3418884277
439.5056152344 440.6686096191 441.8309020996 442.9923095703 444.1528015137
445.312286377 446.4706115723 447.6275939941 448.7831115723 449.9368896484
451.0888977051 452.2388000488 453.3865966797 454.5320129395 455.6745910645
456.8145141602 457.9512023926 459.0845947266 460.2143859863 461.3403930664
462.4621887207 463.5798034668 464.6928100586 465.800994873 466.904510498
468.0022888184 469.0956115723 470.1824951172
-1.85974001884 .7459689974785 3.335552930832 5.911951065063 8.481226921082
11.04261016846 13.59613990784 16.14192008972 18.68000030518 21.21047973633
23.73336982727 26.24879074097 28.75672912598 31.2572593689 33.75035858154
36.23608016968 38.71435928345 41.18519973755 43.64850997925 46.10427856445
48.55234146118 50.99264907837 53.42499923706 55.84926986694 58.26522064209
60.67264175415 63.07122039795 65.46070861816 67.84069824219 70.21087646484
72.57077026367 74.91998291016 77.25798797607 79.58434295654 81.89845275879
84,19980621338 86,48782348633 88,76190948486 91,02146911621 93,2658996582
95.4945602417 97.70684814453 99.90215301514 102.0798034668 104.2393035889
106.3799972534 108.5012969971 110.6026000977 112.6834030151 114.7432022095
116.78150177 118.7976989746 120.7913970947 122.7621994019 124.7097015381
126.6334991455 128.533203125 130.408706665 132.2595977783 134.0856018066
135.8865966797\ 137.6625061035\ 139.4131011963\ 141.1381988525\ 142.8379058838
144.5121002197 146.1607971191 147.783996582 149.3818054199 150.9542999268
152 5014038086 154.0234069824 155.5202026367 156.991897583 158.4385986328
159.8603057861 161.2570037842 162.6287994385 163.975402832 165.2969055176
166.5930938721 167.8639984131 169.1091003418 170.3285064697 171.5218963623
172.6889038086 173.829498291 174.9432983398 176.0299987793 177.0894927979
```

```
178.1212005615 179.1248016357 180.0995941162 181.0453033447 181.9602050781
182.8439941406 183.6943969727 184.5102996826 185.2884979248 186.0276031494
186.7232971191 187.3733062744 187.9727020264 188.5182952881 189.004699707
189.4277038574 189.7816009521 190.0619049072 190.2628936768 190.3804931641
190.4039001465 190.3255004883 190.1396026611 189.8502960205 189.4425048828
188.9221954346 188.2655029297 187.4781951904 186.5265045166 185.3856048584
184.2503051758 183.4062042236 182.5155944824 181.1692962646 179.8247070312
178.8222961426 178.1967926025 178.0157928467 177.8513946533 177.0930023193
176.3052062988 175.8618011475 176.4669952393 178.9136962891 181.9846038818
184.7066040039 185.9405059814 184.3047027588 181.2061004639 177.7178039551
174.8775024414 173.9866027832 173.9243927002 173.7422027588 173.6313934326
173.5771942139 173.8329925537 174.721496582 175.62109375 176.0010070801
175.9010925293 175.216796875 174.0401000977 172.2841033936 170.7725982666
170.3609924316 170.4317932129 170.529296875 170.8312988281 171.4436035156
172.2400970459 173.0731964111 173.74949646 173.9842987061 173.8334960938
173.2743988037 172.4029998779 171.3050994873 170.5375061035 170.7447052002
171.1842041016 171.2525024414 171.2702026367 171.3594970703 171.4051055908
171.196105957 170.7382965088 170.0975952148 169.3704986572 168.6938934326
168.3558044434 168.6009979248 169.0177001953 169.1457061768 169.0834960938
168.9219970703 168.6613006592 168.328994751 167.9069976807 167.4073944092
166.8088989258 166.1071014404 165.3029937744 164.3899993896 163.4667053223
162.5749053955 161.8188934326 161.3692016602 161.1098937988 160.9756011963
160.9485015869 160.9915008545 161.1101074219 161.3249969482 161.5890045166
161.8545074463 162.0126037598 162.0144042969 161.8363952637 161.3722991943
161.2142944336 161.8970031738 162.9949035645 164.0764007568 165.1405944824
166.2689056396 167.3220977783 168.2377929688 169.0095977783 169.4232025146
169.5727996826 169.491897583 169.3775939941 169.4172973633 169.6425933838
170.2035980225 171.0045928955 172.0561065674 173.2895050049 174.5960998535
175,741897583 176,4714050293 177,0252075195 177,5960998535 178,2501068115
179.0428009033 180.0059051514 181.18699646 182.5661010742 184.1755065918
186.0196075439 188.1333007812 190.3934936523 192.6546020508 194.9002990723
197.0563049316 199.1488952637 201.1667938232 203.1625061035 205.1363067627
207.1806030273 209.3983001709 211.7763977051 214.3444061279 217.0605926514
219.8887023926 222.5746002197 224.8321075439 226.9676055908 229.2407073975
231.6210021973 234.1338043213 236.7852935791 239.6056976318 242.3083953857
244.6150054932 246.787399292 249.1708068848 251.6054992676 254.0635986328
256.453704834 258.6134033203 260.5986938477 262.3208007812 263.8924865723
265.4009094238 266.8952941895 268.5111083984 270.1813049316 271.8893127441
273.7677001953 275.9453125 278.4339904785 281.2619934082 284.399810791
287.8823852539 291.6173095703 295.5195007324 299.5667114258 303.625213623
307.9879150391 312.9428100586 318.0555114746 322.9487915039 327.4408874512
331.2484130859 334.6112060547 337.7015991211 340.559387207 343.2604980469
345.8146057129 348.2609863281 350.6133117676 352.9012145996 355.1198120117
357.2727050781 359.3615112305 361.3884887695 363.357208252 365.2715148926
367.1346130371 368.9509887695 370.7229919434 372.4547119141 374.1480102539
375.8062133789 377.4307861328 379.0245056152 380.5887145996 382.1257019043
```

```
383.6366882324 385.1235961914 386.5875854492 388.0303955078 389.4530944824
390.8570861816 392.2434082031 393.6131896973 394.9674987793 396.3074035645
397.633605957 398.9471130371 400.2486877441 401.5393066406 402.8193969727
404.0899963379 405.3515014648 406.6047058105 407.850189209 409.0885925293
410.3203125 411.5458984375 412.7661132812 413.9812011719 415.1917114258
416.3981018066 417.6007080078 418.799987793 419.996307373 421.1899108887
422.3812866211 423.5704956055 424.7578125 425.9435119629 427.1276855469
428.3106994629 429.492401123 430.6730957031 431.8528137207 433.0314941406
434.2091064453 435.3857116699 436.5614013672 437.7359008789 438.9092102051
440.0812988281 441.2520141602 442.4212036133 443.5887145996 444.754486084
445.9183044434 447.0799865723 448.2392883301 449.3963012695 450.5505981445
451.7019958496 452.850189209 453.9952087402 455.1365966797 456.2742004395
457.4077148438 458.5369873047 459.6617126465 460.7817077637 461.8967895508
463.0068969727 464.1117858887 465.208404541 466.294708252
-3.32715606689 -.752894997597 1.816483020782 4.376261234283 6.9281001091
9,4721326828 12,00837039948 14.53693008423 17.05781936646 19.57114028931
22.07689094543 24.57518005371 27.06595993042 29.54932975769 32.02521896362
34.49369049072 36.95463943481 39.40808868408 41.85390090942 44.29207992554
46.72243118286 49.14490890503 51.55926895142 53.96541976929 56.36304855347
58.75201034546 61.13191986084 63.50254058838 65.86344146729 68.21430969238
70.55465698242 72.88408660889 75.20205688477 77.50810241699 79.80164337158
82,08212280273 84,34895324707 86,60153198242 88,83924865723 91,06146240234
93.26754760742 95.45684051514 97.62872314453 99.78253173828 101.9177017212
104.0335006714 106.1293029785 108.2046966553 110.2589035034 112.2914962769
114.3018035889 116.2893981934 118.2537994385 120.1943969727 122.111000061
124.0029983521 125.8701019287 127.7119979858 129.5283050537 131.3188934326
133.083404541 134.8217010498 136.533706665 138.2191925049 139.8780975342
141.5104980469 143.1161956787 144.6954040527 146.2480010986 147.7740936279
149.2736968994 150.7469940186 152.1940002441 153.6148071289 155.0093994141
156.3780059814 157.7203979492 159.0368041992 160.3269958496 161.591003418
162.8285980225 164.0397949219 165.2243041992 166.3822021484 167.5130004883
168.6166992188 169.6929016113 170.741897583 171.7630004883 172.7565002441
173.7216949463 174.6587982178 175.5670013428 176.4461975098 177.2949066162
178.1132049561 178.8984069824 179.6502075195 180.3650054932 181.0420074463
181.6759033203 182.2653961182 182.8043060303 183.2901000977 183.7158966064
184.0780944824 184.3697967529 184.5863037109 184.7212982178 184.7738037109
184.7277069092 184.5709075928 184.3022003174 183.942199707 183.4510040283
182.8504943848 182.0769042969 181.1432037354 179.9828033447 178.4653015137
177.0131072998 176.1425933838 175.4261932373 174.5104980469 173.6138000488
172.7601928711 172.0908050537 171.6425018311 171.3549041748 171.0364990234
170.9826049805 171.3952026367 172.5323028564 174.6049041748 177.1885070801
180.3730010986 182.1763000488 180.3222961426 177.1387939453 174.5621948242
172.383102417 171.0146026611 170.2608032227 169.8361053467 169.7261047363
169.7991943359 170.0767974854 170.6867980957 171.2064056396 171.3551940918
171.1091003418 170.2718048096 169.0702056885 167.5518951416 166.1071929932
165.2024993896 164.720993042 164.6701965332 164.9611968994 165.550994873
```

```
166.2391052246 166.8056030273 167.2046966553 167.2308044434 166.9358978271
166.2763977051 165.4396972656 164.7223968506 164.2671051025 164.2971954346
164.6170043945 165.0267944336 165.321105957 165.2651977539 164.9792938232
164.5485992432 164.0626068115 163.6190032959 163.2503051758 163.0139007568
162.8251953125 162.6262054443 162.3979949951 162.1305999756 161.8350067139
161.5301055908 161.1902008057 160.8197021484 160.3845977783 159.883605957
159.2913970947 158.5903015137 157.8023986816 156.9044952393 155.9911956787
155.0724029541 154.2987060547 153.883605957 153.6661987305 153.5563964844
153.5579986572 153.6466064453 153.8036956787 154.0446929932 154.2808074951
154.4705047607 154.533203125 154.411605835 154.1163024902 153.3731994629
153.0908050537 154.2135009766 155.8565063477 157.3067932129 158.6651000977
159.9304962158 161.0142974854 161.9107055664 162.582901001 162.8520050049
162.8385009766 162.5529022217 162.1703948975 161.8907928467 161.883102417
162.3807983398 163.2212982178 164.3081054688 165.4960021973 166.6558074951
167.6986999512 168.5319976807 169.237701416 169.8688049316 170.550994873
171.3777008057 172.3659973145 173.5758056641 174.9714050293 176.5567016602
178.37109375 180.471496582 182.7187957764 184.9492034912 187.1645050049
189.3058929443 191.3851013184 193.3838043213 195.3735961914 197.3760986328
199.5173950195 201.8789978027 204.4546051025 207.2250976562 210.1475067139
213.2919006348 216.2604064941 218.5960998535 220.7781066895 223.2041931152
225.7384033203 228.3865966797 231.0637054443 233.7035064697 236.2463989258
238.6846008301 241.0572967529 243.5068969727 245.9721069336 248.4774932861
250.959197998 253.3005981445 255.4998931885 257.4285888672 259.207611084
260.9054870605 262.5875854492 264.412109375 266.2127990723 267.8573913574
269.5707092285 271.5620117188 273.8034973145 276.3310852051 279.2062988281
282.4725036621 286.0303039551 289.7336120605 293.5606994629 297.2897033691
301.3953857422 306.4129943848 311.6177062988 316.4161987305 320.8671875
324.8346862793 328.3969116211 331.6054992676 334.5350952148 337.3146972656
339.938293457 342.4494934082 344.8623046875 347.2094116211 349.4833068848
351.687713623 353.824798584 355.8989868164 357.9124145508 359.8700866699
361.7746887207 363.6311950684 365.441986084 367.2114868164 368.94140625
370.6354980469 372.2952880859 373.9234924316 375.5215148926 377.0917053223
378.6351928711 380.1539916992 381.6492919922 383.1228027344 384.575592041
386.0090026855 387.4242858887 388.8223876953 390.2045898438 391.571685791
392.9247131348 394.2644958496 395.5918884277 396.9077148438 398.2127990723
399.507598877 400.7929992676 402.0696105957 403.3380126953 404.5987854004
405.8526916504 407.0999145508 408.3411865234 409.5770874023 410.8078918457
412.0340881348 413.2561950684 414.4744873047 415.6893005371 416.9010925293
418.1101074219 419.3165893555 420.520690918 421.7228088379 422.9230041504
424.1214904785 425.3185119629 426.5137939453 427.7077941895 428.900390625
430.0916137695 431.2813110352 432.4696960449 433.6565856934 434.8418884277
436.0256958008 437.2077026367 438.3877868652 439.5660095215 440.7420959473
441.9159851074 443.0874023438 444.2562866211 445.4223937988 446.5856933594
447.7456970215 448.9024963379 450.0556945801 451.2051086426 452.3504943848
453.491607666 454.6282958984 455.7603149414 456.887298584 458.009185791
459.1260986328 460.236907959 461.3428955078 462.441986084
```

-4.8003988266 -2.23052811623 .3235459923744 2.864840984344 5.399199008942 7.925837039948 10.44478034973 12.95608997345 15.45979976654 17.9559803009 20.44463920593 22.92583084106 25.39954948425 27.86582946777 30.3246307373 32,77597045898 35,21974945068 37,6559715271 40,08449935913 42,50529098511 44.91817855835 47.32307052612 49.71974182129 52.10805130005 54.48770904541 56.85852050781 59.22013092041 61.57225036621 63.91448974609 66.24646759033 68.56771850586 70.87782287598 73.17623901367 75.46246337891 77.7359085083 79.99604034424 82.24221038818 84.47382354736 86.69023132324 88.89080810547 91.07486724854 93.24175262451 95.39080047607 97.5213394165 99.63271331787 101.7242965698 103.7954025269 105.8453979492 107.8735961914 109.8796005249 111.862701416 113.8224029541 115.758102417 117.6692962646 119.5556030273 121.4166030884 123.2518005371 125.060798645 126.8432998657 128.5991973877 130.3280029297 132.0294952393 133.703704834 135.350402832 136.9694061279 138.5606994629 140.1242980957 141.6602935791 143.1685028076 144.6490936279 146.1020965576 147.5276031494 148.9257049561 150.2966003418 151.6401062012 152.9564056396 154.2454986572 155.5075073242 156.7422027588 157.9497070312 159.1298065186 160.2823944092 161.4073944092 162.504699707 163.5740966797 164.6156005859 165.62890625 166.6141052246 167.571105957 168.4998016357 169.4002075195 170.2722930908 171.1157073975 171.9302978516 172.7151947021 173.470199585 174.1936035156 174.8845977783 175.5402069092 176.1591033936 176.7368927002 177.271194458 177.7563934326 178.1889038086 178.56199646 178.8706970215 179.1085968018 179.2698059082 179.3477935791 179.3365936279 179.2286071777 179.0162963867 178.7012939453 178.2949066162 177.7691040039 177.1302947998 176.3358001709 175.3874053955 174.2400970459 172.8453979492 171.5144042969 170.5467071533 169.782699585 168.9828948975 168.2156066895 167.4925994873 166.8363952637 166.3793029785 166.1515045166 166.0825958252 166.4105072021 167.2066040039 168.4297943115 170.2570953369 172.3863983154 174.7850036621 176.1678924561 175.0267944336 172.9207000732 171.1157073975 169.4344024658 168.1860046387 167.2496032715 166.6141967773 166.3628997803 166.3535003662 166.516204834 167.0158996582 167.4069976807 167.4842987061 167.1941986084 166.1690063477 164.8096008301 163.2057952881 161.5601043701 160.3654022217 159.5807952881 159.3592987061 159.5841064453 160.1477966309 160.7438964844 161.1905975342 161.4291992188 161.2100982666 160.7050933838 159.8905944824 159.0061035156 158.3730010986 158.000793457 158.0220947266 158.4519958496 159.438293457 160.1690063477 159.7695007324 158.9380950928 158.2644958496 157.7512969971 157.4385986328 157.3809967041 157.6898956299 157.7606048584 157.0885009766 156.1795959473 155.5196990967 155.0068054199 154.5740966797 154.182800293 153.8063964844 153.4015960693 152.9391937256 152.3946990967 151.7339935303 150.9891052246 150.1464996338 149.2781066895 148.4190063477 147.6900024414 147.2557067871 147.0140991211 146.9165039062 146.949005127 147.1056976318 147.3428955078 147.6585998535 147.9418945312 148.1165008545 148.1719055176 148.0675048828 147.8433074951 147.4174041748 147.4309997559 148.5055999756 150.0733032227 151.6600036621 153.1768035889 154.5505981445 155.7050018311 156.5838012695 157.1607055664 157.31590271 157.1280975342 156.5930938721 155.8509979248 154.9983062744 154.5500030518 155.1172027588 156.1614074707 157.2808990479 158.4226989746 159.4962005615

```
160.4909973145 161.3307952881 162.0830993652 162.7471008301 163.4445037842
164.2852935791 165.2908935547 166.5491027832 167.99659729 169.6313018799
171.467300415 173.4920043945 175.6405944824 177.8159942627 179.9786987305
182.0735015869 184.1105041504 186.088104248 188.0395050049 189.9188995361
191.9980010986 194.5258026123 197.3087005615 200.1905975342 203.1808929443
206.2904052734 209.2606048584 211.816696167 214.2561035156 216.8399963379
219.5287017822 222.3609008789 225.1269073486 227.6600952148 230.1092071533
232.5599060059 235.0393066406 237.5821075439 240.1470031738 242.7799987793
245.4315032959 248.0565948486 250.5294036865 252.6479034424 254.5867004395
256.4653015137 258.3229980469 260.2514953613 262.1217041016 263.8586120605
265.5963134766 267.4946899414 269.5338134766 271.700012207 274.2401123047
277.4208068848 280.9360961914 284.5101928711 288.1860046387 291.9077148438
295.9876098633 300.740814209 305.6571960449 310.3171081543 314.7130126953
318.6853942871 322.3187866211 325.5893859863 328.5715026855 331.3977050781
334.0783996582 336.650604248 339.125793457 341.5267028809 343.8511962891
346.1040039062 348.2875061035 350.4060974121 352.462890625 354.4621887207
356.407409668 358.303314209 360.1525878906 361.9595947266 363.7265014648
365.4567871094 367.1520996094 368.8153076172 370.4479064941 372.0519104004
373.6288146973 375.1802978516 376.7077941895 378.212890625 379.6965942383
381.1604919434 382.6054992676 384.0328979492 385.4437866211 386.8391113281
388.2196044922 389,5864868164 390,9403991699 392,2822875977 393,6127929688
394.9325866699 396.2424926758 397.5432128906 398.8351135254 400.1189880371
401.3953857422 402.6647949219 403.9277038574 405.1848144531 406.4361877441
407.682800293 408.9245910645 410.1622009277 411.395904541 412.6260986328
413.8530883789 415.0770874023 416.2983093262 417.516998291 418.7333984375
419.9476928711 421.1599121094 422.3702087402 423.5786132812 424.7853088379
425.9901123047 427.1931152344 428.3942871094 429.5936889648 430.7911987305
431.9866027832 433.1799926758 434.3711853027 435.5600891113 436.7466125488
437.9305114746 439.1117858887 440.2901916504 441.4655151367 442.6376953125
443.8064880371 444.9718017578 446.1332092285 447.2907104492 448.4440002441
449.5928039551 450.7367858887 451.8760070801 453.0101013184 454.138885498
455.2623901367 456.3804016113 457.4895019531 458.5880126953
-6.21967792511 -3.68113493919 -1.14733505249 1.377194046974 3.894018888474
6.403237819672 8.904846191406 11.3989200592 13.8854598999 16.36453056335
18.83612060547 21.30028915405 23.75700950623 26.20631027222 28.64812088013
31.08246994019 33.50922012329 35.92839813232 38.33982086182 40.74346160889
43.13911056519 45.52669143677 47.90594100952 50.27672958374 52.63874053955
54.99177932739 57.33544921875 59.66949081421 61.99345016479 64.30697631836
66.60959625244 68.90086364746 71.18019104004 73.44711303711 75.70099639893
77.94130706787 80.16738891602 82.37860107422 84.57428741455 86.75379943848
88,91644287109 91.06153106689 93.18836975098 95.29625701904 97.38452911377
99.45247650146 101.49949646 103.5248031616 105.5278015137 107.5078964233
109.4644012451 111.3968963623 113.3046035767 115.1871032715 117.0438995361
118.87449646 120.6784973145 122.4553985596 124.2050018311 125.9268035889
127.6206970215 129.2863006592 130.9234924316 132.5321044922 134.1119995117
135.6631011963 137.1855010986 138.6790008545 140.1437072754 141.5796051025
```

```
142.9868927002 144.3656005859 145.7156982422 147.037399292 148.3307037354
149.5957946777 150.8325042725 152.0411071777 153.2212982178 154.3731994629
155.4967956543 156.5919036865 157.6584014893 158.6961975098 159.7053070068
160.6855010986 161.6369018555 162.5596008301 163.4535064697 164.3186950684
165.1553955078 165.9638061523 166.7436981201 167.495300293 168.2180023193
168.9120025635 169.5753936768 170.2086029053 170.8079071045 171.3733062744
171.8992004395 172.3843994141 172.8217010498 173.208404541 173.5361022949
173.800201416 173.9924926758 174.1082000732 174.1374969482 174.0720062256
173.9105987549 173.6531982422 173.3023986816 172.8706054688 172.3316955566
171.7061004639 170.9526062012 170.0872955322 169.1112976074 168.0522003174
167.0054016113 166.0180969238 165.150894165 164.3226928711 163.578994751
162.9149932861 162.354598999 161.9716033936 161.849395752 161.9490966797
162.4178009033 163.2756958008 164.4308929443 165.9407043457 167.4803924561
168.8079071045 169.5587005615 169.2182006836 168.3251037598 167.2825927734
166.1860961914 165.3052062988 164.4575958252 163.6569976807 163.0451049805
162.7277069092 162.7333068848 163.1398925781 163.6372070312 163.9595947266
163.7230072021 162.4683074951 160.6808013916 158.7637939453 156.945602417
155.5626983643 154.633895874 154.2805938721 154.4084014893 154.8744049072
155.4882965088 155.9938964844 156.1351013184 155.6300048828 154.7409057617
153.7012023926 152.7602996826 152.1468963623 151.8706970215 151.9178924561
152.4221954346 153.8018035889 154.8329925537 154.1278991699 152.9353027344
152.1699981689 151.6486053467 151.4134063721 151.4944000244 152.1219024658
152.4028930664 151.3858947754 150.0328979492 149.1575927734 148.4795074463
147.946395874 147.5352020264 147.1847991943 146.8495941162 146.4761962891
146.0296936035 145.4452972412 144.7774047852 143.9880981445 143.1757049561
142.3880004883 141.7044067383 141.2463989258 140.971496582 140.8795928955
140.9532928467 141.1949005127 141.537399292 141.9786987305 142.3679046631
142.6069946289 142.7409057617 142.7093963623 142.68359375 142.7144927979
143.0576934814 143.9593048096 145.2458953857 146.8175048828 148.4281005859
149.9510040283 151.224105835 152.121307373 152.6457061768 152.6690063477
152.2946014404 151.487701416 150.4181976318 149.0733032227 148.1985931396
148.7660980225 149.8842010498 150.9384002686 152.0184936523 153.0382995605
153.9900054932 154.8312072754 155.5955963135 156.2749023438 156.9676055908
157,7772979736 158,7861022949 160.1118927002 161.6641998291 163,4013977051
165.2657928467 167.1945953369 169.2109069824 171.2765045166 173.350402832
175.3932037354 177.3979949951 179.3489990234 181.2736968994 183.0218048096
184.9911956787 187.5877990723 190.4515075684 193.3244018555 196.2460021973
199.1853027344 202.0626068115 204.8208007812 207.5296020508 210.2731933594
213.0644073486 216.0305023193 218.8903961182 221.3907012939 223.7919006348
226.2727966309 228.8191986084 231.4660949707 234.1773986816 237.003692627
239.8739013672 242.7845001221 245.550994873 247.8672943115 249.9904022217
252.0670013428 254.083404541 256.1015014648 258.0530090332 259.950012207
261.8077087402 263.7031860352 265.6491088867 267.550994873 269.8218078613
272.9005126953 276.3359069824 279.7406921387 283.3028869629 287.0614929199
291.100189209 295.4851989746 300.0220031738 304.5320129395 308.8355102539
312.7477111816 316.3273010254 319.5953979492 322.6271972656 325.5054931641
```

```
328.2426147461 330.8764038086 333.4108886719 335.862487793 338.2330932617
340.5309143066 342.7572937012 344.9179992676 347.015411377 349.054901123
351.0390014648 352.9735107422 354.8604125977 356.7048034668 358.508392334
360.2750854492 362.0061950684 363.7049865723 365.3724060059 367.0108947754
368.6217041016 370.2066955566 371.766998291 373.3044128418 374.8198852539
376.3149108887 377.7904968262 379.2479858398 380.6882019043 382.1123962402
383.5213012695 384.9158935547 386.2969970703 387.6654968262 389.0220947266
390.3676147461 391.7025146484 393.0277099609 394.3436889648 395.6510925293
396.9505004883 398.242401123 399.5274047852 400.8059997559 402.0786132812
403.3456115723 404.6076049805 405.8648071289 407.1177062988 408.366607666
409.6116943359 410.8533935547 412.0918884277 413.3275146484 414.5602111816
415.7904052734 417.0180969238 418.2434082031 419.4664001465 420.6871948242
421.9057006836 423.1221008301 424.3363037109 425.5481872559 426.7578125
427.9650878906 429.1698913574 430.3721008301 431.571685791 432.7687072754
433.9627075195 435.1536865234 436.3417053223 437.5263061523 438.7074890137
439.8851013184 441.058807373 442.2284851074 443.3940124512 444.5551147461
445.7114868164 446.8630065918 448.0094909668 449.1505126953 450.2861938477
451.4164123535 452.5403137207 453.6590881348 454.770690918
-7.64493608475 -5.11127185822 -2.59300208092 -8.7027997e-02 2.41223692894
4.904005050659 7.388279914856 9.865110397339 12.33448982239 14.79648017883
17.25106048584 19.69827079773 22.13805961609 24.57047080994 26.99542045593
29,41290092468 31.82280921936 34.22510147095 36.61962890625 39.00632858276
41.38499832153 43.75553131104 46.11766052246 48.47124099731 50.81594848633
53.15156173706 55.47769165039 57.79404830933 60.10018157959 62.39572906494
64,68018341064 66,95307159424 69,21385192871 71,46199035645 73,69687652588
75.91792297363 78.12447357178 80.31587219238 82.49144744873 84.65052032471
86,79237365723 88.91628265381 91.02156066895 93.10746765137 95.17328643799
97.21832275391 99.24185180664 101.2432022095 103.2216033936 105.1765975952
107.1072998047 109.0131988525 110.893699646 112.7481994629 114.5763015747
116.3772964478 118.1508026123 119.8964004517 121.6137008667 123.3023986816
124.9619979858 126.5924987793 128.1934967041 129.7648925781 131.3065032959
132.8182983398 134.3000946045 135.7521057129 137.1741027832 138.5662994385
139.928604126 141.2613067627 142.5643005371 143.8377990723 145.0818023682
146.2964935303 147.4817962646 148.6378936768 149.7644958496 150.8618927002
151.929901123 152.9683990479 153.9772949219 154.9566040039 155.9064025879
156.8264007568 157.7169036865 158.5780029297 159.4098052979 160.212600708
160.9866943359 161.7324066162 162.4499969482 163.1398925781 163.8018951416
164.4364013672 165.0424041748 165.6201019287 166.1667022705 166.6820068359
167.1611938477 167.6022949219 167.9985961914 168.3462982178 168.6369934082
168.8650970459 169.0218963623 169.1006011963 169.0921936035 168.9888000488
168.7890930176 168.4868011475 168.1082000732 167.6681976318 167.158706665
166.6049041748 165.9757995605 165.2673950195 164.5162963867 163.7158966064
162.8648071289 161.9965057373 161.1416015625 160.3186035156 159.5802001953
158.932800293 158.400604248 158.0614013672 157.9774017334 158.1853942871
158.6726989746 159.3986968994 160.2978057861 161.4243011475 162.4452056885
163.1885986328 163.6688995361 163.571105957 163.2501068115 162.7628936768
```

```
162.2328948975 162.0890960693 161.675994873 160.4526062012 159.1654968262
158.4698944092 158.274307251 158.6277008057 159.3751983643 160.5231018066
160.8182983398 158.8834075928 156.1575927734 153.8486022949 151.8719024658
150.4104003906 149.4243011475 148.9732971191 148.9929962158 149.4002075195
150.1083068848 151.0910949707 151.483505249 150.3318023682 148.6598052979
147.3641052246 146.3887023926 145.8354034424 145.6477966309 145.7691955566
146.2568969727 147.2521972656 147.9304962158 147.4503936768 146.55909729
145.8813018799 145.4031066895 145.1884002686 145.2178955078 145.5637969971
145.6015014648 144.758605957 143.6228942871 142.7429046631 142.0395965576
141.5193939209 141.1430969238 140.8809967041 140.6631011963 140.4393005371
140.1354980469 139.670501709 139.0914001465 138.3471984863 137.5558013916
136.7976989746 136.1219940186 135.6562042236 135.3773956299 135.3135070801
135.4555969238 135.8029022217 136.2949066162 136.9107055664 137.4752044678
137.8881072998 138.1793060303 138.2353057861 138.3244018555 138.5419006348
138.9635009766 139.8542022705 141.078704834 142.6773071289 144.4151000977
146.0892028809 147.49659729 148.4346008301 148.9237976074 148.8470001221
148.304901123 147.2678070068 145.9593048096 144.5803985596 143.6468963623
143.8088989258 144.5187988281 145.3786010742 146.336807251 147.2828063965
148.2068023682 149.0420074463 149.8141937256 150.5048065186 151.1726989746
151.8504943848 152.7864990234 154.2696075439 156.025894165 157.8526000977
159,7147979736 161.5704040527 163.4651947021 165,3583984375 167.2855072021
169.3101043701 171.3249969482 173.2523956299 175.1562957764 176.9530029297
178.9176025391 181.3251037598 183.966506958 186.6898956299 189.4638061523
192.2660064697 195.0928955078 197.8894042969 200.7061004639 203.537902832
206.3903961182 209.3397979736 212.1959991455 214.7966003418 217.3123016357
219.8549041748 222.4824066162 225.2344055176 228.0904998779 231.1125030518
234.200302124 237.31199646 240.3005981445 242.9315032959 245.3600006104
247.6800994873 249.9004974365 252.0717010498 254.1757049561 256.2362976074
258.2391052246 260.196685791 262.1506958008 264.1170959473 266.3662109375
269.1600952148 272.2500915527 275.4190063477 278.7766113281 282.3583984375
286.1773986816 290.2818908691 294.5780944824 299.0755004883 303.3851013184
307.0643920898 310.4153137207 313.6361083984 316.708404541 319.6400146484
322.4433898926 325.1353149414 327.7242126465 330.2237854004 332.6382141113
334.9769897461 337.2432861328 339.4426879883 341.5781860352 343.6552124023
345.6767883301 347.6481018066 349.5718994141 351.4526977539 353.2927856445
355.0953979492 356.862487793 358.5967102051 360.299407959 361.9726867676
363.6178894043 365.2367858887 366.8305969238 368.4007873535 369.9486083984
371.475402832 372.9822998047 374.4703979492 375.9407043457 377.3942871094
378.8320922852 380.2550048828 381.6639099121 383.0596008301 384.4428100586
385.8143920898 387.1748962402 388.5250854492 389.8655090332 391.1968994141
392.5197143555 393.8345031738 395.1419067383 396.4422912598 397.7362976074
399.0242004395 400.3064880371 401.5835876465 402.8558044434 404.1235961914
405.3870849609 406.646697998 407.9025878906 409.155090332 410.4043884277
411.650604248 412.8938903809 414.1343078613 415.3720092773 416.6069946289
417.8393859863 419.0692138672 420.2963867188 421.5208129883 422.7426147461
423.9617004395 425.1778869629 426.3913879395 427.6017150879 428.8091125488
```

```
430.0132141113 431.2141113281 432.4114990234 433.6054077148 434.7955932617
435.9818115234 437.1640930176 438.3421020508 439.5155944824 440.684387207
441.8483886719 443.0073852539 444.1610107422 445.3091125488 446.4515991211
447.5885009766 448.7196960449 449.8414001465 450.9520874023
-9.01801013947 -6.51546192169 -4.0174779892 -1.52838397026 .9532859921455
3.427592992783 5.89452123642 8.354117393494 10.80636024475 13.25131034851
15.68890953064 18.11922073364 20.54216957092 22.95779037476 25.36598014832
27.76674079895 30.15992927551 32.54553985596 34.92337036133 37.29336166382
39,65528106689 42.00904846191 44.3543510437 46.69105148315 49.01879882812
51.33737182617 53.6463394165 55.9454498291 58.23419952393 60.51221847534
62.77898025513 65.0340423584 67.2767868042 69.50670623779 71.72313690186
73.92552185059 76.1131362915 78.28536224365 80.44145202637 82.58072662354
84.70243835449 86.80586242676 88.89025115967 90.95485687256 92.99894714355
95.02174377441 97.02256011963 99.00061798096 100.9552993774 102.8856964111
104.7913970947 106.6715011597 108.5255966187 110.352897644 112.1529006958
113.9251022339 115.6688995361 117.3840026855 119.0698013306 120.7260971069
122.3524017334 123.9485015869 125.5140991211 127.0491027832 128.5532073975
130.0263977051 131.4687042236 132.8798980713 134.2601013184 135.6092987061
136.9277038574 138.2151947021 139.4720001221 140.6981964111 141.8937988281
143.0590057373 144.1936950684 145.2980957031 146.3721923828 147.4158935547
148.4291992188 149.4120025635 150.3643951416 151.2861938477 152.1775054932
153.0382995605 153.8688049316 154.6690979004 155.4396972656 156.1808929443
156.8932037354 157.5771026611 158.2332000732 158.8621063232 159.4642028809
160.0404052734 160.5899047852 161.1139984131 161.6098022461 162.0785064697
162.5142059326 162.9167022705 163.2772979736 163.5932006836 163.8544006348
164.0554046631 164.1856994629 164.2380981445 164.2039031982 164.0780029297
163.8542938232 163.5227050781 163.1148071289 162.6587982178 162.191696167
161.745803833 161.2976989746 160.7998046875 160.2709960938 159.6945037842
159.0565032959 158.3484954834 157.5729980469 156.7501983643 155.9651947021
155.2993011475 154.7895050049 154.4810028076 154.4185028076 154.624206543
155.0261993408 155.4978942871 156.0476989746 156.7523040771 157.3701019287
157.7422027588 157.9853057861 157.9391021729 157.8244934082 157.6053924561
157.4324035645 157.8641967773 157.841796875 156.2973937988 154.5202026367
153.5724945068 153.1985931396 153.4542999268 154.2483062744 155.9288024902
156.6484985352 154.1826934814 150.8182983398 148.375 146.3656005859 144.9208068848
143.9835968018 143.4676971436 143.4127044678 143.7032928467 144.341003418
145.5944976807 146.1351013184 144.4355010986 142.2198028564 140.8739929199
139.995803833 139.5346984863 139.44090271 139.6078948975 139.9566040039
140.3526000977 140.5755004883 140.3824005127 139.9656982422 139.4967956543
139.0834960938 138.8435058594 138.6954040527 138.591796875 138.3348999023
137.7861938477 137.0756072998 136.3536987305 135.7174072266 135.2557983398
134.9555053711\ 134.7902984619\ 134.7214050293\ 134.6860046387\ 134.5845031738
134.2942047119 133.8043060303 133.0744018555 132.2568054199 131.4857025146
130.8249053955 130.3650970459 130.1101989746 130.088104248 130.2984008789
130.7357025146 131.3661956787 132.150894165 132.9772949219 133.7111053467
134.2270965576 134.3549041748 134.3979034424 134.6094055176 135.0760955811
```

```
135.9696960449 137.2266998291 138.9145050049 140.7761993408 142.6694946289
144.2749023438 145.3361968994 145.8769989014 145.6726989746 144.9407043457
143.6472015381 142.137802124 140.8386993408 139.8898010254 139.6143035889
139,8191986084 140,4246063232 141,2631988525 142,1511993408 143,0605010986
143.8921966553 144.6744995117 145.37890625 146.0588989258 146.6546936035
147.536605835 149.1531982422 151.0601043701 152.9528961182 154.8307952881
156.6896057129 158.4396057129 160.0655059814 161.8399963379 163.8350982666
165.945602417 167.8666992188 169.6858978271 171.504196167 173.4053955078
175.525894165 177.8222045898 180.3032073975 182.8934020996 185.5697021484
188.3155059814 191.099105835 193.9235992432 196.7682037354 199.6302947998
202.5321960449 205.3867034912 208.1327972412 210.8088989258 213.4477996826
216.1251983643 218.9378967285 221.9273071289 225.1775054932 228.5359039307
231.8540039062 235.054901123 237.988494873 240.7304992676 243.2875976562
245.7048034668 248.0509033203 250.3190002441 252.5830993652 254.7617034912
256.8446044922 258.9189147949 261.0390014648 263.312713623 265.8002929688
268.4877929688 271.3818054199 274.4906005859 277.8139953613 281.3605041504
285,1437072754 289.184387207 293.6196899414 297.8984985352 301.3700866699
304.5314941406 307.7395019531 310.8558044434 313.8374938965 316.7027893066
319,4454040527 322.0805053711 324.6220092773 327.0744018555 329.4504089355
331.7515869141 333.9865112305 336.1567077637 338.2690124512 340.3257141113
342.332611084 344.2919006348 346.2084960938 348.084197998 349.9227905273
351,725402832 353,495300293 355,2331848145 356,9415893555 358,6214904785
360.2746887207 361.9023132324 363.5058898926 365.0864868164 366.645690918
368.1842041016 369.7034912109 371.2043151855 372.6878967285 374.155090332
375.6069030762 377.0440063477 378.4672851562 379.8775939941 381.275604248
382.662109375 384.0375976562 385.4028930664 386.7585144043 388.1050109863
389,4429931641 390.7730102539 392.0956115723 393.4111022949 394.7200927734
396.0228881836 397.320098877 398.611907959 399.8987121582 401.1806945801
402.458404541 403.7319030762 405.0014038086 406.2672119141 407.529510498
408.7885131836 410.0440979004 411.2965087891 412.5458068848 413.7921142578
415.0351867676 416.275390625 417.512512207 418.7464904785 419.9773864746
421.2051086426 422.4295959473 423.6507873535 424.8684997559 426.0827026367
427.2933959961 428.5003051758 429.7033996582 430.9024963379 432.0975036621
433.2880859375 434.4743041992 435.6557922363 436.8324890137 438.0039978027
439.1702880859 440.3310852051 441.4862976074 442.6355895996 443.7792053223
444.9161071777 446.0476989746 447.1716918945
-10.3972196579 -7.90005302429 -5.41779279709 -2.94728899002 -.483227998018
1.97360098362 4.423189163208 6.86555814743 9.300692558289 11.7286195755
14 149310112 16.56278038025 18.96896934509 21.36790084839 23.75946044922
26.1436290741 28.52028083801 30.8893699646 33.2507019043 35.6042098999
37.94966125488 40.28691864014 42.61571121216 44.93584060669 47.24697875977
49.54888916016 51.84112930298 54.12340927124 56.3952293396 58.65621948242
60.90579986572 63.14353942871 65.36881256104 67.58107757568 69.77966308594
71.96396636963 74.13330078125 76.28695678711 78.42423248291 80.54438781738
82,64663696289 84,73026275635 86,79447174072 88,83849334717 90,86154937744
92.86287689209 94.84171295166 96.79725646973 98.7287979126 100.635597229
```

```
102.5168991089 104.3721008301 106.2004013062 108.0012969971 109.7741012573
111.5183029175 113.2332992554 114.9186019897 116.5737991333 118.1984024048
119,7921981812 121,3546981812 122,8858032227 124,3852005005 125,8526992798
127.2882003784 128.6916046143 130.0628967285 131.4020996094 132.7093048096
133.9844055176 135.2277069092 136.4391021729 137.6188049316 138.7669067383
139.8834991455 140.9685058594 142.0222930908 143.0444946289 144.0355072021
144.9949951172 145.9232025146 146.8197937012 147.6849060059 148.5187072754
149.3209991455 150.092300415 150.8327026367 151.5428009033 152.2230072021
152.8740997314 153.49659729 154.0917053223 154.6602020264 155.2030029297
155,7212982178 156,2156066895 156,6871032715 157,1345062256 157,558807373
157.9553070068 158.3233032227 158.6546936035 158.9452056885 159.1853027344
159.3677978516 159.4824981689 159.5205993652 159.4747924805 159.3381958008
159.1044006348 158.7649993896 158.3363952637 157.8155975342 157.3424987793
157.0547943115 156.829498291 156.550201416 156.2321014404 155.8556060791
155.4185028076 154.9405975342 154.3058929443 153.4031982422 152.483795166
151.791595459 151.2830963135 150.9909973145 150.9013977051 151.00340271
151.2254943848 151.4951019287 151.7725982666 152.0482025146 152.2440032959
152.283706665 152.2604064941 152.1340942383 152.0001068115 151.8224029541
151.686706543 151.7989044189 151.5021972656 150.1923065186 148.6629943848
147.6809997559 147.1717987061 147.2106018066 147.6907958984 148.620300293
148.7584991455 146.8009033203 144.1212005615 141.950302124 140.1699066162
138.9069976807 138.0527954102 137.5738067627 137.4243011475 137.4998016357
137.8137054443 138.3992004395 138.3516998291 136.7861938477 134.9264984131
133.9226989746 133.403793335 133.1354980469 133.0982055664 133.2597961426
133.4528045654 133.5852050781 133.6385955811 133.4754943848 133.2238006592
132.8769073486 132.4947052002 132.2445068359 131.9974060059 131.7310943604
131.4248962402 130.9781951904 130.4752044678 129.9046020508 129.3675994873
129.0299072266 128.8477020264 128.7924041748 128.875793457 129.1172027588
129.308807373 129.2577972412 128.8898925781 128.070602417 127.1171035767
126.3173980713 125.6714019775 125.2456970215 125.0335006714 125.0571975708
125.3184967041 125.8172988892 126.5477981567 127.4931030273 128.6186065674
129.9358978271 130.8800964355 130.8222961426 130.5258026123 130.6463012695
131.1233978271 132.0585021973 133.4109039307 135.2259063721 137.2922058105
139.5005950928 141.4098968506 142.7261047363 143.4010009766 143.0821990967
142.1063995361 140.5269012451 138.7391967773 137.2624969482 136.1262969971
135.6255950928 135.582901001 136.0131072998 136.7691040039 137.6201934814
138.5196990967 139.3582000732 140.1652069092 140.9169006348 141.6645965576
142.4125061035 143.4232940674 144.987197876 146.8345031738 148.7720031738
150.7144012451 152.620300293 154.2330932617 155.3348999023 156.7012023926
158.9311981201 161.3677978516 163.2637023926 164.8921051025 166.5113983154
168.1773986816 170.0207977295 172.0272979736 174.2501983643 176.6425933838
179.1649932861 181.8032073975 184.5272979736 187.3096923828 190.0867004395
192.9098968506 195.8421020508 198.7846984863 201.6230010986 204.4044952393
207.1295013428 209.8401031494 212.5740966797 215.5868988037 219.1949005127
222.9730072021 226.5653991699 230.0009002686 233.1768951416 236.1524047852
238.895904541 241.4797058105 244.0007019043 246.4698944092 248.9564971924
```

```
251.3513031006.253.6280059814.255.8556060791.258.0105895996.260.1893005371
262.4750061035 264.8651123047 267.4926147461 270.3395080566 273.3854064941
276.604888916 279.9671936035 283.6181945801 287.7192077637 291.7738037109
295.3139038086 298.6112976074 301.8775939941 305.067199707 308.113494873
311.0296936035 313.8181152344 316.4917907715 319.0676879883 321.5526123047
323.959197998 326.2914123535 328.5567016602 330.7586975098 332.9028015137
334.9926147461 337.0327148438 339.0263061523 340.9772949219 342.8880004883
344.7615966797 346.5997009277 348.4047851562 350.1781005859 351.9216003418
353.6362915039 355.324005127 356.9858093262 358.6229858398 360.236907959
361.828704834 363.3994140625 364.9501037598 366.4819030762 367.9959106445
369.4927978516 370.9737854004 372.4395141602 373.8908081055 375.3284912109
376.7532958984 378.1659851074 379.567199707 380.9574890137 382.3375854492
383.7080993652 385.0694885254 386.4223937988 387.7672119141 389.1046142578
390.4348144531 391.7583007812 393.0757141113 394.3870849609 395.6929931641
396.9937133789 398.2894897461 399.5805969238 400.8671875 402.1496887207
403.4281921387 404.7027893066 405.9736022949 407.240814209 408.504486084
409,7644958496 411.0210876465 412.2742919922 413.5239868164 414.7702026367
416.0129089355 417.2520141602 418.4876098633 419.7195129395 420.9476013184
422.1719055176 423.3923034668 424.6087036133 425.820892334 427.0289001465
428.2325134277 429.4316101074 430.6258850098 431.8153991699 432.9996948242
434,1788024902 435,3523864746 436,5202941895 437,6824035645 438,8385925293
439.9887084961 441.1328125 442.2672119141 443.3900146484
-11.7262802124 -9.25989627838 -6.79788208008 -4.3443441391 -1.89791405201
.5414360165596 2.973679065704 5.398838043213 7.816878795624 10.22782993317
12.63164997101 15.0283498764 17.41786003113 19.80018997192 22.17523002625
24.54294967651 26.90320968628 29.25596046448 31.60099983215 33.93825912476
36.26745986938 38.58850860596 40.90108108521 43.20499038696 45.49988174438
47,78551101685 50.06143188477 52.32733154297 54.58269119263 56.82714080811
59,06007003784 61.28104019165 63.4893989563 65.68460083008 67.86595153809
70.03282928467 72.18450927734 74.32029724121 76.43942260742 78.5411529541
80.62467956543 82.68921661377 84.73399353027 86.75816345215 88.76097106934
90.74156951904 92.69920349121 94.63301086426 96.5422668457 98.42616271973
100.283996582 102.1149978638 103.9184036255 105.6936035156 107.4401016235
109.1569976807 110.84400177 112.5003967285 114.1257019043 115.7195968628
117.2816009521 118.8115005493 120.3087997437 121.773399353 123.2051010132
124.6036987305 125.9692001343 127.3014984131 128.6004943848 129.8665008545
131.0993041992 132.2991027832 133.466003418 134.6000976562 135.7015075684
136.7702941895 137.8065948486 138.8105010986 139.7819061279 140.720993042
141.6277008057 142.5019073486 143.3437957764 144.1531982422 144.9302062988
145.6750030518 146.3878936768 147.0691070557 147.7194061279 148.3390960693
148.9295043945 149.4909973145 150.0252990723 150.533203125 151.0166015625
151.4770050049 151.915802002 152.3352050781 152.7344055176 153.116104126
153.4752044678\ 153.8126983643\ 154.1188049316\ 154.3901977539\ 154.6154937744
154.7872009277 154.8945007324 154.9282989502 154.8802947998 154.7440032959
154.5144042969 154.1855010986 153.7725067139 153.2225036621 152.7579956055
152.6006011963 152.5489044189 152.4223022461 152.2597045898 152.0238952637
```

```
151.7191009521 151.4156036377 150.9091949463 149.9519042969 148.9467926025
148.2648925781 147.7770996094 147.5301971436 147.4084014893 147.3419952393
147.3665924072 147.4100036621 147.4225006104 147.2982940674 147.0679016113
146.7839050293 146.4969024658 146.1795043945 145.8829956055 145.5868988037
145.2301025391 144.775100708 144.0688018799 143.0567016602 141.9738006592
141.12109375 140.5429992676 140.342300415 140.2696990967 140.0830993652
139.5001068115 138.2015075684 136.5740966797 134.9571075439 133.5382995605
132.5281982422 131.8475952148 131.4765014648 131.2559051514 131.0756072998
130.8406066895 130.4739990234 129.829498291 128.6475067139 127.5225982666
127.0650024414 126.9152984619 126.7882995605 126.7730026245 126.8731994629
126.9617004395 126.9572982788 126.8946990967 126.7192001343 126.4857025146
126.1697006226 125.8137969971 125.5599975586 125.2950973511 125.0052032471
124.7060012817 124.3507003784 123.976600647 123.5279998779 123.1339035034
122.9362030029 122.885597229 122.9318008423 123.1312026978 123.5894012451
123.9990997314 124.1362991333 123.903503418 123.0522003174 122.0337982178
121.2512969971 120.640296936 120.256401062 120.0979995728 120.1638031006
120.4756011963 121.0127029419 121.8163986206 122.8602981567 124.1464004517
125.8751983643 127.1650009155 126.9629974365 126.44090271 126.5529022217
127.0617980957 128.0500030518 129.4904937744 131.3822937012 133.6286010742
136.1374969482 138.5238952637 140.3764038086 141.2834014893 140.8157958984
139.4114074707 137.4597015381 135.3899993896 133.666305542 132.3740997314
131.7572937012 131.6661987305 132.045501709 132.7483978271 133.5773010254
134.4875030518 135.3439025879 136.1972045898 136.9978027344 137.8475952148
138.7940979004 139.9407043457 141.4078063965 143.1138000488 145.0341033936
147.0238037109\ 149.0066986084\ 150.7606964111\ 151.7478027344\ 152.8549041748
155.1544952393 157.5287017822 159.1114044189 160.4777984619 161.8363952637
163.2324981689 164.7984008789 166.5359039307 168.5162963867 170.696395874
173.0662994385 175.5906982422 178.2351989746 180.961807251 183.6616973877
186.4398040771 189.404296875 192.404296875 195.2953948975 198.1376953125
200.9302062988 203.7138061523 206.4376068115 209.4944000244 213.442199707
217.5942993164 221.4373931885 225.1009979248 228.4577941895 231.588104248
234.4499969482 237.1443939209 239.8065032959 242.4458007812 245.1356964111
247,7984008789 250.3842926025 252,7772979736 254,9069061279 256,899597168
258.9757995605 261.1676940918 263.5990905762 266.2264099121 269.0303955078
271.9772033691 274.9744873047 278.1993103027 281.8306884766 285.6028137207
289.2319030762 292.7777099609 296.1661071777 299.4137878418 302.5035095215
305.4491882324 308.2672119141 310.9656066895 313.5675964355 316.0758056641
318.5080871582 320.8648986816 323.1575012207 325.3869934082 327.5607910156
329.6807861328 331.7528076172 333.7788085938 335.7634887695 337.7083129883
339.616607666 341.4895935059 343.3298950195 345.1383056641 346.9169006348
348,6665039062 350.388885498 352.0848999023 353.7561035156 355.4034118652
357.0281066895 358.6311035156 360.2137145996 361.7767028809 363.3212890625
364.8482971191 366.3587036133 367.8532104492 369.3327941895 370.7980957031
372.2499084473 373.6890869141 375.1160888672 376.5317077637 377.9364929199
379.3310852051 380.7160949707 382.0918884277 383.459197998 384.8183898926
386.1698913574 387.5143127441 388.8518981934 390.183013916 391.5080871582
```

```
392.8275146484 394.1413879395 395.4501953125 396.7539978027 398.0531921387
399.3478088379 400.638092041 401.9241027832 403.2059936523 404.4838867188
405.7578125 407.0278930664 408.2940063477 409.5563049316 410.8146972656
412.0690917969 413.3196105957 414.5661010742 415.8086853027 417.047088623
418.2814025879 419.511505127 420.7372131348 421.9585876465 423.1754150391
424.387512207 425.594909668 426.7973022461 427.9945983887 429.1866149902
430.3731994629 431.5539855957 432.7290039062 433.8980102539 435.0609130859
436.2177124023 437.3674926758 438.5116882324 439.6480102539
-13.0615901947 -10.6010904312 -8.1549654007 -5.72001886368 -3.29122304916
-.869356989861 1.545554041862 3.953514099121 6.354496002197 8.748506546021
11.13551044464 13.51550006866 15.88842010498 18.25424957275 20.61288070679
22.9642906189 25.3083190918 27.64491081238 29.97386932373 32.29507827759
34.60831832886 36.91342926025 39.21009063721 41.49811935425 43.77714157104
46.0468711853 48.30688858032 50.55686187744 52.79624938965 55.02465057373
57.24147033691 59.44623184204 61.63827133179 63.81700897217 65.98175811768
68.13185882568 70.26656341553 72.38516235352 74.48684692383 76.5708770752
78.63642120361 80.68264007568 82.70874023438 84.7138671875 86.69718933105
88.65788269043 90.59507751465 92.50798034668 94.39576721191 96.25758361816
98.09269714355 99.90032196045 101.6797027588 103.4301986694 105.1510009766
106.8415985107 108.5014038086 110.129699707 111.7259979248 113.2900009155
114.8211975098 116.3190994263 117.7835998535 119.2142028809 120.611000061
121.9735031128 123.301902771 124.5960006714 125.8556976318 127.0812988281
128.2725982666 129.4297943115 130.5529937744 131.6423034668 132.6979064941
133.7198028564 134.7082061768 135.6631011963 136.5845947266 137.4727020264
138.3273925781 139.1486968994 139.9365997314 140.6911010742 141.4122009277
142.1002960205 142.7554931641 143.3782043457 143.9691925049 144.5289001465
145.05859375 145.5592041016 146.0323944092 146.479598999 146.9031066895
147.3049926758 147.6878967285 148.0547027588 148.4062957764 148.745803833
149.0700073242 149.3793945312 149.6649932861 149.9219970703 150.1392974854
150.3069000244 150.4154052734 150.453994751 150.4154052734 150.2910003662
150.0825958252 149.7872009277 149.421295166 148.9790039062 148.6105041504
148.4537963867 148.3894958496 148.3016052246 148.1770935059 147.9812927246
147.7093048096 147.37109375 146.8477935791 146.008895874 145.141998291
144.5276031494 144.1143035889 143.9898986816 143.8856048584 143.6318054199
143.4174957275 143.2864990234 143.0623016357 142.5054016113 141.7882995605
141.1291046143 140.5214996338 139.9530944824 139.4219055176 138.9358978271
138.3545074463 137.6127929688 136.7353973389 135.6278991699 134.5865936279
133.8249969482 133.2169036865 132.8267059326 132.3406982422 131.5686950684
130.6831054688 129.5832977295 128.4864044189 127.3839035034 126.3772964478
125.7251968384 125.3283004761 125.1872024536 124.9928970337 124.4825973511
123.6981964111 122.7227020264 121.8293991089 121.1376037598 120.7422027588
120.6100997925 120.5758972168 120.5606002808 120.5670013428 120.6046981812
120.6007003784 120.4916992188 120.3315963745 120.1095962524 119.8539962769
119.5574035645 119.2404022217 118.9794006348 118.7241973877 118.4630966187
118.2141036987 117.9476013184 117.6800003052 117.3757019043 117.1260986328
117.0184020996 117.0382003784 117.1747970581 117.4390029907 117.8712997437
```

```
118.2576980591 118.4234008789 118.2675018311 117.6381988525 116.8454971313
116.1668014526 115.6276016235 115.3054962158 115.1863021851 115.2897033691
115.6218032837 116.193397522 117.0054016113 118.025100708 119.2515029907
120.7152023315 121.818397522 121.9437026978 121.8116989136 122.081199646
122.7082977295 123.7736968994 125.2415008545 127.0976028442 129.4075012207
132.2528991699 135.2765960693 138.2637939453 139.9239044189 138.8262023926
136.4714050293 134.1123962402 131.8025054932 129.8002929688 128.3439941406
127.8338012695 127.9105987549 128.3433074951 129.0559997559 129.9243011475
130.8751983643 131.7978057861 132.7180023193 133.5726928711 134.4864959717
135.512298584 136.68359375 138.1136016846 139.7554016113 141.6273040771
143.6721038818 145.8202972412 148.0095977783 150.1974029541 152.1015014648
153.3849029541 154.387802124 155.3578033447 156.333694458 157.3941955566
158.5489044189 159.8464050293 161.3352050781 163.0746002197 165.0485992432
167.2823944092 169.7111968994 172.2919006348 174.9859924316 177.6979980469
180.4904022217 183.3995056152 186.3477020264 189.2326965332 192.1036071777
194.9620056152 197.8775024414 200.8930053711 204.2555999756 208.2855987549
212.4998931885 216.5361022949 220.379196167 223.8365020752 227.0325927734
229.9452972412 232.6804046631 235.3955993652 238.1390991211 240.9844055176
243.9270019531 247.0375976562 249.7958068848 251.6795043945 253.2756958008
255.1470031738 257.2087097168 259.5239868164 262.0270080566 264.6961975098
267.4737854004 270.308013916 273.253112793 276.3508911133 279.7150878906
283.3995056152 287.1480102539 290.6347045898 293.9198913574 297.0280151367
299,9838867188 302.8102111816 305.5198059082 308.1329956055 310.6563110352
313.1044921875 315.4809875488 317.794708252 320.0484008789 322.2478942871
324.3960876465 326.4977111816 328.5549926758 330.571685791 332.5498046875
334.4920043945 336.399597168 338.2745056152 340.1180114746 341.9313964844
343.7159118652 345.4729003906 347.2033081055 348.9083862305 350.5892028809
352.246887207 353.8823852539 355.496887207 357.0914001465 358.666809082
360.2239990234 361.7640075684 363.2875976562 364.7955932617 366.2886047363
367.7676086426 369.2333068848 370.6864013672 372.1272888184 373.5568847656
374.9757995605 376.3843994141 377.7832946777 379.1730957031 380.554107666
381.9270935059 383.2922058105 384.6500854492 386.0008850098 387.3453063965
388.6832885742 390.015411377 391.341796875 392.6628112793 393.9784851074
395.2893066406 396.5952148438 397.8963928223 399.1929931641 400.4851074219
401.7728881836 403.0562133789 404.3352966309 405.6101074219 406.8804931641
408.1466064453 409.4083862305 410.6658935547 411.9190063477 413.1676025391
414.411895752 415.6516113281 416.8865966797 418.1169128418 419.3424072266
420.5631103516 421.7786865234 422.9891052246 424.1942138672 425.3937988281
426.5875854492 427.7756958008 428.9577026367 430.1335144043 431.3030090332
432.4663085938 433.6232910156 434.7698974609 435.9047851562
-14.3489198685 -11.9188098907 -9.49286079407 -7.07494211197 -4.6637878418
-2.25940394402\ .1381790041924\ 2.528959035873\ 4.912899971008\ 7.290011882782
9.660238265991\ 12.02359008789\ 14.37998008728\ 16.72941017151\ 19.07173919678
21.40696907043\ 23.73492050171\ 26.0555305481\ 28.36858940125\ 30.67400932312
32.97151184082 35.26097106934 37.54203033447 39.81452178955 42.07801818848
44.33227920532 46.57682037354 48.81132125854 51.03520965576 53.24810028076
```

```
55,4493598938 57,63848114014 59,81480026245 61,97771835327 64,12651062012
66.26051330566 68.37893676758 70.48107147217 72.56607055664 74.63314056396
76.68144989014 78.71013641357 80.71838378906 82.70526123047 84.66993713379
86.61152648926 88.52916717529 90.42196655273 92.28913116455 94.12973022461
95.94302368164 97.72812652588 99.48435211182 101.210899353 102.9069976807
104.5720977783 106.2054977417 107.806602478 109.3749008179 110.9097976685
112.4108963013 113.8777999878 115.3103027344 116.707901001 118.0705032349
119.3979034424 120.6900024414 121.9467010498 123.1679992676 124.3538970947
125.5046005249 126.6201019287 127.7004013062 128.745803833 129.7563934326
130.7324066162 131.6737060547 132.5805053711 133.4528961182 134.2908935547
135.0944976807 135.8636932373 136.5986022949 137.2991027832 137.9653930664
138.5975036621 139.1959075928 139.7608032227 140.2931976318 140.7933044434
141.262802124 141.7023010254 142.1143951416 142.5 142.8628997803 143.2048950195
143.5305938721 143.8432006836 144.1457061768 144.4423980713 144.7306976318
145.0135040283 145.2799987793 145.5269927979 145.7400054932 145.9069976807
146.0209960938 146.0682067871 146.0449066162 145.9393005371 145.7595977783
145.5055999756 145.2147979736 144.9085998535 144.6407928467 144.4378051758
144.2888946533 144.157699585 144.0061950684 143.7929992676 143.4801940918
143.0384979248 142.4680938721 141.7485961914 141.0525970459 140.5077056885
140.1600952148 140.2368927002 140.2144012451 139.8885040283 139.5440979004
139.0966033936 138.5314025879 137.5628051758 136.3370056152 135.3123016357
134.3793029785 133.5160980225 132.7341003418 132.0252075195 131.2684936523
130.3874969482 129.4091949463 128.2133026123 127.1024017334 126.3541030884
125.7111968994 125.1470031738 124.4508972168 123.4207992554 122.3775024414
121.4160003662 120.5970993042 119.8305969238 119.2013015747 118.8666000366
118.6792984009 118.6947021484 118.5036010742 117.738899231 116.6654968262
115.4545974731 114.5212020874 114.3305969238 114.4791030884 114.4806976318
114.4863967896 114.5352020264 114.5492019653 114.5409011841 114.4558029175
114.2642974854 114.0174026489 113.7188034058 113.404800415 113.1149978638
112.8301010132 112.5972976685 112.3909988403 112.1948013306 112.0234985352
111.8373031616 111.6615982056 111.4896011353 111.3666000366 111.31199646
111.3678970337 111.5531005859 111.8143005371 112.1524963379 112.4348983765
112.5712966919 112.5077972412 112.1596984863 111.6692962646 111.1386032104
110.681602478 110.4132003784 110.3285980225 110.4695968628 110.8284988403
111.4175033569 112.2078018188 113.1213989258 114.1193008423 115.0932006836
115.8986968994 116.4050979614 116.8139038086 117.3524017334 118.1334991455
119.270401001 120.7798995972 122.5907974243 124.9121017456 127.9615020752
131.3025970459 135.0765991211 137.3560028076 135.8146972656 132.8511047363
130.3981933594 128.042098999 125.9116973877 124.4084014893 124.0510025024
124.3279037476 124.8226013184 125.5942993164 126.5231018066 127.5672988892
128.6072998047 129.6201019287 130.5148010254 131.4279937744 132.4521942139
133.6287994385 135.0229949951 136.6347961426 138.4635009766 140.537902832
142.8162994385 145.3771972656 148.721496582 151.4010009766 151.7028961182
151.3802032471 151.7922058105 152.4073944092 153.1887054443 154.1295013428
155.1920928955 156.445602417 157.9326934814 159.7153930664 161.8343963623
164.2153930664 166.75340271 169.4185028076 172.1493988037 174.9445037842
```

```
177.7677001953 180.6186981201 183.4470977783 186.3076934814 189.1920928955
192.2398986816 195.5733947754 199.2183074951 203.2704925537 207.508102417
211.7642974854 215.7812042236 219.2684936523 222.3948974609 225.2602996826
228.0065002441 230.7404022217 233.5424041748 236.4725952148 239.5500030518
243.0240020752 246.0657958984 247.7734069824 249.1103973389 250.9342041016
252.9624023438 255.2462005615 257.712890625 260.3309936523 263.048614502
265.8327941895 268.6672973633 271.3758850098 274.3775939941 278.0286865234
281.8359069824 285.3016052246 288.5812072754 291.6824035645 294.6220092773
297.4431152344 300.1462097168 302.7616882324 305.2893981934 307.7481994629
310.1379089355 312.4695129395 314.7434997559 316.9668884277 319.1408996582
321.270690918 323.3576965332 325.4059143066 327.4164123535 329.391998291
331.3335876465 333.2430114746 335.12109375 336.9693908691 338.7885131836
340.5799865723 342.3446960449 344.0837097168 345.7980041504 347.4887084961
349.1567993164 350.8034057617 352.4292907715 354.0356140137 355.6231079102
357.1928100586 358.7453918457 360.2817993164 361.8027038574 363.3089904785
364.8012084961 366.2803039551 367.7466125488 369.2011108398 370.6441040039
372.076385498 373.4984130859 374.9106140137 376.3135070801 377.7078857422
379.0938110352 380.4718933105 381.8424072266 383.2059020996 384.5625 385.912689209
387.2567138672 388.5947875977 389.9270935059 391.25390625 392.5754089355
393.8916015625 395.202911377 396.5090942383 397.8104858398 399.1070861816
400.3989868164 401.6861877441 402.9685974121 404.246307373 405.5192871094
406.7875061035 408.0510864258 409.3099060059 410.5639953613 411.8131103516
413.0573120117 414.2966003418 415.5307006836 416.7597045898 417.9834899902
419,2018127441 420.4144897461 421.6216125488 422.8226928711 424.0179138184
425.2067871094 426.3894042969 427.5653991699 428.7351074219 429.8976135254
431.0541992188 432.2026062012
-15.6426095963 -13.2188901901 -10.8089704514 -8.40962028503 -6.01610803604
-3.62920188904 -1.24893295765 1.124683976173 3.49161696434 5.851861000061
8.205369949341 10.5521402359 12.89208030701 15.22519016266 17.55135917664
19.8705291748 22.1825504303 24.48735046387 26.78473091125 29.07456016541
31.35659980774 33.63066864014 35.89646148682 38.15372848511 40.40211105347
42.64128112793 44.87080001831 47.09027862549 49.29919815063 51.49708938599
53,68333816528 55.857421875 58.01863098145 60.16637039185 62.29988098145
64.41848754883 66.52136230469 68.60775756836 70.67681884766 72.72772216797
74.75959777832 76.77158355713 78.76275634766 80.73223114014 82.67910003662
84.60246276855 86.5013885498 88.375 90.22239685059 92.04267120361 93.83499908447
95.59851074219 97.33242797852 99.03592681885 100.7082977295 102.3487014771
103.956703186 105.53150177 107.0725021362 108.5792007446 110.0512008667
111.4879989624 112.8892974854 114.254699707 115.5839996338 116.8770980835
118.1337966919\ 119.3539962769\ 120.5376968384\ 121.6848983765\ 122.7957000732
123.870300293 124.9086990356 125.9110031128 126.8775024414 127.8081970215
128.7032928467 129.5628967285 130.3871002197 131.1759033203 131.9293060303
132.6475067139\ 133.3302001953\ 133.9777069092\ 134.5897979736\ 135.1670074463
135.7093048096 136.2171936035 136.69140625 137.1324005127 137.5417022705
137.9201049805 138.2702941895 138.5935974121 138.8943023682 139.1750946045
139.44140625 139.6976928711 139.949005127 140.2006988525 140.4524993896
```

```
140.707901001 140.9570007324 141.1961975098 141.4075927734 141.5747070312
141.6947021484 141.7550048828 141.7512969971 141.6708984375 141.5220031738
141.3061981201 141.0675048828 140.8307952881 140.5914001465 140.3605041504
140.1416015625 139.9537963867 139.753692627 139.4936981201 139.1282958984
138.6295013428 138.0339050293 137.3070983887 136.6399993896 136.124206543
135.8939971924 136.1663970947 136.2675933838 136.1009979248 135.7718963623
134.832901001 133.7057037354 132.4409942627 130.8383026123 129.3125 127.9905014038
126.8889007568 125.9289016724 125.0552978516 124.1887969971 123.2632980347
122.2902984619 121.200302124 120.1854019165 119.3944015503 118.6751022339
117.9649963379 117.1557006836 116.1456985474 115.1714019775 114.3214035034
113.6387023926 113.0478973389 112.5845031738 112.3035964966 112.1094970703
111.9816970825 111.6707992554 110.9572982788 110.0326004028 109.0771026611
108.4348983765 108.3853988647 108.6031036377 108.7331008911 108.8069992065
108.8658981323 108.8716964722 108.7956008911 108.6209030151 108.3238983154
107.9733963013 107.5888977051 107.2198028564 106.9341964722 106.6927032471
106.5170974731 106.3886032104 106.2617034912 106.1620025635 106.0640029907
105.9719009399\ 105.8985977173\ 105.8490982056\ 105.8152999878\ 105.8672027588
106.0262985229 106.2382965088 106.5447006226 106.8190002441 106.9838027954
107.0435028076 106.8647994995 106.5506973267 106.1425018311 105.757598877
105.5337982178 105.4769973755 105.6644973755 106.0456008911 106.6188964844
107.3311004639 108.0988006592 108.8657989502 109.5731964111 110.2637023926
110.8908004761 111.5605010986 112.3085021973 113.2285003662 114.4577026367
116.0127029419 117.9157028198 120.2496032715 123.1216964722 126.2060012817
129.3339996338 131.1683044434 130.2666015625 128.1210021973 126.0227966309
123.9705963135 122.1831970215 120.9302978516 120.6007995605 120.8451004028
121.399597168 122.2304992676 123.2485961914 124.4210968018 125.6854019165
126.8599014282 127.7072982788 128.5102996826 129.5021972656 130.6627044678
132.0278015137 133.604598999 135.413192749 137.4608001709 139.7093048096
142.2588043213 145.2416992188 147.5140075684 148.0572967529 147.9237976074
148.1625061035 148.6168060303 149.2194061279 149.9591064453 150.841506958
151.8751983643 153.0569000244 154.5948944092 156.7097930908 159.1454925537
161.6678924561 164.2944946289 166.9855957031 169.7205047607 172.4671020508
175.2283935547 177.9832000732 180.7897949219 183.6398925781 186.7169036865
190.12840271 193.8582000732 198.0157928467 202.4411010742 207.1405029297
211.5021057129 214.7890930176 217.5834960938 220.321395874 223.0214996338
225.7532043457 228.5496063232 231.4418945312 234.4575958252 237.6871948242
240.56199646 242.5404052734 244.2218017578 246.1882019043 248.3408966064
250.7129058838 253.2422943115 255.9178924561 258.6795959473 261.4866027832
264.3042907715 267.0636901855 270.0315856934 273.4273986816 276.9549865723
280,2864990234 283,470703125 286,5003967285 289,3963928223 292,1796875
294.8616027832 297.4614868164 299.9848022461 302.4442138672 304.8421020508
307.1857910156 309.4772949219 311.7210998535 313.9194030762 316.0755004883
318.19140625 320.2698974609 322.312286377 324.3204956055 326.2956848145
328.2391052246 330.1516113281 332.0343017578 333.8880004883 335.7138061523
337.5126037598 339.2853088379 341.032989502 342.7567138672 344.4573059082
346.1358947754 347.7930908203 349.4302062988 351.0480041504 352.6473083496
```

```
354.2289123535 355.7937011719 357.3424072266 358 8758850098 360.3947143555
361.8996887207 363.3915100098 364.8706970215 366.3380126953 367.7937927246
369.2387084961 370.6734008789 372.0982055664 373.5137023926 374.9204101562
376.3186035156 377.7088012695 379.0913085938 380.4664001465 381.8345947266
383.196105957 384.5510864258 385.899810791 387.2426147461 388.579498291
389.9107055664 391.2365112305 392.5567016602 393.8717041016 395.1813964844
396.4859008789 397.7854003906 399.0797119141 400.3688049316 401.6528930664
402.9318847656 404.2058105469 405.474609375 406.7383117676 407.9967956543 409.25
410.4981079102 411.740814209 412.9779968262 414.2096862793 415.4357910156
416.6560974121 417.870513916 419.0787963867 420.2809143066 421.4765930176
422.665802002 423.8482971191 425.0244140625 426.1937866211 427.3525085449
428.499206543
-16.890630722 -14.4968395233 -12.1069698334 -9.72469139099 -7.34882116318
-4.979388237 -2.61642694473 -.259956985712 2.089986085892 4.433396816254
6.770222187042 9.100462913513 11.42403030396 13.74092006683 16.05100059509
18.35424041748 20.65048027039 22.93964958191 25.22151947021 27.49600982666
29.76280975342 32.02178955078 34.27259063721 36.51501083374 38.7486114502
40.97312927246 43.18804168701 45.39300918579 47.58742904663 49.77088165283
51.94269180298 54.10234069824 56.24908065796 58.38230895996 60.50122070312
62.60514068604 64.69319915771 66.76463317871 68.81855010986 70.85410308838
72.87037658691 74.86647033691 76.84146118164 78.79440307617 80.72435760498
82,63036346436 84,51151275635 86,36679077148 88,19535827637 89,99620819092
91.76851654053 93.51133728027 95.22389221191 96.90525817871 98.55474853516
100.1715011597 101.7548980713 103.3042984009 104.8190002441 106.2984008789
107.7421035767 109.1496963501 110.5206985474 111.8547973633 113.151802063
114.4113006592 115.6334991455 116.8180007935 117.9649963379 119.0743026733
120.1462020874 121.1807022095 122.1779022217 123.1380004883 124.0612030029
124.9476013184 125.7974014282 126.6107025146 127.3874969482 128.1280975342
128.8321990967 129.5001983643 130.1318054199 130.7272033691 131.2864990234
131.8096008301 132.2969055176 132.7485961914 133.1656036377 133.5480041504
133.8975982666 134.2147064209 134.5028991699 134.7628936768 135.0003967285
135.2176971436 135.4225006104 135.6190948486 135.8157043457 136.0180053711
136.2292022705 136.4535980225 136.6824035645 136.9143981934 137.1242980957
137.2911987305 137.4169006348 137.4810028076 137.4895935059 137.4306030273
137.30859375 137.1266021729 136.9210968018 136.7104034424 136.4727935791
136,1970062256 135.9093017578 135.6367950439 135.3502960205 135.0209960938
134.6047973633 134.0888061523 133.4792022705 132.7196044922 131.9866943359
131.3690032959 131.0348968506 131.274307251 131.8273925781 132.5554046631
132.4732971191 130.6844024658 128.3197021484 126.4701004028 124.8569030762
123.1277999878 121.5126037598 120.2473983765 119.1472015381 118.1636962891
117.2516021729 116.350402832 115.464302063 114.5358963013 113.6443023682
112.8182983398 112.0117034912 111.2197036743 110.4044036865 109.5494003296
108.7484970093\ 107.9985961914\ 107.3731994629\ 106.8470993042\ 106.4216995239
106.1082992554 105.7951965332 105.4493026733 104.9980010986 104.4320983887
103.867401123 103.3926010132 103.136100769 103.1184997559 103.2453994751
103.387298584 103.4937973022 103.55909729 103.5297012329 103.3990020752
```

```
103.141998291 102.7615966797 102.2983016968 101.7992019653 101.3631973267
101.0855026245 100.931602478 100.860496521 100.8290023804 100.7676010132
100.7115020752 100.6570968628 100.6396026611 100.6688995361 100.6906967163
100.6654968262 100.6306991577 100.6666030884 100.8041992188 101.1140975952
101.4691009521 101.7310028076 101.8833007812 101.8238983154 101.6222000122
101.3033981323 100.9629974365 100.7419967651 100.6988983154 100.9421005249
101.3777999878 101.9402008057 102.549697876 103.1435012817 103.6976013184
104.185798645 104.7578964233 105.4476013184 106.2746963501 107.1605987549
108.1942977905 109.4792022705 111.0618972778 113.0311965942 115.2983016968
117.8611984253 120.3488006592 122.4226989746 123.6539993286 123.5712966919
122.619102478 121.198600769 119.6417999268 118.37159729 117.4879989624
117.2144012451 117.4271011353 118.0306015015 118.9506988525 120.0589981079
121.3383026123 122.7772979736 124.0976028442 124.9102020264 125.6407012939
126.620300293 127.7693023682 129.1065979004 130.6582946777 132.4360046387
134.4273986816 136.5657043457 138.7696990967 140.9145050049 142.6072998047
143.6067047119 144.141998291 144.554901123 144.9519958496 145.432800293
146.0308074951 146.7808074951 147.6820068359 148.6407012939 149.9906005859
152,0894927979 154,5451049805 157,0095062256 159,5715026855 162,1907958984
164.8446044922 167.5043945312 170.1800994873 172.8491973877 175.5773010254
178.3536987305 181.338104248 184.6434936523 188.3516998291 192.5778045654
197.1627044678 202.2136993408 206.8206939697 209.9326934814 212.4824981689
215.165802002 217.8289031982 220.5323944092 223.2843017578 226.057800293
228.8560028076 231.6450958252 234.2563018799 236.5852966309 238.7738037109
241.0310058594 243.3883972168 245.9208068848 248.5839996338 251.4073028564
254.2937927246 257.2062072754 260.1510925293 263.0909118652 266.1203918457
269.2236938477 272.3721923828 275.4757080078 278.5112915039 281.4374084473
284.2634887695 286.99609375 289.642791748 292.220489502 294.7314147949 297.1875
299.5891113281 301.9429016113 304.2493896484 306.512512207 308.7333984375
310.9151916504 313.0591125488 315.167388916 317.2409973145 319.2815856934
321.2898864746 323.266998291 325.2135009766 327.1304016113 329.0181884766
330.878112793 332.7107849121 334.5170898438 336.2979125977 338.0544128418
339,7872924805 341.4975891113 343.1860961914 344.8539123535 346.5015869141
348.1304016113 349.7409057617 351.3340148926 352.9104003906 354.4708862305
356.0162963867 357.547088623 359.0639953613 360.5679016113 362.0592041016
363.5385131836 365.0061950684 366.463104248 367.9096984863 369.3463134766
370.7735900879 372.1918029785 373.6014099121 375.0028076172 376.3963012695
377.7822875977 379.1611022949 380.5328979492 381.8978881836 383.2565002441
384.6087036133 385.9547119141 387.294708252 388.62890625 389.9573059082
391,2799987793 392,5969848633 393,9085083008 395,2145080566 396,5148925781
397.8099060059 399.0994873047 400.383605957 401.6622009277 402.9353942871
404.2030944824 405.4653015137 406.7219848633 407.9729919434 409.2184143066
410.4578857422 411.6915893555 412.9193115234 414.1408996582 415.3562927246
416.5651855469 417.7676086426 418.9632873535 420.1521911621 421.3344116211
422.5090942383 423.6778869629 424.838104248
-18.1450805664 -15.7581501007 -13.3844404221 -11.0206899643 -8.66245269775
-6.31048679352 -3.96482205391 -1.62548398972 \ 0.707494020462 \ 3.034100055695
```

```
5.354289054871 7.668049812317 9.975312232971 12.27604961395 14.57015991211
16.85758972168 19.13820075989 21.41189002991 23.67847061157 25.93781089783
28.18964004517 30.43379974365 32.66994094849 34.89783096313 37.11706161499
39.32730102539 41.52807998657 43.71899032593 45.89944839478 48.06900024414
50.22695922852 52.37277984619 54.50571060181 56.62509155273 58.73014068604
60.82009887695\ 62.8941192627\ 64.95137786865\ 66.99095916748\ 69.0119934082
71.01349639893 72.99459838867 74.95427703857 76.89157867432 78.8055267334
80.69510650635 82.55937957764 84.39730072021 86.20796966553 87.99034881592
89,7435836792 91.4666595459 93.1587677002 94.81897735596 96.44650268555
98.04052734375 99.60034179688 101.1251983643 102.6145019531 104.0675964355
105.4840011597 106.8631973267 108.2048034668 109.5084991455 110.7739028931
112.0009994507 113.1893997192 114.3391036987 115.4502029419 116.5224990845
117.5562973022 118.5514984131 119.5083999634 120.4272003174 121.3078994751
122.1509017944 122.956199646 123.7239990234 124.454498291 125.1476974487
125.8035964966 126.4224014282 127.0039978027 127.548500061 128.0556945801
128.5260009766 128.9593048096 129.3558959961 129.716293335 130.040802002
130.3307952881 130.5868988037 130.8123016357 131.0083007812 131.1804962158
131.3323059082 131.4718933105 131.6051940918 131.7416992188 131.8894042969
132.0540008545 132.2422943115 132.4476928711 132.6690063477 132.8737030029
133.0404968262 133.166305542 133.2207946777 133.2236938477 133.1712036133
133.0567932129 132.8979949951 132.7131958008 132.4998931885 132.2337036133
131.9105987549 131.5482940674 131.1589050293 130.7630004883 130.3656005859
129.9109954834 129.4066009521 128.8009033203 128.0090942383 127.1455001831
126.1899032593 125.4608001709 125.2108001709 126.1539993286 129.5904998779
131.2785949707 126.8077011108 121.2501983643 119.0317001343 117.9551010132
116.4964981079\ 115.0030975342\ 113.6785964966\ 112.4989013672\ 111.4942016602
110.6091003418 109.7786026001 108.9963989258 108.1978988647 107.4051971436
106.6167984009 105.8141021729 105.0150985718 104.2422027588 103.4919967651
102.7988967896\ 102.1719970703\ 101.6129989624\ 101.132598877\ 100.7275009155
100.4223022461 100.0731964111 99.58006286621 99.04988098145 98.50727844238
98.14647674561 98.08293151855 98.16307067871 98.28579711914 98.41837310791
98.54711151123 98.64710235596 98.68005371094 98.61192321777 98.42460632324
98.10749053955 97.65878295898 97.0905380249 96.39028930664 95.80963897705
95.60513305664\ 95.61296081543\ 95.71038818359\ 95.81001281738\ 95.78151702881
95.71145629883 95.63102722168 95.64031982422 95.85717010498 96.03814697266
95.96787261963 95.76978302002 95.52559661865 95.47686004639 95.91649627686
96.49088287354 96.87576293945 97.11234283447 97.13680267334 97.00611877441
96.74420928955 96.40975189209 96.06307220459 95.93511199951 96.30877685547
96.89499664307 97.47073364258 98.00354003906 98.44004058838 98.77503204346
98.95567321777 99.31056976318 100.1108016968 101.1237030029 102.1061019897
103.172996521 104.403503418 105.8880004883 107.7092971802 109.737197876
112.0052032471 114.0686035156 115.6733016968 116.7950973511 117.0307998657
116.7242965698 115.9196014404 114.8965988159 114.112701416 113.5972976685
113.5690002441 113.9244995117 114.6556015015 115.6775970459 116.8584976196
118.1751022339 119.5810012817 120.8771972656 121.829498291 122.6995010376
123.7170028687 124.8681030273 126.1843032837 127.6707000732 129.3455963135
```

```
131 1766052246 133.1425933838 135.0404968262 136.7765960693 138.2808074951
139.3592987061 140.1800994873 140.7673034668 141.2062072754 141.7075958252
142.2919006348 143.0182037354 143.8896026611 144.899307251 146.2592926025
148.1860961914 150.436706543 152.7855987549 155.2402038574 157.7648010254
160.3267974854 162.8894042969 165.4638061523 168.0265045166 170.6318969727
173.2890930176 176.0847015381 179.0668029785 182.5305023193 186.8226928711
191.5265045166 196.366897583 200.7761993408 204.1143951416 206.9378967285
209.6954956055 212.3802032471 215.0469055176 217.6896972656 220.3191986084
222.9107055664 225.4597015381 227.9830932617 230.4503936768 232.9337005615
235,4618988037 238.0690002441 240.8294067383 243.716506958 246.7673034668
249.8670043945 252.9777984619 256.0931091309 259.1207885742 262.1054077148
265.0557861328 267.9522094727 270.8392028809 273.7036132812 276.499206543
279.2300109863 281.8923034668 284.4924926758 287.0378112793 289.5311889648
291,9786987305 294.3812866211 296.7421875 299.0621948242 301.3429870605
303.5860900879 305.7926940918 307.9642028809 310.1018066406 312.2063903809
314.2789001465 316.3200073242 318.330291748 320.3104858398 322.2611083984
324.1828918457 326.076385498 327.9425048828 329.7821044922 331.5957946777
333.3847045898 335.149597168 336.8913879395 338.6108093262 340.3089904785
341.9866027832 343.6445922852 345.2838134766 346.9049987793 348.5087890625
350.0961914062 351.6676940918 353.2242126465 354.766204834 356.2944946289
357.8096008301 359.3120117188 360.8024902344 362.2814941406 363.7495117188
365.2072143555 366.6546936035 368.0927124023 369.5216064453 370.9417114258
372.3533935547 373.7569885254 375.1528930664 376.5412902832 377.9224853516
379.2965087891 380.6637878418 382.0245056152 383.3786010742 384.7265014648
386.0681152344 387.403503418 388.7329101562 390.0563049316 391.3738098145
392.6853027344 393.9910888672 395.2909851074 396.5851135254 397.8734130859
399.1559143066 400.4327087402 401.7036132812 402.9686889648 404.2279968262
405.4812927246 406.7284851074 407.9696960449 409.2047119141 410.4332885742
411.6554870605 412.8711853027 414.0801086426 415.2821960449 416.4773864746
417.6657104492 418.8471069336 420.0176086426 421.1756896973
-19.3561496735 -16.9986591339 -14.6448698044 -12.2982196808 -9.95762252808
-7.62312602997 -5.29475402832 -2.9725420475 -.656517982483 1.653306007385
3.956881999969\ 6.254211902618\ 8.545214653015\ 10.82989025116\ 13.10809993744
15.37983989716\ 17.64492988586\ 19.90331077576\ 22.15476036072\ 24.39919090271
26.63628005981 28.86590003967 31.08766937256 33.30139923096 35.50659942627
37.70301055908 39.89007949829 42.06742858887 44.23443984985 46.39065933228
48.53535079956 50.66799163818 52.78775024414 54.89400863647 56.98588943481
59.06267929077 61.12342834473 63.16733169556 65.19341278076 67.20078277588
69.18845367432 71.15543365479 73.1007232666 75.02332305908 76.92220306396
78.7963180542 80.6446762085 82.46620178223 84.25994873047 86.0248336792
87.75995635986 89.4642791748 91.13694000244 92.77693939209 94.3835067749
95,95572662354 97,49291992188 98,99421691895 100,4590988159 101,8867034912
103.276802063 104.6285018921 105.9417037964 107.2157974243 108.4506988525
109.6460037231 110.8016967773 111.9175033569 112.9934997559 114.0297012329
115.0261993408 115.983001709 116.9004974365 117.7787017822 118.6177978516
119.4181976318 120.1798019409 120.9030990601 121.5880966187 122.2350006104
```

122.8435974121 123.4143981934 123.9469985962 124.4417037964 124.8983001709 125.3169021606 125.6976013184 126.0402984619 126.3454971313 126.6129989624 126.8443984985 127.0394973755 127.2023010254 127.3332977295 127.4394989014 127.5235977173 127.5959014893 127.6615982056 127.7338027954 127.8197021484 127.9298019409 128.0702056885 128.2402038574 128.4364929199 128.6369934082 128.811706543 128.9293060303 128.9477996826 128.9046020508 128.8224029541 128.7142028809 128.5818023682 128.3948974609 128.1320953369 127.8115005493 127.4569015503 127.0288009644 126.4950027466 125.9291000366 125.439201355 124.9449996948 124.4829025269 123.8843994141 123.0226974487 122.0587997437 120.7393035889 119.6820983887 119.0662002563 119.9648971558 125.4224014282 128.7445983887 122.2284011841 114.3011016846 112.0236968994 111.2823028564 109.893699646 108.5552978516 107.2571029663 106.0686035156 105.1166000366 104.3323974609 103.6220016479 102.9735031128 102.3038024902 101.608001709 100.8713989258 100.1169967651 99.37056732178 98.66954803467 98.00875854492 97.41919708252 96.89447021484 96.42134094238 95.98538208008 95.58702087402 95.30374908447 94.96887969971 94.44441223145 93.91564178467 93.4370803833 93.20245361328 93.38942718506 93.71085357666 93.9024810791 94.03471374512 94.14330291748 94.18625640869 94.17037963867 94.04811859131 93.8198928833 93.46073913574 92.98452758789 92.38204193115 91.57079315186 90.91340637207 90.80004119873 90.93952941895 91.15104675293 91.35391235352 91.33483123779 91.25105285645 91.13556671143 91.11895751953 91.45120239258 91.72849273682 91.60764312744 91.30885314941 90.88461303711 90.69312286377 91.24878692627 91.98819732666 92.43054199219 92.71453857422 92.78352355957 92.68538665771 92.46794891357 92.1576385498 91.73336791992 91.53282928467 92.00791168213 92.68628692627 93.23686981201 93.6957321167 94.01275634766 94.20384979248 94.15944671631 94.32453155518 95.15982055664 96.24780273438 97.23045349121 98.26197052002 99.39549255371 100.6641998291 102.1848983765 103.890296936 105.8616027832 107.7230987549 109.1672973633 110.2335968018 110.6668014526 $110.7182998657\ 110.3705978394\ 109.8625030518\ 109.5735015869\ 109.4688034058$ 109.7634963989 110.3655014038 111.278503418 112.4184036255 113.6595993042 114.9776000977 116.2855987549 117.5328979492 118.6464004517 119.7108001709 120.8063964844 121.9732971191 123.2703018188 124.6850967407 126.2257003784 127,849899292 129,5695037842 131.2366027832 132.7575073242 134.1396942139 135.2763061523 136.2203063965 136.9264984131 137.4938049316 138.095993042 138.7427062988 139.5090942383 140.4384002686 141.5879058838 143.0106048584 144.7481994629 146.7456054688 148.9266967773 151.2527008057 153.6622924805 156.1280975342 158.6000976562 161.0670013428 163.500793457 165.9532928467 168.4544067383 171.0758972168 173.7474060059 176.9264984131 181.1784973145 185.7855072021 190.1894989014 194.3018035889 197.9167022705 201.1405029297 204.0785980225 206.8153076172 209.4465026855 211.9763031006 214.4523010254 216.8571014404 219.2071990967 221.6472015381 224.2216949463 226.9326934814 229.6817016602 232.5167999268 235.4949035645 238.5989990234 241.9064025879 245.2967987061 248.7274932861 252.0507965088 255.1280975342 258.0263977051 260.8196105957 263.5487060547 266.2614135742 268.9559936523 271.6153869629 274.2466125488 276.8342895508 279.3865966797 281.8980102539 284.3735046387 286.8118896484 289.2153015137 291.5830078125 293.9164123535 296.2149963379

```
298.479888916 300.7113952637 302.9101867676 305.0769958496 307.2121887207
309.31640625 311.3900146484 313.4331054688 315.4465026855 317.4305114746
319.3857116699 321.3124084473 323.2117004395 325.0840148926 326.9301147461
328.7510986328 330.5474853516 332.3204040527 334.0704040527 335.798614502
337.5057067871 339.1926879883 340.8601074219 342.5090026855 344.1400146484
345,75390625 347,3514099121 348,9331970215 350,5 352,0523986816 353,591003418
355.1164855957 356.6293029785 358.1300964355 359.6193847656 361.0976867676
362.5653076172 364.0228881836 365.4707946777 366.9093017578 368.3388977051
369.7598876953 371.1726989746 372.5773925781 373.974395752 375.3638000488
376.7460021973 378.1210021973 379.4891052246 380.8503112793 382.2048950195
383.5528869629 384.8944091797 386.2294921875 387.5582885742 388.8807067871
390.1969909668 391.5069885254 392.8110046387 394.1087036133 395.400390625
396.6860046387 397.9655151367 399.2388916016 400.5061950684 401.7672119141
403.0220031738 404.2705078125 405.5126037598 406.7481079102 407.9769897461
409.1991882324 410.4146118164 411.6228942871 412.8240966797 414.0183105469
415.2048034668 416.3851928711 417.5567932129
-20.5736999512 -18.2235393524 -15.88601017 -13.5578403473 -11.2348804474
-8.91784000397 -6.60675811768 -4.30166387558 -2.00258302689 .2904750108719
2.577471017838 4.85840177536 7.133204936981 9.401866912842 11.66429042816
13.92043018341 16.17015075684 18.4133605957 20.64987945557 22.87957000732
25.10218048096 27.31752967834 29.5252494812 31.72513008118 33.9167098999
36.09968185425 38.27350997925 40.4377784729 42.59188842773 44.73532104492
46.86737823486 48.987449646 51.09474945068 53.18856811523 55.26805877686
57.33243179321 59.38072967529 61.41210174561 63.42555999756 65.42014312744
67.39485168457 69.34864807129 71.28050231934 73.18934631348 75.07412719727
76.93376922607 78.76719665527 80.57334136963 82.35115814209 84.09957122803
85.81758880615 87.50417327881 89.15837097168 90.77919769287 92.36578369141
93.91722869873 95.43273162842 96.91150665283 98.35285949707 99.75608062744
101.1205978394 102.4458999634 103.7315979004 104.9770965576 106.1822967529
107.3468017578 108.4704971313 109.5532989502 110.5951004028 111.5960006714
112.5559997559 113.475402832 114.3542022705 115.1927032471 115.9910964966
116.7497024536 117.4686965942 118.148399353 118.7888031006 119.390296936
119.952796936 120.4765014648 120.9614028931 121.4076004028 121.8147964478
122.1832962036 122.5127029419 122.8030014038 123.0541000366 123.2658004761
123.4391021729 123.5739974976 123.6736984253 123.739402771 123.7777023315
123.7927017212 123.793800354 123.7883987427 123.7888031006 123.8053970337
123.848197937 123.9253005981 124.0404968262 124.1951980591 124.380897522
124.5969009399 124.7266998291 124.6373977661 124.4671020508 124.322303772
124.2037963867 124.1380996704 123.9764022827 123.56199646 123.103302002
122,8158035278 122,4150009155 121.6220016479 120.7677001953 120.1511993408
119.6182022095 119.1417999268 118.4844970703 117.5187988281 116.4553985596
115.09400177 113.9998016357 113.65599823 114.6250991821 118.3110961914
120.2537002563 115.779800415 109.9441986084 107.1242980957 105.5361022949
103.8798980713 102.3395004272 101.0418014526 99.93000030518 99.05880737305
98.41661834717 97.90838623047 97.45467376709 96.9464263916 96.36354064941
95.65872955322 94.92961120605 94.26367950439 93.65120697021 93.06687927246
```

92.56239318848 92.1812210083 91.85035705566 91.51986694336 91.20529174805 90.94738006592 90.65904998779 90.26656341553 89.88494110107 89.56369018555 89,44370269775 89.61366271973 89.87246704102 90.024559021 90.10150146484 90.1403427124 90.11769866943 90.02935028076 89.85794830322 89.59931945801 89.24548339844 88.79656219482 88.26313018799 87.63609313965 87.1552734375 87.06945037842 87.19135284424 87.3709564209 87.53421783447 87.542137146 87.48262023926 87.37684631348 87.34107208252 87.52245330811 87.67096710205 87.57745361328 87.36083221436 87.09911346436 87.04202270508 87.4822769165 88.07308959961 88.47496032715 88.73552703857 88.80722808838 88.73737335205 88.5648727417 88.32727050781 88.05386352539 87.97241973877 88.35452270508 88.89737701416 89.3599395752 89.73655700684 89.97794342041 90.11348724365 90.10695648193 90.27432250977 90.91702270508 91.78827667236 92.67388153076 93.60005187988 94.57462310791 95.58442687988 96.6283416748 97.92070007324 99.76740264893 101.6299972534 103.0196990967 104.0541000366 104.5905990601 104.8491973877 104.8391036987 104.7536010742 104.8787002563 105.182800293 105.81590271 106.7035980225 107.8121032715 109.0726013184 110.4057006836 111.7574005127 113.0606002808 114.3279037476 115.5195999146 116.6871032715 117.8516998291 119.0410003662 120.3252029419 121.679397583 123.1128997803 124.5699005127 126.0214996338 127.4580001831 128.8914031982 130.2597045898 131.4270935059 132.4407958984 133.2548065186 133.9553985596 134.6533966064 135.3867950439 136.2308959961 137.2362976074 138.4591064453 139.8807983398 141.5319061279 143.3739929199 145.4028930664 147.5886993408 149.8699035645 152.2281036377 154.6367950439 157.0175018311 159.2716064453 161.5252075195 163.8778991699 166.3672027588 169.0101013184 172.108505249 176.0099029541 180.1985931396 184.2819976807 188.233001709 191.8822937012 195.2814025879 198.3628997803 201.1770019531 203.8177032471 206.2971954346 208.6607055664 210.8858947754 212.9376068115 215.1844024658 217.9548034668 220.9557952881 223.8766937256 226.8598022461 229.9604034424 233.2229003906 236.7565002441 240.4734039307 244.3993988037 248.0971069336 251.0997009277 253.7749023438 256.4193115234 259.0163879395 261.6012878418 264.1637878418 266.7203063965 269.2673950195 271.7956848145 274.3055114746 276.7898864746 279.2499084473 281.6825866699 284.088104248 286.4645996094 288.8121948242 291.129486084 293.416809082 295.6734924316 297.8999938965 300.0960083008 302.2618103027 304.3973999023 306.503112793 308.5788879395 310.6250915527 312.6419067383 314.6299133301 316.5895080566 318.5213012695 320.4258117676 322.303894043 324.1564025879 325.9838867188 327.7874145508 329.5675048828 331.3252868652 333.0614929199 334.7768859863 336.4721984863 338.1484069824 339.8062133789 341.4462890625 343.0693054199 344.6760864258 346.2672119141 347.8434143066 349.4052124023 350.9533081055 352.4881896973 354.0104980469 355.520690918 357.0192871094 358.5067138672 359.9834899902 361.4501037598 362.9067993164 364.3540039062 365.7921142578 367.2214050293 368.6422119141 370.0548095703 371.4592895508 372.8559875488 374.2452087402 375.6268920898 377.0013122559 378.3685913086 379.7289123535 381.0822143555 382.4288024902 383.7685852051 385,1018066406 386.428314209 387.7482910156 389.0617980957 390.3688049316 391.6694946289 392.9637145996 394.2514953613 395.532989502 396.808013916 398.0765991211 399.3387145996 400.5942993164 401.8434143066 403.0856018066

```
404.321105957 405.5497131348 406.7712097168 407.9855957031 409.1926879883
410.392791748 411.5857849121 412.7674865723 413.9366149902
-21.750120163 -19.428899765 -17.1111392975 -14.8001098633 -12.4947900772
-10.1952199936 -7.90143918991 -5.61347198486 -3.3313369751 -1.0550429821
1.21537899971 3.479938030243 5.738565921783 7.991278171539 10.23795986176
12,47859954834 14,71304035187 16,94124031067 19,16296958923 21,37816047668
23.5864906311 25.78783988953 27.98180007935 30.1681804657 32.34648895264
34.51644897461 36.67747116089 38.82918930054 40.97090911865 43.10214996338
45.22216033936 47.33034896851 49.42584991455 51.50799179077 53.57582855225
55.62858963013 57.66527175903 59.68497848511 61.68669128418 63.66941833496
65.63210296631 67.57367706299 69.49305725098 71.38916015625 73.26085662842
75.10703277588 76.92656707764 78.71835327148 80.48129272461 82.21424102783
83.91620635986 85.58606719971 87.22286987305 88.82552337646 90.39318847656
91.92482757568 93.41970825195 94.87689971924 96.29576873779 97.6754989624
99.01558685303 100.3152999878 101.5744018555 102.7922973633 103.9686965942
105.103302002 106.1959991455 107.24659729 108.2550964355 109.221496582
110.1460037231 111.0286026001 111.8696975708 112.6692962646 113.4278030396
114.1455001831 114.8227005005 115.459602356 116.0563964844 116.6135025024
117.1307983398 117.6088027954 118.0470962524 118.4461975098 118.8054962158
119.1253967285 119.4051971436 119.6446990967 119.8435974121 120.0009994507
120.1177978516 120.1930999756 120.2305984497 120.2305984497 120.2008972168
120.1452026367 120.0739974976 119.9943008423 119.9200973511 119.8603973389
119.8290023804 119.8309020996 119.8770980835 119.96849823 120.1016998291 120.3125
120.425201416 120.2194976807 119.9261016846 119.7085037231 119.5341033936
119.4741973877 119.3031005859 118.7419967651 118.1256027222 117.865196228
117.4587020874 116.4085006714 115.2987976074 114.5596008301 113.9653015137
113.5014038086 112.9534988403 112.1352005005 110.9757003784 109.354598999
108.1328964233 108.1612014771 108.9872970581 110.1894989014 110.5274963379
108.8608016968 106.147102356 103.2647018433 100.5177001953 98.21128845215
96.3913269043 95.1205291748 94.2513885498 93.57475280762 93.08833312988
92.77378845215 92.49709320068 92.1420135498 91.68411254883 91.04595947266
90.3770980835 89.8055267334 89.28587341309 88.75508117676 88.30593109131
88.02757263184 87.80786895752 87.57621002197 87.34755706787 87.14290618896
86.94074249268 86.75244140625 86.58965301514 86.45478820801 86.4153213501
86.44708251953 86.51413726807 86.53901672363 86.50676727295 86.45707702637
86.35037231445 86.1919631958 85.97164916992 85.69927215576 85.36929321289
84.98021697998 84.58415222168 84.23267364502 83.99465179443 83.95983886719
84.03205108643 84.1333770752 84.23362731934 84.23403930664 84.18730926514
84.08363342285 83.97360992432 83.93614959717 83.89956665039 83.83673095703
83.78251647949 83.79540252686 83.93235778809 84.25187683105 84.62338256836
84.90863800049 85.09496307373 85.13275909424 85.07642364502 84.94484710693
84.80653381348 84.73927307129 84.79183197021 85.06154632568 85.41187286377
85,76318359375 86,06804656982 86,25546264648 86,3911819458 86,49153137207
86.68389892578 87.08709716797 87.65435028076 88.36911010742 89.14965057373
89.96508789062 90.76764678955 91.44149017334 92.381690979 94.14037322998
96.00179290771 97.3353805542 98.35343170166 98.91631317139 99.23950195312
```

```
99.39608001709 99.60320281982 100.1061019897 100.8323974609 101.8460006714
103.0182037354 104.3285980225 105.7148971558 107.133102417 108.5382003784
109.8727035522 111.165802002 112.4196014404 113.651802063 114.8699035645
116.0924987793 117.3765029907 118.6847000122 120.0354003906 121.3677978516
122.6213989258 123.8892974854 125.2848968506 126.6588973999 127.8202972412
128.8609008789 129.754699707 130.5690002441 131.3746032715 132.2117004395
133.1562042236 134.2344055176 135.5014038086 136.9253997803 138.5151977539
140.2581939697 142.1622009277 144.2066040039 146.3468017578 148.5755004883
150.8928070068 153.1748962402 155.2537994385 157.328994751 159.5482025146
161.9506072998 164.6152038574 167.6260986328 171.0975952148 174.8069000244
178.603805542 182.3963928223 186.0348052979 189.5016021729 192.6779022217
195,5803070068 198.2601013184 200.7156066895 203.021697998 205.1665039062
207.029800415 209.1394042969 212.0431060791 215.2205963135 218.1972045898
221.2104949951 224.3148956299 227.653793335 231.3690948486 235.3531036377
239.6864013672 243.7062988281 246.6999053955 249.2415008545 251.8273010254
254.3229980469 256.8106079102 259.2956848145 261.7804870605 264.2746887207
266.7586975098 269.241394043 271.7059020996 274.1585998535 276.5892028809
279.0014038086 281.3887023926 283.7529907227 286.0899963379 288.4010009766
290.6832885742 292.9378967285 295.1630859375 297.3594970703 299.5262145996
301.6637878418 303.7716064453 305.8500976562 307.8992004395 309.9194946289
311.9111938477 313.8749084473 315.8110046387 317.720489502 319.6037902832
321.4617919922 323.2952880859 325.1050109863 326.8918151855 328.6564025879
330.399810791 332.1224975586 333.825592041 335.5096130371 337.1752929688
338.8234863281 340.4547119141 342.0697937012 343.6694030762 345.2539978027
346.8243103027 348.3807983398 349.9241943359 351.4548950195 352.9733886719
354.4802856445 355.9760131836 357.4607849121 358.9353942871 360.3999023438
361.8547058105 363.3002929688 364.7367858887 366.1646118164 367.5838928223
368.9949035645 370.3978881836 371.7927856445 373.1802062988 374.5599060059
375.9321899414 377.297088623 378.6549072266 380.0054931641 381.3489990234
382.6856079102 384.0152893066 385.3381958008 386.6542053223 387.9635009766
389.2661132812 390.5620117188 391.8512878418 393.1339111328 394.4099121094
395.679107666 396.9417114258 398.1973876953 399.4461975098 400.6879882812
401.9227905273 403.150390625 404.3706054688 405.5834960938 406.7893066406
407.9869995117 409.1784057617 410.3608093262
-22.9330291748 -20.619550705 -18.3181495667 -16.0255699158 -13.7378902435
-11.4558000565 -9.17932987213 -6.90850019455 -4.64331912994 -2.38379192352
-.129935994744 2.118258953094 4.360751152039 6.597544193268 8.828556060791
11.05377006531 13.27305984497 15.48635959625 17.69348907471 19.89432907104
22,08863067627 24,27622032166 26,45672988892 28,62993049622 30,79537010193
32,95272064209 35.1014213562 37.24103927612 39.37092971802 41.49055099487
43.59917068481 45.69610977173 47.7805480957 49.85173034668 51.90871810913
53.95066833496 55.97658157349 57.98551177979 59.97639083862 61.94820022583
63.89981842041 65.83016204834 67.73808288574 69.62243652344 71.48209381104
73.31582641602 75.12254333496 76.90101623535 78.65013885498 80.3687210083
82.05570220947 83.70990753174 85.3303527832 86.91591644287 88.46566009521
89,97857666016 91.4538192749 92.8904876709 94.28785705566 95.64511108398
```

96.96169281006 98.23690795898 99.47032928467 100.6614990234 101.8099975586 102.9156036377 103.9782028198 104.9974975586 105.9736022949 106.90650177 107.7962036133 108.6429977417 109.4470977783 110.2087020874 110.9281997681 111.6059036255 112.2419967651 112.837097168 113.3912963867 113.9049987793 114.3783035278 114.8115997314 115.2048034668 115.5580978394 115.8712005615 116.144203186 116.3760986328 116.5668029785 116.7151031494 116.820098877 116.8816986084 116.8988037109 116.8743972778 116.8091964722 116.7106018066 116.5836029053 116.4375991821 116.2817993164 116.1277008057 115.9859008789 115.868598938 115.7864990234 115.7427978516 115.7397003174 115.7688980103 115.831703186 115.8067016602 115.5610961914 115.2332992554 114.9318008423 114.6529998779 114.4197998047 114.0873031616 113.5123977661 112.867401123 112.3573989868 111.6902008057 110.5837020874 109.4597015381 108.6154022217 107.9927978516 107.6887969971 107.5071029663 107.4692993164 106.5820999146 103.4673995972 100.8309020996 101.2620010376 102.5006027222 103.1968994141 103.5335998535 102.9962005615 101.6194992065 99.0188369751 95.72221374512 92.7259979248 90.51670837402 89.58157348633 89.23789978027 88.86531829834 88.57781219482 88.38572692871 88.21161651611 87.98137664795 87.65473175049 87.17352294922 86.65167236328 86.16668701172 85.70414733887 85.22538757324 84.80425262451 84.51287078857 84.28948974609 84.0906829834 83.92095947266 83.79605865479 83.71933746338 83.70039367676 83.70287322998 83.71671295166 83.71750640869 83.66513824463 83.57760620117 83.43919372559 83.25611877441 83.07096862793 82.86450195312 82.63778686523 82.38806152344 82.11173248291 81.82002258301 81.50771331787 81.24611663818 81.07482147217 81.00092315674 81.08574676514 81.19621276855 81.30948638916 81.39674377441 81.33911132812 81.22203826904 81.04293823242 80.81523132324 80.65046691895 80.53434753418 80.46723937988 80.50491333008 80.64621734619 80.87359619141 81.24933624268 81.58323669434 81.7279510498 81.78230285645 81.76683044434 81.7068862915 81.60389709473 81.53579711914 81.55731201172 81.66036224365 81.91249084473 82.19438934326 82.48178100586 82.74189758301 82.8655090332 82.95825958252 83.03868865967 83.15096282959 83.41458892822 83.80110931396 84.35076904297 85.00749206543 85.71785736084 86.4440612793 87.14842987061 88.0777130127 89.51698303223 91.04865264893 92.24101257324 93.16339111328 93.7156829834 94.032081604 94.12698364258 94.41914367676 95.34973907471 96.59581756592 97.95848846436 99.39663696289 100.8932037354 102.4093017578 103.8918991089 $105.3360977173\ 106.7089004517\ 108.0355987549\ 109.3397979736\ 110.6283035278$ 111.9030990601 113.1723022461 114.4653015137 115.7592010498 117.0610961914 118.3310012817 119.5395965576 120.7599029541 122.0548019409 123.3352966309 124.4822006226 125.5370025635 126.4860992432 127.3871994019 128.2848968506 129.2171936035 130.2436065674 131.3827056885 132.6782073975 134.0995025635 135.6479949951 137.3162994385 139.1174926758 141.0321044922 143.0364990234 145.117401123 147.2574005127 149.3731994629 151.3652038574 153.3650054932 155.4770050049 157.7731933594 160.3146972656 163.1204986572 166.2772979736 169.6490936279 173.2118988037 176.8697052002 180.4662017822 183.967300415 187.2351074219 190.2382049561 192.9300994873 195.3845977783 197.69140625 199.8618011475 201.8881072998 204.1217041016 206.9033966064 209.9049987793 212.8114013672 215.7124023438 218.5885009766 221.7910003662 225.6750030518

```
229.8937988281 234.1981964111 238.2162017822 241.5536956787 244.417098999
246.9739074707 249.3728027344 251.8141937256 254.2640991211 256.7323913574
259.2102050781 261.6875915527 264.1632995605 266.6289978027 269.0846862793
271.5249023438 273.9491882324 276.3536071777 278.7373962402 281.0975036621
283.4335021973 285.7431030273 288.0262145996 290.2811889648 292.5080871582
294.7059936523 296.875 299.0144042969 301.1246948242 303.2055969238 305.2575073242
307.2806091309 309.2755126953 311.2426147461 313.1827087402 315.0961914062
316.9840087891 318.8468017578 320.6853942871 322.5006103516 324.2930908203
326.0636901855 327.813293457 329.5425109863 331.2521972656 332.9431152344
334.615814209 336.2710876465 337.9096069336 339.5320129395 341.138885498
342.7309875488 344.3086853027 345.8727111816 347.4234008789 348.9614868164
350.4873046875 352.0014953613 353.5043029785 354.9961853027 356.4776000977
357.9487915039 359.4101867676 360.8622131348 362.3048095703 363.738494873
365.1633911133 366.5798034668 367.9879150391 369.3876953125 370.779510498
372.1635131836 373.5397949219 374.9083862305 376.2695007324 377.6231994629
378.9695129395 380.30859375 381.6405029297 382.9653015137 384.282989502
385.5938110352 386.8976135254 388.1943969727 389.4844055176 390.7674865723
392.0436096191 393.3128051758 394.5751037598 395.8302001953 397.0781860352
398.3189086914 399.5523071289 400.7782897949 401.9967956543 403.2080993652
404.4119873047 405.604309082 406.7839050293
-24.0768508911 -21.7918491364 -19.510099411 -17.2347106934 -14.9646902084
-12.7001199722 -10.4409799576 -8.18731784821 -5.93911981583 -3.69638490677
-1.45911800861 .7727109789848 2.999058961868 5.219964981079 7.435335159302
9.645196914673 11.84939956665 14.04792976379 16.24057006836 18.42727088928
20.60771942139 22.7818107605 24.94914054871 27.10951042175 29.2624206543
31.40759086609 33.54439926147 35.67245101929 37.79103088379 39.89965057373
41.99745941162 44.08386993408 46.15793991089 48.21894073486 50.26586914062
52,29787063599 54,31388092041 56,31295013428 58,29393005371 60,25579071045
62.19733810425 64.1174621582 66.01495361328 67.88863372803 69.73729705811
71.55970001221 73.35466766357 75.12093353271 76.85735321045 78.5626373291
80.23573303223 81.87536621094 83.48056793213 85.0500869751 86.58303070068
88.07824707031 89.53495025635 90.95210266113 92.32901000977 93.66477203369
94.95886230469 96.21047973633 97.41927337646 98.58460235596 99.70626068115
100.7837982178 101.817199707 102.806098938 103.7506027222 104.6507034302
105.5065994263 106.318397522 107.0864028931 107.810798645 108.4919967651
109.1304016113 109.7265014648 110.2806015015 110.7929992676 111.2642974854
111.6946029663 112.0843963623 112.4336013794 112.7426986694 113.0109024048
113.2388000488 113.4247970581 113.568901062 113.6688995361 113.7238006592
113.7325973511 113.6932983398 113.6089019775 113.4788970947 113.3121032715
113.1128997803 112.8925018311 112.6615982056 112.4274978638 112.2005996704
111.9947967529 111.8207015991 111.6781997681 111.5658035278 111.4565963745
111.3289031982 111.1433029175 110.8588027954 110.5119018555 110.1241989136
109.698600769 109.2338027954 108.7114028931 108.1418991089 107.4721984863
106.7192993164 105.8152999878 104.7287979126 103.6214981079 102.5992965698
101.9254989624 101.8056030273 101.9835968018 102.6645965576 102.1668014526
97.92781829834 94.05506896973 94.69393920898 96.42144775391 97.10453033447
```

97.53172302246 97.62187957764 96.86145782471 94.45181274414 91.24224090576 88.07544708252 85.63184356689 84.97492218018 85.02796936035 84.8292388916 84.68493652344 84.57248687744 84.45558166504 84.34243011475 84.15453338623 83,86387634277 83.51354217529 83.10069274902 82.6690826416 82.21222686768 81.77629852295 81.42678070068 81.1471862793 80.94204711914 80.81228637695 80.76207733154 80.79815673828 80.9174118042 81.08419799805 81.25955963135 81,31302642822 81,16221618652 80,87342834473 80,54167175293 80,19891357422 79.88023376465 79.58000183105 79.29649353027 79.02831268311 78.75792694092 78.51336669922 78.27876281738 78.1208190918 78.06334686279 78.11151885986 78.29538726807 78.52330780029 78.75589752197 78.85981750488 78.713722229 78.42608642578 78.09956359863 77.78028869629 77.54313659668 77.40032958984 77.34800720215 77.42339324951 77.61361694336 77.89330291748 78.32202148438 78.67314910889 78.72901916504 78.67854309082 78.62158203125 78.55668640137 78.46446990967 78.41979980469 78.45506286621 78.56884765625 78.80903625488 79.0929107666 79.40743255615 79.64650726318 79.70448303223 79.69019317627 79,6778793335 79,71119689941 79.86463928223 80,13194274902 80,55436706543 81.0972366333 81.7395324707 82.48146820068 83.36843109131 84.38009643555 85,52410888672 86,68656158447 87,66792297363 88,47329711914 88,9716796875 89.2811126709 89.31440734863 89.63584136963 90.88967895508 92.51373291016 94.12787628174 95.7907333374 97.485206604 99.12216949463 100.6666030884 102.1260986328 103.5342025757 104.9072036743 106.265296936 107.6092987061 108.943901062 110.2641983032 111.5838012695 112.8833007812 114.1710968018 115.4307022095 116.6647033691 117.8865966797 119.0903015137 120.272102356 121.3820037842 122.4421005249 123.4274978638 124.389503479 125.3615036011 126.3742980957 127.4728012085 128.6634063721 129.9815979004 131.3981933594 132.9212036133 134.5377960205 136.2566986084 138.0614013672 139.9358978271 141.8618011475 143.804397583 145.7527008057 147.6779022217 149.6369934082 151.6687011719 153.8368988037 156.2070007324 158.7770996094 161.6242980957 164.7324066162 168.1305999756 171.6981964111 175.2409973145 178.7182006836 182,0252075195 185,0879058838 187,8007049561 190,278503418 192,6383972168 194.9208984375 197.213394165 199.6138000488 202.2156982422 204.9425964355 207.6893005371 210.4698944092 213.1257019043 216.1472930908 220.0811004639 224.3184967041 228.3677978516 232.2359924316 235.8955993652 239.1394042969 241.7830963135 244.1692047119 246.6436004639 249.1156005859 251.6044006348 254.1036987305 256.5952148438 259.087310791 261.5663146973 264.0386962891 266,495300293 268,9396057129 271.3646850586 273,7723999023 276,1572875977 278.5203857422 280.8579101562 283.1701965332 285.4549865723 287.7124023438 289,9410095215 292.1409912109 294.3114929199 296.4527893066 298.5646057129 300.6473999023 302.7012023926 304.7265014648 306.7236938477 308.6935119629 310.636505127 312.553314209 314.4447021484 316.3113098145 318.1541137695 319.9736938477 321.7709960938 323.5466003418 325.3015136719 327.0361022949 328.7514953613 330.4480895996 332.1268005371 333.7882080078 335.4328918457 337.0616149902 338.6748046875 340.2731933594 341.8572998047 343.4276123047 344.9847106934 346.5291137695 348.0613098145 349.5815124512 351.0903930664 352.5881958008 354.0754089355 355.5521850586 357.0191040039 358.4761962891 359.9238891602 361.3623962402 362.7919006348 364.2125854492 365.6246032715

```
367.0281982422 368.423614502 369.8107910156 371.1900024414 372.5611877441
373.9247131348 375.2804870605 376.628692627 377.9693908691 379.3026123047
380.6285095215 381.9471130371 383.2585144043 384.562713623 385.8598022461
387.1496887207 388.4325866699 389.708190918 390.9767150879 392.2380065918
393.4919128418 394.7384033203 395.9773864746 397.2090148926 398.432800293
399.6494140625 400.8576049805 402.059387207 403.2521057129
-25.2271709442 -22.9502906799 -20.6849899292 -18.4280395508 -16.175699234
-13.9286603928 -11.6869001389 -9.45044326782 -7.21926689148 -4.9933590889
-2.77270293236 -.557265996933 1.652943015099 3.857959032059 6.057728767395
8.252269744873 10.44147014618 12.62532043457 14.80362987518 16.97632980347
19.14315986633 21.30397987366 23.4584197998 25.60626029968 27.74703979492
29.88040924072 32.00579833984 34.1227684021 36.23062896729 38.32880020142
40.41648864746 42.493019104 44.5574798584 46.60905075073 48.64675140381
50.66965103149 52.67665863037 54.66677093506 56.63882827759 58.59172058105
60.52423095703 62.43516921997 64.32330322266 66.18739318848 68.02616119385
69.83833312988 71.62267303467 73.37785339355 75.10266113281 76.79580688477
78.45613098145 80.08235931396 81.67337799072 83.22798919678 84.74517822266
86.22382354736 87.66300964355 89.06172943115 90.41918945312 91.73452758789
93.00710296631 94.23616790771 95.42122650146 96.56176757812 97.65743255615
98.707862854 99.71288299561 100.6723022461 101.5861968994 102.4543991089
103.2772979736 104.054901123 104.7874984741 105.4755020142 106.1193008423
106.7193984985 107.2761001587 107.7901000977 108.2617034912 108.6915969849
109.0800018311 109.4273986816 109.7340011597 110.0001983643 110.225402832
110.4100036621 110.5522003174 110.6519012451 110.7061004639 110.7134017944
110.6716995239 110.5784988403 110.4356994629 110.2425003052 110.0077972412
109.7365036011\ 109.4420013428\ 109.139503479\ 108.8273010254\ 108.5114974976
108.2097015381 107.9394989014 107.6927032471 107.4654006958 107.2225036621
106.9507980347 106.6397018433 106.2583999634 105.8263015747 105.3271026611
104.7503967285 104.1150970459 103.4644012451 102.8147964478 102.0902023315
101.2927017212 100.3601989746 99.26062774658 98.04046630859 96.55821228027
95.54090118408 95.74514770508 96.36952972412 96.84200286865 96.19693756104
93.17343902588 90.38493347168 90.39797210693 91.35254669189 91.86328887939
92.20822906494 92.30075836182 91.72416687012 89.89875793457 87.39051818848
84.79978942871 82.7416305542 81.93892669678 81.73461151123 81.51268768311
81.35948181152 81.27288818359 81.225730896 81.2144317627 81.16343688965
81.02041625977 80.79379272461 80.42858123779 79.99426269531 79.51625061035
79.0246963501 78.61515808105 78.28447723389 78.05082702637 77.9260635376
77.90651702881 78.00383758545 78.22087860107 78.54779815674 79.02301025391
79.25826263428 78.87516021729 78.2487411499 77.71234130859 77.22648620605
76.80771636963 76.43924713135 76.11087036133 75.82193756104 75.56060791016
75.34515380859 75.16850280762 75.07299804688 75.07623291016 75.1950378418
75.45865631104 75.83203887939 76.35939788818 76.63883972168 76.25946807861
75.64470672607 75.1568069458 74.75985717773 74.49234008789 74.34834289551
74.32177734375 74.41909790039 74.630027771 74.91822814941 75.28617858887
75.57967376709 75.66571044922 75.64765930176 75.59174346924 75.5210723877
75.43292236328 75.37728881836 75.38131713867 75.46765136719 75.68874359131
```

76.00792694092 76.4654006958 76.78811645508 76.69438171387 76.47384643555 76.3550567627 76.31860351562 76.39665985107 76.59255981445 76.94184875488 77.43081665039 78.05177307129 78.8323135376 79.79273223877 80.80686187744 81.85089874268 82.83270263672 83.63556671143 84.30924224854 84.75553131104 85.07691955566 85.32470703125 85.87365722656 87.1125869751 88.71852111816 90.44091796875 92.25995635986 94.15247344971 95.95181274414 97.48568725586 98.90493011475 100.3348999023 101.7601013184 103.1853027344 104.6017990112 106.0048980713 107.388999939 108.7548980713 110.0894012451 111.3905029297 112.6615982056 113.903503418 115.1100997925 116.2820968628 117.4166030884 118.5055999756 119.5650024414 120.5791015625 121.5826034546 122.5980987549 123.6632995605 124.8275985718 126.0745010376 127.4125976562 128.8289031982 130.3285064697 131.9011993408 133.5487976074 135.2566070557 137.016998291 138.8072052002 140.6062011719 142.4270935059 144.2563018799 146.1347045898 148.083404541 150.133102417 152.3410949707 154.6820983887 157.1611022949 159.9602966309 163.3016967773 166.87890625 170.386505127 173.8188018799 177.0885009766 180.1497039795 182.9174957275 185.4824981689 187.9143066406 190.3016967773 192.720703125 195.1640930176 197.6911010742 200.266204834 202.8972015381 205.5973968506 208.2899932861 211.300201416 214.9573059082 218.8473968506 222.6340942383 226.3518981934 229.9329986572 233.2389068604 236.0782928467 238.6638031006 241.2512969971 243.8170013428 246.3778991699 248.9281005859 251.466796875 253.9942932129 256.508392334 259.0098876953 261.4966125488 263.9681091309 266.4219055176 268.857208252 271.2710876465 273.6629943848 276.0302124023 278.3723144531 280.6874084473 282.9750976562 285.2343139648 287.4648132324 289.6657104492 291.8374023438 293.9794921875 296.0922851562 298.1759033203 300.2307128906 302.2572021484 304.2558898926 306.2272949219 308.1722106934 310.0913085938 311.9851989746 313.8547058105 315.7007141113 317.5238037109 319.3247070312 321.104309082 322.8633117676 324.6023864746 326.3222961426 328.0238037109 329.7073059082 331.3736877441 333.0234985352 334.657409668 336.2757873535 337.879486084 339.4688110352 341.0444030762 342.6068115234 344.1564025879 345.6936950684 347.2189941406 348.7327880859 350.2354125977 351.7272033691 353.2085876465 354.6798095703 356.1411132812 357.5927124023 359.0347900391 360.4677124023 361.8916015625 363.3066101074 364.7130126953 366.1108093262 367.500213623 368.8812866211 370.2542114258 371.6191101074 372.9761047363 374.3251953125 375.666595459 377.0003051758 378.3265991211 379.6452941895 380.9566040039 382.2604980469 383.5570983887 384.8463134766 386.128112793 387.4025878906 388.669708252 389.9294128418 391.1814880371 392.4259033203 393.662689209 394.8918151855 396.1134033203 397.3275146484 398.5297851562 399.7192077637 -26.3401908875 -24.0913791656 -21.8456306458 -19.6059398651 -17.3713302612 -15.1418800354 -12.917550087 -10.6983699799 -8.4842748642 -6.27525520325 -4.07127380371 -1.87226903439 .3217549920082 2.5108730793 4.695026874542 6.874287128448 9.048524856567 11.21778011322 13.38185024261 15.54071998596 17.69408035278 19.84188079834 21.98366928101 24.11931991577 26.24827003479 28.37029075623 30.48468971252 32.59109115601 34.68873977661 36.77709960938 38.85528945923 40.92266082764 42.97822952271 45.02119064331 47.05047988892 49.06517028809 51.06409072876 53.04623031616 55.01034164429 56.95529174805

```
58.87979888916 60.78263092041 62.66250991821 64.51811218262 66.34812927246
68.15119934082 69.9260635376 71.67130279541 73.38569641113 75.06784057617
76.71656036377 78.33048248291 79.90850830078 81.44930267334 82.95188903809
84.41502380371 85.83780670166 87.21911621094 88.55824279785 89.85414123535
91.10624694824 92.31371307373 93.47609710693 94.59275817871 95.66342926025
96.68760681152 97.66526794434 98.59607696533 99.48013305664 100.3173980713
101.108001709 101.8522033691 102.5503997803 103.202796936 103.8099975586
104.3723983765 104.8906021118 105.3653030396 105.7968978882 106.1860961914
106.5334014893 106.8395004272 107.1044998169 107.3291015625 107.5124969482
107.6555023193 107.7557983398 107.8134994507 107.8246002197 107.7876968384
107.6988983154 107.5554962158 107.3578033447 107.1041030884 106.8040008545
106.4600982666 106.0924987793 105.7223968506 105.3356018066 104.9405975342
104.5513000488 104.179901123 103.8246002197 103.4813995361 103.1179962158
102.7389984131 102.3218002319 101.8443984985 101.3021011353 100.6707000732
99.96530914307 99.21411132812 98.42629241943 97.65148925781 96.87679290771
96.1509475708 95.34188842773 94.33248138428 93.11181640625 91.30687713623
89.9955291748 90.37896728516 91.08100128174 90.95900726318 90.25180053711
88.93370056152 87.65207672119 87.15833282471 87.10928344727 87.28299713135
87.46559906006 87.31115722656 86.73969268799 85.55049133301 83.95600128174
82.26921844482 80.77426147461 79.76313018799 79.12477111816 78.70086669922
78.44680023193 78.32967376709 78.31604766846 78.38375854492 78.47312927246
78.5086517334 78.3918762207 78.03021240234 77.51586151123 76.96404266357
76.42040252686 75.96035766602 75.592918396 75.32594299316 75.18979644775
75.16589355469 75.28407287598 75.54247283936 75.93216705322 76.60069274902
76.9708480835 76.40994262695 75.54467010498 74.89354705811 74.31121063232
73.81774902344 73.40374755859 73.03929901123 72.74060821533 72.4831237793
72.29284667969 72.14623260498 72.08424377441 72.09927368164 72.23993682861
72.53484344482 72.95913696289 73.68968963623 74.11438751221 73.56025695801
72.72563934326 72.17595672607 71.75444793701 71.48522949219 71.36826324463
71.35720062256 71.46534729004 71.67030334473 71.93047332764 72.21367645264
72.45381164551 72.60736846924 72.67623901367 72.65103149414 72.58471679688
72.47506713867 72.38063812256 72.31170654297 72.33071899414 72.50820922852
72.81047058105 73.37133789062 73.77430725098 73.57337188721 73.21945953369
73.04895782471 72.96987915039 72.99952697754 73.16015625 73.46865844727
73.93663024902 74.56352996826 75.36470031738 76.35201263428 77.40950012207
78.4610824585 79.37587738037 80.03214263916 80.53080749512 80.8784866333
81.25163269043 81.75801086426 82.52420043945 83.66059875488 85.10703277588
86.82643127441 88.71231842041 90.74172973633 92.66603088379 94.20925140381
95.61972808838 97.10629272461 98.59844970703 100.1016998291 101.5998001099
103.0799026489 104.5363998413 105.9636001587 107.350402832 108.6923980713
109.988899231 111.2436981201 112.4543991089 113.6136016846 114.7350997925
115.8124008179 116.8686981201 117.8990020752 118.932800293 119.9801025391
121.0832977295 122.300201416 123.5919036865 124.9494018555 126.3671035767
127.8554000854 129.3952941895 130.9866027832 132.6159973145 134.2772064209
135.9588012695 137.6439971924 139.353805542 141.087097168 142.87159729
144.7274932861 146.6661071777 148.7346954346 150.9075927734 153.1139984131
```

```
155.6661987305 158.9458007812 162.4969024658 165.912399292 169.2613983154
172.4519958496 175.4752960205 178.2940979004 180.9486999512 183.467300415
185.9257965088 188.4093933105 190.8764953613 193.3471984863 195.8394927979
198.3861999512 201.0361938477 203.8016967773 206.7808074951 210.0708007812
213.5227050781 217.0153045654 220.4987945557 223.8793029785 227.1172943115
230.1367950439 232.9877929688 235.757598877 238.4485931396 241.108001709
243.7322998047 246.3345031738 248.9152984619 251.4756011963 254.0184936523
256.5419921875 259.0483093262 261.5343933105 264.0014038086 266.4460144043
268.8684082031 271.2658081055 273.6382141113 275.9833068848 278.3010864258
280.5900878906 282.850402832 285.0810852051 287.2822875977 289.4536132812
291.595489502 293.7077941895 295.7911987305 297.8457946777 299.8724060059
301.871307373 303.8434143066 305.7890930176 307.7094116211 309.6047973633
311.4761047363 313.3240966797 315.1495056152 316.9530944824 318.7355957031
320.4978027344 322.2401123047 323.9635925293 325.6684875488 327.3558959961
329.0260925293 330.679901123 332.3178100586 333.9403991699 335.5481872559
337.1416931152 338.721496582 340.2879943848 341.8416137695 343.3829040527
344.912109375 346.4296875 347.9360046387 349.4314880371 350.9161987305
352.3905944824 353.854888916 355.3092956543 356.7539978027 358.1893920898
359.6153869629 361.0322875977 362.4403076172 363.8395080566 365.2301025391
366.6122131348 367.9858093262 369.3511962891 370.7084960938 372.0577087402
373.3989868164 374.7325134277 376.0581970215 377.3763122559 378.6867980957
379.9896850586 381.2850036621 382.5729064941 383.8530883789 385.1258850098
386.3908996582 387.6482849121 388.8980102539 390.1398925781 391.3739929199
392.600402832 393.8185119629 395.0299072266 396.2320861816
-27.4596595764 -25.2192802429 -22.9900894165 -20.7688694 -18.5520401001
-16.3402404785 -14.1334104538 -11.9315700531 -9.73463821411 -7.54258203506
-5.35534000397 -3.17283606529 -.995037019253 1.178136944771 3.34667801857
5.510645866394 7.66997385025 9.824684143066 11.97463035583 14.11977005005
16.25988006592 18.39483070374 20.524269104 22.64798927307 24.76552009583
26.8765296936 28.98043060303 31.07674980164 33.1647605896 35.24388885498
37.31325912476 39.37216949463 41.41962051392 43.45475006104 45.47650146484
47.48384094238 49.47563934326 51.4507598877 53.40795135498 55.34598922729
57.26359176636 59.15942001343 61.03215026855 62.88040924072 64.70281982422
66,49799346924 68.26452636719 70.00103759766 71.70616912842 73.37850189209
75.01677703857 76.61959075928 78.18573760986 79.71389770508 81.2029800415
82,65174865723 84,05919647217 85,42426300049 86,74604797363 88,02361297607
89.25626373291 90.44316864014 91.58381652832 92.67761993408 93.7241897583
94.72312927246 95.67426300049 96.57736968994 97.43245697021 98.23956298828
98.99883270264 99.71048736572 100.3749008179 100.9925003052 101.5637969971
102.089302063 102.5698013306 103.005897522 103.3982009888 103.7477035522
104.0548019409 104.3203964233 104.5448989868 104.7289962769 104.8722991943
104.9753036499 105.0358963013 105.0540008545 105.0251998901 104.9475021362
104.8158035278 104.6265029907 104.3778991699 104.0668029785 103.7025985718
103.2889022827 102.853302002 102.4161987305 101.9599990845 101.5027999878
101.0421981812 100.572303772 100.113899231 99.66446685791 99.1988067627
98.74099731445 98.25270843506 97.70056915283 97.06661224365 96.29598236084
```

95.46705627441 94.66670227051 93.80529022217 92.79110717773 91.89597320557 91.43256378174 90.98793792725 90.20056152344 89.15339660645 87.7378616333 86.6657333374 86.64254760742 86.78447723389 86.36267852783 85.78426361084 85.02747344971 84.25731658936 83.7459487915 83.32998657227 83.24263000488 83.27414703369 83.06564331055 82.65744781494 81.90643310547 80.95575714111 79.87315368652 78.73990631104 77.76062774658 76.93257904053 76.31522369385 75.89660644531 75.67015075684 75.61544799805 75.70732116699 75.92221069336 76.26026916504 76.3610534668 75.8374710083 75.07539367676 74.41539001465 73.81999206543 73.32862091064 72.93460083008 72.64128112793 72.47315979004 72.424949646 72.50756835938 72.73356628418 73.06945037842 73.53827667236 73.75032806396 73.31230926514 72.60021209717 71.95629882812 71.35945892334 70.84188842773 70.3939666748 70.01898956299 69.71151733398 69.46058654785 69.27510070801 69.13948059082 69.06980895996 69.06823730469 69.1725769043 69.40104675293 69.73634338379 70.2381362915 70.49352264404 70.10418701172 69.49011230469 69.0255279541 68.66802978516 68.44494628906 68.35237884521 68.36968231201 68.48238372803 68.68521118164 68.92845916748 69.182472229 69.42128753662 69.60627746582 69.72019195557 69.73195648193 69.66763305664 69.52649688721 69.36264038086 69.20265197754 69.11676025391 69.1820526123 69.381980896 69.78688812256 70.08805084229 70.00926971436 69.81101226807 69.68636322021 69.62406921387 69.64672088623 69.78662109375 70.07444763184 70.52420806885 71.16174316406 71.98198699951 72.99305725098 74.12272644043 75.34557342529 76.34121704102 76.77355194092 76.99140930176 77.23783111572 77.62075805664 78.22672271729 79.05860137939 80.1948928833 81.58630371094 83.26194763184 85.13880157471 87.11897277832 89.03246307373 90.68820953369 92.24143218994 93.82314300537 95.41285705566 97.01261138916 98.60312652588 100.1745986938 101.7163009644 103.2137985229 104.6628036499 106.0587997437 107.3944015503 108.6707992554 109.8921966553 111.0569992065 112.1763000488 113.2509002686 114.3040008545 115.3522033691 116.4132003784 117.5053024292 118.6550979614 119.8989028931 121.2123031616 122.5876998901 124.0159988403 125.4999008179 127.0210037231 128.5702056885 130.1399993896 131.7245025635 133.3184051514 134.9114990234 136.5252075195 138.1708984375 139.8688049316 141.6387023926 143.4933929443 145.466796875 147.5525970459 149.74659729 152.2541046143 155.2984008789 158.5888977051 161.8524932861 165.0760040283 168.1799926758 171.1631011963 173.9752960205 176.6604003906 179.2317047119 181.7427062988 184.2599945068 186.741394043 189.1961975098 191.6499938965 194.1237030029 196.6945037842 199.3863983154 202.2041931152 205.2301025391 208.3652038574 211.5832977295 214.8311004639 217.9942016602 221.1394958496 224.2599029541 227.3117980957 230.2333984375 233.0523071289 235.81640625 238.5301971436 241.209197998 243.8553924561 246.4736938477 249.0662994385 251.6351928711 254.1815032959 256.7054138184 259.2069091797 261.6849975586 264.1391906738 266.5679016113 268.9706115723 271.3458862305 273.6932983398 276.0116882324 278.3010864258 280.5604858398 282.7903137207 284.9898071289 287.1596984863 289.2998046875 291.4106140137 293.4923095703 295.5456848145 297.5710144043 299.5690917969 301.5404968262 303.4859924316 305.4063110352 307.3020935059 309.1741027832 311.0230102539 312.8497009277 314.6547851562 316.4390869141 318.2030944824 319.9476928711 321.6734008789 323.3810119629

```
325.070892334 326.7439880371 328.400604248 330.0414123535 331.6669006348
333.2777099609 334.8742980957 336.4570922852 338.0266113281 339.583190918
341.1272888184 342.6593017578 344.1795959473 345.6885070801 347.1863098145
348.6733093262 350.149810791 351.6159973145 353.0721130371 354.5183105469
355.9549865723 357.3819885254 358.7998962402 360.2084960938 361.6081848145
362.9989013672 364.3810119629 365.754486084 367.1195983887 368.4762878418
369.824798584 371.1653137207 372.4977111816 373.8222961426 375.1390075684
376.4479980469 377.749206543 379.0426940918 380.3284912109 381.6065063477
382.8768005371 384.1393127441 385.3938903809 386.6406860352 387.879486084
389.1105957031 390.3341064453 391.545501709 392.7439880371
-28.5431804657 -26.3306007385 -24.1209106445 -21.9170799255 -19.7180995941
-17.5240402222 -15.334810257 -13.1504201889 -10.9707603455 -8.79577445984
-6.62538003922 -4.45946598053 -2.2979850769 -.140808001161 2.012054920197
4.160728931427 6.305129051208 8.445351600647 10.58121967316 12.71277999878
14.83973026276 16.96206092834 19.07934951782 21.1914691925 23.29788017273
25.39831924438 27.49210929871 29.57887077332 31.65777015686 33.72829055786
35.789478302 37.84064865112 39.88072967529 41.90887832642 43.92393112183
45.92488098145 47.91048049927 49.8796005249 51.83089828491 53.76313018799
55.67490005493 57.56486129761 59.43161010742 61.27368927002 63.0897102356
64.87814331055 66.63760375977 68.36656188965 70.06366729736 71.72738647461
73.35643005371 74.94930267334 76.50479888916 78.02146148682 79.49822998047
80.93372344971 82.327003479 83.67682647705 84.98240661621 86.24265289307
87,45690155029 88.62422943115 89,74418640137 90.81606292725 91.83953857422
92.81410217285 93.7396774292 94.61592102051 95.44297790527 96.220703125
96,94946289062 97.62933349609 98.26083374023 98.84429931641 99.3804397583
99.86976623535 100.3131027222 100.7113037109 101.0651016235 101.3752975464
101.6428985596 101.8687973022 102.0533981323 102.1977996826 102.3015975952
102.3659973145 102.3881988525 102.3690032959 102.3025970459 102.1881027222
102.0177993774 101.7888031006 101.4959030151 101.1360015869 100.7154998779
100.2390975952 99.72859191895 99.21011352539 98.70073699951 98.22495269775
97.72646331787 97.16983795166 96.58429718018 96.01815795898 95.47936248779
94.98175048828 94.46746063232 93.87062072754 93.16789245605 92.29148864746
91,36372375488 90,54216766357 89,66890716553 88,51181793213 87,55571746826
87.37998962402 87.28923034668 86.73616790771 86.00166320801 85.11869049072
84.31157684326 83.76246643066 83.25586700439 82.60974121094 81.99928283691
81.4185333252 80.84030914307 80.32173156738 79.84322357178 79.65643310547
79.56964874268 79.32681274414 79.0555267334 78.64560699463 78.16986083984
77.59056854248 76.80489349365 75.87964630127 74.8970489502 74.09638214111
73.51181793213 73.15268707275 73.03009796143 73.09900665283 73.34516906738
73.86720275879 74.12111663818 73.45594787598 72.51232147217 71.81455993652
71.20066833496 70.7032699585 70.31115722656 69.99758148193 69.78939056396
69.67498016357 69.68924713135 69.84166717529 70.04369354248 70.2036895752
70.20099639893 69.93810272217 69.49255371094 68.95514678955 68.38793182373
67.86608123779 67.40780639648 67.03276062012 66.73430633545 66.48515319824
66.29543304443 66.14739227295 66.05499267578 66.01846313477 66.03811645508
66.13358306885 66.27333068848 66.4476776123 66.51084899902 66.34516143799
```

```
66.0708770752 65.80129241943 65.57652282715 65.41863250732 65.35037231445
65.37294006348 65.48380279541 65.67336273193 65.90070343018 66.145652771
66.38388824463 66.59216308594 66.74828338623 66.81009674072 66.75974273682
66.57959747314 66.32377624512 66.06255340576 65.84525299072 65.74836730957
65.78987121582 65.98927307129 66.21195220947 66.32076263428 66.35109710693
66.33586883545 66.32219696045 66.36477661133 66.4981918335 66.75894165039
67.2003326416 67.8452835083 68.68994903564 69.70822906494 70.84662628174
72.18881988525 73.26371765137 73.53410339355 73.56922912598 73.76702880859
74.13629150391 74.75018310547 75.60314178467 76.73760223389 78.11376953125
79,75099182129 81,5629196167 83,42980957031 85,29483795166 87,07626342773
88.80526733398 90.51188659668 92.2082901001 93.908203125 95.59929656982
97.27416229248 98.90648651123 100.4794006348 101.9899978638 103.4516983032
104.8441009521 106.1603012085 107.4116973877 108.5892028809 109.7154006958
110.7882995605 111.8391036987 112.9014968872 113.9896011353 115.1258010864
116.3191986084 117.5837020874 118.9122009277 120.306602478 121.7501983643
123.2423019409 124.7565002441 126.2817001343 127.8115005493 129.3367004395
130.8612060547 132.3791046143 133.9120025635 135.4792938232 137.0997009277
138.7938995361 140.5809020996 142.4895935059 144.5516052246 146.8170013428
149.324005127 152.1130981445 155.0914001465 158.1490936279 161.2265014648
164.2247009277 167.1410980225 169.9163970947 172.5941925049 175.1849975586
177.7196960449 180.2471923828 182.7429046631 185.2187957764 187.6611938477
190.070098877 192.5146026611 195.0547027588 197.6905059814 200.4763946533
203.3603973389 206.3489074707 209.3869934082 212.3569946289 215.3869018555
218.554397583 221.7232055664 224.7509002686 227.6864929199 230.5594024658
233.366104126 236.1293029785 238.8462982178 241.5281066895 244.175201416
246.7931976318 249.3827972412 251.946395874 254.4842071533 256.9963989258
259.4829101562 261.9426879883 264.3754882812 266.7802124023 269.1564025879
271.5032043457 273.8205871582 276.1076965332 278.3648071289 280.5914916992
282.7880859375 284.9545898438 287.0916137695 289.1991882324 291.2781066895
293.328704834 295.3517150879 297.3476867676 299.3172912598 301.2614135742
303.1805114746 305.0754089355 306.9468994141 308.7956848145 310.6224975586
312.4280090332 314.2127990723 315.9776916504 317.7232971191 319.4501953125
321.1590881348 322.8505859375 324.5250854492 326.1835021973 327.8259887695
329.4534912109 331.066192627 332.6646118164 334.2492980957 335.8205871582
337.3789978027 338.9248962402 340.4585876465 341.9804077148 343.4906921387
344.9898986816 346.4780883789 347.9555053711 349.4224853516 350.8792114258
352.3258972168 353.7627868652 355.1900024414 356.6076049805 358.0158996582
359.4150085449 360.8052062988 362.1864013672 363.5588989258 364.9227905273
366.2781982422 367.6253051758 368.9641113281 370.2947998047 371.6174926758
372.9321899414 374.2390136719 375.537902832 376.8288879395 378.1120910645
379.387298584 380.6546020508 381.9139099121 383.1651916504 384.4085083008
385.6441040039 386.87109375 388.0914001465 389.3023071289
-29.6331291199 -27.4292106628 -25.2362003326 -23.0509395599 -20.8698997498
-18.6936702728 -16.5221595764 -14.3553304672 -12.1930704117 -10.0352802277
-7.88185214996 -5.73264598846 -3.58757090569 -1.4464880228 0.690653026104
2.823973894119 4.953461170197 7.079193115234 9.2010679245 11.31910037994
```

13.43309020996 15.54294013977 17.64834022522 19.74909973145 21.84474945068 23.93495941162 26.0191192627 28.09678077698 30.16716003418 32.22966003418 34.28335952759 36.32748031616 38.36100006104 40.38296127319 42.39221954346 44.3876914978 46.36809158325 48.33221054077 50.27867889404 52.20618057251 54.11326980591 55.99851989746 57.86045837402 59.69757843018 61.50838851929 63.29132843018 65.04492950439 66.76759338379 68.45789337158 70.11422729492 71.73525238037 73.31941986084 74.86543273926 76.37181854248 77.8373870849679.26081085205 80.64100646973 81.97676086426 83.26718902588 84.51119232178 85,70805358887 86.8568572998 87.95707702637 89.00803375244 90.00933074951 90.96050262451 91.86138153076 92.71170806885 93.51151275635 94.26080322266 94.95977020264 95.6086730957 96.20793914795 96.75805664062 97.25968170166 97.71351623535 98.1203918457 98.48123168945 98.79694366455 99.06861114502 99.29714202881 99.48368835449 99.6290435791 99.73435974121 99.79974365234 99.82624053955 99.81201171875 99.75727081299 99.6569519043 99.5092010498 99.30639648438 99.0442276001 98.71661376953 98.31897735596 97.85350036621 97.32113647461 96.7347869873 96.09573364258 95.5161819458 95.13529968262 94.71005249023 94.01899719238 93.24668884277 92.54931640625 91.94418334961 91.48320007324 91.02494812012 90.42871856689 89.70678710938 88.82716369629 87.90386199951 87.04416656494 86.1837310791 85.24671936035 84.54992675781 84.43441009521 84.40692138672 84.06204986572 83.56889343262 82.85549163818 82.01899719238 81.18731689453 80.28777313232 79.43904876709 78.74752807617 78.15815734863 77.6141204834 77.08944702148 76.60460662842 76.30906677246 76.10697937012 75.86904907227 75.69209289551 75.53539276123 75.45596313477 75.50485992432 75.19439697266 74.09053039551 72.7526473999 71.76142120361 71.03904724121 70.59088134766 70.38800048828 70.38910675049 70.5496063232470.8579788208 70.94999694824 70.42230987549 69.66558837891 69.03318023682 68.47236633301 68.01864624023 67.64608001709 67.33544158936 67.07434082031 66.83054351807 66.7063293457 66.81433105469 66.94505310059 66.93775177002 66.83737945557 66.61696624756 66.30196380615 65.86273193359 65.34414672852 64.82874298096 64.36798858643 64.03215789795 63.76647949219 63.52196121216 63.31410980225 63.14432907104 63.01388931274 62.93120956421 62.84479904175 62.71138000488 62.61777114868 62.71160888672 62.80527877808 62.65964889526 62.50421905518 62.47832107544 62.45849990845 62.37269973755 62.31309890747 62.34722137451 62.45676040649 62.63479995728 62.84629058838 63.07284164429 63.30208969116 63.5198097229 63.71812057495 63.8872718811 63.90382003784 63.63346099854 63.23506164551 62.86727905273 62.50722885132 62.15998077393 61.99166107178 62.20793151855 62.55990982056 62.7797088623 62.93563079834 63.01926040649 63.06623077393 63.14673995972 63.27819824219 63.47594833374 63.86154174805 64.55429077148 65.44225311279 66.42987060547 67.49313354492 68.63672637939 69.54573059082 69.8984375 70.04653930664 70.27079772949 70.64792633057 71.25921630859 72.09941101074 73.23615264893 74.60530090332 76.21382141113 77.98249053955 79.80576324463 81.67067718506 83.51657104492 85.35555267334 87.17037963867 88.97161865234 90.77422332764 92.57444000244 94.37706756592 96.12354278564 97.75643157959 99.3187713623 100.8544998169 102.320602417 103.7009963989 105.0002975464 106.1962966919 107.3251037598 108.3973999023 109.4432983398 110.5164031982 111.6272964478 112.7981033325

```
114.0276031494 115.3243026733 116.6819000244 118.101600647 119.570098877
121.0798034668 122.6015014648 124.1202011108 125.6285018921 127.1078033447
128.5744018555 130.0308074951 131.4969940186 133.0036010742 134.5675964355
136.2109069824 137.9542999268 139.8202056885 141.8554992676 144.0975952148
146.5205993652 149.1504058838 151.9152069092 154.7792053223 157.6920013428
160.5536956787 163.3634033203 166.0776977539 168.7239990234 171.3070068359
173.8470001221 176.370803833 178.8834991455 181.4140014648 183.8704986572
186.1593017578 188.4243927002 190.7991027832 193.2606048584 195.838104248
198.5160064697 201.3108978271 204.1808013916 207.0686950684 210.0532073975
213.1775054932 216.3435058594 219.4268951416 222.4459075928 225.3986968994
228.2901000977 231.1273040771 233.9141998291 236.6571960449 239.3596954346
242.0269012451 244.6607055664 247.2644042969 249.8388061523 252.3852996826
254.9037017822 257.3941955566 259.8564147949 262.2896118164 264.6936035156
267.0678100586 269.411895752 271.7254943848 274.0086975098 276.2611083984
278.4831848145 280.6748962402 282.8367004395 284.9689941406 287.0721130371
289.146697998 291.1932983398 293.2125854492 295.2052001953 297.1718139648
299.1131896973 301.0299987793 302.9230041504 304.7927856445 306.6402893066
308.466003418 310.2705993652 312.054901123 313.8194885254 315.5649108887
317.291809082 319.0008850098 320.6926879883 322.3677978516 324.0267028809
325.6700134277 327.2980957031 328.9114990234 330.5107116699 332.0960083008
333.6680908203 335.2272033691 336.7737121582 338.3078918457 339.8302001953
341.3409118652 342.8402099609 344.3283996582 345.8057861328 347.2724914551
348.7289123535 350.174987793 351.611114502 353.0372924805 354.4538879395
355.8609924316 357.2586975098 358.6473083496 360.0267944336 361.3974914551
362,7593994141 364,1127929688 365,4577026367 366,7943115234 368,1224975586
369.4426879883 370.7547912598 372.0586853027 373.3547058105 374.6427001953
375.9224853516 377.1943969727 378.4580993652 379.7138061523 380.9613037109
382.2011108398 383.4331970215 384.6528015137 385.859588623
-30.6879291534 -28.511680603 -26.3381996155 -24.1705093384 -22.0075092316
-19.8492698669 -17.6956195831 -15.5465202332 -13.4018201828 -11.2613897324
-9.12508964539 -6.99273395538 -4.86421489716 -2.73933196068 -.618034005165
1.499881982803 3.61438202858 5.725638866425 7.833514213562 9.938122749329
12.0391998291 14.13677978516 16.23044967651 18.32014083862 20.40529060364
22.48567962646 24.56060028076 26.62966918945 28.692029953 30.7471408844
32.79396820068 34.83182144165 36.8595199585 38.87617874146 40.88050842285
42.87145996094 44.84764099121 46.80783081055 48.75054931641 50.67446136475
52.57801055908 54.45973968506 56.31808853149 58.15147018433 59.95832824707
61.7370300293\ 63.48603820801\ 65.20365905762\ 66.88844299316\ 68.5386428833
70.15292358398 71.72958374023 73.26735687256 74.76463317871 76.22025299072
77.63269805908 79.00099182129 80.32376098633 81.60014343262 82.82894134521
84.0094833374 85.14074707031 86.22226715088 87.25322723389 88.23333740234
89.16200256348 90.03912353516 90.86434936523 91.6378326416 92.35941314697
93.02947235107 93.64810943604 94.21595001221 94.73333740234 95.20115661621
95.62003326416 95.99104309082 96.31498718262 96.59314727783 96.82649230957
97.0163269043 97.16374969482 97.27001953125 97.3363571167 97.36334228516
97.35243988037 97.30198669434 97.21327209473 97.0803604126 96.90325164795
```

96.67167663574 96.38369750977 96.02863311768 95.60360717773 95.10534667969 94.53147888184 93.89698791504 93.16752624512 92.51760864258 92.20748901367 91.84615325928 91.05756378174 90.16960144043 89.41275024414 88.76976013184 88.34091186523 87.93063354492 87.32418823242 86.60359191895 85.75042724609 84.84754943848 83.9592666626 83.15229034424 82.50353240967 82.08870697021 81.97737121582 81.9934463501 81.90957641602 81.58200836182 80.84895324707 79.81604766846 78.71272277832 77.60246276855 76.63723754883 75.8371963501 75.13273620605 74.52625274658 73.99820709229 73.53549194336 73.18060302734 72.92089080811 72.67423248291 72.55445861816 72.51901245117 72.62336730957 73.08291625977 73.11282348633 71.88706207275 70.34100341797 69.3091201782268.53082275391 68.00541687012 67.71941375732 67.62204742432 67.63149261475 67.61917114258 67.48452758789 67.11385345459 66.62445068359 66.12629699707 65.66452026367 65.28398132324 64.95510864258 64.65421295166 64.35901641846 64.00907897949 63.74599838257 63.78096008301 63.84326171875 63.7212600708 63.54462814331 63.34394836426 63.08520126343 62.71047973633 62.26342010498 61.7818107605 61.33982086182 61.04452896118 60.80739974976 60.5554809570360.32213973999 60.11764144897 59.93143081665 59.78628921509 59.60346984863 59.27877044678 59.02352142334 59.12757110596 59.28490066528 59.15642929077 59.06275177002 59.22697067261 59.39765930176 59.37202072144 59.32117843628 59.3452911377 59.42226028442 59.56171035767 59.73342895508 59.93529891968 60.14796066284 60.36524963379 60.57577133179 60.81103897095 60.8742790222260.5344581604 60.03456878662 59.61613845825 59.1830291748 58.66244125366 58.35969924927 58.62200927734 59.07093048096 59.34387969971 59.56050872803 59.72256088257 59.84687042236 59.9960899353 60.16732025146 60.33456039429 60,68127822876 61,39492034912 62,28506851196 63,19519042969 64,10521697998 64.97267913818 65.69175720215 66.18419647217 66.54665374756 66.858543396 67.24165344238 67.80000305176 68.60829925537 69.75344085693 71.1544418335 72.75717926025 74.48886108398 76.27485656738 78.12953186035 80.01828765869 81.93491363525 83.83701324463 85.73129272461 87.62686920166 89.51722717285 91.42861175537 93.27607727051 94.96955871582 96.59072875977 98.21103668213 99.77395629883 101.2555999756 102.620300293 103.8321990967 104.943901062 106.0072021484 107.0595016479 108.1539001465 109.2966003418 110.5042037964 111.7759017944 113.1090011597 114.5027999878 115.9505004883 117.4445037842 118.9741973877 120.5176010132 122.0559005737 123.5581970215 125.0024032593 126.4119033813 127.8149032593 129.2355957031 130.7012023926 132.2308959961 133.8439025879 135.5644073486 137.4053039551 139.4024963379 141.5843048096 143.9188995361 146.4100952148 149.0135040283 151.7064056396 154.4479064941 157.1524963379 159.8372955322 162.463394165 165.0516967773 167.6015930176 170.1235961914 172.628692627 175.1273040771 177.682800293 180.1349029541 182.3097991943 184.4179992676 186.6486968994 188.9499969482 191.3475952148 193.8515930176 196.4808044434 199.2227020264 202.0653991699 205.0214996338 208.0744934082 211.1902008057 214.2859954834 217.3551940918 220.3701019287 223.3289031982 226.2332000732 229.0816955566 231.883102417 234.6371002197 237.3520965576 240.0278930664 242.6707000732 245.2801971436 247.8596954346 250.4085998535 252,9284973145 255.4185028076 257.87890625 260.3092956543 262.7092895508 265.078704834 267.4172058105 269.7249145508 272.0015869141

```
274.2477111816 276.463104248 278.6482849121 280.8037109375 282.9296875
285.0268859863 287.0957946777 289.1370849609 291.1513977051 293.1394042969
295.1018066406 297.0393066406 298.9526062012 300.8424987793 302.7094116211
304.5544128418 306.3778076172 308.1805114746 309.963104248 311.7261047363
313.4702148438 315.1960144043 316.9042053223 318.5952148438 320.2695922852
321.9280090332 323.5707092285 325.1983947754 326.8113098145 328.4100952148
329.9950866699 331.5668945312 333.1254882812 334.6716003418 336.2052001953
337.7268066406 339,2366943359 340.7351074219 342.2224121094 343.6986083984
345.1640930176 346.6189880371 348.0635070801 349.4978942871 350.9223022461
352.3369140625 353.7419128418 355.1373901367 356.5235900879 357.9006958008
359.2687988281 360.628112793 361.9786071777 363.3207092285 364.6543884277
365.9796142578 367.2966003418 368.6054077148 369.9060058594 371.1983947754
372.4826965332 373.7589111328 375.0267944336 376.2864990234 377.5380859375
378.7817993164 380.0168151855 381.2450866699 382.4637145996
-31.749080658 -29.5816192627 -27.4249706268 -25.2760391235 -23.1312408447
-20.9911193848 -18.8554992676 -16.7243099213 -14.5973501205 -12.4744596481
-10.3554496765 -8.24012470245 -6.12830400467 -4.01977586746 -1.91441500187
.1879809945822 2.287461996078 4.384184837341 6.478105068207 8.569301605225
10.65760993958 12.74300956726 14.82518959045 16.90401077271 18.9790096283
21.0498790741 23.11601066589 25.17694091797 27.23185920715 29.2801399231
31.32081985474 33.35306930542 35.37577819824 37.38793945312 39.38829040527
41.37565994263 43.34865951538 45.3059387207 47.24604034424 49.16746902466
51.06867980957 52.94808959961 54.80406951904 56.63497161865 58.43915176392
60.21490097046 61.96059036255 63.67446899414 65.35498046875 67.00035858154
68.60913085938 70.17958068848 71.71031951904 73.19972991943 74.64653778076
76.0492477417 77.40673828125 78.71766662598 79.98107147217 81.19577789307
82.36100769043 83.47580718994 84.53957366943 85.55155944824 86.51136779785
87.41850280762 88.27271270752 89.07377624512 89.8217010498 90.516456604
91.15831756592 91.74749755859 92.28452301025 92.76992034912 93.20446014404
93.58899688721 93.92450714111 94.21208190918 94.45291137695 94.64823913574
94.79940032959 94.90779876709 94.97485351562 95.0020904541 94.99067687988
94.94229888916 94.85648345947 94.73442840576 94.57190704346 94.36820983887
94.11441040039 93.80632781982 93.43402099609 92.99095916748 92.47646331787
91.88716125488 91.23970794678 90.53391265869 89.89266967773 89.45876312256
88.99331665039 88.27941131592 87.4962310791 86.80407714844 86.19815063477
85.70823669434 85.21800994873 84.58191680908 83.844871521 82.98246002197
82.07105255127 81.17917633057 80.41216278076 79.86132049561 79.54223632812
79.51500701904 79.70762634277 80.14875793457 80.19107055664 79.10605621338
77.5599899292 76.17962646484 74.91634368896 73.86929321289 72.99610900879
72.24633789062 71.61013793945 71.06453704834 70.59158325195 70.18934631348
69.86396789551 69.58513641357 69.42651367188 69.38703155518 69.47118377686
69.74030303955 69.6488571167 68.67392730713 67.44608306885 66.5740737915
65.87989044189 65.2833480835 64.86504364014 64.72004699707 64.64521026611
64.4857635498 64.25109863281 63.85446929932 63.43323135376 63.05447006226
62.71448898315 62.46284866333 62.23279953003 61.95943069458 61.66321182251
61.36085891724 61.09640884399 60.9469909668 60.81420898438 60.61280059814
```

```
60.396900177 60.17325973511 59.91930007935 59.5869102478 59.20037078857
58.7818107605 58.3895111084 58.09329986572 57.83526992798 57.56964111328
57.30870819092 57.06047821045 56.82231903076 56.60425949097 56.36365127563
56.06129074097 55.84857940674 55.9005317688 56.0339012146 56.05052185059
56.11388015747 56.32225036621 56.51324081421 56.53540039062 56.49501037598
56.45206069946 56.4361114502 56.47597122192 56.55770874023 56.70846939087
56.88809967041 57.08135986328 57.26819992065 57.41954040527 57.42050933838
57.13199996948 56.71147155762 56.3362197876 55.95225906372 55.54856872559
55.3279914856 55.47657012939 55.79220962524 56.05146026611 56.28388977051
56.49716949463 56.70595169067 56.94190979004 57.19234085083 57.4404296875
57.82207107544 58.45840835571 59.22304153442 60.00922012329 60.76596069336
61.48028945923 62.13191986084 62.66341018677 63.12878036499 63.51950836182
63.90039825439 64.3395690918 65.05536651611 66.29898834229 67.82454681396
69,44094848633 71,13279724121 72,8494720459 74,65622711182 76,58702087402
78.57781982422 80.54974365234 82.51431274414 84.47001647949 86.41790771484
88,36576080322 90.2589263916 92.0412902832 93,76669311523 95,48063659668
97.16059112549 98.81455230713 100.304901123 101.4801025391 102.5175018311
103.5696029663 104.6382980347 105.7701034546 106.9608001709 108.2211990356
109.5444030762 110.9240036011 112.3567962646 113.8352966309 115.3546981812
116.9074020386 118.4839019775 120.0852966309 121.6240005493 123.0108032227
124.3419036865 125.7022018433 127.0959014893 128.5428924561 130.0570068359
131.6560974121 133.3582000732 135.1808929443 137.1396026611 139.2561950684
141.4996032715 143.8677062988 146.3264007568 148.8594055176 151.4324951172
153.9924926758 156.5473937988 159.0677032471 161.571105957 164.0632019043
166.5393981934 169.0007019043 171.4515075684 173.9053955078 176.2588043213
178.4109039307 180.4888000488 182.6174926758 184.7922058105 187.0361938477
189,3834991455 191,8603973389 194,4759979248 197,2552947998 200,1618041992
203.1809997559 206.2752075195 209.3764038086 212.4739074707 215.5258026123
218.5319976807 221.4832000732 224.3818969727 227.2292022705 230.0283966064
232.7835998535 235.4976959229 238.1748962402 240.816696167 243.4261932373
246.0036010742 248.5503997803 251.0664978027 253.5520019531 256.0068969727
258.4309082031 260.8239135742 263.1856994629 265.5162963867 267.815612793
270.0840148926 272.3215026855 274.5285949707 276.7055969238 278.8530883789
280.9714050293 283.0611877441 285.1231079102 287.1577148438 289.165802002
291.1478881836 293.104888916 295.0374145508 296.9460144043 298.8315124512
300.6944885254 302.5357055664 304.3558044434 306.1553039551 307.9349975586
309.6953125 311.4370117188 313.1606140137 314.8666992188 316.5557861328
318.2283935547 319.8850097656 321.5262145996 323.1521911621 324.7637023926
326.3609924316 327.9446105957 329.5148010254 331.0718994141 332.6163024902
334.1482849121 335.6682128906 337.1763000488 338.6727905273 340.157989502
341.6319885254 343.0953063965 344.5477905273 345.9898071289 347.4216003418
348.8432922363 350.2550048828 351.6570129395 353.0494995117 354.4325866699
355.8064880371 357.1713867188 358.5273132324 359.8745117188 361.2131958008
362.5432128906 363.8648071289 365.1780090332 366.483001709 367.7796020508
369,0679931641 370.3481140137 371.6199951172 372.883605957 374.138885498
375.3862915039 376.6258850098 377.8529052734 379.066986084
```

-32.7751197815 -30.6354408264 -28.4984493256 -26.3673591614 -24.2409191132 -22.1191291809 -20.0017604828 -17.8887004852 -15.7797002792 -13.6745901108 -11.5731096268 -9.47501945496 -7.38011884689 -5.28811788559 -3.19888710976 -1.11213099957, 9721869826317, 3.054331064224, 5.134216785431, 7.2120471000679.28759098053 11.36096000671 13.43175029755 15.49995994568 17.56501960754 19.62676048279 21.68444061279 23.7377204895 25.78566932678 27.82776069641 29.86289024353 31.89031982422 33.90879058838 35.91735839844 37.91461181641 39.8994102478 41.87022018433 43.82572937012 45.76430892944 47.68447113037 49.5845413208 51.46287155151 53.31776046753 55.1474609375 56.95027923584 58.72438049316 60.46809005737 62.17953872681 63.85712051392 65.49896240234 67.10355377197 68.66903686523 70.19403839111 71.67678070068 73.1160430908274.51013946533 75.85803222656 77.158203125 78.40975952148 79.61138916016 80.76239776611 81.86167907715 82.90872192383 83.90265655518 84.84314727783 85.72958374023 86.56185150146 87.33954620361 88.06282043457 88.73149871826 89.34599304199 89.90635681152 90.41335296631 90.86730957031 91.2692565918 91.61985778809 91.92043304443 92.17185974121 92.37571716309 92.5330581665 92.64568328857 92.71475219727 92.74237823486 92.72994995117 92.6795425415 92.592918396 92.47080230713 92.31517791748 92.1226272583 91.89456176758 91.62046051025 91.29889678955 90.91620635986 90.46675872803 89.94896697998 89.35814666748 88.72676086426 88.07521820068 87.43961334229 86.84438323975 86.2525177002 85.64232635498 85.03299713135 84.48101043701 83.9409866333 83.39195251465 82.81215667725 82.11192321777 81.33132171631 80.42872619629 79.49153137207 78.59432983398 77.83764648438 77.30042266846 77.01447296143 77.01129150391 77.2727432251 78.05130004883 78.3311920166 76.93308258057 75.00811004639 73.53235626221 72.22297668457 71.14463043213 70.25605773926 69.47802734375 68.82675933838 68.26692962646 67.79297637939 67.3669128418 66.9984588623 66.65487670898 66.40171813965 66.2497177124 66.15354156494 66.03559112549 65.74141693115 65.10430145264 64.34030151367 63.74100875854 63.16958999634 62.52716064453 61.99953079224 61.79787826538 61.66854858398 61.42742156982 61.13277053833 60.7100982666 60.30268096924 60.00339889526 59.76884078979 59.61071014404 59.44937896729 59.18000030518 58.87902069092 58.65296173096 58.40412902832 58.09743881226 57.79090881348 57.53232955933 57.29598999023 57.03593063354 56.76261901855 56.45507049561 56.1229095459 55,77346038818 55,43381881714 55,1238899231 54,83044815063 54,5419883728 54.24779129028 53.95489120483 53.65888977051 53.37279891968 53.10712814331 52.89316177368 52.77536010742 52.79330825806 52.91981124878 53.08744049072 53.29616928101 53.50284957886 53.65898132324 53.72108078003 53.67581176758 53.53770828247 53.37900161743 53.27836990356 53.25859069824 53.34886169434 53.50294876099 53.69142913818 53.8331413269 53.85876083374 53.76160812378 53.53657913208 53.25230026245 52.97784042358 52.74349975586 52.58547973633 52.50981903076 52.52487945557 52.62329101562 52.79883956909 53.03205871582 53.29740142822 53.60041046143 53.94812011719 54.31521987915 54.68413162231 55.11923980713 55.64208984375 56.228099823 56.85752105713 57.47703170776 58.11256027222 58.7325592041 59.31013870239 59.84960174561 60.30847930908 60.74702072144 61.12517166138 61.77735900879 63.09534835815 64.69444274902 66.28938293457 67.94145965576 69.59710693359 71.35179138184 73.29489135742

```
75.3194732666 77.32328796387 79.32592773438 81.31909179688 83.29400634766
85,25006103516 87,16885375977 89,03131866455 90,85669708252 92,65331268311
94.42263031006 96.22345733643 97.82534790039 98.98278045654 99.97306060791
101.0497970581 102.1628036499 103.3555984497 104.6184997559 105.945098877
107.3356018066 108.7665023804 110.2452011108 111.7522964478 113.2946014404
114.8637008667 116.4560012817 118.1039962769 119.6750030518 121.0254974365
122.3098983765 123.6597976685 125.0495986938 126.4975967407 128.0160064697
129.6143035889 131.3110046387 133.1163024902 135.0386962891 137.0874938965
139.2427978516 141.5019989014 143.8350982666 146.2234039307 148.6452026367
151.0644989014 153.4853057861 155.879699707 158.2819976807 160.7001953125
163.1204071045 165.5258026123 167.8955993652 170.2122955322 172.450302124
174.5980987549 176.682800293 178.7528991699 180.8287963867 182.9515075684
185.1517028809 187.4676971436 189.9608001709 192.6743011475 195.5603942871
198.5565948486 201.6268005371 204.7176055908 207.8146972656 210.8798980713
213.9104003906 216.8930969238 219.8258972168 222.7095947266 225.5433044434
228.332901001 231.0782012939 233.7857055664 236.4550933838 239.0914001465
241.6938018799 244.2651062012 246.804397583 249.31300354 251.7899932861
254.2360992432 256.6505126953 259.0335998535 261.3851928711 263.7054138184
265.9942932129 268.2521972656 270.4794921875 272.6765136719 274.8436889648
276.9816894531 279.0909118652 281.1719970703 283.2255859375 285.2522888184
287.2528991699 289.2280883789 291.1784057617 293.1046142578 295.0073852539
296.8873901367 298.7450866699 300.5816040039 302.3970947266 304.1924133301
305.9679870605 307.724609375 309.4627075195 311.183013916 312.8858032227
314.5718994141 316.2414855957 317.8953857422 319.5336914062 321.1571960449
322.7661132812 324,3608093262 325.9418029785 327.5093994141 329.0639038086
330.6057128906 332.1350097656 333.6520996094 335.1572875977 336.6509094238
338.1330871582 339.6040039062 341.0639953613 342.5133056641 343.9519958496
345.3801879883 346.7984008789 348.2065124512 349.6047973633 350.9935913086
352.3728942871 353.7428894043 355.1037902832 356.4559020996 357.7991027832
359.133605957 360.4595031738 361.7768859863 363.0857849121 364.3864135742
365.6785888672 366.9624938965 368.2379150391 369.5050964355 370.763885498
372.0147094727 373.2567138672 374.4919128418 375.7174072266
-33.8074111938 -31.6765193939 -29.5565605164 -27.4445400238 -25.3366794586
-23.2334308624 -21.1345500946 -19.0398597717 -16.9490795135 -14.861989975
-12.7782897949 -10.6976900101 -8.61991786957 -6.54467582703 -4.47173976898
-2.4008140564 -.331759005785 1.735672950745 3.801508903503 5.865911960602
7.928773880005 9.990138053894 12.04973983765 14.10748004913 16.16291046143
18.21577072144 20.26543998718 22.311460495 24.35301017761 26.3894405365
28.41972923279 30.44301986694 32.45809173584 34.46387863159 36.45901107788
38.44218826294 40.41191101074 42.36669921875 44.30495071411 46.22499847412
48.12517166138 50.00368118286 51.85876846313 53.68859100342 55.49135971069
57,26514816284 59,00820159912 60,71857833862 62,39455032349 64,03420257568
65.63588714667.1977386474668.7182388305770.1956100463971.6284866333
73.01522064209 74.35460662842 75.64520263672 76.88597106934 78.07565307617
79.21341705322 80.29824066162 81.32949066162 82.30637359619 83.22843933105
84.09515380859 84.90628814697 85.66153717041 86.3609085083 87.00435638428
```

```
87.59214782715 88.12451934814 88.60204315186 89.02523803711 89.39501953125
89.71225738525 89.97812652588 90.19378662109 90.36067962646 90.48014831543
90.55388641357 90.58345031738 90.57093048096 90.51818084717 90.42768096924
90.30174255371 90.14235687256 89.95192718506 89.72988128662 89.47794342041
89.1880569458 88.85753631592 88.47418212891 88.03106689453 87.52200317383
86.93427276611 86.31065368652 85.67149353027 85.0161819458 84.36519622803
83.74362945557 83.17421722412 82.66761779785 82.23058319092 81.7578125
81.23893737793 80.64079284668 79.87001800537 79.00260162354 78.01602172852
76.99241638184 76.04917144775 75.25343322754 74.68453979492 74.33865356445
74.23802947998 74.35378265381 74.73058319092 74.68882751465 73.52937316895
71.94275665283 70.5817489624 69.37103271484 68.35566711426 67.49321746826
66.75493621826 66.12107086182 65.57050323486 65.09942626953 64.6919631958
64.28816986084 63.80895996094 63.36611175537 63.05353164673 62.77714920044
62.49663162231 62.20555114746 61.80192947388 61.36692047119 60.90832901001
60.3826789856 59.81525039673 59.31274032593 59.01055145264 58.77132034302
58.48625946045 58.17911911011 57.81826019287 57.48514938354 57.23107910156
57.02136993408 56.82273101807 56.60108947754 56.28522872925 55.94945907593
55.67710113525 55.37512969971 55.03924942017 54.70497894287 54.40798187256
54.14448165894 53.87311935425 53.59418106079 53.31359100342 53.02537918091
52.71815872192 52.40633010864 52.09476852417 51.78244018555 51.47354888916
51.1516494751 50.81364059448 50.47098922729 50.13764953613 49.85506057739
49.64696121216 49.54721832275 49.60956954956 49.79610061646 50.07347869873
50.37491989136 50.61429977417 50.78187179565 50.89477920532 50.84635162354
50.52325057983 50.13832855225 49.89159011841 49.77487182617 49.8083114624
49.95158004761 50.20029830933 50.36909866333 50.2845993042 50.09344100952
49.88130950928 49.68669128418 49.52669906616 49.46089935303 49.56184005737
49.64170074463 49.54804992676 49.45207977295 49.54579925537 49.78049087524
50.11841964722 50.53937149048 51.01156997681 51.49542999268 51.96131896973
52,42412948608 52,865650177 53,31499099731 53,79859161377 54,30144882202
54.88059997559 55.50400161743 56.14276123047 56.77476882935 57.34046936035
57.89183044434 58.43292999268 59.19340896606 60.40847015381 61.85911941528
63.37606048584 64.96325683594 66.59459686279 68.33142089844 70.21575164795
72.18802642822 74.17845153809 76.18144989014 78.18031311035 80.16519165039
82,13188934326 84.07646942139 85.97743988037 87.84998321533 89.68634033203
91,49713897705 93.31475067139 94.93834686279 96.16966247559 97.24598693848
98.39491271973 99.59588623047 100.8850021362 102.2417984009 103.6592025757
105.1275024414 106.6248016357 108.1508026123 109.6901016235 111.2469024658
112.8181991577 114.4011001587 116.0054016113 117.5445022583 118.9347000122
120.2723999023 121.6475982666 123.0610961914 124.5323028564 126.0680007935
127.6819000244 129.3813934326 131.1775054932 133.0684967041 135.0612945557
137.1390075684 139.2973022461 141.5131988525 143.7720947266 146.054901123
148.3394012451 150.6195068359 152.8681945801 155.145401001 157.5023040771
159.8775024414 162.2180023193 164.508102417 166.7353057861 168.9062042236
171.0108032227 173.0695037842 175.0928955078 177.096206665 179.1186065674
181.1757049561 183.2752075195 185.5912017822 188.3067016602 191.2364044189
194.2194976807 197.2566070557 200.3195953369 203.395401001 206.4546966553
```

```
209.491897583 212.4869995117 215.4398040771 218.3439025879 221.2017059326
224.0139007568 226.783203125 229.5130004883 232.2050018311 234.8623962402
237.4859924316 240.0776977539 242.637298584 245.1656036377 247.6625061035
250.1278076172 252.5615997314 254.9636993408 257.334197998 259.6730957031
261.9808044434 264.2572021484 266.5029907227 268.7182922363 270.9036865234
273.0596008301 275.1866149902 277.2854003906 279.3564147949 281.4005126953
283.4182128906 285.4100952148 287.3770141602 289.3194885254 291.2383117676
293.1340942383 295.0073852539 296.8588867188 298.6893005371 300.499206543
302.2890930176 304.0596008301 305.8113098145 307.5447998047 309.2604980469
310.9591064453 312.6409912109 314.3067016602 315.9565124512 317.5911865234
319.2107849121 320.8160095215 322.4071044922 323.9844970703 325.5484924316
327.099395752 328.6373901367 330.1630859375 331.6763916016 333.1777954102
334.6675109863 336.145690918 337.612701416 339.0686035156 340.5137023926
341.9482116699 343.3721923828 344.7860107422 346.1896972656 347.5837097168
348.9679870605 350.3428039551 351.708404541 353.0647888184 354.4122924805
355.7510070801 357.0808105469 358.4020996094 359.7148132324 361.0188903809
362.3146057129 363.6018981934 364.8807983398 366.1512145996 367.4132080078
368.6672058105 369.9132080078 371.1466064453 372.3671875
-34.8035583496 -32.7008705139 -30.6008701324 -28.5070991516 -26.4180603027
-24.333650589 -22.2535591125 -20.1775608063 -18.1053295135 -16.0365905762
-13.970990181 -11.9081897736 -9.84788513184 -7.78968000412 -5.73334312439
-3.67846798897 -1.6249320507 .4276440143585 2.479243993759 4.530179023743
6.580262184143 8.629699707031 10.67811965942 12.72558021545 14.77153015137
16.8158493042 18.85778999329 20.89702987671 22.93260955811 24.96401977539
26.99006080627 29.00997924805 31.02240943909 33.02634811401 35.02024841309
37.00288009644 38.97254943848 40.92781066895 42.86687850952 44.78810882568
46.68962860107 48.56964874268 50.42628097534 52.25759124756 54.06169891357
55.83655929565 57.58037185669 59.29103851318 60.96681976318 62.60562133789
64.20580291748 65.76529693604 67.28265380859 68.75586700439 70.18366241455
71.5641784668 72.89630126953 74.17838287354 75.40950775146 76.58822631836
77.71383666992 78.78514099121 79.8016204834 80.76232910156 81.66693115234
82.51476287842 83.30568695068 84.03926086426 84.71560668945 85.3345413208
85.89646148682 86.40142059326 86.85021209717 87.24315643311 87.58141326904
87.86560058594 88.0972366333 88.27725982666 88.40740966797 88.48886108398
88.52369689941 88.5132522583 88.46019744873 88.36617279053 88.23464202881
88.06774139404 87.86927032471 87.64148712158 87.38717651367 87.10938262939
86.80207061768 86.46544647217 86.08598327637 85.66074371338 85.17130279541
84,5958480835 83,97535705566 83,32121276855 82,65000915527 81,96878051758
81.32968139648 80.77745819092 80.31520080566 79.94065856934 79.57885742188
79.18083953857 78.60893249512 77.75556182861 76.72225952148 75.59935760498
74.49439239502 73.49535369873 72.65615844727 72.02998352051 71.59052276611
71.34712219238 71.16388702393 70.92128753662 70.45880126953 69,6116027832
68.56700134277 67.50540161133 66.48164367676 65.57341766357 64.77718353271
64.1068572998 63.53448867798 63.0171585083 62.55532073975 62.16101074219
.61.73262023926 61.12437057495 60.51068115234 60.03020095825 59.61750030518
59,24805831909 58,95433044434 58,71517944336 58,45515060425 58,04130172729
```

```
57.55150985718 57.0860710144 56.63331985474 56.24980926514 55.90208053589
55.58192062378 55.28871154785 54.99666976929 54.74533843994 54.52400970459
54.29991912842 54.01552963257 53.66262054443 53.24708938599 52.81489944458
52,45576858521 52,12157058716 51,83475112915 51,54909133911 51,24335098267
50.94755935669 50.64796066284 50.37791061401 50.1265411377 49.88079833984
49.61722183228 49.31750106812 48.9887008667 48.63753128052 48.29388046265
47.94361114502 47.56848144531 47.19665908813 46.84032058716 46.54565811157
46.33084106445 46.24320983887 46.34489822388 46.57712173462 46.89469146729
47.22949981689 47.4649810791 47.61835861206 47.77368164062 47.72790145874
47.27183151245 46.73498153687 46.38628005981 46.18584060669 46.15003967285
46.24858093262 46.52859115601 46.73812103271 46.60149002075 46.37522888184
46.21089935303 46.09947967529 46.03923034668 46.08829879761 46.3525390625
46.55435943604 46.3888092041 46.18994903564 46.27941894531 46.54001998901
46.95315933228 47.49477005005 48.07299041748 48.68803024292 49.27481079102
49.76483154297 50.11349868774 50.38666152954 50.73360061646 51.16049957275
51.73694992065 52.41680908203 53.14659118652 53.89701080322 54.58877182007
55.30118179321 56.05088043213 56.93019866943 58.0079498291 59.24580001831
60.64744949341 62.16847991943 63.78345108032 65.50113677979 67.30024719238
69.18353271484 71.12007904053 73.08995056152 75.07536315918 77.05860137939
79.0336227417 80.99314117432 82.91036987305 84.79528045654 86.63244628906
88.42185974121 90.18244171143 91.79093933105 93.12436676025 94.34234619141
95.62605285645 96.94879150391 98.36756896973 99.85119628906 101.3759994507
102.9412002563 104.5056991577 106.0824966431 107.6461029053 109.2071990967
110.769203186 112.3197021484 113.8570022583 115.3555984497 116.8032989502
118.2253036499 119.654800415 121.1108016968 122.6212005615 124.1904983521
125.8326034546 127.5476989746 129.3403930664 131.2093048096 133.1537017822
135.162902832 137.2312927246 139.3414001465 141.4850006104 143.6457977295
145.8074035645 147.966003418 150.0827026367 152.2418060303 154.5261993408
156,838394165 159.0982055664 161.31300354 163.4725036621 165.5823974609
167.6425933838 169.658996582 171.6390991211 173.5899047852 175.5417938232
177.5068054199 179.4436950684 181.6125030518 184.3117980957 187.24609375
190.1741027832 193.1598968506 196.1790008545 199.2189025879 202.2568969727
205.279800415 208.2709960938 211.2254943848 214.1376953125 217.0059967041
219.8321990967 222.6157989502 225.3616943359 228.0693969727 230.7436065674
233.3834075928 235.991897583 238.5679016113 241.1132049561 243.6264953613
246.1087036133 248.55909729 250.9779968262 253.3650970459 255.7207946777
258.0450134277 260.3381958008 262.600402832 264.8323059082 267.033996582
269.2062988281 271.3494873047 273.4643859863 275.5513916016 277.6112060547
279.6445007324 281.6518859863 283.6340026855 285.5914916992 287.5250854492
289.4353942871 291.3229980469 293.1885986328 295.0327148438 296.8561096191
298.6590881348 300.4425964355 302.2067871094 303.9526062012 305.6802978516
307.3905029297 309.0837097168 310.7604064941 312.4209899902 314.0660095215
315.6957092285 317.3106079102 318.9111022949 320.4975891113 322.0703125
323.6296081543 325.1758117676 326.7092895508 328.2301940918 329.7390136719
331.2355957031 332.720489502 334.1939086914 335.6560058594 337.1069946289
338.5472106934 339.9767150879 341.395690918 342.8044128418 344.2031860352
```

```
345.592010498 346.9713134766 348.3410949707 349.7015991211 351.0530090332
352.3953857422 353,7289123535 355.0537109375 356.3698120117 357.6773071289
358.9761962891 360.2666015625 361.5484924316 362.8218994141 364.0869140625
365.3436889648 366.591796875 367.8328857422 369.0642089844
-35.805770874 -33.7117500305 -31.6290798187 -29.554889679 -27.4849891663
-25.419719696 -23.3587493896 -21.3017997742 -19.2484703064 -17.1984500885
-15.151309967 -13.1066799164 -11.0641698837 -9.02335643768 -6.98390293121
-4.94540119171 -2.90760111809 -.870141029358 1.167096972466 3.204385042191
5.241676807404 7.279112815857 9.316464424133 11.35371017456 13.39041996002
15.42638015747 17.46097946167 19.49378967285 21.52395057678 23.55081939697
25.57332038879 27.59054946899 29.60120010376 31.60412025452 33.59780883789
35.58086013794 37.5516204834 39.50846862793 41.44961166382 43.37322998047
45.27745056152 47.16030883789 49.01985931396 50.85403823853 52.66088104248
54.43825912476 56.18421936035 57.8966293335 59.57358169556 61.21295166016
62.81295013428 64.3715133667 65.88697052002 67.35739135742 68.78128814697
70.15686035156 71.48282623291 72.75760650635 73.98011779785 75.14900970459
76.26342010498 77.32225799561 78.32485961914 79.27037811279 80.15837097168
80.98825073242 81.75974273682 82.47252655029 83.12657928467 83.72183227539
84.25852203369 84.73686218262 85.15746307373 85.52079772949 85.82787322998
86.07953643799 86.27707672119 86.42175292969 86.5150604248 86.55853271484
86.55400848389 86.50325775146 86.40875244141 86.27263641357 86.0983505249
85.88871002197 85.64810943604 85.37998199463 85.09002685547 84.78237915039
84.45581817627 84.11312866211 83.7424697876 83.33896636963 82.8724822998
82.31967926025 81.70609283447 81.0259475708 80.31699371338 79.59744262695
78.91831207275 78.34348297119 77.88134002686 77.53936004639 77.29744720459
77.19065856934 76.80042266846 75.70178985596 74.32888031006 73.05557250977
71.87390899658 70.82968902588 69.9437713623 69.25009155273 68.69994354248
68.30848693848 67.87345123291 67.26558685303 66.58992004395 65.7961730957
65.02015686035 64.29667663574 63.54552078247 62.76739120483 62.05702972412
61.52595901489 61.07931137085 60.64009094238 60.21218109131 59.79235076904
59.31872940063 58.71849060059 58.08826828003 57.51396179199 56.99945068359
56,54800033569 56,19535064697 55,91962814331 55,63291931152 55,23812103271
54.78884887695 54.33277893066 53.87490844727 53.44295120239 53.0323600769
52,66925048828 52,36164093018 52,0894203186 51,86949920654 51,71709823608
51.51782989502 51.16598892212 50.68439102173 50.0731010437 49.47032928467
49.02894973755 48.70486831665 48.52550888062 48.34041976929 47.9952583313
47.62181091309 47.30477142334 47.04819869995 46.85129165649 46.67015075684
46.47386932373 46.19721984863 45.78076934814 45.320728302 44.90904998779
44.51258087158 44.1114616394 43.72370147705 43.36167907715 43.0664100647
42.86806106567 42.78786849976 42.86777877808 43.05072021484 43.2911491394
43.54568099976 43.7299118042 43.84746170044 43.95460891724 43.89022827148
43.53218078613 43.0899887085 42.7232093811 42.46696853638 42.35655975342
42.37046813965 42.55260848999 42.70986938477 42.66637039185 42.57186889648
42.50889968872 42.48138046265 42.48796081543 42.56523895264 42.74755096436
42.87907028198 42.79816818237 42.71725082397 42.89083862305 43.2402305603
43.74937820435 44.39147186279 45.07440948486 45.82535934448 46.66193008423
```

```
47.29616928101 47.42280960083 47.4044303894 47.61209106445 48.00362014771
48.63933181763 49.44060134888 50.32379150391 51.23276138306 52.08850860596
52.95359039307 53.80397033691 54.70058059692 55.7113494873 56.82201004028
58.11420822144 59.55883026123 61.1151008606 62.76853179932 64.4921875 66.2931137085
68.15612030029 70.07029724121 72.02577209473 73.9951171875 75.96365356445
77.9204864502 79.82977294922 81.69278717041 83.49426269531 85.229347229
86.89806365967 88.47493743896 89.90605926514 91.28845214844 92.72119903564
94.19911193848 95.78671264648 97.43054962158 99.08883666992 100.7587966919
102.4050979614 104.0304031372 105.6112976074 107.1635971069 108.7068023682
110.2273025513 111.7319030762 113.2239990234 114.6979980469 116.1736984253
117.6594009399 119.1696014404 120.7341003418 122.3529968262 124.039100647
125.7829971313 127.5838012695 129.4394073486 131.3489990234 133.3020935059
135.2906036377 137.3056945801 139.3466949463 141.4015045166 143.4622039795
145.5249023438 147.5747070312 149.6638946533 151.8406982422 154.0433044434
156.2160949707 158.3560943604 160.4512939453 162.5072021484 164.5196075439
166.4951019287 168.4346923828 170.3509979248 172.2642974854 174.1943969727
176.1531982422 178.3162994385 180.8699951172 183.6333007812 186.4468994141
189.3361053467 192.2969970703 195.2976074219 198.2969055176 201.2895965576
204.2579040527 207.1988983154 210.1029052734 212.9700927734 215.7976074219
218.5872039795 221.3397979736 224.0569000244 226.7409057617 229.3921051025
232.0122070312 234.6009979248 237.158996582 239.6858978271 242.1815948486
244.6459960938 247.0789031982 249.4803924561 251.850402832 254.1891021729
256.4967041016 258.7735900879 261.0199890137 263.2363891602 265.4231872559
267.5809936523 269.7102050781 271.8116149902 273.8857116699 275.9331054688
277.9544067383 279.9504089355 281.9216003418 283.8685913086 285.7922058105
287.6929016113 289.5712890625 291.4280090332 293.2637023926 295.0788879395
296.8741149902 298.6499938965 300.4070129395 302.1458129883 303.8666992188
305.5703125 307.2571105957 308.9276123047 310.5820922852 312.2210998535
313.8450012207 315.4541015625 317.0488891602 318.629699707 320.1968994141
321.7506103516 323.2912902832 324.8190917969 326.3345031738 327.8375854492
329.328704834 330.808013916 332.2756958008 333.7320861816 335.1774902344
336.611907959 338.0357055664 339.449005127 340.8521118164 342.2452087402
343.6285095215 345.0021057129 346.366394043 347.7213134766 349.0671081543
350.4039916992 351.7319946289 353.0510864258 354.3616027832 355.6635131836
356,9566955566 358,241394043 359,5174865723 360,7850952148 362,0445861816
363.2961120605 364.5346984863 365.7607116699
-36.7694282532 -34.7045402527 -32.6423988342 -30.5870399475 -28.536649704
-26.4909706116 -24.4495601654 -22.4120998383 -20.3781509399 -18.3473091125
-16.3191299438 -14.2931499481 -12.2689304352 -10.2459497452 -8.22386074066
-6.20212078094 -4.18049287796 -2.15845298767 -.135936006904 1.887516021729
3.911766052246 5.937150001526 7.963315963745 9.990441322327 12.01795005798
14.04584026337 16.07329940796 18.10012054443 20.12524032593 22.14821052551
24.16773033142 26.18305969238 28.19268035889 30.19556045532 32.18996047974
34.17457962036 36.14752960205 38.10723114014 40.05168151855 41.9790802002
43.88734054565 45.77449035645 47.63840103149 49.47694015503 51.28802871704
53.06940078735 54.81904983521 56.53466033936 58.21430969238 59.85567092896
```

```
61.45697021484 63.01593017578 64.53093719482 65.99981689453 67.4211730957
68.79297637939 70.11403656006 71.38258361816 72.59764099121 73.75768280029
74.86195373535 75.90921020508 76.89891815186 77.83009338379 78.70237731934
79.51508331299 80.26802825928 80.96076202393 81.59335327148 82.1656036377
82.67785644531 83.1301574707 83.52324676514 83.85742950439 84.13390350342
84.35327148438 84.51712799072 84.62644195557 84.68306732178 84.68830871582
84.64434814453 84.55274963379 84.4164276123 84.23728942871 84.01953125
83.76564025879 83.48145294189 83.17027282715 82.83963775635 82.49433135986
82.14170837402 81.78591918945 81.41883850098 81.03044128418 80.59696960449
80.08791351318 79.48487854004 78.76699066162 77.99299621582 77.21650695801
76.49791717529 75.88079833984 75.38967132568 75.03114318848 74.80750274658
74.87938690186 74.62232208252 73.3360824585 71.73177337646 70.41068267822
69.20220947266 68.12801361084 67.20097351074 66.42057037354 65.75980377197
65.23153686523 64.66541290283 63.88098144531 63.08235931396 62.32567977905
61.67903900146 61.18674087524 60.69398117065 60.05426025391 59.44752120972
59.06248855591 58.7368888855 58.3733291626 57.97618865967 57.52421951294
57.01902008057 56.45793914795 55.85335922241 55.23403930664 54.64233016968
54.10243988037 53.64226150513 53.22787094116 52.83816146851 52.4376411438
51.99731063843 51.52035903931 51.02056884766 50.54893875122 50.10694122314
49.70978927612 49.37644958496 49.10007095337 48.87141036987 48.72629928589
48.49837112427 48.05020141602 47.45273971558 46.67238998413 45.92226028442
45.43864059448 45.12705993652 45.05739974976 44.98971939087 44.63542175293
44.23567962646 43.91650009155 43.66566848755 43.49084091187 43.33517074585
43.18362045288 42.92818832397 42.45112991333 41.91558837891 41.45785903931
41.0274887085 40.61265945435 40.22267913818 39.86503982544 39.57656860352
39.38674163818 39.31354141235 39.36091995239 39.47785186768 39.60606002808
39.71406936646 39.77505111694 39.81837081909 39.87393951416 39.8556098938
39.68872833252 39.41738891602 39.0892791748 38.77370071411 38.54961013794
38.45495986938 38.53018951416 38.66733169556 38.75217056274 38.82313156128
38.88491821289 38.95026016235 39.00751113892 39.05207824707 39.08135986328
39.08163070679 39.06916046143 39.16152954102 39.49040985107 40.00344085693
40.63605880737 41.35900115967 42.10026168823 42.89326095581 43.85454177856
44.56610107422 44.49678039551 44.2629699707 44.44979858398 44.88188934326
45.61891174316 46.58390045166 47.62004852295 48.72148895264 49.78174972534
50.77571868896 51.66027069092 52.50392150879 53.44221878052 54.48379135132
55,71564102173 57.09568023682 58,58921051025 60,18413162231 61,83042144775
63.54384994507 65.30312347412 67.13716125488 69.05283355713 71.01197052002
72.97351074219 74.91007995605 76.79128265381 78.60855102539 80.34874725342
82.01006317139 83.57010650635 85.09232330322 86.6012802124 88.12243652344
89.72064208984 91.38173675537 93.17436218262 95.01323699951 96.82494354248
98.61549377441 100.3311004639 101.9910964966 103.572303772 105.0985031128
106.6162033081 108.1120986938 109.6034011841 111.096496582 112.5960998535
114.1136016846 115.6522979736 117.2249984741 118.8535003662 120.5329971313
122,2767028809 124.0625991821 125.8851013184 127.7414016724 129.6237945557
131.528503418 133.4474029541 135.37840271 137.3321990967 139.2998962402
141.2774047852 143.2704925537 145.2765960693 147.3112030029 149.3789978027
```

```
151.4644012451 153.5469970703 155.6148986816 157.6519012451 159.6573028564
161.6226043701 163.5561065674 165.4582061768 167.3466033936 169.2397003174
171.1781005859 173.2145996094 175.4004974365 177.7931060791 180.349105835
183.0160064697 185.7946929932 188.6802978516 191.6228942871 194.5653991699
197.5106964111 200.441696167 203.3535003662 206.2375030518 209.0908050537
211.9105987549 214.6959991455 217.4485015869 220.1676025391 222.8560943604
225.5130004883 228.1407012939 230.7375946045 233.3050994873 235.841796875
238.3480987549 240.8235015869 243.2678985596 245.6809997559 248.06300354
250.4140014648 252.7339935303 255.0234069824 257.282409668 259.511505127
261.7110900879 263.8815917969 266.0237121582 268.1377868652 270.2244873047
272.2844848633 274.3183898926 276.3268127441 278.3102111816 280.2694091797
282.2049865723 284.117401123 286.0075073242 287.8756103516 289.7225036621
291.548614502 293.3547058105 295.1411132812 296.9083862305 298.6571960449
300.3879089355 302.1010131836 303.797088623 305.4765014648 307.1398010254
308.7872009277 310.4193115234 312.0362854004 313.6387939453 315.2268981934
316.8012084961 318.3617858887 319.908996582 321.4432067871 322.9646911621
324.4735107422 325.9702148438 327.4548950195 328.9277954102 330.3891906738
331.8392028809 333.2781066895 334.7062072754 336.1236877441 337.5307006836
338.9276123047 340.3145141602 341.6915893555 343.0591125488 344.4172973633
345.766204834 347.1059875488 348.4368896484 349.7589111328 351.0719909668
352.3764038086 353.6722106934 354.9592895508 356.2379150391 357.5079040527
358.7697143555 360.0226135254 361.2684936523 362.5046081543
-37.738910675 -35.6824798584 -33.6381416321 -31.6031608582 -29.5727405548
-27.5470790863 -25.5257301331 -23.5082702637 -21.4942207336 -19.4831199646
-17.4744300842 -15.4676504135 -13.4622497559 -11.4576702118 -9.45343589783
-7.44899177551 -5.44395208359 -3.43780493736 -1.43031895161 .5789219737053
2.589953899384 4.603041172028 6.618006229401 8.634922027588 10.65338993073
12.67327976227 14.6939496994 16.71503067017 18.73564910889 20.75517082214
22.77243995667 24.78652954102 26.79603004456 28.79970932007 30.79590988159
32.78313064575 34.75949859619 36.72325134277 38.67237091064 40.60486984253
42.51863861084 44.41149902344 46.28128814697 48.12570953369 49.94256973267
51.72949981689 53.48434829712 55.20473098755 56.88854980469 58.53345108032
60.13748168945 61.69834136963 63.21421813965 64.68298339844 66.10301971436
67.47236633301\ 68.78967285156\ 70.05317687988\ 71.26180267334\ 72.41409301758
73.50916290283 74.54586029053 75.52351379395 76.44127655029 77.29865264893
78.09506225586 78.83020782471 79.50373077393 80.11557769775 80.66561889648
81,15405273438 81,58101654053 81,94708251953 82,25273132324 82,49889373779
82.68641662598 82.81665039062 82.89084625244 82.91062164307 82.87760162354
82,79376220703 82.66103363037 82.48206329346 82.25932312012 81.99671936035
81,69763946533 81,3673324585 81,01023864746 80,63208007812 80,2357635498
79.84085083008 79.46533203125 79.09400939941 78.7102432251 78.31056213379
77.89907073975 77.35292816162 76.53877258301 75.63088226318 74.7779006958
73.99925231934 73.33516693115 72.77661895752 72.32466125488 71.98243713379
71.78057098389 71.31651306152 70.18559265137 68.80209350586 67.57579040527
66,43837738037 65,38674926758 64,4338684082 63,58739089966 62,85594177246
62.29141998291 61.72124099731 60.98017120361 60.2370300293 59.5558013916
```

```
58.99140167236 58.54933929443 58.12422180176 57.61238098145 57.13182067871
56.80424118042 56.51916885376 56.19176101685 55.80907821655 55.36172103882
54.86344146729 54.28916931152 53.65338897705 52.98215866089 52.29819107056
51.64337158203 51.04336166382 50.50471878052 50.02902984619 49.65135955811
49.24058151245 48.65581130981 48.04175949097 47.53992080688 47.08380889893
46.62649917603 46.23463821411 45.97008895874 45.71831130981 45.39060974121
44.94982910156 44.36122894287 43.66690063477 42.86315917969 42.12475967407
41.6471786499 41.3616104126 41.30545043945 41.27384185791 41.04671859741
40.75540161133 40.45788955688 40.1908493042 39.96773147583 39.75848007202
39.57572937012 39.31325149536 38.9048500061 38.44797897339 38.00852966309
37.58686065674 37.18159103394 36.79560852051 36.43867111206 36.140209198
35.92338943481 35.82651138306 35.89862823486 36.01084136963 36.05907821655
36.02513885498 35.84148025513 35.7202796936 35.87007904053 36.05155181885
36.02313995361 35.85367965698 35.55659866333 35.17216873169 34.7495803833
34.49251174927 34.64965057373 34.93395996094 35.05504989624 35.17216110229
35.37036895752 35.55461883545 35.65439987183 35.67650985718 35.64213943481
35.56853866577 35.42250061035 35.49502182007 36.06549835205 36.84812164307
37.62474060059 38.39844894409 39.12409973145 39.82098007202 40.5068397522
40.98281860352 40.9609413147 40.86154937744 41.16753005981 41.75220108032
42.6427192688 43.77386856079 44.9793586731 46.2720489502 47.64287948608
48.85121154785 49.63761901855 50.30730056763 51.1651802063 52.17023849487
53.37644958496 54.72829055786 56.19128036499 57.74111175537 59.32907104492
60.94826889038 62.55168914795 64.25200653076 66.16053009033 68.14457702637
70.09216308594 71.99626922607 73.83216094971 75.59027099609 77.25422668457
78.82755279541 80.29683685303 81.77175140381 83.29094696045 84.89343261719
86.65619659424 88.52828979492 90.54300689697 92.60061645508 94.59647369385
96.51806640625 98.29235076904 99.96383666992 101.5308990479 103.0218963623
104.5042037964 105.9769973755 107.4597015381 108.9602966309 110.4853973389
112.0429000854 113.6350021362 115.271697998 116.966796875 118.7157974243
120.5266036987 122.3681030273 124.2301025391 126.1029968262 127.9656982422
129.8278961182 131.68800354 133.5478973389 135.4291992188 137.3265991211
139.238494873 141.1717987061 143.1251983643 145.0955963135 147.0861968994
149.0856018066 151.0897979736 153.0906982422 155.0715942383 157.0283050537
158,9524993896 160,8518066406 162,7236022949 164,5915985107 166,4700012207
168.4087982178 170.4526062012 172.6047058105 174.9098968506 177.3390045166
179.8946990967 182.5742034912 185.3536071777 188.1983032227 191.0641937256
193.9454040527 196.8238983154 199.6947021484 202.5457000732 205.3748931885
208.1759033203 210.949005127 213.6925048828 216.4071044922 219.0932006836
221,750793457 224,3804016113 226,9815063477 229,553894043 232,0970001221
234.6103973389 237.0937957764 239.5466003418 241.9689025879 244.3603057861
246.721206665 249.0513000488 251.3511047363 253.620803833 255.8607025146
258.071105957 260.2525939941 262.4057006836 264.5309143066 266.628692627
268.6997070312 270.7445983887 272.763885498 274.7582092285 276.7280883789
278.6742858887 280.5972900391 282.4977111816 284.3760070801 286.233001709
288.0690002441 289.8847045898 291.6805114746 293.4572143555 295.2149047852
296.954498291 298.6762084961 300.3806152344 302.0681152344 303.7392883301
```

```
305.3942871094 307.0338134766 308.6578979492 310.2673034668 311.8620910645
313.4426879883 315.0094909668 316.562713623 318.1026000977 319.6296081543
321.1437072754 322.6453857422 324.1348876953 325.6123962402 327.0781860352
328.532409668 329.975402832 331.4072875977 332.8284912109 334.2391052246
335.6393127441 337.0293884277 338.4096069336 339,780090332 341.1411132812
342.4927062988 343.8352050781 345.1684875488 346.4930114746 347.8085021973
349.1152038574 350.4132080078 351.7025146484 352.9831848145 354.2553100586
355.5191955566 356.7749938965 358.0179138184 359.2481994629
-38.6658210754 -36.6400985718 -34.6172485352 -32.6020317078 -30.592130661
-28.5871105194 -26.5864295959 -24.5896396637 -22.5961608887 -20.6054897308
-18.6170101166 -16.6301498413 -14.6443099976 -12.658829689 -10.6731901169
-8.68667793274 -6.69892120361 -4.70920610428 -2.71735811234 -.722729980946
1.274608969688 3.275171995163 5.278626918793 7.285305976868 9.294622421265
11.30669021606 13.32067012787 15.33642959595 17.35284996033 19.36953926086
21.38508987427 23.39878082275 25.40891075134 27.41444015503 29.41341018677
31.40444946289 33.38541030884 35.35459899902 37.30973815918 39.24887084961
41.1696395874 43.06983184814 44.94710159302 46.79904937744 48.62335968018
50.41749954224 52.17924880981 53.90600967407 55.59568023682 57.2456817627
58.85404968262 60.41823959351 61.93653106689 63.40650177002 64.82666015625
66.19474029541 67.50955963135 68.7691116333 69.97245788574 71.11792755127
72.20481872559 73.23175811768 74.19828796387 75.1033706665 75.94667816162
76,72749328613 77,44563293457 78,10061645508 78,69245910645 79,22091674805
79.68627166748 80.0884475708 80.42816925049 80.7056427002 80.92199707031
81.07781982422 81.17472839355 81.21369171143 81.19667816162 81.12510681152
81.00124359131 80.82688903809 80.60498809814 80.337890625 80.02986907959
79.68427276611 79.30689239502 78.90174865723 78.47611999512 78.02699279785
77.58547973633 77.17819213867 76.78589630127 76.3846282959 75.98065185547
75.62600708008 75.11765289307 74.22408294678 73.21434783936 72.30603027344
71.47383880615 70.75528717041 70.11921691895 69.55816650391 68.99976348877
68.38503265381 67.64729309082 66.71581268311 65.69786071777 64.69106292725
63.69746017456 62.71603012085 61.77421951294 60.89717102051 60.12459945679
59.56000900269 59.03702163696 58.40396118164 57.78187179565 57.17361068726
56.6372718811 56.16048812866 55.72296905518 55.30298995972 54.92073059082
54.6187210083 54.32706832886 54.0040512085 53.64033889771 53.21356964111
52.70473861694 52.07769012451 51.3744392395 50.66942977905 49.91910171509
49.13999176025 48.37781906128 47.69110870361 47.11763000488 46.72750854492
46.3141708374 45.62746047974 44.91730117798 44.40089035034 43.93743133545
43.42293167114 42.96950149536 42.69361877441 42.38737106323 41.86919021606
41.2230796814 40.52394104004 39.76308059692 38.95761871338 38.26343917847
37.81351089478 37.58752822876 37.55445861816 37.57846832275 37.51321029663
37.36225128174 37.10470962524 36.7890586853 36.45692825317 36.14965057373
35.91609954834 35.68695068359 35.40859985352 35.07548904419 34.68856048584
34.2823600769 33.88940048218 33.52550125122 33.19258117676 32.91326904297
32.68618011475 32.56126022339 32.64402008057 32.74560165405 32.72780990601
32.59817123413 32.23434066772 31.97839927673 32.22201919556 32.54512023926
32.59574127197 32.48497009277 32.21686935425 31.81845092773 31.27176094055
```

```
30 9044303894 31.15485954285 31.55920028687 31.67958068848 31.80005073547
32,08773040771 32,35371017456 32,47652816772 32,49848937988 32,46162033081
32.37519073486 32.14622116089 32.18088912964 32.93370056152 33.92303085327
34,78924942017 35.58832931519 36.28726959229 36.82614135742 37.16691970825
37.31018829346 37.27154922485 37.38174819946 37.91490936279 38.79254150391
39.88573074341 41.13552093506 42.43737030029 43.81521987915 45.37762069702
46.72854995728 47.43014144897 47.97510910034 48.83195877075 49.84617996216
51.0778503418 52.45100021362 53.91632843018 55.45518875122 56.9907913208
58.53672027588 60.00148010254 61.56906890869 63.44966888428 65.42504119873
67.3323135376 69.19119262695 70.97947692871 72.67877960205 74.27899932861
75.78388214111 77.18699645996 78.58376312256 80.03043365479 81.66210174561
83.57427215576 85.69116973877 87.94149780273 90.21887207031 92.42378234863
94.46885681152 96.27321624756 97.89942169189 99.42185974121 100.8806991577
102.3399963379 103.8010025024 105.2878036499 106.8050994873 108.3581008911
109.956703186 111.5995025635 113.297203064 115.0551986694 116.8712005615
118.7489013672 120.6607971191 122.5907974243 124.4946975708 126.3448028564
128.158493042 129.966293335 131.7774963379 133.6087036133 135.4591064453
137.3229064941 139.2079925537 141.108505249 143.0231018066 144.9474029541
146.8791046143 148.8159942627 150.7539978027 152.6793060303 154.5924072266
156.4817962646 158.3509063721 160.1940002441 162.0395965576 163.9053039551
165.8303070068 167.8529052734 169.9678955078 172.2035064697 174.5491943359
177.0196990967 179.600402832 182.2626953125 184.9956970215 187.7705993652
190.5767974854 193.3925018311 196.2115936279 199.0202026367 201.8153076172
204.5895996094 207.3419036865 210.0700073242 212.7731933594 215.4517974854
218.1044006348 220.7317962646 223.3323974609 225.9062042236 228.4519042969
230.9691925049 233.4573059082 235.9158935547 238.3444061279 240.7429046631
243.1110992432 245.4492950439 247.7572937012 250.0355072021 252.2841033936
254.5036010742 256.6943054199 258.8566894531 260.9910888672 263.0983886719
265.178894043 267.2331848145 269.2619018555 271.2656860352 273.2449951172
275.2004089355 277.132598877 279.0421142578 280.9294128418 282.7951965332
284.6398925781 286.4642028809 288.2684020996 290.053314209 291.8190917969
293.5664978027 295.2958068848 297.0076904297 298.7023925781 300.3806152344
302.042388916 303.6885070801 305.3190917969 306.9346008301 308.5353088379
310.1217041016 311.6939086914 313.2524108887 314.7973937988 316.3291931152
317.8481140137 319.354309082 320.8479919434 322.3297119141 323.7992858887
325.2572937012 326.7037963867 328.1390991211 329.5635070801 330.9772033691
332.3804016113 333.7732849121 335.1561889648 336.529296875 337.8927001953
339.2467041016 340.5914001465 341.9270019531 343.2535095215 344.571105957
345.8797912598 347.1796875 348.4708862305 349.7533874512 351.0274047852
352.2930908203 353.5497131348 354.799407959 356.0392150879
-39.5982894897 -37.5808486938 -35.5765991211 -33.5829200745 -31.594209671
-29.6105098724 -27.6312198639 -25.6558303833 -23.6836891174 -21.7142391205
-19.7467803955 -17.7806797028 -15.8152198792 -13.8496904373 -11.8834199905
-9.91568183899 -7.94590616226 -5.97338914871 -3.99774909019 -2.01838111877
-3.5135999e-021.9524159431463.9441668987275.9403200149547.940511226654
9.944696426392 11.95224952698 13.962849617 15.9755897522 17.98986053467
```

20.00441932678 22.0183506012 24.03008079529 26.03833007812 28.04125022888 30.03721046448 32.02412033081 34.00004959106 35.96273040771 37.90995025635 39.83934020996 41.74848937988 43.63494110107 45.49613189697 47.32960891724 49.13272094727 50.90306091309 52.6379699707 54.33514022827 55.99192047119 57.6061706543 59.17533874512 60.69747161865 62.17015838623 63.59170913696 64.95993041992 66.27339935303 67.53022003174 68.72927093506 69.86901092529 70.94857025146 71.96674346924 72.92288970947 73.81614685059 74.6460723877 75.41207885742 76.11386108398 76.75106811523 77.32354736328 77.83116912842 78.27398681641 78.6520614624 78.96584320068 79.21566772461 79.40244293213 79,52691650391 79,59044647217 79,5943069458 79,54025268555 79,43003845215 79.26571655273 79.0495223999 78.78410339355 78.47216033936 78.11770629883 77.72444915771 77.29837799072 76.84483337402 76.37069702148 75.88065338135 75.39549255371 74.93480682373 74.48504638672 74.03024291992 73.57066345215 73.11583709717 72.52723693848 71.66664123535 70.69812011719 69.76986694336 68.89988708496 68.12357330322 67.40339660645 66.75689697266 66.03177642822 65.12264251709 64.19830322266 63.31721878052 62.51626968384 61.78681945801 61.03445053101 60.20787811279 59.36370849609 58.54951858521 57.8078613281257.20269012451 56.64854049683 56.04542160034 55.45756149292 54.89804840088 54.37289047241 53.89719009399 53.46422958374 53.07672119141 52.73419189453 52.42959976196 52.11663818359 51.77928161621 51.42197036743 51.03327178955 50.5202293396 49.73723983765 48.88990020752 48.23149108887 47.50825119019 46.52619171143 45.51205825806 44.67403030396 43.98633956909 43.45397949219 42.92638015747 42.25704956055 41.58395004272 41.03081893921 40.52365112305 39.99993896484 39.52423095703 39.16421890259 38.76902008057 38.23831176758 37.59329986572 36.86727142334 36.0715713501 35.13019180298 34.33177947998 33.94784927368 33.85066986084 33.99541091919 34.20185852051 34.25714874268 34.18476867676 33.94942855835 33.5691986084 33.05350112915 32.59838867188 32.41659164429 32.32902908325 32.17211914062 31.93964004517 31.58291053772 31.17754936218 30.79438972473 30.46697998047 30.23884963989 30.06464004517 29.89962005615 29.79641914368 29.81369018555 29.83897018433 29.77821922302 29.62923049927 29.34630966187 29.16415977478 29.3041305542 29.51799964905 29.56369972229 29.47718048096 29.24706077576 28.90847969055 28.48204040527 28.20676040649 28.34696960449 28.62639045715 28.7797794342 28.94351005554 29.20162010193 29.44519996643 29.57856941223 29.63507080078 29.64386940002 29.62970924377 29.58072090149 29.76962089539 30.46668052673 31.36844062805 32.22240066528 33.003490448 33.67729949951 34.13335037231 34.30992889404 34.22480010986 33.75783920288 33.67073822021 34.65320968628 36.06352996826 37.36986923218 38.66564941406 39.9517288208 41.26453018188 42.65528869629 43.8821182251 44.70634078979 45.4299697876 46.36655044556 47.46794128418 48.78649139404 50.23126983643 51.75867843628 53.32664108276 54.83972167969 56.33372116089 57.77705001831 59.296459198 61.05012893677 62.89952850342 64.73400878906 66.5366973877 68.27731323242 69.9376373291 71.49722290039 72.95702362061 74.30616760254 75.59558868408 76.81491851807 78.32344818115 80.4781036377 82.93551635742 85.40364837646 87.88519287109 90.3630065918 92.59131622314 94.30256652832 95.76812744141 97.21974945068 98.65077209473 100.100402832 101.5675964355 103.068901062 104.609703064 106.1989974976

```
107.8411026001 109.5353012085 111.2882995605 113.1026992798 114.9788970947
116.9197998047 118.9125976562 120.9628982544 122.9501037598 124.7557983398
126.4910964966 128.2572937012 130.0397949219 131.8448944092 133.6674957275
135.5028991699 137.3520050049 139.2109985352 141.0765991211 142.9468994141
144.8202056885 146.6979980469 148.5776977539 150.4533996582 152.3267974854
154.1965026855 156.0446014404 157.8450012207 159.6479034424 161.4936981201
163.3997955322 165.3930053711 167.4691009521 169.6472015381 171.9237976074
174.3106994629 176.7922973633 179.3551025391 181.9862976074 184.6703033447
187.3952941895 190.1410980225 192.900100708 195.658203125 198.411605835
201.1513977051 203.8764038086 206.5821075439 209.2684020996 211.933303833
214.5764007568 217.196395874 219.7924957275 222.3632965088 224.908203125
227.4257965088 229.9156036377 232.3768005371 234.8090057373 237.211807251
239.5850982666 241.9286956787 244.2427978516 246.5274963379 248.7828979492
251.0093994141 253.2073059082 255.3771057129 257.5192871094 259.634185791
261.7225952148 263.7847900391 265.8215026855 267.8330993652 269.8204040527
271.7836914062 273.7237854004 275.6411132812 277.5361938477 279.4096069336
281.2619018555 283.0935058594 284.905090332 286.6971130371 288.469909668
290.2242126465 291.9602050781 293.6785888672 295.379699707 297.0639038086
298.7318115234 300.383605957 302.0198059082 303.6406860352 305.2467041016
306.8380126953 308.4151916504 309.978302002 311.5277099609 313.0638122559
314.5867919922 316.0968017578 317.5942993164 319,079498291 320.5524902344
322.0137939453 323.4632873535 324.9016113281 326.3288879395 327.7452087402
329.1509094238 330.5462036133 331.9313964844 333.3067016602 334.6723022461
336.0282897949 337.3749084473 338.712310791 340.0407104492 341.3599853516
342.6704101562 343.9719848633 345.2647094727 346.5487976074 347.8241882324
349.0914001465 350.3504943848 351.5964050293 352.8301086426
-40.4824409485 -38.4981689453 -36.5168914795 -34.5443382263 -32.5776405334
-30.616109848 -28.6590995789 -26.7060394287 -24.7561893463 -22.8089504242
-20.8635292053 -18.919210434 -16.975189209 -15.0306196213 -13.0847902298
-11.1367702484 -9.18599319458 -7.23150777817 -5.27298688889 -3.30954194069
-1.34114301205. 6329500079155 2.612449884415 4.59787607193 6.588637828827
8.58500289917 10.58607959747 12.5918598175 14.60114002228 16.61359024048
18.62767982483 20.64270973206 22.65679931641 24.66888046265 26.67678070068
28.6789894104 30.6731300354 32.65732955933 34.6290397644 36.58605957031
38.52576065063 40.44567108154 42.34310913086 44.2154083252 46.05995941162
47.87390899658 49.65478134155 51.39963912964 53.10618972778 54.7714805603
56.3934211731 57.96913909912 59.49678039551 60.97359848022 62.39805984497
63.76763153076 65.08109283447 66.3362197876 67.53212738037 68.66697692871
69,74017333984 70,75023651123 71,69682312012 72,5788269043 73,3960723877
74.14781188965 74.83389282227 75.45384216309 76.00759887695 76.49491119385
76.91584014893 77.27027893066 77.55870819092 77.78119659424 77.93881225586
78.03196716309 78.06233215332 78.03089141846 77.93974304199 77.79049682617
77.58554840088 77.3271484375 77.0179901123 76.66091918945 76.25988769531
75.81841278076 75.34348297119 74.84039306641 74.31932067871 73.78955078125
73.25868988037 72.73602294922 72.21399688721 71.68496704102 71.13213348389
70.53234863281 69.84439086914 69.04385375977 68.16325378418 67.25421905518
```

```
66.34761047363 65.49317169189 64.68417358398 63.96775817871 63.18490982056
62.13500976562 61.10208129883 60.26652908325 59.58338928223 59.04333114624
58.5046005249 57.82622146606 57.09909820557 56.38097000122 55.68484115601
55.05234146118 54.44797897339 53.8405418396 53.2606010437 52.69166946411
52.16101837158 51.66389846802 51.21632003784 50.83757019043 50.48310852051
50.1321105957 49.77986907959 49.44158172607 49.05944061279 48.64292144775
48.04893112183 47.07905960083 46.07909011841 45.45914077759 44.77265167236
43.65267944336 42.48049926758 41.56024169922 40.7689781189 40.06259155273
39,42436981201 38.80797958374 38.22248077393 37.64960098267 37.10354995728
36.5894203186 36.09376907349 35.6201210022 35.14430999756 34.67211151123
34.13845062256 33.48551940918 32.71641921997 31.70149993896 30.84350013733
30.52784919739 30.54196929932 30.82604980469 31.1656703949 31.292760849
31.25605010986 31.03635025024 30.63405990601 30.00411987305 29.44903945923
29.33268928528 29.34621047974 29.26428985596 29.1031703949 28.7767791748
28.39380073547 28.04266929626 27.75827980042 27.63150024414 27.56059074402
27,46504974365 27,3810005188 27,32788085938 27,26707077026 27,17797088623
27.06719970703 26.94640922546 26.87161064148 26.88043022156 26.91535949707
26.89805984497 26.81130981445 26.62446022034 26.38688087463 26.15905952454
26.00888061523 26.01663970947 26.1260509491 26.28125 26.47108078003 26.66938018799
26.85124969482 26.98587989807 27.08654022217 27.16756057739 27.28086090088
27.47393989563 27.82549095154 28.40995025635 29.12590026855 29.89740943909
30.6264705658 31.28072929382 31.71907997131 31.88393974304 31.75411987305
31.02281951904 30.75621032715 32.0308303833 33.78390884399 35.12448120117
36.35702133179 37.54841995239 38.67797088623 39.77249908447 40.79832839966
41,75622940063 42,70952987671 43,79803085327 45,02383041382 46,46530151367
48.04814910889 49.70690917969 51.34027099609 52.83358001709 54.26512145996
55.69905853271 57.19567108154 58.81974029541 60.52331161499 62.27238082886
64.01950836182 65.72482299805 67.36042022705 68.90573883057 70.34979248047
71.67601776123 72.93170928955 73.9877166748 75.3888168335 77.70725250244
80.38200378418 82.94833374023 85.52245330811 88.17495727539 90.52380371094
92.15603637695 93.50002288818 94.92604827881 96.34364318848 97.7963180542
99.28119659424 100.8076019287 102.3840026855 104.0142974854 105.7053985596
107.4475021362 109.251701355 111.1143035889 113.0410003662 115.033996582
117.0821990967 119.2291030884 121.2925033569 123.0807037354 124.7781982422
126.5458984375 128.3289031982 130.1298065186 131.9472045898 133.7655029297
135.592300415 137.4152984619 139.2393951416 141.06300354 142.8876037598
144.713104248 146.5417938232 148.3695068359 150.2015075684 152.0449981689
153.8697052002 155.6269073486 157.3896942139 159.2127990723 161.0941925049
163.0541992188 165.0919036865 167.2221984863 169.4407043457 171.7496948242
174.1407012939 176.6094055176 179.1461029053 181.7404022217 184.3825073242
187.0534973145 189.7478027344 192.4496002197 195.1555938721 197.8551940918
200.5469055176 203.2252044678 205.8890075684 208.5357971191 211.1643066406
213.7729949951 216.3603057861 218.9248046875 221.4649963379 223.9799041748
226.4682006836 228.9293060303 231.3623962402 233.766998291 236.1428985596
238.4898071289 240.8076019287 243.0966033936 245.3567962646 247.588394165
249.7917022705 251.9671936035 254.1150970459 256.2362060547 258.3306884766
```

```
260.3992919922 262.4422912598 264.4605102539 266.4541931152 268.4241027832
270.3706970215 272.2945861816 274.196105957 276.0759887695 277.9346008301
279.7726135254 281.5903930664 283.3884887695 285.1672973633 286.9273986816
288.6691894531 290.3931884766 292.0997009277 293.7893066406 295.4621887207
297.1191101074 298.7601013184 300.3857116699 301.99609375 303.591796875
305.1730957031 306.7402038574 308.2934875488 309.833190918 311.359588623
312.8731079102 314.3736877441 315.861907959 317.337890625 318.8017883301
320.2540893555 321.6948852539 323.1243896484 324.5429992676 325.9508056641
327.3482055664 328.7352905273 330.1123962402 331.4797058105 332.8374023438
334.1856079102 335.524597168 336.8544921875 338.175201416 339.4869995117
340.7897949219 342.0838928223 343.3692016602 344.645904541 345.9143066406
347.173614502 348.425994873 349.6683959961
-41.3719902039 -39.3959693909 -37.4345817566 -35.4853096008 -33.5415611267
-31.6031703949 -29.6694602966 -27.7397708893 -25.8132991791 -23.8894004822
-21.9671592712 -20.0457992554 -18.124370575 -16.2019805908 -14.2777099609
-12,3506002426 -10,419839859 -8.48449420929 -6.54396390915 -4.59740304947
-2.64450907707 -0.68463999033 1.282196998596 3.256373882294 5.237574100494
7.225871086121 9.220637321472 11.22163963318 13.22791004181 15.23888015747
17.25321960449 19.26997947693 21.28746032715 23.30427932739 25.31841087341
27.32806968689 29.33093070984 31.3248500824 33.30727005005 35.27574920654
37.22758102417 39.16007995605 41.0704498291 42.95581054688 44.81338882446
46.64019012451 48.43350982666 50.19033813477 51.90811157227 53.5838394165
55.21517181396 56.7992515564 58.33393096924 59.8165397644 61.2452507019
62.61763000488 63.93220901489 65.18688964844 66.38056945801 67.5115737915
68.57911682129 69.58193969727 70.51953887939 71.3910369873 72.19611358643
72.93421173096 73.6050567627 74.20836639404 74.74389648438 75.21148681641
75.61100006104 75.94236755371 76.20578765869 76.40139770508 76.52996826172
76.5920715332 76.58912658691 76.52242279053 76.39386749268 76.20543670654
75.95951080322 75.65870666504 75.30563354492 74.90338897705 74.4556427002
73.96634674072 73.44212341309 72.8885269165 72.31688690186 71.73787689209
71.15070343018 70.56314086914 69.96523284912 69.35621643066 68.71830749512
68.03368377686 67.30383300781 66.51820373535 65.68208312988 64.79637145996
63,86602020264 62.90008163452 61.99758911133 61.29346084595 60.57522964478
59.63994979858 58.71409988403 57.94033050537 57.30292129517 56.77125930786
56.24645996094 55.61993026733 54.95240020752 54.27833175659 53.60548019409
52,97077941895 52,34098815918 51,72190093994 51,12086105347 50,49866104126
49.90615844727 49.36040115356 48.87546157837 48.50205993652 48.12913131714
47.65245056152 47.19744873047 46.91386032104 46.53839111328 45.83029174805
44.9102897644 43.83958816528 42.80387115479 42.04481124878 41.26612854004
40.25572967529 39.21300125122 38.31832885742 37.49673843384 36.69557952881
35.99367904663 35.45750045776 34.96873855591 34.38288116455 33.80574035645
33.33879852295 32.86079025269 32.25527954102 31.69673919678 31.35486984253
31.0267791748 30.51700973511 29.87428092957 29.07814025879 28.40900039673
28,12858009338 28,12680053711 28.3432598114 28.60681915283 28,72590065002
28,70500946045 28.50814056396 28.15349960327 27.63653945923 27.17907905579
27.00795936584 26.9503993988 26.8555393219 26.70420074463 26.43807029724
```

```
26.1317691803 25.84145927429 25.61086082458 25.49007987976 25.41880989075
25.34202003479 25.25802993774 25.17951965332 25.09300041199 24.99159049988
24.90992927551 24.8455696106 24.78866004944 24.76120948792 24.72483062744
24.66758918762 24.5862197876 24.43041038513 24.26526069641 24.12542915344
24.01670074463 23.99575042725 24.04138946533 24.1630897522 24.33230018616
24.49990081787 24.65773010254 24.79327964783 24.93330001831 25.07563018799
25.28252029419 25.58813095093 25.99272918701 26.54865074158 27.18523025513
27.88952064514 28.59752082825 29.23595046997 29.73360061646 30.03775978088
30.09687995911 29.81085014343 29.87058067322 30.85034942627 32.17779159546
33.28750991821 34.27602005005 35.24335861206 36.15895080566 37.02119827271
37.91738891602 38.8498916626 39.88613891602 41.100730896 42.47129058838
44.06863021851 45.84951019287 47.77809906006 49.58818054199 50.98683929443
52.25783920288 53.62829971313 55.07403945923 56.63452911377 58.2653503418
59.9567489624 61.66930007935 63.35461044312 64.98834991455 66.54183959961
68.00901794434 69.3724899292 70.68126678467 71.92035675049 73.45485687256
75.63510894775 78.12122344971 80.61296081543 83.11652374268 85.61679077148
87.86019134521 89.5806427002 91.04830932617 92.50211334229 93.94432830811
95.41710662842 96.9239730835 98.49067687988 100.1122970581 101.7931976318
103.5351028442 105.3273010254 107.1761016846 109.0815963745 111.0447006226
113.0670013428 115.1376037598 117.2627029419 119.3195037842 121.1901016235
122.9831008911 124.8022003174 126.6240997314 128.4483032227 130.2738952637
132.0948028564 133.9093017578 135.7075958252 137.4951019287 139.278793335
141.0585021973 142.8381958008 144.6181945801 146.3988037109 148.1824035645
149.9714050293 151.746307373 153.4824066162 155.2304992676 157.032699585
158.8896942139 160.8202056885 162.8229064941 164.908996582 167.0731964111
169.3094940186 171.6156005859 173.9971008301 176.4449005127 178.9546051025
181.5157012939 184.1139984131 186.7420959473 189.3858947754 192.040802002
194.6965026855 197.350692749 199.9969940186 202.6340942383 205.2584075928
207.8683929443 210.4615936279 213.036605835 215.5908966064 218.1233978271
220.6320037842 223.116104126 225.5738983154 228.0052947998 230.408996582
232.7850952148 235.1327972412 237.4523010254 239.7433929443 242.0063018799
244.2409057617 246.4477996826 248.6271057129 250.7792053223 252.9044952393
255.0036010742 257.0769042969 259.124786377 261.1478881836 263.1467895508
265.1217956543 267.0736083984 269.0025939941 270.9093933105 272.7944946289
274.6583862305 276.5014953613 278.3243103027 280.1275024414 281.9112854004
283.6763000488 285.4229125977 287.1514892578 288.8626098633 290.5566101074
292.2338867188 293.8948974609 295.5400085449 297.1694946289 298.7836914062
300.3830871582 301.9677124023 303.5382080078 305.0946960449 306.637512207
308.166809082 309.683013916 311.1863098145 312.6770935059 314.1553955078
315.6216125488 317.0759887695 318.5187988281 319.9501953125 321.3706054688
322.7802124023 324.179107666 325.5678100586 326.9464111328 328.3150939941
329.6741027832 331.0235900879 332.3638000488 333.6947937012 335.0166931152
336.329498291 337.633392334 338.9284973145 340.2148132324 341.4924926758
342.7618103027 344.0230102539 345.2709960938 346.5068054199
-42.2058181763 -40.2664299011 -38.3302192688 -36.4040489197 -34.4844017029
-32.570350647 -30.6611499786 -28.7560901642 -26.854309082 -24.9550800323
```

```
-23.057390213 -21.1603603363 -19.262960434 -17.3640995026 -15.4628200531
-13.5579004288 -11.6485395432 -9.7334728241 -7.81217193604 -5.8834400177
-3.9471039772 -2.00215005875 -4.8781998e-02 1.913745045662 3.884860038757
5.86500120163 7.853244781494 9.849701881409 11.85307979584 13.86312961578
15.87817001343 17.89753913879 19.9191493988 21.94189071655 23.96334075928
25.98189926147 27.99485015869 30.00017929077 31.99496078491 33.97679901123
35.94264984131 37.88977813721 39.81512832642 41.71569061279 43.58845901489
45.4302406311 47.23822021484 49.00907897949 50.74021148682 52.42831039429
54.07106018066 55.66522979736 57.20880889893 58.69869995117 60.13328170776
61.50971984863 62.82678985596 64.08200836182 65.27458190918 66.40245819092
67.46523284912 68.46131896973 69.39057159424 70.25189971924 71.04527282715
71.76998901367 72.42601013184 73.01294708252 73.53063964844 73.97884368896
74.35736846924 74.66600799561 74.90486907959 75.07383728027 75.17372131348
75.20478057861 75.16870117188 75.06649017334 74.90046691895 74.67252349854
74.38540649414 74.04199981689 73.6449432373 73.19798278809 72.70413208008
72.16831970215 71.59562683105 70.99128723145 70.3669128418 69.73442077637
69.08907318115 68.44008636475 67.77174377441 67.08957672119 66.37616729736
65.62103271484 64.85534667969 64.08573913574 63.29011917114 62.43711853027
61.51567840576 60.48508834839 59.5192489624 58.84334945679 58.2204208374
57.45133972168 56.68999099731 55.97845077515 55.32995986938 54.73471832275
54,14379882812 53.51261901855 52.86001968384 52.18518066406 51.50634002686
50.85869979858 50.22462844849 49.6240196228 48.99549102783 48.28438186646
47.56816864014 46.91558837891 46.3501701355 45.9266204834 45.50075912476
44.89719009399 44.31777954102 44.05540084839 43.65007019043 42.65253829956
41.44536972046 40.33393859863 39.28079986572 38.36542129517 37.53210067749
36.71891021729 35.92057037354 35.12929916382 34.34775924683 33.53438949585
32.82894134521 32.38072967529 31.97561073303 31.38780975342 30.80221939087
30.39163970947 29.95808029175 29.28297996521 28.68124961853 28.4693107605
28.31432914734 27.93378067017 27.47116088867 26.97028923035 26.54401016235
26.31088066101 26.23776054382 26.3125 26.43107032776 26.49419975281 26.46587944031
26.29821968079 26.02882003784 25.69758033752 25.37725067139 25.14608955383
24.97043037415 24.81578063965 24.6536693573 24.44885063171 24.22805023193
24.01268005371 23.82501029968 23.68598937988 23.57761001587 23.49175071716
23.40731048584 23.32571029663 23.24179077148 23.15246963501 23.08016014099
23.02853965759 22.97883987427 22.93185043335 22.8736000061 22.80463981628
22.72454071045 22.59560012817 22.46912002563 22.37091064453 22.29500961304
22.2713508606 22.29528045654 22.38965988159 22.52514076233 22.66186904907
22.80920982361 22.95512962341 23.12784957886 23.32131958008 23.58164978027
23.93255996704 24.36020088196 24.89115905762 25.48294067383 26.14226913452
26.81513977051 27.43923950195 28.01295089722 28.49983024597 28.95285987854
29.38116073608 29.84095954895 30.37035942078 30.95215988159 31.60947036743
32.29608154297 33.02542877197 33.75128173828 34.44298171997 35.18743896484
36.01232910156 37.04761123657 38.36235046387 39.92044830322 41.69353103638
43.62076950073 45.75777053833 47.71689987183 49.05361175537 50.21260070801
51.55527114868 52.97121810913 54.49670028687 56.09595108032 57.7579498291
59.45141983032 61.13349914551 62.78511047363 64.373878479 65.89777374268
```

```
67.33383178711 68.77765655518 70.27604675293 71.96228027344 73.9236831665
76.08643341064 78.38096618652 80.70014190674 82.93913269043 85.01313018799
86.8402633667 88.48249816895 90.0170135498 91.49482727051 92.99127960205
94.52954864502 96.14573669434 97.82991790771 99.56709289551 101.3584976196
103.1930007935 105.0786972046 107.0160980225 109.0029983521 111.0404968262
113.103302002 115.1744995117 117.2119979858 119.1885986328 121.1175994873
123.0311965942 124.9198989868 126.7910995483 128.6468963623 130.4772033691
132.2875061035 134.0644989014 135.820098877 137.5691070557 139.3112945557
141.0507965088 142.7891998291 144.5249938965 146.2597961426 147.9878997803
149.7127075195 151.4311065674 153.1667938232 154.9438934326 156.7760009766
158.6815948486 160.6600036621 162.7041015625 164.8099975586 166.9741973877
169.1974029541 171.4983062744 173.8652038574 176.2962036133 178.7823028564
181.3097991943 183.8730926514 186.4575042725 189.0599060059 191.6687011719
194.2821960449 196.8930053711 199.4996948242 202.0977935791 204.6856994629
207.2599945068 209.8190002441 212.3601074219 214.8815002441 217.3811950684
219.8578033447 222.3099975586 224.7368011475 227.137298584 229.5110015869
231.8574066162 234,1763000488 236.4674072266 238.7308959961 240.9667053223
243.1750946045 245.3563995361 247.5108947754 249.6389007568 251.7407989502
253.817199707 255.8684997559 257.895111084 259.8974914551 261.8764038086
263.8320007324 265.7650146484 267.6756896973 269.5647888184 271.4327087402
273.2799072266 275.1068115234 276.9139099121 278.7015991211 280.4706115723
282.2208862305 283.9533996582 285.6682128906 287.365814209 289.0465087891
290.7109069824 292.3591918945 293.9919128418 295.6091918945 297.2114868164
298.7990112305 300.3721923828 301.9312133789 303.4764099121 305.0080871582
306.5266113281 308.0320129395 309.5246887207 311.0049133301 312.4729003906
313.9289855957 315.3734130859 316.8063049316 318.2280883789 319.638885498
321.0392150879 322.4289855957 323.8086853027 325.1784057617 326.5385131836
327.888885498 329.229888916 330.561706543 331.8843994141 333.1979980469
334.5026855469 335.7984924316 337.0855102539 338.3638916016 339.6339111328
340.8948059082 342.1487121582 343.3926086426
-43.045009613 -41.1141891479 -39.1998291016 -37.299369812 -35.405128479
-33.5167617798 -31.6334590912 -29.7544708252 -27.8788299561 -26.0057601929
-24.1341400146 -22.263010025 -20.3911399841 -18.5174102783 -16.6405906677
-14.7594099045 -12.8727998734 -10.979470253 -9.07857036591 -7.1689491272
-5.25009822845 -3.32110905647 -1.38184905052 .5682569742203 2.528970956802
4.500503063202 6.482248783112 8.474047660828 10.47490978241 12.48427009583
14.50072002411 16.52327919006 18.5500793457 20.57966995239 22.609790802
24.63849067688 26.66317939758 28.68148040771 30.69051933289 32.68753051758
34.66947937012 36.63330078125 38.57582092285 40.49378967285 42.38399887085
44.24306106567 46.06789016724 47.8550491333 49.60165023804 51.30429077148
52,96036911011 54.56663894653 56.12076187134 57.61973953247 59.06158065796
60.44361114502\ 61.76427078247\ 63.02127838135\ 64.21354675293\ 65.3392791748
66.39781188965 67.38787841797 68.30912017822 69.16075897217 69.94262695312
70.65434265137 71.29570770264 71.86657714844 72.36665344238 72.79580688477
73.15363311768 73.43991088867 73.65447998047 73.7971572876 73.86847686768
73.86875915527 73.79946899414 73.6618270874 73.45810699463 73.19058227539
```

72.86221313477 72.47617340088 72.03552246094 71.5443572998 71.00553894043 70.42388916016 69.80291748047 69.14749908447 68.47097015381 67.78489685059 67.08730316162 66.38938140869 65.67133331299 64.93292236328 64.154296875 63.30221939087 62.47674942017 61.76337814331 61.05855941772 60.26586151123 59.3985786438 58.45000076294 57.54787826538 56.82434082031 56.16807937622 55,45212936401 54,74369049072 54,06560897827 53,40121078491 52,7861289978 52.16257858276 51.49771881104 50.81639099121 50.0778503418 49.33586883545 48.63901901245 47.99639129639 47.48833847046 46.89719009399 46.00497817993 45.04502105713 44.21160888672 43.48603820801 42.88085174561 42.29590988159 41.6435508728 41.02136993408 40.58163833618 40.01303863525 39.03062820435 37.86785125732 36.70254135132 35.60102081299 34.66975021362 33.91273117065 33.33097839355 32.78820037842 32.1099395752 31.40059089661 30.75752067566 30.20994949341 29.79723930359 29.40403938293 28.89979934692 28.39524078369 27.9875202179 27.56588935852 27.01271057129 26.53027915955 26.29939079285 26.13224029541 25.83606910706 25.50707054138 25.17015075684 24.87462997437 24.69856071472 24.59313011169 24.59494972229 24.63363075256 24.64137077332 24.60046005249 24.44872093201 24.24098968506 23.99556922913 23.73208999634 23.50388908386 23.28873062134 23.10717964172 22.94689941406 22.77047920227 22.59473991394 22.42473983765 22.26306915283 22.13229942322 22.01890945435 21.92189025879 21.83503913879 21.75248908997 21.67276954651 21.59439086914 21.52893066406 21.48295974731 21.43626976013 21.38139915466 21.31520080566 21.24139976501 21.16177940369 21.06056976318 20.96559906006 20.89419937134 20.84140968323 20.82410049438 20.84266090393 20.91641044617 21.0249004364 21.14551925659 21.28561973572 21.43857002258 21.62569046021 21.84917068481 22.13515090942 22.50388908386 22.93701934814 23.44315910339 24.00222015381 24.61631011963 25.25948905945 25.88726043701 26.54084014893 27.20004081726 28.0154209137 29.10461044312 29.91987037659 30.00169944763 29.85996055603 30.06172943115 30.46018981934 30.96585083008 31.52555084229 32.07764053345 32.66188812256 33.23804092407 34.12762069702 35.63079071045 37.45362854004 39.35057067871 41.32941818237 43.38954925537 45.28086090088 46.74110031128 48.04162979126 49.42378997803 50.86169052124 52.39025878906 53.98405075073 55.6443901062 57.34402084351 59.05453872681 60.75619125366 62.41847991943 64.02961730957 65.56709289551 67.12394714355 68.72167205811 70.40086364746 72.23792266846 74.17778778076 76.25813293457 78.37638092041 80.41998291016 82.38368988037 84.19724273682 85.90054321289 87.49004364014 89.00457000732 90.51226806641 92.07595062256 93.77250671387 95.54496765137 97.34397125244 99.17938232422 101.048500061 102.9586029053 104.9144973755 106.912399292 108.9549026489 111.0142974854 113.0776977539 115.1410980225 117.1838989258 119.2135009766 121.2268981934 123.2015991211 125.1463012695 127.0539016724 128.9031066895 130.7098999023 132.4714050293 134.1976928711 135.9154052734 137.6237945557 139.3285064697 141.0290985107 142.7261962891 144.4181976318 146.1044006348 147.7929992676 149.4862976074 151.1959991455 152.9275970459 154.7185974121 156.6248931885 158.6024932861 160.603302002 162.6450042725 164.7326049805 166.8722991943 169.0937042236 171.3856964111 173.7449951172 176.161895752 178.62449646 181.1257019043 183.6533966064 186.2030029297 188.7646942139 191.3356018066 193.9089050293 196.4824981689 199.0516052246

```
201.6143035889 204.1667022705 206.7068939209 209.2315979004 211.7391967773
214.2268981934 216.6936950684 219.137298584 221.5572052002 223.9517974854
226.3209991455 228.6636047363 230.979598999 233.2686004639 235.5307006836
237.7657012939 239.9738006592 242.1551971436 244.3101959229 246.4391021729
248.5424041748 250.620300293 252.6732940674 254.7019042969 256.7066040039
258.687713623 260.645904541 262.5815124512 264.4949951172 266.3869018555
268.2576904297 270.1076965332 271.9375 273.7475891113 275.5382995605 277.3100891113
279.0633850098 280.798614502 282.516204834 284.2166137695 285.8999938965
287.566986084 289.2178039551 290.8529052734 292.4725952148 294.0770874023
295.666809082 297.2420043945 298.8030090332 300.3500976562 301.883605957
303.4036865234 304.9107055664 306.4049072266 307.886505127 309.3558044434
310.8131103516 312.258605957 313.6925964355 315.1153869629 316.5270996094
317.9281921387 319.3187866211 320.6993103027 322.0697021484 323.4303894043
324.7814025879 326.1229858398 327.455291748 328.778503418 330.092590332
331.3977966309 332.6940917969 333.9815063477 335.2603149414 336.5307006836
337.7929992676 339.0419006348 340.2788085938
-43.819568634 -41.9300308228 -40.0438995361 -38.1693000793 -36.3020095825
-34.4408988953 -32.5851097107 -30.7338409424 -28.8860397339 -27.0408592224
-25.1970596313 -23.3535499573 -21.5090198517 -19.6620998383 -17.8115196228
-15.9556999207 -14.0935401917 -12.2233800888 -10.3444499969 -8.45516014099
-6.55514383316 -4.64305782318 -2.71898293495 -.781908988953 1.167642951012
3.130311012268 5.105148792267 7.092407226562 9.090705871582 11.09988021851
13.1180896759 15.14470005035 17.17741966248 19.21508026123 21.25497055054
23.29538917542 25.33326911926 27.36640930176 29.39147949219 31.40579986572
33.40591049194 35.38874053955 37.35073852539 39.28852844238 41.19863891602
43.07741165161 44.9216003418 46.72740936279 48.4919090271 50.21128082275
51,88296890259 53,50325012207 55,06998062134 56,57965087891 58,03054046631
59.41942977905 60.74512863159 62.00484848022 63.19791030884 64.32206726074
65.37713623047 66.36141967773 67.27509307861 68.1170425415 68.88758850098
69.58611297607 70.21280670166 70.7674407959 71.24983978271 71.65989685059
71.99706268311 72.26109313965 72.45156097412 72.56806945801 72.61109924316
72.58058929443 72.47825622559 72.30505371094 72.06366729736 71.75644683838
71.38659667969 70.95761108398 70.47328186035 69.93863677979 69.35590362549
68.73194885254 68.06590270996 67.36522674561 66.63661956787 65.89389801025
65.14534759521 64.40765380859 63.65942001343 62.89009094238 62.07983016968
61.16426849365 60.29383850098 59.62034988403 58.98052978516 58.23366165161
57.43664932251 56.60995864868 55.79446029663 55.01469039917 54.28247070312
53.55408859253 52.83573913574 52.12099075317 51.42029953003 50.78973007202
50.15679931641 49.48107147217 48.73252105713 47.88529968262 47.02534866333
46.24681091309 45.56547927856 45.11180114746 44.55073928833 43.51152038574
42.36112976074 41.38344955444 40.47948074341 39.65142822266 38.89097976685
38.19831085205 37.55101013184 36.92984008789 36.22193908691 35.33620071411
34.33821105957 33.23003005981 32.18421936035 31.33357048035 30.68055915833
30.29599952698 29.9558391571 29.37845039368 28.78264045715 28.35399055481
27.97772026062 27.58959960938 27.19989967346 26.79210090637 26.38093948364
25.98176956177 25.59075927734 25.20499038696 24.86547088623 24.59413909912
```

```
24.36380958557 24.10880088806 23.8635597229 23.62355041504 23.4070892334
23.26055908203 23.1485004425 23.11041069031 23.09186935425 23.05771064758
22.99655914307 22.85580062866 22.67992973328 22.47650909424 22.25141906738
22.03278923035 21.8180103302 21.63418006897 21.47199058533 21.31139945984
21.15986061096 21.01592063904 20.88017082214 20.76325035095 20.65456008911
20.5555896759 20.46652030945 20.38817024231 20.31780052185 20.25198936462
20.19428062439 20.15000915527 20.10596084595 20.05308914185 19.99167060852
19.92104911804 19.84856033325 19.76914978027 19.69828987122 19.64619064331
19.61269950867 19.61113929749 19.63799095154 19.70174980164 19.79523086548
19.90666007996 20.04520988464 20.20134925842 20.39653015137 20.62882041931
20.91847038269 21.28005981445 21.69942092896 22.17996025085 22.71040916443
23.28535079956 23.9096698761 24.54438018799 25.26623916626 26.04791069031
27.01667022705 28.45817947388 29.5 29.2261505127 28.60217094421 28.55191993713
28.71602058411 29.04228019714 29.48903083801 29.94255065918 30.44593048096
30.83017921448 31.58488082886 33.20727920532 35.1867980957 37.10609054565
39.03771972656 40.92448043823 42.69453811646 44.29784011841 45.79272079468
47.26652908325 48.7470703125 50.3049697876 51.91756057739 53.59848022461
55.32648086548 57.07777023315 58.84444046021 60.59132003784 62.3221282959
63,99674987793 65.64140319824 67.25420379639 68.86866760254 70.56968688965
72.33854675293 74.2261428833 76.15128326416 78.02610015869 79.87164306641
81.63935852051 83.34281921387 84.96536254883 86.53408813477 88.07850646973
89.6828994751 91.45600128174 93.30346679688 95.14733886719 97.01647949219
98.9087600708 100.831703186 102.7941970825 104.790802002 106.8293991089
108.8897018433 110.964302063 113.0551986694 115.1549987793 117.2610015869
119.3646011353 121.4452972412 123.4972991943 125.4745025635 127.3468017578
129.1392974854 130.8822937012 132.5926971436 134.2904052734 135.9772033691
137.6549072266 139.3262023926 140.9893035889 142.6477966309 144.3007049561
145.9589996338 147.625793457 149.31199646 151.0019989014 152.7657928467
154.6820068359 156.649597168 158.5890960693 160.5429992676 162.5484008789
164.6134033203 166.7671051025 168.9958953857 171.2922058105 173.6479949951
176.050201416 178.4938049316 180.9662017822 183.4645996094 185.978302002
188.5057983398 191.0397033691 193.5782012939 196.1159973145 198.6510009766
201.178894043 203.6976013184 206.2033996582 208.6943969727 211.1676940918
213.6217956543 216.0545959473 218.4649963379 220.8515014648 223.2136993408
225.5503997803 227.8614044189 230.1463012695 232.4049072266 234.6371002197
236.8430023193 239.0227050781 241.1764984131 243.3047027588 245.4075012207
247.4853057861\ 249.5386047363\ 251.5677947998\ 253.5731964111\ 255.5554046631
257.5147094727 259.4516906738 261.366607666 263.2601928711 265.132598877
266.9844970703 268.816192627 270.628112793 272.4206848145 274.1944885254
275.9497070312 277.6870117188 279.4064941406 281.1087036133 282.7940063477
284.462890625 286.1155090332 287.7522888184 289.3735961914 290.9796142578
292.570892334 294.1476135254 295.7098999023 297.2583007812 298.7929992676
300.3142089844.301.8222961426.303.3174133301.304.799987793.306.270111084
307.7280883789 309.174407959 310.6090087891 312.0322875977 313.4447021484
314.8463134766 316.2373046875 317.6181945801 318.9890136719 320.3499145508
321.7012023926 323.0430908203 324.3756103516 325.699005127 327.0133056641
```

```
328.3186950684 329.6151123047 330.9028015137 332.1817016602 333.4522094727
334.7135925293 335.9679870605 337.2124023438
-44.5997390747 -42.719581604 -40.8580818176 -39.0124511719 -37.1738395691
-35.3417510986 -33.5152893066 -31.6935806274 -29.8754997253 -28.0601005554
-26.2460193634 -24.4320697784 -22.6167392731 -20.7985801697 -18.976020813
-17.1474399567 -15.3113899231 -13.4661998749 -11.6106796265 -9.74331283569
-7.86332082748 -5.96947097778 -4.06145000458 -2.13843607903 -.200555995107
1.752568006516 3.720371007919 5.702785968781 7.698795795441 9.707872390747
11.72850990295 13.75967979431 15.79936981201 17.84601974487 19.89710998535
21.95055007935 24.00340080261 26.05304908752 28.09622955322 30.12986946106
32.15045928955 34.15456008911 36.1385307312 38.09862136841 40.03116989136
41.93223953247 43.79829025269 45.62535095215 47.41011047363 49.14868164062
50,83808898926 52,47465896606 54,055809021 55,57815170288 57,03952026367
58.43693161011 59.76874160767 61.03245162964 62.22698974609 63.35047149658
64.40236663818 65.38140869141 66.28751373291 67.11995697021 67.87893676758
68.56421661377 69.1759262085 69.71411895752 70.17858886719 70.56936645508
70.88580322266 71.12760925293 71.29403686523 71.38455963135 71.39936828613
71.33837890625 71.20308685303 70.9945602417 70.71556854248 70.36892700195
69.95771789551 69.48532867432 68.95755767822 68.38075256348 67.75791168213
67.09509277344 66.39069366455 65.65239715576 64.87854766846 64.06722259521
63.26042938232 62.50218963623 61.75302886963 60.98783111572 60.18843841553
59.31732940674 58.4814414978 57.77209854126 57.09762954712 56.3670501709
55.6069984436 54.82207107544 54.01940917969 53.21352005005 52.430809021
51.68455123901 50.92535018921 50.07978057861 49.26691055298 48.6393699646
48.04824066162 47.40008926392 46.60869979858 45.56198120117 44.48480987549
43.58946990967 42.8274307251 42.22811126709 41.55038070679 40.56362915039
39,46990966797 38,44575881958 37,43421936035 36,42092132568 35,49615097046
34.74192047119 34.0792388916 33.45697021484 32.78104019165 31.91620063782
31.02778053284 30.2088394165 29.45816040039 28.79270935059 28.26684951782
27.92288970947 27.6149597168 27.16826057434 26.71976089478 26.37265014648
26.05133056641 25.71175003052 25.36462020874 25.01877975464 24.67288970947
24.32044029236 23.98526000977 23.68152999878 23.40096092224 23.14736938477
22.90744018555 22.67642021179 22.4737701416 22.2798500061 22.10125923157
21.96064949036 21.84034919739 21.76725006104 21.70705986023 21.6408290863
21,55826950073 21.42646026611 21.27042007446 21.09177970886 20.89110946655
20.68330001831 20.47550964355 20.29199028015 20.12978935242 19.98760986328
19.85773086548 19.73926925659 19.63040924072 19.5291595459 19.43032073975
19.33876037598 19.25609970093 19.18468093872 19.12414932251 19.07579040527
19.03195953369 18.99621963501 18.96014022827 18.91250038147 18.85598945618
18.79249000549 18.72957038879 18.67304039001 18.62697029114 18.60046005249
18.59226036072\ 18.6086807251\ 18.64739990234\ 18.71227073669\ 18.8000793457
18.90786933899 19.04161071777 19.20045089722 19.39509010315 19.6299495697
19.913230896 20.25461006165 20.64641952515 21.0892791748 21.57811927795
22.10894966125 22.68996047974 23.30694961548 24.00116920471 24.76392936707
25.65262985229 26.75982093811 27.51339912415 27.36684989929 26.92328071594
26.83065986633 26.93047904968 27.21068954468 27.62450027466 28.07696914673
```

```
28.58869934082 29.10563087463 29.94862937927 31.42281913757 33.21067047119
35.03572845459 36.86156082153 38.6283416748 40.34580993652 41.96607971191
43.54029083252 45.08116912842 46.61573028564 48.21844863892 49.87382888794
51.59643936157 53.36822128296 55.16815948486 56.9953918457 58.826171875
60.67237091064 62.54227828979 64.31664276123 65.86074066162 67.33197021484
68,90231323242 70.53298187256 72.25499725342 74.01174163818 75.74683380127
77.48226165771 79.18668365479 80.8694229126 82.52335357666 84.157371521
85.78894042969 87.47772979736 89.27810668945 91.13571929932 93.00090789795
94.88429260254 96.78559875488 98.7126083374 100.672203064 102.664100647
104.693901062 106.7535018921 108.8391036987 110.9554977417 113.0985031128
115.2667999268 117.4511032104 119.6430969238 121.8520965576 123.9489974976
125.8047027588 127.5426025391 129.2698059082 130.9757995605 132.6696929932
134.3486938477 136.0131988525 137.6645050049 139.3034057617 140.9344024658
142.5610046387 144.1932983398 145.8388977051 147.5083007812 149.2046966553
150.9826965332 152.908203125 154.8484039307 156.6685028076 158.4835968018
160.4013977051 162.4028015137 164.5001983643 166.6790008545 168.9235992432
171.225692749 173.5746002197 175.9644927979 178.3858032227 180.8343963623
183.3020019531 185.7857971191 188.2799987793 190.7819976807 193.2870941162
195.7926025391 198.2940063477 200.7890930176 203.2736053467 205.7458953857
208.2023010254 210.641494751 213.0608978271 215.4597015381 217.8358001709
220.1887054443 222.5173034668 224.8211975098 227.0997924805 229.3529968262
231.5803985596 233.7823028564 235.9584960938 238.1094055176 240.2351074219
242,3359069824 244.4120941162 246.4642028809 248.492401123 250.4971923828
252.4790039062 254.4382019043 256.375213623 258.2904052734 260.184387207
262.0574951172 263.9100036621 265.7424926758 267.5552978516 269.3487854004
271.1235961914 272.8799133301 274.6181945801 276.3388061523 278.0421142578
279,7284851074 281.3982849121 283.0520019531 284.6897888184 286.3120117188
287.9190979004 289.5111999512 291.0887145996 292.6517944336 294.2009887695
295.7362976074 297.2580871582 298.7666931152 300.262298584 301.745300293
303.2157897949 304.6741943359 306.1206970215 307.5555114746 308.979095459
310.3916015625 311.7933044434 313.184387207 314.5653076172 315.9360961914
317.2969970703 318.6481933594 319.9901123047 321.3225097656 322.645904541
323.9601135254 325.265411377 326.561706543 327.8493041992 329.128112793
330.3984985352 331.6607055664 332.9094848633 334.1465148926
-45.3053016663 -43.4722290039 -41.6429100037 -39.8266906738 -38.018699646
-36.2176399231 -34.4225311279 -32.6324501038 -30.8461894989 -29.0626792908
-27.2804603577 -25.4981498718 -23.7141609192 -21.9267501831 -20.1343193054
-18.334859848 -16.5269298553 -14.7083997726 -12.8781499863 -11.0341796875
-9.17583656311 -7.301404953 -5.4107837677 -3.50265908241 -1.5774589777 .3656789958477
2.325819015503 4.303363800049 6.296868801117 8.306251525879 10.32952976227
12.36610031128 14.41341972351 16.47030067444 18.53371047974 20.60181045532
22.67115974426 24.73933982849 26.80254936218 28.85783004761 30.90118980408
32,92914962769 34,93762969971 36,92274093628 38,88045883179 40,80659103394
42.69733047485 44.54830932617 46.35609817505 48.11634063721 49.82609176636
51,48112106323 53.07902145386 54,61581039429 56.08966064453 57.49694061279
58.83644104004 60.1050491333 61.30223083496 62.42547988892 63.47491073608
```

64.44869232178 65.34744262695 66.16999053955 66.91719818115 67.58850097656 68,18464660645 68.70552062988 69,15131378174 69,52207946777 69,81712341309 70.03632354736 70.1784362793 70.24276733398 70.22933959961 70.13748168945 69,96919250488 69,72498321533 69,40827941895 69,0223236084 68,56967926025 68.05402374268 67.48268127441 66.86366271973 66.19905090332 65.49858093262 64.76120758057 63.99700164795 63.19577026367 62.33462142944 61.48120117188 60,70734024048 59,95893096924 59,20027160645 58,43043899536 57,62501907349 56.83095932007 56.06172180176 55.31558990479 54.5669708252 53.81190872192 53.03670120239 52.23217010498 51.38871002197 50.5280418396 49.7041015625 48.83892059326 47.82514953613 46.87102890015 46.21445083618 45.61384963989 44.96319961548 44.14427185059 42.95219039917 41.72010040283 40.75458908081 39.90256881714 39.13396835327 38.349609375 37.46786880493 36.5168800354 35.51850128174 34.48482894897 33.38351821899 32.36943054199 31.58790969849 30.92886924744 30.34971046448 29.75241088867 28.9405002594 28.17048072815 27.65436935425 27.22610092163 26.76149940491 26.34514045715 25.99131011963 25.66666030884 25.32884979248 24.99864006042 24.69473075867 24.39487075806 24.09947013855 23.8020401001 23.51358032227 23.22617912292 22.92569923401 22.640209198 22.38335037231 22.13948059082 21.89956092834 21.6683807373 21.44912910461 21.25211906433 21.0596408844 20.88006019592 20.7287902832 20.5916595459 20.49434089661 20.40563011169 20.31871032715 20.22203063965 20.09037017822 19.94347000122 19.76968955994 19.58135986328 19.38793945312 19.1889591217 19.00517082214 18.8420791626 18.71310043335 18.60960006714 18.52203941345 18.43721008301 18.34856033325 18.26240921021 18.19123077393 18.12545013428 18.06020927429 18.00808906555 17.98214912415 17.9669094085717.95013999939 17.92535972595 17.88900947571 17.84347915649 17.79058074951 17.74286079407 17.71073913574 17.69618988037 17.70216941833 17.72612953186 17.76753044128 17.82624053955 17.90000915527 17.99169921875 18.1000995636 18.23316955566 18.39142990112 18.58445930481 18.81323051453 19.08315086365 19.39685058594 19.75387001038 20.15539932251 20.60092926025 21.08404922485 21.61811065674 22.19275093079 22.81957054138 23.47991943359 24.12162017822 24.68808937073 25.02490997314 25.05376052856 24.96977996826 25.02708053589 25.21310997009 25.54233932495 25.97746086121 26.45977973938 27.05409049988 27.77619934082 28.73291969299 29.99438095093 31.48241996765 33.12147903442 34.81776809692 36.48036956787 38.12734985352 39.72761154175 41.31209182739 42.88779067993 44.47378921509 46.13447952271 47.84711074829 49.6323890686 51,4638710022 53,31650924683 55,20037078857 57,09722900391 59,02309036255 61.03128051758 62.90251922607 64.38052368164 65.73729705811 67.22721862793 68.75840759277 70.35611724854 71.98441314697 73.60456848145 75.23580169678 76.85037994385 78.49597167969 80.17475128174 81.88847351074 83.6245803833 85.39337158203 87.20426177979 89.04678344727 90.9111328125 92.79416656494 94.69188690186 96.61116027832 98.5584564209 100.5367965698 102.5542984009 104.6093978882 106.7043991089 108.8414993286 111.0167999268 113.2310028076 115 4796981812 117.7502975464 120.0863037109 122.2910995483 124.1519012451 125.8714981079 127.6186981201 129.3412017822 131.0458068848 132.7321014404 134.391998291 136.0343017578 137.6558990479 139.2673950195 140.8728027344 142.4859008789 144.1125946045 145.7740936279 147.483795166 149.2619934082

```
151.1663970947 153.0487976074 154.7402954102 156.43409729 158.2895050049
160.2487945557 162.3052978516 164.4405975342 166.6383972168 168.8925018311
171.1925048828 173.5341949463 175.9069976807 178.30859375 180.7304992676
183.1712036133 185.6251983643 188.0903015137 190.5612945557 193.0357971191
195.5090942383 197.9786987305 200.4400024414 202.8912963867 205.3287963867
207.7509002686 210.1549072266 212.5395965576 214.9031066895 217.2445983887
219.56300354 221.8576965332 224.1280975342 226.3737945557 228.5946960449
230.7906036377 232.9617004395 235.1078033447 237.2294006348 239.3265991211
241.3997039795 243.449005127 245.474899292 247.4776000977 249.4577026367
251.4154968262 253.3513031006 255.2657012939 257.1589050293 259.0314025879
260.8835144043 262.7157897949 264.528503418 266.3219909668 268.0968017578
269.853302002 271.591796875 273.3125915527 275.016204834 276.702911377
278.3731079102 280.0270996094 281.6651916504 283.287689209 284.8949890137
286.4873046875 288.0650939941 289.6283874512 291.1777038574 292.713104248
294.2351074219 295.7437133789 297.2392883301 298.7222900391 300.1926879883
301.6510009766 303.0974121094 304.5321044922 305.9555053711 307.3677062988
308.7691955566 310.1600036621 311.5405883789 312.9111022949 314.271697998
315.6225891113 316.9641113281 318.2962036133 319.6191101074 320.933013916
322.2379150391 323.5339050293 324.821105957 326.0994873047 327.3695068359
328.6304016113 329.884185791 331.1279907227
-46.0171813965 -44.19480896 -42.3936882019 -40.6105308533 -38.8353004456
-37.0674514771 -35.3059310913 -33.5497589111 -31.797580719 -30.0482597351
-28.3001499176 -26.5517902374 -24.8013095856 -23.0469207764 -21.2866706848
-19.5185203552 -17.7406005859 -15.9507904053 -14.1475095749 -12.328789711
-10.4935398102 -8.64012336731 -6.76800298691 -4.87605285645 -2.96425104141
-1.03201699257 .9201599955559 2.892328023911 4.883468151093 6.893091201782
8.919610977173 10.96195983887 13.01797008514 15.08594989777 17.16315078735
19.24724960327 21.33498954773 23.42345046997 25.50897026062 27.58805084229
29.65671920776 31.71102905273 33.74678039551 35.75967025757 37.74544143677
39,69952011108 41.61779022217 43,49560165405 45,32912063599 47,11384963989
48.84635925293 50.52243041992 52.13912963867 53.69261932373 55.18054962158
56.59954071045 57.94787979126 59.22277069092 60.42321014404 61.54713058472
62.59421157837 63.56312942505 64.45416259766 65.26667785645 66.00131988525
66.6580581665 67.2375793457 67.74022674561 68.16626739502 68.51608276367
68,78896331787 68.98486328125 69,10220336914 69,14005279541 69,09803009033
68,97503662109 68,77330780029 68,49363708496 68,13954925537 67,71430206299
67.22035217285 66.66232299805 66.04866790771 65.38584136963 64.67942810059
63.9383392334 63.17282867432 62.40481948853 61.60670089722 60.74769973755
59.88999938965 59.08964920044 58.31563186646 57.54179000854 56.76594161987
55.96775817871 55.15951156616 54.35037994385 53.54909896851 52.76195144653
51.98394012451 51.21532058716 50.40076065063 49.48593902588 48.49364852905
47.43378067017 46.31977081299 45.17461013794 44.11700057983 43.28646087646
42.53121948242 41.76900100708 40.88925170898 39.77603912354 38.6492805481
37.70721817017 36.85062026978 36.07286834717 35.3134803772 34.49483108521
33.63877868652 32.70372009277 31.72923088074 30.77026939392 29.88869094849
29.14933013916 28.51321983337 27.94452095032 27.38409996033 26.72052955627
```

```
26.12587928772 25.71232032776 25.37818908691 25.03377914429 24.6875705719
24.369140625 24.07309913635 23.78764915466 23.51634979248 23.25091934204
22.9827003479 22.7247505188 22.47323989868 22.22637939453 21.97974014282
21.72369003296 21.4756603241 21.24605941772 21.01790046692 20.78397941589
20.54886054993 20.32205963135 20.10854911804 19.90118980408 19.70340919495
19.52309036255 19.35938072205 19.22961044312 19.11426925659 19.01225090027
18.90476989746 18.77276992798 18.62729072571 18.4539604187 18.27142906189
18.09704017639 17.90946960449 17.70269012451 17.52018928528 17.41176986694
17.347240448 17.30974960327 17.2622795105 17.16448020935 17.07395935059
17.0528793335 17.03202056885 16.9496307373 16.88303947449 16.90854072571
16.95363998413 16.96179008484 16.95063972473 16.93374061584 16.90566062927
16.86288070679 16.82942962646 16.83171081543 16.85913085938 16.91094970703
16.97772026062 17.0536403656 17.13854026794 17.22814941406 17.32708930969
17.44037055969 17.57302093506 17.73321914673 17.9230594635 18.14430999756
18.39719963074 18.68541908264 19.00719070435 19.36407089233 19.75531005859
20.17841911316 20.63746070862 21.13228988647 21.64679908752 22.17554092407
22.60317993164 22.88139915466 23.00350952148 22.85095977783 22.78525924683
23.10380935669 23.55945014954 24.0283908844 24.54141998291 25.0872592926
25.74459075928 26.54471969604 27.49609947205 28.6561794281 29.96619033813
31.42646026611 32.97444152832 34.51107025146 36.0605506897 37.59965896606
39.15789031982 40.74034118652 42.36267089844 44.0611114502 45.82966995239
47.69123077393 49.59523010254 51.49084091187 53.40319061279 55.33702850342
57.28757858276 59.25782012939 61.09289932251 62.63750076294 64.05876159668
65.52424621582 67.00554656982 68.52516937256 70.05886077881 71.592628479
73.12451934814 74.62323760986 76.19706726074 77.93601989746 79.75357055664
81.56298065186 83.37727355957 85.20417022705 87.04154205322 88.89502716064
90.76529693604 92.64486694336 94.54350280762 96.46634674072 98.42175292969
100.4190979004 102.462097168 104.5567016602 106.7032012939 108.9007034302
111.1443023682 113.4284973145 115.7366027832 118.0662994385 120.2823028564
122.248298645 124.0837020874 125.8953018188 127.6669998169 129.403793335
131.1071014404 132.7778930664 134.4201049805 136.0343933105 137.6318054199
139.2238006592 140.8209991455 142.43409729 144.0794067383 145.7696075439
147.503692627 149.3025054932 151.0635986328 152.6860961914 154.3412017822
156.1869049072 158.1484069824 160.1799926758 162.2763977051 164.4309997559
166.6390075684 168.8955993652 171.1934967041 173.5218048096 175.87840271
178.2570037842 180.6553039551 183.0697937012 185.4974975586 187.9342041016
190.3769073486 192.8209991455 195.2635955811 197.700302124 200.1287994385
202.5453948975 204.9485015869 207.3348999023 209.7035980225 212.0523071289
214 3804931641 216.6864929199 218.9700927734 221.2301940918 223.4667053223
225.6790924072 227.867401123 230.0314025879 232.1712036133 234.2870941162
236.3791046143 238.4474945068 240.4925994873 242.5146942139 244.5140991211
246.491104126\ 248.4461975098\ 250.379699707\ 252.2919006348\ 254.1831970215
256.054107666 257.9047851562 259.7356872559 261.5473022461 263.3399047852
265.1138916016 266.8695983887 268.6073913574 270.3276977539 272.0307922363
273.717010498 275.3868103027 277.0404052734 278.6781005859 280.3002929688
281.9072875977\ 283.4992980957\ 285.0765991211\ 286.6395874023\ 288.1885070801
```

```
289.7235107422 291.2449951172 292.7532043457 294.2484130859 295.7308959961
297.2008972168 298.6585998535 300.1044921875 301.5386047363 302.9613952637
304.3731079102 305.7738952637 307.1642150879 308.5440979004 309.9139099121
311.2738952637 312.624206543 313.9650878906 315.2965087891 316.6188049316
317.9320983887 319.2363891602 320.5317077637 321.8182067871 323.0960083008
324.3653869629 325.6267089844 326.8743896484 328.1104125977
-46.6439590454 -44.8754005432 -43.1111106873 -41.3616104126 -39.6214103699
-37.8891410828 -36.163608551 -34.4437904358 -32.7281913757 -31.0155200958
-29.3040294647 -27.591999054 -25.8775005341 -24.1583995819 -22.4327106476
-20.6979808807 -18.9523296356 -17.1931591034 -15.4189500809 -13.6271896362
-11.8168897629 -9.985912323 -8.13389396667 -6.25917196274 -4.36203098297
-2.44134092331 -.497990012169 1.46860897541 3.456969022751 5.467116832733
7.496938228607 9.545852661133 11.61110019684 13.6914396286 15.78349971771
17.88532066345 19.993019104 22.10392951965 24.21376037598 26.31917953491
28.41559028625 30.49908065796 32.56489944458 34.60858917236 36.6254196167
38.61056900024 40.55950927734 42.46720123291 44.32960128784 46.14165115356
47.89992141724 49.59954071045 51.23775100708 52.81005096436 54.31436920166
55.74666976929 57.10567092896 58.38787841797 59.59289932251 60.717918396
61.76335906982 62.72723007202 63.61061096191 64.41227722168 65.13378143311
65.7745513916 66.33624267578 66.81884765625 67.22345733643 67.55045318604
67.79945373535 67.970703125 68.06211853027 68.07292175293 68.00160217285
67.84618377686 67.61002349854 67.2928237915 66.89980316162 66.43372344971
65.89882659912 65.30159759521 64.64417266846 63.9344291687 63.18495941162
62.40739059448 61.62001037598 60.85150909424 60.06491088867 59.22227096558
58.3733291626 57.5470085144 56.73849105835 55.93682861328 55.13325119019
54.31119155884 53.47211074829 52.60470962524 51.7402305603 50.88483810425
50.04534912109 49.26211929321 48.39574050903 47.37746810913 46.22219085693
44.90824127197 43.56415939331 42.32249069214 41.15761184692 40.12408065796
39.17919921875 38.29016876221 37.40069961548 36.4425201416 35.48788070679
34.60976028442 33.813331604 33.11650848389 32.45613098145 31.73699951172
30.97106933594 30.12038040161 29.26423072815 28.51351928711 27.82099914551
27.16220092773 26.56048965454 26.00412940979 25.49194908142 24.98917007446
24.54784965515 24.17062950134 23.84547042847 23.55158042908 23.26530075073
22.98560905457 22.71570014954 22.45786094666 22.20819091797 21.96043014526
21.71740913391 21.49677085876 21.28330039978 21.07214927673 20.85902023315
20.6333694458 20.40921020508 20.1858997345 19.95498085022 19.72031974792
19.4756603241 19.22797012329 18.98579978943 18.74012947083 18.50350952148
18.28391075134 18.07954978943 17.91169929504 17.77029037476 17.6592502594
17.55513000488 17.42988967896 17.27890014648 17.09118080139 16.89134025574
16.71772956848 16.53854942322 16.31414985657 16.12134933472 16.03298950195
15.99849033356 15.99929046631 15.98836994171 15.89068031311 15.80265045166
15.83275032043 15.86242008209 15.77694034576 15.70983028412 15.78931045532
15.89291954041 15.92914009094 15.94324016571 15.95798969269 15.96214962006
15.94414997101 15.94157028198 15.98818016052 16.06868934631 16.17518043518
16.29560089111 16.41662979126 16.5329208374 16.64242935181 16.75299072266
16.87550926208 17.01758956909 17.1827507019 17.3731803894 17.586769104
```

```
17.8246307373 18.08939933777 18.3794708252 18.69359016418 19.03137969971
19.39027023315 19.7663192749 20.16040992737 20.54073905945 20.91596031189
21.18722915649 21.30965995789 21.30201911926 21.00827980042 20.88752937317
21.39882087708 22.10362052917 22.69931030273 23.30574035645 23.92410087585
24.61673927307 25.43194007874 26.35478019714 27.4244594574 28.60499954224
29.9146194458 31.30474090576 32.70378875732 34.14012908936 35.58652877808
37.08493041992 38.64559173584 40.2758102417 42.00687026978 43.82329177856
45.75754165649 47.73480987549 49.67416000366 51.61468887329 53.57276153564
55.50793075562 57.38438034058 59.15773010254 60.79104995728 62.32332992554
63.81597900391 65.27940368652 66.75714111328 68.23341369629 69.70851898193
71.18257904053 72.59525299072 74.11292266846 75.8918762207 77.77259063721
79.61094665527 81.44759368896 83.28130340576 85.11239624023 86.9528427124
88,79991149902 90.65160369873 92.5184173584 94.40516662598 96,32737731934
98.29496765137 100.317199707 102.4020996094 104.5463027954 106.7549972534
109.0129013062 111.3169021606 113.6287002563 115.9140014648 118.1234970093
120.2126998901 122.2001037598 124.1119995117 125.9530029297 127.7388000488
129.4750061035 131.1638946533 132.8146972656 134.4275054932 136.0178070068
137.6022949219 139.19090271 140.7935943604 142.4192047119 144.0765075684
145.7472991943 147.4217987061 149.0753936768 150.6654052734 152.3173065186
154,1667938232 156,1242980957 158,1237945557 160,1815948486 162,2971954346
164.4645996094 166.6822052002 168.9412994385 171.2274017334 173.5404052734
175.8766021729 178.2339935303 180.6094970703 183.00050354 185.4026031494
187.8130950928 190.2268066406 192.6414031982 195.0518035889 197.4561004639
199.8500061035 202.2319946289 204.5989074707 206.9496002197 209.2816009521
211.5944061279 213.8861999512 216.1566009521 218.4046020508 220.6298980713
222.8321075439 225.0108947754 227.1661987305 229.2982025146 231.4066925049
233.4920043945 235.5543060303 237.5937957764 239.6107025146 241.6053924561
243.5782012939 245.529296875 247.459197998 249.3681945801 251.2566070557
253.1246948242 254.9730072021 256.8016967773 258.6112060547 260.4018859863
262.1741943359 263.928314209 265.6647033691 267.3835144043 269.0853881836
270.7703857422 272.4390869141 274.0916137695 275.728302002 277.3494873047
278.9555053711 280.5466003418 282.1229858398 283.6850891113 285.233001709
286.7672119141 288.2878112793 289.7951049805 291.2893981934 292.770904541
294.2399902344 295.6968078613 297.1418151855 298.575012207 299.9967956543
301.4075012207 302.8074035645 304.196685791 305.5757141113 306.9446105957
308.3037109375 309.6531066895 310.9930114746 312.3236083984 313.6449890137
314.9573059082 316.2607116699 317.5551147461 318.8407897949 320.1177062988
321.3862915039 322.645690918 323.8978881836 325.1401062012
-47.2784004211 -45.5221290588 -43.7900810242 -42.0783805847 -40.3756790161
-38.6814994812 -36.9945297241 -35.3136787415 -33.6372718811 -31.9639091492
-30.2915992737 -28.6185398102 -26.9424800873 -25.261220932 -23.5723991394
-21.8735103607 -20.1622505188 -18.436000824 -16.6927604675 -14.9300403595
-13.1463499069 -11.3396501541 -9.50905132294 -7.65309381485 -5.77154302597
-3.86356091499 -1.92952299118 .0307769998908 2.016350030899 4.026770114899
6.060392856598 8.11612701416 10.19163990021 12.28511047363 14.39354991913
16.51440048218 18.64405059814 20.7792301178 22.9158000946 25.04984092712
```

27.17678070068 29.29213905334 31.39105987549 33.46855163574 35.51964950562 37.53905105591 39.521900177 41.46276092529 43.3571395874 45.19972991943 46.98657989502 48.7127494812 50.37491989136 51.96865081787 53.49132919312 54.93912124634 56.31016159058 57.60134887695 58.8116607666 59.93883132935 60.9827003479 61.94186019897 62.81695175171 63.60737991333 64.31436157227 64.93804931641 65.47994232178 65.94077301025 66.32173156738 66.62380981445 66.84693908691 66.99167633057 67.05583953857 67.0386428833 66.93686676025 66.74712371826 66.47386932373 66.11753082275 65.68363189697 65.17492675781 64.59945678711 63.96926116943 63.27378845215 62.50379943848 61.70101165771 60,90737915039 60,1157913208 59,32669830322 58,52407836914 57,68486022949 56.83237075806 55.98575973511 55.14556884766 54.31703948975 53.47898101807 52.61820983887 51.72391891479 50.77630996704 49.81595993042 48.84972000122 47.90884017944 47.06135177612 46.10131072998 44.88547134399 43.52238082886 42.09128189087 40.67206954956 39.34452819824 38.06938171387 36.86431884766 35.78258132935 34.90166091919 34.11190032959 33.24530029297 32.38068008423 31.54282951355 30.8135509491 30.31720924377 29.87865066528 29.3223991394 28.69417953491 27.98069953918 27.267370224 26.62277030945 26.01670074463 25.43935012817 24.88846969604 24.38405036926 23.93519020081 23.53071022034 23.17107009888 22.85239028931 22.55896949768 22.29055023193 22.03392982483 21.76972007751 21.50812911987 21.25624084473 21.00982093811 20.76775932312 20.54060935974 20.34577941895 20.16338920593 19.98559951782 19.79940032959 19.59145927429 19.37484931946 19.14221954346 18.89401054382 18.64615058899 18.38076972961 18.1027507782 17.82107925415 17.52285003662 17.23133087158 16.967420578 16.71785926819 16.48904037476 16.30596923828 16.20206069946 16.12220954895 16.01943969727 15.86812019348 15.62989044189 15.36993980408 15.15192985535 14.947930336 14.74197006226 14.57470035553 14.48985958099 14.45693969727 14.45825958252 14.45565032959 14.40717029572 14.37117004395 14.40970993042 14.45164012909 14.4344701767 14.43492031097 14.53032970428 14.64731025696 14.72817993164 14.79172039032 14.85299015045 14.90795040131 14.95473003387 15.01920032501 15.12858009338 15.27359962463 15.45283985138 15.64210033417 15.82180023193 15.97982025146 16.10320091248 16.21928977966 16.36071968079 16.52166938782 16.70072937012 16.89715003967 17.11005020142 17.33733940125 17.58399963379 17.84630966187 18.12321090698 18.4115390777618.71122932434 19.01329994202 19.31843948364 19.59803962708 19.84531021118 20.01259994507 20.06876945496 20.04351043701 19.88903045654 19.90867042542 20.36347007751 21.00322914124 21.6210899353 22.25554084778 22.90936088562 23.62277984619 24.42935943604 25.31405067444 26.29388999939 27.35714912415 28.52666091919 29.76652908325 31.0320892334 32.3427696228 33.68518829346 35.10430145264 36.61449050903 38.22652053833 39.97380828857 41.82807922363 43.79499053955 45.81488037109 47.81398010254 49.80284881592 51.78446960449 53.71559906006 55.5662612915 57.33800125122 59.00257110596 60.59006881714 62.11122131348 63.58010101318 65.04490661621 66.49992370605 67.9553527832 69.41359710693 70.86057281494 72.40366363525 74.13921356201 75.96733093262 77.79355621338 79.62243652344 81.44596099854 83.26545715332 85.08365631104 86.90199279785 88.71903991699 90.54460144043 92.38165283203 94.25480651855 96.18282318115 98.17384338379 100.2365036011 102.3657989502 104.5672988892

```
106.825302124 109.1382980347 111.4585037231 113.7481994629 115.9955978394
118.1603012085 120.2530975342 122.2629013062 124.1853027344 126.0385971069
127.8251037598 129.5420074463 131.2059936523 132.8249053955 134.4122924805
135.9934997559 137.574798584 139.1678924561 140.7734985352 142.3988037109
144.020904541 145.6327972412 147.2416992188 148.8329925537 150.4934997559
152.2924041748 154.1835021973 156.1389007568 158.154296875 160.2322998047
162.3652038574 164.5484924316 166.7731018066 169.0193023682 171.2891998291
173.584197998 175.9015960693 178.2391967773 180.5941009521 182.962097168
185.3401031494 187.7232971191 190.1089019775 192.4920959473 194.8706054688
197.2404022217 199.5997009277 201.9452972412 204.2760009766 206.5894927979
208.8849029541 211.1605987549 213.4160003662 215.650100708 217.8625030518
220.0525970459 222.2203979492 224.3654022217 226.4877929688 228.5874938965
230.6645965576 232.7192993164 234.7518005371 236.762298584 238.7510070801
240.7182006836 242.6643066406 244.5894012451 246.4940032959 248.37840271
250.2427978516 252.087600708 253.9131011963 255.7196044922 257.507598877
259.2771911621 261.0289001465 262.763092041 264.4797973633 266.1796875
267.8627929688 269.5296020508 271.1803894043 272.8154907227 274.4350891113
276.0394897461 277.6290893555 279.2040100098 280.7645874023 282.3111877441
283.8439941406 285.3631896973 286.8692016602 288.3620910645 289.8422851562
291.3100891113 292.7655944824 294.209197998 295.6411132812 297.0616149902
298.4710998535 299.8696899414 301.2576904297 302.6354980469 304.003112793
305.3609924316 306.7091064453 308.0479125977 309.3772888184 310.6975097656
312.0086975098 313.3109130859 314.6041870117 315.8887939453 317.1646118164
318.4320068359 319.6913146973 320.9367980957 322.1708068848
-47.8169212341 -46.1216392517 -44.4314117432 -42.7579917908 -41.095249176
-39.4417610168 -37.7960395813 -36.156879425 -34.5224304199 -32.89112854
-31.2608108521 -29.6293792725 -27.9945106506 -26.3536205292 -24.7042999268
-23.0436000824 -21.3692092896 -19.6780109406 -17.9680404663 -16.2362594604
-14.4812898636 -12.7004699707 -10.8931503296 -9.05722332001 -7.19277381897
-5.29834794998 -3.3747279644 -1.42109799385 .5610510110855 2.571891069412
4.609196186066 6.672436237335 8.758633613586 10.86649036407 12.99230003357
15.13395023346 17.28709030151 19.4487991333 21.61418914795 23.77953910828
25.93958091736 28.08987045288 30.22484970093 32.33946990967 34.42811965942
36.48524093628 38.50547027588 40.48295974731 42.41284942627 44.28927993774
46.10815048218 47.86386871338 49.55318069458 51.1708984375 52.7146987915
54.17995834351 55.56529998779 56.866771698 58.08401870728 59.21387863159
60.25706100464 61.21126937866 62.07809829712 62.8561706543 63.54779052734
64.15236663818 64.67266845703 65.1088180542 65.46341705322 65.73712158203
65.93115234375 66.04621124268 66.08030700684 66.03368377686 65.89996337891
65.67447662354 65.36255645752 64.9621963501 64.48232269287 63.92626953125
63.30348968506 62.63565063477 61.90322875977 61.08007049561 60.23265838623
59.42733001709 58.62776947021 57.80826187134 56.97792816162 56.12757110596
55,26369094849 54,38291168213 53,50170135498 52,62342071533 51,74034118652
50.83895874023 49.88317871094 48.84938812256 47.75635910034 46.63394927979
45.53253173828 44.58192062378 43.51522827148 42.16204071045 40.67156982422
39,18254852295 37,73949813843 36,35432052612 35,04069137573 33,76351165771
```

```
32.64345169067 31.83877944946 31.14833068848 30.35799980164 29.57959938049
28.79999923706 28.15660095215 27.85186958313 27.61577987671 27.20528030396
26.71714019775 26.15325927734 25.56472969055 24.99451065063 24.44231033325
23.92791938782 23.44382095337 23.00325965881 22.61273956299 22.27059936523
21.96570014954 21.68421936035 21.41890907288 21.16447067261 20.9135093689
20.64323997498 20.37100028992 20.10474967957 19.84206008911 19.59247016907
19.36693000793 19.17769050598 19.01713943481 18.86790084839 18.70614051819
18.51173973083 18.27647018433 18.00514030457 17.71883964539 17.45348930359
17.18094062805 16.88776016235 16.56078910828 16.19503974915 15.82761955261
15.50448036194 15.21224021912 14.92761039734 14.70353031158 14.59692955017
14.52552986145 14.43035030365 14.27840042114 14.00100040436 13.69316959381
13.4384098053 13.21794986725 13.04057025909 12.90987014771 12.8275604248
12.78695011139 12.77488994598 12.77993965149 12.78913974762 12.8115901947
12.85538005829 12.91170024872 12.97653961182 13.05871009827 13.17096996307
13.29699993134 13.42391967773 13.54846000671 13.66674995422 13.78680038452
13.91166973114 14.05704021454 14.23468971252 14.44437026978 14.69116020203
14.94462966919 15.18097019196 15.38745975494 15.53837966919 15.68004989624
15.86023044586 16.05278015137 16.25205993652 16.45825004578 16.67554092407
16.90274047852 17.13997077942 17.3838596344 17.63081932068 17.87742996216
18.12517929077 18.36245918274 18.59299087524 18.79096031189 18.94907951355
19.05726051331 19.10329055786 19.14475059509 19.19676017761 19.36684036255
19.70635032654 20.18145942688 20.74735069275 21.37515068054 22.03650093079
22.74519920349 23.52168083191 24.35034942627 25.24880981445 26.2088508606
27.25733947754 28.3646697998 29.50466918945 30.69589996338 31.9298992157
33.2462387085 34.66501998901 36.23313140869 37.98828887939 39.88385009766
41.87818145752 43.92084884644 45.96912002563 47.9998588562 50.00170898438
51.94100189209 53.79508972168 55.57270050049 57.26111984253 58.87638092041
60.42102050781 61.91067123413 63.38761901855 64.84799194336 66.30938720703
67.79081726074 69.30539703369 70.889793396 72.56160736084 74.3020324707
76.08350372314 77.8865737915 79.69122314453 81.49243164062 83.2861328125
85.07302856445 86.85266876221 88.63424682617 90.41655731201 92.2331237793
94.10590362549 96.04886627197 98.0707321167 100.1675033569 102.3535995483
104.6034011841 106.9199981689 109.257598877 111.5711975098 113.8569030762
116.0842971802 118.2531967163 120.3471984863 122.3618011475 124.3047027588
126.1541976929 127.9052963257 129.5796966553 131.2066955566 132.8029022217
134.3898010254 135.9725036621 137.5596008301 139.1492004395 140.7454986572
142.337097168 143.9178924561 145.5101013184 147.1204071045 148.7839050293
150.5162963867 152.3235015869 154.2185058594 156.1894989014 158.2375946045
160.3475952148 162.5001068115 164.6862030029 166.8916015625 169.1181945801
171.3739013672 173.6539001465 175.9552001953 178.2758026123 180.6101074219
182.9559936523 185.3081054688 187.6638946533 190.0186004639 192.3699951172
194.7140045166 197.0489044189 199.3715057373 201.6806030273 203.9736022949
206.2498931885 208.507598877 210.746307373 212.9647064209 215.162399292
217.3388977051 219.4938964844 221.6271057129 223.7384033203 225.8278045654
227.8952941895 229.9411010742 231.9653015137 233.9680023193 235.9494934082
237.9100036621 239.8497924805 241.7691955566 243.6683959961 245.5476074219
```

```
247.4073028564 249.2476959229 251.0691070557 252.8717956543 254.6560974121
256.4223937988 258.1708984375 259.9020080566 261.6159057617 263.3129882812
264.9935913086 266.6578979492 268.3063049316 269.9390869141 271.5564880371
273.1589050293 274.746307373 276.3193054199 277.8779907227 279.4226989746
280.9536132812 282.4710083008 283.975189209 285.4664001465 286.9447937012
288.4107971191 289.8646850586 291.3066101074 292.7367858887 294.1557922363
295.5635986328 296.9606018066 298.3469848633 299.7232055664 301.0893859863
302.4457092285 303.792388916 305.129699707 306.457611084 307.7764892578
309.0863037109 310.3870849609 311.679107666 312.9621887207 314.2366943359
315.5028076172 316.7597045898 318.0094909668 319.249206543
-48.3646697998 -46.68309021 -45.0292701721 -43.3987083435 -41.7785415649
-40.1684188843 -38.5667114258 -36.9720802307 -35.3824501038 -33.7961006165
-32.2106018066 -30.6237106323 -29.0327396393 -27.4350299835 -25.8277397156
-24.2078895569 -22.5727005005 -20.9190406799 -19.2444496155 -17.5459003448
-15.8214902878 -14.0686302185 -12.2860898972 -10.4719800949 -8.62576675415
-6.74630403519 -4.83378601074 -2.88779091835 -.909233987331 1.101564049721
3.142930984497 5.213766098022 7.311600208282 9.434494972229 11.57919025421
13,74289035797 15.92158985138 18,11164093018 20,30841064453 22,50742912292
24.703540802 26.89158058167 29.06595039368 31.22089958191 33.35063934326
35.44897079468 37.51020812988 39.52796936035 41.4969291687 43.41088104248
45.26512145996 47.05389022827 48.7733001709 50.41820907593 51.98556900024
53.47101974487 54.87242126465 56.18627166748 57.41144943237 58.54537963867
59,58800888062 60.53775024414 61.39553070068 62.16075897217 62.83518981934
63.41912841797 63.91498184204 64.3238067627 64.64830780029 64.8900680542
65.05104064941 65.13287353516 65.13429260254 65.055519104 64.88751983643
64.62542724609 64.27229309082 63.8222618103 63.28884887695 62.67807006836
62.00054931641 61.27613067627 60.49613952637 59.65280914307 58.79121017456
57.95595932007 57.12239837646 56.27396011353 55.41307067871 54.53713989258
53.63906860352 52.70412063599 51.75500106812 50.7972984314 49.84909057617
48.93984985352 47.95727157593 46.81047058105 45.54594039917 44.19284057617
42.88293075562 41.76800918579 40.60593032837 39.30749893188 37.88634109497
36.30247879028 34.78364181519 33.43812942505 32.20709991455 31.10779953003
30.16605949402 29.41193962097 28.7555103302 28.07156944275 27.41267967224
26.77510070801 26.26059913635 25.97057914734 25.74081039429 25.40555000305
25.00724983215 24.54431915283 24.04718971252 23.54558944702 23.04870033264
22.58184051514 22.14694023132 21.75494003296 21.40719985962 21.11124992371
20.84365081787 20.59032058716 20.34217071533 20.09355926514 19.83455085754
19.54039001465 19.23661994934 18.93615913391 18.63850975037 18.36504936218
18.12167930603 17.91222953796 17.75115013123 17.64505004883 17.52432060242
17.33675956726 17.06987953186 16.69996070862 16.32806015015 16.06673049927
15.8239402771 15.54090976715 15.18430995941 14.71078014374 14.22294044495
13.82067966461 13.47202014923 13.16090965271 12.91294002533 12.75572013855
12.63597011566 12.50862026215 12.33928012848 12.08901977539 11.81552028656
11.57775020599 11.37919044495 11.22690963745 11.11839008331 11.05121994019
11.01624965668 11.01072978973 11.03520965576 11.07841014862 11.13871002197
11.21327018738 11.30788993835 11.42673969269 11.5650396347 11.72033023834
```

```
11.88568019867 12.06126976013 12.24530029297 12.42609977722 12.61328983307
12.81015014648 13.02523040771 13.26599979401 13.52966976166 13.82038974762
14.11491966248 14.39505958557 14.65036010742 14.86925983429 15.0849199295
15.33672046661 15.5867395401 15.806889534 16.02006912231 16.25318908691
16.4930305481 16.73480987549 16.97331047058 17.20297050476 17.42177009583
17.63270950317 17.82729911804 18.00731086731 18.15840911865 18.27300071716
18.3610496521 18.41743087769 18.50774002075 18.64961051941 18.85931015015
19.182970047 19.59139060974 20.09585952759 20.68519973755 21.31826019287
21.99439048767 22.71015930176 23.46792030334 24.28422927856 25.15382003784
26.09102058411 27.08086013794 28.11197090149 29.19416999817 30.32667922974
31.52617073059 32.78704071045 34.24678039551 36.04843902588 38.03059005737
40.05971908569 42.12548065186 44.19493865967 46.24905014038 48.26462173462
50.21657180786 52.08166885376 53.87292098999 55.58172988892 57.22093963623
58.78826904297 60.30405044556 61.80031967163 63.28036117554 64.76180267334
66.26806640625 67.81197357178 69.39880371094 71.0461730957 72.73769378662
74.47738647461 76.24862670898 78.02456665039 79.79936218262 81.56350708008
83.31719970703 85.05790710449 86.79322052002 88.52451324463 90.27954864502
92.07737731934 93.9471282959 95.90556335449 97.95420074463 100.1206970215
102.3686981201 104.6894989014 107.0473022461 109.389503479 111.7123031616
113.9888000488 116.2185974121 118.385597229 120.4925994873 122.5509033203
124.493598938 126.256401062 127.9200973511 129.5597991943 131.1750030518
132.7808990479 134.3775024414 135.9709014893 137.5581970215 139.1412963867
140.7171020508 142.2825012207 143.8625946045 145.4674987793 147.108505249
148.800201416 150.5473022461 152.3639068604 154.2736053467 156.3143005371
158.424697876 160.5410003662 162.6802978516 164.842300415 167.0254974365
169.2409973145 171.4851074219 173.7527008057 176.0406036377 178.3428955078
180.6569061279 182.9779968262 185.3032073975 187.6286010742 189.9515991211
192.2684936523 194.5774993896 196.87550354 199.1611022949 201.4320983887 203.6875
205.9255981445 208.1457977295 210.3468017578 212.5283050537 214.6894989014
216.8303070068 218.9501037598 221.0489044189 223.1266021729 225.1831970215
227.2187042236 229.2333068848 231.2270965576 233.2001953125 235.1528930664
237.0852966309 238.9978027344 240.8905029297 242.7637023926 244.6177062988
246.4528045654 248.2691040039 250.0670928955 251.8470001221 253.6091003418
255.3536987305 257.0809936523 258.7914123535 260.4851074219 262.1624145508
263.8236999512 265.4690856934 267.0989990234 268.7137145996 270.313293457
271.8981933594 273.4686889648 275.0249938965 276.5672912598 278.0958862305
279.611114502 281.1130065918 282.6019897461 284.0783081055 285.5422058105
286.9939880371 288.4338989258 289.8622131348 291.2791137695 292.6849975586
294.0801086426 295.4646911621 296.8391113281 298.2033996582 299.558013916
300.9028930664 302.238494873 303.5647888184 304.8818969727 306.1900939941
307.4892883301 308.7796936035 310.0611877441 311.3341064453 312.5986022949
313.854888916 315.0975036621 316.3286132812
-48.8045692444 -47.1913490295 -45.5844192505 -43.996799469 -42.4216995239
-40.8576393127 -39.3027114868 -37.75548172 -36.2135887146 -34.6751289368
-33.1374397278 -31.5979690552 -30.0538806915 -28.5020999908 -26.9397201538
-25.3632907867 -23.770029068 -22.1562595367 -20.519569397 -18.8563709259
```

-17.1648292542 -15.441740036 -13.6860704422 -11.8952302933 -10.0690097809 -8.20556735992 -6.30550193787 -4.36770296097 -2.39361095428 -.382867991924 1.662230968475 3.741230964661 5.850954055786 7.990056037903 10.15450000763 12.34200000763 14.54773044586 16.76844024658 18.99864006042 21.2341709137 23.46895027161 25.69799041748 27.91484069824 30.11371040344 32.28802108765 34.43138122559 36.53739929199 38.59930038452 40.61127090454 42.56650924683 44.46006011963 46.28541946411 48.03865814209 49.71382904053 51.30810928345 52.81618118286 54.23645019531 55.56436920166 56.7995300293 57.93832015991 58.98154830933 59.9266204834 60.77550888062 61.52661132812 62.1828994751 62.74375152588 63.21300125122 63.59088134766 63.88175964355 64.08661651611 64.20941925049 64.25151824951 64.21383666992 64.09620666504 63.89291000366 63.59703063965 63.19981002808 62.69282913208 62.09315109253 61.41875839233 60.68185043335 59.8960609436 59.06951141357 58.21047973633 57.337059021 56.46496963501 55.58811187744 54.69881057739 53.8020401001 52.88661956787 51.94234085083 50.94396972656 49.90238952637 48.83427047729 47.77000045776 46.80559158325 45.76321029663 44.50238037109 43.087890625 41.55065917969 40.02093887329 38.70388031006 37.52289962769 36.4646987915 35.31399154663 33.75812911987 32.15933990479 30.84593009949 29.73901939392 28.85564994812 28.12221908569 27.41835021973 26.78791046143 26.1994304657 25.66758918762 25.18502998352 24.77695083618 24.45129966736 24.16127967834 23.8466796875 23.50127029419 23.10473060608 22.67226982117 22.22006034851 21.7647895813 21.33251953125 20.92943954468 20.56798934937 20.24700927734 19.97957038879 19.7344493866 19.49719047546 19.26295089722 19.00993919373 18.72974967957 18.39463043213 18.02770996094 17.66502952576 17.32313919067 17.02916908264 16.76639938354 16.51713943481 16.31036949158 16.19821929932 16.08050918579 15.87242984772 15.57161045074 15.12007045746 14.67144012451 14.41390991211 14.18504047394 13.90487957001 13.53608989716 12.98966026306 12.41823959351 11.96214962006 11.5743303299 11.24812030792 10.98349952698 10.76550006866 10.58211994171 10.40616035461 10.22290992737 10.01953983307 9.8122997283949.620723724365 9.459447860718 9.334089279175 9.246363639832 9.194184303284 9.174459457397 9.18480014801 9.226981163025 9.295946121216 9.388770103455 9.499512672424 9.63477897644 9.801668167114 9.989206314087 10.19355964661 10.41096019745 10.64402008057 10.88842964172 11.13370037079 11.3890304565411.65439033508 11.93502044678 12.23274993896 12.5448102951 12.87032032013 13.19727993011 13.51541996002 13.82291030884 14.11977005005 14.41771030426 14.74526023865 15.05743980408 15.30871009827 15.54642963409 15.81396961212 16.08163070679 16.3422203064 16.58568000793 16.80941009521 17.01349067688 17.20294952393 17.37412071228 17.52724075317 17.65951919556 17.76468086243 17.86368942261 17.94831085205 18.07068061829 18.24209976196 18.47116088867 18.78178024292 19.15978050232 19.61392974854 20.140209198 20.71939086914 21.33975982666 21.98233032227 22.6601600647 23.40003013611 24.18564987183 25.02586936951 25.91329956055 26.84860038757 27.83684921265 28.87848091125 29.98860931396 31.11610031128 32.47137069702 34.2886390686 36.31383895874 38.34251022339 40.40789031982 42.48358917236 44.54302978516 46.57312011719 48.54069900513 50.4271697998 52.23791885376 53.96123123169 55.61500167847 57.20021057129 58.73781967163 60.26015090942 61.77199935913 63.28863143921

```
64.81951904297 66.37467193604 67.95684814453 69.58204650879 71.24463653564
72.9514465332 74.68689727783 76.43032836914 78.1753692627 79.90998840332
81.63162994385 83.3353729248 85.02855682373 86.71243286133 88.40807342529
90.12682342529 91.90157318115 93.76331329346 95.7476272583 97.89356231689
100.1541976929 102.4890975952 104.8600997925 107.2253036499 109.5763015747
111.8879013062 114.1614990234 116.3862991333 118.5608978271 120.7161026001
122.7442016602 124.5334014893 126.209602356 127.8856964111 129.5348968506
131.1712036133 132.7933044434 134.4022979736 135.9989013672 137.5818939209
139.1558074951 140.7182006836 142.2895965576 143.8780059814 145.4933013916
147.1448974609 148.845993042 150.5897979736 152.4474029541 154.4900054932
156.5892944336 158.6598968506 160.733795166 162.8466033936 164.9983978271
167.1813964844 169.395904541 171.6322937012 173.8890991211 176,1593017578
178.44140625 180.7304992676 183.0245056152 185.3193054199 187.612701416
189.9010925293 192.1826019287 194.4544067383 196.7149963379 198.9622955322
201.195098877 203.4120025635 205.6121063232 207.7942047119 209.957901001
212.1024017334 214.2274017334 216.3325042725 218.4174041748 220.4821014404
222.5265045166 224.5505981445 226.554397583 228.5379943848 230.5016021729
232.4454040527 234.3694000244 236.2740020752 238.1593017578 240.025604248
241.8730010986 243.7019042969 245.5124053955 247.304901123 249.079498291
250.8367004395 252.5765991211 254.2993927002 256.0056152344 257.6953125
259.3687133789 261.0263061523 262.6682128906 264.2945861816 265,9060058594
267.5025024414 269.0844116211 270.6517944336 272.2052001953 273.7446899414
275.2705993652 276.7831115723 278.2822875977 279.7687988281 281.2426147461
282.7041015625 284.1534118652 285.591003418 287.0169067383 288.4316101074
289.8352050781 291.2280883789 292.6105957031 293.9827880859 295.3450927734
296.6976013184 298.0405883789 299.374206543 300.6984863281 302.0137939453
303.320098877 304.6174926758 305.9060058594 307.1857910156 308.4567871094
309.7196044922 310.9731140137 312.2195129395 313.4558105469
-49.2550811768 -47.6563491821 -46.089679718 -44.5500183105 -43.0225982666
-41.5072402954 -40.0019187927 -38.504940033 -37.0137481689 -35.5261993408
-34.0392913818 -32.5503196716 -31.0560207367 -29.5531997681 -28.0385093689
-26.5084095001 -24.9596290588 -23.3885002136 -21.7920303345 -20.1666908264
-18.5100708008 -16.8190498352 -15.0919704437 -13.3264198303 -11.5215396881
-9.67575836182 -7.78902387619 -5.8606300354 -3.89135193825 -1.88135504723
.1677059978247 2.254753112793 4.377205848694 6.533010005951 8.71865940094
10.9310798645 13.16590023041 15.4190196991 17.68527984619 19.95962905884
22.23621940613 24.50914955139 26.77201080322 29.01815032959 31.24087905884
33.43297958374 35.58779144287 37.69784927368 39.75685882568 41.75751113892
43.69424057007 45.56023025513 47.35084915161 49.06005096436 50.68423080444
52.21826171875 53.65964126587 55.00423812866 56.25075149536 57.39614868164
58.44033050537 59.38146972656 60.22063827515 60.95719146729 61.59328079224
62.12936019897 62.56858062744 62.91241073608 63.16473007202 63.32778930664
63.40547943115 63.40018844604 63.31475067139 63.15071868896 62.90824127197
62.59101867676 62.16006088257 61.57307815552 60.88381958008 60.13917922974
59.34138870239 58.50143814087 57.63053894043 56.73603820801 55.82873916626
54.91918945312 53.99570846558 53.05736923218 52.11175918579 51.15414047241
```

```
50.15940093994 49.09587860107 47.9479598999 46.70235824585 45.44358062744
44.27553939819 43.06024169922 41.69702911377 40.20936965942 38.62808990479
37.01903915405 35.44927978516 34.24898910522 33.81766891479 33.32518005371
31.92107009888 30.29071998596 28.97220993042 27.8969707489 27.06344985962
26.37181091309 25.73436927795 25.16147041321 24.64941978455 24.20624923706
23.81101989746 23.44922065735 23.12661933899 22.81653022766 22.50020027161
22.17366981506 21.80480003357 21.40239906311 20.97156906128 20.53461074829
20.11541938782 19.7234992981 19.37099075317 19.05948066711 18.8054599762
18.57029914856 18.34091949463 18.11186981201 17.85852050781 17.55590057373
17.15494918823 16.69396972656 16.22121047974 15.802069664 15.52515029907
15.27145004272 14.93074989319 14.60050010681 14.36748027802 14.14608001709
13.86892032623 13.5233001709 13.08532047272 12.65557956696 12.35019016266
12.07240962982 11.76430988312 11.38599967957 10.89111042023 10.37304973602
9.923697471619 9.531572341919 9.20020866394 8.91579914093 8.667634010315
8.449434280396 8.248028755188 8.066062927246 7.891760826111 7.731712818146
7.588130950928 7.468965053558 7.3788189888 7.317628860474 7.286425113678
7.285141944885 7.313882827759 7.375054836273 7.46709394455 7.588401794434
7.734601020813 7.911013126373 8.121276855469 8.356865882874 8.612759590149
8.88663482666 9.177916526794 9.48305606842 9.79363822937 10.11415958405
10.44293022156 10.78217983246 11.13329982758 11.49170017242 11.85721969604
12.22344970703 12.58374977112 12.94322013855 13.29835987091 13.65629005432
14.02694034576 14.38062953949 14.69569015503 15.00131034851 15.33117008209
15.65301036835 15.94627952576 16.20701980591 16.43490028381 16.63677024841
16.82335090637 16.99146080017 17.14023017883 17.27103042603 17.38202095032
17.49197006226 17.60729980469 17.75223922729 17.9405708313 18.17411994934
18.47195053101 18.82131958008 19.22842025757 19.69351005554 20.21356010437
20.77042961121 21.34296035767 21.94898986816 22.60894012451 23.3135509491
24.06391906738 24.86190986633 25.71302032471 26.62511062622 27.60387039185
28.66338920593 29.8002204895 31.15413093567 32.86730957031 34.78216934204
36.75991821289 38.79285049438 40.85049057007 42.91067886353 44.94789123535
46.93278884888 48.83967971802 50.67060852051 52.40420150757 54.06634140015
55.66247177124 57.21480178833 58.75699996948 60.29890060425 61.86125183105
63.42594909668 64.97808837891 66.54208374023 68.14974975586 69.79165649414
71.47300720215 73.17942047119 74.89691925049 76.61630249023 78.32565307617
80.01946258545 81.68974304199 83.34375762939 84.98384857178 86.62167358398
88.26583862305 89.93668365479 91.64443206787 93.5124130249 95.67649841309
97.99323272705 100.3430023193 102.7186965942 105.0903015137 107.4526977539
109.7865982056 112.0897979736 114.3497009277 116.5643005371 118.734703064
120.7911987305 122.6651000977 124.4345016479 126.1736984253 127.8785018921
129.5608978271 131.2191925049 132.8567962646 134.4727935791 136.0673980713
137.6459960938 139.2111053467 140.7754058838 142.3486938477 143.9378051758
145.5522003174 147.2095031738 148.9203948975 150.7637939453 152.81590271
154.8995056152 156.8686065674 158.8296966553 160.8907928467 163.0218963623
165.1865997314 167.3802032471 169.591003418 171.8177947998 174.0567932129
176.3061981201 178.56300354 180.8247070312 183.0879974365 185.3504943848
187.6089935303 189.8618011475 192.1058044434 194.3399963379 196.5619049072
```

```
198.7707977295 200.9647979736 203.1434020996 205.3050994873 207.4496002197
209.5760040283 211.6838989258 213.7727966309 215.8426971436 217.8930053711
219.9239959717 221.9353942871 223.9273071289 225.8997039795 227.8527984619
229.786605835 231.7012939453 233.5971069336 235.4739990234 237.3323974609
239.1723937988 240.9942932129 242.7982025146 244.5843963623 246.3531036377
248.104598999 249.8390960693 251.5567932129 253.258102417 254.9430999756
256.6120910645 258.265411377 259.9031982422 261.5256958008 263.1333007812
264.7261047363 266.3044128418 267.8684082031 269.4183959961 270.9547119141
272.4773864746 273.9867858887 275.4831848145 276.9667053223 278.4375915527
279.8963012695 281.3428955078 282.7777099609 284.2009887695 285.6130981445
287.0141906738 288.4046936035 289.7846984863 291.1546020508 292.5144958496
293.8646850586 295.2054138184 296.5368041992 297.8590087891 299.172088623
300.4762878418 301.7716064453 303.0581054688 304.3359069824 305.604888916
306.8656921387 308.1181945801 309.3569030762 310.584197998
-49.5834197998 -48.0605697632 -46.5457801819 -45.0534706116 -43.5761184692
-42.1121406555 -40.6591110229 -39.2152709961 -37.7777099609 -36.3440513611
-34.9110107422 -33.4755401611 -32.0341491699 -30.583240509 -29.1193008423
-27.6383304596 -26.1369895935 -24.6110496521 -23.0575904846 -21.4724407196
-19.8532905579 -18.1963691711 -16.5001792908 -14.761590004 -12.9800300598
-11.1531600952 -9.28135490417 -7.36311912537 -5.39977216721 -3.39071798325
-1.33826494217 .7572339773178 2.892445087433 5.065981864929 7.27349615097
9.512509346008 11.77770996094 14.0655298233 16.36978912354 18.68584060669
21,00679016113 23.32696914673 25.6389503479 27.93614959717 30.21089935303
32,45584106445 34,66344070435 36.8258895874 38.93621826172 40.98653030396
42.97080993652 44.88145828247 46.71369934082 48.46054077148 50.11851119995
51.68141937256 53.14720153809 54.51057052612 55.77090072632 56.9239692688
57.97058868408 58.90769958496 59.73749923706 60.45817947388 61.07315063477
61.58184051514 61.98878860474 62.29455184937 62.50457000732 62.62022018433
62.64735031128 62.58728027344 62.44598007202 62.22534179688 61.92776107788
61.57165145874 61.09572982788 60.42821884155 59.65422058105 58.84379959106
57.98677825928 57.09379959106 56.17404174805 55.23030090332 54.27621078491
53.3134803772 52.34175109863 51.35469055176 50.34095001221 49.30916976929
48.21883010864 47.06116104126 45.80017089844 44.38956069946 42.93302154541
41.55233001709 40.14649963379 38.6967010498 37.1915512085 35.65205001831
34.12303924561 32.46636962891 31.27856063843 31.37319946289 31.4547290802
30.23908996582 28.70573043823 27.47720909119 26.41925048828 25.58126068115
24.8963508606 24.30410957336 23.7980594635 23.35040092468 22.96165084839
22.60564994812 22.2683506012 21.94051933289 21.61474990845 21.28465080261
20.94553947449 20.57534980774 20.17583084106 19.74716949463 19.31113052368
18.88187026978 18.47640991211 18.10638046265 17.77903938293 17.51626968384
17.28984069824 17.07953071594 16.83974075317 16.55135917664 16.17528915405
15.68070983887 15.13368988037 14.56671047211 14.0700302124 13.79316043854
13.53476047516 13.10231018066 12.64937019348 12.28040981293 11.92889022827
11.55959033966\ 11.17586040497\ 10.7733297348\ 10.37886047363\ 10.03050041199
9.69332408905 9.35350227356 8.991237640381 8.588471412659 8.174050331116
7.772643089294\ 7.400033950806\ 7.07546710968\ 6.786599159241\ 6.523984909058
```

```
6.287049770355 6.068148136139 5.888011932373 5.742228031158 5.630003929138
5.534162044525 5.456520080566 5.399494171143 5.364170074463 5.354608058929
5,372039794922 5,418124198914 5,496915817261 5,608936786652 5,755043983459
5.933214187622 6.145396232605 6.395041942596 6.674512863159 6.984095096588
7.315742015839 7.667625904083 8.035078048706 8.41033744812 8.794090270996
9.181246757507 9.574357032776 9.973808288574 10.37683010101 10.78283023834
11.18929004669 11.59410953522 12.00022029877 12.40606021881 12.81095027924
13.21362018585 13.6077003479 13.99370956421 14.3759803772 14.77482032776
15.15480041504 15.4900598526 15.78435993195 16.03970909119 16.26140975952
16.46678924561 16.65102958679 16.81212997437 16.95944023132 17.08748054504
17.21826934814 17.35778999329 17.52178955078 17.71393013 17.943359375
18.22812080383 18.55348968506 18.91814994812 19.32622909546 19.78252983093
20.27211952209 20.77652931213 21.31310081482 21.89916038513 22.52701950073
23.19808006287 23.91917037964 24.698179245 25.54829025269 26.47661018372
27.51745986938 28.69799041748 30.06139945984 31.64281082153 33.39931106567
35.28475952148 37.2600402832 39.28231811523 41.32592010498 43.36346054077
45.36703872681 47.30849838257 49.16212081909 50.90031814575 52.55469894409
54,1515007019 55,71744918823 57,27899169922 58,84648895264 60,44623184204
62.04056167603 63.59043121338 65.14250183105 66.74284362793 68.37288665771
70.03542327881 71.719581604 73.41470336914 75.11196899414 76.80091094971
78.47171020508 80.11460876465 81.73587036133 83.33589935303 84.92154693604
86.49896240234 88.0895614624 89.67054748535 91.43187713623 93.59308624268
95,93090820312 98.26463317871 100.6270980835 102.9925003052 105.3527984619
107.6978988647 110.0168991089 112.2983016968 114.526802063 116.6877975464
118,7595977783 120,7301025391 122,6143035889 124,4397964478 126,2133026123
127.9529037476 129.658493042 131.333404541 132.9786987305 134.5926971436
136.1831970215 137.7543029785 139.3161010742 140.8764038086 142.4452972412
144.0310058594 145.6582946777 147.3479003906 149.1423034668 151.1352996826
153.1694946289 155.053894043 156.9608001709 159.0131988525 161.12840271
163.2743988037 165.4467926025 167.6298065186 169.8262023926 172.0330047607
174.2489013672 176.4723968506 178.7006988525 180.9311981201 183.1616973877
185.3890075684 187.6114959717 189.8265075684 192.032699585 194.2281036377
196.4114990234 198.5814056396 200.7368927002 202.8769989014 205.0009002686
207.1078948975 209.1974945068 211.2691040039 213.3224945068 215.3574981689
217.3739013672 219.37159729 221.3504943848 223.3106994629 225.2521972656
227.175201416 229.0796051025 230.9656982422 232.8334960938 234.6831970215
236.5149993896 238.328994751 240.1255950928 241.904800415 243.6667938232
245.4120025635 247.1405029297 248.8524932861 250.5482025146 252.2279968262
253.891998291 255.5404968262 257.173614502 258.7916870117 260.3949890137
261.9836120605 263.558013916 265.1181030273 266.6643981934 268.1969909668
269.7161865234 271.2221069336 272.7150878906 274.1953125 275.6630859375
277.1185913086 278.5621032715 279.9939880371 281.4143066406 282.8236083984
284.2218933105 285.609588623 286.986907959 288.354095459 289.7114868164
291.0592041016 292.3973999023 293.7264099121 295.0462036133 296.3569946289
297.6588134766 298.9518127441 300.236114502 301.5115966797 302.778503418
304.0369873047 305.2864074707 306.528503418 307.7604980469
```

```
-49.9232406616 -48.4147109985 -46.9435005188 -45.5040817261 -44.0792694092
-42.6691398621 -41.2711601257 -39.8832397461 -38.5022201538 -37.1254615784
-35.7493095398 -34.3704681396 -32.9850387573 -31.5891990662 -30.1789798737
-28.7502403259 -27.2991294861 -25.821390152 -24.3134899139 -22.7713108063
-21.19190979 -19.5716209412 -17.9082508087 -16.1988792419 -14.4421796799
-12.6361198425 -10.7803096771 -8.87368869781 -6.91681718826 -4.90964794159
-2.85376000404 -.750172972679 1.398463964462 3.589993953705 5.820686817169
8.087202072144 10.38475990295 12.70884037018 15.05368995667 17.4136505127
19.78211975098 22.15238952637 24.51716041565 26.86882972717 29.19964027405
31.50130081177 33.76601028442 35.98511123657 38.15116882324 40.25559997559
42.29177093506 44.25157928467 46.12947845459 47.91822052002 49.61346054077
51,20904159546 52,70190811157 54,08710861206 55,36296081543 56,5258102417
57.57540130615 58.50949859619 59.32921981812 60.0337600708 60.62554931641
61.10517883301\ 61.4762802124\ 61.74074172974\ 61.9031791687\ 61.96659088135
61.93590164185 61.81454849243 61.60681152344 61.31563949585 60.94301986694
60.49462890625 59.93175888062 59.21355819702 58.39550018311 57.52687072754
56.61243057251 55.66448974609 54.6862487793 53.68330001831 52.66624832153
51.63589859009 50.60208892822 49.58005905151 48.49906921387 47.29724884033
46.01837158203 44.70726013184 43.31523895264 41.81784820557 40.2797088623
38.78536987305 37.29182815552 35.78366088867 34.29642868042 32.84460067749
31.47629928589 30.17697906494 29.28726005554 29.18857955933 29.0948600769
28.20750999451 27.04107093811 26.00093078613 25.05656051636 24.28193092346
23.63345909119 23.08486938477 22.62114906311 22.2137298584 21.85132980347
21.51316070557 21.17845916748 20.82980918884 20.47370910645 20.11500930786
19.74872970581 19.36140060425 18.94570922852 18.50370025635 18.04952049255
17.583070755 17.13279914856 16.71517944336 16.3422203064 16.0465297699
15.81886005402 15.67313957214 15.45217037201 14.99612045288 14.41911029816
13.81645965576 13.20277023315 12.61126041412 12.09156990051 11.71737003326
11.36079978943 10.91176986694 10.43459033966 9.992392539978 9.56186580658
9.121906280518 8.699831962585 8.284128189087 7.886151790619 7.531445026398
7.188728809357 6.859107971191 6.544170856476 6.206995010376 5.867744922638
5.530930995941 5.202516078949 4.909818172455 4.640488147736 4.385980129242
4.141705989838 3.893107891083 3.698589086533 3.604585886002 3.559108972549
3.508421897888 3.464705944061 3.430788040161 3.413963079453 3.422080993652
3.45517706871 3.512465000153 3.603579044342 3.736123085022 3.906732082367
4.110267162323 4.352275848389 4.636373996735 4.958143234253 5.318396091461
5.707311153412 6.118518829346 6.548100948334 6.987814903259 7.433183193207
7.875417232513\ 8.318561553955\ 8.764030456543\ 9.20982170105\ 9.653696060181
10.09733963013 10.54242038727 10.99032974243 11.44108009338 11.89021015167
12.33568000793 12.77933979034 13.22012042999 13.66063976288 14.10420036316
14.52700042725 14.91427993774 15.26585960388 15.58613967896 15.86763000488
16.11142921448 16.32510948181 16.51287078857 16.68300056458 16.83724021912
16.98880958557 17.15138053894 17.33003044128 17.53190994263 17.76063919067
18.02808952332 18.3251991272 18.65212059021 19.0101890564 19.40475082397
19.82839012146 20.27238082886 20.74809074402 21.26598930359 21.8251991272
22.42950057983 23.08768081665 23.8082408905 24.60685920715 25.49278068542
```

```
26.50469970703 27.66787910461 28.9836101532 30.47974014282 32.12575149536
33.91508102417 35.81687164307 37.78229904175 39.79127883911 41.81391143799
43.83472061157 45.83950042725 47.74425125122 49.45262145996 51.06312942505
52.653881073 54.23025894165 55.80887985229 57.39479064941 59.00128936768
60.60166931152 62.17414855957 63.746509552 65.3493270874 66.97511291504
68.62619018555 70.29428863525 71.97382354736 73.65576934814 75.33122253418
76.98650360107 78.61155700684 80.21076202393 81.77964019775 83.32689666748
84.85469055176 86.39553833008 87.97782897949 89.72868347168 91.78369140625
94.00805664062 96.28349304199 98.60292053223 100.9395980835 103.2857971191
105.6264038086 107.9505996704 110.2415008545 112.4826965332 114.6585006714
116.7706985474 118.8076019287 120.7798995972 122.6906967163 124.5417022705
126.3479003906 128.1107025146 129.8329925537 131.5151977539 133.1549987793
134.7611999512 136.3424987793 137.9062042236 139.4622955322 141.0193023682
142.5879974365 144.1835021973 145.820602417 147.504699707 149.2485961914
151.0848999023 153.0623016357 155.1219024658 157.2102966309 159.3253936768
161.453704834 163.5960998535 165.7487945557 167.9122009277 170.0854034424
172.266998291 174.4557952881 176.649597168 178.846206665 181.0433044434
183.2382049561 185.4291992188 187.6138000488 189.790802002 191.9580993652
194.1148986816 196.2592926025 198.3907012939 200.5077972412 202.6100006104
204.6963043213 206.7664031982 208.8195037842 210.8554992676 212.8739929199
214.8748016357 216.8576965332 218.8227996826 220.7698059082 222.6988983154
224.6101074219 226.50340271 228.37890625 230.2366943359 232.0769042969
233.8997955322 235.7053985596 237.4938049316 239.2653045654 241.0200958252
242.7583007812 244.4801940918 246.1858062744 247.87550354 249.5494995117
251.2079925537 252.8511047363 254.479095459 256.0922851562 257.6907958984
259.2749023438 260.8447875977 262.4006958008 263.9428100586 265.4714050293
266.9866027832 268.4888000488 269.9780883789 271.4547119141 272.9189147949
274.3709106445 275.8110961914 277.2396850586 278.6567993164 280.0628967285
281.458190918 282.8428039551 284.2171936035 285.5816040039 286.9360961914
288.2810058594 289.6164855957 290.9428100586 292.2600097656 293.5682067871
294.8676147461 296.1581115723 297.4399108887 298.7130126953 299.9775085449
301.2336120605 302.4815063477 303.7155151367 304.938293457
-50.1231117249 -48.6983108521 -47.2838401794 -45.8957595825 -44.5257110596
-43.1719589233 -41.8315505981 -40.5023193359 -39.1806907654 -37.8637695312
-36.5475616455 -35.22838974 -33.9020805359 -32.5643501282 -31.2110500336
-29.8374996185 -28.4397602081 -27.0129699707 -25.5536193848 -24.0569400787
-22.5200691223 -20.9386196136 -19.3106098175 -17.6322994232 -15.9026699066
-14.1188497543 -12.2808599472 -10.3868103027 -8.43777656555 -6.43290185928
-4.37442111969 -2.26256608963 -.100759997964 2.109571933746 4.363813877106
6.659288883209 8.990228652954 11.35268974304 13.73983001709 16.14645957947
18.56481933594 20.98852920532 23.4091091156 25.81908035278 28.20956993103
30.57220077515 32.89812850952 35.17837905884 37.40465927124 39.56777954102
41.66049957275 43.67388153076 45.60203933716 47.43667984009 49.17345809937
50.80501937866 52.32863998413 53.73804092407 55.03221130371 56.20611953735
57.26042175293 58.1915512085 59.00172042847 59.6888885498 60.25672149658
60.70473098755\ 61.03786087036\ 61.25709915161\ 61.36838912964\ 61.374168396
```

61.28049850464 61.09088134766 60.809009552 60.43746948242 59.973770141659.41410827637 58.75279998779 57.98377990723 57.12768936157 56.20433044434 55.22998809814 54.22116088867 53.18254852295 52.11738967896 51.02556991577 49.90742111206 48.77806854248 47.68944168091 46.52011108398 45.14093017578 43.66796875 42.20980072021 40.70190811157 39.1660194397 37.59962081909 36.04811859131 34.53345870972 33.04267883301 31.64414024353 30.33654975891 29.20627975464 28.34584999084 27.71837997437 27.25144958496 26.80248069763 26.1637096405 25.40719032288 24.60347938538 23.80891990662 23.11856079102 22.51552009583 22.00411987305 21.56583976746 21.17271995544 20.81447029114 20,4693107605 20.11580085754 19.73557090759 19.33868026733 18.93140983582 18.51804924011 18.09008979797 17.64855957031 17.19664001465 16.71389961243 16.18828964233 15.65905952454 15.16786003113 14.73579025269 14.389960289 14.12119007111 13.98999977112 13.75284957886 13.12625026703 12.36779975891 11.68805027008 11.037150383 10.44699954987 9.912438392639 9.428978919983 8.969884872437 8.519142150879 8.060917854309 7.594089984894 7.119979858398 6.636363983154 6.168639183044 5.716600894928 5.305764198303 4.955512046814 4.649260997772 4.372385978699 4.110733032227 3.828710079193 3.546999931335 3.272284984589 3.005839109421 2.76109290123 2.524333000183 2.293652057648 2.064121007919 1.805956959724 1.605770945549 1.552997946739 1.555098056793 1.531342983246 1.51076900959 1.494182944298 1.490316033363 1.512246012688 1.556741952896 1.621309041977 1.720118999481 1.866737008095 2.053659915924 2.274378061295 2.536711931229 2.847242116928 3.204464912415 3.613733053207 4.058601856232 4.53001499176 5.02043390274 5.522572994232 6.026527881622 6.522358894348 7.013517856598 7.501882076263 7.987351894379 8.467562675476 8.946133613586 9.429221153259 9.916011810303 10.40760993958 10.90069007874 11.39266967773 11.88514041901 12.37693977356 12.86497974396 13.34457015991 13.80702972412 14.24897956848 14.66532039642 15.06270027161 15.42216014862 15.72803974152 15.98958969116 16.21607971191 16.41577911377 16.59896087646 16.77952003479 16.96463012695 17.16090965271 17.37285995483 17.6021900177 17.8542098999 18.12704086304 18.42201042175 18.7396697998 19.07896995544 19.4434299469 19.83295059204 20.25260925293 20.70824050903 21.20499992371 21,7516002655 22,35609054565 23,02722930908 23,7821598053 24,62886047363 25.59939002991 26.71445083618 27.97204017639 29.38438034058 30.93901062012 32,63502883911 34,44886016846 36,34262084961 38,30043029785 40,29499053955 42.3084602356 44.35359954834 46.29882049561 47.98670959473 49.57183074951 51.17147064209 52.76221084595 54.35649108887 55.95489120483 57.5576210022 59,15982055664 60,75852966309 62,3595199585 63,97333145142 65,59980773926 $67.24403381348\ 68.90074920654\ 70.56694793701\ 72.23596191406\ 73.89971160889$ 75.54839324951 77.17001342773 78.75360107422 80.29390716553 81.80304718018 83.29202270508 84.81963348389 86.44436645508 88.20301818848 90.13220214844 92.20536804199 94.38697052002 96.64395904541 98.94040679932 101.2613983154 103.5883026123 105.9072036743 108.1981964111 110.4496002197 112.6483001709 114.7974014282 116.8943023682 118.9384002686 120.9319000244 122.8657989502 124.748298645 126.5768966675 128.3513031006 130.0742034912 131.7434997559 133.3686981201 134.9645996094 136.5361938477 138.095199585 139.6479034424 141,2075958252 142,7745056152 144,3589935303 145,9443054199 147,4521942139

```
149.1069030762 151.178894043 153.3856048584 155.4998016357 157.6089935303
159.7154998779 161.8240966797 163.9445953369 166.0726013184 168.2108001709
170.3563995361 172.5093994141 174.6674957275 176.8289031982 178.991394043
181.1526947021 183.3108978271 185.4640960693 187.6107025146 189.7489013672
191.8777008057 193.9956054688 196.1016998291 198.1947021484 200.2740020752
202.3386993408 204.3881988525 206.4219970703 208.4394989014 210.4405975342
212.4248962402 214.3921966553 216.3424072266 218.2754058838 220.1912994385
222.0897979736 223.971206665 225.8354034424 227.6824951172 229.5126037598
231.3258056641 233.1221923828 234.9019927979 236.6652069092 238.4120941162
240.1428070068 241.8574066162 243.5561981201 245.2393035889 246.9069976807
248.5594024658 250.1967926025 251.8191986084 253.4270935059 255.020401001
256.5994873047 258.1646118164 259.7157897949 261.2533874512 262.7774963379
264.2885131836 265.7864990234 267.271697998 268.7443847656 270.2048034668
271.6531066895 273.0895996094 274.5145874023 275.928314209 277.3309936523
278.7229003906 280.104309082 281.4754943848 282.8367004395 284.1882019043
285.5302124023 286.8627929688 288.1861877441 289.5004882812 290.8059997559
292.1026000977 293.3905029297 294.6695861816 295.9400939941 297.2019958496
298.4555053711 299.6998901367 300.9370117188 302.1640014648
-50.3349990845 -48.9232215881 -47.5550003052 -46.2244300842 -44.9114303589
-43.6163482666 -42.336101532 -41.0681610107 -39.8087387085 -38.5545387268
-37.3012619019 -36.0448493958 -34.7807312012 -33.5043296814 -32.2109909058
-30.895860672 -29.5544204712 -28.1817493439 -26.7736797333 -25.3254909515
-23.8336200714 -22.2937908173 -20.7032394409 -19.0584602356 -17.357629776
-15.59815979 -13.7792797089 -11.899479866 -9.95905303955 -7.9576830864 -5.89680480957
-3.77734208107 -1.60195302963 .6271229982376 2.905973911285 5.23099899292
7.597049236298 9.999151229858 12.4309797287 14.88624000549 17.35754013062
19.8373298645 22.31735038757 24.78893089294 27.24321937561 29.67070007324
32.06233978271 34.40808105469 36.69923019409 38.92570114136 41.07958984375
43.15127944946 45.13402175903 47.0191116333 48.8012008667 50.47282028198
52.0301399231 53.46709060669 54.78145980835 55.96878814697 57.02851104736
57.9578704834 58.75791168213 59.42765045166 59.96963119507 60.38463973999
60.67655181885 60.8477897644 60.90330123901 60.8469581604 60.68389129639
60.4189491272 60.05500030518 59.5962600708 59.03847122192 58.38095855713
57.63143920898 56.78810882568 55.86806106567 54.87963104248 53.83765029907
52.76221084595 51.65906143188 50.54133987427 49.37451934814 48.12297821045
46.84412002563 45.60437011719 44.29407119751 42.82192993164 41.27252960205
39.72114944458 38.15653991699 36.59679031372 35.02024078369 33.41463088989
31.90469932556 30.5979309082 29.43395996094 28.32465934753 27.39138031006
26.69931983948 26.10456085205 25.56201934814 25.04261016846 24.48174095154
23.92094993591 23.284740448 22.61381912231 22.00498008728 21.45348930359
20.97763061523 20.5537109375 20.16527938843 19.79710960388 19.42575073242
19.03376960754 18.60839080811 18.15513038635 17.67441940308 17.1884803772
16.70109939575 16.22397994995 15.79498004913 15.31155014038 14.67014026642
14.00102996826 13.42063045502 12.91261959076 12.48775005341 12.12771987915
11.84008979797 11.4602098465 10.81387042999 10.06287956238 9.35659122467
8.69567489624 8.093980789185 7.533589839935 7.013351917267 6.522925853729
```

6.05991601944 5.610287189484 5.14893913269 4.665349960327 4.158697128296 3.654923915863 3.153203964233 2.713690042496 2.393804073334 2.153603076935 1.965021014214 1.780563950539 1.528095006943 1.274582982063 1.067713022232 .8765820264816 .6804839968681 .4839360117912 0.291592001915 9.85900015e-02 -.107500001788 -.267940014601 -.328648000956 -.342891007662 -.361277014017 -.373463988304 -.379673987627 -.372552990913 -.346385985613 -.298539012671 -.228900998831 -.125826001167 1.98160000e-02 .2070859968662 .4348250031471 .7084439992905 1.031414985657 1.414270997047 1.871194005013 2.374443054199 2.904972076416 3.456715106964 4.016830921173 4.576375007629 5.125789165497 5.665050983429 6.19155216217 6.711974143982 7.225806236267 7.73689699173 8.255174636841 8.779672622681 9.311317443848 9.847229003906 10.38444042206 10.92331027985 11.46220970154 11.99569034576 12.51902008057 13.02929973602 13.52196979523 13.99855995178 14.45742988586 14.88850021362 15.28796005249 15.63115024567 15.89550971985 16.11926078796 16.33815956116 16.55286026001 16,76984024048 16.98966026306 17.21570968628 17.44813919067 17.69238090515 17.94899940491 18.22250938416 18.51061058044 18.811170578 19.13105964661 19.47463035583 19.84443092346 20.24333000183 20.68264007568 21.17569923401 21,72850036621 22,34832954407 23.0515499115 23.85271072388 24.77129936218 25.82685089111 27.01482009888 28.34403991699 29.8074798584 31.40694999695 33.12665939331 34.94602966309 36.84215927124 38.78796005249 40.76499938965 42.75922012329 44.67668151855 46.41059875488 48.0556602478 49.68608093262 51.30268096924 52.91804885864 54.52967071533 56.14216995239 57.75619125366 59,37083053589 60,98936843872 62,61360931396 64,24308776855 65,88374328613 67.53201293945 69.18607330322 70.84284210205 72.49754333496 74.14745330811 75.79341888428 77.38771057129 78.87976074219 80.33284759521 81.79933166504 83.32266998291 84.94547271729 86.66879272461 88.52124023438 90.49014282227 92.5777130127 94.76024627686 97.00637817383 99.29370117188 101.5982971191 103.907699585 106.1934967041 108.451499939 110.6690979004 112.852897644 115.0010986328 117.1123962402 119.1847000122 121.2025985718 123.1635971069 125.0632019043 126.8897018433 128.6531066895 130.354095459 132.0019073486 133.6159057617 135.2014007568 136.7687072754 138.3233947754 139.875793457 141.4266967773 142.9873046875 144.5372009277 146.058303833 147.7272033691 149.7057952881 151.8233032227 153.9069061279 155.9813995361 158.054901123 160.1322021484 162.2162017822 164.3076019287 166.4075927734 168.5153045654 170.6305999756 172.7514038086 174.8762054443 177.0030059814 179.1293945312 181.25390625 183.3742980957 185.4895019531 187.5975036621 189.6974945068 191.7877960205 193.8675994873 195.9355926514 197.991104126 200.033203125 202.0612030029 204.0746002197 206.0729064941 208.0556030273 210.0225067139 211.9732971191 213.9080047607 215.8262023926 217.7279968262 219.6132965088 221.4821014404 223.3343048096 225.1699981689 226.9893035889 228.7922058105 230.5789031982 232.3493041992 234.1036987305 235.8421020508 237.5646972656 239.271697998 240.963104248 242.6390991211 244.3000946045 245.9459991455 247.5771026611 249.1934967041 250.7955932617 252.3833007812 253.9571075439 255.5169067383 257.0631103516 258.5957946777 260.1152038574 261.6216125488 263.1151123047 264.5960083008 266.0645141602 267.520690918 268.9649963379 270.3976135254 271.8186950684 273.2286987305 274.6276855469 276.0161132812

```
277.3940124512 278.7616882324 280.1196899414 281.4678955078 282.8066101074
284.1359863281 285.4563903809 286.767791748 288.0703125 289.3638916016
290.6488952637 291.9252929688 293.1929016113 294.4519958496 295.7027893066
296.9454040527 298.1740112305 299.3913879395
-50.3853912354 -49.0654983521 -47.7586708069 -46.4829406738 -45.2289810181
-43.9948997498 -42.777141571 -41.5731201172 -40.3785591125 -39.1899414062
-38.0024909973 -36.8118400574 -35.6130104065 -34.400970459 -33.1707992554
-31.9170799255 -30.6351509094 -29.3194503784 -27.9657993317 -26.5687294006
-25.1247901917 -23.6289100647 -22.0785198212 -20.4692707062 -18.7996101379
-17.066110611 -15.2683496475 -13.4039697647 -11.4737596512 -9.47656154633
-7.41443490982 -5.28748703003 -3.09913396835 -.850845992565 1.452579975128
3.808257102966 6.210019111633 8.653534889221 11.13134002686 13.63768005371
16.16390991211 18.7029094696 21.24508094788 23.78200912476 26.30352973938
28.80010986328 31.26147079468 33.6773109436 36.03783035278 38.33237075806
40.5521812439 42.68675994873 44.72883987427 46.66856002808 48.50043106079
50.21559143066 51.81045150757 53.27746963501 54.61503982544 55.81718826294
56.88423156738 57.81198883057 58.60260009766 59.25381088257 59.7693901062
60.14908981323 60.39797973633 60.51778030396 60.51440811157 60.39136123657
60,15433120728 59.80813980103 59.35636901855 58.80450820923 58.15219116211
57.40037918091 56.55990982056 55.63375854492 54.63534927368 53.57098007202
52.45489120483 51.30558013916 50.12490844727 48.94112014771 47.69107055664
46.30857849121 44.87226104736 43.46936035156 42.01676940918 40.48236083984
38.88957977295 37.28121948242 35.68761062622 34.15013885498 32.6370010376
31.05847930908 29.61805915833 28.5239906311 27.60403060913 26.67843055725
25.8719997406 25.22407913208 24.64048957825 24.08692932129 23.56736946106
23.06060028076 22.56995010376 22.02021980286 21.44869995117 20.91193008423
20.40420913696 19.94400024414 19.52083015442 19.1264705658 18.72521018982
18.30052947998 17.84973907471 17.38330078125 16.87537956238 16.31074905396
15.724650383 15.15361976624 14.61781024933 14.18222999573 13.6846704483
12.93626976013 12.14900970459 11.49674034119 10.91489982605 10.41036987305
9.935680389404 9.456559181213 8.921010971069 8.277722358704 7.594088077545
6.922351837158 6.274021148682 5.656787872314 5.076652050018 4.551986217499
4.065616130829 3.604449987411 3.160415887833 2.722476959229 2.27020907402
1.778208017349 1.273913025856 .7528399825096 .3050009906292 2.32630000e-02
-.158733993769 -.276048988104 -.391656011343 -0.61975902319 -.850766003132
-.998543977737 -1.12977695465 -1.28520703316 -1.44607400894 -1.60020899773
-1.75046098232 -1.89351403713 -2.0122089386 -2.09270596504 -2.14342498779
-2.17338609695 -2.18690705299 -2.18921899796 -2.17778801918 -2.15328907967
-2.1085460186 -2.0405600071 -1.94152605534 -1.80649101734 -1.62953901291
-1.40465795994 -1.12775397301 -.799685001373 -.401207000017 9.20030028e-02
.6455479860306\ 1,233597993851\ 1.840116024017\ 2.450814962387\ 3.05952501297
3.667999982834 4.259173870087 4.823934078217 5.372325897217 5.916439056396
6.463150024414 7.018452167511 7.582743167877 8.155864715576 8.73540687561
9.317502975464 9.901741981506 10.48451042175 11.06322956085 11.63160991669
12.18978023529 12.73301029205 13.26259040833 13.77602958679 14.26982021332
14.7588300705\ 15.18896007538\ 15.50533008575\ 15.77029037476\ 16.03869056702
```

```
16.29803085327 16.55192947388 16.80134010315 17.04571914673 17.28792953491
17.53169059753 17.7806892395 18.03832054138 18.30344963074 18.56986999512
18.84926986694 19.14763069153 19.46917915344 19.81605911255 20.20225906372
20.64685058594 21.15172958374 21.72569084167 22.38312911987 23.13924026489
24.00602912903 24.998670578 26.11617088318 27.36413955688 28.7401599884
30.23983001709 31.86326980591 33.59915924072 35.42242050171 37.31187820435
39.23286056519 41.15193939209 43.03174972534 44.82061004639 46.54552078247
48.22132110596 49.86700057983 51.50333023071 53.13092041016 54.7571105957
56.38352966309 58.01137924194 59.64139175415 61.27373886108 62.90768814087
64.54763793945 66.18995666504 67.83307647705 69.47802734375 71.12180328369
72.76432800293 74.42511749268 76.02778625488 77.48474121094 78.90345001221
80.37043762207 81.8927230835 83.50050354004 85.19135284424 86.97927856445
88.86419677734 90.85540008545 92.95420837402 95.14246368408 97.39726257324
99.67588806152 101.9641036987 104.2366027832 106.4919967651 108.7226028442
110.9322967529 113.12159729 115.2878036499 117.4304962158 119.5323028564
121.5839004517 123.5572967529 125.4353027344 127.2304000854 128.9615936279
130.6396026611 132.2805938721 133.8885955811 135.4721984863 137.0357971191
138.5865020752 140.1307983398 141.6822052002 143.25390625 144.8701934814
146.5885009766 148.4458007812 150.4044952393 152.4058990479 154.4333953857
156.4691925049 158.5108947754 160.5572967529 162.6092071533 164.6697998047
166,737701416 168,8139953613 170,8963012695 172,983505249 175,0733947754
177.1640014648 179.2537994385 181.3406982422 183.4235992432 185.5005950928
187.5708007812 189.6327056885 191.6853942871 193.7276000977 195.7584991455
197.7770996094 199.7828979492 201.775100708 203.7532958984 205.7169952393
207.665802002 209.5995025635 211.5178070068 213.4205932617 215.307800293
217.1790924072 219.0346069336 220.874206543 222.6979980469 224.5059051514
226,2980041504 228.0742950439 229.8348999023 231.5798950195 233.3094024658
235.0234069824 236.7221984863 238.4057006836 240.0742950439 241.7279968262
243.3670043945 244.991394043 246.6015014648 248.1974029541 249.7792053223
251.3471984863 252.9015045166 254.4423065186 255.9698028564 257.4841003418
258.9855957031 260.474395752 261.950592041 263.4144897461 264.866394043
266.3063964844 267.7348022461 269.1518859863 270.5578918457 271.9530029297
273.3374938965 274.7117004395 276.0758972168 277.4302062988 278.7749023438
280.1102905273 281.4364013672 282.7535095215 284.0616149902 285.3609008789
286.6516113281 287.9335021973 289.2067871094 290.471496582 291.7276000977
292.9754943848 294.2141113281 295.4455871582 296.6669006348
-50.4480209351 -49.1386985779 -47.8801689148 -46.666229248 -45.4733886719
-44.3023681641 -43.149520874 -42.0118217468 -40.8847999573 -39.7644615173
-38.6457290649 -37.5237808228 -36.3932418823 -35.2486915588 -34.0847206116
-32.8956184387 -31.6761608124 -30.4206295013 -29.1241703033 -27.7813205719
-26.3878498077 -24.9388103485 -23.4308204651 -21.8597106934 -20.2231006622
-18.5178394318 -16.7426700592 -14.8956298828 -12.9766597748 -10.9851198196
-8.92224979401 -6.78883314133 -4.58746910095 -2.32044792175 8.20900034e-03
2.394656896591 4.833443164825 7.319152832031 9.844938278198 12.403840065
14.98773002625 17.58815956116 20.19588088989 22.80113983154 25.39385986328
27.96319961548 30.49873924255 32.98889923096 35.42348098755 37.79069900513
```

```
40.08113098145 42.28335952759 44.38919067383 46.38814926147 48.27362060547
50.03649902344 51.67192077637 53.17247009277 54.53520965576 55.75466156006
56.82983016968 57.75733947754 58.53812026978 59.17097091675 59.65856170654
60.00188064575 60.20508956909 60.27122116089 60.20547866821 60.01263046265
59,69802093506 59.26755905151 58.72560119629 58.07809829712 57.32857894897
56.48083114624 55.54584121704 54.52994918823 53.44412994385 52.29594039917
51.09617996216 49.85886001587 48.58594894409 47.29117965698 45.93141174316
44.47137069702 42.95236968994 41.42866134644 39.87462997437 38.26802062988
36.62115097046 34.93323898315 33.31578063965 31.89887046814 30.5649394989
29.18721008301 27.93161010742 26.92597961426 26.0734500885 25.27005958557
24.54743003845 23.93511009216 23.36828994751 22.81749916077 22.30308914185
21.81708908081 21.3510799408 20.85150909424 20.33452987671 19.8263092041
19.32974052429 18.84877967834 18.40089988708 18.00844955444 17.58062934875
17.04188919067 16.4877204895 16.02012062073 15.50119018555 14.80661964417
14.06470012665 13.38726997375 12.76274013519 12.21002960205 11.61198997498
10.85173988342 10.06383991241 9.367281913757 8.731923103333 8.171366691589
7.618507862091 7.042020797729 6.425786018372 5.703561782837 5.00435590744
4.427927970886 3.860286951065 3.208394050598 2.587939977646 2.111205101013
1.681534051895 1.212887048721 .7671729922295 0.392637014389 2.41030008e-02
-.399076014757 -.842031002045 -1.29041302204 -1.67585194111 -1.9353979826
-2.10600709915 -2.21982192993 -2.3280620575 -2.50198602676 -2.67652797699
-2.80510210991 -2.92074394226 -3.05436897278 -3.19357395172 -3.33300900459
-3.46471595764 -3.586591959 -3.69624209404 -3.78167510033 -3.84868001938
-3.89244890213 -3.91406393051 -3.92332005501 -3.91876101494 -3.9024169445
-3.86792802811 -3.81371307373 -3.7308549881 -3.61285805702 -3.45215010643
-3.23898291588 -2.9672191143 -2.63429498672 -2.22332406044 -1.71719002724
-1.13397097588 -.484351992607 .1836940050125 .8194580078125 1.460901021957
2.147082090378 2.812922000885 3.399188041687 3.958364009857 4.533283233643
5.11896276474 5.716070175171 6.323852062225 6.942696094513 7.567949771881
8.195070266724 8.823491096497 9.451169013977 10.07479000092 10.68729972839
11.29020023346 11.88059043884 12.45823001862 13.02165985107 13.56984996796
14.10488033295 14.59027004242 14.99071979523 15.34033966064 15.67580986023
15.99320983887 16.29405975342 16.57950019836 16.85206031799 17.11240959167
17.36734008789 17.61694908142 17.86091041565 18.10005950928 18.33072090149
18.56468963623 18.81133079529 19.07951927185 19.38165092468 19.72360992432
20.11817932129 20.5760307312 21.11669921875 21.74204063416 22.46162986755
23.2841796875 24.2242603302 25.27729988098 26.44397926331 27.72604942322
29,12467002869 30.64657020569 32.28844070435 34.02885818481 35.86135864258
37 73593902588 39.61735916138 41.49095153809 43.30263137817 45.06980133057
46.78327941895 48.45798110962 50.11737060547 51.76382064819 53.40560913086
55.04483032227\ 56.68399810791\ 58.32300186157\ 59.96155929565\ 61.59894943237
63.23756027222\ 64.87370300293\ 66.50569915771\ 68.13543701172\ 69.76168823242
71.38390350342 73.0048828125 74.57646942139 76.05072021484 77.49777984619
78.98002624512\ 80.50924682617\ 82.10871124268\ 83.77153778076\ 85.50933837891
87.3165512085 89.19122314453 91.18367767334 93.34076690674 95.5842590332
97.83466339111 100.0925979614 102.3402023315 104.5813980103 106.8121032715
```

```
109.0362014771 111.2537002563 113.464302063 115.6664962769 117.8510971069
120.0173034668 122.0897979736 123.991897583 125.793296814 127.5542984009
129.2700958252 130.9479064941 132.5895996094 134.2008056641 135.7863006592
137.3529052734 138.9105987549 140.4694976807 142.0623016357 143.7104949951
145.4203948975 147.2234954834 149.0912017822 151.0173034668 152.988494873
154.9714050293 156.9658050537 158.966796875 160.975692749 162.9938964844
165.0207061768 167.0563049316 169.0989990234 171.1472930908 173.1994018555
175.2532958984 177.3074951172 179.3601074219 181.4098052979 183.4552001953
185.4949035645 187.5276947021 189.5525970459 191.5682067871 193.5738983154
195.5684051514 197.5513000488 199.521697998 201.4792022705 203.4230957031
205.353302002 207.2691040039 209.1705932617 211.0572967529 212.9291992188
214.7859954834 216.6277008057 218.4541931152 220.2655029297 222.0614013672
223.8421936035 225.6076965332 227.358001709 229.0930938721 230.8132019043
232.5182037354 234.2082977295 235.8836975098 237.5442962646 239.1903991699
240.8220977783 242.4394989014 244.0428009033 245.6320953369 247.2075958252
248.7695007324 250.3179016113 251.8529968262 253.375 254.8840026855 256.3803100586
257.8640136719 259.3352966309 260.7944946289 262.2416992188 263.6771850586
265.1011047363 266.513885498 267.9157104492 269.3067016602 270.6871948242
272.0574951172 273.4177856445 274.7684020996 276.1094055176 277.4411010742
278.7637023926 280.0773010254 281.3821105957 282.6781005859 283.9653930664
285.2441101074 286.5143127441 287.7757873535 289.0288085938 290.2735900879
291.5101013184 292.7326049805 293.9440917969
-50.323841095 -49.1149597168 -47.9222602844 -46.7661399841 -45.6361808777
-44.5303497314 -43.4445114136 -42.3755607605 -41.3185195923 -40.2691307068
-39.2218513489 -38.1714401245 -37.1121406555 -36.0379981995 -34.9433097839
-33.8217391968 -32.6678886414 -31.4753303528 -30.2391700745 -28.9531402588
-27.6131095886 -26.2132701874 -24.7504196167 -23.2195301056 -21.6184597015
-19.943189621 -18.1928005219 -16.3644790649 -14.4586000443 -12.4737100601
-10.4116001129 -8.27224159241 -6.0589389801 -3.773209095 -1.41990602016
.9978619813919 3.473650932312 6.00274515152 8.57713508606 11.19050979614
13.8333902359 16.49790000916 19.17330932617 21.85025978088 24.51712989807
27.16324043274 29.77663040161 32.34558105469 34.85850143433 37.30308151245
39.66875076294 41.94321060181 44.11750030518 46.17988967896 48.12342834473
49.93751907349 51.61740875244 53.15404891968 54.54502868652 55.78324127197
56.86856079102 57.79611968994 58.56792831421 59.18154907227 59.64083862305
59.94588088989 60.10200881958 60.11169052124 59.98122024536 59.71524047852
59.32020187378 58.80234146118 58.16762924194 57.42266845703 56.57426071167
55.62836074829 54.59574127197 53.48376083374 52.30310058594 51.06396102905
49.77191925049 48.44039916992 47.06285858154 45.64717102051 44.1764793396
42.65721893311 41.08510971069 39.48274993896 37.84656143188 36.18825912476
34.51876068115 32.8028793335 31.21283912659 29.93894958496 28.80496025085
27.65452957153 26.59454917908 25.64248085022 24.80192947388 24.05496025085
23.3855304718 22.79327011108 22.23793029785 21.69930076599 21.18925094604
20.68791007996 20.20330047607 19.70314025879 19.19986915588 18.70174980164
18.18674087524\ 17.65155982971\ 17.12174987793\ 16.68255996704\ 16.20453071594
15.55006980896\ 14.88521003723\ 14.40345954895\ 13.86655044556\ 13.06282997131
```

```
12.1978302002 11.43869018555 10.7207698822 10.03003025055 9.330404281616
8.583361625671 7.826665878296 7.10387802124 6.428418159485 5.83202123642
5.251126766205 4.64214515686 3.992216110229 3.223562002182 2.502774953842
2.005120992661 1.524127960205 .8587790131569 .2214149981737 -.194780007005
-.562026977539 -1.026720047 -1.46325004101 -1.77091705799 -2.05539703369
-2.39904999733 -2.75301003456 -3.09670090675 -3.39998102188 -3.63445711136
-3.81166291237 -3.94842600822 -4.06459093094 -4.19012498856 -4.31351900101
-4.43456888199 -4.55537080765 -4.68121480942 -4.81134796143 -4.94567584991
-5.07688713074 -5.19734716415 -5.30842781067 -5.39900112152 -5.47439193726
-5.52696800232 -5.56143283844 -5.58600902557 -5.59401607513 -5.59109020233
-5.57369804382 -5.54319810867 -5.48787784576 -5.39547014236 -5.25642585754
-5.06246900558 -4.8043088913 -4.47533512115 -4.06341505051 -3.56117200851
-2.97211694717 -2.28410696983 -1.57183802128 -0.91391402483 -.245472997427
.5144739747047 1.254127025604 1.87416100502 2.461154937744 3.081291913986
3.712893009186 4.355367183685 5.011203765869 5.677936077118 6.350953102112
7.024732112885 7.699830055237 8.371650695801 9.040287971497 9.693740844727
10.33683013916 10.96922016144 11.58965015411 12.19865989685 12.7896900177
13.35743045807 13.88998985291 14.3784198761 14.82726955414 15.24594020844
15.62996006012 15.98344993591 16.30828094482 16.61532020569 16.90432929993
17.17888069153 17.43658065796 17.66876029968 17.88426017761 18.0758895874
18.26420021057 18.45599937439 18.66851043701 18.92490959167 19.22242927551
19.57217025757 19.98896980286 20.50521087646 21.10894966125 21.80365943909
22.5952205658 23.49422073364 24.49452972412 25.59052085876 26.78940010071
28.09304046631 29.50703048706 31.03475952148 32.68529891968 34.461769104
36.31258010864 38.17824935913 40.04270935059 41.86365890503 43.64876937866
45.38549041748 47.08591842651 48.76874923706 50.43363952637 52.09088897705
53.74156951904 55.38882827759 57.03316116333 58.67518997192 60.31336975098
61.95133972168 63.58203887939 65.20433044434 66.81890106201 68.42362976074
70.01373291016 71.5814666748 73.11881256104 74.62429046631 76.11945343018
77.63096618652 79.17308044434 80.76866912842 82.4128036499 84.11463928223
85.86978912354 87.64980316162 89.54872131348 91.66237640381 93.87391662598
96.07343292236 98.28632354736 100.4981002808 102.7134017944 104.9346008301
107.1622009277 109.3979034424 111.6406021118 113.8898010254 116.1340026855
118.3937988281 120.5537033081 122.4890975952 124.3137969971 126.1235961914
127.887802124 129.6118927002 131.2969970703 132.9441986084 134.5623931885
136.1560058594 137.7402038574 139.3204956055 140.9273071289 142.5821075439
144.2812042236 146.0399017334 147.8482971191 149.7124938965 151.6190032959
153.541305542 155.4826049805 157.4346923828 159.3984069824 161.3728942871
163.3574066162 165.3515014648 167.3536987305 169.3623962402 171.3760070801
173.3925933838 175.4105987549 177.4282989502 179.4445037842 181.4575958252
183.4664001465 185.4696044922 187.4662017822 189.4546966553 191.4346008301
193.4044952393 195.3639984131 197.31199646 199.2483062744 201.1719970703
203.082901001 204.9804992676 206.8645935059 208.7346954346 210.5908050537
212.4326019287 214.2599945068 216.0729064941 217.8712005615 219.6549072266
221.4237976074 223.1781005859 224.9176025391 226.6425018311 228.3527069092
230.0482940674 231.7295074463 233.3961029053 235.0484924316 236.6865997314
```

```
238.3105926514 239.9207000732 241.5169067383 243.0993041992 244.6681976318
246.2236938477 247.7660064697 249.2951049805 250.8112030029 252.3146057129
253.8054046631 255.2837982178 256.7499084473 258.2041015625 259.6463928223
261.0770874023 262.4964904785 263.9046936035 265.3020019531 266.6886901855
268.0650024414 269.4312133789 270.7874145508 272.1340026855 273.4711914062
274.7991027832 276.1180114746 277.4280090332 278.7291870117 280.021697998
281.3055114746 282.5808105469 283.8475952148 285.1058044434 286.3554992676
287.5969848633 288.8294067383 290.0545043945 291.2695007324
-50.2120780945 -49.0101585388 -47.8671607971 -46.7767105103 -45.7115097046
-44.6727104187 -43.6560707092 -42.6580505371 -41.67345047 -40.6975097656
-39.7243690491 -38.7482681274 -37.7630195618 -36.7622299194 -35.7396812439
-34.6887016296 -33.6032791138 -32.4767608643 -31.3035793304 -30.0774002075
-28.7932891846 -27.4455299377 -26.0300807953 -24.5420608521 -22.9784793854
-21.335609436 -19.6116504669 -17.8041706085 -15.9126901627 -13.9362602234
-11.8758001328 -9.73195552826 -7.50717401505 -5.20376396179 -2.82575798035
-.377202987671 2.136245012283 4.708774089813 7.333106040955 10.00168037415
12.70563983917 15.43574047089 18.18169975281 20.93267059326 23.67728042603
26.40328025818 29.09870910645 31.75028038025 34.34605026245 36.87231063843
39.31781005859 41.66905975342 43.91614151001 46.046459198 48.05184936523
49.92126846313 51.64860916138 53.22481155396 54.64603042603 55.90555953979
57.00193023682 57.93104934692 58.69369125366 59.28847885132 59.71828079224
59.98439025879 60.09143829346 60.04317855835 59.8455696106 59.50445175171
59.02653884888 58.41918182373 57.68944168091 56.84529876709 55.89527130127
54.84769821167 53.71295166016 52.50062942505 51.22055053711 49.88381958008
48.49541091919 47.0665512085 45.59135055542 44.07550811768 42.52093887329
40.93050003052 39.30546951294 37.65423965454 35.97967910767 34.29251861572
32.64015960693 31.0557308197 29.62078094482 28.41469955444 27.35383033752
26.33772087097 25.38825035095 24.51646995544 23.7211894989 23.01288986206
22.37612915039 21.79327011108 21.23580932617 20.68504905701 20.14871025085
19.60779953003 19.07282066345 18.53429031372 18.0078792572 17.52125930786
16.98601913452 16.31380081177 15.61376953125 15.00767993927 14.39074039459
13.67971038818 12.97189044952 12.37069034576 11.73143005371 10.9289598465
10.0752696991 9.282826423645 8.515971183777 7.764191150665 7.021695137024
6.265624046326 5.506439208984 4.739418983459 4.026608943939 3.452302932739
2.912885904312 2.325252056122 1.698001027107 1.001384973526 .3484559953213
-.161804005504 -.651843011379 -1.2391680479 -1.79751300812 -2.21194291115
-2.57867908478 -2.98631811142 -3.36306190491 -3.65297198296 -3.9117128849
-4.19837379456 -4.48278188705 -4.75304794312 -4.99858617783 -5.19665193558
-5.36428308487 -5.49974298477 -5.6114192009 -5.7203412056 -5.82737398148
-5.94207000732 -6.06550121307 -6.19413709641 -6.32654619217 -6.46472597122
-6.6016368866 -6.72957897186 -6.84660100937 -6.94551515579 -7.02825307846
-7.08713197708 -7.13309001923 -7.17778587341 -7.20592784882 -7.21303081512
-7.21282577515 -7.22209978104 -7.21126794815 -7.15086507797 -7.03942203522
-6.87488794327 -6.64458322525 -6.33783817291 -5.94672489166 -5.46220111847
-4.88604879379 -4.21585178375 -3.50566196442 -2.8069601059 -2.08420205116
-1.29658401012 -.515956997871 .1904429942369 .8679500222206 1.551825046539
```

```
2.240092039108 2.936880111694 3.644681930542 4.363338947296 5.085841178894
5.810116767883 6.533277988434 7.251747131348 7.964031219482 8.655414581299
9.332439422607 9.999861717224 10.65657043457 11.30525970459 11.9375 12.54841041565
13.13757991791 13.69692993164 14.23132038116 14.74339008331 15.20893955231
15.61063957214 15.97196006775 16.32082939148 16.64636993408 16.94539070129
17.21195983887 17.43725013733 17.628490448 17.78359985352 17.9253692627
18.06901931763 18.23018074036 18.42959022522 18.67572975159 18.98970031738
19.38052940369 19.87252044678 20.45928001404 21.14657020569 21.92684936523
22.79863929749 23.75919914246 24.80714035034 25.94096946716 27.15929985046
28.46150016785 29.83885955811 31.36694908142 33.12720870972 34.99428939819
36.85134124756 38.70252990723 40.51871109009 42.30614852905 44.05401992798
45.77186965942 47.46961975098 49.14900970459 50.81652069092 52.47494888306
54.12741851807 55.77466964722 57.41688919067 59.05414962769 60.68976974487
62.31478881836 63.92733001709 65.52670288086 67.10746002197 68.66837310791
70.20777130127 71.73371124268 73.25196838379 74.77681732178 76.3179473877
77.88082885742 79.48428344727 81.12510681152 82.80886077881 84.53455352783
86.296043396 88.15599822998 90.17373657227 92.27921295166 94.4021987915
96.5486907959 98.7092666626 100.8884963989 103.0868988037 105.306602478
107.5492019653 109.8106002808 112.0865020752 114.3643035889 116.6380996704
118.8273010254 120.8500976562 122.7727966309 124.6533966064 126.4834976196
128.266204834 130.0028076172 131.6959991455 133.3533935547 134.9806060791
136.5915985107 138.1965942383 139.81590271 141.4696044922 143.1526947021
144.8777008057 146.6398925781 148.4494018555 150.2953033447 152.1634063721
154.0523986816 155.9555969238 157.8730010986 159.8025970459 161.7436981201
163.6954956055 165.6564025879 167.625 169.5995025635 171.5782012939 173.5596923828
175.542098999 177.5243988037 179.5048065186 181.4824066162 183.4555969238
185.4234008789 187.3845977783 189.3381958008 191.283203125 193.2187957764
195.1441955566 197.058807373 198.9618988037 200.8531036377 202.7319946289
204.5982971191 206.4514007568 208.2913970947 210.1177978516 211.9304962158
213.7294006348 215.5142974854 217.2852020264 219.0420074463 220.7846069336
222.5131072998 224.2272949219 225.9273071289 227.6132049561 229.2850036621
230.9427032471 232.5863952637 234.2162017822 235.8323059082 237.4346008301
239.0234069824 240.5986938477 242.1607055664 243.7095031738 245.2451934814
246.7680969238 248.2781066895 249.775604248 251.2606964111 252.733505249
254.1943054199 255.6430969238 257.080291748 258.5061035156 259.920501709
261.324005127 262.7167053223 264.0989074707 265.4707946777 266.832611084
268.1846008301 269.5270996094 270.8601989746 272.1842041016 273.499206543
274.8053894043 276.1028137207 277.3916015625 278.6719055176 279.9436035156
281.2067871094 282.4616088867 283.7078857422 284.9460144043 286.1759033203
287.3918151855 288.5967102051
-49.8847503662 -48.7919807434 -47.7189903259 -46.6888008118 -45.6898612976
-44.7199707031 -43.7743797302 -42.8494911194 -41.9395294189 -41.0394706726
-40.1429405212 -39.2437286377 -38.3352203369 -37.4104690552 -36.4629096985
-35.4851989746 -34.4711112976 -33.4132614136 -32.3059692383 -31.1420993805
-29.9167499542 -28.6233501434 -27.2579708099 -25.8148994446 -24.2913398743
-22.6827201843 -20.9875202179 -19.2024993896 -17.327539444 -15.3609104156
```

-13.304019928 -11.1567497253 -8.92213153839 -6.60174608231 -4.20034503937 -1.72125697136 .8289679884911 3.445242881775 6.119186878204 8.843954086304 11.60935974121 14.40682983398 17.22451019287 20.05212974548 22.87656021118 25.6858997345 28.46632003784 31.20459938049 33.88697052002 36.49935913086 39.02896118164 41.46147918701 43.78583145142 45.98820114136 48.05981826782 49,98804092407 51.76673126221 53.3850402832 54.83961105347 56.12199020386 57.23154067993 58.16263961792 58.91717910767 59.49258041382 59.89294052124 60.11874008179 60.17586898804 60.06769180298 59.80146026611 59.382949829158.82038116455 58.12134933472 57.29486083984 56.34946060181 55.29565811157 54.14287948608 52.90238952637 51.58509063721 50.20038986206 48.76174926758 47.27188110352 45.74589157104 44.177318573 42.57667160034 40.94470977783 39.29204940796 37.62115097046 35.94379043579 34.26704025269 32.59339904785 31.0066204071 29.59695053101 28.3358001709 27.17937088013 26.14530944824 25.20015907288 24.33171081543 23.52098083496 22.770570755 22.08477020264 21.45306968689 20.85676002502 20.28680992126 19.71670913696 19.13368988037 18.51667022705 17.88939094543 17.2767906189 16.6800403595 16.15489959717 15.55564022064 14.73608970642 13.86233997345 13.08378982544 12.32349967957 11.56857013702 10.82390975952 10.09002971649 9.344882965088 8.570454597473 7.777188777924 7.00035905838 6.223501205444 5.445881843567 4.682409763336 3.927939891815 3.180903911591 2.395104885101 1.669929027557 1.134433031082 .6462789773941 9.74140018e-02 -.470295011997 -1.05778896809 -1.62879598141 -2.16237401962 -2.67088103294 -3.16558694839 -3.62795710564 -4.03888893127 -4.41013097763 -4.75357103348 -5.06309080124 -5.33919811249 -5.58893680573 -5.83209276199 -6.06018400192 -6.27307796478 -6.46808099747 -6.63310718536 -6.77880096436 -6.90374708176 -7.01275682449 -7.12000083923 -7.22711706161-7.34687185287 -7.47636890411 -7.61235713959 -7.75595283508 -7.90582418442 -8.05481624603 -8.19530296326 -8.32343387604 -8.43303012848 -8.52333259583 -8.58369636536 -8.63657569885 -8.70467376709 -8.7535610199 -8.77941799164 -8.81115913391 -8.85953807831 -8.89835071564 -8.87665843964 -8.79327583313 -8.66438770294 -8.47099304199 -8.19643878937 -7.8341050148 -7.38291120529 -6.83911705017 -6.21178388596 -5.52422809601 -4.7862071991 -4.01231718063-3.20294594765 -2.38494992256 -1.58408999443 -.800585985184 -3.8256001e-02.7160779833794 1.476078987122 2.237412929535 3.005527019501 3.779476881027 4.559578895569 5.342194080353 6.106599807739 6.855741024017 7.5768427848828.279035568237 8.975481033325 9.662983894348 10.34735012054 11.02103996277 11.67846012115 12.32157039642 12.94458007812 13.54909992218 14.14342021942 14.68787002563 15.14476966858 15.55410003662 15.95919036865 16.33160018921 16.66312026978 16.94602966309 17.1680393219 17.34091949463 17.45586967468 17.54884910583 17.63582992554 17.73868942261 17.87711906433 18.06896018982 18.35585021973 18.72720909119 19.20899009705 19.79120063782 20.48534965515 21.27243995667 22.13389015198 23.07316017151 24.08827972412 25.1736907959 26.32158088684 27.54042053223 28.79483032227 30.21439933777 31.94804954529 33.80978012085 35.63673019409 37.46308135986 39.26111984253 41.03644943237 42.78498840332 44.50933837891 46.21768951416 47.90679931641 49.58235931396 51.24562072754 52.89875030518 54.54364013672 56.18106842041 57.81200027466 59.44218063354 61.0636100769 62.67293930054 64.25826263428 65.81273651123

```
67.3441619873 68.86517333984 70.38701629639 71.92038726807 73.46954345703
75.04025268555 76.6321105957 78.25441741943 79.90367126465 81.58113098145
83.29920959473 85.06304168701 86.89546203613 88.80419158936 90.78015136719
92.80235290527 94.86755371094 96.96576690674 99.09750366211 101.2651977539
103.4675979614 105.7089996338 107.9793014526 110.2698974609 112.5581970215
114.8205032349 117.0246963501 119.1425018311 121.1802978516 123.150100708
125.0551986694\ 126.9057998657\ 128.7028961182\ 130.4492950439\ 132.153793335
133.8186035156 135.4608001709 137.088104248 138.717300415 140.3641967773
142.0296020508 143.7279052734 145.454498291 147.2174072266 149.0104980469
150.8267059326 152.6656036377 154.5200042725 156.3910064697 158.2752990723
160.1728057861 162.0818939209 164.0014038086 165.9295043945 167.8648071289
169.8054962158 171.7503051758 173.6974029541 175.6454925537 177.5932006836
179.5393981934 181.4824981689 183.4216003418 185.3551025391 187.2823028564
189.2019958496 191.1136016846 193.0158996582 194.9085998535 196.790802002
198.6620941162 200.5220031738 202.3701019287 204.2059936523 206.0294036865
207.8401031494 209.6378936768 211.4223937988 213.1936950684 214.9515075684
216.6958007812 218.4264984131 220.1434936523 221.8468017578 223.5363006592
225.212097168 226.874206543 228.5225982666 230.1573944092 231.7785949707
233.3863983154 234.9806976318 236.5617980957 238.129699707 239.6844940186
241.2263031006 242.7552947998 244.271697998 245.7754058838 247.2667999268
248.7458953857 250.2129974365 251.6681060791 253.1114959717 254.5433044434
255.9638977051 257.3732910156 258.7717895508 260.1596984863 261.537109375
262.9043884277 264.2616882324 265.6093139648 266.9475097656 268.2763977051
269.5961914062 270.9071960449 272.2094116211 273.5028991699 274.787902832
276.0643005371 277.3323974609 278.5918884277 279.8431091309 281.0857849121
282.3203125 283.5458068848 284.7640075684 285.9719848633
-49.5697288513 -48.4791717529 -47.4565887451 -46.4955711365 -45.5645103455
-44.6651191711 -43.7925300598 -42.9426689148 -42.1095504761 -41.2875900269
-40.4700698853 -39.6502189636 -38.8209915161 -37.9749183655 -37.1049194336
-36.2032394409 -35.2630500793 -34.2766609192 -33.2377204895 -32.1389503479
-30.9747009277 -29.7383708954 -28.4252490997 -27.0297203064 -25.5481891632
-23.9762802124 -22.3116493225 -20.551410675 -18.6945991516 -16.7399597168
-14.6880502701 -12.5393295288 -10.2960195541 -7.96039390564 -5.53637886047
-3.02817201614 -.441471993923 2.21758389473 4.941451072693 7.722045898438
10.54996013641 13.4151802063 16.30651092529 19.21204948425 22.11907958984
25.0139503479 27.88294029236 30.71097946167 33.48406982422 36.18635940552
38.80440139771 41.32236099243 43.72819900513 46.00690078735 48.14846038818
50.13953018188 51.97253036499 53.6364402771 55.12641143799 56.43428039551
57.55807113647 58.49285125732 59.23937988281 59.79610824585 60.16627883911
60.35161972046 60.35747909546 60.18854904175 59.85190963745 59.35474014282
58.7054901123 57.91318130493 56.98752975464 55.93881988525 54.77820968628
53.51720809937 52.1675491333 50.74200057983 49.25094985962 47.70837020874
46.11978149414 44.49822998047 42.84397888184 41.16558074951 39.46929168701
37.76382064819 36.06428909302 34.38191986084 32.73283004761 31.13530921936
29.65295982361 28.34341049194 27.16589927673 26.08760070801 25.10463905334
24.21343994141 23.39727020264 22.62623977661 21.89845085144 21.21120071411
```

```
20.55843925476 19.92778015137 19.32555961609 18.75245094299 18.12895965576
17.3651599884 16.57267951965 15.86472034454 15.172539711 14.46181964874
13.68146038055 12.78343963623 11.84743976593 10.96743011475 10.120470047
9.29817199707 8.492639541626 7.687317848206 6.897396087646 6.125411987305
5.371005058289 4.642796039581 3.896346092224 3.099795103073 2.322120904922
1.612663984299 .9272500276566 0.214978992939 -.448870003223 -.988753020763
-1.48245799541 -2.00008010864 -2.51630496979 -3.03291606903 -3.54649591446
-4.04449510574 -4.51822280884 -4.95714378357 -5.36282300949 -5.7381310463
-6.08159208298 -6.38361501694 -6.65160989761 -6.89453601837 -7.11663198471
-7.32047080994 -7.50279998779 -7.67087984085 -7.8256611824 -7.96246576309
-8.08877658844 -8.20353984833 -8.31222057343 -8.42298984528 -8.53888034821
-8.66867542267 -8.80949115753 -8.95815753937 -9.1169834137 -9.28541755676
-9.45189762115 -9.60440444946 -9.74296283722 -9.86894798279 -9.96942234039
-10.0255203247 -10.0824203491 -10.1670303345 -10.2333202362 -10.2862195969
-10.3568096161 -10.451880455 -10.5443296432 -10.5713701248 -10.5238599777
-10.4327402115 -10.2853002548 -10.0487003326 -9.72480201721 -9.31706809998
-8.81571578979 -8.22692775726 -7.55787992477 -6.80362606049 -5.99259614944
-5.14300680161 -4.267100811 -3.39629507065 -2.5313770771 -1.68734097481
-.855561971664 -2.0977000e-02 .8031370043755 1.60476899147 2.415241956711
3.275198936462 4.137646198273 4.946096897125 5.721985816956 6.464139938354
7.182998180389 7.900556087494 8.615180015564 9.331914901733 10.04463005066
10.74726963043 11.44009017944 12.11721992493 12.77847957611 13.42173957825
14.02103996277 14.55243015289 15.04086017609 15.51782035828 15.95285987854
16.32669067383 16.63202095032 16.85983085632 17.01559066772 17.08931922913
17.12281036377 17.13869094849 17.16924095154 17.25075912476 17.40023040771
17.6578502655 18.01759910583 18.50375938416 19.10205078125 19.81274032593
20.61791992188 21.49587059021 22.43901062012 23.43428039551 24.48563957214
25.5941696167 26.7689704895 28.01003074646 29.40156936646 31.03265953064
32.78588104248 34.55057907104 36.32796096802 38.09255981445 39.84774017334
41.58496856689 43.30794906616 45.01844024658 46.71260070801 48.39168930054
50.05633926392 51.70370864868 53.33951187134 54.96532058716 56.58430099487
58.20428085327 59.82357025146 61.4471282959 63.03643035889 64.55137634277
66.04078674316 67.5475769043 69.07266998291 70.62420654297 72.2015914917
73.80806732178 75.43737792969 77.0888671875 78.75649261475 80.43450164795
82.14140319824 83.88298797607 85.66139221191 87.48317718506 89.34873199463
91.26567840576 93.23848724365 95.26315307617 97.33743286133 99.46253204346
101.6380004883 103.8686981201 106.1399993896 108.4373016357 110.7352981567
113.0102996826 115.251701355 117.4334030151 119.5569000244 121.6116027832
123.5972976685 125.5232009888 127.3891983032 129.1959075928 130.9512023926
132.6585998535 134.3318939209 135.9808959961 137.6183013916 139.2604980469
140.9107971191 142.5838012695 144.2778015137 146.0003051758 147.7472991943
149.5175018311 151.3092041016 153.1181030273 154.9438934326 156.7843933105
158.6387023926 160.5055999756 162.3836975098 164.2716064453 166.1678009033
168,070602417 169,978805542 171,8905029297 173,8047943115 175,7198028564
177.6345977783 179.5476074219 181.4577026367 183.3636016846 185.2644042969
187.1587982178 189.0460968018 190.9253997803 192.796005249 194.6569976807
```

```
196.5083007812 198.3489074707 200.1786956787 201.9971008301 203.8038024902
205.5984954834 207.3809967041 209.1510009766 210.9082946777 212.6528015137
214.3843994141 216.1027984619 217.8081054688 219.5001068115 221.178894043
222.8442993164 224.4965057373 226.1352996826 227.7608947754 229.3733062744
230.9725952148 232.5587005615 234.1318054199 235.6920013428 237.2393951416
238.7740020752 240.2960968018 241.8056945801 243.3029022217 244.787902832
246.2608947754 247.7218933105 249.1712036133 250.6089019775 252.0352020264
253.450302124 254.8544006348 256.2478942871 257.6307067871 259.0032958984
260.3656921387 261.7184143066 263.0614929199 264.395111084 265.7196044922
267.0351867676 268.3418884277 269.6398925781 270.9294128418 272.2103881836
273.4829101562 274.7471008301 276.0028991699 277.250213623 278.4891967773
279.7200927734 280.9428100586 282.1514892578 283.349395752
-49.0069503784 -48.0344810486 -47.0857810974 -46.1868400574 -45.3248901367
-44.4976005554 -43.6995697021 -42.9266395569 -42.1722297668 -41.430480957
-40.6940994263 -39.9558792114 -39.2082595825 -38.4432106018 -37.6532402039
-36.8299407959 -35.9661903381 -35.0535697937 -34.0855712891 -33.0541191101
-31.9535007477 -30.7763690948 -29.5180091858 -28.1720504761 -26.7349891663
-25.2017307281 -23.5701007843 -21.8365192413 -20.0002708435 -18.0594291687
-16.0148792267 -13.8664598465 -11.6167802811 -9.26752853394 -6.82313394547
-4.28715801239 -1.66600394249 1.034890055656 3.80703496933 6.643112182617
9.532468795776 12.46588993073 15.4305896759 18.41543960571 21.40578079224
24.38861083984 27.34794044495 30.26910972595 33.13574981689 35.93196105957
38.6421585083 41.24987030029 43.74140930176 46.10055923462 48.31636810303
50.3737487793 52.26499938965 53.97705078125 55.50559997559 56.84051895142
57.9807510376 58.91984176636 59.65961074829 60.19752883911 60.53796005249
60.68212890625 60.6365814209 60.40578842163 59.99821090698 59.42097091675
58.68418121338 57.7968711853 56.77077102661 55.61626052856 54.34666061401
52.97372055054 51.51139068604 49.97357177734 48.37213134766 46.7239112854
45.03461074829 43.32202911377 41.58589935303 39.84096908569 38.09048080444
36.34693908691 34.62656021118 32.94739151001 31.34675979614 29.85157012939
28.48521995544 27.25252914429 26.13706970215 25.11852073669 24.18928909302
23.33661079407 22.54726982117 21.791929245 21.0674495697 20.35747909546
19,66484069824 18.9727306366 18.29357910156 17.66194915771 16.9531993866
16.02647972107 15.05731010437 14.24339008331 13.42498970032 12.50654029846
11.54578018188 10.59568977356 9.644585609436 8.716147422791 7.812148094177
6.942272186279 6.088864803314 5.233092784882 4.412504196167 3.640048980713
2.92077088356 2.252808094025 1.572865962982 .7970860004425 3.17250006e-02
-.621991991997 -1.23513996601 -1.85591602325 -2.44681596756 -2.98880290985
-3,49663209915 -3,98706507683 -4,45974302292 -4,92163276672 -5,37586593628
-5.82220888138 -6.2464928627 -6.63487005234 -6.99341201782 -7.32982587814
-7.63556003571 -7.89966392517 -8.1319026947 -8.34203338623 -8.52901935577
-8.69484806061 -8.84054660797 -8.97391986847 -9.09621429443 -9.20768737793
-9.31511974335 -9.42008113861 -9.52857303619 -9.6483631134 -9.77838611603
-9.9255695343 -10.0842199326 -10.2486600876 -10.4254302979 -10.6113796234
-10.7927999496 -10.955160141 -11.1100301743 -11.258310318 -11.3748102188
-11.4450397491 -11.4813098907 -11.5608901978 -11.6629400253 -11.7929801941
```

```
-11.9579801559 -12.0557603836 -12.1486501694 -12.204079628 -12.2011499405
-12.171380043 -12.0539503098 -11.843460083 -11.549539566 -11.1893796921
-10.7506904602 -10.2224597931 -9.5834236145 -8.8192358017 -7.96797895432
-7.0704407692 -6.14492893219 -5.21591901779 -4.28861618042 -3.37162590027
-2.46459197998 -1.5548479557 -.661929011345 .1836899966002 1.045711994171
1.996711015701 2.932910919189 3.769474983215 4.55126285553 5.301164150238
6.034758090973 6.774045944214 7.516147136688 8.265669822693 9.017102241516
9.762926101685 10.50189971924 11.22560024261 11.93103027344 12.60962963104
13.25463962555 13.86260986328 14.43513965607 14.99180030823 15.4934797287
15.91917037964 16.25785064697 16.50366020203 16.65386962891 16.68325996399
16.65760040283 16.58573913574 16.53340911865 16.55205917358 16.64706039429
16.88441085815 17.24020957947 17.75329971313 18.39386940002 19.14151000977
19.98310089111 20.88998031616 21.85189056396 22.84000015259 23.87405967712
24.9591293335 26.11898994446 27.37784957886 28.75625038147 30.27215957642
31.88991928101 33.5669708252 35.28239059448 37.00231933594 38.72639083862
40.44303894043 42.15422058105 43.85984039307 45.55543899536 47.23949813843
48.90261077881 50.53942871094 52.15737915039 53.76583099365 55.37010955811
56.97732925415 58.5864982605 60.21572113037 61.80641937256 63.28905105591
64.74883270264 66.2522277832 67.78562164307 69.35899353027 70.96797180176
72.6134262085 74.2854385376 75.9751663208 77.67008972168 79.35735321045
81.05336761475 82.75750732422 84.47592926025 86.2095489502 87.97158050537
89.78118133545 91.6524887085 93.59230804443 95.59916687012 97.67897033691
99.82499694824 102.0407028198 104.3082962036 106.6044006348 108.9110031128
111.2050018311 113.4786987305 115.7151031494 117.9055023193 120.0386962891
122.1072998047 124.1169967651 126.0589981079 127.9319000244 129.7442932129
131.4954071045 133.2017059326 134.8690948486 136.5124053955 138.1493988037
139.7852020264 141.43699646 143.1029052734 144.7910003662 146.499206543
148.2281036377 149.9768981934 151.742401123 153.5252990723 155.3226928711
157.1349945068 158.9602050781 160.7976989746 162.6457977295 164.5034942627
166.3688964844 168.2409057617 170.1177062988 171.9983062744 173.8809967041
175.7646942139 177.6477966309 179.529296875 181.4075927734 183.2819976807
185.1510925293 187.0142974854 188.8704071045 190.7189025879 192.558807373
194.3898010254 196.2111968994 198.0225067139 199.8231964111 201.6130981445
203.3916931152 205.1587982178 206.9140014648 208.6571960449 210.3881072998
212.1067047119 213.8126983643 215.5059967041 217.1865997314 218.8544006348
220.5092926025 222.1513061523 223.7803039551 225.3964996338 226.9998016357
228.5903015137 230.1679992676 231.7328948975 233.2852020264 234.8249053955
236.3522033691 237.8670959473 239.3697052002 240.8601989746 242,3385925293
243.8052062988 245.2599945068 246.7032928467 248.1351013184 249.5556945801
250.9651947021 252.3639068604 253.7519989014 255.129699707 256.4971008301
257.8547058105 259.2025146484 260.540802002 261.8698120117 263.1897888184
264.5008850098 265.8031921387 267.0969848633 268.3822021484 269.6590881348
270.9276123047 272.187713623 273.4395141602 274.683013916 275.9180908203
277.1452026367 278.3631896973 279.574005127 280.7746887207
-48.4562911987 -47.4800186157 -46.5816688538 -45.7548904419 -44.9633789062
-44.2094497681 -43.4875984192 -42.793170929 -42.1193504333 -41.4596595764
```

```
-40.8064613342 -40.1519393921 -39.488079071 -38.8062782288 -38.0985412598
-37.3559608459 -36.5708389282 -35.7344017029 -34.8394699097 -33.8777694702
-32.8428993225 -31.7273902893 -30.5258407593 -29.2318897247 -27.8413200378
-26.3491802216 -24.7525691986 -23.048160553 -21.234500885 -19.3100204468
-17.2748908997 -15.1293897629 -12.8753795624 -10.5151195526 -8.05224514008
-5.49105215073 -2.8370718956 -9.6665002e-02 2.722599029541 5.612260818481
8.562595367432 11.56297969818 14.60149002075 17.66531944275 20.74045944214
23.81195068359 26.86417961121 29.88031959534 32.84395980835 35.73699951172
38.54333114624 41.24448013306 43.82580184937 46.26947021484 48.56324005127
50.69097137451 52.64345169067 54.40721893311 55.97645950317 57.34122085571
58.49911880493 59.44438934326 60.1778717041 60.69804000854 61.00859069824
61.11201858521 61.01445007324 60.72177124023 60.24224853516 59.58452987671
58.75870132446 57.77547836304 56.64669036865 55.38465881348 54.00297164917
52.5154914856 50.9372215271 49.28401947021 47.57046890259 45.81457901001
44.02685928345 42.22533035278 40.41527938843 38.61093139648 36.81851959229
35.04936981201 33.31576919556 31.6229095459 30.04634094238 28.65649986267
27.40589904785 26.25918006897 25.20614051819 24.23925018311 23.34848022461
22.51996040344 21.73842048645 20.98022079468 20.2340297699 19.48336982727
18.72373008728 17.94013977051 17.13372993469 16.29530906677 15.37722015381
14.33594989777 13.26828956604 12.30405044556 11.34022045135 10.32143974304
9.294677734375 8.286684036255 7.308064937592 6.358742237091 5.435153961182
4.561674118042 3.694524049759 2.786046981812 1.91914498806 1.145925045013
.4626370072365 -.127627000213 -.714950978756 -1.39520800114 -2.08024907112
-2.70096802711 -3.2830529213 -3.85275006294 -4.40348100662 -4.92171478271
-5.4131731987 -5.8736448288 -6.30533790588 -6.72110414505 -7.12422180176
-7.51703119278 -7.88894891739 -8.2299156189 -8.54521942139 -8.83921909332
-9.10567569733 -9.33465480804 -9.53393268585 -9.7087726593 -9.8606338501
-9.99050331116 -10.102930069 -10.2037696838 -10.2969903946 -10.3858699799
-10.4771699905 -10.5756101608 -10.6871404648 -10.8167200089 -10.9635601044
-11.1330795288 -11.3138303757 -11.4981403351 -11.6937599182 -11.8905200958
-12.0773096085 -12.2514896393 -12.430270195 -12.6194496155 -12.7802600861
-12.8779296875 -12.9035997391 -12.8698797226 -12.9265699387 -13.3071804047
-13.6982603073 -13.6830596924 -13.6277599335 -13.7609500885 -13.8712501526
-13.8910303116 -13.7981796265 -13.5589704514 -13.2533502579 -12.9522895813
-12.6046800613 -12.1798601151 -11.6069698334 -10.8079595566 -9.88906478882
-8.94785022736 -7.98229789734 -7.01194190979 -6.03603315353 -5.06259584427
-4.09082984924 -3.12083792686 -2.16111898422 -1.22385501862 -.262053996325
.7800769805908\ 1.774569988251\ 2.59334397316\ 3.33700799942\ 4.083306789398
4.830725193024 5.594079971313 6.367218971252 7.150584220886 7.939153194427
8.7253074646 9.505135536194 10.27103996277 11.01762008667 11.73668003082
12.43167972565 13.10144042969 13.74561977386 14.36962985992 14.93478965759
15.41652965546 15.79913043976 16.075050354 16.22477912903 16.21410942078
16.12001991272 15.9692697525 15.83559989929 15.77733039856 15.81272029877
16.02072906494 16.38352012634 16.94301986694 17.65434074402 18.47135925293
19.37348937988 20.31793022156 21.30172920227 22.30743026733 23.34560966492
24.41634941101 25.55624008179 26.79409980774 28.12377929688 29.56315040588
```

```
31.08453941345 32.67702102661 34.32312011719 35.98775100708 37.6689491272
39.35419082642 41.04470825195 42.73731994629 44.43106079102 46.12726974487
47.79626083374 49.40739059448 50.99254989624 52.57949829102 54.16603851318
55,75524139404 57,3447303772 58,93774032593 60,49715042114 61,98250961304
63.45574951172 64.96555328369 66.51332092285 68.11656951904 69.76349639893
71.45346832275 73.17401885986 74.9080581665 76.6339263916 78.33766174316
80.02504730225 81.68446350098 83.33213806152 84.97503662109 86.62893676758
88.32568359375 90.08975982666 91.93675994873 93.86923217773 95.90588378906
98.0267791748 100.2279968262 102.4922027588 104.7865982056 107.0986022949
109,408203125 111.7101974487 113.9907989502 116.2406997681 118.4458999634
120.5971984863 122.6903991699 124.7127990723 126.6541976929 128.5247039795
130.3238983154 132.0641021729 133.7489929199 135.3959960938 137.0281066895
138.6513977051 140.283493042 141.9244995117 143.5825958252 145.2566986084
146.949005127 148.6585998535 150.3845977783 152.1264953613 153.8834991455
155.6549987793 157.4402008057 159.2380981445 161.0476074219 162.867401123
164.6961975098 166.532699585 168.3753967285 170.2229003906 172.0736999512
173.9266967773 175.7803039551 177.6334075928 179.4846038818 181.3327941895
183.1768951416 185.0160980225 186.849105835 188.6755981445 190.4944000244
192,3052978516 194,1072998047 195,900100708 197,6831970215 199,4561004639
201.2185058594 202.9700012207 204.7102966309 206.4391937256 208.1564941406
209.8618927002 211.5552978516 213.2366027832 214.9055938721 216.5621948242
218.2062988281 219.8379974365 221.4570007324 223.0635986328 224.6575927734
226.2391052246 227.8081970215 229.3647003174 230.9089050293 232.4407958984
233.9604034424 235.4680023193 236.963394165 238.4470062256 239.9187011719
241.378692627 242.8271026611 244.2642059326 245.6898956299 247.104598999
248.5084075928 249.9015045166 251.2841033936 252.6564025879 254.0186004639
255.3710021973 256.7138977051 258.0473022461 259.3714904785 260.6867980957
261.9931945801 263.2909851074 264.5804138184 265.8612976074 267.1337890625
268.3981018066 269.6541137695 270.9018859863 272.1412963867 273.3724060059
274.5956115723 275.8106079102 277.0115966797 278.2019958496
-47.6223907471 -46.7731018066 -45.9520606995 -45.1885108948 -44.4683303833
-43.7890396118 -43.144569397 -42.5301704407 -41.9384002686 -41.3624801636
-40.7941703796 -40.2251586914 -39.646938324 -39.0502891541 -38.4267807007
-37.7668304443 -37.0624198914 -36.3040504456 -35.4843406677 -34.5942687988
-33.6273193359 -32.5753097534 -31.432800293 -30.192779541 -28.8510398865
-27.4020309448 -25.8429203033 -24.1698493958 -22.3814601898 -20.475730896
-18.4529209137 -16.3129291534 -14.0577497482 -11.6892299652 -9.2112531662
-6.62762403488 -3.94428396225 -1.16699504852 1.696020007133 4.637050151825
7.645349025726 10.71119976044 13.82118034363 16.96349906921 20.12208938599
23.28306007385 26.42812919617 29.54147911072 32.60358047485 35.59693145752
38.50233078003 41.30113983154 43.97626113892 46.50870895386 48.88486099243
51,0864982605 53.10429000854 54.92227935791 56.53538131714 57.93141174316
59.10913085938 60.06130981445 60.78982925415 61.29259872437 61.57418060303
61.63706970215 61.48825073242 61.13376998901 60.58298873901 59.84453964233
58.93006896973 57.84997940063 56.61819076538 55.24637985229 53.75096130371
52,14509963989 50,44750976562 48,67419052124 46,84403991699 44,97748947144
```

```
43.0881690979 41.2001991272 39.3176612854 37.46207046509 35.63611984253
33.85401916504 32.12594985962 30.43807029724 28.88998031616 27.58513069153
26.42976951599 25.34662055969 24.34848022461 23.42288970947 22.55822944641
21.73567008972 20.9445400238 20.15825080872 19.37239074707 18.56221961975
17.71063041687 16.80755996704 15.81914043427 14.71909999847 13.55764007568
12.40310001373 11.24876022339 10.15338039398 9.072558403015 8.010432243347
6.965710163116 5.928624153137 4.925282001495 3.960206985474 3.046725034714
2.200597047806 1.364948987961 .4469839930534 -.434495985508 -1.19699299335
-1.85576200485 -2.39310503006 -2.90223693848 -3.48405694962 -4.07990503311
-4.666451931 -5.23561286926 -5.77535915375 -6.29420518875 -6.78463315964
-7.24671697617 -7.67281198502 -8.06877613068 -8.44315910339 -8.79836654663
-9.13805198669 -9.4565076828 -9.75389099121 -10.0289697647 -10.2820196152
-10.5100002289 -10.7059698105 -10.8732004166 -11.0145196915 -11.1321601868
-11.2289400101 -11.3105096817 -11.3824996948 -11.4502401352 -11.5196695328
-11.5980796814 -11.6926202774 -11.8063201904 -11.9442901611 -12.109459877
-12.3050003052 -12.5183897018 -12.7311601639 -12.9375495911 -13.1260299683
-13.3161697388 -13.5172796249 -13.7116098404 -13.9030895233 -14.0682497025
-14.1850500107 -14.2707901001 -14.2024803162 -14.3230304718 -15.0541801453
-15.6684799194 -15.4790401459 -15.1279497147 -15.2196998596 -15.3892498016
-15.4282302856 -15.3689804077 -15.1245298386 -14.8227396011 -14.5840597153
-14.3119697571 -13.9746704102 -13.4699401855 -12.6606502533 -11.7075796127
-10.7534799576 - 9.76992416382 - 8.77260017395 - 7.7644739151 - 6.7459731102
-5.72319602966 -4.70147323608 -3.67743611336 -2.64414310455 -1.59606897831
-0.48777499795. 5429469943047 1.343938946724 2.062959909439 2.817212104797
3.58372092247 4.37429523468 5.182590007782 6.000820159912 6.824965953827
7.647311210632 8.4640417099 9.26641368866 10.05086994171 10.80920028687
11.54883956909 12.27517032623 12.97879981995 13.66343021393 14.28962039948
14.83796024323 15.28005027771 15.61445999146 15.78917980194 15.75319004059
15.60449028015 15.34158039093 15.09342956543 14.92885971069 14.87567996979
15.07909011841 15.48134040833 16.12068939209 16.93705940247 17.83735084534
18.81064033508 19.79673957825 20.80709075928 21.83485984802 22.88282012939
23.94422912598 25.05810928345 26.25728988647 27.53360939026 28.90151977539
30.34465026855 31.85988998413 33.43136978149 35.03343963623 36.66463088989
38.31156158447 39.97460174561 41.64738082886 43.32823944092 45.02605056763
46.69435882568 48.28184890747 49.8394317627 51.41051864624 52.98051834106
54.55192947388 56.11637878418 57.66595077515 59.19422912598 60.69227981567
62.18701171875 63.70127105713 65.26418304443 66.89962005615 68.59339904785
70.32837677002 72.08995056152 73.8610534668 75.62393188477 77.35970306396
79.04135131836 80.65014648438 82.21111297607 83.76133728027 85.32012176514
86.91580963135 88.57067871094 90.30750274658 92.16162872314 94.15783691406
96.26973724365 98.46115875244 100.7126998901 102.9960021973 105.3032989502
107.6200027466 109.9401016235 112.2539978027 114.5505981445 116.8214035034
119.0491027832 121.2306976318 123.3379974365 125.356300354 127.2923965454
129.1374969482 130.908996582 132.608001709 134.2557983398 135.8840942383
137.4971008301 139.1136932373 140.7348937988 142.3681030273 144.0139007568
145.6737976074 147.3486938477 149.0377960205 150.7420043945 152.4604034424
```

```
154.1932067871 155.9398040771 157.6997070312 159.4718017578 161.2550964355
163.0484008789 164.8504943848 166.6596984863 168.4750976562 170.2947998047
172.1177978516 173.9423980713 175.7677001953 177.5919952393 179.4145965576
181.2339935303 183.0493927002 184.8596954346 186.6643066406 188.4622039795
190.2530059814 192.0357971191 193.8101959229 195.5756072998 197.3316040039
199.0776977539 200.8137054443 202.5390014648 204.2536010742 205.9571075439
207.6493988037 209.3300018311 210.9990997314 212.6562957764 214.3016052246
215.9347991943 217.5559997559 219.1649017334 220.7617034912 222.346206665
223.9185943604 225.478805542 227.0267944336 228.5626983643 230.0865936279
231.5984954834 233.0984039307 234.5865936279 236.06300354 237.5278015137
238.9810028076 240.4228973389 241.8536071777 243.2731018066 244.6817016602
246.0796051025 247.4669036865 248.8439025879 250.2106933594 251.5675048828
252.9147033691 254.2523040771 255.5807037354 256.8999938965 258.2103881836
259.5120849609 260.8052062988 262.0899963379 263.366394043 264.6346130371
265.8945007324 267.1462097168 268.3897094727 269.625 270.8521118164 272.071105957
273.2811889648 274.4841918945 275.6770935059
-46.7999801636 -45.9396286011 -45.1680412292 -44.4790306091 -43.8311500549
-43.2273788452 -42.661529541 -42.1283111572 -41.6200294495 -41.1292800903
-40.6474304199 -40.1655502319 -39.6746406555 -39.1648788452 -38.6273002625
-38.0518302917 -37.4298591614 -36.7514801025 -36.0087203979 -35.1922798157
-34.2950210571 -33.3086090088 -32.2270011902 -31.0431404114 -29.7522392273
-28.3487892151 -26.829410553 -25.1903591156 -23.4297504425 -21.5457706451
-19.5381202698 -17.406999588 -15.1537704468 -12.7806901932 -10.2909297943
-7.68883323669 -4.97949981689 -2.16939711571 .7342169880867 3.722687959671
6.786336898804 9.914191246033 13.09391975403 16.31208992004 19.55364990234
22.80262947083 26.0415802002 29.25214004517 32.41521072388 35.51052856445
38.51865005493 41.41823959351 44.1912689209 46.81652069092 49.27891159058
51.55867004395 53.64479064941 55.52069091797 57.17971038818 58.60982131958
59.80860137939 60.76961135864 61.49396896362 61.98069000244 62.23392105103
62.2574005127 62.05786895752 61.64265823364 61.02090072632 60,20264816284
59.19915008545 58.02256011963 56.68621826172 55.20389938354 53.59162902832
51.86502075195 50.04368972778 48.14638137817 46.19552993774 44.21448898315
42.22282028198 40.24673843384 38.29539871216 36.39120864868 34.54029083252
32.75479888916 31.04669952393 29.42148017883 27.9408493042 26.66859054565
25,53980064392 24,49868965149 23,53626060486 22,63721084595 21,78303909302
20.94975090027 20.1265296936 19.29283905029 18.44499969482 17.56615066528
16.61141014099 15.53903961182 14.33397960663 12.99186992645 11.61995983124
10.31186008453 9.052492141724 7.870000839233 6.734211921692 5.653470039368
4.611205101013 3.563549041748 2.544137001038 1.568135023117 .6716870069504
-.103476002812 -.853151023388 -1.67850196362 -2.48591899872 -3.21033191681
-3.85024309158 -4.39787578583 -4.90898799896 -5.45373678207 -6.00705480576
-6.55815076828 -7.10061597824 -7.61810588837 -8.11162853241 -8.5772857666
-9.01075839996 -9.40640735626 -9.76858139038 -10.099240303 -10.4066200256
-10.6964702606 -10.9659900665 -11.2221298218 -11.4601297379 -11.6760702133
-11.8696603775 -12.0342597961 -12.1709699631 -12.2814702988 -12.368519783
-12.4336996078 -12.4857997894 -12.5299596786 -12.5737695694 -12.6266498566
```

```
-12.6953697205 -12.7873897552 -12.9026498795 -13.0415802002 -13.2185697556
-13.4507398605 -13.7089300156 -13.9651699066 -14.185839653 -14.3200101852
-14.4753904343 -14.763999939 -15.0141096115 -15.0534095764 -15.0828800201
-15.2766199112 -15.5450296402 -15.7771396637 -16.2864398956 -17.4477405548
-18.2789993286 -17.7712898254 -16.9419708252 -16.6934604645 -16.660779953
-16.650390625 -16.6112499237 -16.4465808868 -16.234670639 -16.0327091217
-15.7891798019 -15.4690599442 -14.9872703552 -14.2536001205 -13.3737201691
-12.4514102936 -11.4827098846 -10.4809103012 -9.4517250061 -8.40417003632
-7.34128284454 -6.27614402771 -5.20154809952 -4.11718082428 -3.03058409691
-1.93137800694 -.913491010666 -6.4038001e-02 .7121400237083 1.490980029106
2.284560918808 3.115854978561 3.965653896332 4.82125377655 5.679251194
6.535695075989 7.38609790802 8.221967697144 9.040229797363 9.832224845886
10.61118030548 11.38827991486 12.14918994904 12.88866043091 13.58059024811
14.20810031891 14.73919010162 15.15800952911 15.38088989258 15.34710979462
15.13809013367 14.72803020477 14.31280994415 13.99625968933 13.83442974091
14.05062961578 14.53975009918 15.29539966583 16.24622917175 17.24628067017
18.28945922852 19.33503913879 20.38235092163 21.41905975342 22.45999908447
23.51157951355 24.60016059875 25.75407981873 26.97215080261 28.27096939087
29.64023017883 31.08120918274 32.58000183105 34.12070846558 35.69921112061
37.30570983887 38.9362411499 40.58129882812 42.23785018921 43.90304946899
45.54508972168 47.13129043579 48.69192886353 50.25450897217 51.81383132935
53.37194061279 54.91891860962 56.44993972778 57.96789932251 59.46691131592
60.96183013916 62.45185089111 64.00466156006 65.69470977783 67.45570373535
69.23120117188 71.0228729248 72.82073974609 74.62065124512 76.42677307129
78.14061737061 79.66188812256 81.10180664062 82.56281280518 84.03964996338
85.55017089844 87.10025787354 88.68955993652 90.42722320557 92.42574310303
94.56865692139 96.75285339355 98.98297119141 101.2425003052 103.5307998657
105.8397979736 108.1656036377 110.5008010864 112.8367996216 115.1644973755
117.4681015015 119.7370986938 121.9348983765 124.0391998291 126.0482025146
127.9362030029 129.7321929932 131.4432983398 133.0901947021 134.713104248
136.3182067871 137.9228973389 139.5285949707 141.141998291 142.7635040283
144.3957977295 146.0393066406 147.6952972412 149.3643035889 151.0469970703
152.7433013916 154.4535980225 156.1772003174 157.9136962891 159.6620941162
161.4214019775 163.1903076172 164.9674072266 166.7514953613 168.5411071777
170.3350067139 172.1315002441 173.9295959473 175.7277984619 177.525100708
179.3202056885 181.1123046875 182.9002990723 184.683303833 186.4606018066
188.2315063477 189.995300293 191.7514038086 193.499206543 195.2384033203
196.9683074951 198.6887054443 200.3992004395 202.099395752 203.7890930176
205.4680938721 207.1360015869 208.7926940918 210.4380950928 212.0720062256
213.6941986084 215.3047027588 216.9033966064 218.4902038574 220.0652008057
221.6282958984 223.1795043945 224.7187957764 226.246307373 227.7619018555
229.2658996582 230.758102417 232.2388000488 233.707901001 235.1656036377
236.6119995117 238.0471954346 239.4712982178 240.8843994141 242.2868041992
243.678604126 245.0599975586 246.4311981201 247.7922973633 249.1436004639
250.4853973389 251.8177032471 253.1408996582 254.4550933838 255.7604980469
257.0573120117 258.345703125 259.6257019043 260.8974914551 262.1611022949
```

```
263.416595459 264.6639099121 265.9031066895 267.1340942383 268.3569030762
269.5718078613 270.7786865234 271.9717102051 273.154296875
-45.6555213928 -44.9310798645 -44.2397499084 -43.6143188477 -43.0392189026
-42.5118293762 -42.0253601074 -41.5743904114 -41.1506118774 -40.7462387085
-40.3520698547 -39.9586105347 -39.556350708 -39.1348190308 -38.6846389771
-38.1950111389 -37.6570091248 -37.0600318909 -36.3958511353 -35.6544799805
-34.8286590576 -33.9094085693 -32.8906211853 -31.7646903992 -30.5267696381
-29.1709709167 -27.6938209534 -26.0912895203 -24.3614196777 -22.502199173
-20.5132198334 - 18.3945198059 - 16.147359848 - 13.7738304138 - 11.277009964
-8.66099452972 -5.93088722229 -3.09275698662 -.154075995088 2.877137899399
5.990599155426 9.176260948181 12.42061042786 15.71144008636 19.03175926208
22.36718940735 25.69732093811 29.00568008423 32.26919174194 35.46932983398
38.58214187622 41.58697891235 44.46195983887 47.18479919434 49.73834991455
52.1000289917 54.25888824463 56.19483947754 57.90272140503 59.36775970459
60,58919906616 61,55949020386 62,28070831299 62,75223922729 62,97845077515
62.96403121948 62.7158203125 62.24172973633 61.55146026611 60.65494918823
59,56476974487 58,29222106934 56,85276031494 55,25867080688 53,52922058105
51.67821884155 49.7301902771 47.70277023315 45.62516021729 43.52214813232
41,42087173462 39,35248947144 37,33089065552 35,38510894775 33,51214981079
31.72948074341 30.05155944824 28.50053977966 27.09301948547 25.83753013611
24.71324920654 23.69193077087 22.75186920166 21.86478996277 21.00795936584
20.14566040039 19.27828025818 18.37722015381 17.42980957031 16.4408493042
15.33187961578 14.06797981262 12.6607503891 11.12411975861 9.565113067627
8.108416557312 6.746187210083 5.515996932983 4.38195514679 3.326807975769
2.318067073822 1.288174986839 .2905049920082 -.669439971447 -1.53952300549
-2.2511279583 -2.91405701637 -3.63654899597 -4.34968805313 -5.02615785599
-5.65688991547 -6.23394918442 -6.77973604202 -7.31935977936 -7.85136604309
-8.37799263 -8.8953666687 -9.38908576965 -9.86142635345 -10.3006801605 -10.7070198059
-11.0782003403 -11.4083499908 -11.6965198517 -11.9522399902 -12.1901102066
-12.4165096283 -12.6399002075 -12.8488998413 -13.032699585 -13.1918201447
-13.325799942 -13.4352798462 -13.5209197998 -13.5825796127 -13.6219701767
-13.6463403702 -13.6643104553 -13.6878595352 -13.7284698486 -13.7917203903
-13.8811502457 -14.002699852 -14.1485900879 -14.3419103622 -14.6064901352
-14.8953199387 -15.1804895401 -15.4168796539 -15.5078296661 -15.6220903397
-15.9716501236 -16.2633800507 -16.1588191986 -16.0722999573 -16.3357601166
-16.7954406738 -17.331199646 -18.1061592102 -19.4866409302 -20.3912200928
-19.6233100891 -18.4647903442 -17.9824790955 -17.7527809143 -17.6781597137
-17.6709899902 -17.6006908417 -17.4955196381 -17.327999115 -17.0897407532
-16.7591400146 -16.2961902618 -15.6605796814 -14.8958501816 -14.0475301743
-13.1180095673 -12.1274595261 -11.0878801346 -10.0218000412 -8.93540287018
-7.83833503723 -6.73422384262 -5.62062501907 -4.5249671936 -3.45705699921
-2.45214605331 -1.53322994709 -.671648025513 .1546310037374 .9813299775124
1.848868012428 2.736186027527 3.623857021332 4.515448093414 5.403718948364
6.283582210541 7.148574829102 7.996591091156 8.818649291992 9.631681442261
10.45382022858 11.26508998871 12.05786991119 12.81093025208 13.52085018158
14.1424703598 14.65985012054 14.99129009247 15.04963970184 14.81925010681
```

```
14.2483997345 13.5540304184 12.98034000397 12.72397994995 13.00732040405
13.69297027588 14.61728000641 15.6854095459 16.76287078857 17.85499000549
18.94506072998 20.01746940613 21.05620956421 22.08231925964 23.11815071106
24.17523956299 25.27964019775 26.4366607666 27.66828918457 28.96698951721
30.33575057983 31.76431083679 33.24501037598 34.77172851562 36.33634185791
37.93204116821 39.54486083984 41.16790008545 42.79039001465 44.40082931519
45.9898109436 47.5613899231 49.12329101562 50.67578125 52.22472000122
53.76322174072 55.28860092163 56.80448150635 58.30723953247 59.80773162842
61.28160095215 62.82907104492 64.56123352051 66.36982727051 68.1647567749
69.97087097168 71.78008270264 73.58846282959 75.43711090088 77.17025756836
78.62098693848 79.96867370605 81.3719329834 82.78817749023 84.23428344727
85.7149887085 87.18934631348 88.82817077637 90.81400299072 92.96085357666
95.10806274414 97.30058288574 99.52223968506 101.7771987915 104.0661010742
106.3832015991 108.7272033691 111.0879974365 113.4604034424 115.8267974854
118.1755981445 120.4721984863 122.6865005493 124.7757034302 126.7032012939
128.5050964355 130.2194976807 131.8733978271 133.4990997314 135.1044006348
136.7039031982 138.3005981445 139.8988037109 141.5012054443 143.1092987061
144.7254943848 146.3513031006 147.9882965088 149.6376953125 151.300201416
152.9763946533 154.6661071777 156.3690948486 158.0845031738 159.8114013672
161.5487976074 163.2951049805 165.0493927002 166.8099975586 168.5758056641
170.3450012207 172.116897583 173.8896026611 175.662399292 177.4338989258
179.2032012939 180.9691925049 182.7312011719 184.4880981445 186.2395019531
187.9844970703 189.7225036621 191.4528961182 193.1753997803 194.8892974854
196.5942993164 198.2897949219 199.9757995605 201.6517028809 203.3173065186
204.9725036621 206.616897583 208.2503051758 209.8726959229 211.483795166
213.0836029053 214.6719055176 216.2487030029 217.8139953613 219.3677062988
220,9098052979 222.4402008057 223.959197998 225.466506958 226.9624023438
228.4467926025 229,9197998047 231.3815002441 232.8318939209 234.2713012695
235.6996002197 237.1170043945 238.5236053467 239.9196929932 241.3052062988
242.6804962158 244.0458068848 245.4010925293 246.7467956543 248.082901001
249.4098052979 250.7277069092 252.0366973877 253.3370056152 254.6287994385
255.9122009277 257.1874084473 258.4544067383 259.7134094238 260.9642028809
262.2070007324 263.4417114258 264.6683959961 265.8869018555 267.0975036621
268.2992858887 269.4939880371 270.6787109375
-44.5218582153 -43.7777290344 -43.1339683533 -42.5847511292 -42.0830001831
-41.6324195862 -41.2260894775 -40.8580513 -40.5196800232 -40.2025794983
-39.8971099854 -39.593120575 -39.2806015015 -38.9484786987 -38.5868301392
-38.1843299866 -37.7314796448 -37.2172698975 -36.6329193115 -35.9681282043
-35.2151298523 -34.3647499084 -33.4103889465 -32.3443489075 -31.1613903046
-29.8555698395 -28.4230899811 -26.8599395752 -25.1638393402 -23.3328609467
-21.3662395477 -19.2641601562 -17.027469635 -14.6584300995 -12.1595897675
-9.53530502319 -6.78995895386 -3.93000102043 -.961978018284 2.105483055115
5.263261795044 8.500340461731 11.80459022522 15.16232967377 18.55813026428
21.9755191803 25.39565086365 28.79932022095 32.16458892822 35.46963882446
38.69063949585 41.80334091187 44.7848815918 47.60953903198 50.25846099854
52.70679855347 54.94142150879 56.94112014771 58.69929885864 60.2017288208
```

```
61,44664001465 62,42760848999 63,14651870728 63,60416030884 63,80490875244
63.75457000732 63.45988082886 62.92963027954 62.17309188843 61.20132064819
60.0259513855 58.65990066528 57.11724090576 55.41239929199 53.56327056885
51.58644104004 49.50622940063 47.34387969971 45.13122940063 42.8971786499
40.67723846436 38.5099105835 36.41785049438 34.43832015991 32.5538482666
30.76346969604 29.09997940063 27.59563064575 26.23616981506 25.01642036438
23.91241073608 22.90710067749 21.97664070129 21.08639907837 20.20624923706
19.30270004272 18.37417984009 17.3964099884 16.32933998108 15.12512969971
13.78061962128 12.32419967651 10.75798034668 9.0982837677 7.428150177002
5.813529014587 4.34271478653 3.142115116119 2.088558912277 1.09316599369
.1494109928608 -.790251970291 -1.70101797581 -2.58348488808 -3.39559698105
-4.10186719894 -4.75927686691 -5.43828201294 -6.10946321487 -6.75857877731
-7.38581800461 -7.96955490112 -8.52847290039 -9.07369995117 -9.59942531586
-10.1177301407 -10.6197900772 -11.0935602188 -11.5429201126 -11.9574403763
-12.3398199081 -12.6992301941 -13.0096302032 -13.2460298538 -13.4399900436
-13.6190299988 -13.8009004593 -14.0118198395 -14.2116098404 -14.3634004593
-14.4857902527 -14.5909795761 -14.6777896881 -14.7476100922 -14.7940797806
-14.8116598129 -14.8111200333 -14.8007001877 -14.8022403717 -14.8388996124
-14.9031295776 -14.9874000549 -15.1132097244 -15.2984199524 -15.5317602158
-15.8035001755 -16.088350296 -16.3610191345 -16.5870094299 -16.7159194946
-16.8570194244 -17.1242008209 -17.3378200531 -17.3132705688 -17.3108901978
-17.5428504944 -17.9686698914 -18.4977302551 -19.1683292389 -20.1126403809
-20.6141700745 -20.0025806427 -19.1155490875 -18.7521591187 -18.6202201843
-18.5903301239 -18.6256809235 -18.6223907471 -18.5758895874 -18.4549198151
-18.242389679 -17.9285697937 -17.5066299438 -16.9465503693 -16.2806797028
-15.5327501297 -14.6756000519 -13.7004098892 -12.6535196304 -11.5867900848
-10.4959802628 -9.38916683197 -8.27209568024 -7.1472492218 -6.04303598404
-4.97193193436 -3.94152593613 -2.9721660614 -2.04435706139 -1.15805399418
-.288585007191 0.595143020153 1.494886040688 2.415481090546 3.341980934143
4.259722232819 5.165863990784 6.054962158203 6.928001880646 7.778625011444
8.624924659729 9.484992027283 10.34290027618 11.19118022919 12.0113401413
12.78999996185 13.49983978271 14.1234998703 14.61106014252 14.95221996307
14.86851024628 14.00492954254 12.85011005402 11.82933998108 11.34023952484
11.91784954071 13.02322006226 14.15048027039 15.31297016144 16.44123077393
17.55307006836 18.64450073242 19.7114906311 20.74604988098 21.7600402832
22.76367950439 23.77779960632 24.82902908325 25.9250202179 27.08653068542
28.31307983398 29.60848045349 30.96755027771 32.39218902588 33.87049865723
35.39421081543 36.95457839966 38.53519821167 40.1266708374 41.71897125244
43.30955886841 44.89019012451 46.46281051636 48.02511978149 49.57711029053
51.12364959717 52.66170883179 54.18906021118 55.71089935303 57.22700119019
58,74578094482 60.26367950439 61.84700012207 63.56319046021 65.34481048584
67.13256072998 68.92751312256 70.71942138672 72.5029296875 74.28185272217
75.95465087891 77.42040252686 78.79200744629 80.17524719238 81.56623077393
82.98399353027 84.43488311768 85.91941833496 87.54945373535 89.43801879883
91.47158050537 93.54551696777 95.6708984375 97.83464813232 100.0429000854
102.2950973511 104.5898971558 106.9262008667 109.2970962524 111.6965026855
```

```
114.1119003296 116.529296875 118.929901123 121.304901123 123.5230026245
125.4448013306 127.2063980103 128.9212036133 130.5892028809 132.2297973633
133.8462982178 135.4501037598 137.0440063477 138.6334075928 140.2205047607
141.8090057373 143.400894165 145.0001068115 146.6078033447 148.2272033691
149.8583984375 151.50340271 153.161605835 154.8334960938 156.5180969238
158.2147979736 159.9223022461 161.6396942139 163.3656005859 165.0984954834
166.8374023438 168.5805969238 170.3271026611 172.075302124 173.8244018555
175.5729064941 177.320098877 179.0648040771 180.8061065674 182.5433044434
184.2754974365 186.0019989014 187.7223052979 189.4355926514 191.1416015625
192.8395996094 194.5292053223 196.2100982666 197.8818054199 199.5438995361
201.196395874 202.8386993408 204.4707946777 206.092300415 207.7032012939
209.3031005859 210.8921051025 212.4700012207 214.0366973877 215.5921936035
217.1363983154 218.6692047119 220.1907958984 221.7010040283 223.1999053955
224.6876068115 226.1640014648 227.629196167 229.083404541 230.5263977051
231.9586029053 233.3798980713 234.7904968262 236.1905059814 237.5800018311
238.959197998 240.3282928467 241.6873931885 243.0368041992 244.3766937256
245.7071990967 247.028503418 248.3408966064 249.6445007324 250.9396057129
252.2261962891 253.5045928955 254.7749023438 256.0369873047 257.2911987305
258.5372924805 259,7755126953 261.0056152344 262.2276916504 263.4418029785
264.6481018066 265.8464050293 267.0310058594 268.2054138184
-43.0242996216 -42.4247207642 -41.8635292053 -41.37733078 -40.9489707947
-40.5755882263 -40.2496795654 -39.9650993347 -39.7126312256 -39.4834289551
-39.267288208 -39.0534706116 -38.8314399719 -38.5894584656 -38.3171806335
-38.002571106 -37.6358299255 -37.2052192688 -36.7017593384 -36.1145210266
-35.4355888367 -34.6552581787 -33.7668495178 -32.7622795105 -31.6361999512
-30.3824691772 -28.9971408844 -27.4761791229 -25.8170795441 -24.017999649
-22.0778694153 -19.9970607758 -17.7759609222 -15.417090416 -12.9224500656
-10.2965202332 -7.54316902161 -4.66877698898 -1.67951703072 1.416383981705
4.609820842743 7.890620231628 11.24604988098 14.66388034821 18.12711906433
21.62150001526 25.12532043457 28.62237930298 32.08609008789 35.49800872803
38.82791900635 42.0538482666 45.14633178711 48.07884979248 50.82918930054
53.36838150024 55.68370056152 57.7483291626 59.55899810791 61.09803009033
62.3664894104 63.35765075684 64.07412719727 64.51930999756 64.69641113281
64.61360931396 64.27639007568 63.69440078735 62.87672042847 61.8338508606
60.57841110229 59.12173843384 57.47991943359 55.66501998901 53.69813156128
51.59313964844 49.37934875488 47.07577896118 44.72232818604 42.34693145752
39.99821853638 37.72225952148 35.54254150391 33.51802062988 31.61805915833
29.82682037354 28.18420028687 26.71966934204 25.40138053894 24.21216964722
23.13060951233 22.13396072388 21.19882965088 20.28370094299 19.37281990051
18.42134094238 17.40353012085 16.30598068237 15.06225013733 13.61968040466
12.04201030731\ 10.43128013611\ 8.751131057739\ 7.030230045319\ 5.305210113525
3.57691693306 2.037265062332 .8914300203323 -5.5279002e-02 -0.97855001688
-1.84420096874 -2.68231201172 -3.48933196068 -4.28171396255 -5.03701591492
-5.75432777405 -6.43916320801 -7.11057519913 -7.76882600784 -8.41299152374
-9.03935909271 -9.6279706955 -10.1933403015 -10.735830307 -11.2672700882
-11.7923202515 -12.2921304703 -12.7479295731 -13.1652297974 -13.5483102798
```

```
-13.9026699066 -14.246219635 -14.5367498398 -14.7298498154 -14.8762302399
-15.0111198425 -15.1545000076 -15.3518896103 -15.5411396027 -15.6628398895
-15.7547597885 -15.8373498917 -15.9048299789 -15.9628400803 -15.9992704391
-16.003490448 -15.9897603989 -15.9639396667 -15.9543504715 -15.9933099747
-16.0651092529 -16.1483306885 -16.2823200226 -16.5040092468 -16.7679195404
-17.0318698883 -17.2940998077 -17.5371608734 -17.7530002594 -17.9328098297
-18.0948905945 -18.2485694885 -18.3821105957 -18.4719905853 -18.5959300995
-18.7891998291 -19.0694694519 -19.417219162 -19.7629394531 -20.0627098083
-20.119310379 -19.790430069 -19.3808097839 -19.3051395416 -19.3659992218
-19.4194793701 -19.5023994446 -19.5452003479 -19.5422706604 -19.4590892792
-19.28399086 -19.0032291412 -18.6220493317 -18.1309108734 -17.5440807343
-16.8864307404 -16.1086006165 -15.1684103012 -14.1387701035 -13.0955295563
-12.0209102631 -10.9222803116 -9.81130504608 -8.68426132202 -7.57023382187
-6.47744178772 -5.41326093674 -4.39119911194 -3.40469193459 -2.45797395706
-1.5380179882 -.634176015854 .2757250070572 1.220214962959 2.174324989319
3.113526105881 4.041966915131 4.951361179352 5.84459400177 6.719566822052
7.593825817108 8.48706817627 9.384942054749 10.28485965729 11.16835975647
12.01900005341 12.81663990021 13.55885982513 14.16839027405 14.78118991852
14.82619953156 13.71168041229 12.3075504303 11.05690956116 10.49868965149
11.35204029083 12.73027992249 13.92605018616 15.11548995972 16.25550079346
17.35272026062 18.424949646 19.46184921265 20.47991943359 21.46987915039
22.43651008606 23.40274047852 24.40294075012 25.4394493103 26.53520965576
27.68798065186 28.90535926819 30.19621086121 31.56819915771 33.00624084473
34.49197006226 36.01430892944 37.56003189087 39.1206703186 40.68830108643
42.26034927368 43.8325881958 45.40214157104 46.96557998657 48.52169036865
50.07217025757 51.61613082886 53.15068054199 54.68407058716 56.21530914307
57.76211929321 59.33475875854 60.95415115356 62.63813018799 64.36791992188
66.12615966797\ 67.89376831055\ 69.65364837646\ 71.38356018066\ 73.06279754639
74.66264343262 76.16227722168 77.59126281738 78.98696136475 80.37389373779
81.7836227417 83.24002838135 84.77149200439 86.41207122803 88.18876647949
90.07929992676\ 92.04915618896\ 94.09089660645\ 96.17974090576\ 98.32592773438
100.5279998779 102.7855987549 105.1024017334 107.4700012207 109.8844985962
112.3345031738\ 114.8041000366\ 117.2750015259\ 119.7762985229\ 122.108001709
124.043800354\ 125.7975997925\ 127.5438995361\ 129.2407073975\ 130.9060974121
132.5451049805 134.1595001221 135.7579956055 137.3424072266 138.9187927246
140.4902954102 142.0612945557 143.6365966797 145.2183990479 146.8105010986
148.4138946533 150,0303955078 151.6602020264 153.3034973145 154.9598999023
156.62840271 158.3085021973 159.9985046387 161.6977996826 163.4044952393
165.1179046631 166.8361968994 168.5585021973 170.283203125 172.0095062256
173.7359008789 175.4617004395 177.1855926514 178.9069976807 180.6246948242
182.3383026123 184.0467987061 185.7496948242 187.4461975098 189.1360015869
190.8182983398 192.4927978516 194.1591033936 195.816696167 197.4651947021
199.1045074463 200.7341003418 202.3538970947 203.9635009766 205.5628051758
207.1515960693\ 208.7297973633\ 210.2971954346\ 211.8536987305\ 213.399307251
214.9338989258 216.4573974609 217.9700012207 219.4714050293 220.961807251
222.4411010742 223.9093933105 225.3668060303 226.8132019043 228.2487945557
```

```
229.6737060547 231.0877990723 232.491394043 233.8845977783 235.2675018311
236.6401977539 238.0030059814 239.3558959961 240.6992950439 242.033203125
243.3578033447 244.6734924316 245.9803009033 247.2783966064 248.5680999756
249.8495025635 251.1226959229 252.3878936768 253.6450042725 254.8943023682
256.1355895996 257.3689880371 258.5945129395 259.8120117188 261.0215148926
262.2232971191 263.4164123535 264.6023864746 265.7786865234
-41.5363807678 -40.9071807861 -40.3906593323 -39.9815292358 -39.6266517639
-39.3304100037 -39.0851593018 -38.8841705322 -38.7179298401 -38.5769309998
-38.4505310059 -38.3273086548 -38.1962509155 -38.0449485779 -37.8625602722
-37.6364898682 -37.3564186096 -37.0101890564 -36.5883407593 -36.0796203613
-35.4757003784 -34.7666702271 -33.9455299377 -33.004070282 -31.9367599487
-30.7373409271 -29.4017906189 -27.9260101318 -26.3074398041 -24.544210434
-22.6351890564 -20.5806999207 -18.3810405731 -16.0386009216 -13.5551595688
-10.9350996017 -8.18183231354 -5.30167913437 -2.30002999306 .8147349953651
4.034705162048 7.34919500351 10.74715042114 14.21527957916 17.73884010315
21.30172920227 24.8849105835 28.46946907043 32.03126907349 35.54808044434
38.99060058594 42.33209991455 45.54148101807 48.58675003052 51.44351959229
54.07918930054 56.47785949707 58.61093902588 60.47397994995 62.05084991455
63.34223175049 64.34326171875 65.05767822266 65.49109649658 65.64736938477
65.53518676758\ 65.16007232666\ 64.53150177002\ 63.65782165527\ 62.54983139038
61.21863937378 59.67683029175 57.93825912476 56.01713180542 53.93201065063
51,69974136353 49,34777832031 46,89929962158 44,39516067505 41,87062072754
39.3814201355 36.97961044312 34.69245910645 32.57432937622 30.62258911133
28.8620300293 27.27883911133 25.85737991333 24.57537078857 23.41245079041
22.34395980835 21.34576034546 20.38911056519 19.43386077881 18.47525024414
17.4960193634 16.39541053772 15.05895996094 13.55008029938 11.93474006653
10.2352104187 8.516858100891 6.777606010437 5.02489900589 3.278693914413
1.531970977783 -8.8000001e-04 -1.09133696556 -1.95959997177 -2.80292010307
-3.59788608551 -4.37014198303 -5.11615514755 -5.85298299789 -6.57962322235
-7.28994321823 -7.98520183563 -8.66583061218 -9.33250617981 -9.99123287201
-10.6297998428 - 11.2340602875 - 11.8042402267 - 12.3232002258 - 12.8423995972
-13.4090795517 -13.9399499893 -14.3627996445 -14.7274599075 -15.0718097687
-15.3917798996 -15.6928300858 -15.946559906 -16.1263904572 -16.2639694214
-16.3866901398 -16.5133705139 -16.6705493927 -16.8191795349 -16.9233703613
-17.0023097992 -17.0692901611 -17.1239700317 -17.1688594818 -17.1969890594
-17.2026500702 -17.1959400177 -17.1849193573 -17.1912002563 -17.2371292114
-17.315290451 -17.4166698456 -17.5658607483 -17.7834091187 -18.0333595276
-18.2854499817 -18.5285797119 -18.7506008148 -18.9574604034 -19.1377906799
-19.282119751 -19.3865509033 -19.4821205139 -19.5745697021 -19.6936397552
-19.8624401093 -20.0055294037 -20.080789566 -20.0787601471 -20.025390625
-19.9336395264 -19.7649803162 -19.6769008636 -19.7801609039 -19.947769165
-20.1147193909 -20.2712802887 -20.3789196014 -20.4264602661 -20.3846797943
-20.2483692169 -20.0069293976 -19.6693496704 -19.2315406799 -18.7027397156
-18.089050293 -17.3600006104 -16.4926605225 -15.5341100693 -14.5367097855
-13.4966402054 -12.4256296158 -11.3289699554 -10.2046699524 -9.07671737671
-7.96002721786 -6.85766601562 -5.78763914108 -4.7473449707 -3.74437999725
```

```
-2.77384591103 -1.82652795315 -.887130022049 6.27499968e-02 1.019217967987
1.974320054054 2.920381069183 3.846349000931 4.755821228027 5.646385192871
6.541267871857 7.463963985443 8.398371696472 9.336247444153 10.2742099762
11.2112197876 12.11341953278 12.96088027954 13.67292022705 14.24639987946
14.19941997528 13.06153964996 11.78194999695 11.12567996979 11.13502979279
11.90466022491 13.00228023529 14.0778799057 15.16506004333 16.23336982727
17.28450012207 18.30331039429 19.29560089111 20.26320075989 21.20782089233
22.13170051575 23.05526924133 24.00465011597 24.98608970642 26.01847076416
27.09753990173 28.22170066833 29.43083000183 30.76717948914 32.1823387146
33.63365936279 35.11883163452 36.62839889526 38.15813064575 39.70222854614
41.25848007202 42.82255172729 44.39059829712 45.95713043213 47.52050018311
49.07823944092 50.63143157959 52.17755889893 53.72401046753 55.27112960815
56.83734893799 58.43249130249 60.05701065063 61.72409057617 63.41862106323
65.13926696777 66.86840057373 68.58540344238 70.2643737793 71.88596343994
73,45365905762 74,95117950439 76,40267944336 77,81546783447 79,21269226074
80.62938690186 82.09417724609 83.63323974609 85.24646759033 86.95610046387
88.74585723877 90.61498260498 92.56072998047 94.55834197998 96.62328338623
98.76072692871 100.9683990479 103.25 105.599899292 108.0179977417 110.485496521
112.978302002 115.4766998291 117.9663009644 120.3099975586 122.3650970459
124.2496032715 126.064201355 127.8139038086 129.5216064453 131.1898956299
132.8264007568 134.4353027344 136.0213012695 137.5903015137 139.1488952637
140.7015991211 142.2563018799 143.8150024414 145.3833007812 146.961807251
148.5532989502 150.1575927734 151.7754058838 153.4060974121 155.0491943359
156.7037963867 158.3688049316 160.0431060791 161.7254943848 163.4147949219
165,1096038818 166,8088989258 168,5113067627 170,2156982422 171,921005249
173.6262054443 175.3302001953 177.0321960449 178.7312011719 180.4266967773
182.1175994873 183.8034973145 185.4835968018 187.1575012207 188.8244018555
190.4841003418 192.1360015869 193.7796936035 195.4147949219 197.0410003662
198.6580047607\ 200.2655029297\ 201.8632049561\ 203.4510040283\ 205.0287017822
206.595993042 208.1528930664 209.6992034912 211.2348937988 212.7599029541
214.2740936279 215.7774963379 217.2700042725 218.7516937256 220.2227020264
221.682800293 223.1320953369 224.5708007812 225.9987030029 227.4161987305
228.8231048584 230.2196044922 231.6058959961 232.9819946289 234.3480987549
235.7044067383 237.0511016846 238.3881988525 239.716003418 241.0346984863
242.3446044922 243.6455993652 244.9382019043 246.2223968506 247.4983978271
248.7662963867 250.0263061523 251.2783050537 252.5225067139 253.758895874
254.9875030518 256.208190918 257.4209899902 258.6258850098 259.8232116699
261.0126037598 262.1883850098 263.354309082
-39.6396903992 -39.1634902954 -38.7312507629 -38.3836402893 -38.1018409729
-37.8826217651 -37.7177581787 -37.6003494263 -37.5202102661 -37.4674491882
-37.430770874 -37.3982200623 -37.3582000732 -37.2976799011 -37.2053413391
-37.0679512024 -36.8748397827 -36.6132316589 -36.2734298706 -35.8436584473
-35.3154411316 -34.6785011292 -33.9257011414 -33.0486793518 -32.0417518616
-30.8987293243 - 29.6153507233 - 28.1878299713 - 26.6132202148 - 24.8901596069
-23.0169506073 -20.9945392609 -18.8224697113 -16.5038108826 -14.039349556
-11.4340801239 -8.69031333923 -5.81474494934 -2.81169605255 0.310487985611
```

```
3.544725894928 6.88093996048 10.30842971802 13.81529998779 17.38633918762
21.00801086426 24.65933990479 28.32543945312 31.9777507782 35.59936904907
39.15285110474 42.61643981934 45.94765090942 49.11468887329 52.08596038818
54.82265090942 57.31029129028 59.51113128662 61.427318573 63.03804016113
64.34866333008 65.35753631592 66.06793212891 66.49240112305 66.63094329834
66.49597930908 66.09008026123 65.42301940918 64.50224304199 63.33684158325
61.93872070312 60.31784057617 58.48994827271 56.46612167358 54.26791000366
51.90866851807 49.42087936401 46.82474899292 44.16828918457 41.48865890503
38.84336853027 36.29407119751 33.88750839233 31.67497062683 29.67935943604
27.9514503479 26.41896057129 25.02849960327 23.77198028564 22.62655067444
21.56436920166 20.55800056458 19.57102012634 18.55978965759 17.52072906494
16.46287918091 15.23367977142 13.63681983948 11.87082958221 10.12880992889
8.352745056152 6.59582901001 4.840180873871 3.098879098892 1.399145960808
-.289622008801 -1.7589789629 -2.79775905609 -3.61790800095 -4.41440105438
-5.15349006653 -5.88181209564 -6.5935997963 -7.30460119247 -8.0162935257
-8.7281370163 - 9.43810844421 - 10.1382398605 - 10.8304195404 - 11.5099897385
-12.1753797531 -12.808429718 -13.3970003128 -13.8978500366 -14.3902101517
-14.9768104553 -15.5256996155 -15.9129400253 -16.2316093445 -16.5436992645
-16.8265800476 -17.0808792114 -17.2983608246 -17.4738693237 -17.6183204651
-17.7444896698 -17.8605709076 -17.9759807587 -18.0819702148 -18.1704406738
-18.2432899475 -18.300699234 -18.3457698822 -18.3803501129 -18.404340744
-18.4188308716 -18.4304504395 -18.4469394684 -18.4795303345 -18.5380191803
-18.6277294159 -18.7504405975 -18.9111309052 -19.1106891632 -19.3331394196
-19.5651702881 -19.7916793823 -19.9976196289 -20.1846408844 -20.3456001282
-20.470539093 -20.5443592072 -20.601600647 -20.6559295654 -20.7094993591
-20.8012599945 -20.7933692932 -20.5985794067 -20.2952003479 -19.9962100983
-19.8211402893 -19.8327293396 -20.0140094757 -20.2522602081 -20.5118808746
-20.7812995911 -21.0139007568 -21.1805591583 -21.2696800232 -21.2653808594
-21.1639499664 -20.9629096985 -20.6651000977 -20.2719306946 -19.7827796936
-19.1968593597 -18.5088100433 -17.7229995728 -16.8516807556 -15.917140007
-14.9284000397 -13.9015703201 -12.8297100067 -11.7068595886 -10.560379982
-9.41246032715 -8.27349281311 -7.16010713577 -6.07322692871 -5.01772785187
-3.99427199364 -2.99326610565 -2.01391410828 -1.05497300625 -.100807003677
.8579300045967 1.813169002533 2.747039079666 3.668006896973 4.570258140564
5.478759765625 6.424328804016 7.389620780945 8.36111164093 9.346326828003
10.36340045929 11.34976959229 12.28316020966 13.03769016266 13.52283000946
13.55545043945 12.74954986572 11.91327953339 11.98610973358 12.43091964722
12.89634990692 13.56569957733 14.40787029266 15.34479999542 16.31580924988
17.29343986511 18.24502944946 19.17395973206 20.08065032959 20.96817016602
21.84646034241 22.72592926025 23.62877082825 24.55928993225 25.53554916382
26.55318069458 27.59782981873 28.73278045654 30.02951049805 31.41283035278
32.82089996338 34.26533126831 35.73823165894 37.23659133911 38.75938034058
40.30096054077\ 41.8586807251\ 43.42628860474\ 44.99879074097\ 46.57202148438
48.13983154297 49.70560073853 51.26385116577 52.82431030273 54.3839302063
55.95838165283 57.55717086792 59.17628097534 60.82392883301 62.48793029785
64.17092132568 65.85349273682 67.52224731445 69.15776824951 70.74265289307
```

```
72.2852935791 73.7783203125 75.23738861084 76.66436767578 78.08196258545
79.51580810547 80.98545074463 82.51563262939 84.10019683838 85.75160217285
87.46392822266 89.2405166626 91.08447265625 92.9757232666 94.94566345215
97.00212860107 99.14501190186 101.3851013184 103.7105026245 106.1235961914
108.5970001221 111.0948028564 113.5827026367 116.0167999268 118.3477020264
120.5345001221 122.581703186 124.498298645 126.3190994263 128.0820007324
129.7908935547 131.4541931152 133.0796966553 134.6692047119 136.2328033447
137.7803039551 139.3173980713 140.8545074463 142.3937988281 143.9418029785
145.4992980957 147.0691986084 148.6515045166 150.2467956543 151.8549041748
153 4750061035 155.1065979004 156.7485046387 158.400100708 160.0596923828
161.7265930176 163.399307251 165.0769958496 166.758102417 168.4418945312
170.1269989014 171.8125 173.4972991943 175.1808013916 176.8616943359 178.5395965576
180.2135009766 181.8829040527 183.5469970703 185.2053070068 186.8571929932
188.5023956299 190.1401062012 191.7700958252 193.3919067383 195.0052032471
196.6096038818 198.2050018311 199.7910003662 201.3672943115 202.933807373
204.4904022217 206.0366973877 207.5729064941 209.0986022949 210.6138000488
212.1186065674 213.6127929688 215.0964050293 216.5693969727 218.0317993164
219.4835968018 220.9248962402 222.3556060791 223.775894165 225.1858062744
226.5852966309 227.9747009277 229.3538970947 230.7232055664 232.0825958252
233.4322967529 234.7723999023 236.103302002 237.4248962402 238.7375946045
240.0413970947 241.3367004395 242.6235961914 243.9022064209 245.1726989746
246.4351959229 247.6898040771 248.9365997314 250.1757049561 251.4071044922
252.6307067871 253.846496582 255.0545043945 256.254699707 257.4472961426
258.6312866211 259.8082885742 260.9758911133
-37.7510986328 -37.2341804504 -36.8428001404 -36.5723190308 -36.3631591797
-36.2204208374 -36.1356391907 -36.101348877 -36.1070594788 -36.1421699524
-36.1950111389 -36.2528686523 -36.3037109375 -36.333820343 -36.3314094543
-36.2826499939 -36.1764602661 -35.9995918274 -35.7419891357 -35.3915290833
-34.9394989014 -34.3753509521 -33.6918907166 -32.880569458 -31.935749054
-30.8511505127 -29.6226997375 -28.2464599609 -26.7198505402 -25.0412807465
-23.2094402313 -21.2249908447 -19.0877895355 -16.8005104065 -14.3641395569
-11.7831497192 -9.05974769592 -6.20011091232 -3.20804309845 -9.1459997e-02
3.143646001816 6.487340927124 9.930805206299 13.46177959442 17.06797027588
20.73469924927\ 24.44504928589\ 28.18189048767\ 31.92114067078\ 35.64213943481
39.31008911133 42.8973197937 46.35866165161 49.65451812744 52.74781036377
55.59096908569 58.16804885864 60.44100952148 62.40874862671 64.05090332031
65.37657928467\ 66.38973999023\ 67.09606933594\ 67.51155853271\ 67.63746643066
67.48513031006\ 67.0567779541\ 66.36022949219\ 65.40148925781\ 64.18887329102
62.73197174072 61.04151153564 59.13024902344 57.01124954224 54.70294952393
52.22187042236 49.59833145142 46.85773086548 44.04668045044 41.20726013184
38.39350891113\ 35.65879058838\ 33.10717010498\ 30.86820983887\ 28.89127922058
27.15644073486 25.62161064148 24.24061012268 22.99341011047 21.85437965393
20.7910900116 19.76865959167 18.73743057251 17.65175056458 16.49522972107
15.22924995422 13.77241039276 12.01455020905 10.12635040283 8.268746376038
6.441372871399\ 4.702336788177\ 2.998608112335\ 1.310057997704\ -.304847985506
-1.8367960453 -3.17575097084 -4.19844579697 -5.04092597961 -5.81534481049
```

```
-6.53099298477 - 7.23543119431 - 7.93160486221 - 8.6403799057 - 9.3584690094
-10.0895900726 -10.8260202408 -11.5579004288 -12.2800998688 -12.9769496918
-13.6687097549 -14.3726100922 -15.0175695419 -15.5220298767 -15.9876403809
-16.5081005096 -16.9936294556 -17.3675498962 -17.6784801483 -17.9664001465
-18.2224807739 -18.4476604462 -18.6433296204 -18.8073806763 -18.948759079
-19.0714607239 -19.17552948 -19.2706394196 -19.3547496796 -19.4274902344
-19.4908504486 -19.5407600403 -19.5800590515 -19.6121902466 -19.6401195526
-19.6659297943 -19.6964797974 -19.7360801697 -19.7905406952 -19.8679199219
-19.9719905853 -20.1083106995 -20.2718906403 -20.4622192383 -20.6665592194
-20.8781108856 -21.0851192474 -21.2724399567 -21.4373092651 -21.5709209442
-21.6645793915 -21.7062397003 -21.7154808044 -21.7028408051 -21.66381073
-21.6136703491 -21.4420700073 -21.0850906372 -20.5915393829 -19.986289978
-19.6438808441 -19.8951702118 -20.3937797546 -20.8137798309 -21.1862506866
-21.5188808441 -21.7979698181 -21.9977607727 -22.1134300232 -22.1336593628
-22.0592403412 -21.8875198364 -21.62251091 -21.2664394379 -20.8159408569
-20.2698402405 -19.6346206665 -18.9104690552 -18.1093196869 -17.2394790649
-16.3118095398 -15.3496398926 -14.318570137 -13.1858301163 -12.0064001083
-10.8283500671 -9.65516662598 -8.50386619568 -7.37309980392 -6.2683930397
-5.19222211838 -4.14130496979 -3.12093496323 -2.13262200356 -1.1667920351
-.219108998775 .7229899764061 1.660797953606 2.589263916016 3.49929189682
4.4172778129585.3740410804756.3602151870737.3701920509348.403733253479
9.463973999023 10.50594997406 11.50158023834 12.3599395752 13.01780033112
13.4970703125 13.73488044739 13.82686042786 13.73622989655 13.64262962341
13.83679008484 14.22805976868 14.8562297821 15.65178012848 16.50242042542
17.38342094421 18.24307060242 19.09313964844 19.93392944336 20.76623916626
21.58954048157 22.42065048218 23.2778301239 24.16490936279 25.0945892334
26.06617927551 27.07884979248 28.17579078674 29.4011592865 30.71009063721
32.06275939941 33.45904159546 34.89210891724 36.36034011841 37.86103057861
39.3897895813 40.9426612854 42.51285934448 44.09394073486 45.67882156372
47.25765991211 48.8339805603 50.40301132202 51.97121047974 53.53691101074
55.1107711792 56.70320892334 58.30939102173 59.93479919434 61.5701789856
63.21627044678 64.85823822021 66.4840927124 68.08257293701 69.63922119141
71.16304779053 72.64985656738 74.11154937744 75.54962921143 76.98195648193
78.4275970459 79.8988571167 81.41520690918 82.96949005127 84.56977081299
86.21193695068 87.90054321289 89.63973999023 91.42302703857 93.28772735596
95.24890136719 97.31301879883 99.50652313232 101.8039016724 104.2011032104
106.6687011719 109.1617965698 111.6391983032 114.0615997314 116.4177017212
118.6698989868 120.8177032471 122.8386993408 124.7496032715 126.5805969238
128.3414001465 130.0417022705 131.6882019043 133.2843933105 134.8430938721
136.3815002441 137.9053039551 139.4277038574 140.9508972168 142.4824066162
144.0225067139 145.5746002197 147.1383972168 148.7147979736 150.3031005859
151.9031982422 153.5142059326 155.1354980469 156.7660980225 158.4049987793
160.0511932373 161.7035064697 163.3609008789 165.0222015381 166.6864013672
168.3522949219 170.0191040039 171.6856994629 173.3513031006 175.0149993896
176.6759033203 178.333404541 179.9868011475 181.6354064941 183.2787017822
184.9158935547 186.5467987061 188.1705932617 189.7872009277 191.395904541
```

```
192.9965057373 194.5885925293 196.1719055176 197.7462005615 199.3110961914
200.8665008545 202.4122924805 203.9481964111 205.474105835 206.9898071289
208.495300293 209.9906005859 211.4756011963 212.9501953125 214.4143981934
215.8681945801 217.311706543 218.7447967529 220.1674957275 221.5800018311
222.9821929932 224.3742980957 225.7563018799 227.12840271 228.4907073975
229.8432006836 231.1862945557 232.5198974609 233.8442993164 235.1596069336
236.4660949707 237.7639007568 239.0532073975 240.3343048096 241.6071014404
242.8721008301 244.1289978027 245.3782958984 246.6197967529 247.8536071777
249.0798034668 250.2984008789 251.5092010498 252.7124023438 253.907699585
255.0955963135 256.2757873535 257.4425964355 258.5997009277
-35.406288147 -35.0506210327 -34.7447090149 -34.5333595276 -34.3960113525
-34.3290901184 -34.323600769 -34.371799469 -34.4626083374 -34.5850105286
-34.7266693115 -34.8743400574 -35.0154304504 -35.1355781555 -35.2225608826
-35.261920929 -35.2422409058 -35.1497383118 -34.9741287231 -34.7028808594
-34.327129364 -33.8361206055 -33.222568512 -32.4779396057 -31.5965003967
-30.5722808838 -29.4009799957 -28.07929039 -26.6041698456 -24.9749794006
-23.1896495819 -21.2499809265 -19.1547393799 -16.9078502655 -14.5088500977
-11.9634103775 -9.27201843262 -6.44178295135 -3.47467708588 -.379090994596
2.840776920319 6.175178050995 9.616883277893 13.15472984314 16.77761077881
20.4732208252 24.22492980957 28.01972007751 31.83148956299 35.64599990845
39,42087936401 43,13668823242 46,73212051392 50,17208099365 53,39812088013
56.35371017456 59.02779006958 61.36838150024 63.38521957397 65.05003356934
66,37967681885 67,3942565918 68.09488677979 68.50852966309 68.62920379639
68.47113800049 68.0329208374 67.31979370117 66.33696746826 65.08907318115
63.58668136597 61.83668899536 59.85372161865 57.64717102051 55.23817825317
52.6396484375 49.88647079468 47.00102996826 44.03725814819 41.03382873535
38.06122970581 35.15468978882 32.46696853638 30.20417976379 28.22826004028
26.46089935303\ 24.90070915222\ 23.50913047791\ 22.25687980652\ 21.11046028137
20.03013038635 18.97611045837 17.90059089661 16.74946975708 15.4525604248
13,9400396347 12,22437953949 10,32586956024 8,344456672668 6,38836812973
4.515693187714 2.825894117355 1.23270201683 -.349730014801 -1.83597195148
-3.18291497231 -4.37370300293 -5.38935089111 -6.26460313797 -7.04113483429
-7.7530298233 -8.45740795135 -9.15931987762 -9.88801002502 -10.6351995468
-11.4041996002 -12.1863698959 -12.960559845 -13.7264404297 -14.4455795288
-15.1605195999 -15.92029953 -16.6163005829 -17.1319293976 -17.5734195709
-18.017539978 - 18.424779892 - 18.7826309204 - 19.0943393707 - 19.3661499023
-19.6017799377 -19.8071804047 -19.9858493805 -20.140209198 -20.2739391327
-20.3900604248 -20.4875392914 -20.572259903 -20.6446609497 -20.7067298889
-20.7606506348 -20.8029594421 -20.8394908905 -20.8723907471 -20.9070606232
-20.9470291138 -20.9956607819 -21.056930542 -21.1338195801 -21.2303600311
-21.350019455 -21.4951496124 -21.6593093872 -21.8405208588 -22.0296001434
-22.2235202789 -22.4104690552 -22.5783100128 -22.7194309235 -22.8248405457
-22.8854808807 - 22.8950500488 - 22.8521900177 - 22.7594394684 - 22.6052398682
-22.402639389 -22.0864601135 -21.6560497284 -21.1153392792 -20.3539791107
-19.9061603546 -20.3162193298 -21.0212993622 -21.5286197662 -21.9758396149
-22.3512706757 -22.6443595886 -22.8578300476 -22.9793395996 -23.0130405426
```

```
-22.9518108368 -22.8017692566 -22.5598697662 -22.2347297668 -21.8205299377
-21.3181304932 -20.7324008942 -20.0650691986 -19.3236503601 -18.5139904022
-17.642829895 -16.7401199341 -15.7505702972 -14.6173295975 -13.4165000916
-12.2156600952 -11.0144300461 -9.83029079437 -8.66455936432 -7.51243686676
-6.38410282135 -5.27800798416 -4.2081360817 -3.17960095406 -2.18850493431
-1.2479159832 -.324236005545 .6012439727783 1.524726033211 2.434231042862
3.359998941422 4.324611186981 5.322971820831 6.362835884094 7.430605888367
8.516249656677 9.597002983093 10.64472007751 11.64521026611 12.55280971527
13.49477005005 14.75570964813 15.65380001068 15.28209018707 14.64323043823
14.63099002838 14.86091995239 15.33874988556 15.9973897934 16.71760940552
17.49474906921 18.25485992432 19.02296066284 19.79740905762 20.57513999939
21.34596061707 22.13076019287 22.94667053223 23.79581069946 24.68598937988
25.62458992004 26.62021064758 27.68721008301 28.83709907532 30.06143951416
31.34951972961 32.69396972656 34.08610153198 35.52307891846 37.00241851807
38.51860809326 40.06850814819 41.64318084717 43.23612976074 44.83543014526
46.42710876465 48.01528930664 49.58990097046 51.1601600647 52.72272109985
54.28675079346 55.86476898193 57.45140838623 59.05400085449 60.66139984131
62.27458953857 63.88024902344 65.47029876709 67.03840637207 68.57377624512
70.08371734619 71.5627822876 73.02361297607 74.46864318848 75.910987854
77.36412811279 78.83332824707 80.33380126953 81.85839080811 83.41581726074
84.99932098389 86.61134338379 88.25773620605 89.93820953369 91.68599700928
93.52382659912 95.49774932861 97.64344787598 99.92594146729 102.3071975708
104.7506027222 107.221496582 109.6853027344 112.1082992554 114.4824981689
116.7825012207 118.9989013672 121.1146011353 123.1230010986 125.0338973999
126.8554992676 128.5935058594 130.2606048584 131.8623962402 133.4151000977
134.946395874 136.4600982666 137.9718017578 139.4837036133 141.0028991699
142.5303955078 144.0684967041 145.6175994873 147.1781005859 148.7498931885
150.3325958252 151.9257049561 153.528503418 155.1405029297 156.7604064941
158.3876037598 160.0209960938 161.6596984863 163.3023071289 164.9483032227
166.5960998535 168.245300293 169.8945007324 171.5431976318 173.1902008057
174.8350067139 176.4765930176 178.1147003174 179.7481994629 181.3768005371
182.9996948242 184.6166992188 186.2270050049 187.8303985596 189.4261932373
191.0142974854 192.5941925049 194.1656036377 195.728302002 197.2819976807
198.8264007568 200.3614044189 201.8867034912 203.4024047852 204.908203125
206.404006958 207.8898010254 209.3654022217 210.8309936523 212.2863006592
213.7315063477 215.1665039062 216.591293335 218.0059967041 219.4105987549
220.8050994873 222.1896057129 223.5643005371 224.9290924072 226.2841949463
227.6298980713 228.9660949707 230.2929992676 231.6109008789 232.9197998047
234.2200012207 235.5117034912 236.7949066162 238.0700073242 239.337097168
240.5962982178 241.8477020264 243.0914001465 244.3273925781 245.5559997559
246.7769012451 247.9902954102 249.196105957 250.3943023682 251.5847930908
252.7678070068 253.9423980713 255.1103057861 256.2687072754
-33.0678100586 -32.6593513489 -32.3896408081 -32.2546882629 -32.1882705688
-32.1961097717 -32.2690086365 -32.3987007141 -32.5737304688 -32.7824211121
-33.0120391846 -33.248588562 -33.4790611267 -33.6884002686 -33.8639602661
-33.9906997681 -34.0568618774 -34.048160553 -33.9540901184 -33.7617683411
```

```
-33.4622688293 -33.0445594788 -32.501499176 -31.8243808746 -31.0078296661
-30.0457000732 -28.934299469 -27.670129776 -26.2509002686 -24.6756496429
-22.9431991577 -21.0548706055 -19.010269165 -16.8126106262 -14.4621496201
-11.9636297226 -9.31795215607 -6.53112888336 -3.60505795479 -.547016978264
2.639583110809 5.945962905884 9.36669254303 12.89124011993 16.51172065735
20.21586036682 23.99213027954 27.82659912109 31.69994926453 35.59519958496
39.47629928589 43.31781005859 47.05810928345 50.65362930298 54.02639007568
57,09764099121 59.86476898193 62.28007125854 64.34381866455 66.02021789551
67.34245300293 68.35137176514 69.04915618896 69.46327972412 69.58896636963
69.43640899658 69.00253295898 68.28804016113 67.29534912109 66.0277633667
64.49269104004 62.69762039185 60.65359115601 58.37205886841 55.8702507019
53.16387939453 50.28487014771 47.2592086792 44.14392089844 40.98595046997
37.87128067017 34.87397003174 32.11079025269 29.73854064941 27.66496086121
25.85173988342 24.26217079163 22.84874916077 21.57859039307 20.40395927429
19.28640937805 18.1799697876 17.05680084229 15.89256000519 14.51941013336
12.76179027557 10.78404998779 8.707891464233 6.594857215881 4.485515117645
2.530049085617 0.929516017437 -.502081990242 -1.913367033 -3.22730708122
-4.42491292953 -5.51208591461 -6.47619819641 -7.34360313416 -8.11975479126
-8.84079456329 -9.5615272522 -10.2918996811 -11.0587100983 -11.8534402847
-12.6859502792 -13.5336999893 -14.3697900772 -15.1882400513 -15.9561901093
-16.7002506256 -17.4414196014 -18.1142292023 -18.6502094269 -19.0987091064
-19.511680603 -19.8827705383 -20.2138996124 -20.5091304779 -20.7630805969
-20.9802494049 -21.1701602936 -21.3363208771 -21.4825000763 -21.6103305817
-21.7214298248 -21.8151893616 -21.8941192627 -21.9600906372 -22.0151996613
-22.0619392395 -22.099319458 -22.1334896088 -22.1671295166 -22.2077693939
-22.2618694305 -22.3280792236 -22.4083309174 -22.5042705536 -22.6191196442
-22.7534503937 -22.9063396454 -23.0706996918 -23.2433605194 -23.4189395905
-23.5970096588 -23.766330719 -23.9153003693 -24.0347805023 -24.1156597137
-24.1474208832 -24.1217594147 -24.0291595459 -23.8649291992 -23.6282997131
-23.322479248 -22.9428501129 -22.5035495758 -22.0152397156 -21.4541301727
-21.1667194366 -21.4785804749 -22.0400104523 -22.5272102356 -22.9675598145
-23.3286495209 -23.6108703613 -23.8033103943 -23.9109096527 -23.934709549
-23.8737201691 -23.7288398743 -23.5021305084 -23.1998100281 -22.818769455
-22.3561592102 -21.8166408539 -21.1995601654 -20.5096607208 -19.748380661
-18.9200305939 -18.0363998413 -17.0618896484 -15.9657201767 -14.7887201309
-13.5693702698 -12.3396596909 -11.1392698288 -9.94887733459 -8.75259876251
-7.56690311432 -6.40013790131 -5.27258205414 -4.20043897629 -3.18012309074
-2.21922492981 -1.29839599133 -.413473010063 .4691619873047 1.378851056099
2.315762996674.3.286422967911.4.291182041168.5.33563709259.6.415513038635
7.530478000641 8.660891532898 9.782764434814 10.90093994141 11.97484970093
13.13864040375 14.48066043854 15.4269695282 15.45604991913 15.14002037048
15.13074016571 15.32199001312 15.71652030945 16.25597000122 16.88375091553
17.56644058228 18.24617958069 18.94096946716 19.65276908875 20.37746047974
21.10689926147 21.85606002808 22.63744926453 23.45373916626 24.30971908569
25.21544075012 26.17860984802 27.20158004761 28.29421043396 29.4525604248
30.67951965332 31.97156906128 33.32078933716 34.72496032715 36.18154907227
```

```
37.68563079834 39.23352813721 40.8154296875 42.42238998413 44.03757095337
45.64513015747 47.24406051636 48.81935119629 50.38282012939 51.93479919434
53,48221969604 55,04030990601 56,60578918457 58,18336105347 59,76480102539
61.34817123413\ 62.92385864258\ 64.4842300415\ 66.02686309814\ 67.54402923584
69,04064941406 70.51376342773 71.97263336182 73.42188262939 74.86982727051
76.32599639893 77.79210662842 79.27764129639 80.77780151367 82.29696655273
83.83046722412 85.37963867188 86.94686889648 88.5348815918 90.15976715088
91.8205871582 93.65247344971 95.79627990723 98.1106262207 100.4763031006
102.8880004883 105.3225021362 107.7604980469 110.1763000488 112.5634994507
114.9005966187 117.1781997681 119.3746032715 121.4717025757 123.4604034424
125.3449020386 127.1156997681 128.7978057861 130.4028930664 131.9488983154
133.4723968506 134.978805542 136.483795166 137.9889068604 139.5009002686
141.0198059082 142.5484008789 144.0865020752 145.6349029541 147.1930999756
148.7613983154\ 150.3390045166\ 151.9257965088\ 153.5211029053\ 155.124206543
156.7342071533 158.3502960205 159.9716949463 161.5971984863 163.2261047363
164.8571929932 166.4897003174 168.1226043701 169.7550964355 171.3863983154
173.0157012939 174.6421966553 176.2653961182 177.8843994141 179.4989013672
181.108001709 182.7113952637 184.3085021973 185.8990020752 187.4821929932
189.0579986572 190.625793457 192.1855010986 193.7368011475 195.279296875
196.8126983643 198.337097168 199.8520050049 201.3574981689 202.853302002
204.3394012451 205.8155975342 207.2819976807 208.7384033203 210.1849060059
211.6213989258 213.0478057861 214.4642944336 215.870803833 217.2673950195
218.6540985107 220.0310058594 221.3981018066 222.7555999756 224.1035003662
225.4420928955 226.7713928223 228.0915985107 229.4028015137 230.7052001953
231.9990997314 233.2843933105 234.5615997314 235.8305969238 237.0917053223
238.3450927734 239.5908050537 240.8289031982 242.0594024658 243.2825012207
244.4980926514 245.7062988281 246.9069061279 248.1000061035 249.2855987549
250.4636993408 251.6343994141 252.7919006348 253.9400024414
-30.2240695953 -29.9847297668 -29.8010406494 -29.7220191956 -29.7252502441
-29.8066806793 -29.9566402435 -30.1665802002 -30.4244709015 -30.7182006836
-31.0344009399 -31.3585796356 -31.6771202087 -31.9743995667 -32.2373085022
-32.4502792358 -32.6011810303 -32.6753005981 -32.6619300842 -32.5478782654
-32.324131012 -31.9795799255 -31.5070590973 -30.8980808258 -30.1472396851
-29.2489395142 -28.1993694305 -26.9959793091 -25.6360797882 -24.1200408936
-22.4458599091 -20.6165599823 -18.6304092407 -16.4924602509 -14.2011404037
-11.7630300522 -9.17673683167 -6.44984483719 -3.58164405823 -.580506980419
2.552953958511 5.809576034546 9.186827659607 12.67471981049 16.2683391571
19.95710945129 23.73249053955 27.58359909058 31.49367904663 35.45038986206
39,4176902771 43,37765884399 47.25648880005 51.02529907227 54.5587310791
57.76745986938 60.64373016357 63.11682128906 65.20881652832 66.88440704346
68.18395996094 69.19143676758 69.89283752441 70.32404327393 70.47422027588
70.34620666504 69.9366607666 69.23816680908 68.25563049316 66.98432159424
65,43469238281\ 63.60861968994\ 61.51996994019\ 59.1760597229\ 56.59613037109
53.79288864136 50.80054855347 47.64181137085 44.38481903076 41.07331085205
37.8235206604 34.73825073242 31.89463043213 29.40345954895 27.22347068787
25.35437011719 23.72990036011 22.28409004211 20.97777938843 19.75724983215
```

```
18.58724021912 17.41575050354 16.20990943909 14.99577999115 13.53654956818
11.582759857189.3996124267587.1979970932014.9746050834662.73243188858
.7178729772568 - .796172976494 -2.06222701073 -3.30670809746 -4.46097421646
-5.53867006302 -6.54004096985 -7.45931720734 -8.30808639526 -9.09033966064
-9.83710861206 -10.5966100693 -11.3740301132 -12.1959295273 -13.0669202805
-13.98416996 -14.9253702164 -15.8313102722 -16.7048397064 -17.5184593201
-18.2775306702 -18.9768695831 -19.6028804779 -20.1483898163 -20.6148891449
-21.0176792145 -21.3666191101 -21.6749191284 -21.9459991455 -22.1783103943
-22.3789405823 -22.5564994812 -22.7122306824 -22.8515491486 -22.9739208221
-23.0821990967 -23.1747207642 -23.2527809143 -23.3173294067 -23.3689899445
-23.4116802216 -23.4448108673 -23.4768505096 -23.5085697174 -23.5528106689
-23.6178798676 -23.6985206604 -23.7985496521 -23.9141902924 -24.0449008942
-24.1920604706 -24.3483600616 -24.5087890625 -24.6744709015 -24.8381595612
-25.0028095245 -25.1561698914 -25.2877407074 -25.3869590759 -25.4484195709
-25.4555206299 -25.4047203064 -25.273059845 -25.0603294373 -24.7574291229
-24.3722896576 -23.9665393829 -23.5738105774 -23.2409496307 -22.9879493713
-22.9036197662 -23.0628890991 -23.3813304901 -23.7564201355 -24.137260437
-24.4487495422 -24.6863899231 -24.8367595673 -24.9060497284 -24.9035892487
-24.8245391846 -24.6770706177 -24.4566898346 -24.1742591858 -23.8225097656
-23.397069931 -22.8990192413 -22.3266792297 -21.6801490784 -20.9604892731
-20.1626396179 -19.2870903015 -18.3239994049 -17.2734107971 -16.1407299042
-14.9257497787 -13.6806297302 -12.4678201675 -11.2509803772 -10.0066204071
-8.7644071579 -7.528236866 -6.33630990982 -5.20974493027 -4.14576911926
-3,15971398354 -2,23403501511 -1,3880790472 -,552954018116 0,345459997654
1.281515002251 2.245978116989 3.248212099075 4.288937091827 5.375287055969
6.514730930328 7.69678401947 8.897393226624 10.12127017975 11.31571006775
12.49258995056 13.57814025879 14.41032028198 14.90627002716 15.1502199173
15.3566198349 15.58705043793 15.95215034485 16.41960906982 16.97208976746
17.58381080627 18.19570922852 18.83386039734 19.491979599 20.17359924316
20.86870956421 21.59066963196 22.34313964844 23.1318397522 23.95756912231
24.83011054993 25.75510025024 26.73461914062 27.77388954163 28.87595939636
30.04573059082 31.28451919556 32.58961105347 33.95936965942 35.39289093018
36.88405990601 38.42929840088 40.01807022095 41.63722991943 43.27254867554
44.90270996094 46.51264190674 48.08180999756 49.62572860718 51.15726852417
52.68527984619 54.2223815918 55.76557922363 57.31977081299 58.87670898438
60.43515014648 61.98619842529 63.5233001709 65.04582214355 66.54691314697
68.03214263916 69.4981918335 70.95394134521 72.40440368652 73.85417175293
75.31101989746 76.7725982666 78.24626922607 79.72514343262 81.21363067627
82.70536804199 84.20319366455 85.70638275146 87.21775817871 88.75254821777
90.26899719238 91.97287750244 94.09401702881 96.40464782715 98.72071838379
101.0822982788 103.470703125 105.8721008301 108.2741012573 110.664100647
113.0238037109 115.3432006836 117.6031036377 119.7830963135 121.8610992432
123.8087005615 125.6060028076 127.2845993042 128.8851928711 130.4304046631
131.9532012939 133.4593048096 134.9636993408 136.4678955078 137.9770965576
139.492401123 141.0151062012 142.546005249 144.0850982666 145.6329040527
147.1891937256 148.7539978027 150.3269042969 151.907699585 153.4956970215
```

```
155.0903930664 156.69090271 158.2964935303 159.9062042236 161.5193939209
163.1347045898 164.7516937256 166.3692016602 167.9866027832 169.6029052734
171.2174987793 172.829498291 174.4385070801 176.0435943604 177.6443939209
179,2400970459 180.8303985596 182.4145965576 183,992401123 185.5634002686
187.1271057129 188.6831054688 190.2312927246 191.7711029053 193.3025970459
194.8251953125 196.3388977051 197.8435058594 199.3388061523 200.8246002197
202.300994873 203.7677001953 205.2247924805 206.6721038818 208.1096038818
209.5372924805 210.9552001953 212.3632049561 213.761505127 215.1499938965
216.528793335 217.8979949951 219.2575073242 220.6076049805 221.9481964111
223.2796020508 224.6018981934 225.9152069092 227.2196960449 228.5155029297
229.8029022217 231.0818939209 232.3527984619 233.6157073975 234.870803833
236.1181945801 237.358001709 238.5903930664 239.8153991699 241.0330047607
242.2431945801 243.4459991455 244.6414031982 245.8294067383 247.0097961426
248.1829986572 249.3480072021 250.5063934326 251.6555023193
-27.384809494 -27.0799102783 -26.926990509 -26.9227905273 -26.9942893982
-27.1478004456 -27.3733901978 -27.661989212 -28.0012397766 -28.3783798218
-28.7796592712 -29.1898403168 -29.5949306488 -29.9785995483 -30.3274097443
-30.6251506805 -30.8594894409 -31.015209198 -31.0815200806 -31.0448493958
-30.8962802887 -30.6245002747 -30.2226600647 -29.6821193695 -28.9981403351
-28.1650295258 -27.1798801422 -26.040019989 -24.7439403534 -23.2917308807
-21.6827697754 -19.9194602966 -18.0015392303 -15.9331502914 -13.7139797211
-11.3492803574 -8.83868408203 -6.188144207 -3.39743590355 -.473062008619
2.584635972977 5.76842212677 9.077094078064 12.5025100708 16.04247093201
19.68794059753 23.43493080139 27.27346992493 31.1942691803 35.18495941162
39.22134017944 43.28395843506 47.30842971802 51.25370025635 54.96598815918
58.34386825562 61.35039901733 63.8593788147 65.94772338867 67.61276245117
68.8881072998 69.87979125977 70.58989715576 71.05535125732 71.25316619873
71.1704864502 70.80338287354 70.14457702637 69.19165802002 67.93890380859
66.39247894287 64.55638885498 62.44021987915 60.05363845825 57.41178894043
54.52967071533 51.43709945679 48.16073989868 44.76607131958 41.30461120605
37.90119171143 34.64929962158 31.65818023682 29.10969924927 26.89509963989
24.98158073425 23.31986045837 21.83082962036 20.47079086304 19.18732070923
17.94838905334 16.70878982544 15.40791034698 13.98587036133 12.32666969299
10.30278015137\ 8.087603569031\ 5.829595088959\ 3.555792093277\ 1.28998696804
-.712244987488 -2.17077088356 -3.34435892105 -4.47139215469 -5.52107810974
-6.51233911514 -7.45249319077 -8.34630775452 -9.19353103638 -9.99764537811
-10.7869195938 - 11.592590332 - 12.4255599976 - 13.3122797012 - 14.2678804398
-15.3172702789 -16.3854598999 -17.3709602356 -18.2897090912 -19.1290206909
-19.8864002228 -20.5657806396 -21.1693897247 -21.7010192871 -22.1636791229
-22.555639267 -22.8875808716 -23.1745891571 -23.422580719 -23.6350097656
-23.8192901611 -23.9833698273 -24.1290798187 -24.2617797852 -24.3808708191
-24.4886207581 -24.5830593109 -24.6625900269 -24.7281093597 -24.7792205811
-24.8192806244 -24.8488197327 -24.8757991791 -24.9031600952 -24.9471797943
-25.0177707672 -25.1094303131 -25.2308807373 -25.3680801392 -25.5129699707
-25.6702404022 -25.8257904053 -25.9789791107 -26.1372394562 -26.2917995453
-26.4432296753 -26.5835990906 -26.7006492615 -26.7860298157 -26.8350601196
```

```
-26.8341808319 -26.7771091461 -26.6393795013 -26.4103298187 -26.0718002319
-25.5948600769 -25.1516704559 -24.8800792694 -24.7385997772 -24.6588401794
-24.6481609344 -24.7767601013 -24.9806098938 -25.2439498901 -25.5332298279
-25.7548408508 -25.9088802338 -25.9837093353 -25.9919700623 -25.9368591309
-25.8235397339 -25.6608009338 -25.4418792725 -25.1715698242 -24.8449897766
-24.4510402679 -23.9891891479 -23.4549598694 -22.8467197418 -22.1630096436
-21.3960895538 -20.5426998138 -19.6066207886 -18.586479187 -17.4897193909
-16.3182106018 -15.0950803757 -13.8513097763 -12.5810003281 -11.2855100632
-9.97913169861 -8.66773033142 -7.40115404129 -6.20654392242 -5.0884771347
-4.08140802383 -3.15585207939 -2.31177306175 -1.49685895443 -.638985991478
.2585250139236 1.196583032608 2.180309057236 3.221993923187 4.316963195801
5,464842796326 6,664081096649 7,899598121643 9,155122756958 10,40213012695
11.56962013245 12.61548995972 13.52554035187 14.20998954773 14.74586009979
15.16635036469 15.51181983948 15.92642021179 16.39119911194 16.91682052612
17.48413085938 18.06595039368 18.67144012451 19.30014038086 19.95301055908
20,62611961365 21,32624053955 22,05624008179 22,81922912598 23,61825942993
24.45874977112 25.34622955322 26.2823600769 27.2719707489 28.32061004639
29.43514060974 30.62154960632 31.88484954834 33.22108840942 34.63019180298
36.10641098022 37.64714050293 39.2402305603 40.86980056763 42.52611160278
44.19799041748 45.83407974243 47.37530899048 48.87636947632 50.38190078735
51,88977050781 53,40711975098 54,93106842041 56,46384048462 57,99979019165
59.53681182861 61.06750106812 62.58602905273 64.09172058105 65.57846069336
67.05177307129 68.51119232178 69.96292114258 71.41340637207 72.86469268799
74.32200622559 75.7818069458 77.24684906006 78.71153259277 80.17533874512
81.63567352295 83.0920715332 84.54950714111 86.01291656494 87.49983978271
89.01294708252 90.69306945801 92.68521118164 94.85260772705 97.07688140869
99.35983276367 101.6839981079 104.0398025513 106.4113006592 108.7888031006
111.1540985107 113.4990997314 115.8046035767 118.0608978271 120.2602996826
122.3028030396 124.0808029175 125.7127990723 127.302696228 128.8518981934
130.382598877 131.8979034424 133.4093017578 134.9183959961 136.4306030273
137.9461975098 139.4674987793 140.9944000244 142.5278930664 144.0679016113
145.6150970459 147.1692962646 148.7306976318 150.2989959717 151.8739013672
153.4550018311 155.0415039062 156.6329040527 158.228302002 159.8269958496
161.4279022217 163.0303955078 164.633605957 166.2366943359 167.8388977051
169.4396057129 171.037902832 172.6333007812 174.2250061035 175.8126068115
177.395401001 178.9729003906 180.5446014404 182.1101989746 183.6690979004
185.220993042 186.7653961182 188.3022003174 189.8309020996 191.3513946533
192.8632965088 194.3665008545 195.8607025146 197.3459014893 198.8218994141
200.2884979248 201.7456970215 203.1934051514 204.6315002441 206.0601043701
207.4790039062 208.8881988525 210.2877960205 211.6777954102 213.0581970215
214.4290008545 215.7902984619 217.1421966553 218.4846954346 219.8179931641
221.1421966553 222.4573059082 223.7637023926 225.0612945557 226.350402832
227.6311035156 228.9037017822 230.1683044434 231.4250030518 232.6739959717
233.9154052734 235.149307251 236.3759002686 237.5950927734 238.8070983887
240.0117950439 241.209197998 242.399307251 243.5820007324 244.7574005127
245.9255981445 247.0863952637 248.2344970703 249.3733062744
```

```
-23.9910106659 -23.8624992371 -23.7954502106 -23.8430805206 -23.9811191559
-24.2049999237 -24.5043392181 -24.8697795868 -25.28840065 -25.7470493317
-26.2313709259 -26.7256393433 -27.2152690887 -27.6834697723 -28.1162796021
-28.4970703125 -28.8131408691 -29.0489692688 -29.193529129 -29.2331008911
-29.1587104797 -28.9591007233 -28.6275100708 -28.155620575 -27.5388698578
-26.7723293304 -25.8531608582 -24.7798805237 -23.5508003235 -22.167760849
-20.6293792725 -18.9402809143 -17.0987491608 -15.1114997864 -12.9759998322
-10.7000598907 -8.28046512604 -5.72551679611 -3.03159093857 -.206992000341
2.751681089401 5.836187839508 9.049341201782 12.3829202652 15.83905982971
19.40950965881 23.09516906738 26.88740921021 30.7828502655 34.77130889893
38.83530044556 42.95965957642 47.08675003052 51.17665863037 55.09339904785
58.71982955933 61.87353897095 64.39878845215 66.40447235107 68.02826690674
69.31025695801 70.32837677002 71.08927154541 71.62712097168 71.90779876709
71.89830780029 71.60349273682 71.00592041016 70.1067276001 68.88999176025
67.36715698242 65.53617095947 63.40999984741 60.99449920654 58.30686187744
55.36022186279 52.18756866455 48.81314086914 45.30416107178 41.70761871338
38.14265060425 34.68906021118 31.54343032837 28.94358062744 26.72286987305
24.76761054993 23.04289054871 21.49669075012 20.06598091125 18.70951080322
17.3876209259 16.05904960632 14.62802028656 12.97391986847 11.11270999908
9.067942619324 6.883442878723 4.622418880463 2.372215986252 .1617040038109
-1.77874994278 -3.20413088799 -4.35121583939 -5.43316411972 -6.4226398468
-7.35948419571 -8.26245117188 -9.15011310577 -10.0153598785 -10.8771896362
-11.7349901199 -12.6098804474 -13.54226017 -14.5331802368 -15.6153001785
-16.7986907959 -17.978219986 -19.0163002014 -19.9586696625 -20.8016490936
-21.545759201 -22.2104701996 -22.7933101654 -23.3114395142 -23.7611694336
-24.1419792175 -24.4616794586 -24.7307491302 -24.9572105408 -25.1491298676
-25.3157100677 -25.4654407501 -25.600320816 -25.727930069 -25.8454093933
-25.9556007385 -26.0543708801 -26.1383895874 -26.207780838 -26.260969162
-26.3016204834 -26.3291091919 -26.3521595001 -26.3734207153 -26.4082393646
-26.4685897827 -26.5672206879 -26.7145500183 -26.883310318 -27.0471496582
-27.2001991272 -27.3395900726 -27.4779090881 -27.6317901611 -27.7847194672
-27.9279403687 -28.0527992249 -28.1557407379 -28.2294406891 -28.2710609436
-28.267370224 -28.2156105042 -28.0909805298 -27.8807601929 -27.5679397583
-27.0756797791 -26.6335296631 -26.4704303741 -26.4431591034 -26.4275093079
-26.4678707123 -26.5914306641 -26.7428398132 -26.9191799164 -27.0835609436
-27.1849098206 -27.2355899811 -27.2249298096 -27.1570491791 -27.0304908752
-26.8661308289 -26.6813907623 -26.4654693604 -26.2081699371 -25.8999404907
-25.5313301086 -25.0984191895 -24.5962200165 -24.0197601318 -23.3689594269
-22.633600235 -21.8101806641 -20.9028892517 -19.9120502472 -18.8473300934
-17.7224998474 -16.5285205841 -15.2611103058 -13.9451398849 -12.610329628
-11.2513399124 -9.87254524231 -8.51695728302 -7.2199177742 -6.03755998611
-5.01474523544 -4.10704803467 -3.26542592049 -2.45187997818 -1.62602496147
-.771062016487\ .1288329958916\ 1.092543005943\ 2.134985923767\ 3.244579076767
4.397070884705\ 5.596826076508\ 6.83393907547\ 8.083943367004\ 9.325618743896
10.502409935 11.57474994659 12.54615974426 13.36411952972 14.06622982025
14.66300964355 15.17238044739 15.69340991974 16.20643043518 16.7422504425
```

```
17.29648017883 17.86878967285 18.46475028992 19.0782699585 19.71718025208
20.37548065186 21.06108093262 21.77189064026 22.5138092041 23.28795051575
24.09906959534 24.95066070557 25.84613990784 26.78985977173 27.78948974609
28.84952926636 29.98483085632 31.20441055298 32.50542068481 33.89160919189
35.35446166992 36.89002990723 38.48611068726 40.11981964111 41.78400039673
43.48139953613 45.13454818726 46.65047073364 48.11727142334 49.60494995117
51.0950088501 52.59426879883 54.10029983521 55.61328887939 57.13006973267
58.64841079712 60.16323852539 61.66857910156 63.16101074219 64.63382720947
66.09411621094 67.54501342773 68.9926071167 70.4423828125 71.89431762695
73.35331726074 74.81265258789 76.27467346191 77.73017883301 79.17707061768
80.61431884766 82.03910064697 83.46401977539 84.89470672607 86.36755371094
87.91693115234 89.59118652344 91.43578338623 93.42265319824 95.5216293335
97.7099609375 99.95971679688 102.2590026855 104.5907974243 106.9448013306
109.3030014038\ 111.6583023071\ 113.9889984131\ 116.2855987549\ 118.5705032349
120,68699646 122.454498291 124.0606994629 125.6623001099 127.2255020142
128.7716064453 130.3031005859 131.8265075684 133.3457946777 134.8647003174
136.3849029541 137.9075927734 139.433807373 140.9640960693 142.4990997314
144.0393981934 145.5852966309 147.1371002197 148.6949005127 150.258605957
151.8278045654 153.4019927979 154.9806976318 156.5630950928 158.1486053467
159.7362976074 161.3255004883 162.9152984619 164.5050964355 166.0939941406
167.6815032959 169.2666931152 170.8491973877 172.4281005859 174.0030975342
175.5733032227 177.1385955811 178.6981964111 180.2518005371 181.7989959717
183.3392944336 184.8722991943 186.3979034424 187.9156036377 189.4252929688
190.9266052246 192.4194030762 193.9033050537 195.37840271 196.8444976807
198.3014984131 199.7490997314 201.1873931885 202.616394043 204.0359039307
205.4459991455 206.846496582 208.2375946045 209.6192016602 210.991394043
212.3542022705 213.7075958252 215.0516967773 216.3865966797 217.7124023438
219.029296875 220.3372039795 221.636505127 222.9272003174 224.2095031738
225.4835968018 226.7496032715 228.0077056885 229.258102417 230.5009002686
231.7362060547 232.9640960693 234.1847991943 235.3981933594 236.6045074463
237.803604126 238.9954986572 240.1802062988 241.3576965332 242.5278930664
243.69090271 244.845993042 245.9945983887 247.1342926025
-20.5999393463 -20.3927097321 -20.3503093719 -20.4702606201 -20.6729297638
-20.9651508331 -21.3362503052 -21.7763595581 -22.2722492218 -22.8101291656
-23.3753204346 -23.9514007568 -24.5234508514 -25.0739707947 -25.5887699127
-26.050579071 -26.4465808868 -26.7607307434 -26.982049942 -27.0964603424
-27.0952396393 -26.9668998718 -26.7052307129 -26.3018608093 -25.7530899048
-25.0539894104 -24.2030200958 -23.198720932 -22.041009903 -20.7315101624
-19 2707996368 -17.6629295349 -15.9082803726 -14.0124197006 -11.9749002457
-9.80187416077 -7.49180412292 -5.05074882507 -2.47629594803 .2258609980345
3.058736085892 6.017004013062 9.104054450989 12.31476020813 15.65287971497
19.11341094971 22.69981956482 26.40678977966 30.2342300415 34.17390823364
38.21451950073 42.33802032471 46.51168823242 50.69889831543 54.82904052734
58.88134002686 62.35414123535 64.72083282471 66.47396850586 68.03736877441
69,35749816895 70.47045898438 71.35517883301 72.01657867432 72.41854095459
72.52604675293 72.33508300781 71.82897186279 71.00315856934 69.84477233887
```

```
68.36039733887 66.55193328857 64.42846679688 61.99763870239 59.27587890625
56.28062820435 53.04430007935 49.60021972656 46.0008392334 42.29285049438
38.57386016846 34.91173934937 31.59519958496 28.967710495 26.7514591217
24.73041915894 22.91645050049 21.29537010193 19.78376960754 18.33502960205
16.91431999207 15.45516014099 13.88066005707 12.09045982361 10.13241004944
8.039890289307 5.860352039337 3.608985900879 1.404785990715 -.646066009998
-2.45309996605 -3.88863110542 -5.0916261673 -6.172123909 -7.14691495895
-8.06505489349 -8.96221923828 -9.87483215332 -10.7959604263 -11.7601099014
-12.7320098877 -13.6984996796 -14.7535495758 -15.9671096802 -17.2574501038
-18.5325603485 -19.7441196442 -20.8034706116 -21.7415409088 -22.5640106201
-23.2833099365 -23.9262599945 -24.4916305542 -24.9940891266 -25.4325904846
-25.8021697998 -26.1097698212 -26.3611602783 -26.5666007996 -26.7364807129
-26.8830795288 -27.0165596008 -27.1399307251 -27.2632007599 -27.3817691803
-27.4962406158 -27.602060318 -27.6927700043 -27.7681007385 -27.825920105
-27.869140625 -27.8975791931 -27.9171791077 -27.9308300018 -27.9475002289
-27.9685707092 -28.0501594543 -28.2546195984 -28.4882602692 -28.6681194305
-28.8059406281 -28.8955993652 -28.9934406281 -29.1606292725 -29.3348808289
-29.4654903412 -29.5697994232 -29.6590099335 -29.7253494263 -29.7632102966
-29.7663707733 -29.7295093536 -29.6428909302 -29.4989891052 -29.2786903381
-28.3274307251 -28.4793605804 -28.6287994385 -28.7063598633 -28.7318897247
-28.7053203583 -28.6430492401 -28.556640625 -28.4161701202 -28.1833400726
-27.934299469 -27.7386207581 -27.5404701233 -27.2945995331 -27.0004501343
-26,6496696472 -26,2397708893 -25,7639503479 -25,2178592682 -24,5981998444
-23.8960609436 -23.1041908264 -22.2278499603 -21.2662391663 -20.2293395996
-19.1210098267 -17.9347000122 -16.6719799042 -15.3507499695 -14.0019903183
-12.6118402481 -11.1749200821 -9.71880722046 -8.24772357941 -6.93396997452
-5.95648002625 -5.13142681122 -4.30755519867 -3.49522209167 -2.67123508453
-1.83334994316 -.972450017929 -3.9363001e-02 1.014721989632 2.142622947693
3.301395893097 4.494588851929 5.71848487854 6.955230236053 8.19415473938
9.387515068054 10.49228954315 11.52116966248 12.44036960602 13.27266025543
14.00374031067 14.65590000153 15.28129005432 15.87005996704 16.44387054443
17.01453018188 17.59987068176 18.20084953308 18.81825065613 19.45437049866
20.10882949829 20.78479957581 21.48366928101 22.20832061768 22.96202087402
23.74711990356 24.56753921509 25.42594909668 26.32671928406 27.27742958069
28.2843208313 29.36758041382 30.54019927979 31.80274009705 33.16857147217
34.62009811401 36.15076065063 37.74486160278 39.37409973145 41.02843093872
42.6955909729 44.32233810425 45.85007095337 47.33246994019 48.81517028809
50.29605102539 51.78179931641 53.27125930786 54.76668167114 56.26573944092
57,7674407959 59.26906967163 60.768699646 62.25381088257 63.70909118652
65.15135955811 66.59338378906 68.0372467041 69.48728179932 70.94235229492
72.40525817871 73.86916351318 75.33341217041 76.78765106201 78.22473907471
79.64792633057 81.05462646484 82.45906066895 83.86534881592 85.31775665283
86.84977722168 88.47058868408 90.21865081787 92.07747650146 94.05516815186
96.1396484375 98.3034362793 100.5329971313 102.8117980957 105.1287002563
107.46900177 109.817199707 112.1458969116 114.4423980713 116.6929016113
```

```
118.7921981812 120.6264038086 122.3125991821 123.9536972046 125.5503997803
127.1230010986 128.6748046875 130.2165985107 131.7501068115 133.2803955078
134.8081970215 136.3359069824 137.8639984131 139.3937988281 140.9259033203
142.4617004395 144.0012969971 145.5457000732 147.0948944092 148.6492004395
150.2080993652 151.7716064453 153.3390960693 154.9098968506 156.4835968018
158.0592041016 159.6360931396 161.2135925293 162.7910003662 164.3675994873
165.9425964355 167.5155029297 169.0856933594 170.6524047852 172.2151947021
173.7734985352 175.3269042969 176.8746948242 178.4167938232 179.9523925781
181.4813995361 183.0032958984 184.5178985596 186.0247955322 187.5238037109
189.0146026611 190.4969940186 191.9707946777 193.4358978271 194.8921051025
196.3394012451 197.7774963379 199.2064971924 200.6262969971 202.0366973877
203.4378967285 204.8296966553 206.2122039795 207.5854034424 208.9492950439
210.3040008545 211.6493988037 212.9857025146 214.3128967285 215.6311950684
216.9405975342 218.2413024902 219.5334014893 220.8170928955 222.0924987793
223.3598022461 224.6192016602 225.870803833 227.1148071289 228.3513031006
229.5803985596 230.8022003174 232.0169067383 233.2245025635 234.4250030518
235.6183929443 236.8047943115 237.9839935303 239.1560974121 240.3209991455
241.4788970947 242.629699707 243.7680053711 244.8975067139
-16.6063194275 -16.5817699432 -16.6243190765 -16.7911605835 -17.0562496185
-17.4145393372 -17.8549594879 -18.3673095703 -18.9378509521 -19.5524501801
-20.1958007812 -20.8511505127 -21.5029697418 -22.1334095001 -22.7277107239
-23.2683601379 -23.7420806885 -24.1326904297 -24.4289398193 -24.6167507172
-24.687330246 -24.6293506622 -24.4368190765 -24.1018009186 -23.6209907532
-22.9903106689 -22.2086296082 -21.2759609222 -20.1923103333 -18.9614200592
-17.5833797455 -16.0646591187 -14.4052600861 -12.612830162 -10.6852502823
-8.63213634491 -6.44749879837 -4.14203119278 -1.70788395405 .8455780148506
3.526802062988 6.328362941742 9.258633613586 12.31221008301 15.49705982208
18.80973052979 22.25708961487 25.83601951599 29.550989151 33.39326858521
37.35948181152 41.42673110962 45.58041000366 49.79339981079 54.00180053711
58.34614181519 62.07033920288 64.34353637695 65.96095275879 67.58881378174
69.01481628418 70.28453063965 71.35119628906 72.17999267578 72.75051116943
73.010597229 72.9616317749 72.57196807861 71.84673309326 70.76731872559
69.34454345703 67.57479858398 65.47219085693 63.04132080078 60.3048286438
57.27885055542 53.99996948242 50.50609970093 46.84162139893 43.03998947144
39.21796035767 35.39081954956 31.93473052979 29.26231002808 26.98158073425
24.83440971375 22.88175010681 21.15963935852 19.58967971802 18.08708953857
16.56784057617 14.9598197937 13.21984004974 11.32081985474 9.308330535889
7.198966026306 5.03912115097 2.817606925964 0.691888988018 -1.19410002232
-2.87024998665 -4.34405708313 -5.63015413284 -6.74824476242 -7.74692821503
-8.68078327179 -9.58757400513 -10.5319595337 -11.5345697403 -12.6529102325
-13.8251199722 -14.9664897919 -16.2002506256 -17.6515102386 -19.139509201
-20.4633903503 -21.672990799 -22.717710495 -23.6207695007 -24.4022102356
-25.0807590485 -25.7019805908 -26.255569458 -26.7505397797 -27.1781101227
-27.5377902985 -27.8325691223 -28.0704994202 -28.2594299316 -28.4096107483
-28.5351295471 -28.6486301422 -28.7610607147 -28.8821907043 -29.0059394836
-29.1281299591 -29.2412605286 -29.340549469 -29.4239597321 -29.4881801605
```

```
-29.5362606049 -29.5660190582 -29.5835990906 -29.5900096893 -29.5955200195
-29.583530426 -29.6413402557 -29.8807601929 -30.1520805359 -30.3304195404
-30.4533691406 -30.5045604706 -30.564699173 -30.7418193817 -30.9290008545
-31.0453090668 -31.1331996918 -31.2143192291 -31.2763195038 -31.3142604828
-31.326499939 -31.3079395294 -31.2598400116 -31.1849002838 -31.072769165
-30.9216098785 -30.732749939 -30.4504909515 -30.2166900635 -30.1503791809
-30.1840400696 -30.3451194763 -30.4873504639 -30.4795303345 -30.3928108215
-30.2618103027 - 30.0995998383 - 29.9436206818 - 29.7417793274 - 29.4172401428
-29.0925292969 -28.8794708252 -28.6853599548 -28.4375801086 -28.1508598328
-27.8118095398 -27.4171905518 -26.9626407623 -26.4415206909 -25.853269577
-25.1839599609 -24.4281101227 -23.5859298706 -22.6534996033 -21.6371707916
-20.5356903076 -19.3527202606 -18.1027507782 -16.7901802063 -15.4418296814
-14.0385503769 -12.5698795319 -11.0577201843 -9.45515441895 -8.02365779877
-7.0642490387 -6.28430223465 -5.44424819946 -4.6128578186 -3.77111792564
-2.91957592964 -2.0739068985 -1.15800702572 -9.7278997e-02 1.039281010628
2.188441038132 3.36865901947 4.57065820694 5.787746906281 7.027625083923
8.241605758667 9.385809898376 10.47187995911 11.46761989594 12.3902797699
13.22881984711 13.99543952942 14.72723007202 15.40369987488 16.03846931458
16.64958000183 17.26758956909 17.8906993866 18.52305030823 19.16765022278
19.82402992249 20.49721908569 21.18787956238 21.90018081665 22.63677978516
23.40023040771 24.19417953491 25.02121925354 25.88570022583 26.79453086853
27.75435066223 28.78297042847 29.89712905884 31.11897087097 32.46691894531
33.91812133789 35.44659042358 37.03102111816 38.64548873901 40.2728805542
41.89049911499 43.48054885864 45.02388000488 46.53295898438 48.02067184448
49.49589920044 50.97061920166 52.44557189941 53.92496871948 55.40771102905
56.89347839355 58.38092041016 59.87266921997 61.35028839111 62.78969955444
64.21732330322 65.65223693848 67.09269714355 68.5425567627 70.00051879883
71.46880340576 72.93921661377 74.41240692139 75.87184143066 77.3083190918
78.72709655762 80.12172698975 81.51184082031 82.89855957031 84.31976318359
85.8120803833 87.37619781494 89.03872680664 90.79724121094 92.66413116455
94.63912200928 96.70680236816 98.85748291016 101.0783004761 103.3535995483
105.6681976318 107.9990005493 110.3082962036 112.5711975098 114.7478027344
116.8076019287 118.7162017822 120.5048980713 122.2064971924 123.8439025879
125.4483032227 127.0246963501 128.5877990723 130.1385040283 131.6824951172
133,2205963135 134.7552032471 136.2872009277 137.8184967041 139.3497924805
140.8827972412 142.4181060791 143.9568939209 145.499206543 147.0457000732
148.5960998535 150.1504058838 151.7080993652 153.2687072754 154.8318023682
156.3963928223 157.9622039795 159.5283966064 161.0944061279 162.6593017578
164.2227935791 165.783996582 167.3424987793 168.8975067139 170.4486999512
171.9954986572 173.537399292 175.0738067627 176.604598999 178.1291046143
179.6470031738 181.1580047607 182.6618041992 184.1580047607 185.6464996338
187.1268005371 188.5989990234 190.0626983643 191.5178985596 192.9642944336
194.4019012451 195.8305053711 197.2501068115 198.6607055664 200.0621032715
201.4542999268 202.8374023438 204.2113037109 205.5760040283 206.9315032959
208.2779998779 209.6152954102 210.9436950684 212.2631988525 213.5738983154
214.875793457 216.1690979004 217.453994751 218.7306060791 219.9990997314
```

```
221.2595062256 222.5122070312 223.7570953369 224.9945983887 226.2247009277
227.4476013184 228.663192749 229.8719024658 231.0735015869 232.2680969238
233.4557952881 234.636505127 235.8101959229 236.9768981934 238.136505127
239.2891998291 240.43409729 241.5727996826 242.7026977539
-12.6135797501 -12.4971399307 -12.5576295853 -12.7933797836 -13.1184902191
-13.5402898788 -14.047419548 -14.6292600632 -15.2717599869 -15.960149765
-16.6789302826 -17.4106292725 -18.1395397186 -18.8470897675 -19.5184497833
-20.1354103088 -20.684709549 -21.1496295929 -21.5190505981 -21.7785301208
-21.9196300507 -21.9308490753 -21.8068294525 -21.5396595001 -21.1271305084
-20.5653190613 -19.8547096252 -18.9954891205 -17.9898109436 -16.8413505554
-15.5525503159 -14.1297597885 -12.576210022 -10.8990898132 -9.09816265106
-7.18017196655 -5.14177799225 -2.99071907997 -0.72184497118 1.659389019012
4.159778118134 6.775946140289 9.515877723694 12.37810993195 15.37121009827
18.49531936646 21.75816917419 25.16058921814 28.70878982544 32.40008163452
36.22929000854 40.18162918091 44.23136138916 48.34579086304 52.4648399353
56.57849121094 60.17210006714 62.7223815918 64.71087646484 66.56799316406
68.23017120361 69.73182678223 71.02184295654 72.07454681396 72.85452270508
73.31832122803 73.44759368896 73.20728302002 72.60498046875 71.63857269287
70.30330657959 68.59281158447 66.5267868042 64.12222290039 61.39532089233
58.36280059814 55.06351852417 51.54016113281 47.83095932007 43.9680480957
40.07424163818 36.23192977905 32.74879837036 29.9558391571 27.49109077454
25.09966087341 22.91246032715 21.06316947937 19.45959091187 18.01468086243
16.50386047363 14.6859998703 12.71568012238 10.70370960236 8.650446891785
6.552186012268 4.435853004456 2.298281908035 .2676939964294 -1.55235898495
-3.20529007912 -4.6950712204 -6.03632116318 -7.209608078 -8.25873088837
-9.23458576202 -10.1749601364 -11.1225004196 -12.1997299194 -13.5750303268
-15.0692396164 -16.534620285 -18.0458393097 -19.6450500488 -21.2018508911
-22.5688400269 -23.7697105408 -24.7762794495 -25.6203594208 -26.3240604401
-26.9382591248 -27.5374603271 -28.0915107727 -28.5876903534 -29.0144901276
-29.3593196869 -29.6383705139 -29.8685092926 -30.0479698181 -30.1783905029
-30.2798900604 -30.3679008484 -30.4639396667 -30.5929603577 -30.7320194244
-30.8632698059 -30.9843597412 -31.0930900574 -31.1860103607 -31.2583503723
-31.3125591278 -31.3444404602 -31.3614902496 -31.3672409058 -31.3708496094
-31.3748092651 -31.4372596741 -31.6215305328 -31.8341197968 -31.991519928
-32.1053085327 -32.1705093384 -32.24451828 -32.3896217346 -32.5437698364
-32.6557807922 -32.7447509766 -32.8226089478 -32.8847694397 -32.9258117676
-32.9457817078 -32.9403114319 -32.913269043 -32.8598403931 -32.7883300781
-32.6920394897 -32.5407600403 -32.3163604736 -32.1040000916 -32.0123786926
-32.0088310242 -32.0854187012 -32.1399688721 -32.0837593079 -31.9520606995
-31.7722606659 -31.5614700317 -31.3423500061 -31.0837993622 -30.750120163
-30.4165000916 -30.1507892609 -29.9075298309 -29.647939682 -29.3607196808
-29.0256500244 -28.6415901184 -28.2018795013 -27.7037696838 -27.1436805725
-26.507730484 -25.7890090942 -24.9829902649 -24.0787506104 -23.0836200714
-21.9955501556 -20.823469162 -19.5814094543 -18.2777900696 -16.9273891449
-15.527589798 -14.0864601135 -12.5962896347 -11.0322999954 -9.60520362854
-8.52752113342 -7.61488389969 -6.70963478088 -5.82191801071 -4.9303021431
```

```
-4.03980922699 -3.14927601814 -2.20787906647 -1.16191601753 -5.6101002e-02
1.06919503212 2.225146055222 3.41176199913 4.620611190796 5.854506015778
7.079698085785 8.265295028687 9.408330917358 10.47721004486 11.48194026947
12.4101896286 13.27423000336 14.08743000031 14.84154033661 15.54006958008
16.20653915405 16.871509552 17.53145027161 18.18964958191 18.84962081909
19.51589012146 20.1914691925 20.88022041321 21.58488082886 22.30971908569
23.05677032471 23.83045959473 24.63314056396 25.47002983093 26.34511947632
27.26482009888 28.23744010925 29.2654800415 30.41979980469 31.77651977539
33.25273895264 34.77787017822 36.34468078613 37.93502044678 39.53123092651
41.11492156982 42.68294906616 44.21918106079 45.73239898682 47.22063827515
48.69124984741 50.15756988525 51.62107849121 53.08662033081 54.55363082886
56.02276992798 57.49285125732 58.96371078491 60.42322921753 61.85752105713
63.28342056274 64.71468353271 66.15339660645 67.60378265381 69.06548309326
70.54089355469 72.02285003662 73.50981140137 74.98142242432 76.42640686035
77.84677124023 79.22901153564 80.59805297852 81.96212005615 83.34799194336
84.79376983643 86.29920959473 87.88450622559 89.55133056641 91.31369018555
93.18115234375 95.1524810791 97.21929931641 99.3829498291 101.615196228
103.8970031738 106.2009963989 108.4835968018 110.7127990723 112.8529968262
114.9045028687 116.8395996094 118.6818008423 120.4327011108 122.1116027832
123.7509994507 125.3572998047 126.9446029663 128.5149993896 130.0744934082
131.624206543 133.1672973633 134.7048034668 136.2391052246 137.771194458
139.3032073975 140.8358001709 142.3706054688 143.907699585 145.4481048584
146.9915008545 148.5379943848 150.0872955322 151.6390991211 153.1927032471
154.7476043701 156.3032989502 157.8591003418 159.4145050049 160.9687042236
162.5213012695 164.0715026855 165.6190032959 167.1629943848 168.7030944824
170.2388000488 171.7696075439 173.2951049805 174.8148040771 176.3283996582
177.8356018066 179.3359069824 180.828994751 182.3146972656 183.7928009033
185.2628936768 186.7250061035 188.178604126 189.6239013672 191.0605010986
192.488494873 193.9075927734 195.3179016113 196.7191925049 198.1114959717
199.4947967529 200.8690948486 202.2342987061 203.5904998779 204.9376983643
206.2758026123 207.6051025391 208.9255065918 210.2371063232 211.5401000977
212.8345031738 214.1204071045 215.3979949951 216.6674041748 217.9288024902
219.1822967529 220.4281005859 221.6663970947 222.8972930908 224.1208953857
225.3374023438 226.5467987061 227.7492980957 228.9449005127 230.133605957
231.3155059814 232.4904937744 233.6585998535 234.8197937012 235.9739990234
237.1213989258 238.2619934082 239.3903045654 240.5101928711
-7.97293806076 -8.04432296753 -8.18805885315 -8.46495437622 -8.84739589691
-9.329870224 -9.9007062912 -10.5489902496 -11.2601900101 -12.0192699432
-12.8101196289 -13.6150798798 -14.4178104401 -15.1996297836 -15.9450302124
-16.6358108521 -17.2581005096 -17.7952709198 -18.2358493805 -18.5655002594
-18.7756004333 -18.8549995422 -18.7986392975 -18.5990104675 -18.2544994354
-17.7621707916 -17.1233196259 -16.3395900726 -15.4139699936 -14.3516902924
-13.1576795578 -11.8388795853 -10.3978004456 -8.84561252594 -7.17851781845
-5.41048812866 -3.53395009041 -1.56088995934 .5197380185127 2.698189020157
4.987946033478 7.382513046265 9.896335601807 12.52670955658 15.28779029846
18.17997932434 21.21598052979 24.39789009094 27.73213005066 31.22114944458
```

```
34.85599136353 38.63336181641 42.50717926025 46.44498062134 50.32802963257
54.05162811279 57.43204879761 60.31951904297 62.80374908447 65.01605224609
66,97828674316 68.77545928955 70.34439086914 71.66815948486 72.705909729
73.40744018555 73.7546081543 73.69281768799 73.24389648438 72.41361999512
71.19342803955 69.56471252441 67.56143188477 65.2028427124 62.50775909424
59.48960113525 56.19343948364 52.66305923462 48.93753814697 45.04277038574
41,12554168701 37,30841064453 33,7587890625 30,72713088989 28,00807952881
25.3745803833 23.02362060547 21.0861492157 19.40773010254 17.97372055054
16.45158004761 14.46113967896 12.31435012817 10.24087047577 8.17590045929
6.103804111481 4.052709102631 2.005701065063 5.47519997e-02 -1,75643002987
-3.43029999733 -4.9579911232 -6.35306787491 -7.58433008194 -8.70265388489
-9.74160861969 -10.7571697235 -11.7632102966 -12.9506502151 -14.6120100021
-16.4500102997 -18.2644004822 -20.0806102753 -21.8130397797 -23.4212799072
-24.8070392609 -25.9796390533 -26.9246101379 -27.6910305023 -28.3176994324
-28.8717498779 -29.4518203735 -29.9970302582 -30.4901790619 -30.9142799377
-31.2474594116 -31.5166893005 -31.7493095398 -31.9300708771 -32.0517311096
-32.1422805786 -32.2107696533 -32.2975387573 -32.4322090149 -32.580619812
-32.7185096741 -32.8458213806 -32.9665107727 -33.0735206604 -33.1555213928
-33.2169799805 -33.2488212585 -33.264251709 -33.2682991028 -33.2761497498
-33.3044815063 -33.3645401001 -33.4694595337 -33.5933990479 -33.7103118896
-33.8161506653 -33.9078788757 -33.9989089966 -34.1072883606 -34.2181587219
-34.323009491 -34.4173088074 -34.4958190918 -34.5591812134 -34.603351593
-34.6303291321 -34.6357116699 -34.6206588745 -34.5709190369 -34.499961853
-34.4016304016 -34.2710189819 -34.1175117493 -33.9658317566 -33.8697013855
-33.808681488 -33.7755203247 -33.7269210815 -33.6300582886 -33.4816398621
-33.2826309204 -33.0443611145 -32.7744407654 -32.4785995483 -32.1585197449
-31.8356609344 -31.5186500549 -31.2157897949 -30.9298496246 -30.6324501038
-30.2925605774 -29.9113998413 -29.4809303284 -28.9976291656 -28.4596996307
-27.8573799133 -27.1840801239 -26.4181594849 -25.542219162 -24.562669754
-23.4884700775 -22.3311100006 -21.1023101807 -19.8096504211 -18.46159935
-17.0719108582 -15.6699399948 -14.2442798615 -12.7767801285 -11.3859796524
-10.1743297577 -9.08494853973 -8.07433700562 -7.11228084564 -6.15470600128
-5.20193719864 -4.24199676514 -3.25472593307 -2.21814107895 -1.14443397522
-4.6066001e-02 1.082883000374 2.248524904251 3.449645042419 4.68351984024
5.930579185486 7.160315036774 8.358075141907 9.488092422485 10.56015968323
11.56249046326 12.50218963623 13.3868598938 14.21020030975 14.97807025909
15.70654964447 16.42690086365 17.13039970398 17.82019042969 18.50233078003
19.18341064453 19.86710929871 20.55809020996 21.25993919373 21.97719955444
22.71257972717 23.47129058838 24.25539016724 25.07163047791 25.92155075073
26.81113052368 27.74739074707 28.70926094055 29.80571937561 31.16127967834
32.64395904541 34.14686965942 35.6856803894 37.24467086792 38.80881881714
40.36502838135 41.91017913818 43.43408966064 44.93970108032 46.42245864868
47.88877868652 49.34828948975 50.80165100098 52.25455093384 53.70634078979
55.15866088867 56.6092414856 58.05559158325 59.49571990967 60.92589187622
62.35317993164 63.78210067749 65.21872711182 66.66805267334 68.13134002686
69.61135864258 71.10246276855 72.60249328613 74.09506988525 75.56519317627
```

```
76.99376678467 78.36180877686 79.69848632812 81.03124237061 82.38340759277
83.78515625 85.23779296875 86.76030731201 88.3521270752 90.02426147461
91.78707885742 93.64935302734 95.63067626953 97.73941040039 99.94077301025
102.1904983521 104.456199646 106.6998977661 108.8955993652 111.0111999512
113.0514984131 114.9997024536 116.8678970337 118.6529998779 120.3705978394
122.0462036133 123.6824035645 125.2949981689 126.8851013184 128.4606933594
130.0223999023 131.574798584 133.1186981201 134.6571960449 136.19140625
137.7238006592 139.2552032471 140.7875976562 142.321105957 143.8567962646
145.3946075439 146.9347991943 148.4770965576 150.0211029053 151.5666046143
153.1127929688 154.6595001221 156.2057952881 157.7514953613 159.2958068848
160.8381958008 162.3780975342 163.9151000977 165.4485931396 166.9781036377
168.5030975342 170.0233001709 171.5381011963 173.0471954346 174.550201416
176.0467987061 177.5364990234 179.0193023682 180.4945983887 181.9624023438
183.4223937988 184.8744049072 186.3180999756 187.7534942627 189.1804962158
190.5988006592 192.0084991455 193.4093017578 194.8014068604 196.1846923828
197.5590057373 198.9243927002 200.2808990479 201.6284942627 202.9671936035
204.2971038818 205.6181945801 206.9306030273 208.2342987061 209.5294036865
210.816192627 212.0946044922 213.3648071289 214.6269073486 215.8811950684
217.1277008057 218.3665924072 219.5980987549 220.8224029541 222.0393981934
223.24949646 224.4526062012 225.6488952637 226.838394165 228.0211029053
229.1970977783 230.3663024902 231.528793335 232.6844024658 233.8330993652
234.9752960205 236.1098022461 237.2382965088 238.3583068848
-3.33150696754 -3.29812097549 -3.45260906219 -3.79405498505 -4.23092508316
-4.7710108757 -5.40238523483 -6.11373186111 -6.8903298378 -7.71656608582
-8.57622623444 -9.45093917847 -10.3243703842 -11.1771202087 -11.9938001633
-12.7554502487 -13.4484300613 -14.055439949 -14.5654401779 -14.9635896683
-15.2415304184 -15.3877601624 -15.3983097076 -15.2658700943 -14.9896497726
-14.5667495728 -14.0006504059 -13.2938203812 -12.4509401321 -11.4780197144
-10.3844804764 -9.18055152893 -7.86471223831 -6.43819999695 -4.91060018539
-3.3021171093 -1.60677695274 .1675460040569 2.029618024826 3.975138902664
6.015933990479 8.151440620422 10.39568996429 12.75205993652 15.23558998108
17.85304069519 20.61844062805 23.54154968262 26.61977005005 29.84876060486
33.2255897522 36.75101852417 40.37865829468 44.07912826538 47.72422027588
51,225730896 54,55088043213 57,57762145996 60,36619949341 62,90048980713
65.19608306885 67.35356140137 69.28015136719 70.92778015137 72.26624298096
73.24713134766 73.84369659424 74.00344848633 73.74111938477 73.06878662109
71.98047637939 70.47141265869 68.56279754639 66.27011871338 63.62125015259
60.64334106445 57.37530899048 53.8652381897 50.14492034912 46.24493026733
42,29703903198 38.41899108887 34.67427825928 31.17296028137 28.02725028992
25,42904090881 23,20692062378 21,2110004425 19,41823959351 17,78820991516
16.08996009827 14.09018993378 11.97797012329 9.906403541565 7.867365837097
5.84553194046 3.84850692749 1.87310397625 -3.4504998e-02 -1.85150504112
-3.56455302238 -5.15090608597 -6.61680984497 -7.92265892029 -9.12299823761
-10.2498598099 -11.3898296356 -12.6085195541 -14.0405101776 -15.8984899521
-17.9541091919 -20.0424900055 -22.1069698334 -24.0416793823 -25.7692909241
-27.1754703522 -28.3032493591 -29.1462001801 -29.8075904846 -30.4008293152
```

```
-30.9420700073 -31.4804191589 -31.987039566 -32.4539299011 -32.8596496582
-33.1849403381 -33.4573898315 -33.7022285461 -33.8969802856 -34.0280303955
-34.1230697632 -34.201171875 -34.2968292236 -34.4291000366 -34.5710792542
-34,7072410583 -34,8366584778 -34,9712600708 -35,0968589783 -35,191860199
-35.2606582642 -35.2925605774 -35.3030281067 -35.3007698059 -35.3021888733
-35.3229293823 -35.3558387756 -35.4117012024 -35.4799003601 -35.5535583496
-35.6390113831 -35.7217788696 -35.8024215698 -35.8902702332 -35.979309082
-36.0713806152 -36.1623687744 -36.2387809753 -36.2999801636 -36.3424797058
-36.3692016602 -36.3810005188 -36.3695907593 -36.3246192932 -36.2553100586
-36.1622505188 -36.0529899597 -35.922580719 -35.7885398865 -35.6802215576
-35.5732917786 -35.4739303589 -35.3630905151 -35.2164611816 -35.0379219055
-34.8132705688 -34.5483283997 -34.2511901855 -33.9355392456 -33.6099586487
-33.2773017883 -32.9428291321 -32.6106681824 -32.2934608459 -31.9713993073
-31.6183204651 -31.2315006256 -30.8019294739 -30.3264503479 -29.7983703613
-29.2251300812 -28.6191692352 -27.9168701172 -27.0548992157 -26.0768508911
-25.0166492462 -23.8787899017 -22.6708297729 -21.397769928 -20.0640106201
-18.6903800964 -17.296169281 -15.8947095871 -14.4847097397 -13.107460022
-11.835940361 -10.6417303085 -9.53392124176 -8.48666763306 -7.45467710495
-6.43095684052 -5.40088891983 -4.36415195465 -3.30667996407 -2.23495602608
-1.14384996891 -3.3971000e-02 1.085348010063 2.254316091537 3.517519950867
4.814623832703 6.089756011963 7.33430480957 8.518359184265 9.648090362549
10.71506977081 11.72297000885 12.67156028748 13.56155014038 14.39385986328
15.18424987793 15.9514799118 16.69380950928 17.41682052612 18.12486076355
18.82501029968 19.52120018005 20.2193107605 20.92293930054 21.63767051697
22.36675071716 23.11598968506 23.88839912415 24.69031906128 25.52572059631
26.40169906616 27.3257598877 28.3001499176 29.39738082886 30.69434928894
32.10802078247 33.56713867188 35.06509017944 36.58514022827 38.11626815796
39,64334106445 41.16508102417 42.67177963257 44.16479873657 45.63840866089
47.09772109985 48.5474281311 49.98963928223 51.42879104614 52.8649597168
54.30030059814 55.7322807312 57.15983963013 58.58475112915 60.00524902344
61.4268913269 62.85139083862 64.28381347656 65.73013305664 67.19190216064
68.67170715332 70.16742706299 71.67780303955 73.19611358643 74.72347259521
76.18872070312 77.51518249512 78.7901763916 80.08838653564 81.41219329834
82.78098297119 84.19525146484 85.66864776611 87.1993637085 88.79570007324
90.45813751221 92.18148040771 94.04692840576 96.13910675049 98.34635925293
100.5688018799 102.7942962646 104.9931030273 107.1498031616 109.2385025024
111.263999939 113.2132034302 115.0942001343 116.9020004272 118.6494979858
120.3511962891 122.0130004883 123.646697998 125.2550964355 126.8452987671
128.4190063477 129.9803924561 131.5312042236 133.0744934082 134.6116943359
136.1455993652 137.6772003174 139.2082977295 140.7395935059 142.2720031738
143.8056030273 145.3408050537 146.8771972656 148.4147949219 149.9530944824
151.4918060303 153.0303039551 154.5682067871 156.1049957275 157.6401062012
159 1730957031 160.7032928467 162.2304992676 163.75390625 165.2733001709
166.7881011963 168.2980041504 169.8025054932 171.3013000488 172.7938995361
174.2801971436 175.7595977783 177.2321014404 178.6972961426 180.1549072266
181.6049041748 183.0469055176 184.4806976318 185.9062957764 187.3235931396
```

```
188.7324066162 190.1325073242 191.5240936279 192.9069061279 194.2810058594
195.6463928223 197.0028991699 198.3506011963 199.6896057129 201.0198059082
202.3414001465 203.6542053223 204.9584960938 206.254196167 207.541595459
208.820602417 210.0914001465 211.354095459 212.6089019775 213.8560028076
215.0953979492 216.3273925781 217.5520019531 218.7695007324 219.9799957275
221.1835021973 222.3802032471 223.5702056885 224.7534942627 225.9302978516
227.1002960205 228.2637023926 229.4203948975 230.5704040527 231.7136993408
232.850402832 233.9804992676 235.0986938477 236.2088012695
1.998841047287 1.84080696106 1.605680942535 1.229581952095 .7414259910583
0.147129997611 -.541172027588 -1.31193399429 -2.15002703667 -3.03970193863
-3.96417307854 -4.9050579071 -5.84534597397 -6.76579713821 -7.65025615692
-8.48013210297 -9.2409658432 -9.91592884064 -10.4929895401 -10.9578199387
-11.3023500443 -11.5150499344 -11.5918998718 -11.5259799957 -11.3176603317
-10.9649896622 -10.4727096558 -9.84329223633 -9.08629417419 -8.20739936829
-7.21592187881 -6.12686777115 -4.93364286423 -3.63776302338 -2.2574570179
-.823635995388 .6768569946289 2.229590892792 3.851202964783 5.531929969788
7.293046951294 9.129853248596 11.06604003906 13.10346031189 15.26513957977
17.55987930298 20.00502967834 22.61824035645 25.38773918152 28.30665016174
31.37190055847 34.59465026855 37.91954040527 41.33752059937 44.74834823608
48.08707809448 51.34888839722 54.46670150757 57.44985961914 60.26016998291
62.89809036255 65.45865631104 67.78044891357 69.8062286377 71.49298858643
72.78273773193 73.65514373779 74.06639862061 74.01985931396 73.53456878662
72.61312866211 71.24830627441 69.46691894531 67.26210021973 64.68321228027
61.7677192688 58.5493888855 55.08493041992 51.39868164062 47.52296066284
43.55833053589 39.61280822754 35.70643997192 31.78137969971 28.27523040771
25.73183059692 23.62525939941 21.53780937195 19.56555938721 17.66267967224
15.76200962067 13.79067993164 11.78849029541 9.765839576721 7.760447025299
5.773228168488 3.828561067581 1.912539958954 2.40870006e-02 -1.83823502064
-3.6407289505 -5.31271314621 -6.86176681519 -8.24510860443 -9.53405761719
-10.759180069 -12.0295200348 -13.4704799652 -15.1597795486 -17.2348003387
-19.5135192871 -21.8581905365 -24.1580295563 -26.2768192291 -28.123260498
-29.5406799316 -30.6127109528 -31.3637008667 -31.9376602173 -32.5175094604
-33.0506401062 -33.5517807007 -34.0167312622 -34.4627304077 -34.8588790894
-35.1908798218 -35.4855308533 -35.7552680969 -35.9805488586 -36.1473693848
-36.2778816223 -36.3721008301 -36.4823799133 -36.5944900513 -36.7102508545
-36.8463592529 -36.9820404053 -37.1372489929 -37.2892303467 -37.3950805664
-37.4674682617 -37.4931106567 -37.491519928 -37.4758110046 -37.4568099976
-37.4542388916 -37.4556388855 -37.4694404602 -37.4943084717 -37.5267715454
-37.5744895935 -37.6293182373 -37.6884384155 -37.7586097717 -37.8336791992
-37.9146385193 -37.9966812134 -38.0649299622 -38.1194000244 -38.155330658
-38.1771202087 -38.1886100769 -38.1766700745 -38.132019043 -38.0638198853
-37.9722595215 -37.8651809692 -37.740650177 -37.6020393372 -37.4742202759
-37.3357810974 -37.1928901672 -37.0337409973 -36.8455200195 -36.6306991577
-36.3780097961 -36.0933990479 -35.779750824 -35.4497489929 -35.1132888794
-34.7705001831 -34.4227409363 -34.0729904175 -33.7257614136 -33.3726081848
-32.9983596802 -32.5990486145 -32.1653594971 -31.6925792694 -31.1717300415
```

```
-30.6161499023 -30.0630893707 -29.4156799316 -28.5715808868 -27.6070194244
-26.573720932 -25.4632892609 -24.2813091278 -23.0327396393 -21.7211208344
-20.364610672 -18.9739894867 -17.5775794983 -16.1962394714 -14.8346099854
-13.5217399597 -12.2585201263 -11.0685796738 -9.93068790436 -8.81500339508
-7.7175359726 -6.61738395691 -5.52390909195 -4.43190383911 -3.34059810638
-2.23775410652 -1.12919104099 -3.9019000e-02 1.110043048859 2.404211997986
3.746954917908 5.056459903717 6.34050989151 7.568015098572 8.746580123901
9.867594718933 10.93132972717 11.93665027618 12.88422966003 13.7786397934
14.6261100769 15.43976974487 16.22081947327 16.9797706604 17.71739006042
18 44043922424 19 15336990356 19 86215019226 20 57167053223 21 28757095337
22.01424980164 22.75859069824 23.52430915833 24.31789970398 25.14650917053
26.01814079285 26.94968986511 27.95937919617 29.06817054749 30.29768943787
31.62328910828 33.02301025391 34.47407150269 35.95378112793 37.45093154907
38.94992828369 40.44799041748 41.93479919434 43.41165161133 44.87261962891
46.32149887085 47.75960922241 49.18910980225 50.61388015747 52.03379821777
53.45199966431 54.86676025391 56.27793884277 57.68828964233 59.09714889526
60.50960159302 61.92602920532 63.35235977173 64.79279327393 66.25002288818
67.72563934326 69.22052764893 70.73457336426 72.26222991943 73.82904815674
75.32370758057 76.61917114258 77.85133361816 79.13215637207 80.43704986572
81.78276824951 83.16890716553 84.60598754883 86.09089660645 87.62930297852
89.22248840332 90.8363571167 92.6022567749 94.66763305664 96.86036682129
99.03491973877 101.2110977173 103.3612976074 105.4750976562 107.5353012085
109.5413970947\ 111.4817962646\ 113.3632965088\ 115.182800293\ 116.9487991333
118.670501709 120.3516998291 122.0037994385 123.6276016235 125.2313995361
126.8158035278 128.3863067627 129.9438018799 131.4924926758 133.0334014893
134.5699005127 136.1026000977 137.6338043213 139.1640014648 140.6943969727
142.2250976562 143.7565002441 145.2882995605 146.8204956055 148.3527984619
149.8847961426 151.4161987305 152.946395874 154.4750976562 156.0018005371
157.5260009766 159.0471038818 160.5650024414 162.0789031982 163.5885925293
165.0935058594 166.5935058594 168.0879974365 169.5767059326 171.0592041016
172.5354003906 174.004699707 175.4671020508 176.9221954346 178.3699035645
179.8097991943 181.241897583 182.6660003662 184.0818939209 185.4895019531
186.8887023926 188.2794036865 189.661605835 191.0352020264 192.4002075195
193.7565002441 195.104095459 196.4430999756 197.7734069824 199.0950012207
200.408203125 201.7127075195 203.0088043213 204.2964935303 205.5760040283
206.8471984863 208.1103057861 209.3654937744 210.6128997803 211.8527069092
213.0850067139 214.3099060059 215.5276031494 216.7382965088 217.9420928955
219.1390991211 220.3292999268 221.5130004883 222.6900024414 223.8605957031
225.024597168 226.1822052002 227.3330993652 228.4774932861 229.6152038574
230.7465057373 231.8704986572 232.9886016846 234.0984954834
7.331612110138 7.290506839752 7.05217218399 6.616837978363 6.080812931061
5.435886859894 4.694389820099 3.868175983429 2.972451925278 2.023499011993
1.038017988205 3.50669995e-02 -.968586981297 -1.95293998718 -2.90222406387
-3.79703402519 -4.6234369278 -5.36392784119 -6.00630283356 -6.53473615646
-6.94382190704 -7.22415304184 -7.36872196198 -7.36673116684 -7.22435188293
-6.94495010376 -6.52939891815 -5.97671604156 -5.30540704727 -4.53162288666
```

```
-3.6504919529 -2.65713906288 -1.57114100456 -0.41571700573 .7972589731216
2.043857097626 3.32909488678 4.643153190613 5.997782230377 7.389389038086
8.836312294006 10.34152030945 11.92790031433 13.60523986816 15.3973197937
17.31903076172 19.38968086243 21.6266708374 24.02675056458 26.59098052979
29.31612014771 32.21054840088 35.22816848755 38.34011077881 41.50210952759
44.66390991211 47.84490966797 51.00888061523 54.14622879028 57.20634078979
60.18730163574 63.12031173706 65.84697723389 68.28801727295 70.37596893311
71.99919891357 73.17037963867 73.85388946533 74.04428863525 73.77799987793
73.05377960205 71.8597869873 70.22260284424 68.14589691162 65.67014312744
62,83712005615 59,6863899231 56,28536987305 52,65341949463 48,82733917236
44.88867950439 40.93774032593 36.98075866699 33.04077148438 29.49398994446
26.73341941833 24.38661003113 22.12208938599 19.93005943298 17.78142929077
15.71881961823 13.74174022675 11.80683994293 9.816566467285 7.822550773621
5.85542678833 3.947601079941 2.130044937134 .2861849963665 -1.70683598518
-3.68328905106 -5.47556209564 -7.12008476257 -8.5940952301 -9.9723367691
-11.2930498123 -12.6606903076 -14.1543598175 -15.9684200287 -18.4047107697
-21.0705394745 -23.6976203918 -26.2209300995 -28.480890274 -30.3958702087
-31.795419693 -32.8064308167 -33.5338783264 -34.0946502686 -34.6351203918
-35.1316986084 -35.6135787964 -36.066860199 -36.5122718811 -36.9204216003
-37.2800598145 -37.616809845 -37.9232711792 -38.1902008057 -38.4268417358
-38.610408783 -38.7243309021 -38.8364486694 -38.9234085083 -39.005569458
-39.1478385925 -39.3037185669 -39.4830589294 -39.6644897461 -39.7828216553
-39.8510513306 -39.8621482849 -39.8375511169 -39.796710968 -39.7499885559
-39.7160301208 -39.6827201843 -39.6560592651 -39.6385116577 -39.6245307922
-39.6271514893 -39.6462516785 -39.6771507263 -39.7281188965 -39.7902412415
-39.8574104309 -39.9270896912 -39.9829902649 -40.0242500305 -40.0494117737
-40.0637893677 -40.0686302185 -40.051410675 -40.0074081421 -39.9392318726
-39.8412895203 -39.727230072 -39.5963401794 -39.4462394714 -39.2946205139
-39.1300697327 -38.9498710632 -38.7507400513 -38.5252189636 -38.2761611938
-37.997341156 -37.6923904419 -37.3619308472 -37.0169296265 -36.6680793762
-36.3123016357 -35.9477615356 -35.5763015747 -35.2032585144 -34.8222694397
-34.4263114929 -34.0115699768 -33.5700492859 -33.0961303711 -32.584148407
-32.040851593 -31.4789791107 -30.8350200653 -30.041519165 -29.136259079
-28.1485900879 -27.0803699493 -25.9304294586 -24.7071990967 -23.4181194305
-22.075969696 -20.6997699738 -19.3137893677 -17.9336395264 -16.5621700287
-15.2157497406 -13.8982095718 -12.6353702545 -11.4138298035 -10.2200698853
-9.04777240753 -7.88478088379 -6.73534822464 -5.59614896774 -4.46544981003
-3.33372306824 -2.20226097107 -1.07396602631 0.107864998281 1.403702974319
2,745662927628 4,073660850525 5,381342887878 6,645360946655 7,866368770599
9.0309715271 10.14058017731 11.19237995148 12.18982982635 13.13560009003
14.03444004059 14.89402961731 15.71757984161 16.51342964172 17.28314971924
18.03101921082 18.76306915283 19.48613929749 20.20509910583 20.9256401062
21.65361022949 22.39752960205 23.16208076477 23.95454025269 24.78322982788
25,65605926514 26.59289932251 27.60931968689 28.70499992371 29.89687919617
31.16670036316 32.5128288269 33.91719818115 35.35485076904 36.81595993042
38.28511047363 39.75807952881 41.22446060181 42.68391036987 44.13005065918
```

```
45.56555938721 46.98957061768 48.40465927124 49.81356811523 51.21704101562
52.6176109314 54.01512908936 55.41038131714 56.80572891235 58.20158004761
59.60187911987 61.00761032104 62.42375183105 63.85443878174 65.301902771
66.76898193359 68.25437164307 69.75746917725 71.2717590332 72.7991027832
74.26448059082 75.59071350098 76.86106109619 78.14972686768 79.45539855957
80.79273986816 82.16300201416 83.57646942139 85.03304290771 86.5396194458
88.09908294678 89.70838165283 91.45329284668 93.42286682129 95.50779724121
97.60961151123 99.72019195557 101.8133010864 103.8809967041 105.9049987793
107.884803772 109.8097991943 111.6847000122 113.5065994263 115.2818984985
117.0147018433 118.709602356 120.3737030029 122.0099029541 123.6237030029
125.2173995972 126.7954025269 128.3594970703 129.9132995605 131.458404541
132.9978942871 134.5325927734 136.0648956299 137.5950927734 139.1246948242
140.653503418 142.1820983887 143.7104034424 145.2382965088 146.7655029297
148.2919006348 149.8168945312 151.3403015137 152.8616943359 154.3804931641
155.8964996338 157.4091949463 158.9181976318 160.4230957031 161.9234924316
163.4190979004 164.9093933105 166.3941955566 167.8730926514 169.345703125
170.81199646 172.2713928223 173.7239074707 175.1690979004 176.6069030762
178.036895752 179.459197998 180.8735046387 182.279800415 183.6777038574
185.0675048828 186.4486999512 187.8215026855 189.1858978271 190.5417022705
191.8890075684 193.2276000977 194.557800293 195.8793945312 197.1925048828
198.4971008301 199.7933044434 201.0812072754 202.3607940674 203.6322021484
204.8955993652 206.1510009766 207.3986968994 208.6385955811 209.8710021973
211.095993042 212.3139038086 213.524597168 214.7283935547 215.9253997803
217.1157989502 218.2994995117 219.4766998291 220.6475067139 221.8119049072
222.9698944092 224.1213989258 225.2666015625 226.4051971436 227.537399292
228.6631011963 229.7825012207 230.8903961182 231.9906005859
13.3882598877 13.15392971039 12.83850955963 12.37576007843 11.79547977448
11.10389995575 10.31342029572 9.436036109924 8.487257957458 7.483367919922
6.441555976868 5.380650997162 4.318103790283 3.273430109024 2.263273954391
1.306314945221 .4175220131874 -.386559993029 -1.09275305271 -1.68462002277
-2.15716505051 -2.5038869381 -2.71501207352 -2.77716207504 -2.70137405396
-2.49544596672 -2.15800094604 -1.68348097801 -1.0966360569 -.421539008617
.3563719987869 1.258355021477 2.236512899399 3.245585918427 4.285963058472
5.334514141083 6.396664142609 7.454155921936 8.526334762573 9.60036945343
10.70689964294 11.8418302536 13.04106044769 14.31200027466 15.68762969971
17.18510055542 18.82633972168 20.63224983215 22.60725975037 24.76980018616
27.10779953003 29.64023017883 32.31723022461 35.11339187622 38.01324081421
40.98828887939 44.06072998047 47.21432876587 50.43664932251 53.68618011475
56.94358062744 60.21141052246 63.34872817993 66.27644348145 68.79263305664
70,76914215088 72.21283721924 73,19209289551 73.68417358398 73.69302368164
73.22698974609 72.23356628418 70.77346801758 68.838722229 66.47930145264
63.7530708313 60.69535064697 57.39347839355 53.85269927979 50.11745834351
46.25434112549 42.34880065918 38.46598052979 34.66738128662 31.17094039917
28,16628074646 25.4781703949 22.96991920471 20.58526039124 18.24945068359
16.05847930908 14.05939006805 12.13928985596 10.13391971588 8.132307052612
6,149495124817 4.222137928009 2,425920009613 .5730440020561 -1,56826996803
```

```
-3.71728610992 -5.6165471077 -7.36351490021 -8.92070674896 -10.3872699738
-11.7872200012 -13.252120018 -14.7973299026 -16.7203903198 -19.5119895935
-22.5625495911 -25.4892902374 -28.2312908173 -30.584690094 -32.5145683289
-33.8715591431 -34.8402786255 -35.5798110962 -36.1497497559 -36.6622695923
-37.1288108826 -37.6176986694 -38.0871086121 -38.5772209167 -39.0448303223
-39.4952201843 -39.9035797119 -40.2325897217 -40.5662918091 -40.9127616882
-41.2275810242 -41.3941192627 -41.4616508484 -41.4478797913 -41.4649581909
-41.6195487976 -41.8401184082 -42.0731010437 -42.2689399719 -42.381729126
-42.4276618958 -42.4114303589 -42.353931427 -42.2760391235 -42.1902999878
-42.1207618713 \ -42.05701828 \ -42.0018310547 \ -41.9448699951 \ -41.8784408569
-41.8230285645 -41.7911605835 -41.7909889221 -41.8246917725 -41.8771896362
-41.9288787842 -41.9749908447 -42.0053710938 -42.0248718262 -42.0363311768
-42.0345306396 -42.0175094604 -41.9896011353 -41.9551010132 -41.8908081055
-41.7772407532 -41.6331100464 -41.4841308594 -41.3226013184 -41.1564407349
-40.9704093933 -40.760848999 -40.5294799805 -40.2695808411 -39.9892501831
-39.6842803955 -39.356628418 -39.0097694397 -38.6508407593 -38.2870101929
-37.9155807495 -37.5319099426 -37.1380500793 -36.7370109558 -36.3278694153
-35.9064407349 -35.469909668 -35.0143890381 -34.5373306274 -34.0360107422
-33.5006217957 -32.9179801941 -32.2664299011 -31.5222797394 -30.6864891052
-29.7568397522 -28.730260849 -27.6064395905 -26.4021892548 -25.1354198456
-23.8192005157 -22.4637298584 -21.0846195221 -19.6956996918 -18.3038692474
-16.9268398285 -15.5663299561 -14.2393302917 -12.9421195984 -11.6709098816
-10.4258403778 - 9.20096111298 - 7.99529123306 - 6.80354309082 - 5.62491416931
-4.45299386978 -3.27866911888 -2.08627104759 -.855647981167 .4421370029449
1.775182008743\ 3.112787008286\ 4.443088054657\ 5.736763954163\ 6.992134094238
8.191013336182 9.337005615234 10.42875957489 11.46837043762 12.4608001709
13.40680980682 14.31235980988 15.17943000793 16.0152797699 16.81937026978
17.59568023682 18.35063934326 19.09004974365 19.82081031799 20.54812049866
21,27984046936 22.02667999268 22.79425048828 23.59045028687 24.42436027527
25.30227088928 26.23977088928 27.25050926208 28.33110046387 29.49209022522
30.72240066528 32.02550125122 33.38459014893 34.78181838989 36.20838928223
37.64897155762 39.09857177734 40.54455947876 41.98669052124 43.41596984863
44.83581161499 46.24290847778 47.64125061035 49.03289031982 50.41862106323
51.80165100098 53.18201065063 54.56156158447 55.94218063354 57.32320022583
58.70930862427 60.10083007812 61.50328063965 62.92012023926 64.35356903076
65.80771636963 67.27742004395 68.7625579834 70.24562835693 71.71262359619
73.14047241211 74.50927734375 75.84033966064 77.15689849854 78.47406768799
79.81318664551 81.17756652832 82.57834625244 84.01999664307 85.51016998291
87.06498718262 88.70178222656 90.4426574707 92.30686187744 94.2615737915
96.27094268799 98.30841827393 100.3402023315 102.3574981689 104.3408966064
106.2893981934\ 108.1924972534\ 110.0539016724\ 111.8703994751\ 113.6462020874
115.3834991455 117.0852966309 118.757598877 120.4017028809 122.0236968994
123.6243972778 125.209197998 126.7789993286 128.3381958008 129.8876037598
131.4308013916 132.9683074951 134.5025939941 136.0337982178 137.5635070801
139.091506958 140.6184997559 142.1441955566 143.6687927246 145.1918945312
146.713394165\ 148.233001709\ 149.7501983643\ 151.2648925781\ 152.7765960693
```

```
154.2850036621 155.7895965576 157.2902984619 158.7864990234 160.2779998779
161.7644958496 163.2454986572 164.7207946777 166.1902008057 167.6531982422
169.1096954346 170.5594024658 172.0019989014 173.4373931885 174.8654022217
176.2857055664 177.6983032227 179.1029052734 180.49949646 181.8878936768
183,2680969238 184,6398925781 186,00340271 187,3583984375 188,7050933838
190.0431976318 191.3730010986 192.6943054199 194.0070953369 195.3115997314
196.6076965332 197.8954925537 199.1750946045 200.4465026855 201.7098999023
202.9653930664 204.2129974365 205.4530029297 206.6853942871 207.9104003906
209.1282043457 210.3388061523 211.5424957275 212.7393035889 213.9295043945
215.1132049561 216.2902984619 217.4611053467 218.62550354 219.783706665
220.9355010986 222.0811004639 223.2203979492 224.3531951904 225.4797058105
226.6000061035 227.7131958008 228.8208007812 229.920501709
19.44858932495 19.3422908783 19.03150939941 18.51585006714 17.89525032043
17.16113090515 16.32599067688 15.40205001831 14.4047203064 13.35072040558
12.25693035126 11.14280986786 10.02527046204 8.924604415894 7.856718063354
6.841170787811 5.89216709137 5.02726316452 4.258244037628 3.600577116013
3.062186002731 2.655211925507 2.382941961288 2.252737998962 2.25797700882
2.395344018936 2.660809993744 3.05148601532 3.553599119186 4.157650947571
4.857675075531 5.651738166809 6.500586986542 7.363244056702 8.228810310364
9.076072692871 9.903695106506 10.69445037842 11.46175003052 12.19859027863
12.93117046356 13.66473960876 14.43352031708 15.2558298111 16.16544914246
17.18898963928 18.35124015808 19.67930030823 21.18722915649 22.89464950562
24.80174064636 26.91735076904 29.21534919739 31.67699050903 34.29946136475
37.06000900269 39.98564147949 43.06943130493 46.30595016479 49.66471099854
53.12728881836 56.66976165771 60.22016906738 63.76277160645 66.85466003418
69.05645751953 70.672996521 71.98706054688 72.85584259033 73.20334625244
73.04234313965 72.32424926758 71.08460235596 69.2982711792 67.05316925049
64.46301269531 61.54442977905 58.37755966187 54.97927856445 51.39965057373
47.68370819092 43.88645172119 40.10311126709 36.40581893921 32.91854095459
29,79907989502 26,90093994141 24,18545913696 21,63129043579 19,20985984802
16.9633808136 14.86872959137 12.84842967987 10.78565979004 8.720299720764
6.658008098602 4.626636981964 2.651123046875 .6245959997177 -1.57874798775
-3.76929211617 -5.75508880615 -7.57835483551 -9.20552158356 -10.7381095886
-12.216509819 -13.7981004715 -15.5822696686 -17.7769603729 -20.7285003662
-23.9641494751 -27.2160491943 -30.2180995941 -32.5713500977 -34.4221000671
-35.7530212402 -36.7078094482 -37.4372596741 -38.0065307617 -38.5194396973
-39.002658844 -39.5401191711 -40.0826301575 -40.6469917297 -41.2238311768
-41.8587799072 -42.4027481079 -42.673789978 -42.9889183044 -43.6169013977
-44.2197494507 -44.4656486511 -44.4500198364 -44.1777305603 -43.9899597168
-44.2502708435 -44.648891449 -44.9505691528 -45.1557693481 -45.2235717773
-45.209941864 -45.1543807983 -45.0572891235 -44.9207992554 -44.7803382874
-44.6782112122 -44.594669342 -44.5271186829 -44.4426116943 -44.3028488159
-44 1642303467 -44.070098877 -44.0304107666 -44.0620002747 -44.1174087524
-44.1479187012 -44.1592903137 -44.1426086426 -44.1224784851 -44.125541687
-44.1110115051 -44.034740448 -43.9680404663 -43.9846000671 -43.9645004272
-43.7918014526 -43.5751495361 -43.4118614197 -43.2547683716 -43.0814208984
```

```
-42.8809089661 -42.6398696899 -42.3731193542 -42.0861206055 -41.7799682617
-41.4468193054 -41.0919303894 -40.7274589539 -40.3535194397 -39.9715194702
-39.5804901123 -39.17552948 -38.7548599243 -38.3193283081 -37.8752212524
-37.4234085083 -36.9592208862 -36.4795913696 -35.992061615 -35.5075492859
-34.993270874 -34.4229698181 -33.7899398804 -33.0719795227 -32.2793388367
-31.4087696075 -30.425359726 -29.2946491241 -28.0814704895 -26.8504905701
-25.578119278 -24.2490692139 -22.880399704 -21.4867591858 -20.0772705078
-18.6679496765 -17.2629909515 -15.8747901917 -14.5055398941 -13.1595497131
-11.8413200378 -10.5546598434 -9.29096698761 -8.04662895203 -6.81793403625
-5.60236883163 -4.38239479065 -3.13742589951 -1.8662250042 -.549721002579
.7919669747353 2.155594110489 3.516268014908 4.834620952606 6.11377620697
7.340425014496 8.516344070435 9.642337799072 10.72089958191 11.75572967529
12.74726963043 13.6974401474 14.60919952393 15.48598957062 16.32696914673
17.13577079773 17.91728019714 18.67472076416 19.41805076599 20.15410995483
20.8911895752 21.64274024963 22.41481018066 23.21607971191 24.05417060852
24.93684005737 25.8736000061 26.87586975098 27.94088935852 29.07620048523
30.27523994446 31.54211044312 32.86330032349 34.22724151611 35.62392044067
37.04016113281 38.46855926514 39.8964805603 41.32135009766 42.73382949829
44.13599014282 45.52418899536 46.90333175659 48.27606964111 49.6431312561
51.00722885132 52.36954879761 53.73291015625 55.09785079956 56.46318054199
57.8327293396 59.20743179321 60.59217071533 61.99071884155 63.40505981445
64.83949279785 66.28811645508 67.75090026855 69.2074508667 70.64626312256
72.0658493042 73.45024108887 74.81413269043 76.15812683105 77.4945526123
78.84591674805 80.21701812744 81.61849975586 83.05735778809 84.54128265381
86.0909576416 87.72144317627 89.42813110352 91.2261428833 93.09091949463
95.01470184326 96.97638702393 98.9415435791 100.9017028809 102.8386001587
104.7500991821 106.6265029907 108.4692001343 110.2742996216 112.0447006226
113.7802963257 115.4841003418 117.1593017578 118.8081970215 120.4346008301
122.040802002 123.6305007935 125.2054977417 126.7693023682 128.3233032227
129.870300293 131.4111022949 132.9479980469 134.4810943604 136.0117034912
137.5399017334 139.0661010742 140.5901031494 142.112197876 143.6320953369
145.1495056152 146.6643066406 148.1761016846 149.6846923828 151.1898040771
152.6911010742 154.188293457 155.6809997559 157.1690063477 158.6519012451
160.1295013428 161.6015014648 163.0675964355 164.5276031494 165.9812011719
167.4281005859 168.8681945801 170.3011932373 171.7268981934 173.1452026367
174.5558013916 175.958694458 177.3536071777 178.7406005859 180.1194000244
181.4900970459 182.8524932861 184.2066040039 185.5523986816 186.8898925781
188.2189941406 189.5397033691 190.8520965576 192.1562042236 193.4519958496
194.7395019531 196.0189056396 197.2901000977 198.5532989502 199.80859375
201.0561065674 202.2958984375 203.5281982422 204.7530059814 205.9705047607
207.1808929443 208.3842926025 209.5809020996 210.7707061768 211.9541015625
213.1309051514 214.3014984131 215.4656982422 216.6237030029 217.775604248
218.9212036133 220.0606994629 221.1940002441 222.3211975098 223.4418945312
224.5565948486 225.6651000977 226.7626037598 227.8527069092
26.25970077515 25.96072006226 25.57752037048 25.04240036011 24.38558006287
23.61350059509 22.73855018616 21.77302932739 20.73246002197 19.63339996338
```

```
18.4930896759 17.33052062988 16.16320037842 15.01060009003 13.88953018188
12.81830978394 11.81235027313 10.88805961609 10.05801963806 9.335218429565
8.732112884521 8.265037536621 7.931237220764 7.731269836426 7.66447687149
7.732604026794 7.924767017365 8.22975730896 8.64995098114 9.191481590271
9.818936347961 10.50848007202 11.22611999512 11.94565010071 12.64251995087
13.29127979279 13.88763046265 14.40345001221 14.86038970947 15.23672962189
15.57532978058 15.86972999573 16.17262077332 16.49839019775 16.89452934265
17.39261054993 18.02458000183 18.82780075073 19.81788063049 21.0265007019
22.45237922668 24.11236000061 25.99394989014 28.09680938721 30.41390991211
32.92520141602 35.66083145142 38.61544036865 41.79985046387 45.19137954712
48.77225875854 52.50885009766 56.34035110474 60.37742996216 63.97414016724
66.45475006104 68.34422302246 70.13487243652 71.47171020508 72.24540710449
72.47135925293 72.03462219238 71.02169036865 69.3851776123 67.25344085693
64.83142852783 62.09638977051 59.12979888916 55.94635009766 52.60176849365
49.11653900146 45.51243972778 41.88349914551 38.299659729 34.82804107666
31.57485961914 28.53745079041 25.69330024719 23.07180023193 20.63941955566
18.34841918945 16.13061904907 13.96951007843 11.80840969086 9.651821136475
7.474373817444 5.284230232239 3.051836967468 0.79474401474 -1.5038189888
-3.73733997345 -5.80858898163 -7.72123908997 -9.41211700439 -11.0155296326
-12.5275001526 -14.1963796616 -16.1676292419 -18.5760402679 -21.6579608917
-25.0491409302 -28.6550807953 -31.9268302917 -34.2794799805 -36.039100647
-37.3554000854 -38.3220901489 -39.0527381897 -39.6351699829 -40.156211853
-40.6748199463 -41.2901306152 -41.9460411072 -42.6727600098 -43.4402389526
-44.3474311829 -45.1457710266 -45.4748802185 -45.8523292542 -46.7299499512
-47.5548095703 -47.8291511536 -47.7600708008 -47.2860107422 -46.912399292
-47.2427101135 -47.7426986694 -48.0543899536 -48.2515106201 -48.2732391357
-48.1979789734 -48.1034698486 -47.962928772 -47.7676010132 -47.5710906982
-47.4352302551 -47.3246498108 -47.2377815247 -47.128200531 -46.9272689819
-46.7160186768 -46.5649795532 -46.4797706604 -46.4891014099 -46.5280418396
-46.5173416138 -46.4809799194 -46.4091911316 -46.336730957 -46.319229126
-46.2823905945 -46.1436500549 -46.0262908936 -46.0683288574 -46.0749588013
-45.844379425 -45.5666389465 -45.3997497559 -45.2484588623 -45.0744781494
-44.8687286377 -44.6093788147 -44.3142204285 -44.0026817322 -43.6646499634
-43.2931289673 -42.9129981995 -42.5380096436 -42.156211853 -41.7534103394
-41.3368492126 -40.9080696106 -40.4651985168 -39.994720459 -39.510799408
-39.0231399536 -38.5273590088 -38.0233192444 -37.5219688416 -37.0486183167
-36.5539703369 -36.0013504028 -35.3858604431 -34.6852302551 -33.9119110107
-33.0781784058 -32.1294517517 -30.9979305267 -29.7853603363 -28.5952091217
-27.3644790649 -26.0584907532 -24.7002105713 -23.3035507202 -21.8787097931
-20.4407501221 -18.9953098297 -17.5498008728 -16.1140804291 -14.6938400269
-13.302189827 -11.9524002075 -10.6293802261 -9.33610725403 -8.0620470047
-6.80129003525 -5.54004096985 -4.24624919891 -2.92993998528 -1.58454596996
-.214291006327 1.188971996307 2.582962989807 3.920886039734 5.216592788696
6.463047981262 7.66548204422 8.823909759521 9.939105987549 11.01615047455
12.05288982391 13.04788017273 14.00360012054 14.92004013062 15.80119037628
16.64878082275 17.46146011353 18.23825073242 18.99168014526 19.73576927185
```

```
20.48086929321 21.23978042603 22.01899909973 22.82692909241 23.67033004761
24.55644035339 25.49127960205 26.48362922668 27.53306007385 28.64755058289
29.8219203949 31.06088066101 32.35216903687 33.68994140625 35.06309890747
36.45998001099 37.87250137329 39.28487014771 40.69496917725 42.09033966064
43.47443008423 44.84098815918 46.19853973389 47.54954147339 48.89559936523
50.24066925049 51.5850982666 52.93181991577 54.28084182739 55.62829971313
56.97890853882 58.33306884766 59.69589996338 61.07160186768 62.461769104
63.87257003784\ 65.29560089111\ 66.73475646973\ 68.17204284668\ 69.59921264648
71.01657867432 72.41404724121 73.79856109619 75.16549682617 76.52629089355
77.89705657959 79.28238677979 80.69283294678 82.13706207275 83.62109375
85.16118621826 86.77028656006 88.44111633301 90.18065643311 91.97534179688
93.82346343994 95.70783996582 97.60305023193 99.50277709961 101.3897018433
103.2610015869 105.1064987183 106.9264984131 108.7153015137 110.474899292
112.2039031982 113.9045028687 115.5789031982 117.2285995483 118.8573989868
120.4665985107 122.0603027344 123.6393966675 125.2078018188 126.7660980225
128.3173980713 129.8621063232 131.4022979736 132.9378967285 134.4703979492
135.99949646 137.5256958008 139.0489959717 140.5693969727 142.0867004395
143.600692749 145.1114044189 146.6183013916 148.1215057373 149.6204986572
151.1150970459 152.6051025391 154.0903015137 155.5702972412 157.0449981689
158.5140075684 159.9772949219 161.4344024658 162.8851928711 164.329498291
165,766998291 167,1976013184 168,6210021973 170,0370941162 171,4458007812
172.8466949463 174.2400054932 175.6253051758 177.0027008057 178.3719940186
179.7330932617\ 181.0861053467\ 182.4308929443\ 183.7673950195\ 185.0955963135
186.4156036377 187.7272949219 189.0308074951 190.3260040283 191.6130981445
192.891998291 194.162902832 195.4257965088 196.6806945801 197.9279022217
199.1672973633 200.3992004395 201.6237030029 202.8408050537 204.0507965088
205.2537994385 206.4499053955 207.6392974854 208.8222045898 209.9985046387
211.1685943604 212.3323974609 213.4900970459 214.6416931152 215.7872009277
216.9266052246 218.0599975586 219.1873016357 220.3085021973 221.4235992432
222.532699585 223.6349945068 224.7319030762 225.8211975098
33.07558822632 32.91424942017 32.54372024536 31.96310043335 31.27457046509
30.46920013428 29.5594291687 28.55760955811 27.47901916504 26.34052085876
25.15876960754 23.95327949524 22.74068069458 21.5411491394 20.37031936646
19.24749946594 18.18680000305 17.20498085022 16.31471061707 15.53227043152
14.86763954163 14.33551979065 13.93420028687 13.66553974152 13.52764987946
13.52192020416 13.63656044006 13.85848999023 14.20009040833 14.6736497879
15.22826004028 15.82618045807 16.43129920959 17.01545906067 17.55129051208
18.00803947449\ 18.37266921997\ 18.61619949341\ 18.74963951111\ 18.75550079346
18.67049026489 18.50062942505 18.29577064514 18.08521080017 17.9191608429
17.84306907654 17.89550971985 18.12301063538 18.54966926575 19.21030044556
20.11433982849 21.27898025513 22.70944023132 24.40929031372 26.37335014343
28.57718086243 31.05855941772 33.83221054077 36.90068817139 40.25037002563
43.8516998291 47.65911102295 51.61777877808 55.70685958862 59.49069976807
62.53054046631 65.1117401123 67.51161193848 69.43921661377 70.7624130249
71.44551849365 71.297706604 70.48329162598 69.01860809326 67.02839660645
64.77905273438\ 62.26966094971\ 59.58192825317\ 56.70832061768\ 53.67855834961
```

```
50.49702072144 47.17950057983 43.77325820923 40.3251991272 36.84926986694
33.36408996582 30.11053085327 27.36274909973 24.88746070862 22.47047042847
20.11451911926 17.79907035828 15.50961971283 13.23486995697 10.95868015289
8.644968986511 6.278672218323 3.830883026123 1.355692028999 -1.16062200069
-3.56696200371 -5.75205421448 -7.74890899658 -9.52246284485 -11.1634502411
-12.6643104553 -14.2980298996 -16.1946792603 -18.5996494293 -21.9283103943
-25.6655101776 -29.6431007385 -33.2165489197 -35.6037483215 -37.3146209717
-38.6326408386 -39.6189689636 -40.3763809204 -40.9852409363 -41.5357818604
-42.1142501831 -42.825088501 -43.6537818909 -44.6859703064 -45.819480896 -47.05519104
-48.1882591248 -48.9775886536 -49.7203598022 -50.592628479 -51.3094100952
-51.5708808899 -51.4808692932 -51.0919799805 -50.7818908691 -50.9356613159
-51.2327804565 -51.4552612305 -51.5932807922 -51.58934021 -51.4974517822
-51.352519989 -51.1601104736 -50.9273796082 -50.6942214966 -50.5054702759
-50.3423805237 -50.2041282654 -50.0520896912 -49.8332099915 -49.5954818726
-49.3934593201 -49.2486000061 -49.1808395386 -49.1378097534 -49.0549316406
-48.9475708008 \ -48.8197212219 \ -48.6964912415 \ -48.6100006104 \ -48.5072097778
-48.3398094177 -48.1951789856 -48.152381897 -48.0862884521 -47.8698806763
-47.6208381653 -47.4504585266 -47.3011894226 -47.1388092041 -46.9436187744
-46.6913414001 -46.3902206421 -46.0429382324 -45.6549797058 -45.2265892029
-44.8087806702 -44.4563102722 -44.0965690613 -43.6591491699 -43.1996803284
-42.7635383606 -42.3153381348 -41.8160018921 -41.295211792 -40.7695083618
-40.2422218323 -39.7252006531 -39.2201805115 -38.735660553 -38.2357711792
-37.6845588684 -37.0704803467 -36.3733711243 -35.6034393311 -34.7584381104
-33.8101196289 -32.7286186218 -31.5732097626 -30.4054203033 -29.1906700134
-27.8993701935 -26.5462398529 -25.1473693848 -23.7109699249 -22.2494792938
-20,767370224 -19,2693099976 -17,7684707642 -16,2759494781 -14,812210083
-13.3955802917 -12.0125703812 -10.6757898331 -9.36418437958 -8.0645608902
-6.76522922516 -5.43142700195 -4.07015800476 -2.676623106 -1.25614094734
0.197738006711\ 1.629510045052\ 2.981002092361\ 4.282986164093\ 5.548202991486
6.776604175568\ 7.967120170593\ 9.1192445755\ 10.23941993713\ 11.32266044617
12.36310005188 13.36182022095 14.31466960907 15.23482036591 16.13615989685
16.99375915527 17.78302955627 18.5381603241 19.29001045227 20.04430007935
20.81294059753 21.60104942322 22.41716003418 23.26626014709 24.15572929382
25.08905982971\ 26.07338905334\ 27.11017990112\ 28.2054901123\ 29.35914993286
30.57674026489 31.84683990479 33.16511154175 34.52117156982 35.90642929077
37.30881118774 38.71112823486 40.1086807251 41.48923873901 42.85422134399
44.19839096069 45.53176116943 46.85781097412 48.17998886108 49.50576019287
50.83251953125 52.16193008423 53.49356842041 54.82186889648 56.15058898926
57.4808807373 58.81801986694 60.16659927368 61.53039932251 62.91627883911
64.31714630127 65.73412322998 67.15667724609 68.57875061035 69.99957275391
71.40953063965 72.81215667725 74.2014465332 75.58634185791 76.97590637207
78.37642669678 79.79679107666 81.24487304688 82.72850036621 84.25682830811
85.84066772461 87.47339630127 89.15969085693 90.89114379883 92.66828918457
94.47889709473 96.3084487915 98.14832305908 99.98461914062 101.8134994507
103.6260986328 105.4207000732 107.1900024414 108.9354019165 110.6539993286
112.3479995728\ 114.0178985596\ 115.665802002\ 117.2941970825\ 118.9048995972
```

```
120.5008010864 122.0833969116 123.6555023193 125.2182998657 126.7738037109
128.3226928711 129.8665008545 131.4055023193 132.9403076172 134.4710998535
135.9980926514 137.5213012695 139.0406951904 140.5561065674 142.0673980713
143.5744018555 145.0771026611 146.5751953125 148.0686035156 149.5569000244
151.0402069092 152.5180969238 153.9904022217 155.4571075439 156.9178009033
158.3724975586 159.8208007812 161.2624969482 162.6976928711 164.1259002686
165.5471038818 166.9611053467 168.3675994873 169.7666931152 171.1580963135
172.5417022705 173.9174957275 175.2852935791 176.6450958252 177.9967041016
179.3403015137 180.6757049561 182.0028991699 183.3218994141 184.6327056885
185.9353942871 187.2299041748 188.516204834 189.7944946289 191.0648040771
192.3271026611 193.5816040039 194.8282012939 196.067199707 197.2985992432
198.5225067139 199.7391052246 200.9485931396 202.1510009766 203.346496582
204.5352935791 205.7174987793 206.8932037354 208.0626068115 209.2257995605
210.3827972412 211.5339050293 212.678894043 213.8180999756 214.9512023926
216.0785064697 217.199798584 218.3150939941 219.4243011475 220.5278015137
221.6251983643 222.712097168 223.7920074463
40.65930175781 40.30844116211 39.87137985229 39.27997970581 38.5643196106
37.73089981079 36.79180145264 35.75944137573 34.64894104004 33.47692871094
32.26010131836 31.01733970642 29.76564025879 28.52416038513 27.30884933472
26.13800048828 25.02596092224 23.98761940002 23.03956985474 22.19889068604
21.47413063049 20.87471008301 20.4047908783 20.06373977661 19.85453987122
19.77194023132 19.80983924866 19.94920921326 20.204870224 20.59938049316
21.06694984436 21.57482910156 22.07315063477 22.54240036011 22.93320083618
23.21797943115\ 23.3711605072\ 23.34995079041\ 23.17090988159\ 22.79219055176
22.27434921265 21.60536956787 20.86179924011 20.06818008423 19.29390907288
18.59518051147 18.01893043518 17.62630081177 17.44282913208 17.51572990417
17.8561706543 18.49127006531 19.42925071716 20.68461036682 22.25052070618
24.09914970398 26.28056907654 28.81686019897 31.70594024658 34.93745040894
38.46926116943 42.25268173218 46.18653869629 50.16365814209 54.02099990845
57.61201858521 60.92506027222 63.98175048828 66.61135864258 68.67823791504
69.89261627197 70.01663208008 69.2815322876 67.94785308838 66.17685699463
64.18583679199 61.98685836792 59.66677093506 57.19086837769 54.56254959106
51,77392959595 48.82392120361 45.72428894043 42.47562026978 39.10564041138
35.50159072876 32.13061904907 29.49127006531 27.13666915894 24.68548965454
22.2550201416 19.85691070557 17.46299934387 15.09323978424 12.70316028595
10.25393009186 7.730205059052 5.084850788116 2.396625041962 -.379581987858
-3.02494692802 -5.41199922562 -7.56854200363 -9.47601699829 -11.1957101822
-12.6704301834 -14.1939897537 -15.8232898712 -18.1057891846 -21.5959300995
-25.6395206451 -30.0096893311 -33.8619194031 -36.3632583618 -38.1205291748
-39.5188713074 -40.5911712646 -41.4015197754 -42.0679206848 -42.6483688354
-43.2768211365 -44.0577697754 -45.0673599243 -46.4706192017 -48.042301178
-49.6804504395 -51.2784309387 -52.6753997803 -53.8379402161 -54.6322402954
-55.1105804443 -55.3097801208 -55.2676811218 -55.0531997681 -54.8239593506
-54.7580299377 -54.7961082458 -54.8982200623 -54.9766807556 -54.9502906799
-54.8444290161 -54.6683692932 -54.439868927 -54.1755218506 -53.9107398987
-53.6836395264 -53.4762802124 -53.2799415588 -53.0753097534 -52.8467216492
```

```
-52.6203994751 -52.4084815979 -52.2173995972 -52.0635604858 -51.9133491516
-51.7368011475 -51.5593299866 -51.3726997375 -51.1925010681 -51.0358581543
-50.8705787659 -50.6882019043 -50.5192985535 -50.3600006104 -50.195930481
-49.9939804077 -49.7826690674 -49.613079071 -49.4567298889 -49.2980003357
-49.1105804443 -48.8693389893 -48.5667190552 -48.1913108826 -47.7685813904
-47.2991714478 -46.8502807617 -46.5129089355 -46.1659812927 -45.6933898926
-45.1933708191 -44.7455101013 -44.2799301147 -43.7369117737 -43.1676902771
-42.5890693665 -42.0255508423 -41.4946899414 -40.9812812805 -40.480430603
-39.957950592 -39.4034690857 -38.7854614258 -38.0916404724 -37.3140296936
-36.4393615723 -35.4874992371 -34.4665794373 -33.3824310303 -32.2407417297
-31.0318202972 -29.753950119 -28.4097900391 -27.0177707672 -25.5792694092
-24.0998592377 -22.5883407593 -21.0407791138 -19.4803009033 -17.9159603119
-16.3742198944 -14.8785400391 -13.4406099319 -12.0825300217 -10.7543296814
-9.42650318146 -8.08370780945 -6.70190477371 -5.29348611832 -3.84363603592
-2.3682539463 -.865783989429 .6078000068665 1.981829047203 3.300127983093
4.588044166565 5.83909702301 7.062586784363 8.257143974304 9.424390792847
10.55902004242 11.64620018005 12.68992042542 13.67942047119 14.63490009308
15.58310031891 16.48148918152 17.28482055664 18.04730987549 18.81221961975
19.57835006714 20.35839080811 21.15699958801 21.98232078552 22.83810043335
23.73201942444 24.66522979736 25.64479064941 26.67169952393 27.75148010254
28.88830947876 30.08989906311 31.34515953064 32.65359115601 34.00249099731
35.38354873657 36.78371810913 38.17998886108 39.56904983521 40.93701934814
42.28519058228 43.60794830322 44.91448974609 46.20890045166 47.50484085083
48.8109703064 50.12358856201 51.43590164185 52.7463684082 54.05126953125
55.35380935669 56.6561088562 57.96311950684 59.28020095825 60.61326980591
61.97248840332 63.34981155396 64.75054168701 66.16401672363 67.58791351318
69.01734924316 70.43937683105 71.85806274414 73.26761627197 74.67453765869
76,08345794678 77.49997711182 78.93099975586 80.38340759277 81.86360931396
83.37754058838 84.93242645264 86.52554321289 88.16220092773 89.83564758301
91.54625701904 93.28758239746 95.05249786377 96.83313751221 98.61891174316
100.4052963257 102.1836013794 103.9511032104 105.6979980469 107.4257965088
109.1305007935 110.8139038086 112.4764022827 114.1194000244 115.7453994751
117.3554992676 118.952796936 120.537902832 122.1137008667 123.6806030273
125.2406997681 126.7940979004 128.3421936035 129.8847961426 131.4226989746
132,9557952881 134,4842987061 136,0079956055 137,5269012451 139,0410003662
140.5500030518 142.0540924072 143.5527954102 145.046295166 146.5343017578
148.0166931152 149.4934997559 150.9644012451 152.4293060303 153.8881988525
155.3406982422 156.786895752 158.2265014648 159.6595001221 161.0854949951
162.5045928955 163.9163970947 165.3209991455 166.7180938721 168.1076965332
169.4895019531 170.863494873 172.2297058105 173.5879974365 174.9382019043
176.2803955078 177.6145019531 178.9405059814 180.2584075928 181.5682067871
182.8697967529 184.1632995605 185.4488067627 186.7263031006 187.995803833
189.2572937012 190.5110931396 191.7570953369 192.9954071045 194.2261047363
195.4494018555 196.6652984619 197.8739929199 199.0756988525 200.2704925537
201.4584960938 202.6398925781 203.8148040771 204.9833984375 206.1457061768
207.3020019531 208.4523010254 209.5966033936 210.7351074219 211.8677978516
```

```
212.9947052002 214.1157989502 215.2310028076 216.3403015137 217.4438018799
218.5415039062 219.6327056885 220.7187042236 221.7975006104
48.24842834473 48.04299926758 47.62680053711 46.99845123291 46.2607383728
45.40452957153 44.44186019897 43.38500976562 42.24872970581 41.04970932007
39.80381011963 38.53022003174 37.24491119385 35.9674911499 34.71203994751
33.49720001221 32.33555984497 31.24214935303 30.23539924622 29.33630943298
28.54917907715 27.88459014893 27.3452091217 26.93236923218 26.65010070801
26.49850082397 26.46458053589 26.52820014954 26.70063018799 26.99167060852
27.35475921631 27.76283073425 28.16415977478 28.53079032898 28.80306053162
28.93755912781 28.89812088013 28.6333694458 28.14319038391 27.38552093506
26.41282081604 25.22978973389 23.90954017639 22.49674034119 21.06694984436
19.69947052002 18.44869041443 17.38879966736 16.55347061157 15.99456977844
15.7316904068 15.79384994507 16.19548034668 16.94968032837 18.06007003784
19,51449012756 21,35123062134 23,58951950073 26,22620010376 29,25315093994
32.62520980835 36.29787063599 40.15655899048 44.10216903687 48.09128952026
51.98868179321 55.79484176636 59.4248008728 62.81084060669 66.01122283936
68.12493133545 68.21053314209 67.23532104492 66.02702331543 64.55107879639
62.93524932861 61.16902923584 59.30934906006 57.31529998779 55.18402862549
52.88027954102 50.39025115967 47.69723892212 44.78694152832 41.68027114868
38.35886001587 35.16096878052 32.40169906616 29.85194969177 27.30061912537
24.76947021484 22.30320930481 19.85246086121 17.41607093811 14.94865989685
12.39375019073 9.726669311523 6.898283004761 3.980734109879 .9717239737511
-1.9373780489 -4.64537286758 -7.09888696671 -9.21651744843 -11.039560318
-12.515370369 -13.8521900177 -15.1006402969 -17.0948104858 -20.6365394592
-24.9184398651 -29.5721302032 -33.688659668 -36.3741188049 -38.3214797974
-39.9072189331 -41.1483688354 -42.0882797241 -42.8320808411 -43.4657897949
-44.1268806458 -44.9227104187 -46.0711593628 -47.8728485107 -49.9389801025
-52.0557594299 -54.1838798523 -56.1991004944 -57.7710494995 -58.4726791382
-58.7125816345 -58.9299316406 -58.9884490967 -58.7546310425 -58.4275398254
-58.2529602051 -58.1784896851 -58.2681694031 -58.3562011719 -58.246509552
-58.0654602051 -57.9179992676 -57.7139205933 -57.3758392334 -57.0400085449
-56.8486595154 -56.6707000732 -56.4066696167 -56.127948761 -55.8864707947
-55.6830711365 -55.5360794067 -55.3725318909 -55.1395797729 -54.8746681213
-54.6159896851 -54.3733215332 -54.1255912781 -53.8916702271 -53.6938018799
-53.4928703308 -53.2931785583 -53.0973396301 -52.8646583557 -52.6304206848
-52.3955993652 -52.1666488647 -51.9731903076 -51.7953605652 -51.6182098389
-51.4194107056 -51.1672706604 -50.8544692993 -50.4747009277 -50.0529518127
-49.6052894592 -49.1708297729 -48.78881073 -48.3890190125 -47.9086799622
-47.3961906433 -46.8942604065 -46.3587417603 -45.739151001 -45.0871810913
-44.432308197 -43.8123817444 -43.2673492432 -42.7499198914 -42.2293701172
-41.6880912781 -41.1252098083 -40.5070991516 -39.8155403137 -39.0331382751
-38.1310195923 -37.1730194092 -36.202129364 -35.1781196594 -34.0655517578
-32.8720588684 -31.6151409149 -30.2917995453 -28.9145793915 -27.4814395905
-25.9893894196 -24.4486293793 -22.8576507568 -21.2377300262 -19.6046905518
-17.9815807343 -16.3852996826 -14.8839302063 -13.5700597763 -12.290430069
-10.9208698273 -9.5097284317 -8.07284545898 -6.6121339798 -5.11147499084
```

```
-3.58809089661 -2.05652809143 -.552738010883 .8863469958305 2.264986991882
3.572173118591 4.838497161865 6.100680828094 7.343915939331 8.566264152527
9.757519721985 10.89762020111 11.98799991608 13.02134037018 14.01231002808
14,97517967224 15.88554954529 16,71943092346 17.51222991943 18.29660987854
19.07913017273 19.87309074402 20.68334007263 21.51955986023 22.38429069519
23,28491020203 24,22154998779 25,19949913025 26,21998977661 27,28727912903
28.41107940674 29.5987701416 30.84379005432 32.15216827393 33.5047416687
34.89051818848 36.29533004761 37.69327926636 39.07849884033 40.43872070312
41.77309036255 43.07727813721 44.35543060303 45.60541152954 46.86212158203
48.15919876099 49.46754837036 50.76163101196 52.0467414856 53.32302093506
54.59429931641 55.86363983154 57.13629150391 58.41746902466 59.71765136719
61.04626083374 62.40061187744 63.78905105591 65.19982147217 66.62847137451
68.06902313232 69.50631713867 70.94199371338 72.37098693848 73.797706604
75.22431182861 76.65506744385 78.09513092041 79.54943084717 81.02321624756
82.52012634277 84.04595184326 85.59992218018 87.18611907959 88.80149841309
90.44744110107 92.12206268311 93.82348632812 95.54544067383 97.28311920166
99.02852630615 100.7731018066 102.5127029419 104.2362976074 105.9441986084
107.6324996948 109.3028030396 110.9551010132 112.591003418 114.2124023438
115.820602417 117.4178009033 119.0048980713 120.5837020874 122.154800415
123.7193984985 125.2777023315 126.8302993774 128.3771972656 129.9187011719
131.4546051025 132.9850006104 134.5097045898 136.0287017822 137.5419006348
139.0491943359 140.5505065918 142.0457000732 143.5348052979 145.0178070068
146.4945983887 147.9649963379 149.4290924072 150.8867950439 152.3379974365
153.7825927734 155.2205047607 156.6515045166 158.0756988525 159.4927062988
160.9026031494 162.3052978516 163.7003936768 165.088104248 166.4682006836
167.8404998779 169.2050018311 170.5615997314 171.9102935791 173.2510070801
174.583694458 175.9084014893 177.224899292 178.533493042 179.8338928223
181.1264038086 182.4107971191 183.6871948242 184.9557952881 186.2164001465
187.4691925049 188.7142944336 189.9517974854 191.1817016602 192.4042053223
193.6192932129 194.8271942139 196.0279998779 197.2218933105 198.408996582
199.5894012451 200.7633056641 201.9308929443 203.092300415 204.2476043701
205.3968963623 206.5402984619 207.6779937744 208.8099060059 209.9360961914
211.0565948486 212.1714019775 213.2805023193 214.383895874 215.4813995361
216.5733947754 217.6596984863 218.7357940674 219.8052978516
56.61061859131 56.22201919556 55.74652099609 55.11676025391 54.36207962036
53.48897171021 52.50886917114 51.43413925171 50.2790184021 49.05992889404
47.79251098633 46.4952888488 45.18349075317 43.87596893311 42.58700180054
41.33406829834 40.1294708252 38.9849395752 37.92390823364 36.96689987183
36.12139892578 35.39141082764 34.78393936157 34.29061126709 33.92736053467
33.68906021118 33.56787109375 33.53413009644 33.59869003296 33.76306915283
33.99575042725 34.30038070679 34.60039138794 34.89479064941 35.07445144653
35.10646057129 34.91756057739 34.4387512207 33.67189025879 32.53533935547
31.11595916748 29.38859939575 27.46422958374 25.38968086243 23.26334953308
21.18774986267 19.22363090515 17.46253967285 15.9401102066 14.71891021729
13.81986999512 13.27803039551 13.10824012756 13.32248020172 13.93797016144
14.95473957062 16.39996910095 18.28325080872 20.60376930237 23.35436058044
```

```
26.49040031433 29.97715950012 33.72409057617 37.63877868652 41.70167160034
45.80018997192 49.92609024048 53.98361968994 57.90842819214 62.0241317749
64.94225311279 65.12728881836 64.14547729492 63.28971099854 62.22959136963
61.08390045166 59.84423065186 58.52069854736 57.09080886841 55.53802871704
53.8080406189 51.86922836304 49.68228149414 47.19942092896 44.50506973267
41.60781860352 38.67324829102 35.774559021 32.94380950928 30.21487998962
27.57566070557 25.07793045044 22.62653923035 20.18893051147 17.68915939331
15.08209037781 12.32557010651 9.370242118835 6.276222229004 3.039875030518
-0.16092300415 -3.31000900269 -6.1490240097 -8.57567501068 -10.5693302155
-12.1077003479 -13.4057703018 -14.3468103409 -15.9682998657 -19.2497005463
-23.4125900269 -28.1823501587 -32.6223907471 -35.674331665 -37.9898300171
-39.9025192261 -41.3792381287 -42.4770889282 -43.3230781555 -43.9971313477
-44.6954917908 -45.4629592896 -46.6971092224 -48.8146781921 -51.359210968
-54.0196800232 -56.6032295227 -59.0766792297 -60.9235801697 -61.5437316895
-61.6852989197 -62.0091018677 -62.1590499878 -61.8869895935 -61.5073509216
-61.2909202576 -61.1860809326 -61.2965698242 -61.4018592834 -61.2212905884
-60.9871482849 -60.8821296692 -60.7280883789 -60.3463401794 -59.9688682556
-59.8227310181 -59.6894607544 -59.3807106018 -59.0575904846 -58.8201408386
-58.6402397156 -58.5539703369 -58.4372787476 -58.1591796875 -57.8335494995
-57.5442199707 -57.2462997437 -56.9189987183 -56.6164283752 -56.3786506653
-56.1893997192 -56.0195198059 -55.8097000122 -55.4975204468 -55.1631088257
-54.870300293 -54.6187896729 -54.3993797302 -54.1977386475 -53.9914207458
-53.7643699646 -53.4953308105 -53.1718292236 -52.8016586304 -52.4011993408
-51.9875488281 -51.5633506775 -51.1239395142 -50.6573295593 -50.1723098755
-49.6546897888 -49.0960006714 -48.4878997803 -47.7848701477 -47.0529289246
-46.3111114502 -45.6137695312 -45.0171699524 -44.4590797424 -43.8951301575
-43.3192100525 -42.7553901672 -42.141330719 -41.4763908386 -40.7176895142
-39.8170013428 -38.8661117554 -37.934009552 -36.9522895813 -35.8604888916
-34.6861801147 -33.4661216736 -32.1833992004 -30.8487300873 -29.4445800781
-27.9531993866 -26.3949394226 -24.7616291046 -23.0931797028 -21.3878593445
-19.6940002441 -18.003950119 -16.4306106567 -15.1421403885 -13.897190094
-12.4993000031 -11.0365600586 -9.54934692383 -8.02696323395 -6.46734809875
-4.8995847702 -3.34138298035 -1.80835700035 -0.30105099082 1.143396019936
2.475781917572 3.770005941391 5.08597612381 6.395187854767 7.680665016174
8.931273460388 10.12234973907 11.25876998901 12.33442020416 13.35540008545
14.32374000549 15.2401304245 16.10490989685 16.93328094482 17.74131011963
18.54150009155 19.35005950928 20.17234039307 21.02065086365 21.89546966553
22.8064994812 23.75049972534 24.73496055603 25.75672912598 26.82209014893
27.93528938293 29.10718917847 30.3479309082 31.66682052612 33.0411605835
34.4415512085 35.853931427 37.25477981567 38.63787841797 39.99280166626
41.31702041626 42.60691833496 43.86581039429 45.0791015625 46.29988861084
47.58155059814 48.87577819824 50.14125061035 51.39442825317 52.63698959351
53.87218093872 55.10612106323 56.34159851074 57.58642959595 58.84769821167
60.13906860352 61.46858978271 62.84978866577 64.26679229736 65.70603942871
67.15788269043 68.60939025879 70.06083679199 71.50746917725 72.95195770264
74.39530181885 75.83968353271 77.28851318359 78.74397277832 80.20886230469
```

```
81.68737792969 83.18280029297 84.69695281982 86.23377227783 87.79196929932
89.37651062012 90.98561096191 92.62232971191 94.28694915771 95.97849273682
97.68746948242 99.39923858643 101.1091995239 102.8063964844 104.4913024902
106.1600036621 107.8140029907 109.4536972046 111.0799026489 112.6952972412
114.3000030518 115.8965988159 117.4849014282 119.0668029785 120.641998291
122.2114028931 123.7748031616 125.3323974609 126.8840026855 128.4295043945
129.9687042236 131.5014038086 133.0276031494 134.5469970703 136.0596008301
137.5653991699 139.0643005371 140.5561981201 142.0411987305 143.5193023682
144.9904937744 146.4548950195 147.912399292 149.3628997803 150.8065032959
152.2431945801 153.6728057861 155.0953979492 156.5108032227 157.9190063477
159.3197937012 160.7131958008 162.0989990234 163.4772949219 164.8479003906
166.2106018066 167.5655975342 168.9127044678 170.2518005371 171.5829925537
172.9062042236 174.2212982178 175.528503418 176.8276062012 178.1188049316
179.4019927979 180.6772003174 181.9445953369 183.2041015625 184.4559020996
185.6999969482 186.9364013672 188.1652984619 189.3867950439 190.6009063721
191.807800293 193.007598877 194.2003936768 195.386505127 196.5657958984
197.7386016846 198.9051055908 200.0653076172 201.2194976807 202.3675994873
203.5099945068 204.6464996338 205.7774047852 206.9026947021 208.0223999023
209.1363983154 210.2449951172 211.3479003906 212.4452972412 213.536895752
214.6230926514 215.7032012939 216.7781982422 217.8462982178
64.97870635986 64.74108886719 64.29463195801 63.63763046265 62.8716583252
61.98749923706 60.99652099609 59.91073989868 58.74393081665 57.51224136353
56.23078155518 54.91849899292 53.58789825439 52.2560005188 50.93881988525
49.65761947632 48.41820907593 47.23004150391 46.11877059937 45.10995101929
44.20705032349 43.41796875 42.7379989624 42.15571975708 41.688331604 41.33609008789
41.08843994141 40.9192199707 40.84098052979 40.86037826538 40.96269989014
41.15560913086 41.37705993652 41.61365890503 41.74662017822 41.71773910522
41.42803955078 40.77320861816 39,74494934082 38.26427078247 36,39429092407
34.11706924438 31.55293083191 28.78639984131 25.92378044128 23.1030292511
20.3918800354 17.89551925659 15.65589046478 13.74120998383 12.17636966705
10.99969959259 10.22694969177 9.87389755249 9.960284233093 10.49069976807
11.48762989044 12.95831012726 14.90487003326 17.32838058472 20.18424987793
23.42762947083 27.00149917603 30.82899093628 34.88574981689 39.08266067505
43.369140625 47.63034820557 51.7837600708 55.82482910156 58.82472991943
59.82947921753 59.79996109009 59.58026885986 59.13808822632 58.59600067139
57.95507049561 57.27196884155 56.49703979492 55.61840057373 54.56079864502
53.28382873535 51.70188903809 49.72555923462 47.46807098389 44.94478988647
42.21015930176 39.31639099121 36.3331489563 33.40036010742 30.62413024902
28,16110992432 25,80368041992 23,42244911194 20,9619102478 18,36598968506
15.58903026581 12.58483028412 9.35377407074 5.871074199677 2.281053066254
-1.40366995335 -4.77902698517 -7.52601003647 -9.73898983002 -11.4649000168
-12.825050354 -13.8103504181 -15.1933202744 -17.5309906006 -20.8568096161
-25.6754207611 -30.543390274 -34.181350708 -37.1493682861 -39.5053100586
-41.2877693176 -42.5712089539 -43.5025787354 -44.2247581482 -44.9201393127
-45.6857795715 -46.9708404541 -49.2373809814 -52.1015281677 -55.4008102417
-58.499168396 -60.8209991455 -62.4248695374 -63.2177505493 -63.6070404053
```

```
-63.9847602844 -64.1655426025 -64.0448608398 -63.8027305603 -63.6482696533
-63.5703392029 -63.6379508972 -63.6902313232 -63.5718917847 -63.4078598022
-63.3071289062 -63.1608810425 -62.8698387146 -62.5716094971 -62.4075889587
-62.2478218079 -61.989238739 -61.718208313 -61.5093994141 -61.3511009216
-61.2540817261 -61.1279907227 -60.8989715576 -60.6315002441 -60.4031410217
-60.1090202332 -59.638420105 -59.1898193359 -58.9474105835 -58.8254890442
-58.7897186279 -58.6401596069 -58.153629303 -57.613861084 -57.2742385864
-57.0245018005 -56.804889679 -56.5952796936 -56.3589286804 -56.1041984558
-55.824760437 -55.4997901917 -55.1381797791 -54.7519187927 -54.3324890137
-53.8845901489 -53.4112014771 -52.904510498 -52.3972511292 -51.8607406616
-51.2705917358 -50.6161689758 -49.86977005 -49.080280304 -48.2632904053
-47.4720993042 -46.7513504028 -46.0763816833 -45.4338607788 -44.8160591125
-44.2464408875 -43.6624908447 -43.0521202087 -42.3575897217 -41.5130805969
-40.6079406738 -39.6904907227 -38.7137794495 -37.6343917847 -36.4814186096
-35.3033409119 -34.0823287964 -32.8296890259 -31.4916095734 -30.0126895905
-28.4354991913 -26.7756500244 -25.0614395142 -23.2951107025 -21.5344696045
-19.8104190826 -18.2005500793 -16.811000824 -15.4868297577 -14.1262598038
-12.6978302002 -11.1441602707 -9.53600597382 -7.91426086426 -6.29568099976
-4.69847488403 -3.12805008888 -1.59166502953 -.116902001202 1.25248503685
2.597769975662 4.004171848297 5.410816192627 6.770917892456 8.081480026245
9.322554588318 10.49917984009 11.61005020142 12.65657043457 13.64243984222
14.57594013214 15.46205043793 16.31473922729 17.14366912842 17.96101951599
18.78454971313 19.62067985535 20.48214912415 21.37080955505 22.29575920105
23.25489997864 24.25428009033 25.28922080994 26.36274909973 27.47153091431
28.61096954346 29.8327999115 31.19285964966 32.61828994751 34.04159164429
35.4631690979 36.86838912964 38.25072860718 39.60149002075 40.91947937012
42.20341873169 43.45436096191 44.66558074951 45.87453079224 47.11455154419
48.35902023315 49.58364105225 50.79558181763 51.99758911133 53.19379043579
54.38930892944 55.58744049072 56.79431152344 58.01403045654 59.25006103516
60.54067993164 61.92969894409 63.37002944946 64.82230377197 66.28502655029
67.74893951416 69.21420288086 70.67687225342 72.13806915283 73.59734344482
75.05506134033 76.51275634766 77.9691696167 79.42388916016 80.88223266602
82.34754943848 83.82228088379 85.3092880249 86.81089782715 88.33486175537
89.87880706787 91.44317626953 93.04402160645 94.69920349121 96.38069152832
98.06101226807 99.73950195312 101.4077987671 103.0667037964 104.7128982544
106.3479995728 107.9725036621 109.5874023438 111.1949005127 112.7951965332
114.3900985718 115.9794998169 117.5641021729 119.1436004639 120.7180023193
122.2867965698 123.8498001099 125.4064025879 126.956199646 128.4990997314
130.0345001221 131.5623931885 133.0825042725 134.5948028564 136.0991973877
137.5957946777 139.0845947266 140.5655975342 142.0390014648 143.5048065186
144.963104248 146.4140014648 147.8574981689 149.2935943604 150.7223968506
152.1439056396 153.5579986572 154.9647064209 156.3639068604 157.7557067871
159.1398010254 160.5164031982 161.8851928711 163.246307373 164.5995941162
165.9450073242 167.2825012207 168.6119995117 169.9337005615 171.2472991943
172.5529022217 173.8506011963 175.1403961182 176.4221954346 177.696105957
178.9622039795 180.2203979492 181.4709014893 182.7138061523 183.949005127
```

```
185.1768035889 186.3970947266 187.6101074219 188.8157958984 190.0144958496
191.2061004639 192.3910064697 193.5691070557 194.7407073975 195.9058990479
197.0648040771 198.2176971436 199.3645019531 200.5054931641 201.6407928467
202.770401001 203.8945007324 205.0131072998 206.1262969971 207.2339019775
208.3361053467 209.4329071045 210.5240936279 211.6098937988 212.6903076172
213.7651977539 214.8305053711 215.8896026611
74.11186981201 73.70069122314 73.20358276367 72.5550994873 71.78331756592
70.89462280273 69.89952850342 68.81021118164 67.63957214355 66.40351104736
65.11631011963 63.79695892334 62.45653915405 61.10903167725 59.77291107178
58.47130966187 57.20785140991 55.98657989502 54.83475112915 53.77619171143
52.81904983521 51.96607971191 51.21339035034 50.52658843994 49.93605041504
49.43029022217 49.01665115356 48.65716934204 48.38970184326 48.21625900269
48.14426040649 48.20048141479 48.31396102905 48.51794052124 48.62702178955
48.62725067139 48.30540084839 47.53789901733 46.31879043579 44.50819015503
42.21541976929 39.36399841309 36.12752914429 32.63927078247 29.02045059204
25.44020080566 21.97071075439 18.72748947144 15.75905036926 13.13757991791
10.89356040955 9.064269065857 7.672107219696 6.728949069977 6.259874820709
6.266085147858 6.773878097534 7.785354137421 9.31051158905 11.35857009888
13.88216018677 16.83909034729 20.19086074829 23.87900924683 27.86239051819
32.06158065796 36.38203048706 40.70864105225 44.82106018066 48.49811935425
51.44081878662.53.38368988037.54.55168914795.55.1883392334.55.46755981445
55,60403823853 55.6283416748 55.63212966919 55.56314849854 55.40996932983
55.08547973633 54.56233978271 53.67654037476 52.29909896851 50.53374099731
48.33618927002 45.79930114746 42.94094848633 39.89009094238 36.8412399292
33.96411895752 31.55249977112 29.31134986877 27.04272079468 24.68374061584
22.18961906433 19.46682929993 16.53636932373 13.29625988007 9.66592502594
5.820670127869 1.636752009392 -2.28506803513 -5.51144981384 -8.12298202515
-10.3010597229 -11.9456100464 -13.2155504227 -14.4142799377 -15.5581197739
-17.9636306763 -22.7500190735 -28.1057891846 -32.4337501526 -35.9459381104
-38.7029495239 -40.815700531 -42.3169898987 -43.3905410767 -44.1851882935
-44.9062995911 -45.6349906921 -46.8797492981 -49.0853805542 -52.0044403076
-55,7033004761 -59,1797294617 -61,3444290161 -62,7698516846 -63,8854408264
-64,6008300781 -65,0580368042 -65,3087005615 -65,386932373 -65,3662109375
-65.3470611572 -65.3382034302 -65.3719863892 -65.4028167725 -65.3830871582
-65.3324203491 -65.2505264282 -65.1340789795 -64.9652862549 -64.7807922363
-64.6031494141 -64.4250793457 -64.2354202271 -64.0521774292 -63.8912391663
-63.7507896423 -63.6289405823 -63.4971618652 -63.3417015076 -63.164188385
-63.0171585083 -62.7649002075 -62.2017707825 -61.6593093872 -61.4272689819
-61.342590332 -61.3894691467 -61.2951011658 -60.6704788208 -59.9782600403
-59.6122398376 -59.3640899658 -59.1365585327 -58.9115715027 -58.6216201782
-58.3130187988 -58.0012702942 -57.6873283386 -57.3660583496 -56.9906997681
-56.5455093384 -56.0393104553 -55.5295982361 -55.0091400146 -54.4972991943
-53.9603500366 -53.3493118286 -52.6726112366 -51.8876495361 -51.0446205139
-50.1359710693 -49.2230606079 -48.3302688599 -47.4876289368 -46.7219810486
-46.032749176 -45.4553489685 -44.9117088318 -44.414981842 -43.8214607239
-43.0861091614 -42.2555809021 -41.3467597961 -40.3760299683 -39.3241081238
```

```
-38.2099609375 -37.1104698181 -35.9871292114 -34.8491096497 -33.6215896606
-32.1919593811 -30.6405601501 -28.9738197327 -27.2320899963 -25.390920639
-23.5618305206 -21.7833900452 -20.1006298065 -18.5675506592 -17.1253604889
-15.793800354 -14.411359787 -12.8133602142 -11.1261997223 -9.44897079468
-7.77847194672 -6.12835216522 -4.51636600494 -2.94808197021 -1.43576705456
-1.3567000e-02 1.404183030128 2.910125017166 4.417418956757 5.846079826355
7.211780071259 8.496926307678 9.707315444946 10.84796047211 11.91969966888
12.92642974854 13.8790397644 14.78367996216 15.65410995483 16.49863052368
17.33094978333 18.16811943054 19.0164604187 19.8918094635 20.79434013367
21.73776054382 22.71595001221 23.74024009705 24.79875946045 25.89712905884
27.02564048767 28.16041946411 29.3819694519 30.78500938416 32.25609970093
33.6924285887 35.12179946899 36.5290184021 37.91012954712 39.26102828979
40.57851028442 41.86201095581 43.11548995972 44.33330917358 45.53361129761
46.72484970093 47.90789031982 49.0804901123 50.24406814575 51.40000152588
52.55184936523 53.706199646 54.86455917358 56.03487014771 57.21912002563
58,40998077393 59,66529846191 61,05820846558 62,51250839233 63,9701385498
65.44069671631 66.91544342041 68.39317321777 69.87082672119 71.34768676758
72.82227325439 74.29315185547 75.76110839844 77.21977996826 78.66578674316
80,10514068604 81.53817749023 82.97109985352 84.40773010254 85.85246276855
87.31935119629 88.80502319336 90.30526733398 91.84763336182 93.46530151367
95.1155166626 96.75894165039 98.40331268311 100.0394973755 101.6691970825
103.2900009155 104.9029998779 106.5102996826 108.1119003296 109.7107009888
111.3058013916 112.8991012573 114.4895019531 116.0773010254 117.6613006592
119,2409973145 120.8155975342 122.3841018677 123.9460983276 125.50050354
127.047203064 128.5854034424 130.1150970459 131.6360015869 133.1481018066
134.6511993408 136.1455993652 137.6313018799 139.1083984375 140.5769958496
142.037399292 143.4897003174 144.9340057373 146.3704986572 147.7991027832
149.2200012207 150.6333007812 152.0388946533 153.4369049072 154.8273010254
156.2098999023 157.5848999023 158.9521026611 160.3114929199 161.6631011963
163.0068969727 164.3426971436 165.6705932617 166.9906005859 168.3025970459
169,6065979004 170,9028015137 172,19090271 173,471206665 174,7436065674
176.0083007812 177.2651062012 178.5142059326 179.7557067871 180.9895935059
182.216003418 183.4349975586 184.646697998 185.8511047363 187.0484008789
188.2388000488 189.4223022461 190.599105835 191.7693023682 192.9331054688
194.0906982422 195.2420043945 196.3874053955 197.5269927979 198.6607971191
199.7890014648 200.9116973877 202.0289001465 203.1407928467 204.2472991943
205.3484954834 206.4443969727 207.5348968506 208.6199951172 209.699798584
210.7743988037 211.8430023193 212.9069976807 213.9644012451
83.25093841553 82.99373626709 82.53369903564 81.86873626709 81.09736633301
80.21051025391 79.21864318848 78.13339233398 76.96719360352 75.73554992676
74.4514465332 73.13244628906 71.79012298584 70.44081878662 69.09884643555
67.78365325928 66.50211334229 65.26554870605 64.08500671387 62.97401046753
61.94960021973 61.03091049194 60.18949890137 59.38674163818 58.64088058472
57,94580841064 57.3102684021 56.71337890625 56.19842910767 55.77772140503
55.48699188232 55.36236953735 55.36867141724 55.53553009033 55.68722915649
55,78713989258 55,53422164917 54,70341873169 53,32057952881 51,26008987427
```

```
48.57165145874 45.13798904419 41.18706130981 36.9563293457 32.56645965576
28.21861076355 23.98726081848 19.99493980408 16.29217910767 12.96103000641
10.02888965607 7.539250850677 5.511422157288 3.962647914886 2.912591934204
2.367412090302 2.352077007294 2.876358985901 3.947762966156 5.569952964783
7.709753036499 10.33209991455 13.40604019165 16.88109016418 20.70405006409
24.79763031006 29.04891967773 33.34365081787 37.41971969604 41.06583023071
44.25611114502 46.76382827759 48.75231170654 50.20096969604 51.25037002563
52.13972854614 52.90694046021 53.64117050171 54.31423950195 54.92803955078
55,39904022217 55,68840026855 55,56200027466 54,88113021851 53,67081832886
51,78363037109 49,41101074219 46,62403869629 43,57114028931 40,56642913818
37.74528884888 35.32986068726 33.14159011841 31.07097053528 28.93737983704
26.58476066589 24.0075302124 21.26601982117 18.16382026672 14.59311962128
10.65532970428 6.224214076996 1.810127973557 -2.21592998505 -5.72096681595
-8.58126831055 -10.7508001328 -12.3145399094 -13.2420396805 -13.3459701538
-14.9457998276 -20.2324695587 -26.4282894135 -31.0990905762 -34.7405395508
-37.6182098389 -39.9325790405 -41.7069816589 -42.9938697815 -43.8866500854
-44.5850410461 -45.2007904053 -46.2159690857 -48.0814590454 -50.7055091858
-54.2488517761 -57.7644309998 -60.4273681641 -62.4352798462 -63.7841491699
-64.6810531616 -65.2949981689 -65.6982879639 -65.9811172485 -66.1644897461
-66.306968689 -66.4045181274 -66.5054626465 -66.5986862183 -66.6751327515
-66,7219772339 -66,7191314697 -66,6786804199 -66,6040115356 -66,5008621216
-66.3723602295 -66.231552124 -66.0961837769 -65.9732437134 -65.8653869629
-65.7577209473 -65.6610870361 -65.5641708374 -65.4566726685 -65.3338623047
-65.1988372803 -64.9580764771 -64.5155563354 -64.0763168335 -63.8303413391
-63.6915397644 -63.6221313477 -63.4260215759 -62.8871803284 -62.2890510559
-61,8895187378 -61,5954589844 -61,3637084961 -61,1036682129 -60,7050514221
-60.2816390991 -59.9122314453 -59.6068611145 -59.4046783447 -59.1158714294
-58.5683708191 -57.93201828 -57.3830795288 -56.8678283691 -56.3822784424
-55.8694000244 -55.2635307312 -54.5655288696 -53.733039856 -52.80260849
-51.7766990662 -50.7038002014 -49.6273612976 -48.5987091064 -47.6726303101
-46.8883895874 -46.3050918579 -45.8492889404 -45.5158309937 -45.0922889709
-44.4561080933 -43.6943702698 -42.820930481 -41.8871002197 -40.9010009766
-39.864818573 -38.8748092651 -37.8856391907 -36.8794212341 -35.7775611877
-34.4806518555 -33.0209007263 -31.3880901337 -29.6177406311 -27.7015094757
-25.7631092072 -23.8571205139 -22.0304393768 -20.3823699951 -18.8603096008
-17.4931602478 -16.1095294952 -14.5030202866 -12.788189888 -11.0621204376
-9.33822536469 -7.62915802002 -5.95564222336 -4.32627677917 -2.74375700951
-1.23713302612.27041798830031.8539570569993.4286210536964.91579580307
6.325645923615 7.647465229034 8.887114524841 10.05247020721 11.1468000412
12.17385005951 13.14435005188 14.06499958038 14.94888973236 15.80582046509
16.64965057373 17.49682044983 18.3563709259 19.24418067932 20.1637096405
21.12767982483 22.13349914551 23.18951034546 24.28771972656 25.43099975586
26.61014938354 27.81694984436 29.09893989563 30.50675010681 31.96603965759
33.40361022949 34.83108139038 36.23511123657 37.6145401001 38.97093963623
40.29502105713 41.58227157593 42.8377494812 44.05073165894 45.22927093506
46.38201141357 47.51313018799 48.63182067871 49.74224090576 50.84627151489
```

```
51.9493598938 53.05796051025 54.1767616272 55.31346893311 56.47262954712
57.6584815979 58.91062927246 60.27379989624 61.70043945312 63.15092849731
64.62194061279 66.10349273682 67.59308624268 69.08445739746 70.57684326172
72.06693267822 73.55272674561 75.03286743164 76.49638366699 77.93816375732
79.36121368408 80.75978088379 82.14768981934 83.53253173828 84.92162322998
86.33428192139 87.76952362061 89.23049926758 90.73385620117 92.29850769043
93.89520263672 95.49535369873 97.09982299805 98.70072174072 100.2990036011
101.8909988403 103.4794998169 105.0671005249 106.6540985107 108.2428970337
109.8327026367 111.4242019653 113.0160980225 114.6072006226 116.1962966919
117.7817001343 119.3625030518 120.9368972778 122.5044021606 124.0635986328
125.6140975952 127.1551971436 128.6867980957 130.2084960938 131.720199585
133.2220001221 134.7140960693 136.1965942383 137.6696929932 139.133605957
140.5885009766 142.0348052979 143.4723968506 144.9017944336 146.3229064941
147.7359008789 149.1410064697 150.5381011963 151.9273986816 153.3087005615
154.6822967529 156.0480041504 157.4058990479 158.7559051514 160.0979003906
161.4320983887 162.7583007812 164.0765991211 165.3869018555 166.6893005371
167.9837036133 169.2702941895 170.5489044189 171.8197021484 173.0827026367
174.3379974365 175.5856018066 176.8255004883 178.0579071045 179.2828063965
180.5003051758 181.7104949951 182.9134979248 184.1094055176 185.2982940674
186.4803924561 187.6557006836 188.8244934082 189.9866943359 191.1427001953
192.2924957275 193.4362030029 194.5742034912 195.7064056396 196.8329925537
197.9541015625 199.0697021484 200.1800994873 201.2852020264 202.3851013184
203.4797973633 204.5693054199 205.6535949707 206.7326049805 207.8063964844
208.8751068115\ 209.9385986328\ 210.9927978516\ 212.0413970947
93.13243865967 92.71492004395 92.21418762207 91.56804656982 90.80283355713
89.92484283447 88.94345855713 87.87058258057 86.71745300293 85.49957275391
84.22831726074 82.91974639893 81.58638000488 80.24632263184 78.90968322754
77.59069061279 76.30169677734 75.0591583252 73.86395263672 72.71089935303
71.62724304199 70.63426208496 69.69544219971 68.75212097168 67.83225250244
66,90434265137 66,00691986084 65,10368347168 64,27644348145 63,51583862305
62.91679000854 62.51314926147 62.32162094116 62.41333007812 62.57801818848
62.89023971558 62.79835891724 62.07566833496 60.67567062378 58.36629867554
55,27146911621 51,23509979248 46,5521812439 41,60150909424 36,48831176758
31,40593910217 26,45450973511 21,73768997192 17,32711982727 13,30101013184
9.698279380798 6.550889015198 3.892749071121 1.726263999939 8.65100026e-02
-1.03265500069 -1.59530699253 -1.59113800526 -1.01205301285 0.146621003747
1.86194396019 4.113835811615 6.864542007446 10.07456016541 13.67090988159
17.58264923096\ 21.67967987061\ 25.87188911438\ 29.9404296875\ 33.6921081543
37.13595962524 40.12395095825 42.73072052002 44.88542175293 46.71105957031
48.37366104126 49.8931312561 51.3571395874 52.75494003296 54.10792922974
55,34474182129 56.42472839355 57.15356063843 57.35066986084 56.75616073608
55.15027999878 52.81217956543 50.06924057007 47.13711929321 44.31060028076
41.65185928345 39.28224945068 37.15187072754 35.28181838989 33.41061019897
31.30656051636 29.00348091125 26.66176986694 23.956199646 20.78535079956
16.99086952209 12.42776012421 7.638928890228 2.858220100403 -1.5139349699
-5.30857419968 -8.23563766479 -10.5636901855 -11.8452501297 -11.7284898758
```

```
-12.810500145 -17.8638095856 -24.2792892456 -29.0114994049 -32.9338417053
-36.1762886047 -38.587020874 -40.6176490784 -42.2360916138 -43.2816085815
-44.0162887573 -44.5664405823 -45.3148612976 -46.6716499329 -48.7931404114
-51.8935394287 -55.338760376 -58.5001411438 -61.1346282959 -62.8556900024
-63.9629707336 -64.8003463745 -65.3840408325 -65.8689727783 -66.2724914551
-66.5882873535 -66.8403930664 -67.060333252 -67.2533721924 -67.4430770874
-67.6011123657 -67.7002868652 -67.7601318359 -67.7793502808 -67.7632598877
-67.6982727051 -67.6151428223 -67.5345230103 -67.4595489502 -67.3960266113
-67.3349380493 -67.2876205444 -67.237953186 -67.1830368042 -67.0999603271
-66.9646072388 -66.7679672241 -66.5016326904 -66.2219085693 -65.9766921997
-65.7461700439 -65.502243042 -65.1976699829 -64.7882080078 -64.345993042
-63.9439201355 -63.5873908997 -63.3204689026 -63.0146217346 -62.5017204285
-61.9693908691 -61.5225486755 -61.1743087769 -61.0228996277 -60.7891693115
-60.1693382263 -59.4500083923 -58.9284515381 -58.4591903687 -58.0278587341
-57.5761795044 -56.9838104248 -56.2715187073 -55.3700904846 -54.3330688477
-53.1538009644 -51.898349762 -50.6096191406 -49.3686485291 -48.2443504333
-47.3087692261 -46.8940200806 -46.5836296082 -46.2348518372 -45.8195610046
-45.4949493408 -44.9580802917 -44.0669517517 -43.1461601257 -42.2511711121
-41.3924598694 -40.6039390564 -39.8390388489 -39.0232696533 -38.1157188416
-36.9984397888 -35.6895904541 -34.1240615845 -32.3566818237 -30.3676109314
-28.2783603668 -26.1407108307 -24.1214599609 -22.3335399628 -20.7273693085
-19.2921600342 -17.8412399292 -16.2108097076 -14.4911403656 -12.7538099289
-10.9847402573 -9.21212100983 -7.45167398453 -5.73378419876 -4.06047296524
-2.44783592224 -.840067982674 .8163149952888 2.443833112717 3.970391988754
5.41065120697 6.761229991913 8.028206825256 9.218781471252 10.33689022064
11.3839597702 12.3724603653 13.30424022675 14.19698047638 15.05945014954
15.90814971924 16.76000976562 17.62520027161 18.52378082275 19.45778083801
20.4459400177\ 21.48199081421\ 22.58008956909\ 23.72850990295\ 24.93544006348
26.1919708252 27.50455093384 28.87087059021 30.29113006592 31.73801040649
33.17420959473 34.59732055664 35.98685836792 37.36394119263 38.72998046875
40.07368087769 41.37046051025 42.6216506958 43.81901931763 44.97016143799
46.08206939697 47.16379165649 48.2275390625 49.2799911499 50.32682037354
51.37590026855 52.43490982056 53.51086044312 54.61399841309 55.75318908691
56,94454956055 58,19644165039 59,52523040771 60,91307830811 62,34889984131
63.81774139404 65.30523681641 66.80635070801 68.31062316895 69.81764221191
71.32063293457 72.81913757324 74.30864715576 75.78160095215 77.2289276123
78.63834381104 80.00054168701 81.33474731445 82.66500854492 84.00324249268
85.36795043945 86.76206207275 88.19364929199 89.66407012939 91.174949646
92.71423339844 94.26614379883 95.82871246338 97.39008331299 98.95279693604
100.5130996704 102.073600769 103.6405029297 105.2118988037 106.7912979126
108.3762969971 109.9670028687 111.5613021851 113.15650177 114.7512969971
116.3427963257 117.9300003052 119.5102996826 121.0832977295 122.647102356
124 201499939 125.745300293 127.278503418 128.8005981445 130.3119049072
131.8121948242 133.3018035889 134.7808990479 136.2498016357 137.7088012695
139.1580963135 140.5982055664 142.0290985107 143.4512023926 144.8647003174
146.2698059082 147.666595459 149.0550994873 150.4355926514 151.8079986572
```

```
153,1723937988 154,528793335 155,8771972656 157,2176971436 158,550201416
159.8746948242 161.1912994385 162.4998931885 163.8005981445 165.0933074951
166.3780975342 167.6549987793 168.9241027832 170.1853942871 171.4389038086
172.6847991943 173.9230957031 175.153793335 176.3771057129 177.5930023193
178 8014984131 180.0028991699 181.1972045898 182.3845977783 183.5650024414
184.7386932373 185.9058074951 187.06640625 188.220703125 189.3688049316
190.5108947754 191.6470031738 192.7774047852 193.9022979736 195.0216064453
196.1356048584 197.2442016602 198.3477020264 199.446105957 200.5393066406
201.6273956299 202.7104949951 203.7884979248 204.8614044189 205.9290924072
206.991897583 208.0491027832 209.1018066406 210.1481933594
103.0197982788 102.7562026978 102.3001022339 101.6491012573 100.8965988159
100.0342025757 99.07134246826 98.01908111572 96.88834381104 95.69374847412
94.44593811035 93.16058349609 91.8486328125 90.52616119385 89.20262908936
87.89315795898 86.60780334473 85.36154937744 84.15280151367 82.98734283447
81.8630065918 80.783203125 79.71431732178 78.61186218262 77.47805786133
76.28642272949 75.06490325928 73.79535675049 72.55693817139 71.3628616333
70.33518218994 69.53888702393 69.0630569458 69.01291656494 69.24535369873
69.80181884766\ 70.01232910156\ 69.60138702393\ 68.36979675293\ 65.80220031738
62.22887039185 57.59317016602 52.17520141602 46.52182006836 40.7342300415
34.98273086548 29.3591709137 23.97657966614 18.89253044128 14.2097902298
9.955086708069 6.173745155334 2.888521909714 0.111818999052 -2.12786507607
-3.82195711136 -4.94800901413 -5.49932384491 -5.45298719406 -4.7882809639
-3.52601289749 -1.68205595016 0.709743976593 3.609967947006 6.946179866791
10.64165973663 14.58191013336 18.65336990356 22.71221923828 26.58033943176
30.27083015442 33.65850830078 36.78332901001 39.55852890015 42.08079910278
44.42929077148 46.64244842529 48.78345108032 50.85531997681 52.87435913086
54.8109703064 56.63618850708 58.27317810059 59.74071884155 60.12815856934
58.47644042969 55.84024810791 53.13898086548 50.39390945435 47.80072021484
45.3603515625 43.17179870605 41.20367050171 39.48572921753 37.86483001709
36.19285964966 34.45370864868 32.75579071045 30.79738998413 28.4790802002
25.19525909424 20.26295089722 14.8457403183 9.912496566772 5.043437004089
-6.2272999e-02 -4.57913208008 -8.12113952637 -10.4357995987 -11.7062997818
-13.1578302383 -15.4936504364 -19.4390907288 -25.3184890747 -30.8907604218
-34.4148216248 -36.8250007629 -39.0773086548 -41.0605812073 -42.3617591858
-43.2009811401 -43.8240814209 -44.3726501465 -45.0838088989 -46.526309967
-49.3852500916 -52.8396110535 -55.9478912354 -58.7201690674 -60.9995384216
-62.6473388672 -63.6604003906 -64.3763198853 -65.0666122437 -65.6924514771
-66.2253036499 -66.6640090942 -67.0268936157 -67.3432388306 -67.6626205444
-67.9451065063 -68.1692962646 -68.3458786011 -68.4725112915 -68.5479431152
-68.5558929443 - 68.530632019 - 68.500793457 - 68.4689102173 - 68.4483566284
-68.4352493286 -68.4418334961 -68.4489517212 -68.4526367188 -68.4250488281
-68.3467636108 -68.2316665649 -68.0653076172 -67.8653335571 -67.6483230591
-67.3793182373 -67.0717697144 -66.7395935059 -66.3622436523 -65.9677581787
-65.5758972168 - 65.1765136719 - 64.8205032349 - 64.4149169922 - 63.8576316833
-63.2694511414 -62.7217407227 -62.2588500977 -61.9406089783 -61.5974502563
-61.0748214722 -60.5041999817 -60.0739593506 -59.7008781433 -59.369430542
```

```
-58.995929718 -58.4422798157 -57.7058601379 -56.7270507812 -55.553981781
-54.1995010376 -52.7274589539 -51.1962089539 -50.1584091187 -49.3094100952
-48.6244506836 -48.1110801697 -47.6880302429 -47.2687492371 -46.8219490051
-46.3581314087 -45.8992385864 -45.5355110168 -45.2208404541 -43.930141449
-42.7156410217 -42.2667694092 -41.8443908691 -41.3456993103 -40.716129303
-39.8381690979 -38.7035484314 -37.252571106 -35.5056991577 -33.457901001
-31.1729297638 -28.6544399261 -26.2809200287 -24.4058704376 -22.7688808441
-21.1941394806 -19.6051597595 -17.9177799225 -16.2012500763 -14.5010204315
-12.7433099747 -10.8734502792 -8.9844379425 -7.16268110275 -5.38864803314
-3.6598110199 -1.94435799122 -203996002674 1.477568030357 3.020340919495
4.46577501297 5.836506843567 7.128241062164 8.34409236908 9.486113548279
10.55338001251 11.55638027191 12.4970703125 13.39268016815 14.25500011444
15.10163021088 15.95143985748 16.8180809021 17.7224407196 18.67163085938
19.6836605072 20.75758934021 21.90522956848 23.11867904663 24.40155029297
25.74740028381 27.15464019775 28.60036087036 30.07629013062 31.55336952209
33.00798034668 34.42921066284 35.78054046631 37.12860107422 38.53018951416
39,91696929932 41,22441101074 42,46527099609 43,6385383606 44,75402069092
45.82115936279 46.8508605957 47.85699081421 48.84867095947 49.83583068848
50.8278503418 51.83462905884 52.86561965942 53.93151092529 55.04524993896
56.22095108032 57.45684814453 58.76509094238 60.13190841675 61.55569076538
63,02265167236 64.51496124268 66.0256729126 67.54206085205 69.06133270264
70.5744934082 72.0817489624 73.5783996582 75.06339263916 76.53948974609
77.95668792725 79.26306152344 80.52424621582 81.8000793457 83.0924987793
84.41581726074 85.77294158936 87.17035675049 88.60283660889 90.07131958008
91.56318664551 93.07009887695 94.58949279785 96.10767364502 97.62998199463
99,15508270264 100,6856994629 102,2294006348 103,7851028442 105,3552017212
106,9367980957 108.5279006958 110.1258010864 111.7264022827 113.3274993896
114.9256973267 116.5195007324 118.1060028076 119.6843032837 121.2526016235
122.8104019165 124.3565979004 125.8910980225 127.4133987427 128.9237976074
130.4221954346 131.908996582 133.3845062256 134.8489074707 136.3027954102
137.746307373 139.1799926758 140.6040039062 142.0187988281 143.4246063232
144.8215026855 146.2098999023 147.5897979736 148.9613952637 150.3247070312
151.6797943115 153.0269012451 154.3657989502 155.6967926025 157.0196075439
158.3345031738 159.6412963867 160.9402008057 162.2310943604 163.5140991211
164.7891998291 166.0565032959 167.3159942627 168.5677032471 169.8117980957
171.0482025146 172.2772064209 173.4985961914 174.7127075195 175.9196014404
177.1192016602 178.311706543 179.4972991943 180.675994873 181.8480072021
183.0133056641 184.1721954346 185.3246002197 186.4709014893 187.6110992432
188.7454071045 189.8739013672 190.9967956543 192.1143035889 193.2263031006
194.3330993652 195.4347991943 196.5312957764 197.6228027344 198.7093963623
199.7910003662 200.8675994873 201.9393005371 203.0059967041 204.0675964355
205.12449646 206.1764984131 207.2194976807 208.2572937012
113.6116027832 113.2042007446 112.71849823 112.0966033936 111.362701416
110.5232009888 109.5863037109 108.5635986328 107.4644012451 106.3035964966
105.0901031494 103.8399963379 102.5615997314 101.2690963745 99.97216796875
98.68580627441 97.41680145264 96.17632293701 94.96701049805 93.80145263672
```

```
92.64949035645 91.48341369629 90.28309631348 89.00630950928 87.64962768555
86.16262817383 84.59066772461 82.88716125488 81.17426300049 79.42407226562
77.84790802002 76.47297668457 75.51917266846 75.1032333374 75.1826171875
75.85050201416 76.52250671387 76.92331695557 76.03706359863 73.25543212891
68.94306945801 63.63274002075 57.73680114746 51.56468963623 45.29861068726
38.98091888428 32.76905059814 26.7807598114 21.09513092041 15.80766010284
10.96135997772 6.574528217316 2.697798967361 -.688492000103 -3.52256608009
-5.81022691727 -7.51690101624 -8.64914989471 -9.1639251709 -9.01827430725
-8.23859977722 -6.82765197754 -4.82733392715 -2.26805710793 .7715219855309
4.226441860199 7.983294963837 11.93852043152 15.98250961304 19.96903038025
23.88375091553 27.59361076355 31.13833999634 34.43307113647 37.54700088501
40.50022125244 43.33041000366 46.08089828491 48.75801086426 51.37166976929
53.91579055786 56.38339996338 58.70048904419 61.20112991333 62.4686088562
60.91669082642\ 58.23591995239\ 55.82426071167\ 53.38751983643\ 51.10480117798
48.97737884521 47.04898834229 45.32273101807 43.78472900391 42.43729019165
41.2458114624 40.17493057251 39.36024093628 38.26927947998 37.03651809692
34.63314819336 29.87635040283 24.34523010254 19.54752922058 14.55718994141
8.58127117157 2.674645900726 -2.54428195953 -6.93914318085 -11.2392997742
-13.8607997894 -13.8902997971 -14.7412500381 -20.3590507507 -27.2524700165
-31.1425495148 -34.2515792847 -37.2533607483 -39.442489624 -40.9281082153
-41.8835716248 -42.6472816467 -43.2892990112 -43.6526794434 -44.620929718
-47.2416496277 -50.39894104 -52.9813194275 -55.5437393188 -58.2333297729
-60.4908103943 -61.8900299072 -62.8277893066 -63.7491607666 -64.6167831421
-65.3441009521 -65.966003418 -66.4831619263 -66.9145965576 -67.3769226074
-67.8011627197 -68.1645584106 -68.4739532471 -68.7085037231 -68.8809280396
-68.9578933716 -68.9806671143 -68.9916610718 -68.9954833984 -69.0102767944
-69.0404586792 -69.1041030884 -69.1702804565 -69.2427368164 -69.2913208008
-69.2979431152 -69.2704772949 -69.1798400879 -69.0355834961 -68.8350601196
-68.5688171387 -68.2508087158 -67.9033737183 -67.5390167236 -67.1579284668
-66.7722320557 -66.3533782959 -65.930267334 -65.4496536255 -64.8738021851
-64.2601318359 -63.5962295532 -62.9768791199 -62.4203681946 -61.8970603943
-61.4592399597 -61.0888404846 -60.8369407654 -60.6566696167 -60.4766807556
-60.1922111511 -59.6664886475 -58.896030426 -57.8124504089 -56.4823303223
-54.9270401001 -53.2192993164 -52.0291900635 -51.0678710938 -50.3183403015
-49.7271003723 -49.2180786133 -48.7367095947 -48.2237091064 -47.6693687439
-47.1072502136 -46.622428894 -46.2533111572 -45.8502998352 -45.233291626
-44.6561088562 -44.2915382385 -44.0301094055 -43.9444694519 -43.6645889282
-43.0534286499 -42.1194610596 -40.798740387 -39.1007499695 -37.0199012756
-34.603729248 -31.7614803314 -29.0223693848 -26.9379405975 -25.1411590576
-23.310880661 -21.5307407379 -19.7614803314 -17.9850101471 -16.2875900269
-14.5222797394 -12.5669298172 -10.5670795441 -8.64754009247 -6.7647228241
-4.91407585144 -3.08998298645 -1.27529799938 0.459291011095 2.018266916275
3.470858097076 4.867973804474 6.188428878784 7.433412075043 8.604663848877
9.689700126648 10.7062702179 11.64731025696 12.53820037842 13.38922023773
14.2227602005 15.06085014343 15.91884994507 16.82393074036 17.78207969666
18.81945037842 19.93148040771 21.13832092285 22.42506027222 23.80030059814
```

```
25.24352073669 26.75271987915 28.29379081726 29.84804916382 31.38857078552
32.88523864746 34.33055114746 35.66361999512 36.99327087402 38.41999053955
39.83256149292 41.13219833374 42.35366821289 43.49578094482 44.57046127319
45.5904006958 46.5666885376 47.51287841797 48.44187164307 49.36499023438
50.29578018188 51.24565887451 52.22652816772 53.2513885498 54.33013916016
55.48046112061 56.69543075562 57.98725891113 59.34181976318 60.76139068604
62.228931427 63.72784042358 65.25021362305 66.77793884277 68.30967712402
69.82939910889 71.34163665771 72.83821105957 74.3211517334 75.81095123291
77.22913360596 78.48834228516 79.69183349609 80.92902374268 82.18460083008
83.47300720215 84.79651641846 86.15828704834 87.55490112305 88.98323059082
90.43633270264 91.90437316895 93.38056945801 94.85041809082 96.32483673096
97.81046295166 99.31021881104 100.8323974609 102.3734970093 103.93699646
105.5179977417 107.1115036011 108.7147979736 110.3211975098 111.9292984009
113.5341033936 115.1342010498 116.7263031006 118.3096008301 119.8816986084
121.4422988892 122.9903030396 124.5253982544 126.0474014282 127.5562973022
129.0525054932 130.5359954834 132.0075073242 133.4671020508 134.9156036377
136.3529968262 137.7801055908 139.1970062256 140.6042938232 142.0021057129
143.3907928467 144.7705993652 146.1417999268 147.5043029785 148.858505249
150.2042999268 151.5419006348 152.871307373 154.1925964355 155.5057067871
156.8108062744 158.1078948975 159.3970031738 160.6781005859 161.9514007568
163.2167053223 164.4743041992 165.724105835 166.9662017822 168.2006988525
169.4277954102 170.6472930908 171.8594970703 173.0644073486 174.2621002197
175.4528045654 176.636505127 177.813293457 178.9833984375 180.1468048096
181.3036956787 182.4542999268 183.5986022949 184.7368011475 185.8692016602
186.9956970215 188.1165008545 189.2319030762 190.3419036865 191.4465942383
192.5462036133 193.6407928467 194.7303924561 195.8150939941 196.8950042725
197.9698944092 199.0401000977 200.1053924561 201.1658935547 202.221496582
203.2723999023 204.3179931641 205.3592987061 206.3946990967
124.2087020874 123.9518966675 123.5175018311 122.9027023315 122.1941986084
121.3844985962 120.4820022583 119.4973983765 118.4399032593 117.3234024048
116.1558990479 114.951499939 113.71849823 112.4713973999 111.2169036865
109.9682006836 108.7288970947 107.5092010498 106.3099975586 105.1446990967
103.9616012573 102.7230987549 101.3965988159 99.94445800781 98.34245300293
96.54300689697 94.56511688232 92.37747192383 90.07594299316 87.66507720947
85.34879302979 83.20275115967 81.50280761719 80.41577148438 80.06896972656
80.64212036133 81.90989685059 84.09825897217 84.5668182373 80.79611968994
74.98596954346 69.04985809326 62.88249969482 56.54515838623 50.06427001953
43.36981964111 36.65900039673 30.1757106781 23.96232032776 18.15459060669
12,77021026611 7.842635154724 3.399334907532 -.564311981201 -3,99693894386
-6.88342380524 -9.19330883026 -10.911450386 -11.9953804016 -12.3945703506
-12.1198396683 -11.1653299332 -9.57195663452 -7.37840604782 -4.64853715897
-1.45299804211 2.114712953568 5.944321155548 9.956650733948 14.01821994781
18.09864044189 22.0784702301 25.96966934204 29.68955993652 33.28314971924
36.73202896118 40.07371902466 43.32746887207 46.50426101685 49.61394882202
52.62929153442 55.525390625 58.22179031372 60.7435798645 62.14624023438
61.46265029907 59.7451210022 57.92691040039 56.01113891602 54.17768859863
```

```
52.43175888062 50.86835861206 49.46305084229 48.23506164551 47.25740814209
46.5196685791 46.16009902954 46.39316940308 46.44398117065 46.03248977661
44.58457946777 41.55670166016 37.43975067139 32.44757080078 26.96986961365
21,71467971802 15.57711982727 7.527324199677 -.915618002415 -9.19890785217
-14.3040599823 -14.2128696442 -13.1957397461 -14.7866897583 -18.9759101868
-25.1382293701 -31.1865196228 -35.1920318604 -37.6426811218 -39.0368804932
-39.9317588806 -40.9640808105 -41.9809112549 -42.8377799988 -43.986579895
-46.0412902832 -48.2807502747 -49.89220047 -51.7990608215 -54.6022911072
-57.3520889282 -59.3671798706 -60.836101532 -61.9710693359 -63.0329704285
-64.0197067261 -64.8485031128 -65.4829177856 -66.0070724487 -66.611366272
-67.1982879639 -67.6977767944 -68.130241394 -68.489440918 -68.7652435303
-68.898727417 -68.9485931396 -68.9875030518 -69.0175933838 -69.055770874
-69.1225662231 -69.2403564453 -69.3724365234 -69.5176620483 -69.6481628418
-69.7468566895 -69.8075027466 -69.79296875 -69.7011795044 -69.5183792114
-69.2564926147 -68.9366073608 -68.5842590332 -68.2310180664 -67.8677520752
-67.5025863647 -67.0998077393 -66.6787872314 -66.1874465942 -65.5831375122
-64.9038467407 -64.1277618408 -63.3578987122 -62.6510314941 -61.9990310669
-61.4220504761 -61.0606002808 -61.1284599304 -61.3177185059 -61.3382606506
-61.1507301331 -60.6498298645 -59.8219299316 -58.6083297729 -57.0918312073
-55.5516891479 -54.0575294495 -52.8523597717 -51.9296989441 -51.2333602905
-50.674659729 -50.1610488892 -49.6119117737 -48.9740104675 -48.2476997375
-47.4995613098 -46.8480606079 -46.3909988403 -46.1337394714 -46.1279983521
-46.3857917786 -46.382019043 -46.500038147 -46.8827095032 -47.0066795349
-46.7182006836 -46.0122299194 -44.8479385376 -43.2327919006 -41.1770896912
-38.7139205933 -35.847328186 -32.927520752 -30.2716503143 -27.8823604584
-25.7663898468 -23.7986392975 -21.8614997864 -19.948469162 -18.0786209106
-16.1877403259 -14.2158098221 -12.2089500427 -10.2010498047 -8.213555336
-6.2601108551 -4.34627103806 -2.47588801384 -.700403988361 .9098209738731
2.408603906631 3.844708919525 5.202387809753 6.484617233276 7.686459064484
8.792155265808 9.816104888916 10.753490448 11.62886047363 12.45833969116
13.26698970795 14.08152961731 14.92224979401 15.81844043732 16.78253936768
17.84030914307 18.99378013611 20.26071929932 21.62958908081 23.10507965088
24.66093063354 26.28558921814 27.94079017639 29.5956401825 31.22456932068
32.7953414917 34.29764938354 35.69672012329 37.06558990479 38.4651184082
39,82978057861 41.09926986694 42.28496170044 43.38722991943 44.41749954224
45.38568115234 46.30479049683 47.18835067749 48.05076980591 48.90621948242
49.77000045776 50.65715026855 51.58089828491 52.5572013855 53.59574127197
54,71363067627 55.90613937378 57.18209075928 58.53007125854 59.94987869263
61,42370986938 62,93494033813 64,47120666504 66,01246643066 67,55387878418
69.07968902588 70.58982086182 72.07524871826 73.53753662109 74.98085784912
76.35545349121 77.61260986328 78.81851959229 80.03616333008 81.26808929443
82.52992248535 83.8224105835 85.15170288086 86.51306152344 87.9049987793
89.32311248779 90.76505279541 92.20673370361 93.61710357666 95.03076934814
96.47511291504 97.94555664062 99.4467010498 100.9757995605 102.5362014771
104.1202011108 105.71900177 107.3292007446 108.9430999756 110.5582962036
112.1698989868 113.7760009766 115.373298645 116.9607009888 118.5358963013
```

```
120.0986022949 121.6474990845 123.1825027466 124.7033996582 126.2102966309
127.7034988403 129.183303833 130.6502075195 132.1047058105 133.5471954346
134.978302002 136.3984069824 137.8079986572 139.2075042725 140.5971984863
141.9774932861 143.3486022949 144.7108001709 146.0641937256 147.4091033936
148.7454986572 150.0735015869 151.3932037354 152.7048034668 154.008102417
155.3034057617 156.5906066895 157.8699035645 159.1410980225 160.4046020508
161.6600952148 162.9078979492 164.1479949951 165.3804931641 166.6053924561
167.8229980469 169.0330963135 170.2359008789 171.4315948486 172.6201934814
173.8018035889 174.9766998291 176.1446990967 177.3061065674 178.4609985352
179,6094970703 180,7518005371 181,8878936768 183,0180969238 184,1425018311
185.2611999512 186.3744049072 187.4821929932 188.5847015381 189.6820983887
190.7745056152 191.8619995117 192.9447021484 194.0225067139 195.0955963135
196.1640014648 197.2276000977 198.286605835 199.3408050537 200.3903045654
201.4351959229 202.475402832 203.5072937012 204.5341949463
135.4566040039 135.0758056641 134.6235046387 134.0475006104 133.3699951172
132.5973052979 131.7366027832 130.7991943359 129.7928009033 128.7317047119
127.6216964722 126.4761962891 125.3023986816 124.1159973145 122.9194030762
121.724899292 120.5327987671 119.3518981934 118.1766967773 117.0223007202
115.8207015991 114.5258026123 113.0930023193 111.4800033569 109.647102356
107.5371017456 105.1592025757 102.4587020874 99.54454803467 96.37445068359
93.22503662109 90.08966064453 87.42588043213 85.32405090332 84.1967086792
84.32127380371 85.50324249268 88.8983001709 90.47548675537 86.26685333252
79.79096221924 74.03215789795 68.08419036865 61.75933074951 55.23175048828
48.23934936523 41.12392044067 34.25362014771 27.65031051636 21.42831039429
15.62567996979 10.21539020538 5.274260997772 .7408649921417 -3.27384901047
-6.78447294235 -9.71799659729 -12.0411596298 -13.7189502716 -14.6772699356
-14.9269304276 -14.4430103302 -13.2745895386 -11.4628696442 -9.06492424011
-6.14301109314 -2.78318190575 .9128800034523 4.868083953857 8.970527648926
13.17389011383 17.35499000549 21.51925086975 25.56192016602 29.52419090271
33.35216903687 37.08787918091 40.73468017578 44.29544067383 47.79784011841
51.15568161011 54.35890960693 57.17448043823 59.43635177612 60.84873962402
61.17280960083\ 60.68941116333\ 59.69638061523\ 58.41373825073\ 57.11299133301
55.83171844482 54.72777175903 53.74269104004 52.92301940918 52.36632919312
51.99213027954 52.25751876831 53.53094100952 54.70629882812 55.48217010498
55.56427001953 54.79022979736 52.71846008301 48.15536880493 42.65097045898
38.68507003784 33.07326889038 23.17550086975 11.79648017883 -7.5510000e-03
-8.78441143036 -11.7419204712 -11.5649900436 -10.6251401901 -11.5573301315
-18.5853996277 -26.9222297668 -31.2335395813 -34.2389602661 -36.0461502075
-37.2106781006 -38.7950286865 -40.2705192566 -41.8375205994 -43.4005012512
-44.9982910156 -46.4215507507 -47.1649093628 -48.2347106934 -50.7295303345
-53.6529502869 -56.293170929 -58.6165008545 -60.1456298828 -61.3620491028
-62.4483108521 -63.2976112366 -64.038520813 -64.643371582 -65.3807220459
-66.1661987305 -66.816116333 -67.4163970947 -67.8891372681 -68.2202072144
-68.3930587769 -68.4476394653 -68.5090789795 -68.5681610107 -68.6183929443
-68.7082138062 -68.8641815186 -69.0533828735 -69.2979278564 -69.5328826904
-69.7298736572 -69.8844833374 -69.9315490723 -69.8827133179 -69.7142562866
```

```
-69.4485778809 -69.1298904419 -68.7816162109 -68.4368133545 -68.0887069702
-67.7582626343 -67.4023895264 -67.060546875 -66.6203308105 -66.0532302856
-65.3532028198 -64.4625778198 -63.5575485229 -62.6660308838 -61.8894500732
-61.2263183594 -60.9098815918 -61.2910690308 -61.8098182678 -61.9927597046
-61.8736305237 -61.387550354 -60.4887695312 -59.1435890198 -57.6268997192
-56.1072883606 -54.7146110535 -53.542678833 -52.6435203552 -51.966091156
-51.4147491455 -50.8739700317 -50.2384796143 -49.4445381165 -48.4973983765
-47.4930610657 -46.6150398254 -46.0907707214 -46.0834693909 -46.6203804016
-47.4938583374 -48.4331703186 -49.3327789307 -50.2286911011 -50.7592582703
-50.7832183838 - 50.2871818542 - 49.2837791443 - 47.7607307434 - 45.7653808594
-43.3371315002 -40.5564308167 -37.5432891846 -34.3251609802 -31.2532806396
-28.6843204498 -26.4018096924 -24.1926498413 -22.0792694092 -20.0110301971
-17.949590683 -15.9568195343 -13.9517097473 -11.8576898575 -9.75831222534
-7.68938207626 -5.66836309433 -3.74430298805 -1.92983901501 -.264872997999
1.286785006523 2.772998094559 4.186635017395 5.516184806824 6.759583950043
7.881435871124 8.906158447266 9.823934555054 10.66973018646 11.46047019958
12.22704982758 13.00380992889 13.81177043915 14.69005012512 15.64999008179
16.72640037537 17.91794967651 19.25075912476 20.70581054688 22.29454994202
23.97493934631 25.73587036133 27.52456092834 29.30100059509 31.04339981079
32.70552062988 34.2947807312 35.78419113159 37.20402908325 38.56818008423
39.86751937866 41.09175109863 42.23714065552 43.2968711853 44.28210067749
45.19755935669 46.05952072144 46.87799835205 47.67235183716 48.45428085327
49.24557113647 50.0616607666 50.91973876953 51.84017944336 52.83013916016
53.91255950928 55.07920074463 56.34442138672 57.69134902954 59.12004852295
60.60889053345 62.13972091675 63.69607925415 65.25135040283 66.80368804932
68.33020782471 69.83296966553 71.29762268066 72.72152709961 74.09987640381
75.42233276367 76.68634033203 77.91171264648 79.12587738037 80.3429107666
81.58393859863 82.85077667236 84.15048980713 85.47997283936 86.8376083374
88.21999359131 89.63175964355 91.03810882568 92.38980865479 93.74681854248
95.15232086182 96.59352874756 98.07845306396 99.60064697266 101.1621017456
102,7537002563 104,3591995239 105,9773025513 107,5980987549 109,2199020386
110.8369979858 112.4478988647 114.0491027832 115.6393966675 117.2165985107
118,7800979614 120.3289031982 121.8628997803 123.3817977905 124.8858032227
126.3753967285 127.8507003784 129.3126068115 130.7613067627 132.1976013184
133.6217956543 135.0348052979 136.436706543 137.8282012939 139.2095031738
140.5812072754 141.9434051514 143.2964935303 144.6405944824 145.9759979248
147.3029022217 148.6212005615 149.9311981201 151.2328948975 152.5263977051
153.811706543 155.0890045166 156.3583068848 157.6197052002 158.8731994629
160.1188964844 161.3567962646 162.5872039795 163.8099975586 165.0252990723
166.2333068848 167.4338989258 168.6273956299 169.8139038086 170.9933013916
172.1658935547 173.3318023682 174.4909973145 175.6437072754 176.7899932861
177.9300994873 179.0641021729 180.1920928955 181.3141937256 182.4306030273
183.5415039062 184.6470031738 185.7471923828 186.842300415 187.9322967529
189.0175018311 190.0979003906 191.1735992432 192.2445068359 193.3108978271
194.3726043701 195.4297943115 196.4822998047 197.5303039551 198.5736999512
199.6125030518 200.6463928223 201.6761932373 202.7003936768
```

```
146,7093048096 146,4716949463 146,0760040283 145,5191040039 144,8791046143
144.1499938965 143.3394012451 142.4577941895 141.5130004883 140.5178070068
139.4781951904 138.4066009521 137.3087005615 136.1970062256 135.0740966797
133.9506988525 132.8240966797 131.7017059326 130.5715942383 129.4432067871
128.2409973145 126.9113006592 125.396697998 123.6457977295 121.600402832
119.1996002197 116.4173965454 113.201499939 109.6074981689 105.6155014038
101.4451980591 97.15142059326 93.18662261963 89.75036621094 87.35410308838
86.44473266602 86.78283691406 88.71558380127 89.57996368408 87.06059265137
82.75051116943 78.23673248291 73.22701263428 67.25926208496 60.71578979492
53.60995101929 46.18880844116 39.05270004272 32.18830108643 25.70739936829
19.59235954285 13.81083011627 8.4119348526 3.371325016022 -1.22054004669
-5.3443479538 -8.91662979126 -11.8660802841 -14.1576004028 -15.7012796402
-16.488740921 -16.4874897003 -15.7511901855 -14.338470459 -12.2880401611
-9.65603256226 -6.51896810532 -2.98574495316 0.878201007843 4.975581169128
9.244293212891 13.56494045258 17.91834068298 22.19684028625 26.41695022583
30.50856971741 34.51182937622 38.41994857788 42.23818969727 45.97785949707
49.55931091309 52.96377944946 55.92686843872 58.29579925537 60.0608215332
61.02505111694 61.39590072632 61.18996810913 60.60023117065 59.92961883545
59.2385597229 58.68812942505 58.20404815674 57.83877182007 57.64237976074
57.59101104736 58.47430038452 60.58264160156 62.94036102295 65.80386352539
68.39135742188 69.69999694824 69.69523620605 67.34735107422 63.66955947876
60.52782058716 55.51868057251 46.98162078857 35.69248962402 22.18313026428
9.434469223022 -1.49244999886 -8.32800197601 -9.44896507263 -9.87313175201
-13.812040329 -19.2356891632 -23.4229793549 -27.1879806519 -30.9055995941
-33.9568595886 -36.1574707031 -38.0009307861 -40.0700302124 -41.9791793823
-43.6011581421 -44.8094902039 -45.513710022 -46.281211853 -47.4921302795
-49.5417404175 -53.0419311523 -56.556640625 -58.6679115295 -60.1190109253
-60.9643516541 -61.5019607544 -62.2787895203 -62.9756088257 -63.6856498718
-64.5568389893 -65.5168914795 -66.4018173218 -66.9579467773 -67.2901763916
-67.4649429321 -67.5058517456 -67.562538147 -67.6365814209 -67.6987686157
-67.8034133911 -67.9627532959 -68.1903381348 -68.5705871582 -68.9514389038
-69.2347183228 -69.4630813599 -69.5891418457 -69.5901031494 -69.4150085449
-69.1223526001 -68.7932662964 -68.4508972168 -68.1249465942 -67.8162307739
-67.5389633179 -67.280166626 -67.0802230835 -66.7840881348 -66.3299713135
-65.6648025513 -64.7083282471 -63.6612701416 -62.4846801758 -61.5116500854
-61.1405982971 -61.2038192749 -61.6926116943 -62.2714195251 -62.5267791748
-62.426990509 -61.9078598022 -60.9305000305 -59.4505195618 -57.9680709839
-56.4936294556 -55.1366996765 -53.9905281067 -53.1040611267 -52.4398117065
-51.8920516968 -51.3227005005 -50.6049613953 -49.6620483398 -48.4960403442
-47.2219085693 -46.0860900879 -45.4796295166 -45.7749290466 -46.998550415
-48.7931594849 -50.7295913696 -52.5675811768 -54.0672607422 -55.0039482117
-55.3128395081 -55.0134506226 -54.1563987732 -52.744808197 -50.8167114258
-48.4374809265 -45.6704711914 -42.5363998413 -39.0970611572 -35.5922889709
-32.2738990784 -29.3015995026 -26.7803497314 -24.4809703827 -22.2502803802
-20.0659198761 -17.9427394867 -15.840180397 -13.6498203278 -11.4357500076
-9.20271492004 -7.02986383438 -5.02680587769 -3.16500496864 -1.47388803959
```

```
.1001069992781 1.641991972923 3.123658895493 4.527372837067 5.82585477829
6.966269016266 7.978325843811 8.864645957947 9.661969184875 10.39671039581
11.10383987427 11.82365989685 12.58452033997 13.4290304184 14.37709999084
15,46391963959 16,69478034973 18,09350013733 19,64553070068 21,356300354
23.18104934692 25.09818077087 27.04343032837 28.95907020569 30.82732963562
32.59967041016 34.28025054932 35.83877182007 37.28683853149 38.6449508667
39,90975189209 41.09595870972 42.20164871216 43.21892929077 44.15670013428
45.01993179321 45.8224105835 46.5751991272 47.29647064209 48.00080108643
48.7116317749 49.44903945923 50.23344039917 51.09037017822 52.02854156494
53.07057189941 54.21311187744 55.46892929077 56.82183074951 58.26662826538
59.77981948853 61.33995819092 62.92198181152 64.49411773682 66.05341339111
67.57913208008 69.0682220459 70.50527191162 71.88880157471 73.22205352783
74.51196289062 75.76056671143 76.98404693604 78.19354248047 79.40035247803
80.62711334229 81.87460327148 83.15083312988 84.45142364502 85.77546691895
87.11770629883 88.47559356689 89.82607269287 91.14067840576 92.4663772583
93.83666229248 95.25131225586 96.72695922852 98.24931335449 99.81701660156
101.4197006226 103.0358963013 104.6623001099 106.2900009155 107.9169006348
109.5383987427 111.1523971558 112.755897522 114.3476028442 115.925201416
117.4881973267 119.0355987549 120.5673980713 122.0831985474 123.5835037231
125.0684967041 126.5386962891 127.9947967529 129.4371948242 130.8666992188
132.2837982178 133.6891021729 135.0829925537 136.4662017822 137.8388977051
139.2017059326 140.5547943115 141.8986053467 143.2333068848 144.55909729
145.8762054443 147.1846923828 148.4848022461 149.7765045166 151.0599975586
152.3354034424 153,6026000977 154.8618927002 156.1132965088 157.3567962646
158.5926055908 159.8206939697 161.0411987305 162.254196167 163.4598999023
164.6582946777 165.8495025635 167.0335998535 168.2106933594 169.3809967041
170.5446014404 171.7015075684 172.8518981934 173.9958953857 175.133605957
176.2651977539 177.3908996582 178.5106048584 179.6246948242 180.7330932617
181.8361968994 182.9338989258 184.0265960693 185.1141967773 186.1968994141
187.2749023438 188.3480987549 189.4167022705 190.4808044434 191.5404052734
192.5955047607 193.6461029053 194.6923065186 195.7339019775 196.7711029053
197.803894043 198.8323974609 199.8527984619 200.8686981201
158.5437011719 158.2041931152 157.8023986816 157.2928009033 156.6952972412
156.0166015625 155.2631988525 154.446105957 153.5717010498 152.6535949707
151.6959075928 150.7122955322 149.7044067383 148.6840057373 147.6510925293
146.6181030273 145.5767974854 144.5357055664 143.4709014893 142.3934020996
141.2136993408 139.8833007812 138.321395874 136.4790039062 134.2671966553
131.6329040527 128.5055999756 124.8347015381 120.6249008179 115.8395996094
110.6713027954 105.1128005981 99.71534729004 94.55481719971 90.49587249756
88.04615020752 86.68544006348 86.42765808105 86.2673034668 85.8017578125
84.71835327148 82.56655883789 78.92427062988 73.40791320801 66.62875366211
59.34365844727 51.9077796936 44.75046920776 37.87042999268 31.3138999939
25.05157089233 18.97739982605 13.21759986877 7.671144008636 2.516360044479
-2.26916790009 -6.53308296204 -10.1402101517 -13.065320015 -15.1771602631
-16.5002498627 -16.9918308258 -16.703119278 -15.7078800201 -14.0180101395
-11.7043600082 -8.8340549469 -5.49279689789 -1.76458203793 2.297534942627
```

```
6 593522071838 10.99431037903 15.47675991058 19.89063072205 24.26461982727
28.48682975769 32.62034988403 36.65161132812 40.57862091064 44.42961883545
48.09799957275 51.63077926636 54.77320098877 57.42351913452 59.57286834717
61.11608123779 62.15546035767 62.63270187378 62.75175094604 62.7294883728
62.64694976807 62.70603942871 62.82970046997 63.17736816406 63.54537963867
64.04132843018 65.00740814209 66.83322143555 70.65334320068 76.59425354004
82.50940704346 85.65573883057 86.73571777344 86.66277313232 85.21337890625
82.93683624268 78.93440246582 73.30181121826 64.58751678467 51.72092819214
35.89859008789 16.86259078979 .6577079892159 -6.07846212387 -8.73805332184
-11.1266098022 -13.0564603806 -16.2215900421 -20.0175094604 -24.8087291718
-29.5674495697 -32.3407402039 -34.5263710022 -37.0674781799 -39.2630500793
-41.0508804321 -42.4247207642 -43.430519104 -44.2536697388 -44.5165100098
-45.7130699158 -50.0001983643 -54.5588607788 -57.2501296997 -58.7072486877
-58.8097610474 - 58.8607292175 - 59.7260398865 - 60.9591712952 - 61.9964904785
-62.8476104736 -64.0905532837 -65.1635665894 -65.5813064575 -65.8387374878
-66.0030593872 -66.1049423218 -66.2418212891 -66.3369979858 -66.4137268066
-66.4954986572 -66.5856399536 -66.84765625 -67.385559082 -67.9665527344
-68.3882598877 -68.6789398193 -68.8387527466 -68.8473968506 -68.6597366333
-68.3386383057 -68.0090103149 -67.6894836426 -67.368309021 -67.0928573608
-66.8690414429 -66.707611084 -66.6837081909 -66.5910415649 -66.4179763794
-65.9447631836 -65.0600585938 -63.8968086243 -62.3068084717 -61.1709403992
-61.1066207886 -61.5872917175 -62.1184005737 -62.5413017273 -62.7887496948
-62.6505012512 -62.1038093567 -61.0652008057 -59.5836410522 -58.1300315857
-56.671749115 -55.3055496216 -54.1503295898 -53.2703590393 -52.6335411072
-52.1183204651 -51.5602989197 -50.811630249 -49.7937889099 -48.5035018921
-47.0442390442 -45.6680297852 -44.8753700256 -45.4914512634 -47.6429290771
-50.7927703857 -53.7214698792 -56.3476104736 -58.2705612183 -59.4472503662
-59.969669342 -59.7962188721 -59.0903396606 -57.7914505005 -55.9684791565
-53.6426010132 -50.8860702515 -47.7043991089 -44.1861686707 -40.4242591858
-36.4527587891 -32.7207298279 -29.699760437 -27.1008796692 -24.661649704
-22.3882598877 -20.1626091003 -17.9115390778 -15.6016798019 -13.2296600342
-10.771490097 -8.42613601685 -6.34101819992 -4.4569978714 -2.73667907715
-1.10421800613 .5212560296059 2.092396974564 3.564502000809 4.916338920593
6.0544090271\ 7.04141998291\ 7.873658180237\ 8.599817276001\ 9.25486946106
9.877161979675 10.52361011505 11.21947002411 12.02105045319 12.94484996796
14.03693008423 15.3019695282 16.76824951172 18.41720962524 20.25811004639
22.23595046997 24.33503913879 26.46091079712 28.54322052002 30.56191062927
32.44615936279 34.21240997314 35.82509994507 37.29722976685 38.66067123413
39.9147605896 41.07973861694 42.15544891357 43.13525009155 44.03247070312
44.84592819214 45.59326934814 46.27935028076 46.92768859863 47.54764938354
48.1716003418 48.81792068481 49.51811981201 50.30445098877 51.18264007568
52.18537902832 53.30324935913 54.55638122559 55.92338943481 57.39252090454
58.93862915039 60.53702926636 62.15269088745 63.74633026123 65.3157119751
66.83104705811 68.29650878906 69.69653320312 71.03707885742 72.33400726318
73.59336090088 74.82514953613 76.03843688965 77.24134063721 78.44302368164
79.66129302979 80.89517211914 82.15302276611 83.42917633057 84.72334289551
```

```
86.02625274658 87.32975006104 88.62867736816 89.91570281982 91.21383666992
92.54331970215 93.93222808838 95.40511322021 96.94302368164 98.52484130859
100.1368026733 101.7602005005 103.3918991089 105.0234985352 106.6529006958
108.2761993408 109.8909988403 111.4947967529 113.0857009888 114.6621017456
116.2229995728 117.7677001953 119.2957992554 120.8075027466 122.3029022217
123.7826004028 125.2469024658 126.6966018677 128.1320953369 129.554397583
130.9636993408 132.3609924316 133.7465057373 135.12109375 136.4848937988
137.8385925293 139.1824035645 140.5166931152 141.8417053223 143.1578063965
144.4649963379 145.7635955811 147.053604126 148.3352966309 149.6087036133
150.8739013672 152.1311035156 153.3802032471 154.6215057373 155.8549957275
157.0807037354 158.2989044189 159.5095062256 160.7127990723 161.908706665
163.0975036621 164.2792053223 165.4539031982 166.6217041016 167.7828063965
168.9371948242 170.0852050781 171.2266998291 172.3619995117 173.4911956787
174.6143035889 175.7315979004 176.8430938721 177.9490966797 179.0496063232
180.1448059082 181.2348022461 182.3199005127 183.3999938965 184.475402832
185.5460968018 186.612197876 187.6737976074 188.7310028076 189.7837982178
190.8321990967 191.8762969971 192.9160003662 193.9512939453 194.9822998047
196.0090942383 197.0310058594 198.0491943359 199.0621032715
170.3818054199 170.1741027832 169.8321075439 169.3527069092 168.803604126
168.1811065674 167.4925994873 166.7478942871 165.9541015625 165.1233978271
164.2601928711 163.3760986328 162.4730072021 161.5605926514 160.6381072998
159.7151031494 158.7828979492 157.845703125 156.8766021729 155.8778991699
154.7604980469 153.4671020508 151.9131011963 150.033203125 147.7312927246
144.9373016357 141.5581970215 137.5265045166 132.7875061035 127.293800354
121.1153030396 114.2481002808 107.12840271 99.90305328369 93.71418762207
89.27182769775 86.05571746826 84.4729385376 84.15528869629 84.82160186768
86.245262146 87.51477050781 86.34020996094 80.52160644531 72.73301696777
65.37309265137 58.20027160645 51.36520004272 44.76602172852 38.3941192627
32.13954162598 25.90350914001 19.81292915344 13.84533977509 8.125047683716
2.63272690773 -2.39379310608 -6.69413900375 -10.2542800903 -12.9105195999
-14.7334604263 -15.7583999634 -15.965880394 -15.3776903152 -14.0512104034
-12.0927801132 -9.52938270569 -6.43383789062 -2.88177394867 1.096439957619
5.374677181244 9.801258087158 14.33283996582 18.80898094177 23.22561073303
27.45738983154 31.58239936829 35.60540008545 39.53546905518 43.38323974609
47.09859085083 50.7064781189 54.03966903687 56.98804855347 59.5453414917
61.60717010498 63.23340988159 64.33811950684 65.10605621338 65.66060638428
66.17862701416 66.86103057861 67.76397705078 69.16619110107 70.50382232666
71.60262298584 72.13303375244 71.30452728271 74.64093780518 87.44721221924
100.060798645 102.667098999 102.1054000854 104.2553024292 105.6277999878
103.75340271 100.9104995728 99.74889373779 95.85816955566 85.67923736572
69.04750823975 45.58708953857 22.22830963135 6.102052211761 -4.4526309967
-11.1518497467 -14.556189537 -15.8420495987 -17.1898803711 -20.1668491364
-23.8413295746 -27.174200058 -30.102350235 -32.7944908142 -35.1035995483
-37.1107902527 -38.8030815125 -40.0228004456 -41.1039390564 -42.22631073
-44.2031402588 -48.5220298767 -53.1092681885 -56.1788711548 -57.3220405579
-55.4519691467 -54.0030708313 -56.1146316528 -59.1976089478 -60.942401886
```

-61.9276313782 -63.0808486938 -63.904510498 -63.7556495667 -63.5741195679 -63.9265403748 -64.3335571289 -64.6116867065 -64.7748413086 -64.8327865601 -64.8198165894 -64.7233428955 -64.9215316772 -65.7417984009 -66.6574020386 -67.2717666626 -67.64478302 -67.7438964844 -67.6785736084 -67.4685134888 -67.1236495972 -66.7994613647 -66.5083770752 -66.1774520874 -65.9051132202 -65.7602462769 -65.7448272705 -65.8762664795 -66.0628509521 -66.4005126953 -66.3994369507 -65.7107162476 -64.4339065552 -62.3136405945 -60.7851982117 -61.0707893372 -61.9626693726 -62.4587516785 -62.679649353 -62.8439407349 -62.6884803772 -62.0133514404 -60.9076499939 -59.5194091797 -58.1199417114 -56.6481285095 -55.2256584167 -54.0354194641 -53.1789207458 -52.6253204346 -52.2271690369 -51.7795791626 -51.1077308655 -50.1558685303 -48.9690704346 -47.5779190063 -46.1613883972 -45.0842018127 -45.6127700806 -49.0163002014 -54.0977210999 -57.9711608887 -60.9308700562 -62.9638595581 -64.1675872803 -64.7117080688 -64.5994186401 -63.9691810608 -62.7847900391 -61.0734596252 -58.8461608887 -56.122341156 -52.9391899109 -49.3635597229 -45.4219207764 -41.2151794434 - 37.0248718262 - 33.1307907104 - 29.7735996246 - 27.1897106171-24.9353504181 -22.6331005096 -20.2538299561 -17.7521705627 -15.1370296478 -12.3327102661 -9.71654319763 -7.64962911606 -5.8339600563 -4.0263428688 -2.25884795189 -.513300001621 1.152212977409 2.672055006027 4.030353069305 5.15513086319 6.093787193298 6.856517791748 7.491120815277 8.036803245544 8.54912853241 9.101263046265 9.721063613892 10.4618396759 11.3512802124 12.4355802536 13.72902965546 15.26051998138 17.01177024841 18.9816608429 21.12623977661 23.42733955383 25.76110076904 28.03841972351 30.22410011292 32.21955108643 34.059009552 35.71783065796 37.20904922485 38.58555984497 39.84642028809 41.00714111328 42.06782913208 43.02742004395 43.89316177368 44.66714859009 45.36170959473 45.98490905762 46.55612945557 47.08890151978 47.61584854126 48.16035079956 48.76539993286 49.47536849976 50.29389953613 51.25128936768 52.34632110596 53.60261154175 54.99393081665 56.49673080444 58.08583068848 59.7320098877 61.38854980469 63.01464080811 64.59808349609 66.09657287598 67.52797698975 68.88477325439 70.17828369141 71.4361267089872.66632080078 73.8794631958 75.08177185059 76.27874755859 77.47704315186 78.6883392334 79.91220855713 81.15508270264 82.41161346436 83.68176269531 84.95500946045 86.22518920898 87.49173736572 88.74939727783 90.00930023193 91.26937103271 92.60807037354 94.1103515625 95.69595336914 97.29708099365 98.9158782959 100.5416030884 102.1726989746 103.8034973145 105.4317016602 107.0532989502 108.6663970947 110.2676010132 111.855796814 113.4285964966 114.9856033325 116.5257034302 118.0490036011 119.5550994873 121.0447006226 122.5178985596 123.9755020142 125.4179992676 126.8460998535 128.2604064941 129.661605835 131.0503997803 132.4272003174 133.7928009033 135.1473999023 136.4916992188 137.8258972168 139.1504974365 140.4656982422 141.7718048096 143.0688934326 144.3574066162 145.637298584 146.9087982178 148.1719055176 149.4268951416 150.6739044189 151.9127960205 153.1439971924 154.3672943115 155.5829925537 156.7911071777 157.9918060303 159.1851959229 160.3713989258 161.5505065918 162.7225952148 163.8878936768 165.046295166 166.1981964111 167.3435058594 168.4824981689 169.6152038574 170.7416992188 171.8623046875 172.9770050049 174.0859069824 175.1891937256 176.2870025635 177.3795928955

```
178,4669036865 179,5491943359 180,6266937256 181,6992950439 182,7673034668
183.8307037354 184.8896942139 185.9443054199 186.9945983887 188.0406036377
189.0823059082 190.1197967529 191.1531066895 192.1820983887 193.2068939209
194.2274932861 195.2440032959 196.2528991699 197.2577056885
182.7182006836 182.4322052002 182.0955047607 181.6696929932 181.1730957031
180.612701416 179.9947967529 179.3303985596 178.6251983643 177.8921966553
177.133895874 176.362701416 175.5773925781 174.7895965576 173.9945983887
173.2035064697 172.400100708 171.5919036865 170.7425994873 169.8592071533
168.8395996094 167.6360931396 166.1385040283 164.2976074219 161.9792938232
159.1381072998 155.6188049316 151.3901062012 146.2911987305 140.3182067871
133.3722991943 125.4609985352 116.8426971436 107.5835037231 98.85904693604
91.57888793945 86.44470214844 84.14382171631 84.28291320801 85.86459350586
88.50801849365 92.11502075195 93.01769256592 87.31754302979 79.22273254395
72.4280166626 65.85378265381 59.54516983032 53.39347076416 47.37137985229
41.29391098022 35.02582931519 28.74902915955 22.32817077637 15.99240016937
9,713349342346 3.840114116669 -1.21764802933 -5.40591812134 -8.53418159485
-10.8419399261 -12.3999500275 -13.1018600464 -12.9706201553 -12.016579628
-10.4790401459 -8.35528564453 -5.54856491089 -2.2201359272 1.676094055176
5.937851905823 10.36349964142 14.9141998291 19.34700012207 23.69988059998
27.79787063599 31.77066993713 35.61711120605 39.38059997559 43.10255050659
46.74248123169 50.39509963989 53.87704086304 57.15747833252 60.11882019043
62.65671157837 64.80740356445 66.45134735107 67.77194976807 68.79210662842
69,78479766846 70,95838165283 72.51950073242 74,9866027832 77,42501068115
79.54051971436 81.14653778076 79.18257904053 81.67803955078 98.9896697998
115.5919036865 116.396697998 114.0475997925 117.9669036865 121.5186004639
120.0370025635 118.0335006714 120.7125015259 120.5774993896 113.0084991455
97.78276062012 73.50437164307 46.93175888062 24.00917053223 5.873918056488
-6.12538385391 -12.8834104538 -14.2138996124 -13.7232198715 -14.84375 -16.5346908569
-19.6746101379 -23.0821208954 -25.8418998718 -28.3257904053 -30.7369194031
-32.7074203491 -34.0182495117 -35.416229248 -37.5225296021 -40.623249054
-45.1884613037 -49.8160400391 -53.2263183594 -54.6513214111 -52.052318573
-49.5079689026 -52.5875892639 -56.4323501587 -58.2276115417 -59.751750946
-61.1590499878 -62.2782287598 -61.7943191528 -61.0742912292 -61.5284996033
-62.1107711792 -62.5222587585 -62.8400497437 -62.9320793152 -62.9508399963
-62.8430709839 -62.9420700073 -63.8369407654 -64.9680480957 -65.7950134277
-66.3394927979 -66.3569869995 -66.0828475952 -65.8382492065 -65.6167068481
-65.3940429688 -65.1524963379 -64.763710022 -64.4642868042 -64.3500976562
-64.405166626 -64.5521469116 -65.0089874268 -65.9830093384 -66.6018600464
-66.4147567749 -65.3307723999 -62.9160995483 -61.0846595764 -61.2864608765
-62.0227890015 -62.1603507996 -62.0395507812 -62.2081794739 -62.0364303589
-61.3167991638 -60.2944107056 -59.2145614624 -57.9209785461 -56.4289512634
-54.9292106628 -53.7200508118 -52.9596214294 -52.6202697754 -52.5113716125
-52.344959259 -51.9080886841 -51.1856994629 -50.4222297668 -49.5794906616
-48.7429084778 -47.840259552 -47.077419281 -52.4384689331 -58.558971405
-62.5386695862 -65.3902816772 -67.2932128906 -68.267250061 -68.793800354
-68.6763534546 -68.151260376 -67.1078186035 -65.5569763184 -63.4735412598
```

```
-60.8303489685 -57.6706581116 -54.1059608459 -50.1405105591 -45.9210205078
-41.5364685059 -36.9477310181 -32.8411712646 -29.9656791687 -27.6080608368
-25.1439609528 -22.6575107574 -20.0132598877 -17.2110290527 -14.1378097534
-11.2888097763 -9.19006824493 -7.35116195679 -5.36997699738 -3.41377711296
-1.50016796589, 2831650078297, 1.840690016747, 3.195159912109, 4.266167163849
5.135438919067 5.789303779602 6.292675971985 6.699335098267 7.071187973022
7.514524936676 8.042049407959 8.719568252563 9.570610046387 10.64887046814
11.96615982056 13.55655002594 15.40221977234 17.49403953552 19.79925918579
22.29981994629 24.87306976318 27.40714073181 29.78313064575 31.8824005127
33.75252151489 35.43840026855 36.97135162354 38.38816070557 39.68629837036
40.86674118042 41.93680953979 42.89038848877 43.74008178711 44.48220825195
45.13330078125 45.6971206665 46.19551086426 46.63850021362 47.06533050537
47.4935798645 47.9910697937 48.61085128784 49.35808944702 50.27927017212
51,36117172241 52,62998962402 54,05453872681 55,58943939209 57,21810913086
58.90507888794 60.61106872559 62.28902053833 63.8890914917 65.3611831665
66.73349761963 68.03556060791 69.28721618652 70.51357269287 71.72093200684
72.91829681396 74.11097717285 75.30330657959 76.49963378906 77.70741271973
78.92504882812 80.15782928467 81.39977264404 82.65197753906 83.90502929688
85.1552734375 86.40090179443 87.6392364502 88.8776473999 90.08833312988
91.3895111084 92.91436004639 94.5320892334 96.13672637939 97.75533294678
99.37799835205 101.00340271 102.6297988892 104.2527999878 105.8697967529
107.4776992798 109.0739974976 110.6567001343 112.2240982056 113.7751998901
115.3093032837 116.8259963989 118.3255996704 119.8079986572 121.2740020752
122.7238998413 124.1585998535 125.5784988403 126.9843978882 128.3769073486
129.7568054199 131.12449646 132.4808044434 133.8258972168 135.1605072021
136.4848937988 137.7996063232 139.1047058105 140.4006958008 141.6876068115
142.9658050537 144.2353973389 145.4965057373 146.7492980957 147.9940032959
149.2306060791 150.4593048096 151.6800994873 152.8932037354 154.0988006592
155.2967987061 156.4875946045 157.6710968018 158.8473968506 160.0167999268
161.1793060303 162.3350982666 163.4842071533 164.6268005371 165.7630004883
166.8930053711 168.0167999268 169.1345977783 170.2465057373 171.3527069092
172.4532012939 173.5482940674 174.6381072998 175.7225952148 176.8020935059
177.8768005371 178.9465026855 180.0117034912 181.0722961426 182.1284942627
183.1802978516 184.2279052734 185.271194458 186.3103942871 187.3455047607
188.3764038086 189.4031982422 190.4257965088 191.4443969727 192.4588928223
193.4689025879 194.4752960205 195.4766998291
195.0569000244 194.8867950439 194.6101989746 194.2239074707 193.7843933105
193.2906951904 192.75 192.1725006104 191.5646972656 190.938293457 190.2967987061
189.6510925293 189 188.3507995605 187.7019958496 187.0635070801 186.4158935547
185.7559967041 185.0592041016 184.3314971924 183.4703063965 182.4089050293
181.0500030518 179.3255004883 177.1159057617 174.3475036621 170.8795928955
166.6412963867 161.4685974121 155.3074035645 147.9810943604 139.4609985352
129.7127075195 118.7225036621 107.3612976074 95.7117767334 87.2041015625
85.80206298828 87.7407989502 89.56243133545 92.06703948975 94.97718811035
95.65609741211 91.85011291504 86.05567169189 80.54489898682 75.09335327148
69.61299133301 64.04514312744 58.51750183105 52.72874069214 46.64231109619
```

```
40.30609130859 33.42140960693 26.35482025146 19.22084999084 12.40629959106
6.499629974365 1.672345995903 -1.81959998608 -4.5084400177 -6.69680404663
-8.01741123199 -8.25483131409 -7.62573385239 -6.61851501465 -5.05149507523
-2.63631606102 .4472889900208 4.221506118774 8.453963279724 12.88941955566
17.4197807312 21.72602081299 25.8679599762 29.73658943176 33.42358016968
36.9157409668 40.34767913818 43.81015014648 47.30052947998 50.90053939819
54.50082015991 58.06473922729 61.41466140747 64.38900756836 67.00903320312
69.13539886475 70.89373779297 72.22918701172 73.50113677979 74.96968841553
77.10526275635 80.33377838135 83.98240661621 88.18876647949 92.58065795898
96.08917999268 101.912399292 112.6598968506 121.6716003418 122.6716003418
121.854598999 124.581199646 127.3529968262 127.2395019531 126.7860031128
128.8399047852 128.4253997803 121.7415008545 108.4540023804 88.23079681396
65.08896636963 44.0964012146 26.03622055054 12.75570011139 3.660655021667
-2.37087011337 -5.68278598785 -7.19872522354 -8.09425354004 -10.0481300354
-12.6570301056 -15.7038002014 -18.7654590607 -21.5535697937 -23.6802597046
-24.7332992554 -25.896270752 -27.7692508698 -31.1096305847 -37.4630088806
-43.9481391907 -48.1076698303 -50.7245407104 -51.7630996704 -51.8110389709
-51.9741096497 -52.0992202759 -52.7748298645 -54.4142494202 -57.4844398499
-60.3824882507 -60.5448989868 -59.838470459 -59.8833808899 -60.0568885803
-60.5172996521 -61.0415992737 -61.244720459 -61.4395217896 -61.8035202026
-62.085269928 -62.1723594666 -62.6423301697 -64.0504074097 -65.1853713989
-64,7518615723 -63,9003791809 -63,7653503418 -63,8824310303 -63,8929405212
-63.7361602783 -63.2186317444 -62.7620506287 -62.660369873 -62.6879882812
-62.6310310364 -63.2422294617 -65.1367034912 -66.831161499 -67.3165664673
-66.632232666 -64.8022384644 -63.2251586914 -62.383518219 -61.7649497986
-61.1862983704 -60.6660881042 -60.7094192505 -60.6068115234 -59.9294013977
-59.1947212219 -58.542640686 -57.4196205139 -55.9597206116 -54.512588501
-53.3680305481 -52.8325691223 -52.9720306396 -53.4507102966 -53.7759208679
-53.7625007629 -53.4682502747 -53.2836303711 -53.7433891296 -53.940071106
-54.7986602783 -55.9945983887 -59.9273490906 -64.4784011841 -67.6001205444
-69.7422866821 -71.0167922974 -71.5966567993 -71.9187927246 -71.8021392822
-71.320602417 -70.4385910034 -69.11769104 -67.2646865845 -64.7425308228
-61.6700401306 -58.2034111023 -54.3410491943 -50.1755409241 -45.7513084412
-41.1811485291 -36.8791999817 -33.3098983765 -30.2960891724 -27.6575202942
-25.1230392456 -22.4254302979 -19.5730495453 -16.5254402161 -13.6578502655
-11.2656402588 -9.06964302063 -6.84935092926 -4.65949821472 -2.49699091911
-.545795023441\ 1.054146051407\ 2.374005079269\ 3.384510040283\ 4.148447036743
4.651924133301 4.97575712204 5.210833072662 5.425137042999 5.730774879456
6.154853820801 6.764358997345 7.583138942719 8.658284187317 10.00026988983
11.63115024567 13.54957008362 15.75889968872 18.22155952454 20.90661048889
23.73376083374 26.65539932251 29.34246063232 31.43989944458 33.23210906982
34.94715118408 36.54803848267 38.0380897522 39.40407943726 40.63695144653
41,73991012573 42,71120834351 43,55860137939 44,28495025635 44,90076065063
45.41492080688 45.84257888794 46.19731140137 46.51427078247 46.81840133667
47.19538116455 47.70526123047 48.37012863159 49.2643699646 50.35041046143
51.63954925537 53.10042953491 54.66806030273 56.32719039917 58.04666137695
```

```
59.80355072021 61.58163070679 63.24248886108 64.63606262207 65.89739990234
67.13780212402 68.35234832764 69.55518341064 70.74801635742 71.93657684326
73.12436676025 74.31562042236 75.51273345947 76,72052001953 77.93695068359
79.16515350342 80.40041351318 81.64180755615 82.88417053223 84.12406158447
85,36251068115 86,59951782227 87,84197998047 89,08640289307 90,41232299805
91.90110778809 93.47334289551 95.05975341797 96.66311645508 98.27356719971
99.889503479 101.5056991577 103.1196975708 104.7275009155 106.3271026611
107.9150009155 109.4897994995 111.0492019653 112.5924987793 114.118598938
115.6275024414 117.1188964844 118.5932006836 120.0507965088 121.4923019409
122.918296814 124.3292999268 125.7261962891 127.1095962524 128.4801025391
129.8383026123 131.1847991943 132.5200958252 133.8448028564 135.1591033936
136.4635925293 137.7584991455 139.0440979004 140.320602417 141.588394165
142.8475036621 144.0982055664 145.3404998779 146.5747070312 147.8009033203
149.0191040039 150.229598999 151.4324951172 152.6278076172 153.8157043457
154.9963989258 156.1699066162 157.3363952637 158.49609375 159.6488952637
160.7951049805 161.9349060059 163.0682067871 164.1952972412 165.316192627
166.4311065674 167.5402069092 168.6434020996 169.741104126 170.8332977295
171.9201965332 173.0018005371 174.0783996582 175.150100708 176.2169036865
177.2790985107 178.336807251 179.3899993896 180.4389038086 181.4835968018
182.5240936279 183.5605010986 184.5928955078 185.621307373 186.6455993652
187.6658935547 188.6822052002 189.6943969727 190.7028045654 191.7071990967
192.7044067383 193.6979064941
207.7975006104 207.5731964111 207.3117980957 206.9826965332 206.6029968262
206.1802062988 205.720993042 205.2364044189 204.7321014404 204.2205963135
203.7042999268 203.1959991455 202.69090271 202.1965026855 201.7091064453
201.2431945801 200.771697998 200.290802002 199.7742004395 199.2429046631
198.5760955811 197.716796875 196.5527954102 195.0388946533 193.0254974365
190.4741973877 187.1940002441 183.1661071777 178.1423034668 172.1483001709
164.8359985352 156.3235015869 146.1204986572 134.2662963867 121.1340026855
105.6527023315 94.40367889404 93.91719055176 97.17942047119 98.19627380371
98.94711303711 99.4944229126 99.42239379883 97.86179351807 95.06005859375
91.36826324463 86.90888977051 82.16291046143 77.05108642578 72.01219940186
66.79403686523 61.25481033325 54.98114013672 47.58020019531 39.49131011963
31.41407966614 23.83403968811 17.01448059082 11.54218959808 7.64794921875
4.515404224396 1.917494058609 .1843719929457 -.635987997055 -.556487977505
-.267365992069 .4787029922009 2.535183906555 5.400430202484 9.113597869873
13.42730998993 17.90467071533 22.40295028687 26.45475959778 30.26523017883
33,76379013062 37.0293006897 39.95804977417 42.83148956299 45.84003067017
49,02381896973 52.4524307251 56,02262115479 59,8281288147 63,52154159546
66.92310333252 69.974609375 72.47123718262 74.53244781494 76.05629730225
77.44467926025 79.02539825439 81.27897644043 84.63568115234 89.60542297363
96.54547119141 104.4496994019 113.6850967407 121.3059997559 123.1859970093
123.3483963013 124.5680999756 125.6912994385 126.8207015991 127.8890991211
128.6324005127 129.0160064697 129.2283935547 127.1324005127 120.9420013428
110.4658966064 96.32089233398 79.75263977051 64.02909851074 49.23603057861
36.65900039673 26.29833984375 16.00070953369 8.655792236328 6.150889873505
```

```
5.479732990265 4.240673065186 2.598541021347 -.434305012226 -3.89427399635
-6.99055814743 -9.52348327637 -10.6838102341 -11.5392904282 -12.8952903748
-16.0674495697 -23.8562107086 -32.0733909607 -36.6577186584 -40.2205505371
-44.9401283264 -48.0900993347 -45.9709205627 -43.7147598267 -44.8141899109
-47.5120582581 -52.7694587708 -56.8902206421 -57.2723312378 -56.3853607178
-55.9675292969 -56.1392707825 -56.9206008911 -57.8948516846 -58.3026504517
-58.7673606873 -59.7470092773 -60.4111595154 -60.0037002563 -59.9920310974
-61.6826210022 -63.3746490479 -62.7751502991 -61.5225982666 -61.7246818542
-62.2791290283 -62.4670906067 -62.4620704651 -61.8805084229 -61.2703094482
-61.0691604614 -60.9691009521 -60.7622108459 -61.1912193298 -63.2015991211
-65,5417785645 -67,0171203613 -67,4871673584 -66,8167114258 -65,2387695312
-62.5166511536 -59.8978996277 -58.3784599304 -57.509979248 -57.6427383423
-57.7642593384 -57.7073516846 -57.556388855 -57.0136985779 -56.171459198
-55.0503387451 -54.2992210388 -53.3301391602 -53.0575904846 -54.2416496277
-55.7384490967 -56.6081695557 -57.2587394714 -57.8559608459 -57.7290687561
-60.5394515991 -62.7208099365 -64.3388366699 -65.7528762817 -67.7598419189
-69.9667434692 -71.475151062 -72.4016265869 -72.8118362427 -72.7910766602
-72.9699020386 -72.9351501465 -72.6306762695 -72.0328292847 -70.9904098511
-69.4005126953 -67.0672531128 -64.1418304443 -60.8864898682 -57.2455101013
-53.2871704102 -49.0843887329 -44.8599891663 -40.6987190247 -36.6132698059
-32.9370689392 -29.9928607941 -27.3798408508 -24.6518306732 -21.9067401886
-19.053730011 -16.1968307495 -13.4485301971 -10.839630127 -8.33815097809
-5.95531797409 -3.55353689194 -1.38232004642 .3064279854298 1.635710000992
2.554528951645 3.154766082764 3.436187982559 3.519567012787 3.54986000061
3.57605099678 3.736756086349 4.048134803772 4.594542980194 5.386328220367
6.46587896347 7.838964939117 9.51180267334 11.5001001358 13.81476020813
16.41386032104 19.25515937805 22.27169036865 25.51359939575 28.48638916016
30.63056945801 32.42618942261 34.24869918823 35.96144104004 37.55588912964
39.02230834961 40.32860946655 41.49036026001 42.49386978149 43.35559844971
44.07537841797 44.66709136963 45.14019012451 45.50870895386 45.78791046143
46.00880050659 46.20029067993 46.43645858765 46.79135131836 47.36293029785
48.24361038208 49.37818145752 50.70737075806 52.1900100708 53.77016067505
55.43741989136 57.16500854492 58.93255996704 60.7703704834 62.46982955933
63.79846954346 64.97678375244 66.18479156494 67.375 68.56292724609 69.74906158447
70.93290710449 72.12056732178 73.31340789795 74.51406097412 75.72509765625
76.94468688965 78.17463684082 79.40923309326 80.6473236084 81.88614654541
83.12439727783 84.36636352539 85.61266326904 86.88040161133 88.18279266357
89.54528045654 90.98951721191 92.4972076416 94.04847717285 95.62941741943
97.22241973877 98.8240814209 100.4265975952 102.0276031494 103.6233978271
105.2113037109 106.7883987427 108.3527984619 109.9022979736 111.435798645
112.9524993896 114.452003479 115.93409729 117.3992004395 118.8476028442
120,2797012329 121.6964035034 123.0979003906 124.4852981567 125.8590011597
127.2197036743 128.5679016113 129.9044036865 131.229598999 132.5440063477
133.8480072021 135.1421051025 136.4264984131 137.7015991211 138.9674987793
140.2247009277 141.4732055664 142.7133026123 143.9450073242 145.1685943604
146.3842010498 147.5919952393 148.7920074463 149.9844970703 151.1694946289
```

```
152.3471984863 153.5178070068 154.6813049316 155.8379058838 156.9877929688
158,1309051514 159.2675933838 160.3979034424 161.5218963623 162.6398010254
163.7518005371 164.8578033447 165.9579925537 167.0527038574 168.1419067383
169,225692749 170,3043060303 171,3778076172 172,4465026855 173,5102996826
174.5693969727 175.6239929199 176.6741027832 177.7200012207 178.7617034912
179,7991943359 180.8327026367 181.862197876 182.8876953125 183.9093017578
184.9270935059 185.94090271 186.9506988525 187.9566955566 188.9588928223
189.9568023682 190.9514007568 191.941192627
220.5382995605 220.4095001221 220.2050933838 219.9223937988 219.6053009033
219.2563018799 218.8829956055 218.4960021973 218.1018066406 217.7120056152
217.3305053711 216.9680938721 216.6221923828 216.2989044189 215.9944000244
215.716003418 215.4454040527 215.1802062988 214.8932037354 214.5861053467
214.1618041992 213.5570068359 212.6773986816 211.4588012695 209.7841033936
207.5834960938 204.7164001465 201.1163024902 196.6168060303 191.1775970459
184.5536956787 176.7498016357 167.1815032959 155.7319030762 142.158706665
125.5759963989 113.4719009399 112.8007965088 115.182800293 113.4169998169
110.5972976685 108.831703186 108.3612976074 108.6031036377 108.2942962646
105.8787002563 102.0932998657 97.61401367188 92.69497680664 88.07447814941
83.62618255615 79.42405700684 73.93099212646 65.2943572998 55.43215942383
46.42897033691 38.13726043701 30.55340003967 24.51700019836 20.08456993103
16.39118003845 13.78925991058 11.96630954742 10.28923988342 9.437858581543
8.834428787231 8.659169197083 10.17978954315 12.87477970123 16.56505012512
21.01955032349 25.71166992188 30.21994972229 33.84740066528 37.07873916626
40.19115829468 42.95732116699 45.01987075806 46.99504089355 49.39958953857
52,1581993103 55,20349884033 58,60181045532 62,54748153687 66,56606292725
70.38120269775 73.84911346436 76.58545684814 78.78266143799 80.36421203613
81.67839813232 83.08609008789 84.95585632324 87.36168670654 92.67147064209
103.5895996094 115.0953979492 122.2269973755 125.2045974731 124.7024002075
123.3638000488 124.1564025879 125.5856018066 125.5809020996 125.1408996582
125.3125991821 125.3573989868 124.8480987549 122.8723983765 118.7146987915
112.5289001465 103.2565994263 92.07800292969 80.16544342041 67.73008728027
56.40895843506 46.3327293396 38.48099136353 33.08298110962 30.56467056274
29,47986984253 27,45743942261 25,31586074829 23,11771011353 20,2885799408
16.50340080261 12.95584011078 10.73981952667 9.375031471252 8.596151351929
6.129352092743 -1.15084803104 -8.85235786438 -12.6717100143 -15.7184400558
-19.9716892242 -23.541179657 -25.3636894226 -28.2215690613 -35.2332687378
-43.1341018677 -49.3363494873 -52.413848877 -50.7843513489 -47.9906196594
-47.6090888977 -48.6305389404 -50.5254211426 -52.4242210388 -53.1975708008
-53.9719696045 -55.476890564 -56.6327705383 -57.218170166 -57.9691696167
-59.3376693726 -60.9829902649 -61.5263290405 -61.1826515198 -61.4882888794
-62.1973495483 -62.636920929 -62.7990989685 -62.4389686584 -61.8743515015
-61.2399597168 -60.6512298584 -60.5515899658 -60.6692008972 -60.4405593872
-61.3939704895 -65.0132827759 -68.0040130615 -68.081161499 -65.8036727905
-60.2742004395 -54.8699302673 -53.1094894409 -52.8222999573 -52.6259689331
-52.7762107849 -54.6448898315 -56.1387786865 -54.0485687256 -52.0878295898
-53.5208587646 -55.2382507324 -54.364151001 -54.0670204163 -57.2702293396
```

```
-60.2129707336 -61.2508010864 -62.4151611328 -64.7141113281 -67.2735519409
-69.1536483765 -70.4129333496 -71.6867828369 -72.493057251 -73.1661529541
-73.7107467651 -73.4951629639 -72.8845825195 -72.0662536621 -71.270362854
-71.2825469971 -71.4751968384 -71.5285491943 -71.3828964233 -70.7048568726
-69.4247817993 -67.3486404419 -64.6609191895 -61.7234191895 -58.4737892151
-54.8993911743 -51.0880317688 -47.2323493958 -43.3088302612 -39.4165000916
-35.6576004028 -32.2086296082 -29.1783294678 -26.5779705048 -24.0846500397
-21.3638801575 -18.443239212 -15.3893404007 -12.4309301376 -9.80127620697
-7.3346247673 -4.76390123367 -2.39089107513 -.465633004904 .9905620217323
1.78845000267 2.142751932144 2.144493103027 1.93065404892 1.704473972321
1.52004802227 1.513316035271 1.71176803112 2.190501928329 2.95912194252
4.046852111816 5.455382823944 7.192680835724 9.259299278259 11.65441989899
14.34121990204 17.28630065918 20.40940093994 23.66431045532 26.69737052917
29.13801002502 31.26122093201 33.2922706604 35.18690109253 36.93645095825
38.52658081055 39.93849182129 41.17671966553 42.23480987549 43.12445068359
43.8528213501 44.43220901489 44.8783493042 45.20394134521 45.42993927002
45.57683181763 45.6727104187 45.75917816162 45.85612106323 46.23979949951
47.20560073853 48.48736953735 49.86408996582 51.34907913208 52.91477966309
54.55376815796 56.24686050415 57.97288894653 59.72063827515 61.34860992432
62,70951080322 63,93819046021 65,1508026123 66,34294128418 67,53067016602
68.7151184082 69.90254211426 71.09459686279 72.29440307617 73.50263977051
74.72141265869 75.94944000244 77.18849945068 78.43089294434 79.67099761963
80.91255950928 82.15840911865 83.41278076172 84.67646789551 85.96874237061
87.30052947998 88.67371368408 90.10444641113 91.57967376709 93.10050964355
94.65606689453 96.22638702393 97.80774688721 99.39192199707 100.9764022827
102.5567016602 104.1303024292 105.693901062 107.2456970215 108.7829971313
110.3051986694 111.8106994629 113.2994995117 114.7711029053 116.2258987427
117.664100647 119.0861968994 120.4926986694 121.8842010498 123.2613983154
124.6248016357 125.9753036499 127.3132019043 128.6394042969 129.9541015625
131.2579040527 132.5513000488 133.8347930908 135.108505249 136.3728027344
137.6280059814 138.8744049072 140.112197876 141.3414001465 142.5623931885
143.7752990723 144.9803009033 146.1773986816 147.366897583 148.5489959717
149,7236022949 150.8910980225 152.0514068604 153.2048950195 154.3515014648
155,4915008545 156,625 157,7521057129 158,8728942871 159,987701416 161,0964050293
162,1992034912 163,296295166 164,387802124 165,4738006592 166,5545043945
167.6300048828 168.7003936768 169.7657928467 170.8264007568 171.8824005127
172.933807373 173.9806976318 175.0234069824 176.0619049072 177.0964050293
178.1266937256 179.1531982422 180.1757049561 181.1943969727 182.2093048096
183.2203979492 184.2277069092 185.2312011719 186.2308044434 187.2268066406
188.2191009521 189.204498291 190.1865997314
233.5742034912 233.4145050049 233.2328948975 233.0074005127 232.75390625
232.4808044434 232.1956939697 231.9096984863 231.6293029785 231.3666992188
231.1253051758 230.9169006348 230.738494873 230.5989990234 230.4897003174
230.4161071777 230.3641052246 230.3428039551 230.3099060059 230.2642059326
230.1145935059 229.8204040527 229.2785949707 228.4454956055 227.1938934326
225.4851074219 223.1632995605 220.2077026367 216.4268035889 211.8500976562
```

```
206.1972961426 199.5397033691 191.3997955322 181.5386047363 169.8674926758
154.8833007812 142.5027008057 140.0617980957 140.0679016113 135.2485046387
130.1759033203 126.9477996826 125.0742034912 125.9196014404 126.6146011353
124.2665023804 120.7416992188 116.2039031982 111.6052017212 107.7437973022
103.7497024536 100.5057983398 95.30155944824 85.45178222656 74.5987701416
65.51048278809 57.18984985352 49.01337051392 41.68190002441 35.42473983765
31.25606918335 29.63458061218 28.49555969238 25.71632957458 22.42485046387
20.16805076599 19.14118003845 20.53545951843 23.44183921814 27.3309803009
32.10049819946 36.91918182373 41.28371810913 44.45769882202 47.07907867432
49.60459136963 51.66040039062 52.72451019287 53.65576934814 55.12022018433
57.17168045044 59.51750946045 62.4387588501 66.25678253174 70.50434875488
74.78569793701 78.52819824219 81.35546112061 83.34117889404 84.82639312744
86.01914978027 87.1996383667 88.90635681152 90.52940368652 95.53125762939
108.9196014404 121.6561965942 124.4956970215 123.2977981567 122.7393035889
122.112701416 122.9970016479 123.9486999512 122.5227966309 120.7492980957
120.0030975342 119.3734970093 118.3783035278 117.0149002075 115.4816970825
112.9816970825 108.2357025146 101.5294036865 93.27896118164 84.05396270752
74.98544311523 67.37085723877 63.79473876953 62.0612487793 60.58898162842
59.20553970337 56.13695907593 52.88035964966 51.14414978027 49.24969100952
45.20360183716 41.14950180054 38.28915023804 35.91149902344 35.0966796875
32.91833877563 26.09605979919 19.33344078064 16.48937988281 14.6106004715
11.99380016327 8.20498752594 1.940147995949 -6.50145101547 -18.8400707245
-30.6609897614 -37.0677108765 -39.6472702026 -37.2171287537 -34.0607795715
-35.149848938 -37.644618988 -40.6265106201 -43.4440498352 -44.8641281128
-45.9695205688 -47.3034515381 -49.2383384705 -52.1575088501 -54.6791305542
-55.3526802063 -55.4076881409 -56.2036895752 -57.5507011414 -59.0312995911
-60.2382888794 -60.5445098877 -60.5209007263 -60.6373214722 -60.3215904236
-58.8301086426 -57.4322013855 -58.156211853 -58.543510437 -55.5052490234
-54.2097702026 -59.6265296936 -65.3019866943 -66.3171463013 -63.1333007812
-55.3240203857 -47.3514785767 -44.9691390991 -44.8742904663 -43.9049110413
-45.2014808655 -50.2660903931 -53.9440002441 -50.2965316772 -46.7626914978
-51.1163597107 -56.787071228 -58.4454193115 -59.5790405273 -62.2481193542
-65.5270996094 -68.788848877 -71.3026123047 -72.5014266968 -72.65675354
-72.4800567627 -72.4560928345 -73.6142578125 -74.6098098755 -74.6885528564
-73.7561721802 -71.624671936 -69.1332473755 -66.9894714355 -65.6930084229
-65.6564865112 -66.4486312866 -67.2307510376 -67.6720199585 -67.302406311
-66.1480789185 -64.4428405762 -62.2557106018 -59.7962417603 -57.0783882141
-54.1286697388 -50.9187316895 -47.5923805237 -44.1987991333 -40.8299713135
-37.464099884 -33.8279418945 -30.4645195007 -27.9461097717 -25.6380290985
-23.0125694275 -20.1860294342 -17.045759201 -13.9476900101 -11.2416095734
-8.67768573761 -5.89074087143 -3.30120205879 -1.13258695602 .4609169960022
1.067159056664 1.085983037949 .7445539832115 .1628240048885 -.338761001825
-.751092016697 -.916754007339 -.822459995747 -.399206995964 .3558099865913
1.457492947578 2.90981388092 4.714622020721 6.858809947968 9.322385787964
12.07557964325 15.09716033936 18.25857925415 21.44558906555 24.50584030151
27.29302978516 29.8358001709 32.15660858154 34.27751922607 36.21234893799
```

```
37.95534896851 39.48825073242 40.82110977173 41.94202041626 42.87055969238
43.61436080933 44.18944168091 44.61896133423 44.91324996948 45.10377120972
45.19993972778 45.23162841797 45.23421859741 45.14432907104 45.37490081787
46.39334106445 47.76052093506 49.12197875977 50.57703018188 52.10134124756
53.6828918457 55.31526947021 56.9532585144 58.5637512207 60.09357070923
61.50001144409 62.81013870239 64.05735778809 65.26392364502 66.4606628418
67.65116119385 68.84702301025 70.04886627197 71.25910949707 72.47866821289
73.70847320557\ 74.94790649414\ 76.19966125488\ 77.45456695557\ 78.70348358154
79.95568084717 81.21682739258 82.49095916748 83.77697753906 85.0899810791
86.43817138672 87.8198928833 89.24298858643 90.70168304443 92.20007324219
93,72882843018 95.27332305908 96.83159637451 98.39463043213 99.96015930176
101.5226974487 103.0801010132 104.6283035278 106.1656036377 107.6893005371
109.1985015869 110.6915969849 112.1685028076 113.6287002563 115.0721969604
116.4993972778 117.9105987549 119.3063964844 120.6872024536 122.0538024902
123.4066009521\ 124.7463989258\ 126.073600769\ 127.388999939\ 128.6929016113
129.9859924316 131.2686004639 132.5411071777 133.803894043 135.0574035645
136.3016967773 137.5370941162 138.7639007568 139.9822998047 141.1923980713
142.3945007324\ 143.5886993408\ 144.775100708\ 145.953994751\ 147.12550354
148.2897033691 149.4467926025 150.5968933105 151.7402038574 152.8769073486
154.0070037842 155.1307983398 156.2481994629 157.3596038818 158.4649963379
159.5644989014 160.6582946777 161.7463989258 162.8291931152 163.9066009521
164.9786987305 166.0458068848 167.108001709 168.1652984619 169.2178955078
170.2660064697 171.3096923828 172.349105835 173.3842926025 174.4154052734
175.4425964355 176.4658050537 177.4851989746 178.500793457 179.5126953125
180.520904541 181.5252990723 182.5260925293 183.5231018066 184.516494751
185.5061950684 186.4920043945 187.4745941162 188.4526977539
246.6076049805 246.5180969238 246.3865966797 246.2108001709 246.0213928223
245.8249969482\ 245.6298065186\ 245.4468994141\ 245.283706665\ 245.1519927979
245.0565032959 245.0077972412 245.0057983398 245.0576934814 245.1562957764
245.3034973145 245.4927062988 245.7292938232 245.9774017334 246.2265930176
246.4053039551 246.4682006836 246.3403015137 245.9645996094 245.2550048828
244.1535949707 242.5621948242 240.4259033203 237.6338043213 234.1351928711
229.8318023682 224.6824035645 218.7686004639 212.3020935059 204.6145935059
194.4651947021 183.9710998535 175.653793335 169.536605835 166.7949066162
164.7642974854 159.8437042236 155.0850982666 153.3731994629 151.6654052734
147.3670043945 142.5691070557 137.9355010986 134.0279998779 131.4691925049
128.2402954102 123.3011016846 116.2021026611 106.2860031128 96.30268096924
88.9656829834 82.00942993164 73.30111694336 63.79177093506 53.29708099365
46.82947158813 50.0604095459 53.24026107788 46.82683944702 38.24761962891
33.66865158081 31.90560913086 33.58594894409 37.23986053467 41.7984085083
47.15127182007 51.95302963257 55.87768936157 58.74542999268 60.88256072998
62.42134094238 63.34603118896 63.41516113281 63.16973876953 63.26197814941
64.09214019775 65.46955871582 67.58027648926 70.95053100586 75.2945098877
80.34020996094 84.69313049316 86.98071289062 88.23394775391 89.41419219971
90.45546722412\ 91.41628265381\ 92.94161987305\ 95.2878112793\ 100.4353027344
110.8613967896 120.240196228 122.8242034912 122.4320983887 121.9415969849
```

```
121.6134033203 121.804901123 121.5049972534 119.7024993896 117.5913009644
116.103302002 114.9569015503 113.8789978027 113.1959991455 113.0460968018
112.9325027466 111.6938018799 108.9712982178 104.7825012207 99.95406341553
95.52493286133 92.3835067749 91.02448272705 90.77868652344 92.05703735352
92.31247711182 88.98468780518 84.79923248291 82.16966247559 80.00012207031
77.3411026001 74.73306274414 72.48309326172 69.75631713867 66.81874084473
62.40808105469 54.41910171509 47.2004699707 44.53466033936 43.12282943726
40.93278121948 36.85990905762 30.31385040283 22.02260017395 13.01782035828
4.534029006958 -3.1022028923 -8.53159141541 -10.4419698715 -12.2572898865
-17.4953098297 -23.0021190643 -26.077999115 -28.5291404724 -32.113948822
-34.7507896423 -33.8556594849 -34.8597106934 -43.5940589905 -51.0051193237
-48.4549789429 -43.7208099365 -43.1208610535 -45.4054603577 -50.9618186951
-55.3033599854 -53.5654907227 -51.359210968 -53.9459915161 -55.7999801636
-51.3999900818 -47.5288009644 -51.7974281311 -55.1615486145 -48.9575004578
-44.5663909912 -51.8737983704 -60.441280365 -61.7733306885 -57.6818084717
-49.2978897095 -40.343120575 -34.7653694153 -31.8992290497 -31.2038707733
-35.176700592 -46.0673789978 -54.1281890869 -49.0448493958 -43.5446586609
-50.1117782593 -58.0616989136 -56.5905418396 -54.1727409363 -59.1467018127
-65.8879928589 -70.1479110718 -72.6418075562 -73.680847168 -72.2770233154
-67.8034210205 -64.7294006348 -67.7387924194 -71.2451019287 -71.2773971558
-69.0015029907 -64.2114562988 -59.048248291 -56.0078811646 -54.63256073
-54.9350700378 -56.6271018982 -59.1522598267 -60.9325790405 -60.2309989929
-58.5970993042 -57.6509590149 -56.4770507812 -54.4639701843 -52.2714614868
-50.3497200012 -48.1379318237 -45.4588012695 -42.7040405273 -40.1737709045
-37.5574989319 -34.5612792969 -31.504650116 -28.7918701172 -26.2739601135
-23.8265895844 -21.2702102661 -18.5132808685 -15.664440155 -12.7585802078
-9.8441362381 -6.80392313004 -3.97213792801 -1.63160705566 -1.4153000e-02
.3451960086823 -2.3259001e-02 -.771833002567 -1.75240004063 -2.58194303513
-3.22731804848 -3.55016994476 -3.542771101 -3.16220498085 -2.41080403328
-1.28560495377, 2103990018368, 2.07202911377, 4.276954174042, 6.804313182831
9.62034702301 12.7093296051 15.93037986755 19.17539978027 22.37664031982
25.40093994141 28.25031089783 30.8591594696 33.23151016235 35.3864402771
37.31167984009 38.98765945435 40.42567825317 41.62208938599 42.59661102295
43.36434936523 43.94506835938 44.36800003052 44.64918136597 44.81977844238
44.90008926392 44.92335128784 44.92826843262 44.93347930908 45.22164916992
46.08720016479 47.26559066772 48.52981948853 49.89393997192 51.33312988281
52.83327865601 54.37691116333 55.9213218689 57.43392181396 58.9049987793
60.29801177979 61.63283920288 62.90420150757 64.13020324707 65.34446716309
66.55142974854 67.76318359375 68.9803237915 70.20620727539 71.44080352783
72.68530273438 73.9388885498 75.20253753662 76.47032928467 77.73686981201
79.00843048096 80.28936767578 81.58377075195 82.89312744141 84.22534942627
85,58721160889 86,9757232666 88,39562988281 89,8436126709 91,3239364624
92.82926940918 94.3516998291 95.88744354248 97.42949676514 98.97492980957
100.5186004639 102.0580978394 103.5895004272 105.111000061 106.6197967529
108.1147994995 109.5943984985 111.0585021973 112.5061035156 113.9376983643
115.3531036377 116.7527999878 118.1371994019 119.5067977905 120.862197876
```

```
122.2039031982 123.5326004028 124.8488006592 126.1530990601 127.4459991455
128.7279968262 129.9994049072 131.2608947754 132.5126037598 133.7548980713
134.9880981445 136.2124023438 137.4281005859 138.6354980469 139.8345947266
141.0256958008 142.2089996338 143.3847045898 144.5527954102 145.7136993408
146.867401123 148.0140075684 149.1539001465 150.2870025635 151.4136047363
152.5337982178 153.6477966309 154.7555999756 155.8574981689 156.9535064697
158.0437927246 159.1284942627 160.2077026367 161.2816925049 162.350402832
163.4140930176 164.4727935791 165.5267028809 166.5760040283 167.6206970215
168.6609039307 169.6968994141 170.7286987305 171.7563934326 172.7801971436
173.8000946045 174.816192627 175.8285980225 176.8372039795 177.842300415
178.8437042236 179.841506958 180.8356933594 181.8262939453 182.813293457
183.7969055176 184.7769012451 185.7503967285 186.7209014893
259.8211975098 259.7224121094 259.6181030273 259.495300293 259.3689880371
259.2485961914 259.1430053711 259.0635986328 259.0181884766 259.0191040039
259.0712890625 259.1860961914 259.3635864258 259.6127929688 259.9263000488
260.3071899414 260.7473144531 261.2560119629 261.798614502 262.3698120117
262.9046020508 263.3684997559 263.6928100586 263.8385009766 263.7304077148
263.3337097168 262.565612793 261.3955078125 259.7416992188 257.5491027832
254.8338928223 251.5428009033 247.9859008789 245.1212005615 241.1640014648
235.7810058594 227.8061981201 214.6390991211 203.6627044678 203.2872924805
204.2669067383 197.6058959961 190.3392944336 186.2835998535 182.7164001465
177.2964935303 171.1795043945 166.0310974121 161.6804962158 159.2966003418
156.449798584 149.7563018799 141.5608978271 132.7285003662 124.3758010864
119.2155990601 113.2833023071 103.8114013672 92.67282104492 78.50846099854
69.02681732178 75.09052276611 80.48969268799 69.71420288086 56.52059173584
50.14598083496 48.19979095459 50.67724990845 55.73426055908 61.55778884888
66.96978759766 70.80644989014 73.93170166016 77.05010986328 79.08321380615
79.25759887695 78.4411315918 77.78852081299 76.95265960693 75.3013381958
74.22663879395 73.87216186523 75.05117797852 77.5428314209 81.01941680908
86.07984161377 90.28492736816 91.88223266602 92.45630645752 93.60104370117
94.70127105713 95.67552947998 97.40425872803 100.6411972046 105.2492980957
111.1717987061 116.5062026978 119.6240005493 121.1560974121 121.6143035889
121.3630981445 120.4895019531 119.0380020142 116.9909973145 114.735496521
112.6206970215 110.9189987183 109.730796814 109.5589981079 110.2614974976
111.5514984131 112.5740966797 113.5735015869 114.4019012451 114.6932983398
115.6485977173 116.2547988892 116.298500061 117.3127975464 121.0378036499
123.4685974121 120.581703186 116.3946990967 113.6763000488 111.4536972046
110.0074996948 108.5184020996 106.6455001831 104.1048965454 99.88498687744
94.03843688965 85.55185699463 77.61121368408 74.47284698486 72.44058227539
69.41264343262 65.36794281006 59.60424041748 53.68864822388 50.01811981201
45.85670089722 37.56206893921 28.7714099884 21.69968032837 14.40645027161
4.971722126007 -3.16463303566 -6.21352720261 -8.39337253571 -14.2479400635
-18.8255596161 -16.0863208771 -15.6765804291 -28.937330246 -40.348651886
-34.5643196106 -25.971660614 -24.5163593292 -27.1781101227 -35.47108078
-42,3724098206 -38.9221496582 -34.4852409363 -38.7482681274 -41.8336906433
-34.3579101562 -28.3279399872 -35.9888687134 -42.876121521 -34.8420181274
```

```
-27.5748100281 -34.9371910095 -44.0164985657 -44.5361595154 -40.8442993164
-34.3561897278 -26.5580196381 -19.6093502045 -15.015879631 -15.3550195694
-20.5161991119 -33.6670608521 -44.7834587097 -39.2878608704 -33.3958892822
-41.916431427 -49.6186714172 -43.3838310242 -37.5132904053 -45.0521812439
-54.7404594421 -58.558429718 -60.1157188416 -61.3971405029 -60.0096702576
-52.4852409363 -46.641708374 -51.6187286377 -57.9888496399 -58.3943099976
-55.5879592896 -48.9866104126 -42.2687187195 -39.6292800903 -38.9679985046
-39.6906013489 -41.9147186279 -45.5500411987 -48.4587593079 -47.4323005676
-45.5615310669 -45.938369751 -46.1849899292 -44.8450202942 -43.3005981445
-42.5181999207 -41.7125282288 -40.1641616821 -38.4297409058 -36.8994903564
-35.1398200989 -33.1446800232 -30.6676692963 -27.9819507599 -25.4120407104
-23.1660404205 -21.212770462 -19.129650116 -16.7899799347 -13.8210000992
-10.5843696594 -7.33975696564 -4.27244186401 -1.77133595943 -.277249991894
-0.30871000886 - 1.29731202126 - 2.54079008102 - 3.90506696701 - 5.01620197296
-5.85871315002 -6.3037109375 -6.35628890991 -6.00365400314 -5.24389410019
-4.09328508377 -2.5552239418 -.645264029503 1.61127603054 4.193098068237
7.062977790833 10.21327972412 13.51702022552 16.87730026245 20.23454093933
23.48568916321 26.5933303833 29.473279953 32.11433029175 34.50514984131
36.62895965576 38.45508956909 40.00540924072 41.27667999268 42.29642105103
43.08916091919 43.67741012573 44.10322952271 44.38193893433 44.55142974854
44.64049911499 44.68877029419 44.76676940918 44.95008087158 45.33591079712
46.01594924927 46.93614959717 48.03908920288 49.28084945679 50.60886001587
52.00299835205 53.44058990479 54.8879699707 56.31888961792 57.72779846191
59.09497070312 60.4242401123 61.70668029785 62.95476150513 64.19339752197
65.42272186279 66.65580749512 67.89266204834 69.13762664795 70.39058685303
71.65263366699 72.92273712158 74.20050811768 75.48445129395 76.77295684814
78.06887817383 79.37256622314 80.68927001953 82.02012634277 83.37003326416
84.74266052246 86.13687133789 87.55680084229 88.99893188477 90.46569061279
91.95236206055\ 93.45453643799\ 94.96923828125\ 96.49024963379\ 98.01544189453
99.53954315186 101.0605010986 102.5743026733 104.0792007446 105.5719985962
107.0521011353 108.5174026489 109.9677963257 111.4022979736 112.8210983276
114.2240982056 115.6117019653 116.9841995239 118.3420028687 119.685798645
121.0159988403 122.3332977295 123.6380996704 124.931098938 126.212600708
127.4832000732 128.7433929443 129.9934997559 131.2339019775 132.4649047852
133.6867980957 134.8999023438 136.1044006348 137.3005981445 138.4886016846
139,6685943604 140.8408966064 142.0057067871 143.1629943848 144.3132019043
145.4562988281 146.5924987793 147.7220001221 148.8448944092 149.9613952637
151.0717010498 152.1757965088 153.2740020752 154.3663024902 155.4528961182
156.533996582 157.6096038818 158.679901123 159.7451019287 160.8052062988
161.8603057861 162.9107055664 163.9564056396 164.9974975586 166.0343017578
167.066696167 168.0950012207 169.1192016602 170.1394042969 171.1558074951
172.1685028076 173.1775054932 174.182800293 175.1844940186 176.1826934814
177.1773986816 178.1685943604 179.1562042236 180.1403961182 181.12109375
182.0982971191 183.0717926025 184.0422058105 185.0084075928
273.0289916992 272.970703125 272.9053039551 272.8313903809 272.7659912109
272.719909668 272.7025146484 272.725402832 272.7974853516 272.9306945801
```

273.1314086914 273.4106140137 273.7705993652 274.2193908691 274.753692627 275.3761901855 276.0795898438 276.8651123047 277.7153015137 278.6279907227 279.5505981445 280.4429931641 281.2627868652 281.9700012207 282.524810791 282.888885498 283.0282897949 282.9104003906 282.513092041 281.8060913086 280.8132019043 279.5192871094 278.0585021973 276.7015075684 274.0685119629 268.9536132812 260.7813110352 250.1271057129 241.1062011719 238.0756988525 235.9125976562 228.7250976562 221.461807251 219.5827941895 219.0632019043 216.716796875 212.1253051758 204.2129058838 196.3455963135 191.6457977295 187.6540985107 182.4156036377 176.7436981201 170.5375061035 164.6692047119 159.8179931641 152.9683074951 142.1912994385 129.5384979248 115.7385025024 105.5726013184 104.2926025391 101.8712997437 89.2424697876 75.67372131348 68.56845092773 67.30800628662 72.20836639404 79.9528427124 87.87828063965 93.60191345215 93.83825683594 94.10913085938 99.96032714844 104.3867034912 100.6484985352 95.67743682861 96.2663192749 96.68733215332 91.71893310547 86.56771850586 84.79650878906 85.1517868042 86.20886230469 87.9543762207 90.73610687256 93.06912994385 94.1612701416 94.98686218262 96.42948913574 98.00756072998 99.46147155762 101.5323028564 104.6196975708 108.0492019653 111.8958969116 115.5202026367 118.1741027832 120.2344970703 121.064201355 120.6430969238 119.2929992676 117.2528991699 114.6492004395 111.8094024658 108.890296936 106.302696228 104.4801025391 104.2049026489 106.070602417 108.8654022217 111.0270004272 115.1716995239 123.6969985962 131.5043029785 134.1280059814 134.6934967041 136.3708953857 139.2742004395 143.8383026123 146.9897003174 145.6277008057 143.2825012207 143.650100708 143.7590942383 141.1226959229 137.7422027588 135.1544952393 132.9479064941 131.8267974854 129.2032928467 122.3920974731 114.9327011108 110.0979995728 105.7170028687 $100.567199707\ 95.35897064209\ 90.07224273682\ 85.52200317383\ 81.98030853271$ 77.45198059082 70.39412689209 61.5276184082 52.94058990479 43.84978866577 33.71823883057 25.47701072693 21.42108917236 18.00308036804 11.40717983246 $6.325482845306\ 7.939998149872\ 7.806682109833\ -2.85514497757\ -11.4989099503$ -6.29289102554 1.255735039711 1.34819996357 -2.22158408165 -7.30519008636 -11.003490448 -9.71369361877 -7.00181388855 -6.9678068161 -5.40115976334 1.914885997772 6.591913223267 -.299719005823 -6.55591678619 -1.17345798016 5.18096780777 3.551770925522 .0227049998939 -.866702973843 -.300294011831 1.020704984665 3.35086607933 6.200037002563 8.03467464447 5.988686084747 2.057466030121 -1.87398695946 -5.31589078903 -5.68030691147 -6.61565923691 -12.8377799988 -15.9008798599 -8.71200180054 -3.29261898994 -11.2407798767 -20.7206001282 -21.1674594879 -19.7718391418 -23.3822994232 -25.1239891052 -18.3751506805 -12.9423398972 -18.7215995789 -26.3224697113 -28.3582897186 -26.8501091003 -21.4365901947 -16.3955307007 -16.833480835 -18.6982593536 -19.3318099976 -20.7550392151 -24.0077896118 -26.7337703705 -26.2356491089 -25.4403591156 -27.754650116 -30.0149402618 -29.6593608856 -28.9827098846 -29.537820816 -30.3953990936 -31.1690006256 -31.5170307159 -30.8593997955 -29.754360199 -28.6988601685 -26.9011096954 -24.5089492798 -22.1909999847 -20.4797306061 -19.3100891113 -18.2627506256 -16.6738491058 -13.9745798111 -10.7390804291 -7.41107416153 -4.14788293839 -1.29157400131 .2384369969368 -.694519996643 -2.74975800514 -4.62038803101 -6.34237480164 -7.68336582184

```
-8.65011882782 -9.16641235352 -9.24561023712 -8.89225578308 -8.11336135864
-6.92759418488 -5.34647607803 -3.38755488396 -1.07848596573 1.554955005646
4.487421035767 7.705605983734 11.1062297821 14.59515953064 18.12125968933
21.59818077087 24.96022987366 28.10321044922 31.00379943848 33.61603164673
35.92906188965 37.90829849243 39.57168960571 40.91423034668 41.97515106201
42.78985977173 43.38940811157 43.82389068604 44.11648178101 44.30699920654
44.43025970459 44.52344894409 44.66778945923 44.92778015137 45.32089996338
45.92070007324 46.69034957886 47.64559936523 48.75226974487 49.94948959351
51.21977996826 52.53731918335 53.88068008423 55.225730896 56.57070159912
57.8991394043 59.21160888672 60.49576950073 61.76105117798 63.018409729
64.27086639404 65.52642059326 66.78603363037 68.0530166626 69.32731628418
70.61004638672 71.90000152588 73.19718933105 74.50166320801 75.81269836426
77.13200378418 78.4595489502 79.79817199707 81.14994812012 82.51661682129
83.90078735352 85.3017578125 86.72207641602 88.15960693359 89.61576843262
91.08724212646 92.57234954834 94.06787872314 95.5698928833 97.07554626465
98.58085632324 100.0833969116 101.579498291 103.0673980713 104.5441970825
106.0087966919 107.4592971802 108.895401001 110.3162002563 111.7218017578
113.1118011475 114.4868011475 115.8469009399 117.1925964355 118.5243988037
119.8426971436 121.1482009888 122.4412002563 123.7225036621 124.992401123
126.2515029907 127.5000991821 128.7386932373 129.9674987793 131.1871032715
132,3975067139 133,5991973877 134,7924041748 135,9772033691 137,154006958
138.3229064941 139.4841003418 140.6378936768 141.7843933105 142.9237060547
144.0561981201 145.1817932129 146.3009033203 147.4134979248 148.5198974609
149.6201934814 150.7144012451 151.8029022217 152.8856964111 153.9629974365
155.0348052979 156.1013031006 157.1625976562 158.2189941406 159.270401001
160.3170928955 161.3591003418 162.3966064453 163.4297027588 164.458404541
165.483001709 166.5036010742 167.5202026367 168.5330963135 169.542098999
170.5475006104 171.5493927002 172.5476989746 173.5424957275 174.5337982178
175.521697998 176.5063018799 177.4873962402 178.4651031494 179.4393005371
180.4102935791 181.3778991699 182.3394012451 183.2982025146
286.2976074219 286.2484130859 286.2109069824 286.1810913086 286.1733093262
286.1979064941 286.2655029297 286.3876037598 286.5741882324 286.8369140625
287.1836853027 287.6253051758 288.1657104492 288.813293457 289.567199707
290.432800293 291.4017944336 292.4713134766 293.6344909668 294.8980102539
296.2163085938 297.5521850586 298.8826904297 300.1745910645 301.4139099121
302.5704956055 303.6492004395 304.6278991699 305.533996582 306.3765869141
307.1380004883 307.8653869629 308.1806030273 307.8424072266 305.8418884277
300.6534118652 294.1167907715 289.5458984375 284.4840087891 278.3208007812
271.8006896973 263.4961853027 257.4744873047 258.000213623 260.0983886719
260.433013916 257.8994140625 248.3157958984 237.7640991211 230.7644042969
225.4779052734 222.212600708 219.0124053955 214.9342041016 210.0592956543
204.338394165 196.8045959473 185.8816986084 173.2557983398 161.0175933838
149.5225067139 138.7454071045 128.1907043457 115.2488021851 103.3611984253
96.47187805176 94.94844055176 100.5921020508 109.5599975586 118.251701355
123.9271011353 121.3394012451 118.8730010986 126.7602005005 133.1062011719
125.9685974121 117.9709014893 120.4895019531 122.4942016602 114.9138031006
```

```
105.9213027954 102.241897583 100.0421981812 97.4727935791 95.93280792236
95.28954315186 95.46468353271 96.20041656494 97.37377929688 99.38233184814
101.6910018921 104.0922012329 106.3009033203 108.6984024048 111.1604003906
113.631401062 116.3986968994 118.5866012573 120.3218994141 120.9617996216
120.3322982788 118.7134017944 116.1353988647 112.9005966187 109.2693023682
105.4261016846 102.0329971313 99.4800567627 98.70735168457 100.7711029053
104.5020980835 107.3094024658 113.2542037964 127.2695007324 140.9488067627
145.0968933105 146.6930999756 151.2653045654 155.6212005615 160.2673950195
163.5312042236 163.921005249 164.0518951416 167.5957946777 170.1728057861
166.3768005371 161.4337005615 158.0500946045 156.154296875 158.553894043
159.5404968262 155.0287017822 148.9515075684 143.1221008301 137.5274963379
131.3336029053 125.5155029297 121.1027984619 116.9194030762 111.6728973389
105.589302063 99.28813171387 91.8155670166 83.53959655762 74.48779296875
65.46518707275 57.54133987427 51.63816070557 46.57891082764 39.23093032837
33.52862930298 33.04626846313 32.32863998413 25.95142936707 21.10618972778
24.85345077515 29.45579910278 27.55290985107 24.26477050781 24.11417961121
24.88821029663 24.64183998108 25.53479957581 29.87194061279 35.3338394165
41.50955963135 44.84302139282 40.01739120483 34.8777885437 36.69412994385
41.25416946411 45.73691177368 49.1088218689 49.1149597168 47.09370040894
44.17802047729 40.76007080078 38.88869094849 36.07968902588 30.90387916565
27.77759933472 33.07654953003 38.73973083496 34.10033035278 28.03684043884
26.00239944458 26.67634963989 32.39725112915 35.8818397522 28.42643928528
20.75671958923 23.96301078796 27.95074081421 22.0486907959 16.8570098877
21.82580947876 25.69610977173 19.3235206604 11.35665035248 8.083373069763
8.184105873108 12.26552963257 15.22449016571 11.46619033813 6.354427814484
5.191686153412 4.778687000275 2.534842014313 .7344020009041 1.099056005478
.4959630072117 -3.93557810783 -8.61868858337 -9.64648723602 -10.100520134
-12.0496397018 -14.4952497482 -17.7740402222 -20.075920105 -20.0551490784
-19.3588294983 -19.2546596527 -18.8586101532 -18.0879592896 -17.1571102142
-16.3938503265 -15.9773902893 -15.7911901474 -14.9555397034 -12.6809597015
-9.59185123444 -6.4061589241 -3.43630099297 -.763355016708 .3000499904156
-1.58279299736 -4.53483819962 -6.81448507309 -8.82239246368 -10.3289604187
-11.3693704605 -11.9335002899 -12.0165901184 -11.6640100479 -10.8688297272
-9.66161060333 -8.0531244278 -6.05830287933 -3.70904302597 -1.02465498447
1.962996959686 5.252473831177 8.748791694641 12.37448978424 16.07040977478
19.76275062561 23.36145019531 26.76125907898 29.91066932678 32.73672866821
35.23406982422 37.35388946533 39.12197113037 40.52276992798 41.60924911499
42.44171905518 43.05052947998 43.50300979614 43.82030105591 44.05004882812
44.2261505127 44.38101959229 44.57788085938 44.87142944336 45.2660484314
45.80585861206 46.47956085205 47.31204986572 48.27658843994 49.32991027832
50.46541976929 51.65636062622 52.89059066772 54.14905929565 55.42607116699
56.70859909058 57.99380874634 59.27370834351 60.54985809326 61.82559967041
63.1014289856 64.38137817383 65.66568756104 66.95655822754 68.25396728516
69.5591506958 70.8713684082 72.19097900391 73.51825714111 74.85317230225
76.19650268555 77.54775238037 78.90868377686 80.28018188477 81.66301727295
83.0584487915 84.46620178223 85.88816070557 87.32266235352 88.77084350586
```

```
90.23047637939 91.70095062256 93.17974853516 94.66407012939 96.15162658691
97.6388168335 99.1236114502 100.6023025513 102.0734024048 103.5338973999
104.9829025269 106.418296814 107.8399963379 109.24659729 110.6384963989
112.0151977539 113.3771972656 114.7245025635 116.0577011108 117.3770980835
118.6830978394 119.9765014648 121.2574996948 122.5269012451 123.7848968506
125.0322036743 126.2689971924 127.4959030151 128.713104248 129.921005249
131.1199035645 132.3099975586 133.4916992188 134.6651000977 135.8305969238
136.9882049561 138.1383056641 139.2810058594 140.4165039062 141.5449981689
142.6667022705 143.7816925049 144.8903961182 145.9927062988 147.0888977051
148.1790924072 149.2635040283 150.3421936035 151.4154052734 152.4833068848
153.5458068848 154.6031951904 155.6555938721 156.7032012939 157.7460021973
158.7841033936 159.8177947998 160.8470001221 161.8719940186 162.8928985596
163.9096984863 164.9226074219 165.9315948486 166.93699646 167.9387054443
168.9369049072 169.9315948486 170.9228973389 171.9107055664 172.8952026367
173.8764038086 174.8542938232 175.8287963867 176.8000030518 177.7678985596
178.7324981689 179.6936035156 180.6517944336 181.6060028076
299.5563049316 299.5140991211 299.4996948242 299.5132141113 299.5581054688
299.6488952637 299.7965087891 300.0133056641 300.309387207 300.6971130371
301.1852111816 301.7846069336 302.5011901855 303.3435058594 304.3135070801
305.4161987305 306.6478881836 308.0097045898 309.4949951172 311.1029052734
312.8098144531 314.5893859863 316.4309997559 318.3085021973 320.2294921875
322.1788024902 324.184387207 326.2443847656 328.4013061523 330.6748046875
333.0412902832 335.5314941406 337.700012207 339.4038085938 340.0390930176
339.0068969727 338.4543151855 340.7344055176 339.9743041992 331.3359985352
320.7828063965 312.5816040039 307.5010070801 305.5148010254 304.5297851562
303.0280151367 299.9161987305 294.1567077637 287.2239074707 280.0845947266
274.3693847656 271.6596984863 268.423614502 261.6532897949 253.6714935303
246.9095001221 240.0032043457 232.3981018066 222.7400970459 209.1950073242
194.1826019287 180.6094055176 169.0988006592 159.4291992188 150.9562988281
142.3052062988 137.2310943604 139.7292022705 145.9170074463 151.8278961182
155.4528045654 154.6566925049 154.0662994385 158.3856964111 161.4696044922
156.8148040771 152.2028045654 155.0505981445 156.8775024414 150.4019927979
140.8448944092 132.332901001 123.4115982056 112.9168014526 104.3638000488
100.8865966797 100.0656967163 99.97264099121 101.0711975098 103.5538024902
106.8349990845 110.3720016479 112.9686965942 113.9905014038 114.84349823
116.6303024292 118.9875030518 120.6200027466 121.7180023193 122.2337036133
121.5074996948 119.3347015381 116.0682983398 111.9029006958 107.2500991821
102.4434967041 98.15582275391 95.16654205322 93.61798095703 93.464012146
95.44732666016 99.87970733643 107.3675994873 118.2470016479 130.3972930908
141.7236022949 151.5921936035 159.8863983154 165.9496002197 169.7272949219
172.1091003418 174.0541992188 176.0025024414 178.788192749 180.4884033203
179.2431945801 176.708404541 173.6098937988 172.0617980957 174.5700073242
175.6759033203 171.9064025879 167.0877990723 164.403793335 162.1475982666
158.7301940918 155.0113983154 151.9736022949 148.0625 141.6851959229 134.4676055908
128.0437927246 121.3821029663 113.3797988892 104.4992980957 96.21748352051
87.87487792969 79.01537322998 70.79022216797 63.14672088623 57.21363830566
```

```
54.57844161987 52.59823989868 48.45455169678 45.54983901978 47.40773010254
49.5746383667 49.15285110474 49.04442977905 50.78860855103 53.49510955811
57.06283187866 60.4925994873 62.7769317627 65.56783294678 71.65309143066
75.47170257568 71.64488983154 66.54341888428 66.00760650635 69.44515991211
77.35370635986 85.36089324951 88.98504638672 88.774559021 87.06517028809
83,49336242676 79,11992645264 72,1954498291 60,73588943481 53,03054046631
56.00476837158 61.71889877319 63.5299911499 63.72314834595 64.49842834473
65.65128326416 67.07140350342 66.27541351318 61.4250793457 57.2911605835
58.98516082764 60.76237869263 56.89545822144 53.25196838379 56.880859375
59.09336090088 52.3649597168 44.41944885254 41.12548065186 41.67533874512
48.00886917114 52.22140884399 46.61658859253 38.92343902588 35.25049972534
33.73133850098 32.97853088379 33.025390625 34.30506896973 33.29602050781
26.67408943176 19.35688018799 15.94326019287 13.46957015991 10.11468982697
6.193558216095 1.236186027527 -2.17509794235 -2.01110506058 -1.45557296276
-2.71943998337 -4.80080413818 -8.31165218353 -11.2215299606 -11.5768604279
-11.5552997589 -12.110619545 -11.7903900146 -9.80951118469 -6.94461011887
-3.98752808571 -1.64350605011 -.833730995655 -1.57942605019 -3.8547809124
-6.71332597733 - 9.18380737305 - 11.2995100021 - 12.8749504089 - 13.9563302994
-14.5271196365 -14.6060695648 -14.2418699265 -13.4377002716 -12.2208499908
-10.5990800858 -8.58510017395 -6.2018828392 -3.46760702133 -.417001008987
2.922610044479 6.498410224915 10.25718021393 14.12359046936 18.00868034363
21.82752037048 25.48201942444 28.87862014771 31.90197944641 34.56293106079
36.81253051758 38.67010879517 40.10731887817 41.20185852051 42.04027938843
42.65935897827 43.1294593811 43.47724151611 43.74861907959 43.9750213623
44.19281005859 44.43954849243 44.75856018066 45.15061187744 45.64756011963
46.24583053589 46.97106933594 47.80440139771 48.72623062134 49.72888183594
50.79471969604 51.91717147827 53.08401107788 54.28881835938 55.52122116089
56.7769203186 58.04787063599 59.33172988892 60.62313079834 61.92205047607
63.22589111328 64.53562164307 65.85098266602 67.17265319824 68.50137329102
69.8371429443471.1806030273472.5319290161173.8914794921975.2590637207
76.63432312012 78.01734924316 79.40828704834 80.8070602417 82.21404266357
83.62906646729 85.05310821533 86.48551940918 87.92725372314 89.376953125
90.83484649658 92.29881286621 93.76751708984 95.23844909668 96.70909881592
98.17709350586 99.63939666748 101.0942993164 102.5390014648 103.9726028442
105.3929977417 106.8000030518 108.1923980713 109.5703964233 110.9335021973
112.2822036743 113.6164016724 114.9366989136 116.2434005737 117.5369033813
118.8178024292 120.0866012573 121.3438034058 122.5896987915 123.8249969482
125.0498962402 126.2649002075 127.470199585 128.666305542 129.8535003662
131.0319976807 132.2019958496 133.3639984131 134.5180053711 135.6643066406
136.8031005859 137.9346008301 139.05909729 140.1766967773 141.2875976562
142.391998291 143.4900970459 144.5820007324 145.6679992676 146.7480926514
147.8226013184 148.8916015625 149.9552001953 151.0135955811 152.0668945312
153.1152038574 154.1585998535 155.1974029541 156.2315063477 157.2611999512
158.2864990234 159.3074951172 160.3244018555 161.3372955322 162.3462982178
163.3515014648 164.3529968262 165.3509063721 166.3453063965 167.3363037109
168.3238983154 169.3081054688 170.2890014648 171.2666931152 172.241104126
```

```
173.2124023438 174.1802978516 175.1450042725 176.1065063477 177.0648040771
178.0200042725 178.9692993164 179.9161071777
312.7550048828 312.7362976074 312.7464904785 312.7905883789 312.8821105957
313.0327148438 313.2542114258 313.55859375 313.957611084 314.4627990723
315.0848999023 315.834197998 316.7190856934 317.7473144531 318.9244995117
320.2540893555 321.7403869629 323.3876953125 325.1889953613 327.1326904297
329.2182006836 331.4262084961 333.7648925781 336.2054138184 338.7879943848
341.4948120117 344.3909912109 347.469909668 350.7968139648 354.3678894043
358.1715087891 362.1968994141 366.2471008301 370.2179870605 374.2713012695
378.599395752 383.8283996582 392.361907959 396.7554016113 388.9585876465
377.4277954102 370.6271057129 365.633605957 359.2840881348 354.3923950195
349.6975097656 345.7770080566 344.6499023438 342.0195007324 335.2219848633
328.0035095215 324.4147949219 320.6571960449 310.9643859863 300.5798034668
293.7861022949 287.6839904785 283.5887145996 277.1413879395 262.9482116699
246.1425933838 232.1304016113 220.0321960449 212.1638946533 206.1417999268
196.0650024414 187.7913970947 185.7064056396 186.1101074219 186.9864044189
188.4230957031 190.1369018555 191.6347961426 191.8153076172 191.040802002
189.0688934326 187.6439971924 189.7848968506 190.4512939453 185.3786010742
176.1938018799 163.8677978516 148.9078979492 131.6331939697 116.5052032471
109.8226013184 107.5002975464 105.9413986206 107.014503479 109.3585968018
113.0411987305 117.4532012939 121.0597991943 122.2440032959 122.4811019897
124.1726989746 125.3805007935 125.3295974731 124.841003418 124.4128036499
123.2981033325 120.5678024292 116.5953979492 111.5109024048 105.8293991089
100.1808013916 95.23206329346 91.82232666016 89.49078369141 86.82303619385
86.75662994385 92.11479949951 99.79618835449 105.3908996582 113.6852035522
130.2465057373 147.3186950684 158.9192047119 166.9111022949 170.7947998047
172.9866943359 177.4846954346 181.566696167 183.5171051025 184.6643066406
186.2487945557 186.7073059082 183.7684020996 181.3793029785 182.1217956543
183.495803833 182.4002990723 180.6183929443 181.3721008301 182.1150054932
181.9176940918 180.7570953369 178.5355072021 174.445098877 167.733795166
160.1719055176 153.5791015625 146.7606048584 138.8390960693 131.2545928955
124.7918014526 117.2025985718 106.6445999146 95.5881729126 86.88066101074
80.15496063232 74.70905303955 71.09245300293 67.8392791748 65.71897125244
64.99172973633 65.21714782715 66.84797668457 69.52452850342 72.21398162842
75.78658294678 82.4723815918 88.1891784668 87.68121337891 87.11588287354
92.84744262695 97.44145965576 94.96743774414 91.176902771 89.65984344482
91.65659332275 100.2085037231 109.7677993774 115.2772979736 117.8812026978
119.0634994507 117.4990005493 113.0636978149 105.523399353 91.96463775635
80.63024139404 79.38706970215 82.73236083984 90.15753936768 97.87074279785
101.2051010132 101.9140014648 98.03154754639 93.71724700928 92.53737640381
92.52456665039 92.04612731934 90.51230621338 87.92236328125 85.9884262085
88.12554931641 89.19510650635 82.99529266357 76.01563262939 72.94622039795
73.64678955078 81.22519683838 87.14672088623 81.33997344971 72.72638702393
67.61013031006 64.45783233643 64.34255218506 65.27538299561 66.58934783936
65.51421356201 57.8680305481 49.10834121704 43.91479873657 39.97671890259
36.11983108521 31.83889961243 26.04713058472 21.27178955078 20.74785041809
```

```
21.07375907898 19.00120925903 14.37250995636 5.763821125031 -2.2440431118
-4.21597909927 -4.15262508392 -5.26238393784 -5.4110250473 -4.12662887573
-1.94093894958 -1.0826000e-02 .6877980232239 -.864087998867 -3.58654499054
-6.07478904724 -8.63127613068 -11.1088199615 -13.3187999725 -14.9389600754
-16.0386104584 -16.6310005188 -16.7310905457 -16.400270462 -15.6361503601
-14.4538297653 -12.8693799973 -10.8692798615 -8.49082756042 -5.72664403915
-2.63657903671 .7439140081406 4.381753921509 8.257223129272 12.27029037476
16.32745933533 20.34210968018 24.24579048157 27.8803691864 31.10441970825
33.92932891846 36.27421951294 38.18455886841 39.63199996948 40.70824050903
41.55039978027 42.17935943604 42.67649078369 43.06451034546 43.38555908203
43.66967010498 43.94863891602 44.24443817139 44.58396148682 44.97404098511
45.44198989868 45.9845199585 46.61880111694 47.33805847168 48.1335105896
49.00746154785 49.94596099854 50.95439147949 52.02690887451 53.15586090088
54.33703994751 55.56092071533 56.8225402832 58.11357116699 59.42021942139
60.74158096313 62.06848144531 63.40269088745 64.74169158936 66.08670806885
67.43863677979 68.79753875732 70.16503143311 71.54036712646 72.92465209961
74.31635284424 75.71562194824 77.12065887451 78.5311126709 79.94593811035
81.36475372314 82.78755950928 84.21446990967 85.64581298828 87.08249664307
88.52397155762 89.97113037109 91.42227172852 92.87716674805 94.3334197998
95.78897094727 97.24173736572 98.68863677979 100.1283035278 101.557800293
102.9765014648 104.3820037842 105.774597168 107.1526031494 108.5166015625
109.8657989502 111.2008972168 112.5217971802 113.8289031982 115.1225967407
116.4032974243 117.6716003418 118.9279022217 120.1726989746 121.4063034058
122.6294021606 123.8421020508 125.0450973511 126.2384033203 127.4226989746
128.5980072021 129.7646942139 130.9230957031 132.0733947754 133.2158966064
134.350692749 135.4781951904 136.5984954834 137.7118988037 138.8184967041
139.9185028076 141.012298584 142.0997924805 143.1813049316 144.2570037842
145.3271026611 146.3916015625 147.4508056641 148.5048065186 149.5536956787
150.5977020264 151.6369018555 152.6714019775 153.7012939453 154.7268066406
155.7478942871 156.7648925781 157.7776947021 158.7864990234 159.7915039062
160.7926940918 161.7902069092 162.7841949463 163.7747039795 164.7617034912
165.7454986572 166.7259063721 167.7032012939 168.6772003174 169.6479949951
170.6157073975 171.5802001953 172.541595459 173.4998016357 174.4548034668
175.4067993164 176.3553009033 177.3011016846 178.2431945801
325.9385986328 325.8902893066 325.903503418 325.9808044434 326.1115112305
326.3143005371 326.6012878418 326.9852905273 327.4778137207 328.0914916992
328.8370056152 329.7258911133 330.766998291 331.9696960449 333.3403930664
334.8844909668 336.6097106934 338.5227966309 340.6177062988 342.8872070312
345.3330078125 347.9432067871 350.7362976074 353.7016906738 356.883392334
360.2867126465 363.9784851074 367.9812011719 372.3588867188 377.1400146484
382.3374023438 387.949798584 393.9725952148 400.3075866699 407.478302002
415.5539855957 424.854309082 436.2362060547 444.6637878418 446.3355102539
442.445892334 434.7528076172 426.4888000488 419.8507995605 414.8245849609
409.9702148438 406.8680114746 407.2152099609 405.2291870117 395.3642883301
383.9949035645 378.2073059082 374.2026062012 368.0078125 361.8738098145
357.1849975586 352.6760864258 348.3790893555 342.5238037109 332.6098022461
```

319.0086975098 302.2988891602 285.0914001465 269.6274108887 257.9065856934 251.9779968262 246.5319976807 237.4425964355 229.0108032227 225.2951965332 224.6560058594 225.2321014404 225.7984924316 225.195098877 223.3134002686 219.1759033203 215.4971008301 214.9662017822 213.2568969727 207.5993041992 198.4113006592 186.0502929688 170.4824981689 153.2749023438 137.0296020508 124.5497970581 116.6732025146 114.3081970215 115.5762023926 117.0942001343 120.3632965088 125.8529968262 131.7577972412 137.449798584 141.3347930908 141.8177032471 139.8428955078 135.779006958 131.3786010742 128.4689025879 125.8404998779 122.5718994141 118.2033996582 112.0215988159 105.2593994141 99.15602111816 93.87860107422 89.73090362549 86.37529754639 83.30296325684 82.64911651611 86.39682769775 91.82187652588 96.32417297363 103.3815994263 115.5008010864 129.7825927734 143.0131988525 153.7138977051 160.3231964111 165.8816986084 174.3430023193 182.2799072266 187.4078063965 191.0189971924 193.1734924316 193.2021026611 189.0144958496 184.6499023438 183.5108032227 186.6065979004 196.632598877 204.9788970947 202.6047058105 198.8867034912 201.5617980957 203.1918945312 197.9194030762 190.7129974365 186.9013977051 182.4349975586 173.6244049072 164.1396026611 157.1300048828 152.4400024414 150.2324981689 146.2740936279 137.6414031982 126.2769012451 113.4671020508 102.0546035767 94.15741729736 88.85079956055 84.90342712402 81.90928649902 79.14729309082 77.63255310059 78.51249694824 81.15482330322 84.71501159668 88.4141998291 91.98737335205 94.81958770752 96.0129699707 97.37460327148 101.8541030884 105.9364013672 106.1604003906 105.2058029175 105.1505966187 106.5635986328 110.6998977661 115.7679977417 119.5819015503 122.2739028931 124.2363967896 124.6239013672 123.7553024292 121.5643005371 118.8703994751 116.2043991089 115.1596984863 116.314201355 120.0985031128 125.3470001221 130.1298980713 130.9783935547 124.1806030273 118.5813980103 122.0167007446 126.9705963135 127.1971969604 123.9785003662 117.7087020874 112.4897994995 112.7301025391 113.2244033813 109.6143035889 105.1417999268 101.4729995728 100.4301986694 104.8811035156 108.9135971069 106.491897583 101.5369033813 97.59568786621 94.40969085693 92.82257843018 91.79332733154 90.61456298828 88.02554321289 82.69319152832 76.49154663086 71.28475952148 67.62615966797 66.73252105713 64.96147918701 58.54412078857 51.63121032715 47.91220092773 46.05260848999 45.78992080688 41.27762985229 26.19442939758 11.63105010986 8.261695861816 8.468395233154 6.258065223694 4.628921031952 5.011757850647 5.988421916962 5.279414176941 2.990875005722 -.316325008869 -3.98702692986 -7.09730482101 -9.73165607452 -12.3293399811 -14.6924695969 -16.3531703949 -17.440290451 -18.0736198425 -18.2388000488 -17.9958705902 -17.3307094574 -16.2499198914 -14.7538299561 -12.8295001984 -10.4965295792 -7.76149702072 -4.6690030098 -1.25896596909 2.439258098602 6.391459941864 10.51842021942 14.73303985596 18.94660949707 23.07098960876 26.92683982849 30.36932945251 33.36589050293 35.76361083984 37.67407989502 39.10388183594 40.14514923096 40.96590042114 41.60071182251 42.12528991699 42.55881881714 42.93669891357 43.28234863281 43.62736129761 43.97629165649 44.34449005127 44.74076080322 45.18590164185 45.67975997925 46.23628997803 46.85329818726 47.53337097168 48.28170013428 49.09572982788 49.9884185791 50.96792984009 52.02273178101 53.15055084229 54.34286880493 55.59761047363 56.89870834351 58.22225952148

```
59.56563186646 60.9150390625 62.2720489502 63.63283920288 64.99942779541
66.37261962891 67.75335693359 69.14328765869 70.54192352295 71.95012664795
73.36598968506 74.78901672363 76.21647644043 77.64684295654 79.07842254639
80.50953674316 81.94058990479 83.37129211426 84.8024597168 86.23499298096
87.66927337646 89.10697937012 90.54686737061 91.98963165283 93.43290710449
94.87522125244 96.31423187256 97.74732971191 99.17282867432 100.5882034302
101.9925003052 103.3837966919 104.7620010376 106.1259994507 107.4757995605
108.8113021851 110.132598877 111.4399032593 112.7337036133 114.0141983032
115.2818984985 116.5373001099 117.7808990479 119.0130996704 120.2341995239
121.4449005127 122.645401001 123.8361968994 125.0175018311 126.1896972656
127.3529968262 128.5079040527 129.6544952393 130.7931060791 131.9239959717
133.0473937988 134.1634063721 135.2725067139 136.3746948242 137.4703063965
138.5594024658 139.6423950195 140.7192993164 141.7904052734 142.8558044434
143.9156951904 144.9703063965 146.0196990967 147.0639953613 148.1035003662
149,1381072998 150.1681976318 151.1936950684 152.2147979736 153.2315979004
154.2442016602 155.2528076172 156.2574005127 157.2581939697 158.2552032471
159.2485961914 160.238494873 161.224899292 162.207901001 163.1876983643
164.1641998291 165.1374969482 166.1076965332 167.074798584 168.0388946533
168.9998016357 169.9575958252 170.912399292 171.8641052246 172.8126983643
173.7583007812 174.7008056641 175.637802124 176.5724945068
338.9436950684 338.9287109375 338.9590148926 339.048614502 339.2102966309
339.4560852051 339.7994995117 340.2522888184 340.8280944824 341.5379943848
342.3952026367 343.4093933105 344.5931091309 345.9536132812 347.5018920898
349,2410888672 351.1853942871 353.3392944336 355.7055969238 358.2731018066
361.0545043945 364.0267028809 367.2351074219 370.6644897461 374.3879089355
378.395904541 382.7945861816 387.583190918 392.8861999512 398.7025146484
405.1655883789 412.234588623 420.1339111328 428.6976013184 438.4432983398
449.2226867676 460.9682922363 473.3006896973 484.974395752 496.5433044434
503.3163146973 498.362701416 489.3024902344 483.0481872559 476.6206970215
470.421295166 465.5855102539 464.1373901367 460.5198059082 447.4023132324
433.6473083496 426.7673034668 422.1958007812 418.713104248 415.7666015625
412.5769042969 409.3945007324 404.7258911133 398.7568969727 392.8104858398
383.1723022461 365.9945983887 345.782989502 323.3992004395 305.173614502
302.4242858887 300.1586914062 285.062286377 269.6348876953 262.8405151367
259,8854980469 257.896697998 256.6601867676 255.5908966064 253.0043029785
245.7770996094 238.2583007812 234.0323944092 229.4308013916 222.363494873
212.849899292 201.2852020264 187.93699646 174.1399993896 160.1154937744
144.3079071045 132.5124969482 129.7695007324 130.5628967285 129.5363006592
130.161605835 134.8470001221 141.7032928467 151.1427001953 158.2378997803
157.6732940674 152.9454040527 145.6316986084 137.8049926758 132.6163024902
128.2686004639 124.1791000366 119.3908004761 112.3273010254 104.9548034668
98.83455657959 93.4052734375 88.42923736572 84.29492950439 81.21914672852
80.01244354248 81.37815856934 84.50987243652 88.78576660156 94.61622619629
100.7844009399\ 109.181098938\ 121.5306015015\ 133.9132995605\ 142.8430023193
152.3997955322\ 165.6349945068\ 178.4808959961\ 188.4671936035\ 194.8090057373
197.6399993896 196.512802124 190.4241943359 184.2794036865 180.7747955322
```

```
184.475402832 203.8885040283 220.8887023926 215.6929931641 206.6938018799
210.5390014648 213.816696167 205.9654998779 197.246307373 197.1875 196.5433959961
186.5774993896 176.036605835 171.0599975586 168.3027038574 168.9640045166
168.6692962646 163.7012023926 154.9528961182 139.9002990723 124.720703125
114.7944030762 107.4559020996 101.2798995972 96.11276245117 91.07553100586
87.63668823242 86.55429077148 87.65207672119 91.07121276855 94.31907653809
93.87554168701 93.14771270752 96.06072235107 99.85050201416 103.3149032593
106.7515029907 109.6204986572 111.9496994019 114.0384979248 115.3477020264
114.6977996826 114.1266021729 115.084602356 116.7061004639 118.5653991699
120.8042984009 123.6149978638 128.1466064453 137.783706665 146.6416015625
149.2922973633 150.100402832 151.0021972656 152.4828033447 157.4143981934
159.9040985107 152.6542053223 146.8654937744 153.4570007324 161.1278076172
161.546005249 157.712600708 148.5848999023 139.9425964355 138.117401123
138.2803955078 137.3952026367 135.7294006348 131.8087005615 128.470703125
128.1490936279 128.6130065918 128.608505249 127.4568023682 125.3583984375
122.6417999268 119.5402984619 116.2850036621 112.3197021484 108.4345016479
105.7015991211 102.9027023315 98.6003036499 95.25726318359 96.61756896973
97.12104034424 90.59734344482 82.66516113281 75.9803237915 70.85334777832
71.33834838867 67.65841674805 48.50984954834 29.66853904724 25.79487991333
26.20206069946 23.38945007324 20.57632064819 19.46912956238 17.42102050781
12,20637989044 6.530770778656 1.668784976006 -2,26891589165 -5,86318016052
-9.24739265442 -12.2282800674 -14.8373298645 -16.5925807953 -17.7074508667
-18.4775390625 -18.8345298767 -18.7906494141 -18.361410141 -17.4715309143
-16.163520813 -14.3749704361 -12.159239769 -9.50119018555 -6.45749378204
-3.05084204674 .6666629910469 4.65457201004 8.842707633972 13.16452026367
17.52322006226 21.82216072083 25.91371917725 29.64637947083 32.81481170654
35,22068023682 37,02323913574 38,3812713623 39,4044303894 40,22895812988
40.89273834229 41.46417999268 41.95904922485 42.40227890015 42.81795120239
43.23049163818 43.63766860962 44.04056930542 44.44953918457 44.88180160522
45.33784103394 45.82989120483 46.36085891724 46.93564987183 47.56742095947
48.25519180298 49.03137969971 49.91236114502 50.88887023926 51.96984863281
53.1376914978 54.39059066772 55.70698165894 57.04621887207 58.40913009644
59.77682113647 61.15187072754 62.53020095825 63.91395950317 65.30513763428
66.70419311523 68.11421203613 69.53353881836 70.96434020996 72.40281677246
73.84958648682 75.29934692383 76.75105285645 78.20044708252 79.64505767822
81.0856628418 82.52089691162 83.95291137695 85.38204193115 86.80976867676
88.23944091797 89.6697769165 91.10247802734 92.53500366211 93.96600341797
95.39335632324 96.81405639648 98.22695159912 99.62899780273 101.0198974609
102.3973999023 103.7618026733 105.1116027832 106.4476013184 107.7689971924
109,076499939 110,3701019287 111.6502990723 112.9173965454 114.1718978882
115.4142990112 116.6448974609 117.864402771 119.0729980469 120.2711029053
121.4592971802 122.6377029419 123.8068008423 124.9669036865 126.1183013916
127.2611999512 128.3959960938 129.5229034424 130.6421051025 131.75390625
132.858505249 133.9562072754 135.0471954346 136.1316986084 137.2100067139
138.2821960449 139.3484039307 140.408996582 141.4640960693 142.5139007568
143.5583953857 144.5980072021 145.6327056885 146.6625976562 147.68800354
```

```
148.7088012695 149.7252960205 150.7375946045 151.7456970215 152.7498931885
153.7501068115 154.7465057373 155.7391967773 156.728302002 157.7138977051
158.696105957 159.6748962402 160.6504974365 161.6230010986 162.592300415
163.5585021973 164.521697998 165.4819030762 166.4389953613 167.3932037354
168.3444061279 169.2926025391 170.237701416 171.1797943115 172.1190032959
173.054901123 173.9882049561 174.9178924561
351.9277954102 351.8442993164 351.8539123535 351.9620056152 352.1442871094
352.4230957031 352.8113098145 353.321685791 353.967010498 354.7598876953
355.7127075195 356.8367919922 358.1437988281 359.6434936523 361.3463134766
363.258392334 365.3934020996 367.7607116699 370.3616943359 373.1915893555
376.258392334 379.5481872559 383.104095459 386.9328918457 391.0981140137
395.6176147461 400.583190918 406.0286865234 412.0665893555 418.7355957031
426.1698913574 434.3886108398 443.5975952148 453.7802124023 465.1770935059
477.7695007324 491.0414123535 504.5288085938 518.8654174805 533.8917236328
547.2291259766 556.848815918 558.6506958008 548.2531738281 533.2612304688
520.7183227539 509.1058044434 499.5710144043 489.8703918457 478.4826049805
468.3788146973 462.7809143066 457.4361877441 447.7640075684 438.2691040039
433.186706543 429.8499145508 428.0722961426 424.7113037109 416.286895752
405.5318908691 395.9052124023 382.8988952637 363.4142150879 346.0151062012
339.9664001465 333.986114502 318.5759887695 302.9028930664 295.4063110352
291.1846008301 286.2806091309 281.9920043945 279.5158081055 275.3031921387
265.3685913086 254.7465057373 248.2973937988 241.9938049316 232.6640014648
221.9806976318 210.5897979736 199.4615020752 189.6622009277 179.8034973145
169.1436004639 161.1553955078 159.6074066162 158.9199066162 152.2489013672
146.0063934326 145.7281951904 149.1251068115 155.3784942627 160.2194976807
159.5193939209 154.9546051025 148.1177062988 140.6949005127 134.9969024658
129.8614959717 124.5150985718 118.6467971802 111.5540008545 104.5176010132
98.81720733643 93.51631164551 87.85772705078 82.80709075928 79.08917999268
76.81086730957 76.42919158936 77.75879669189 80.81874847412 84.88812255859
89,41233062744 95.62982940674 104.5183029175 114.635597229 122.6532974243
133.8805999756 152.900604248 172.329498291 186.2212982178 194.8941955566
199.1069030762 197.9026947021 190.1358947754 181.4716949463 175.4900054932
177.2496948242 192.5839996338 206.3643035889 205.5350036621 199.8569030762
198.3065032959 197.4055938721 194.7191925049 192.3511047363 192.7978057861
192.6479034424 188.1860046387 183.3327941895 181.1526031494 179.1555938721
176.2339019775 174.0247039795 175.2778930664 173.5193939209 161.8605957031
147.9411010742 138.3011016846 129.5480041504 118.8314971924 108.6556015015
101.5446014404 96.31636047363 91.59697723389 89.47374725342 92.20648193359
95.31223297119 94.55599212646 93.46272277832 94.26957702637 96.52098846436
100.1072998047 104.360496521 108.5425033569 112.6965026855 116.3367996216
117.9776000977\ 116.7798995972\ 114.9084014893\ 114.3309020996\ 115.2481002808
116.9626998901 120.0801010132 123.8965988159 131.4002075195 144.4537963867
157.9550018311 168.4770965576 176.2221984863 183.4440002441 189.5475006104
194.4290008545 197.1403961182 194.3553009033 191.758605957 194.0547943115
196.5021972656 196.3276062012 193.0941925049 185.561706543 178.100692749
174.8816070557 174.1647949219 174.1269989014 173.4465026855 170.5325927734
```

```
166.2785949707 161.500793457 157.6007995605 154.5894012451 151.8540039062
149.5169067383 146.7127990723 143.6587982178 140.3179931641 136.2610015869
132,7033996582 129,8636016846 127,3047027588 124,1787033081 120,8459014893
118.398399353 115.7053985596 111.8117980957 106.5712966919 99.34429168701
92.51509094238 89.34269714355 83.30458831787 68.20163726807 53.77210998535
49.25017929077 48.82033157349 48.80643081665 47.38890075684 42.04351043701
33.52285003662 21.67531967163 10.95501995087 5.666831016541 2.651257038116
-1.79097902775 -6.51053285599 -10.176150322 -13.152009964 -15.2596302032 -16.56498909
-17.5760002136 -18.2466907501 -18.5829105377 -18.528459549 -17.986289978
-16.9646492004 -15.422949791 -13.392250061 -10.8869600296 -7.94629812241
-4.61641120911 -.941990017891 3.020685911179 7.213129997253 11.56361961365
16.00032997131 20.43070030212 24.77400970459 28.98210906982 32.49102020264
34.68115997314 36.15217971802 37.40105056763 38.42000961304 39.28802108765
40.02307128906 40.67237854004 41.24785995483 41.77336120605 42.26755142212
42.75671005249 43.22819137573 43.67737960815 44.11024093628 44.53694915771
44.96318817139 45.40232086182 45.8575592041 46.337059021 46.85459136963
47.41960906982 48.07685089111 48.85221862793 49.74626922607 50.78981018066
51.94617843628 53.20449066162 54.54027938843 55.89947891235 57.27938842773
58.66151809692 60.04903030396 61.43888092041 62.8345489502 64.23815917969
65.65146636963 67.07717895508 68.51457977295 69.96495056152 71.42513275146
72.89444732666 74.36747741699 75.84158325195 77.31076812744 78.76979827881
80.22071838379 81.66236114502 83.09647369385 84.52266693115 85.94425201416
87.3667678833 88.78910064697 90.21346282959 91.63720703125 93.05905151367
94.47653961182 95.88683319092 97.28842163086 98.67867279053 100.0569000244
101.4215011597 102.7723007202 104.1085968018 105.4306030273 106.7381973267
108.0317993164\ 109.3115997314\ 110.5781021118\ 111.831703186\ 113.0727996826
114.3020019531 115.5195999146 116.7261962891 117.9219970703 119.1075973511
120.2833023071 121.4494018555 122.6062011719 123.7540969849 124.8934020996
126.0243988037 127.1473007202 128.262298584 129.3699035645 130.4700927734
131.5632019043 132.649597168 133.7292938232 134.8027954102 135.8699951172
136.9313964844 137.9869995117 139.0370941162 140.0818023682 141.1213989258
142.1558990479 143.1855926514 144.2106018066 145.2310028076 146.2469940186
147.2586975098 148.266204834 149.2696075439 150.2691040039 151.2646942139
152.2565002441 153.2447052002 154.2292938232 155.2104949951 156.188293457
157.1627960205 158.1340942383 159.1022949219 160.0673980713 161.0294952393
161.9886016846 162.9447937012 163.8979949951 164.8484039307 165.7958068848
166.7402954102 167.6817932129 168.6204071045 169.5559997559 170.4888000488
171.4185943604 172.3430938721 173.2655944824
364 6202087402 364.575012207 364.5900878906 364.6885070801 364.8814086914
365.1813049316 365.6026000977 366.1565856934 366.8580932617 367.717590332
368.7500915527 369.9643859863 371.3758850098 372.9909973145 374.8254089355
376.8814086914 379.1792907715 381.7242126465 384.5255126953 387.5718078613
390.8812866211 394.4278869629 398.2752990723 402.4184875488 406.9458007812
411.8551940918 417.2749938965 423.208404541 429.8233032227 437.1117858887
445.2890930176 454.2987976074 464.4247131348 475.5510864258 487.9106140137
501.3364868164 515.6414794922 529.8997192383 545.1422119141 560.5817260742
```

```
576,7709960938 598,4088745117 609,9907836914 595,6127929688 572,1027832031
553.2883300781 535.2730712891 517.6848754883 503.1705932617 494.8353881836
489.2557067871 484.9187927246 478.0907897949 461.4530944824 444.9580078125
437.0624084473 433.4032897949 434.0317993164 432.8541870117 420.8371887207
408.2543029785 405.8960876465 402.1019897461 388.0268859863 372.7850952148
363.1228027344 353.6861877441 340.0365905762 327.0143127441 320.3547973633
315.4299926758 307.991607666 301.0983886719 297.3067932129 291.9153137207
280.1148986816 267.5942077637 259.5837097168 251.970703125 240.9120025635
229.3589019775 218.4284057617 209.137298584 202.5800933838 197.6313934326
193.3898925781 190.4530944824 189.824005127 186.18409729 173.5603027344
160.2559967041\ 154.6651000977\ 153.3448028564\ 154.3647003174\ 155.637298584
154.4754943848 151.2315979004 146.3670959473 140.6531066895 135.4176025391
129.9925994873 123.5623016357 116.8993988037 110.1017990112 103.7249984741
98.54846191406 93.46939086914 87.33029937744 81.49909973145 77.06871795654
73.80770111084 71.91340637207 71.54884338379 73.078956604 75.9627532959
79.98628234863 85.18575286865 90.87677764893 97.83039093018 104.0979003906
114.6631011963 136.0789031982 158.7792053223 174.566192627 185.6566009521
192.3247070312 193.217300415 186.7050933838 177.5690002441 169.9600067139
166.6445007324 172.453704834 180.1907043457 184.1329040527 184.6354980469
179.457901001 174.8292999268 178.3739013672 183.2633972168 184.2335968018
184.4739990234 185.5756072998 186.3775939941 186.1141967773 184.8489990234
179 3251037598 175.9282989502 183.2250976562 188.6464996338 182.0099029541
171.0435028076 162.0507965088 151.4445037842 136.3334960938 121.7433013916
112.6458969116 105.6328964233 97.06070709229 91.41367340088 92.68385314941
95.18559265137 94.60057830811 93.37920379639 91.78896331787 91.75662231445
95.07109832764 \ 99.93800354004 \ 104.8245010376 \ 109.49659729 \ 113.6650009155
115.8239974976 115.4179992676 114.0366973877 113.19090271 113.5188980103
115.0272979736 118.3538970947 122.2587966919 129.5137939453 141.3619995117
156.2285003662 173.3621063232 190.1851959229 206.658203125 219.9971008301
227.525604248 231.2893066406 233.6197967529 233.4140014648 230.3856964111
227.1786956787 226.2774963379 224.8852996826 220.9349060059 216.2227020264
212.532699585 210.5072021484 209.8679962158 209.695602417 208.5034942627
204.3218994141 196.0744934082 187.1233062744 179.521194458 174.3683929443
171.9671020508 170.0428009033 168.4454040527 166.0001068115 163.2536010742
160.1000976562 156.3894042969 152.8126068115 149.7317962646 146.7135925293
140.0995025635 133.9971923828 132.6318969727 129.8005065918 121.8237991333
112.7886962891 104.6499023438 96.69667816162 87.45429229736 79.17149353027
74.47276306152 72.60901641846 75.27015686035 75.40347290039 66.2232131958
52.49459838867 36.22097015381 21.77864074707 15.87226009369 11.97049999237
4.720347881317 -1.70596301556 -6.17451095581 -9.13554573059 -11.4709596634
-13.4344301224 -15.0318403244 -16.3437805176 -17.2727794647 -17.8005199432
-17.7208995819 -17.1130104065 -15.8924198151 -14.1358699799 -11.8469495773
-9.08659553528 -5.8988699913 -2.34185290337 1.534106969833 5.663050174713
9.979539871216 14.41827011108 18.90452957153 23.34915924072 27.8754901886
31.63942909241 33.66999053955 34.92723846436 36.18061828613 37.24328994751
38.18424987793 39.01922988892 39.76195907593 40.43814849854 41.05628967285
```

```
41.63954162598 42.20959091187 42.74937820435 43.24974060059 43.71405029297
44.14669036865 44.55548095703 44.95600891113 45.35103988647 45.75257110596
46.17499923706 46.63275146484 47.16497039795 47.8091583252 48.61780929565
49.63470077515 50.81113052368 52.08898925781 53.43574905396 54.80374908447
56.18983078003 57.57682037354 58.96789932251 60.36227035522 61.76248931885
63.17288970947 64.59427642822 66.03119659424 67.48165893555 68.94843292236
70.42684173584 71.91763305664 73.41293334961 74.91178894043 76.40270996094
77.87963104248 79.34390258789 80.792137146 82.22831726074 83.65203094482
85.06783294678 86.48516845703 87.90194702148 89.32061004639 90.73857116699
92,15355682373 93,56371307373 94,96520996094 96,35729980469 97,73665618896
99.10340118408 100.4553985596 101.793296814 103.1160964966 104.4244003296
105.7180023193 106.9977035522 108.2636032104 109.5162963867 110.7563018799
111.9839019775 113.199798584 114.404296875 115.5979003906 116.7808990479
117.9537963867 119.116897583 120.2705993652 121.4151000977 122.5509033203
123.6781005859 124.7969970703 125.9079971313 127.0112991333 128.1071014404
129.1956939697 130.2772979736 131.3522949219 132.4208068848 133.4830932617
134.5393981934 135.5899047852 136.6347961426 137.6743927002 138.708694458
139.7380981445 140.7626037598 141.7823944092 142.7976989746 143.80859375
144.8152008057 145.8177032471 146.8161010742 147.8106994629 148.8014068604
149.7884979248 150.7720031738 151.7519073486 152.7285003662 153.7017059326
154.6717071533 155.6385040283 156.6022949219 157.56300354 158.5207977295
159.475692749 160.4277038574 161.3769073486 162.3231964111 163.2666931152
164.2073059082 165.1450958252 166.0800018311 167.0119934082 167.9411010742
168.867401123 169.7906036377 170.7111968994 171.62840271
377.2849121094 377.1312866211 377.0992126465 377.1972961426 377.3883056641
377.6972045898 378.1369934082 378.7206115723 379.4610900879 380.370513916
381.4620056152 382.7466125488 384.2373962402 385.9439086914 387.8789978027
390.0492858887 392.4717102051 395.1575012207 398.1104125977 401.326385498
404.8146057129 408.5574035645 412.6094055176 416.9852905273 421.7542114258
426.9392089844 432.640411377 438.895904541 445.8312072754 453.4901123047
462.0144958496 471.4313964844 481.8797912598 493.3465881348 505.8483886719
519.2727050781 533.3513793945 547.5693969727 562.021484375 576.1223754883
590.8905029297 607.1964111328 613.3856201172 598.2020263672 573.6630859375
552.8189697266 533.483581543 516.1937866211 503.2666931152 496.6129150391
492.1601867676 485.7558898926 475.6346130371 459.9914855957 444.7900085449
435.8566894531 431.6339111328 431.2847900391 428.9455871582 417.3463134766
406.1397094727 403.6422119141 400.7290039062 388.2098999023 373.734588623
365.6275024414 358.4819030762 348.111907959 338.2253112793 331.6854858398
325.6730957031 318.8357849121 312.5880126953 308.6072998047 303.0087890625
291.8807983398 279.7070007324 270.0786132812 260.9389953613 250.5570983887
240.1430053711 230.2754058838 222.3226013184 216.6697998047 213.1856994629
211.4720001221 209.8632049561 206.6175994873 198.1204986572 182.0426025391
165.2951049805 156.6293945312 152.742401123 151.2064056396 150.6625976562
148.616897583 145.804901123 141.7557067871 136.9300994873 132.2678070068
126.9798965454 120.7113037109 114.2885971069 108.0558013916 102.269203186
97.2628326416 92.08062744141 85.97379302979 79.97480010986 75.04752349854
```

```
71,00096130371 67,93144989014 66,20863342285 66,33158111572 68,1003036499
71.40985107422 75.57610321045 80.07200622559 85.40667724609 91.16561126709
99.87326812744 113.4462966919 129.1900024414 145.0402984619 159.1851043701
169.8247070312 176.0662994385 176.8928985596 172.7967071533 163.4570007324
154.2633972168 152.3177032471 155.4138946533 162.2554016113 168.2174987793
166.8336029053 165.4326934814 170.745300293 177.6820068359 181.7731933594
184.3576049805 185.4100952148 185.6445007324 184.1286010742 183.1165924072
186.0162963867 191.8545074463 200.4389953613 206.8316040039 205.0043029785
197.2655944824 184.9268951416 169.6920013428 154.4481964111 139.8937988281
127.8525009155 117.5628967285 107.4699020386 100.2906036377 98.72479248047
98.54415130615 95.84896087646 92.80867004395 90.45645141602 89.74082946777
91.57610321045 95.40673828125 100.5147018433 105.4128036499 108.4974975586
109.9459991455 109.7788009644 108.9101028442 108.2570037842 108.244102478
109.3163986206 111.8261032104 115.5606994629 121.4571990967 129.8701019287
143.3742980957 163.6069946289 186.5289001465 208.8628997803 228.3648986816
244.3217010498 254.679901123 256.5463867188 253.6647949219 251.2281951904
249.1387939453 249.0507049561 249.8988952637 249.1477050781 246.3706970215
242.3968963623 239.004699707 237.5765991211 237.9066925049 239.8267974854
237.1687927246 225.4093933105 211.658996582 201.6640014648 196.7886962891
198.6567993164 201.5581970215 201.2068939209 199.2436981201 197.3092956543
194.0736999512 188.291305542 182.0294036865 177.4420013428 173.9141998291
169.3437042236 165.2904968262 162.9098968506 157.6166992188 145.4965057373
131.9727020264 121.3564987183 113.5932998657 107.3921966553 101.9197998047
96.48455810547 93.22271728516 96.40104675293 97.09790039062 87.19819641113
73.05476379395 60.05638122559 48.05947113037 37.50035858154 26.751039505
13.96557998657 3.676136016846 -.402714014053 -1.96513104439 -4.62859201431
-7.63429689407 -10.3987798691 -12.7848596573 -14.665309906 -15.9816904068
-16.5687904358 -16.4804897308 -15.7087402344 -14.3078804016 -12.3320198059
-9.82774925232 -6.8703827858 -3.50658988953 .2006209939718 4.191837787628
8.397837638855 12.74514007568 17.14311981201 21.49786949158 25.75079917908
29.33057975769 31.6236000061 33.22587966919 34.64170837402 35.85113143921
36.91666030884 37.85995864868 38.72529983521 39.51651000977 40.24842834473
40.93407058716 41.59455871582 42.20806884766 42.76171112061 43.26211929321
43.71678161621 44.12773132324 44.50146102905 44.85079956055 45.19635009766
45.54589080811\ 45.91516113281\ 46.32223129272\ 46.77222061157\ 47.43619918823
48.49615097046 49.76140975952 51.06660842896 52.4151802063 53.77700042725
55.15317153931 56.53173065186 57.91619873047 59.30495834351 60.70223999023
62.11109161377\ 63.53435897827\ 64.9757232666\ 66.43459320068\ 67.91240692139
69.40634155273.70.91594696045.72.4345703125.73.95865631104.75.47427368164
76.97329711914 78.45472717285 79.90953826904 81.34674835205 82.76849365234
84.17949676514 85.59269714355 87.00624084473 88.42204284668 89.83683013916
91.24796295166 92.65280914307 94.04785919189 95.4317779541 96.80182647705
98.15780639648 99.49825286865 100.8235015869 102.1332015991 103.4279022217
104.7078018188\ 105.9735031128\ 107.2255020142\ 108.464302063\ 109.6905975342
110.9046020508\ 112.1071014404\ 113.2984008789\ 114.4789962769\ 115.6491012573
116.8093032837 117.9598007202 119.1010971069 120.2332992554 121.3569030762
```

```
122.4720001221 123.5789031982 124.6780014038 125.7694015503 126.8535003662
127.9304962158 129.0007019043 130.0643005371 131.1215057373 132.1726989746
133.2180023193 134.257598877 135.2917938232 136.3208007812 137.3448028564
138.3639068604 139.3782958984 140.3881988525 141.3937988281 142.3950958252
143.3923034668 144.3856048584 145.375 146.3607025146 147.3426971436 148.3211975098
149.296295166 150.2680053711 151.2364959717 152.2017974854 153.1638946533
154.1230926514 155.0792999268 156.0325927734 156.9830932617 157.9308013916
158.8755950928 159.8177947998 160.7570953369 161.6938018799 162.6275939941
163.5587005615 164.4869995117 165.412399292 166.3350067139 167.2548065186
168.1717987061 169.0836029053 169,9936065674
389.5530090332 389.4378967285 389.3963012695 389.4598083496 389.637298584
389.941192627 390.3861083984 390.9826965332 391.7461853027 392.6856994629
393.817199707 395.1482849121 396.6955871582 398.4643859863 400.4722900391
402.7210083008 405.2336120605 408.0155944824 411.0773010254 414.407409668
418.0213928223 421.8884887695 426.0776062012 430.5900878906 435.5101928711
440.8387145996 446.696105957 453.0885009766 460.1659851074 467.9281921387
476.537689209 485.9645996094 496.3393859863 507.5766906738 519.6680297852
532.4063720703 545.6013183594 558.921875 571.7905273438 583.4094848633
592.5355834961 597.7271118164 594.7738037109 579.0822143555 557.6494750977
538.6478271484 521.2448120117 507.182800293 496.9039916992 491.0039978027
485,4747009277 475,2150878906 462,8207092285 450,5604858398 439,5130004883
431.3789978027 425.9865112305 423.2459106445 419.5362854004 409.6153869629
399.7597045898 395.2936096191 390.0972900391 377.4277038574 364.2919921875
358.7728881836 354.5893859863 347.6669006348 340.441986084 333.8418884277
327.4758911133 322.270111084 317.5651855469 313.888885498 309.0492858887
300.1890869141 289.6913146973 278.9140014648 268.4765930176 259.137298584
250.845703125 242.4575958252 235.3807983398 229.4624023438 225.3430938721
223.713104248 219.5834960938 210.0746002197 196.246307373 179.1320037842
163.4922027588 154.9436950684 149.9508056641 146.7823944092 144.7902984619
141.7975006104\ 138.7415008545\ 134.9100036621\ 130.8547058105\ 126.8276977539
122.3779983521 116.8896026611 111.1108016968 105.5434036255 100.137298584
95.07659912109 89.83567810059 84.00190734863 78.1983795166 73.09285736084
68.5924911499 64.76773834229 62.1219291687 61.18984985352 61.87464141846
64.37993621826\ 67.86705780029\ 71.64948272705\ 76.23436737061\ 81.77395629883
88.04981994629 92.47331237793 99.58699035645 113.9080963135 129.7617034912
143.4082946777 154.1558074951 162.0621032715 163.3229064941 153.1302032471
140.6961975098 134.0505981445 133.3560028076 141.7543945312 151.8625946045
155.3000030518 158.4405059814 165.2528991699 172.8977050781 180.4447937012
185.6479949951 185.7223052979 183.8072052002 179.9458007812 179.654006958
191.6015930176 206.158493042 214.5854949951 219.5518035889 221.3885955811
216.2669067383 200.9674072266 182.4069061279 169.0148010254 156.641494751
143.1804962158 130.5310974121 119.4400024414 110.9471969604 106.3106002808
103.1819992065 98.35514831543 93.88844299316 91.30560302734 90.21044921875
90.28810882568 92.19624328613 96.36533355713 100.5839996338 102.2164993286
102.6585006714 102.9132003784 102.6434020996 102.3623962402 102.3162994385
102.7735977173 104.3151016235 107.1328964233 111.7350997925 116.4979019165
```

```
126.4589996338 146.0034942627 170.2425994873 195.021697998 219.1522064209
242.3258056641 258.841003418 259.9974975586 256.3695068359 258.1781921387
260.0918884277 262.2939147949 264.3181152344 265.404296875 265.5213928223
263.7421875 260.1534118652 257.5498962402 255.8764953613 258.520111084
258.7702941895 245.8609924316 230.4790039062 220.1161956787 214.7713928223
218.9844055176 225.6067962646 226.8296966553 227.0287017822 226.9830932617
225.2371063232 220.1179962158 213.8578033447 209.7256011963 205.9194030762
203.0596923828 199.7149047852 194.9391021729 187.0092926025 172.4364929199
155.9315948486 143.3491973877 133.9665985107 127.4148025513 122.7844009399
115.4888000488 110.2002029419 112.4615020752 113.3015975952 104.3030014038
92.33570098877 85.08778381348 76.48137664795 61.777759552 45.44480133057
28.70919036865 15.22220039368 10.63681983948 8.82785987854 4.492418766022
.1613560020924 -4.01489019394 -7.79618406296 -10.789270401 -13.1004400253
-14.4597702026 -15.0154399872 -14.7769098282 -13.8245697021 -12.2468004227
-10.1017799377 -7.46130084991 -4.38936376572 -.923536002636 2.846271038055
6.87974691391 11.05360984802 15.2856798172 19.39422035217 23.20125007629
26.5158290863 29.13648986816 31.22090911865 32.91328048706 34.31129837036
35.52453994751 36.5950012207 37.59035873413 38.50659942627 39.35678100586
40.14891052246 40.90050125122 41.59030151367 42.20412063599 42.7490196228
43.23577880859 43.65948104858 44.02251052856 44.34307098389 44.65307998657
44.9524307251 45.26037979126 45.59329986572 45.9013710022 46.44852828979
47.5325012207 48.84791183472 50.14060974121 51.47187042236 52.81293869019
54.16524887085 55.52553939819 56.89245986938 58.26768875122 59.65322875977
61.05363082886 62.47119903564 63.91094970703 65.37152862549 66.85566711426
68.3596496582 69.88413238525 71.42172241211 72.9690322876 74.51304626465
76.04437255859 77.54669952393 79.00842285156 80.44117736816 81.85991668701
83.27144622803 84.68566894531 86.10118865967 87.51796722412 88.93348693848
90.34307861328 91.74536895752 93.13529968262 94.51274108887 95.87420654297
97.22035217285 98.54950714111 99.8625869751 101.1593017578 102.4404983521
103.7065963745 104.9583969116 106.1964035034 107.4213027954 108.6337966919
109.834197998 111.0232009888 112.2012023926 113.3686981201 114.5260009766
115.673500061 116.8115005493 117.9403991699 119.0603027344 120.1716995239
121.2746963501 122.3696975708 123.4569015503 124.5365982056 125.6090011597
126.6744003296 127.7331008911 128.7852935791 129.8312988281 130.871307373
131.9055938721 132.9344024658 133.9577941895 134.9763031006 135.9898071289
136.9987030029 138.0030059814 139.0030059814 139.9987945557 140.9904937744
141.978302002 142.9624023438 143.9427032471 144.9194946289 145.8928070068
146.8627929688 147.8294067383 148.7928924561 149.7532043457 150.7106018066
151.6649017334 152.616394043 153.5650939941 154.5108947754 155.4541015625
156.3945007324 157.3323059082 158.2673950195 159.199798584 160.1295013428
161.0565948486 161.9808959961 162.9024963379 163.821395874 164.7373962402
165.6506958008 166.5610046387 167.4687957764 168.3733062744
401.7860107422 401.5231018066 401.4059143066 401.4472961426 401.5971984863
401.8825073242 402.3160095215 402.9096069336 403.6763000488 404.6268920898
405.7745056152 407.1289978027 408.7034912109 410.5065002441 412.5513916016
414.8439941406 417.4021911621 420.2370910645 423.3521118164 426.7430114746
```

430.4122009277 434.3363952637 438.5705871582 443.1323852539 448.0799865723 453.4335021973 459.2752990723 465.6391906738 472.6177062988 480.2481994629 488.6064147949 497.7103881836 507.5638122559 518.1273803711 529.237121582 540.7288818359 552.2531738281 563.5068969727 573.5020751953 581.5822753906 585.1201171875 582.4100952148 574.1876220703 559.2523193359 542.4722900391 526.9848022461 512.7252807617 500.5986022949 490.8916931152 484.1742858887 476.5340881348 464.1733093262 451.3287963867 440.7956848145 432.3519897461 425.8228149414 420.3330993652 415.9856872559 411.2210998535 403.1159973145 394.6845092773 388.3678894043 381.2847900391 370.3100891113 359.8158874512 353.3357849121 348.2749023438 342.240814209 336.0393981934 330.0798034668 324.5192871094 320.2550964355 316.530090332 312.8469848633 308.8510131836 304.0654907227 296.896697998 284.9927062988 272.7607116699 264.3566894531 257.6875915527 250.8444061279 244.0717010498 237.4436950684 231.7554016113 228.045501709 219.0102996826 197.5818939209 175.0310974121 162.5959014893 155.2156066895 149.4786071777 144.9396057129 141.2124938965 137.9638977051 134.1407928467 130.4575042725 126.7960968018 123.2633972168 120.2885971069 117.1140975952 112.5807037354 107.4704971313 102.3164978027 97.06894683838 92.05097961426 86.95065307617 81.57032012939 76.26474761963 71.31072235107 66.78318023682 62.90679168701 60.0047416687 58.48040008545 58.37488174438 59,87976837158 62.3462600708 65.20709991455 68.83532714844 73.39788818359 77.69902801514 80.93464660645 86.63738250732 98.2183303833 112.4425964355 124.9344024658 135.5025939941 142.9535064697 144.1483001709 135.3957977295 124.3815994263 119.5521011353 120.1834030151 126.8813018799 136.0411071777 142.3164978027 148.7129058838 157.4259033203 166.8856964111 177.7637023926 185.6775970459 186.1125030518 183.6058044434 180.0399017334 180.7171020508 191.3699951172 204.2942962646 213.2653045654 219.0155944824 222.0126953125 218.2973022461 203.9624938965 186.9073944092 175.4685974121 165.5063934326 154.6461029053 142.9808044434 130.0785064697 118.903503418 112.4501037598 107.9442977905 103.4839019775 99.62339782715 96.22969818115 93.74111175537 92.3723526001 92.32795715332 93.83511352539 95.80874633789 96.94319152832 97.64042663574 97.97422790527 97.9440536499 97.60903930664 97.22048187256 97.09436798096 97.5619430542 98.85846710205 101.4402008057 105.3575973511 112.6343994141 124.0003967285 140.953704834 165.2637939453 191.0117034912 212.5646057129 228.8925018311 235.9691925049 240.5019073486 250.0980987549 258.5784912109 262.4407958984 264.3500976562 265.9570922852 268.9898986816 275.8717041016 277.8370056152 268.4833068848 258.0686035156 257.263092041 257.953704834 250.8482971191 240.5838928223 230.4801940918 222.6463012695 220,2328033447 222.0865936279 228.6705932617 236.4978027344 240.9873962402 244.6109008789 249.6571960449 253.0316009521 254.2330932617 252.2238006592 244.0093994141 234.0545959473 227.0191955566 219.1546020508 209.0540008545 195,1941986084 175,7333068848 157,7187042236 146,4172058105 138,303894043 129.129699707 122.1203994751 121.532699585 121.4248962402 115.6854019165 108 1295013428 101.9058990479 93.3358001709 80.44650268555 65.98193359375 52.91807937622 41.50370025635 31.68741989136 23.35956001282 16.22682952881 10.00734043121 4.041738986969 -1.26651000977 -5.57959413528 -8.98442363739 -11.3151302338 - 12.6408901215 - 13.0341796875 - 12.6073198318 - 11.5319700241

```
-9.84129142761 -7.62556314468 -4.93218183517 -1.81134998798 1.659605026245
5.421538829803 9.353848457336 13.35470962524 17.22647094727 20.79479026794
24.03115081787\ 26.76169013977\ 29.09704017639\ 31.01906013489\ 32.60831069946
33.99988937378 35.23035812378 36.36669921875 37.4103012085 38.38048934937
39.27833175659 40.11674118042 40.88282012939 41.57448959351 42.18397903442
42.70310974121 43.1442489624 43.518699646 43.83951950073 44.12997817993
44.40634918213\ 44.69678115845\ 45.01852035522\ 45.37857055664\ 45.95370101929
46.92835998535 48.11394119263 49.34307861328 50.62049102783 51.91802978516
53.23614120483 54.5636100769 55.90341186523 57.25384902954 58.61909103394
60.00189971924 61.40645980835 62.83646011353 64.29223632812 65.77615356445
67.28502655029\ 68.81755065918\ 70.36949920654\ 71.9361114502\ 73.51141357422
75.09496307373 76.63809967041 78.09069061279 79.50332641602 80.9203414917
82.33762359619 83.75982666016 85.18340301514 86.60674285889 88.02638244629
89.43817138672 90.83973693848 92.22692871094 93.59893035889 94.95317077637
96.28997039795 97.60852813721 98.90960693359 100.1936035156 101.4614028931
102.7137985229 103.9515991211 105.1755981445 106.3865966797 107.5851974487
108.7720031738 109.9476013184 111.1122970581 112.2667999268 113.4112014771
114.5460968018 115.6716003418 116.7881011963 117.8957977295 118.9951019287
120.0860977173 121.1691970825 122.2444992065 123.3125 124.3731994629 125.4271011353
126.4742965698 127.5151977539 128.5498962402 129.5787963867 130.6020965576
131.6199951172 132.6327972412 133.6405944824 134.6437988281 135.6423034668
136.6365966797 137.6266021729 138.6125946045 139.5948028564 140.5731964111
141.5478973389 142.5191955566 143.4871063232 144.4515991211 145.4129943848
146.3712005615 147.3264007568 148.2785949707 149.2279968262 150.1744995117
151.1183013916 152.0594024658 152.9978027344 153.93359375 154.866897583
155.7975006104 156.7254943848 157.6510009766 158.5738983154 159.4940948486
160.4116973877 161.3265991211 162.2388000488 163.1481933594 164.0549926758
164.9591064453 165.858001709 166.7554016113
413.5284118652 413.3001098633 413.1560058594 413.1358947754 413.2456054688
413.4971008301 413.904296875 414.4768066406 415.229095459 416.1690063477
417.311706543 418.6630859375 420.2395019531 422.0445861816 424.095489502
426.3924865723 428.9580993652 431.797088623 434.9175109863 438.3091125488
441.9765930176 445.8844909668 450.0946044922 454.6105041504 459.4945983887
464.7475891113 470.4531860352 476.621307373 483.338104248 490.611907959
498.4952087402 506.979095459 516.0117797852 525.5432128906 535.3037719727
545.1566772461 554.4852905273 563.071105957 569.5419921875 573.5682983398
572.7385864258 564.7642822266 553.224609375 540.4846191406 527.6262207031
515.4146728516 503.9635009766 493.1943054199 483.2119140625 474.7785949707
465.3327026367 452.4331970215 439.9819030762 431.2561950684 424.5683898926
419.1224975586 414.0895080566 408.6610107422 402.9583129883 396.3507995605
388.9985961914 380.7936096191 372.0812988281 363.2449951172 354.8380126953
347.092010498 339.8620910645 333.4256896973 327.4418945312 322.1994934082
317.8669128418 314.7961120605 312.2901000977 309.1242980957 306.2221069336
305.2318115234 301.5289916992 289.3711853027 276.2474060059 268.5918884277
262.7430114746 256.3927001953 249.6452941895 241.895904541 232.891204834
224.670501709 210.3226928711 179.5773925781 151.2234954834 144.9512939453
```

145.3894958496 142.2214050293 138.7816009521 134.9813995361 130.9960021973 126.528503418 122.579498291 118.9957962036 115.9842987061 114.0355987549 111.9445037842 108.0932998657 103.4244003296 98.48243713379 93.38333892822 88.53515625 83.75628662109 79.00070953369 74.29438781738 69.69436645508 65,40630340576 61.78150939941 58.92818069458 57.08866882324 56.37134933472 56,96844100952 58.4949798584 60.54386901855 63,11241149902 66.2967376709 69.85782623291 74.24967956543 80.58500671387 90.00360107422 100.9138031006 110.5044021606 118.3606033325 122.9694976807 123.1256027222 116.9002990723 109.8993988037 109.3844985962 112.2602005005 116.5220031738 122.8917007446 129.9058990479 138.0617980957 147.1638031006 158.1298980713 172.3648986816 183.5482025146 185.7140045166 183.5823059082 181.221206665 181.7406005859 188.161605835 196.6047973633 204.1844940186 209.4848937988 212.3571014404 210.0444946289 198.7975006104 185.4396057129 177.1022949219 169.7933959961 162.175201416 152.9250030518 139.2062072754 126.0516967773 118.0904006958 112.8180007935 109.1778030396 106.4265975952 102.5787963867 98.93424224854 96.26334381104 94.36827850342 92.98857879639 92.36566162109 92.77306365967 93.42823791504 93.75187683105 93.83666992188 93.55156707764 93.03476715088 92.6130065918 92.4186630249 92.48356628418 93.55005645752 97.03579711914 101.5715026855 103.5755996704 111.3636016846 132.8406982422 157.1517944336 173.863494873 186.7532043457 197.5437927246 208.441192627 224.1690063477 238.5742034912 244.145401001 246.5180053711 248.988494873 253.2637023926 266.2922973633 275.4812011719 264.5112915039 250.7171936035 249.7559967041 249.366394043 247.4127960205 242.9013977051 233.2973022461 224.3632049561 221.5767974854 221.7230072021 224.1723937988 238.4589996338 245.266494751 252.7911987305 267.4642944336 281.6524047852 289.6870117188 289.7110900879 276.2721862793 259.9266052246 251.3690032959 245.1071929932 241.2189941406 233.0769958496 211.074005127 186.8112945557 170.3744049072 157.1772003174 144.966506958 136.1152038574 131.5691986084 128.7984008789 125.2666015625 120.7837982178 114.2058029175 105.7665023804 96.19410705566 86.2045211792 78.80809020996 70.19770812988 55.43511962891 40.60422897339 30.40518951416 22.04043006897 13.77548980713 6.697910785675 .8817309737206 -3.66654706001 -6.96620607376 -9.17533683777 -10.311920166 -10.5228300095 -10.0796499252 -8.99026679993 -7.30836582184 -5.12200880051 -2.41869211197 .6632289886475 4.104598999023 7.736773967743 11.47661018372 15.14155960083 18.56296920776 21.73467063904 24.52372932434 26.98587036133 29.06266975403 30.83643913269 32.41007995605 33.80067062378 35.07870864868 36.24304962158 37.32986831665 38.32880020142 39.2532081604 40.09677886963 40.87247848511 41.5512008667 42.10977935791 42.57363891602 42.97103118896 43.30661010742 43.59825134277 43.87646102905 44.17861938477 44.54285812378 45.01485824585 45.64958953857 46.49615097046 47.50880050659 48.63418960571 49.84020996094 51.0807800293 52,35266113281 53.63862991333 54.9418182373 56.26065063477 57.59809112549 58.95735931396 60.34135818481 61.75416946411 63.19824981689 64.67643737793 66.18521881104 67.72122192383 69.28057861328 70.86093139648 72.45526123047 74.08055877686 75.66047668457 77.11376190186 78.52139282227 79.95157623291 81.38385772705 82.82053375244 84.25869750977 85.69217681885 87.12023925781 88.53601074219 89.93926239014 91.32438659668 92.69204711914 94.0392074585

```
95.36702728271 96.67491912842 97.96405792236 99.23529052734 100.4896011353
101.728302002 102.952003479 104.1621017456 105.3591003418 106.5438995361
107.7171020508 108.8793029785 110.0308990479 111.1724014282 112.3041000366
113.426399231 114.5394973755 115.643699646 116.7393035889 117.8265991211
118.9057006836 119.9769973755 121.0406036377 122.0969009399 123.1461029053
124.1884002686 125.2242965698 126.2537994385 127.2773971558 128.2951965332
129.3074035645 130.3144989014 131.3166046143 132.3137969971 133.3065032959
134.2947998047 135.2789001465 136.2590026855 137.2353057861 138.2077941895
139.1766967773 140.1421966553 141.1044006348 142.063293457 143.0191040039
143.9718017578 144.9216003418 145.8684997559 146.8126983643 147.7539978027
148.6927032471 149.6287994385 150.5623016357 151.4933013916 152.4217071533
153.3477020264 154.271194458 155.192199707 156.1107025146 157.0267028809
157.9400939941 158.8509063721 159.7590942383 160.6645965576 161.5673980713
162.4676055908 163.3648986816 164.2597045898 165.1513977051
425.228302002 424.8146972656 424.5660095215 424.5 424.5546875 424.7579040527
425.121307373 425.6556091309 426.3724060059 427.2810974121 428.3933105469
429.7171936035 431.2643127441 433.041595459 435.0606994629 437.325592041
439.8522949219 442.649810791 445.7189941406 449.0551147461 452.650390625
456.4776000977 460.5797119141 464.9668884277 469.6777954102 474.7247009277
480.1543884277 485.990814209 492.2705993652 499.0144042969 506.2127990723
513.862487793 521.8461303711 530.0991821289 538.3087158203 546.2943725586
553.4362792969 559.3873901367 563.0798950195 563.9052734375 560.5228271484
551.5153198242 540.2100830078 528.2467041016 516.5010986328 504.895690918
493.6549987793 483.6824035645 473.7944030762 463.7510070801 453.2030029297
441.7196960449 431.4327087402 423.7561950684 417.673614502 412.5017089844
407.2977905273 401.4295959473 395.4161071777 388.958190918 381.4985046387
372.5065002441 363.1785888672 354.6180114746 346.7101135254 339.4348144531
331.9154052734 323.9284057617 316.9786987305 312.2886962891 309.2897033691
307.4248962402 306.4216918945 305.8894042969 305.6265869141 305.1979064941
301.9610900879 292.5017089844 281.466003418 273.138885498 265.9952087402
259.0274047852 251.3253936768 242.4642944336 230.4799041748 213.9730072021
193.1224975586 167.0717926025 145.7680053711 138.7532958984 137.7807006836
135.6271972656 132.6141967773 128.4093017578 123.8486022949 119.505897522
115.7445983887 112.6396026611 111.2919998169 109.7480010986 107.7734985352
103.9499969482 99.1676864624 94.18543243408 89.24622344971 84.91441345215
80.84700012207 76.68972015381 72.54718017578 68.4425201416 64.53341674805
61.00566101074 58.07104110718 56.04317092896 54.92042922974 54.96384811401
55.95994949341 57.82247161865 60.04766082764 62.05654144287 64.82634735107
69.10233306885 74.80252838135 82.47612762451 90.58492279053 98.13432312012
104.3274993896 108.0550003052 109.2127990723 106.0257034302 102.903503418
103.5951004028 105.7939987183 109.064201355 113.745300293 119.667098999
126.7481002808 133.5314025879 144.1490936279 163.1428985596 179.8609008789
184.6087036133 183.2738952637 180.1423950195 178.9674987793 184.4674072266
191.0688934326 194.3020935059 195.9266052246 197.0547943115 195.6755065918
188.9942932129 181.0977020264 175.5823059082 170.3878936768 164.9351043701
157.4284973145 145.5886993408 133.1705932617 123.7462997437 116.9824981689
```

113.2624969482 110.814201355 107.81199646 104.3834991455 100.6684036255 97.18473815918 94.45297241211 92.33690643311 90.51486206055 89.44702148438 89.59889984131 90.0795135498 90.25318145752 90.25581359863 90.21363067627 90.23580932617 90.43625640869 90.96341705322 92.08931732178 92.33471679688 89,96357727051 93.02089691162 110.0018997192 130.0850982666 142.8348999023 150.908203125 152.5054931641 156.1069030762 169.5139007568 184.0924987793 192.8780059814 198.6979064941 203.8231964111 209.5354003906 217.295501709 226.5621948242 237.1076965332 245.4539031982 250.1051025391 249.8686981201 244.6181945801 236.9308013916 228.5424957275 222.0948944092 219.0554046631 221.3829956055 230.4598999023 243.2232055664 243.4904022217 245.4268951416 260.7820129395 278.4442138672 290.5246887207 292.7770996094 280.7072143555 265.6568908691 259.1391906738 256.6878967285 255.7653961182 252.3805999756 243.6804962158 229.1266937256 208.6063995361 188.5559997559 174.2575073242 163.1761932373 152.7064971924 144.1148986816 137.7156066895 132.016494751 125.6186981201 118.6669006348 111.2833023071 104.1313018799 97.36419677734 87.97396087646 74.19090270996 59.30662155151 47.0385093689 36.21784973145 25.25037956238 15.63885974884 8.445364952087 2.904378890991 -1.37046504021 -4.50115823746 -6.51256608963 -7.49735498428 -7.81231117249 -7.44978380203 -6.44948911667 -4.86463022232 -2.69411110878 -4.9297001e-02 3.014816999435 6.348390102386 9.816027641296 13.28411006927 16.57505989075 19.68272018433 22.48447036743 25.0101108551 27.19734954834 29.11455917358 30.82048988342 32.34516143799 33.74417114258 35.02328872681 36.21569824219 37.31388092041 38.32627105713 39.25431060791 40.10802841187 40.85445022583 41.46063995361 41.95986175537 42.37879943848 42.73501968384 43.0535697937 43.36275100708 43.69665145874 44.10390090942 44.62601089478 45.26417922974 46.05739974976 46,97196960449 48.00587844849 49,13348007202 50,30516815186 51,51660919189 52,75038909912 54.00870895386 55.28826141357 56.59199142456 57.92107009888 59.27793121338 60.66353988647 62.08657073975 63.55546188354 65.06099700928 66.59474182129 68.15426635742 69.73648834229 71.33529663086 72.95127868652 74.53234863281 76.02728271484 77.48407745361 78.94590759277 80.40653991699 81.86743927002 83.32462310791 84.77432250977 86.21346282959 87.6368637085 89.04300689697 90.4278793335 91.79152679443 93.13220214844 94.45099639893 95.74828338623 97.02535247803 98.28372192383 99.52448272705 100.7492980957 101.9590988159 103.1551971436 104.3382034302 105.5093002319 106.6688995361 107.8178024292 108.9563980103 110.0849990845 111.2041015625 112.3140029907 113.4148025513 114.5070037842 115.5905990601 116.6660003662 117.7332992554 118.7929000854 119.8449020386 120.8896026611 121.9272994995 122.9582977295 123.9826965332 125.0010986328 126.0133972168 127.0202026367 128.0214996338 129.0177001953 130.0090942383 130.995803833 131.9781036377 132.9561004639 133.9300994873 134.9002075195 135.8665924072 136.829498291 137.7890014648 138.7451934814 139.6981964111 140.6481018066 141.5950927734 142.5393066406 143.4806060791 144.4192047119 145.3551025391 146.2884979248 147.2194061279 148.1477050781 149.0735931396 149.9971008301 150.9181976318 151.8368988037 152,7532958984 153,6672058105 154,578704834 155,4877929688 156,3943939209 157.2984008789 158.199798584 159.0986938477 159.9949035645 160.8883972168 161.7794036865 162.6652984619 163.5498046875

```
436.3568115234 435.9700012207 435.6755065918 435.5205993652 435.5073852539
435.646697998 435.9509887695 436.4284057617 437.0916137695 437.9465942383
439.0065002441 440.275604248 441.7673950195 443.4840087891 445.4395141602
447.6325073242 450.0813903809 452.7887878418 455.758605957 458.9801940918
462.4486083984 466.1296081543 470.0582885742 474.2320861816 478.6859130859
483.4222106934 488.4765930176 493.857208252 499.5768127441 505.6447143555
512.0089111328 518.6663208008 525.4315185547 532.2647705078 538.7593994141
544.8099975586 549.7034301758 553.2221069336 554.4434204102 552.983581543
548.4533081055 540.3991699219 530.5274047852 519.2418823242 507.5108947754
495.120300293 483.1279907227 473.2203063965 463.2987976074 452,1771850586
441.2727050781 432.0386047363 424.1676025391 417.1767883301 411.1393127441
405.8807067871 400.6129150391 394.5213012695 387.987487793 380.9436950684
372.9237976074 363.5603942871 353.858001709 345.1907958984 337.0744018555
330.0976867676 323.103302002 314.5846862793 307.4068908691 303.7279052734
302.0705871582 301.3244018555 301.8392944336 303.8923034668 305.5922851562
304.6041870117 301.1393127441 294.5534973145 286.1690979004 277.2475891113
267.9672851562 259.2936096191 249.8139038086 239.3842010498 224.7725067139
201.0838928223 176.0314025879 158.43800354 145.7225036621 136.9226074219
131.9734039307 128.9360961914 126.1300964355 121.825302124 117.1427993774
113.1393966675 109.5317993164 106.3379974365 107.8056030273 106.113899231
103.8462982178 99.64595794678 94.76519012451 89.90590667725 85.30841827393
81.62104034424 78.19738769531 74.55200958252 70.90129852295 67.32006835938
63.80318069458 60.40615081787 57.42161941528 55.28549957275 53.95907974243
53.63623046875 54.24636077881 56.00371170044 58.09666061401 59.41178131104
61.41492080688 65.31517028809 70.26547241211 76.12358856201 82.20918273926
88.11778259277 93.38126373291 97.15548706055 99.54637908936 99.50340270996
99.07322692871 99.81629180908 101.214302063 103.793296814 107.4140014648
112.0001983643 117.4474029541 121.4822006226 129.5975952148 149.7519989014
169.3188934326 176.2111053467 177.2895050049 174.8647003174 172.3242950439
176.8370056152 181.4443054199 180.3130950928 178.412902832 178.1766967773
177.81590271 175.9250030518 173.2837982178 170.5839996338 167.2864074707
163.8730010986 158.349395752 149.2747039795 138.8916931152 129.0354003906
121.1218032837 116.8884963989 114.3510971069 111.9493026733 109.1896972656
104.9972000122 100.5156021118 96.89246368408 93.43081665039 89.42875671387
86.55861663818 86.4172668457 87.33351898193 88.19022369385 89,06667327881
89.78189086914 90.41809082031 91.15846252441 91.15441894531 89.90590667725
87.56416320801 83.6138381958 83.88497924805 96.02490997314 110.3759002686
118,7285995483 121,8986968994 113,9688034058 107,7917022705 115,4880981445
127.0055999756 136.2194976807 144.7301940918 152.5458984375 158.9264984131
159.300994873 165.3849029541 194.6959075928 224.2855072021 234.4777069092
236.7774963379 231.9839935303 226.6347961426 222.0048065186 216.6031036377
214.054901123 215.9790039062 225.2682952881 233.8298034668 237.4396972656
232.5346984863 244.9391937256 261.2041931152 273.3815917969 278.4260864258
270.8146057129 260.4700927734 257.8728027344 258.0714111328 257.925201416
258.7773132324 264.4515991211 263.6416931152 243.8126983643 219.887802124
205.0449066162 191.7303924561 175.3058929443 160.4575958252 149.6959991455
```

141.9622955322 135.7373962402 130.6567993164 125.4206008911 119.3401031494 111.4190979004 101.4177017212 90.39437866211 78.02442169189 65.30544281006 52.51126861572 38.98630905151 26.86730003357 17.80632972717 10.96755981445 5.502921104431 1.579960942268 -1.34905004501 -3.36014199257 -4.65502786636 -5.25311994553 -5.07055091858 -4.23428821564 -2.64241194725 -.493198990822 2.194416046143 5.223739147186 8.443851470947 11.73332023621 14.90445995331 17.94241905212 20.70713996887 23.23687934875 25.47270965576 27.47156906128 29,26602935791 30.88232040405 32.3787689209 33.74752044678 35.0383682251 36.22407913208 37.32400131226 38.33029174805 39.25674819946 40.06755828857 40.72751998901 41.26781082153 41.71981048584 42.10699081421 42.46947097778 42.83066177368 43.21405029297 43.66231155396 44.2103805542 44.85282897949 45.60916900635 46.46519088745 47.42631912231 48.47283172607 49.56797027588 50.71244812012 51.88750076294 53.09563827515 54.33142852783 55.59706115723 56,89221954346 58.21891021729 59.57426071167 60.97169876099 62.42433929443 63.91835021973 65.44233703613 66.99416351318 68.5726776123 70.16291046143 71,75801849365 73,33601379395 74,88398742676 76,40789794922 77,9176864624 79,41681671143 80.90854644775 82,39138031006 83,86022949219 85,31419372559 86.7458114624 88.15621185303 89.5401763916 90.89965820312 92.23296356201 93.54194641113 94.82801055908 96.09240722656 97.33766937256 98.56463623047 99.77565765381 100.9713973999 102.1536026001 103.3227996826 104.4803009033 105.6266021729 106.7623977661 107.8880004883 109.0039978027 110.1107025146 111.2082977295 112.2970962524 113.3774032593 114.4492034912 115.5129013062 116.5686035156 117.6166000366 118.6572036743 119.6904983521 120.716796875 121.7363967896 122.7496032715 123.7567977905 124.758102417 125.7537994385 126.7442016602 127.729598999 128.7102966309 129.6864013672 130.6582946777 131.6260070801 132.5899047852 133.5500030518 134.5066070557 135.4598999023 136.4098052979 137.3567047119 138.3005981445 139.2415924072 140.1797027588 141.1152038574 142.0480041504 142.978302002 143.9060974121 144.8314971924 145.7543945312 146.6750030518 147.5933074951 148.5092926025 149.4230041504 150.3345031738 151.2436065674 152.1504974365 153.0549926758 153.9571990967 154.8569030762 155.7541046143 156.6488037109 157.5408935547 158.4304046631 159,3173980713 160.2014007568 161.0830993652 161.9617004395 447.4352111816 446.8286132812 446.4014892578 446.1762084961 446.0802001953 446.1411132812 446.3687133789 446.7720031738 447.3604125977 448.141204834 449.1235046387 450.3132019043 451.7189941406 453.3453063965 455.2002868652 457.2854919434 459.6123962402 462.1860046387 465.0039978027 468.0603027344 471.341796875 474.8226013184 478.5112915039 482.3941955566 486.5000915527 490.8432922363 495.4291992188 500.2615966797 505.324798584 510.6174926758 516.0653076172 521.6403808594 527.1596069336 532.5347900391 537.4252929688 541.6411132812 544.6685180664 546.169128418 545.6428222656 542.6118164062 537.3916015625 529.6865234375 520.44140625 510.129699707 498.6810913086 486.2786865234 474.0982971191 463.4431152344 452.9233093262 441.516998291 431.0318908691 423.1590881348 416.6897888184 410.2846069336 404.3230895996 399.5210876465 394.5732116699 388.0567016602 380.6900939941 372.3811950684 363,2892150879 353.8806152344 344.3349914551 335.237487793 326.6564941406 318.866394043 311.9679870605 306.3586120605 302.5155944824 300.6547851562

300.3257141113 300.7650146484 302.2047119141 304.578704834 306.1312866211 305.1166992188 301.9592895508 296.2398071289 288.7224121094 279.8853149414 269.391204834 257.9801940918 245.9369049072 234.0218048096 218.3029022217 193.8267974854 169.5567016602 153.2122039795 141.4772949219 133.1773986816 127.2684020996 123.3163986206 120.3003997803 116.2063980103 111.8748016357 107.8990020752 104.1479034424 100.5895004272 103.9991989136 102.0039978027 99.2229385376 94.87670135498 90.26672363281 86.19827270508 82.48745727539 79.16097259521 75.96626281738 72.65843200684 69.37761688232 66.21788024902 63.06414031982 59.82670974731 56.88803863525 54.70159912109 53.24256134033 52.65562820435 52.90496826172 54.06745147705 55.60625076294 56.92530059814 58.84288024902 62.08903884888 66.09745025635 70.77982330322 75.72120666504 80.82633972168 85.8844909668 90.41103363037 94.00882720947 95.17568969727 95.50052642822 96.48722839355 97.71650695801 99.97001647949 103.0422973633 106.8964996338 111.0559005737 114.4422988892 119.8834991455 130.0330963135 141.6074981689 151.4555969238 158.2075042725 159.7171936035 158.8903045654 159.5652008057 159.5601959229 157.7422943115 156.5117034912 157.6605072021 159.8733978271 161.0227966309 161.600402832 161.8583068848 161.2738952637 160.4367980957 157.5352935791 150.4188995361 141.5500030518 132.9882965088 125.5709991455 120.8615036011 117.6797027588 114.9425964355 112.0781021118 108.4653015137 104.1380996704 98.83547210693 93.37213134766 88.79221343994 85.770652771 85.37016296387 86.51751708984 88.23150634766 90.13845062256 91.749168396 93.15838623047 94.03745269775 93.74884796143 92.12854766846 89.70942687988 86.82910919189 86.58158874512 93.18006896973 100.8179016113 105.03150177 104.9617004395 97.39980316162 90.82933807373 93.36679077148 99.26586914062 101.8074035645 105.8273010254 114.0375976562 120.3217010498 118.1483001709 121.0618972778 139.8309936523 161.3088989258 172.5382995605 181.3244934082 196.1257019043 206.6513977051 210.4257049561 208.2035064697 206.7651062012 208.9998016357 214.7109985352 222.2050018311 225.3323974609 225.7928009033 233.5496063232 244.8287963867 254.1255950928 259.5231018066 256.9070129395 252.2602996826 250.7135009766 250.3713989258 250.7225036621 254.2386016846 263.0151062012 267.1477966309 257.2489929199 240.6596984863 225.7386932373 209.6118011475 190.6141052246 172.3200073242 158.5941925049 149.3876037598 144.7028961182 141.9770965576 137.7610931396 131.8592987061 123.9352035522 114.9364013672 106.0975036621 95.96212768555 83.56799316406 69.79930877686 55.41130065918 41.71923828125 29.61687088013 19.88784980774 13.60982036591 9.275899887085 5.32680606842 2.073067903519 -.482645988464 -2.25832796097 -3.11865901947 -3.13297390938 -2.22395205498 -.578199028969 1.702826023102 4.442602157593 7.432243824005 10.55442047119 13.59691047668 16.53565979004 19.23924064636 21.73048973083 23.96150016785 25.98205947876 27.80788993835 29.47352981567 31.02084922791 32.45534896851 33.81764984131 35.08126068115 36.24797058105 37.32175827026 38.30907058716 39.1802406311 39.89767074585 40.49016189575 40.98405075073 41.41371917725 41.82275009155 42,23419189453 42,67583084106 43,17015075684 43,74523925781 44,39339065552 45.12844085693 45.9421005249 46.8431892395 47.81711959839 48.84539031982 49.92441177368 51.04164886475 52.1973991394 53.38703918457 54.61177825928 55.87092971802 57.16571044922 58.49501037598 59.86808013916 61.29219818115

```
62 76016998291 64.26448822021 65.80187988281 67.37149810791 68.95720672607
70.55151367188 72.14771270752 73.73365020752 75.31017303467 76.87055206299
78.41451263428 79.94499206543 81.45909881592 82.95247650146 84.42304992676
85.86519622803 87.27942657471 88.6628036499 90.01702880859 91.3420791626
92.6402130127 93.91398620605 95.16512298584 96.39656829834 97.60954284668
98.80644989014\ 99.98819732666\ 101.15650177\ 102.3121032715\ 103.456199646
104.589302063\ 105.7121963501\ 106.8252029419\ 107.9288024902\ 109.0233001709
110.1090011597 111.1859970093 112.2546005249 113.3147964478 114.3671035767
115.4113006592 116.4479980469 117.4772033691 118.4991989136 119.5142974854
120.5226974487 121.5248031616 122.5207977295 123.511100769 124.4959030151
125.475402832 126.4501037598 127.4200973511 128.3856964111 129.3471069336
130.3045959473\ 131.2583007812\ 132.2084960938\ 133.1551971436\ 134.0988006592
135.0393066406 135.9768066406 136.9114990234 137.8435058594 138.7727966309
139,6996002197 140.6239929199 141.5458984375 142.4654998779 143.3827972412
144.2978973389 145.2106933594 146.121307373 147.029800415 147.9362030029
148.8403015137 149.7422943115 150.6421051025 151.5395965576 152.4346923828
153.3276062012 154.2180023193 155.1058959961 155.9913024902 156.8740997314
157.7543029785 158.6320037842 159.504699707 160.3760986328
457.8757019043 457.2858886719 456.7934875488 456.452911377 456.2616882324
456.2289123535 456.3648071289 456.6756896973 457.1716003418 457.8562927246
458.7398071289 459.8239135742 461.1184997559 462.6232910156 464.3475952148
466.2880859375\ 468.4563903809\ 470.8512878418\ 473.4729003906\ 476.3110961914
479.353302002 482.5736999512 485.9643859863 489.4923095703 493.1874084473
497.0667114258 501.1116943359 505.3212890625 509.6512145996 514.1024780273
518.5620117188\ 523.018371582\ 527.2465820312\ 531.1998291016\ 534.5145874023
537.078125 538.4334106445 538.3594970703 536.5493774414 532.6121826172
526,9730224609 519.4553222656 510.6759033203 500.9096069336 490.0765075684
478.1000976562 465.754486084 454.1848144531 442.9724121094 431.8521118164
422.2619018555 415.4598999023 409.888092041 403.6442871094 397.924987793
393.7073059082 388.9486083984 381.9294128418 373.0997924805 362.978302002
352.437713623\ 343.0491943359\ 334.0303039551\ 324.7916870117\ 316.1075134277
308.0564880371 302.1137084961 300.1936035156 300.2132873535 300.3068847656
301.1784973145 302.5903015137 304.3858947754 306.1679077148 307.0015869141
305.8775939941\ 302.701385498\ 297.1148071289\ 289.5234985352\ 280.2139892578
269.0273132324 255.7362060547 241.2214050293 227.737197876 210.9152069092
187.2967071533 164.3778991699 148.1100006104 136.7232971191 128.879699707
123.1567001343 118.7649002075 115.0011978149 111.0395965576 107.172203064
103.3245010376\ 99.45265197754\ 102.3787002563\ 100.0492019653\ 97.69264984131
94.79747772217 90.669090271 86.45879364014 83.20126342773 80.20957946777
77.05098724365 73.92463684082 70.83236694336 67.8037109375 64.96523284912
62.11619949341 59.09616088867 56.3032989502 54.19318008423 52.6983795166
51.95185089111 51.86906051636 52.37844848633 53.39474868774 54.81356811523
56.74283981323 59.30857086182 62.42853927612 66.25659942627 70.60809326172
75.44679260254 80.59987640381 85.80078887939 90.13684082031 91.65598297119
92.26116943359 93.51242828369 94.9593963623 97.40869903564 100.3152999878
103.7227020264\ 107.2276992798\ 110.5774993896\ 113.4580001831\ 112.8118972778
```

```
114.6390991211 125.4511032104 136.608001709 141.7229003906 142.9853973389
140.5307006836 136.970993042 135.8202056885 136.2431030273 138.7503967285
142.537399292 145.1071929932 147.7079925537 150.2196044922 152.1484069824
154.0677032471 153.7619018555 148.961807251 142.0749053955 135.6430969238
129.5110015869 124.5397033691 120.5491027832 117.2132034302 114.0207977295
111.0307006836 106.8649978638 99.82903289795 92.92288970947 88.6106262207
86.24082946777 85.79019927979 87.10778045654 89.77340698242 92.99076080322
95.57836914062 97.3862991333 97.97292327881 97.56139373779 96.52494812012
95.09745788574 94.49999237061 94.44744110107 96.16069793701 97.84021759033
98.44200897217 97.35455322266 93.29989624023 89.47749328613 88.91574859619
88.64798736572 83.76892089844 80.96141052246 87.39183044434 93.94629669189
91.55637359619 89.98652648926 92.64498138428 98.88585662842 106.8258972168
120.5194015503 155.5254058838 177.633895874 189.2861022949 191.9862060547
191.5252990723 196.4082946777 203.0944976807 210.213104248 213.4539031982
216.6983947754 221.1873016357 225.9273986816 230.8300018311 235.2523956299
237.1109008789 237.678604126 236.6690979004 236.1578063965 237.6784057617
241.7299041748 249.3701019287 254.962600708 255.0809020996 248.8101959229
236.4078063965 219.4954071045 200.4452972412 181.9716033936 167.662399292
158.1996002197 154.3815002441 152.679397583 147.9886932373 141.8992004395
134.4954071045 126.5884017944 119.9583969116 112.0594024658 100.8321990967
87.44817352295 73.19777679443 58.6717414856 43.91413879395 31.5949306488
24.15288925171 18.91599082947 13.37051010132 8.545455932617 4.477108001709
1.279348015785 -.715902984142 -1.70170998573 -1.46126794815 -.313953012228
1.597077965736 4.076800823212 6.851408004761 9.8147315979 12.70773983002
15.51204013824 18.10429954529 20.50705909729 22.67070960999 24.64767074585
26.43971061707 28.08731079102 29.64022064209 31.09177970886 32.51287841797
33.83546829224 35.07278060913 36.2116317749 37.25149154663 38.1718788147
38.94630813599 39.59202957153 40.14426040649 40.63417053223 41.10474014282
41.58005142212 42.08232879639 42.62755966187 43.22769165039 43.8847618103
44.60887145996 45.39485931396 46.24753952026 47.16086959839 48.12657165527
49.1439781189 50.2036895752 51.30725097656 52.44989013672 53.63319015503
54.85530090332 56.11833953857 57.4208984375 58.76720809937 60.15670013428
61.59056091309 63.06678009033 64.58261871338 66.14096832275 67.72460174561
69.33123016357 70.95088195801 72.57830047607 74.20500183105 75.81773376465
77.41397857666 78.98899841309 80.5401763916 82.06002044678 83.54956054688
85.00108337402 86.41864013672 87.79872131348 89.14527130127 90.45964813232
91.74449920654 93.00473022461 94.24122619629 95.45852661133 96.65706634521
97.84002685547 99.00787353516 100.1625976562 101.304901123 102.4358978271
103.556098938 104.6664962769 105.7671966553 106.8588027954 107.9414978027
109.0155029297 110.0810012817 111.1381988525 112.1872024536 113.2281036377
114.2612991333 115.2866973877 116.3048019409 117.3156967163 118.3197021484
119.3171005249 120.3080978394 121.2930984497 122.2724990845 123.2462997437
124.2151031494 125.1790008545 126.1383972168 127.09349823 128.0444946289
128.9916992188 129.9353027344 130.87550354 131.8123931885 132.746307373
133.6773071289 134.6054992676 135.5310058594 136.4539031982 137.3744049072
138.2924957275 139.2082977295 140.1219024658 141.033203125 141.9425048828
```

```
142 8495941162 143.754699707 144.657699585 145.5587005615 146.4575958252
147.3544006348\ 148.249206543\ 149.1417999268\ 150.0323028564\ 150.920501709
151.8063964844 152.6900024414 153.571105957 154.4497070312 155.3256988525
156.1992034912 157.0699005127 157.9384002686 158.803604126
468.2590942383 467.4193115234 466.7684936523 466.3335876465 466.0328979492
465.8926086426 465.9201965332 466.1224060059 466.5057983398 467.0751037598
467.8359985352 468.791595459 469.946685791 471.3026123047 472.8630065918
474.6264953613 476.5968017578 478.7724914551 481.149810791 483.7228088379
486.4717102051 489.3707885742 492.4016113281 495.5331115723 498.7768859863
502.1391906738 505.5945129395 509.1299133301 512.6945800781 516.2680053711
519.7473144531 523.0853271484 526.1032104492 528.7044067383 530.6312866211
531.7133178711 531.6776733398 530.2761230469 527.4016723633 522.7794799805
516.7532958984 509.283203125 500.7314147949 491.3175964355 481.0903930664
470.3364868164 458.6647033691 445.8089904785 433.5097961426 423.5539855957
415.5592956543 409.312713623 403.9316101074 398.3125915527 393.2385864258
389.3645935059 384.5365905762 376.5721130371 365.9025878906 352.812286377 340
330.6123046875 322.4837036133 313.7525024414 305.9624023438 300.4479064941
297.5982971191 297.5867004395 299.0999145508 300.6405944824 302.3286132812
304.3848876953\ 306.3218994141\ 307.7380981445\ 308.087310791\ 306.7280883789
303.2822875977 297.2304077148 288.9688110352 278.2302856445 266.1080932617
254.1858062744 240.5254974365 223.8143005371 203.2637023926 176.7848968506
152.3721008301\ 138.8730010986\ 131.0610961914\ 125.1156005859\ 120.2834014893
115.193901062 110.3220977783 106.2151031494 102.6234970093 98.84403991699
95.03230285645 97.86842346191 95.274559021 93.47718811035 91.54596710205
88.10899353027 84.4264831543 81.22460174561 78.09094238281 74.98927307129
71.93850708008 69.0004119873 66.18039703369 63.46036911011 60.77774047852
58.07056045532 55.5890083313 53.61965942383 52.15690994263 51.32189941406
51.00273895264 51.18416976929 51.90140914917 53.09938049316 54.74224853516
56.78005981445 59.25761032104 62.39434051514 66.22518920898 70.81365966797
75.78112792969 80.71069335938 84.88427734375 87.24890136719 88.91178131104
90.90453338623 93.10621643066 95.93305969238 98.94896697998 102.1365966797
105,2201004028 107.9673995972 109.0280990601 107.2519989014 107.5680007935
114.4105987549 123.1572036743 128.1051940918 129.5469055176 127.5276031494
124.5628967285 123.271697998 123.1977005005 123.5493011475 125.0961990356
128.0554962158 131.8917999268 135.6481018066 139.3838043213 143.5540924072
146.0220947266 144.5290985107 140.8542938232 136.5523986816 131.6730041504
126.7718963623 122.3326034546 119.0500030518 115.8849029541 112.2637023926
107.1005020142\ 98.78315734863\ 91.23748779297\ 88.1167678833\ 87.09477996826
86.54443359375 87.84340667725 92.38255310059 97.65412139893 101.0766983032
102.9806976318 102.9681015015 102.3813018799 102.4312973022 102.5599975586
102.6237030029\ 101.9884033203\ 101.5419998169\ 100.6751022339\ 99.61517333984
98.78270721436 97.04788208008 95.09396362305 94.30127716064 91.39691162109
84.11544799805 78.3893737793 79.96259307861 82.95416259766 81.15514373779
78.00464630127 76.19660186768 77.20520782471 81.32626342773 92.39058685303
110.105796814 133.4924926758 155.4221038818 167.2465057373 166.654800415
175,9801940918 184.711807251 193.9246063232 197.4353942871 199.5556945801
```

```
202.7180023193 202.3265991211 203.6219024658 206.6620025635 210.5493011475
213.9196014404 214.6177978516 215.6851959229 220.8769073486 227.5169067383
233.2066040039 238.404800415 242.6143951416 242.4770965576 234.8600006104
221.6878051758 205.6862030029 190.1531982422 179.5354003906 172.3023071289
166.9963989258 162.6645965576 156.9723968506 150.442199707 143.6472930908
137.0852050781 131.4689941406 125.1511001587 116.7964019775 105.7230987549
91.23615264893 75.63423919678 60.99951934814 48.29296112061 38.68603134155
30,74508094788 22.99614906311 16.06101989746 10.17683982849 5.434422969818
2.106357097626 0.104785002768 -.357989013195 .3443900048733 1.905238986015
4.145835876465 6.743255138397 9.554340362549 12.27754974365 14.90054988861
17.33050918579 19.58427047729 21.62644004822 23.49892044067 25.18844032288
26.75601005554 28.2509803772 29.68572998047 31.12531089783 32.49800109863
33.8003692627 35.01239013672 36.09378051758 37.05535125732 37.87231063843
38.56549072266 39.18341827393 39.75072860718 40.30130004883 40.85313034058
41.42375946045 42.02059936523 42.65327072144 43.3237991333 44.04288864136
44.80686187744 45.62044143677 46.48210906982 47.39347839355 48.3540802002
49.36190032959 50.41598129272 51.51433944702 52.6569519043 53.84302902222
55.0728302002 56.34397125244 57.65734100342 59.01205825806 60.41102981567
61.85485076904 63.34764099121 64.89424133301 66.48042297363 68.10192108154
69.75119018555 71.42395782471 73.10562896729 74.77559661865 76.42768096924
78.05071258545 79.64074707031 81.18914031982 82.69663238525 84.15795135498
85.57652282715 86.95101165771 88.28649902344 89.5870513916 90.85619354248
92.1003036499 93.32103729248 94.52291870117 95.70681762695 96.87545776367
98.02958679199 99.17096710205 100.300201416 101.4185028076 102.5263977051
103.6246032715 104.7135009766 105.7935028076 106.8647003174 107.9273986816
108.9817962646 110.0279006958 111.06590271 112.0959014893 113.1181030273
114.132598877 115.1398010254 116.1397018433 117.1327972412 118.1193008423
119.0994033813 120.073600769 121.0419998169 122.0050964355 122.9630966187
123.9163970947 124.865196228 125.8097000122 126.7503967285 127.6873016357
128.620803833 129.550994873 130.4781036377 131.4022979736 132.3238067627
133.2425994873 134.1589050293 135.0727996826 135.9844055176 136.8937988281
137.8011016846 138.7062072754 139.6094055176 140.5104980469 141.4096984863
142.3070068359 143.2023010254 144.095703125 144.987197876 145.8766937256
146.7642059326 147.6497039795 148.5330963135 149.4143066406 150.2933044434
151.1699981689 152.0442962646 152.9161071777 153.7854003906 154.6520996094
155.5164031982 156.3757019043 157.2337036133
477.9534912109\ 477.1188049316\ 476.3839111328\ 475.8095092773\ 475.3879089355
475.1260070801 475.0314025879 475.1080932617 475.3626098633 475.7963867188
476.4154052734 477.2189025879 478.2117004395 479.3911132812 480.7604980469
482.3149108887 484.0556945801 485.9753112793 488.071685791 490.3370056152
492.7482910156\ 495.2770996094\ 497.9016113281\ 500.5940856934\ 503.3432006836
506.1473083496 508.9668884277 511.7954101562 514.5601196289 517.2493286133
519.736328125 521.9963989258 523.8372192383 525.2020263672 525.8486938477
525.6613769531 524.4324951172 521.9727783203 518.2722167969 513.1138916016
506.7936096191 499.2265930176 490.7529907227 481.495300293 471.6630859375
462.0404968262\ 451.2947998047\ 437.7495117188\ 424.9986877441\ 416.5046081543
```

```
410.0271911621 403.9150085449 398.4787902832 393.2582092285 388.2850952148
383.9811096191 377.9961853027 368.5257873535 356.4053955078 341.4620056152
327.3850097656 318.437713623 311.3835144043 303.5863037109 297.5191040039
295.2056884766 295.3554992676 296.3758850098 298.3830871582 300.6976928711
302.9765930176 305.4375 307.3970947266 308.2723083496 307.9802856445 306.1444091797
302.300994873 295.9800109863 286.7672119141 274.049987793 260.5296020508
250.0146026611 236.8265075684 216.5466003418 192.3665008545 164.0782928467
140.2409057617 130.4913024902 125.9187011719 121.0259017944 116.410697937
110.6119995117 105.3035964966 101.408996582 98.10920715332 94.50179290771
90.80455780029 92.54379272461 90.21826934814 89.65267944336 88.88221740723
86.15484619141 82.71192169189 79.25746917725 75.84474945068 72.73805999756
69.81147003174 67.03795623779 64.37831878662 61.74267959595 59.20837020874
56.85350036621 54.73706817627 52.97957992554 51.61354064941 50.75444030762
50.33555984497 50.34727096558 50.82432174683 51.73947906494 53.03926086426
54.63534164429 56.68011856079 59.36888122559 62.76599884033 67.02403259277
71.6104888916 75.83377838135 79.69505310059 82.80738830566 85.60172271729
88.52658081055 91.52298736572 94.88475036621 98.27059936523 101.6106033325
104.3789978027 106.4784011841 107.3367004395 107.3155975342 108.0796966553
110.7488021851 114.4979019165 117.1703033447 118.4045028687 117.9649963379
116.7164001465 115.870300293 115.1294021606 113.0628967285 112.1380004883
114.599899292 118.5584030151 122.5381011963 127.0916976929 132.5856933594
137.0729980469 138.5964050293 138.0955047607 136.2704925537 132.8890991211
128.3934020996 123.6773986816 120.4642028809 117.3271026611 113.1781997681
107.5270996094 98.77935028076 91.0955581665 89.10640716553 89.41818237305
88.8087310791 90.25235748291 96.36165618896 103.0363006592 106.7176971436
108.4574966431\ 107.7097015381\ 106.6787033081\ 107.3326034546\ 108.085899353
108.462600708 107.6624984741 106.7351989746 105.5111999512 104.5487976074
104.2884979248 104.1143035889 103.5025024414 102.4736022949 99.42178344727
92.63893890381 86.40574645996 84.33550262451 83.40606689453 81.64707946777
79.03756713867 76.11312866211 74.88395690918 76.55252838135 80.82985687256
81.21246337891 85.08087921143 98.53740692139 113.6206970215 130.4812011719
143.2816009521 159.878692627 170.5729064941 172.9920043945 176.5330047607
178.5431060791 177.1732025146 177.1679992676 178.5346069336 182.5135955811
186.8190002441 188.4125976562 191.162399292 199.3867034912 207.9118041992
211.2548980713 214.2407073975 220.0800018311 223.6174926758 220.6300048828
213.3011016846 203.1188964844 193.3099975586 189.1213989258 185.2686004639
178.350402832\ 170.4971008301\ 163.1096038818\ 156.4286956787\ 150.4559020996
145.3594055176 140.549697876 135.4053039551 129.915802002 121.7244033813
108.1826019287 92.87214660645 79.49954986572 66.93990325928 54.9849395752
44.08628082275 33.65943145752 24.40748977661 16.41850090027 9.906675338745
5.242616176605\ 2.229182958603\ 1.160192012787\ 1.504904985428\ 2.770101070404
4.821775913239\ 7.193264007568\ 9.782695770264\ 12.28582954407\ 14.65054988861
16.87145042419 18.938829422 20.7972202301 22.5074005127 24.01409912109
25.40508079529 26.77268981934 28.11964988708 29.543800354 30.96191978455
32.37435150146\ 33.66759872437\ 34.78810119629\ 35.75185012817\ 36.60121154785
37.36542892456\ 38.07910919189\ 38.75717926025\ 39.41133117676\ 40.06021881104
```

```
40.70346069336 41.35921096802 42.02492141724 42.71321105957 43.43138122559
44.17795944214 44.95943069458 45.77816009521 46.6414604187 47.55170059204
48.51113128662 49.51966094971 50.57690048218 51.68230056763 52.83422851562
54.03184890747 55.27016067505 56.54988861084 57.8684387207 59.23136901855
60.63833999634\ 62.10300064087\ 63.63544845581\ 65.22218322754\ 66.86724090576
68.55391693115 70.27854919434 72.02082061768 73.75155639648 75.46240234375
77.13704681396 78.76891326904 80.34574890137 81.87209320068 83.33949279785
84.7562789917 86.11981964111 87.43842315674 88.72109985352 89.97068786621
91.19721221924 92.40058898926 93.58692169189 94.75594329834 95.91074371338
97.05158233643 98.18015289307 99.29698944092 100.4031982422 101.4991989136
102.585899353 103.6633987427 104.7322006226 105.7925033569 106.8442993164
107.8880004883 108.9234008789 109.9506988525 110.9701004028 111.9815979004
112.985496521 113.9819030762 114.9711990356 115.9534988403 116.9291992188
117.8985977173 118.8619995117 119.8197021484 120.7720031738 121.7193984985
122.6620025635 123.6003036499 124.5344009399 125.4646987915 126.3914031982
127.3147964478 128.2350006104 129.1522979736 130.0668029785 130.9786987305
131.8881072998 132.7951965332 133.7001037598 134.6027984619 135.5034942627
136.4022064209 137.2989044189 138.1938018799 139.086807251 139.9781036377
140.8674926758 141.7552032471 142.6410064697 143.5249938965 144.4071960449
145.287399292 146.165802002 147.042098999 147.916305542 148.7882995605
149.6580963135 150.5254974365 151.3905029297 152.2530059814 153.1130065918
153.970199585 154.8251037598 155.6768035889
487.5842895508 486.4747009277 485.5589904785 484.8681030273 484.3128051758
483.9169006348 483.6852111816 483.6217956543 483.7297058105 484.0108947754
484.4671936035 485.0982971191 485.9046936035 486.8840026855 488.0349121094
489.3526000977 490.8327026367 492.4674987793 494.250793457 496.1752929688
498.2142028809 500.3388061523 502.5241088867 504.7377929688 506.9587097168
509.1666870117 511.3293151855 513.4307250977 515.4044799805 517.2133789062
518.7576293945\ 519.9807128906\ 520.7457275391\ 520.9652099609\ 520.4812011719
519.1624145508 516.8947753906 513.5230712891 509.0768127441 503.4354858398
496.7861022949 489.1337890625 480.6773071289 471.5461120605 461.9920959473
452.3835144043 441.8299865723 429.4407958984 418.0455932617 410.4422912598
404.500793457 398.5611877441 392.8569030762 387.3724060059 381.5696105957
374.7847900391 365.9432983398 354.1853027344 341.0328063965 328.0740966797
316.6792907715 308.4975891113 302.2387084961 296.4890136719 292.62109375
291.8504943848 293.0255126953 294.8057861328 297.1684875488 299.9663085938
302.6264953613 305.1323852539 306.8544006348 306.9508056641 305.750793457
303.0668029785 298.7856140137 293.3215942383 284.0389099121 268.2651062012
251.8242034912 239.8614959717 224.7312011719 199.9907989502 172.9931945801
150.2772064209 134.0484008789 127.3486022949 123.3467025757 116.0821990967
108.6327972412\ 103.1271972656\ 99.06321716309\ 96.19779205322\ 93.60278320312
90.2141494751 86.40467071533 88.14363098145 86.71795654297 87.02654266357
86.92153167725 84.05339050293 80.0983581543 76.53674316406 73.15844726562
70.15663146973 67.42301940918 64.81160736084 62.310131073 59.89292907715
57.6296005249 55.58296966553 53.78718948364 52.27714157104 51.07231140137
50.25886154175\ 49.80672836304\ 49.72861862183\ 50.04030990601\ 50.75233078003
```

```
51.80215072632 53.12252044678 54.86825942993 57.20899963379 60.14968109131
63.71746063232 67.57431030273 71.46938323975 75.37875366211 79.02768707275
82.66708374023 86.28521728516 89.93112182617 93.845703125 97.89440917969
102.2393035889 105.8324966431 107.7975006104 108.5643005371 108.2218017578
107.6715011597 108.470199585 109.6863021851 110.7726974487 111.7406997681
111.6429977417\ 111.091003418\ 110.720199585\ 110.1948013306\ 109.679901123
109.7403030396 110.7506027222 113.0031967163 116.325302124 120.595703125
125.5446014404 130.2294006348 133.1109008789 134.7713928223 135.6026000977
134.3927001953 130.3385925293 125.4339981079 121.7263031006 118.4716033936
115.5718994141 111.331703186 103.459602356 96.33300018311 93.83278656006
93.65469360352 94.05223083496 96.43213653564 102.1510009766 108.0342025757
111.0955963135\ 111.9842987061\ 110.5830993652\ 108.9617004395\ 108.2332992554
108.0734024048 109.1141967773 109.3324966431 108.525100708 107.6635971069
107.5822982788 108.1172027588 108.4791030884 107.8645019531 105.7460021973
102.4397964478\ 98.50959777832\ 95.17823028564\ 94.844871521\ 94.63128662109
92.38874053955 88.7250213623 83.24487304688 78.36625671387 77.23769378662
76.53550720215 74.448387146 76.46082305908 87.1012802124 99.09461212158
104.9240036011\ 107.1364974976\ 106.0976028442\ 120.8398971558\ 142.6889038086
152.8798065186 152.5986022949 151.3771972656 153.0151062012 154.7966003418
156.5193939209 158.3863067627 159.962097168 162.975402832 169.0402069092
174.7286987305 176.9647979736 179.4190063477 185.4813995361 191.1569976807
191.8327026367\ 190.2516937256\ 187.7808074951\ 186.5117950439\ 190.2649993896
191.3773956299 184.2440032959 174.0650024414 165.3262023926 158.4145050049
153.7165985107 150.2855072021 147.0388031006 143.4846954346 139.1732940674
132.8162994385\ 123.1084976196\ 111.1408996582\ 98.0738067627\ 84.36418151855
70.92437744141 57.77807998657 45.00313949585 33.36759185791 23.05018997192
14.51568984985 8.559782981873 4.69496679306 3.055527925491 3.108319997787
4.227824211121 6.153052806854 8.26393032074 10.54915046692 12.76101016998
14.80667972565 16.72364997864 18.5330696106 20.17383956909 21.66970062256
22.90741920471 24.0267906189 25.17324066162 26.37117958069 27.72044944763
29.18382072449 30.7982006073 32.27566146851 33.33708953857 34.21305084229
35.09843063354 35.96315002441 36.80960083008 37.6314201355 38.42039108276
39.18297958374 39.91460037231 40.63251113892 41.34389877319 42.05590057373
42.7765007019 43.50759887695 44.2606010437 45.04124832153 45.86177062988
46.72676849365 47.64268112183 48.6095199585 49.63122940063 50.70367050171
51.82542037964 52.993309021 54.20112991333 55.44765853882 56.73012924194
58.05421066284 59.42137145996 60.85482025146 62.36674118042 63.95243835449
65.62690734863 67.3618927002 69.14568328857 70.95622253418 72.7543182373
74.52778625488 76.25804901123 77.93343353271 79.53801727295 81.07908630371
82.55166625977 83.96241760254 85.30895996094 86.60395050049 87.86289978027
89.08957672119 90.29501342773 91.47992706299 92.64945983887 93.80372619629
94.94471740723 96.0728302002 97.18914794922 98.29424285889 99.38899230957
100 4738998413 101.5495986938 102.6164016724 103.6745986938 104.7244033813
105.7658996582\ 106.7992019653\ 107.8243026733\ 108.8414001465\ 109.850402832
110.851600647 111.8451004028 112.8311004639 113.8098983765 114.7816009521
115.7466964722 116.7054977417 117.658203125 118.6053009033 119.5470962524
```

```
120.4838027954 121.4159011841 122.3436965942 123.2674026489 124.1874008179
125.1038970947 126.0170974731 126.9273986816 127.8348007202 128.7397003174
129.641998291 130.542098999 131.4400024414 132.3358001709 133.229598999
134.1215057373 135.0115966797 135.8999023438 136.7864990234 137.6714019775
138.5547027588 139.4362945557 140.316192627 141.1945037842 142.0709991455
142.9458007812 143.8188018799 144.6900024414 145.5592041016 146.4263000488
147.2913970947 148.1542053223 149.0148010254 149.8728942871 150.7285003662
151.5816955566 152.4324035645 153.2781982422 154.1226043701
496.4902954102 495.3738098145 494.3569946289 493.5056152344 492.8066101074
492,2644958496 491,883605957 491,6653137207 491,612487793 491,7239074707
492.0008850098 492.4399108887 493.0404968262 493.797088623 494.7070007324
495.762512207 496.9570922852 498.280090332 499.7229003906 501.2763977051
502,9111938477 504,600189209 506,3121948242 508,0172119141 509,6795959473
511.2745056152 512.7614135742 514.1367797852 515.3134155273 516.2677001953
516.8892211914 517.1433105469 516.8956298828 516.0861816406 514.5803222656
512.2822265625 509.1193847656 504.970703125 499.8955993652 493.7948913574
486.8446960449 479.0397033691 470.562286377 461.4934082031 451.9725952148
442.0939941406 431.896697998 421.2875976562 411.6531982422 404.7116088867
398.8487854004 392.8450012207 386.725402832 380.4674072266 373.1065979004
363.1386108398 351.3280944824 337.8215942383 324.6337890625 314.7929077148
306.7589111328 299.4920959473 293.9296875 289.9960021973 288.3363952637
288,7709960938 290,2426147461 291,812286377 293,7189025879 296,558807373
299.6336975098 302.3203125 303.6716003418 303.0452880859 300.374786377
296.1531982422 290.8828125 285.7789916992 277.4204101562 260.0035095215
240.0695037842 224.9308929443 206.915802002 179.2657012939 152.6139984131
137.6141967773 128.6345977783 123.5043029785 119.176399231 109.2791976929
99.63041687012 94.96228790283 92.2599105835 90.2993927002 88.37870788574
85.20935058594 84.91607666016 83.51666259766 82.88430786133 83.57520294189
83.80864715576 80.56429290771 76.33209228516 73.01390075684 69.92460632324
67.21605682373 64.7105178833 62.25860977173 59.96276092529 57.82220077515
55.90369033813 54.20132064819 52.73305892944 51.49792098999 50.50954055786
49.81106948853 49.39847946167 49.2887802124 49.4959487915 50.04233169556
50.90026092529 52.04460906982 53.57389068604 55.6346206665 58.11302947998
60.88611984253 64.09198760986 67.77541351318 71.81931304932 75.88918304443
80.06506347656 84.13870239258 88.27813720703 92.67247009277 97.24179840088
102.5194015503 106.93409729 109.1766967773 109.865196228 109.1289978027
107.8500976562 107.5494995117 107.5743026733 107.7220001221 108.0954971313
107.8975982666 107.6608963013 107.5164031982 107.7137985229 109.3961029053
111.0897979736 110.9654998779 111.3608016968 113.729598999 117.1541976929
120.9017028809 124.7578964233 127.9309005737 130.6405944824 133.4411010742
134.2698974609 131.141494751 126.5257034302 122.7240982056 119.4149017334
117.8246994019 115.4250030518 109.1673965454 103.0397033691 99.94317626953
99.03576660156 100.2583999634 103.2578964233 107.7846984863 112.173500061
114.2875976562 114.6110992432 112.9446029663 109.9452972412 106.4219970703
103.8304977417 105.0602035522 107.1750030518 108.0507965088 108.9882965088
110.4677963257 111.9207000732 112.2824020386 111.3647994995 108.3249969482
```

```
105.1340026855\ 104.2715988159\ 104.6503982544\ 106.899597168\ 108.5217971802
106.6428985596 101.9868011475 94.36782073975 86.40837097168 82.24516296387
80.14311981201 80.1876373291 83.24786376953 90.23045349121 95.21591186523
85.20844268799 76.25863647461 84.60382080078 97.78785705566 108.8310012817
118.568397522 124.8407974243 128.9044952393 132.9225006104 135.5520935059
135.0019989014 134.43699646 135.921295166 138.2183990479 140.6063995361
142.6997070312 143.9689941406 146.3076019287 151.8059997559 157.8193969727
160.7375030518 163.2590026855 166.8592987061 172.0084075928 181.5847015381
187.7436981201 182.2106018066 172.5260009766 165.0570068359 158.7171020508
155.3670043945 153.2490997314 151.0587005615 148.6730041504 144.9656982422
140.1206970215 134.5249938965 126.5262985229 114.5450973511 100.4692993164
86.3921585083 71.86679840088 57.19990158081 43.23746109009 30.1120891571
19.44096946716 12.17611026764 7.782440185547 5.78160905838 5.590766906738
6.588871002197 8.329571723938 9.96303653717 11.60114002228 13.39669036865
15.09146976471 16.76823997498 18.36967086792 19.71711921692 20.90346908569
21.76907920837 22.50296020508 23.37059020996 24.36360931396 25.60746002197
27.05069923401 28.8099899292 30.44717025757 31.49831008911 32.36437988281
33.36626052856 34.3804397583 35.39904022217 36.40172958374 37.3447303772
38.24893188477 39.07746124268 39.86901092529 40.62363815308 41.35427093506
42.0743598938 42.78992080688 43.51985168457 44.268699646 45.05427932739
45.88008117676 46.75526809692 47.6858215332 48.67720031738 49.72431182861
50.82041931152 51.96097946167 53.14057922363 54.35715866089 55.60879135132
56.89939117432 58.23242950439 59.62646865845 61.10060119629 62.68114852905
64.39169311523 66.19415283203 68.04714202881 69.92195129395 71.7837677002
73.61676025391 75.4048614502 77.126121521 78.76161956787 80.31965637207
81.78987884521 83.18656158447 84.50800323486 85.77111816406 87.00272369385
88.20358276367 89.38751983643 90.55377197266 91.70726776123 92.84742736816
93.97556304932 95.09185791016 96.19683837891 97.29112243652 98.37525177002
99.44980621338 100.515296936 101.5720977783 102.620300293 103.6602020264
104.6919021606 105.7154006958 106.7305984497 107.7378005981 108.7369003296
109.7281036377 110.7114028931 111.6872024536 112.6556015015 113.6171035767
114.5717010498 115.5199966431 116.4623031616 117.3988037109 118.3300018311
119.2563018799 120.1779022217 121.095199585 122.0085983276 122.918296814
123.8246002197 124.7277984619 125.6280975342 126.5257034302 127.4208984375
128.3137054443 129.2044067383 130.0930023193 130.9797973633 131.8647003174
132.7478027344 133.6293029785 134.5092010498 135.3874969482 136.2642974854
137.1396026611 138.0133056641 138.8854980469 139.7561035156 140.6251983643
141.4925994873 142.3583068848 143.2223052979 144.0843048096 144.9445037842
145.8025054932 146.6584014893 147.5119934082 148.3632965088 149.212097168
150.0583953857 150.9019012451 151.7431945801 152.5812988281
505.3275146484 503.9172058105 502.7011108398 501.7139892578 500.8605957031
500.161895752 499.6192932129 499.2340087891 499.0057983398 498.9331970215
499.0140075684 499.2443847656 499.620300293 500.1355895996 500.7836914062
501.5557861328 502.4421081543 503.4303894043 504.508392334 505.6642150879
506.8684082031 508.0931091309 509.3075866699 510.4786987305 511.5707092285
512.5507202148 513.3792114258 514.0313720703 514.4387207031 514.5557250977
```

```
514.3065795898 513.6436767578 512.4719848633 510.7143859863 508.2898864746
505.1113891602 501.1434020996 496.3048095703 490.6447143555 484.1206054688
476.8511962891 468.8689880371 460.3125 451.2847900391 441.8641052246 432.1496887207
422.6290893555 413.5397949219 405.245300293 398.2763061523 391.8825073242
385.9516906738 379.4733886719 371.611907959 362.1662902832 350.1476135254
336.962097168 323.8196105957 312.1911010742 303.6264953613 296.7387084961
290.1712036133 284.925994873 281.8559875488 281.5643920898 284.5006103516
287.2921142578 286.7648925781 286.316192627 289.1972961426 293.1523132324
296.3934936523 297.790802002 296.1115112305 291.4111938477 283.9031982422
275.8734130859 269.9201965332 262.1387023926 247.8726959229 229.0447998047
207.3869018555 183.9745025635 160.6865997314 140.8441009521 127.4557037354
118.3797988892 112.8427963257 107.6298980713 99.54871368408 92.11193084717
87,75499725342 85,1079864502 83,00610351562 80,76689910889 77,99172973633
78.92896270752 77.75676727295 77.08622741699 77.20507049561 76.78839874268
74.22779083252 70.97144317627 68.40041351318 66.02451324463 63.77178955078
61.5637588501 59.31755065918 57.23083877563 55.45397186279 53.94729995728
52.67044067383 51.59016036987 50.67985153198 49.95085906982 49.42263031006
49.10158920288 49.00429916382 49.14920043945 49.57069015503 50.2688293457
51.25437927246 52.57061004639 54.30152130127 56.29999160767 58.4753112793
61.2098197937 64.87779998779 69.10301971436 73.37516021729 77.76336669922
82.13207244873 86.56977844238 91.16143798828 95.87880706787 100.8569030762
105.0514984131 107.5473022461 108.616897583 108.4801025391 107.6834030151
107.1440963745 106.6743011475 106.4011001587 106.3507995605 106.2232971191
106.1996002197 106.2372970581 106.779800415 108.381401062 109.801399231
110.0613021851 110.3963012695 112.2170028687 114.8406982422 117.7994995117
120.8495025635 123.3777008057 125.9938964844 129.0641937256 130.7572021484
129.2852935791 126.2601013184 123.2761993408 120.5434036255 118.787902832
116.640296936 112.3376998901 107.8759994507 105.2077026367 104.220703125
105.3772964478 107.8958969116 111.2640991211 114.4588012695 116.5720977783
117.2556991577 115.5406036377 110.942199707 102.3174972534 95.22651672363
95.99855804443 100.1307983398 104.6990966797 109.3986968994 112.9151000977
115.4629974365 116.5610961914 116.0254974365 113.6633987427 111.5068969727
111.0886993408 112.0395965576 114.5344009399 116.5485992432 116.7015991211
113.4822998047 105.4122009277 96.35108947754 90.96808624268 88.59661865234
89.047996521 90.96733093262 93.86138916016 93.81635284424 86.88976287842
81.53730010986 84.79010772705 92.15593719482 99.73921203613 106.9977035522
112.0388031006 116.0343017578 119.4476013184 121.3562011719 121.4400024414
121.795501709 124.209197998 126.5322036743 126.5016021729 126.0886001587
126.8069000244 128.9524993896 132.4122009277 136.5547027588 139.6571044922
142.9096984863 145.4449005127 149.9324035645 159.5838928223 167.6380004883
168.0314941406 165.0527954102 162.5955963135 159.8795928955 157.4346923828
155.2015075684 153.003692627 150.6934967041 147.9248962402 144.745300293
140.9662017822 135.2563934326 126.4423980713 114.7442016602 101.0022964478
85.80126190186 69.88289642334 53.66233825684 37.08032989502 23,40059089661
15.69779968262 11.5733499527 9.392057418823 8.968067169189 10.09801006317
11.79582023621 12.42755031586 12.92043018341 14.09879016876 15.43729019165
```

```
16.94684028625 18.42889976501 19.40930938721 20.14782905579 20.55331993103
20.81172943115 21.30761909485 22.04449081421 23.11907958984 24.47245979309
26.10409927368 27.7064704895 28.97463035583 30.12805938721 31.34987068176
32.59160995483 33.83874893188 35.04978942871 36.17892837524 37.23751068115
38.20095825195 39.08501815796 39.87873077393 40.61415863037 41.32976150513
42.02997970581 42.73788833618 43.46052932739 44.21694946289 45.00925064087
45.84272003174 46.73580932617 47.70998001099 48.74398040771 49.82015991211
50.93759155273 52.09331130981 53.2859992981 54.5152015686 55.78158950806
57.08734893799 58.43878936768 59.83197021484 61.36835098267 63.1552696228
65.06703948975 66.99339294434 68.92886352539 70.84745788574 72.73695373535
74.581199646 76.3501663208 78.02227020264 79.59924316406 81.05895996094
82.42910766602 83.71723175049 84.94142913818 86.13860321045 87.31130218506
88.4722366333 89.62030792236 90.7583770752 91.88552856445 93.00187683105
94.10742950439 95.20217895508 96.28662872314 97.36116790771 98.42624664307
99.48240661621 100.529800415 101.568901062 102.5996017456 103.6220016479
104.636100769 105.641998291 106.6397018433 107.6292037964 108.6106033325
109.5840988159 110.5500030518 111.5083999634 112.459602356 113.4040985107
114.3421020508 115.2739028931 116.2001037598 117.1209030151 118.0366973877
118.9478988647 119.8548965454 120.7580032349 121.6574020386 122.5535964966
123.4467010498 124.337097168 125.224899292 126.1103973389 126.9936981201 127.875
128.7543945312 129.6320953369 130.508102417 131.3825073242 132.2554016113
133.1268005371 133.9967956543 134.8654022217 135.7326965332 136.5984954834
137.4629974365 138.3260040283 139.1875 140.0476074219 140.9060058594 141.7626953125
142.6175994873 143.470703125 144.3217010498 145.1705932617 146.0173034668
146.8616943359 147.7035980225 148.5429992676 149.3800048828 150.2120056152
151.0428009033
513.4188232422 511.9901123047 510.6586914062 509.4942016602 508.478302002
507.6129150391 506.8988037109 506.3348083496 505.9195861816 505.6495056152
505.520904541 505.5275878906 505.6636962891 505.9209899902 506.2905883789
506.7616882324 507.321685791 507.9570922852 508.6512145996 509.3901977539
510.1440124512 510.8869934082 511.5840148926 512.2062988281 512.7114257812
513.0745239258 513.2401733398 513.1840820312 512.833984375 512.154296875
511.0736999512 509.5660095215 507.532989502 504.9166870117 501.6571960449
497.6957092285 493.0184936523 487.5636901855 481.3884887695 474.4601135254
466.8915100098 458.7059936523 450.0494995117 441.0226135254 431.7903137207
422.3991088867 413.4562072754 405.6007995605 398.2022094727 390.94140625
384.0328979492 378.1628112793 371.6211853027 362.5575866699 351.1051940918
337.0555114746 322.8558044434 310.8911132812 301.0427856445 292.9966125488
286.374786377 280.2755126953 275.6690979004 273.103302002 272.8779907227
276.7301940918 280.1012878418 277.4180908203 274.8573913574 277.7632141113
281.6947021484 284.5515136719 285.2945861816 282.4309082031 276.7315063477
267.423614502 257.3309936523 250.5007019043 241.7689971924 229.1161956787
211.4170074463 184.3273010254 157.5198974609 140.5814056396 128.0740966797
115.7552032471 106.1455993652 99.83368682861 94.57727050781 89.54705810547
85.10922241211 81.16915893555 77.98149871826 75.34707641602 72.73818969727
69.96520233154 71.85241699219 71.19596099854 70.59385681152 69.737449646
```

```
68.58821105957 66.61798858643 64.4909362793 62.80014038086 61.23662948608
59.54407119751 57.79872131348 55.93780899048 54.20895004272 52.87997817993
51.82238006592 50.99153137207 50.32678985596 49.77711105347 49.34014129639
49.0220489502 48.83362960815 48.78720855713 48.90871810913 49.25069046021
49.82590866089 50.684009552 51.81161117554 53.24242019653 54.9275894165
56.72954940796 59.1837310791 62.84006881714 67.12135314941 71.344581604
75.74146270752 80.2046585083 84.74282073975 89.36731719971 93.88903808594
98.18884277344 101.8337020874 104.4542007446 106.1066970825 107.0025024414
107.1437988281 106.9524002075 106.5093994141 106.1434020996 105.998298645
105.9168014526 106.0733032227 106.2675018311 106.7412033081 107.5948028564
108.484703064 109.2620010376 110.174697876 111.7376022339 113.7241973877
115.956199646 118.2854003906 120.0031967163 121.8795013428 124.4145965576
126.262298584 126.2583999634 125.0903015137 123.3974990845 121.3554992676
119.24659729 116.9749984741 114.3047027588 111.729598999 109.8125 108.9220962524
109.7413024902 111.466003418 113.56199646 115.5906982422 117.6605987549
118.0250015259 115.5938034058 109.6214981079 96.87934112549 86.40641021729
87.20670318604 93.43878936768 101.8385009766 110.4024963379 115.657699585
118.7884979248 120.3775024414 120.5007019043 119.3898010254 118.2021026611
117.6902999878 118.0092010498 119.6061019897 120.9999008179 122.2139968872
120.9098968506 113.9375 106.1808013916 101.9386978149 99.63926696777 99.75007629395
100.0702972412 98.47450256348 96.44323730469 96.38536071777 96.98821258545
95.82753753662 96.04370117188 99.31897735596 103.40650177 106.427696228
109.0632019043 111.2239990234 112.5712966919 114.177696228 115.9934997559 118.8125
121.1054992676 119.2304000854 117.1032028198 117.9652023315 119.6755981445
120.8924026489 122.646697998 124.9944992065 127.3494033813 127.0232009888
128.2409057617 135.2613067627 142.8379058838 148.0364990234 151.662902832
154.7200927734 156.3634033203 155.5966033936 153.7292938232 151.866394043
149.8253936768 148.2028045654 146.3352050781 143.6390991211 139.5711975098
134.0285949707 125.6447982788 113.6517028809 98.95374298096 82.87078094482
65.55404663086 46.52946853638 30.2820892334 21.53388977051 17.1360206604
14.23631000519 13.66602039337 14.55669021606 15.60991954803 14.8550195694
13.86833000183 14.41250038147 15.53544998169 17.22731971741 18.69556045532
19.20887947083 19.18475914001 18.93888092041 18.74941062927 18.91044044495
19.41550064087 20.33098983765 21.55392074585 23.00028991699 24.55194091797
26.08791923523 27.61838912964 29.13987922668 30.65727043152 32.17572021484
33.63315963745 34.97439956665 36.21255874634 37.30131912231 38.27048110962
39.09135818481 39.81937026978 40.52635955811 41.21078872681 41.90330886841
42.60947036743 43.347240448 44.11819076538 44.92126846313 45.78598022461
46.74546813965 47.76686096191 48.82299041748 49.91973114014 51.05550003052
52.22858810425 53.44226837158 54.69316101074 55.98389053345 57.3187789917
58.65945053101 60.16407012939 62.01206970215 64.00491333008 65.97693634033
67.9574432373 69.92022705078 71.85398864746 73.74617767334 75.56902313232
77.29657745361 78.89584350586 80.33701324463 81.65823364258 82.90046691895
84,08853912354 85.25505828857 86.4031829834 87.54400634766 88.67626190186
89,80062866211 90.91658782959 92.02252197266 93.11887359619 94.20456695557
95.28047943115 96.34642791748 97.40313720703 98.45081329346 99.48985290527
```

```
100 5203018188 101.5425033569 102.5561981201 103.5615997314 104.5585021973
105.5470962524 106.5272979736 107.4992980957 108.4633026123 109.4194030762
110.3679962158 111.3093032837 112.2436981201 113.1715011597 114.0931015015
115.0090026855 115.9195022583 116.8248977661 117.7257995605 118.6224975586
119.5154037476 120.4046020508 121.2907028198 122.1737976074 123.0542984009
123.9322967529 124.8081970215 125.6819000244 126.5539016724 127.4240036011
128.2926025391 129.1596984863 130.0252990723 130.8896026611 131.7525939941
132.6143035889 133.4747924805 134.3339996338 135.1920013428 136.0487060547
136.9040985107 137.758102417 138.6107025146 139.461807251 140.3112945557
141.158996582\ 142.0050048828\ 142.8489990234\ 143.69090271\ 144.5307006836
145.3681030273 146.2030944824 147.0355987549 147.8654022217 148.6929016113
149.5171966553
521.4373168945 519.7023925781 518.1580810547 516.8425292969 515.6558837891
514.6157836914 513.7205810547 512.9683837891 512.3552856445 511.8768005371
511.5264892578 511.2972106934 511.1805114746 511.1664123535 511.2435913086
511.399810791 511.6198120117 511.888092041 512.1854858398 512.4943237305
512.7874755859 513.0405883789 513.2166137695 513.2781982422 513.1923217773
512.9262695312 512.4332275391 511.6748962402 510.5987854004 509.1640014648
507.3190002441 505.0245056152 502.2040100098 498.7838134766 494.7514953613
490.0769042969 484.7536010742 478.7427062988 472.092010498 464.8016967773
456.9559936523 448.6005859375 439.8583068848 430.8268127441 421.7009887695
412.5940856934 404.054901123 396.5574035645 389.3371887207 382.1402893066
375.2716064453 369.4715881348 363.2580871582 355.0537109375 343.234588623
325.3045043945 307.9328918457 297.3167114258 289.3348083496 280.6358947754
273.1351928711\ 268.7023925781\ 265.792388916\ 262.9288024902\ 261.1575927734
261.475189209 261.6156921387 259.294708252 257.5798950195 259.4888916016
261.6997070312 261.561706543 259.5603942871 256.0563049316 251.2550964355
245.3056945801 237.9638061523 229.9407958984 217.9494934082 198.5579071045
175.2534942627 149.9559020996 127.0535964966 111.4972000122 101.1563034058
95.40393829346 91.65442657471 87.85922241211 84.52326965332 81.00820922852
77.62978363037 74.16264343262 70.83728790283 68.17495727539 65.42357635498
62.43387985229 64.54672241211 64.08009338379 63.35494995117 62.30210876465
60.91868972778 58.85105133057 56.94255828857 55.77067947388 54.81729125977
53.84395980835 52.84476089478 51.8045501709 50.84519958496 50.06822967529
49.49488067627 49.16426849365 48.95392990112 48.79536819458 48.68130111694
48.59943008423 48.57278060913 48.59999084473 48.72629928589 49.03445053101
49.54027175903 50.29843902588 51.29975891113 52.57209014893 54.11557006836
55.91173934937 58.31518173218 61.66738891602 65.57591247559 69.63638305664
73 88874816895 78.24266815186 82.6636505127 87.11068725586 91.34377288818
95.24253082275 98.6686630249 101.3686981201 103.5953979492 105.3768005371
106.4088973999 106.5065994263 106.1179962158 105.9781036377 106.0008010864
106.0919036865 106.3416976929 106.6958007812 107.0977020264 107.6831970215
108.4353027344 109.2342987061 110.2156982422 111.5177001953 112.9770965576
114.7146987915 116.5277023315 118.1222000122 119.7826004028 121.7051010132
123.3193969727\ 123.7182006836\ 123.4197998047\ 122.6503982544\ 121.2833023071
119.5803985596 117.817199707 116.0212020874 114.4501037598 113.2281036377
```

```
112.53150177 113.0193023682 114.0089035034 115.1567001343 116.0674972534
116.452003479 114.8259963989 109.7132034302 101.6759033203 90.22956848145
81.91882324219 83.69523620605 91.65128326416 103.1930999756 114.3527984619
119.8100967407 122.2077026367 123.4636001587 123.6583023071 123.0409011841
122.2146987915 121.9517974854 121.9698028564 122.6479034424 122.8483963013
121.3783035278 119.0593032837 116.0001983643 113.1502990723 111.8654022217
110.8121032715 109.5746994019 107.601600647 104.8229980469 103.1261978149
103.551902771 104.251701355 103.9600982666 102.9402999878 102.8466033936
103.738899231 105.1934967041 107.087097168 109.0855026245 110.7555999756
112.5092010498 113.9680023193 114.7166976929 114.9121017456 113.1353988647
111.3460998535 111.8951034546 112.7306976318 113.0962982178 113.7531967163
115.1069030762 116.3930969238 116.3118972778 117.0205993652 120.7929992676
125.6055984497 128.2984924316 131.3688049316 136.291305542 140.7138061523
143.7353973389 145.3374023438 145.6992034912 145.4810028076 145.3948974609
144.9360046387 143.711807251 141.5122070312 137.9414978027 132.1316986084
123.4254989624 111.4560012817 96.37016296387 79.2873916626 61.08457946777
44.43050003052 31.89805984497 23.63327026367 20.30528068542 19.75675964355
19.30624008179 18.59303092957 16.3586807251 14.17311000824 13.98433971405
15.13070011139 17.70252037048 19.78957939148 19.21279907227 17.73365974426
16.7382106781 16.12829971313 16.03924942017 16.39904022217 17.20805931091
18.35618019104 19.76962089539 21.3957901001 23.12336921692 24.94276046753
26.77663993835 28.60980033875 30.44515991211 32.19107818604 33.78575134277
35.21821975708 36.40658950806 37.41893005371 38.26330184937 38.9818611145
39.66415023804 40.32749176025 41.01250076294 41.71564102173 42.44564819336
43.20763015747 44.00820922852 44.86602020264 45.80195999146 46.79624176025
47.83222961426 48.91051101685 50.02996063232 51.19087982178 52.39471054077
53.64329910278 54.94036865234 56.29235076904 57.69527816772 59,25329971313
61.07345962524 63.0301399231 65.0096282959 67.00598144531 68.99043273926
70.95507049561 72.88175201416 74.76027679443 76.58738708496 78.25010681152
79.62657165527 80.85157012939 82.04155731201 83.19690704346 84.34046936035
85.47151947021 86.59792327881 87.71769714355 88.83170318604 89.93831634521
91.03610229492 92.12468719482 93.20310211182 94.27171325684 95.33045959473
96.37979888916 97.42009735107 98.45153808594 99.47435760498 100.4886016846
101.4943008423 102.4913024902 103.4797973633 104.4597015381 105.431098938
106.3939971924 107.3487014771 108.2954025269 109.2343978882 110.1659011841
111.0904006958 112.0082015991 112.9197006226 113.8254013062 114.7257003784
115.6209030151 116.5115966797 117.3980026245 118.2807006836 119.1597976685
120.0357971191 120.908996582 121.7796020508 122.6477966309 123.513999939
124.3783035278 125.2408981323 126.1017990112 126.9613037109 127.8195037842
128.6764068604 129.5319976807 130.3865966797 131.2400054932 132.092300415
132.9434967041 133.7935943604 134.6425018311 135.4902954102 136.336807251
137.1819000244 138.0256958008 138.8679962158 139.7086029053 140.5475006104
141.3843994141 142.2194061279 143.0520935059 143.882598877 144.7106933594
145.5363006592 146.3594055176 147.1775970459 147.9944000244
528.7031860352 526.9396972656 525.2689819336 523.7639160156 522.4005737305
521.178527832 520.094909668 519.1461181641 518.3265991211 517.6301269531
```

517.0485839844 516.5733032227 516.1931762695 515.8973999023 515.6715087891 515.5025024414 515.3718261719 515.2639770508 515.1553955078 515.0275878906 514.8524780273 514.6115112305 514.2598876953 513.7614135742 513.0806884766 512.192199707 511.0440979004 509.6051025391 507.8233032227 505.6731872559 503.0968933105 500.0658874512 496.5079956055 492.3518981934 487.6130981445 482.2901000977 476.3817138672 469.8597106934 462.7825012207 455.1557922363 447.0693054199 438.5701904297 429.7817077637 420.7973022461 411.7987060547 402.9559020996 394.5394897461 386.9713134766 379.9276123047 373.3193969727 367.0452880859 361.5686035156 355.2948913574 347.5606079102 335.9765930176 315.5643005371 295.7549133301 285.8955078125 278.9155883789 269.008392334 260.6658935547 257.7491149902 256.1105957031 252.6074066162 248.9678039551 245.1139068604 241.6842956543 239.9349975586 239.0912017822 239.4313049316 239.2283935547 235.8236999512 231.2947998047 227.550994873 223.7814025879 221.2451019287 216.7769012451 208.0077056885 193.37159729 168.1472015381 140.2630004883 118.1149978638 100.092300415 85.22844696045 76.61934661865 76.82968139648 79.2795791626 78.63105010986 77.00337982178 74.45641326904 71,29921722412 67,79892730713 64,14203643799 61,50286865234 58,83860015869 56.99760055542 56.5978012085 56.53477096558 56.02445983887 55.13114929199 53.82123947144 51.71417999268 49.81000900269 48.88592910767 48.37395858765 47.99753952026 47.72769927979 47.52307128906 47.3511505127 47.11825942993 46.99179840088 47.10831832886 47.33609008789 47.60459136963 47.83618927002 48.0353012085 48.15523910522 48.27914047241 48.45261001587 48.77690124512 49.28118896484 49.99530029297 50.94329071045 52.14854049683 53.68428039551 55,6072883606 58,03171920776 61,00815963745 64,4543762207 68,20662689209 72,20506286621 76,30178833008 80,44078063965 84,56149291992 88,47828674316 92.06276702881 95.31368255615 98.09339904785 100.5925979614 102.9763031006 104.6899032593 105.1339035034 105.158996582 105.65599823 106.1085968018 106.4254989624 106.6934967041 107.1067962646 107.6279983521 108.1614990234 108.8379974365 109.5796966553 110.4326019287 111.4347991943 112.5413970947 113.9199981689 115.4464035034 117.0553970337 118.6719970703 120.0343017578 121.1557998657 121.5889968872 121.6352005005 121.4506988525 120.8168029785 119.7469024658 118.5462036133 117.380897522 116.3665008545 115.6171035767 115.1268997192 115.355796814 115.7098007202 116.1371002197 115.8774032593 114.4266967773 110.804901123 103.467300415 94.62259674072 86.07657623291 81.44714355469 84.72345733643 93.60874938965 106.4067993164 118.3472976685 123.1167984009 124.651802063 125.7528991699 125.8649978638 125.5370025635 124.9923019409 124.956199646 124.8439025879 124.8231964111 123.9057006836 119.7673034668 116.1472015381 116.6985015869 118.2761001587 119.4745025635 119.6425018311 117.3584976196 114.2469024658 112.0142974854 110.5933990479 109,8109970093 109.5165023804 110.2585983276 110.2500991821 108.3890991211 106.8653030396 107.0383987427 108.2846984863 110.2511978149 112.8846969604 116.0235977173 118.1075973511 117.206703186 114.5761032104 111.7011032104 109.6505966187 109.1072006226 109.4485015869 109.4253005981 109.2352981567 109.4330978394 109.7496032715 110.2835006714 111.0039978027 111.8387985229 112.8115997314 111.4195022583 111.3082962036 115.927696228 121.9037017822 128.1315002441 133.4199066162 136.4248962402 138.2877960205 139.9197998047

```
140.9752960205 141.3016967773 140.6394042969 138.641494751 134.866394043
129.5359039307 121.1055984497 108.4317016602 93.19817352295 77.50554656982
61.80525970459 46.42139053345 34.61597824097 30.15839004517 28.79891967773
25.47496032715 21.87018013 17.60180091858 13.94095039368 13.07378959656
14.13683986664 17.2891998291 19.73413085938 18.20789909363 15.60492038727
14.17041015625 13.24553966522 12.95565986633 13.20891952515 13.92547035217
15.04905033112 16.49464988708 18.22365951538 20.12994003296 22.18836975098
24.29900932312 26.4447593689 28.59433937073 30.66497993469 32.57625961304
34.21886062622 35.48780059814 36.48487854004 37.32304000854 38.04705047607
38.72023010254 39.37757873535 40.06620025635 40.77806854248 41.50959014893
42.27545166016 43.08488845825 43.94424819946 44.85837936401 45.82489013672
46.84045028687 47.90272903442 49.00970077515 50.16276931763 51.36273956299
52.61716079712 53.93130111694 55.32621002197 56.82192993164 58.44535827637
60.2197303772 62.10643005371 64.06247711182 66.05741882324 68.04892730713
70.0287399292 71.97431945801 73.87727355957 75.77174377441 77.48272705078
78.80951690674 79.96705627441 81.13189697266 82.26732635498 83.39573669434
84.51703643799 85.63276672363 86.74466705322 87.850730896 88.95099639893
90.04239654541 91.12536621094 92.19786071777 93.26081848145 94.31349945068
95.35677337646 96.39057922363 97.41542053223 98.43125915527 99.43831634521
100.4364013672 101.4257965088 102.4061965942 103.3777999878 104.3405990601
105.2947998047 106.2405014038 107.1779022217 108.1074981689 109.0294036865
109.9440994263 110.8520965576 111.7536010742 112.6492004395 113.5393981934
114.4244995117 115.3050003052 116.1812973022 117.0538024902 117.9227981567
118.7888031006 119.6520996094 120.512802124 121.3713989258 122.2279968262
123.0827026367 123.9359970093 124.7876968384 125.6381988525 126.4873962402
127.3356018066 128.1826019287 129.0287017822 129.8739013672 130.7180023193
131.5612030029 132.4033966064 133.2445983887 134.0847015381 134.9237060547
135.7613983154 136.5979003906 137.4329071045 138.2662963867 139.0980987549
139.9279937744 140.7559051514 141.5816955566 142.4051971436 143.2263031006
144.0449981689 144.8609008789 145.6744995117 146.4848022461
535.8936767578 533.8178710938 531.9260864258 530.2584838867 528.7131958008
527.3037109375 526.0253295898 524.8732910156 523.8402709961 522.9187011719
522.0983886719 521.3693237305 520.7185058594 520.1331176758 519.5974121094
519.0958862305 518.6093139648 518.1190795898 517.6016845703 517.0352172852
516.3931884766 515.6516723633 514.7725830078 513.7194213867 512.4586791992
510.958190918 509.1771850586 507.0781860352 504.6213989258 501.7688903809
498.4841918945 494.7315063477 490.4666137695 485.6383972168 480.261505127
474.3333129883 467.8753051758 460.8868103027 453.4195861816 445.4984130859
437.209197998 428.6187133789 419.8364868164 410.9696960449 402.1383056641
393.4682006836 385.1321105957 377.3883056641 370.7045898438 365.8955078125
361.3570861816 356.0339050293 349.0515136719 338.9443969727 325.6318054199
308.0436096191 290.8140869141 278.8544921875 269.451385498 260.2980041504
252.9459991455 249.0218963623 246.1560058594 242.4985046387 238.383895874
233.5106964111 229.095199585 226.0019989014 223.6483001709 221.5162963867
218.9015045166 215.0563049316 210.7901000977 206.6188964844 202.5095062256
197.7541046143 191.5023040771 183.729095459 170.9396972656 149.9687957764
```

```
126.0320968628 102.0493011475 82.74201965332 72.65693664551 69.25373840332
70.69068145752 73.60144042969 73.93293762207 72.74669647217 70.35987091064
67.05657958984 63.03522109985 58.93338012695 55.41593933105 51.1153717041
47.9298286438 48.54579925537 48.9412689209 49.03519058228 48.56541061401
47.59215927124 46.07289886475 44.66716003418 43.92274856567 43.58148956299
43.44738006592 43.51475906372 43.68132019043 43.90240859985 44.07722854614
44.32892990112 44.76845169067 45.37142181396 46.16600036621 46.88764953613
47.32024002075 47.56489944458 47.76023101807 47.99332046509 48.39070129395
48.96554946899 49.73622131348 50.7131690979 51.91487884521 53.44401931763
55.37287902832 57.68783187866 60.44089889526 63.54977035522 66.97804260254
70.64779663086 74.41867828369 78.21587371826 81.95545196533 85.52098083496
88.78981781006 91.80706787109 94.47704315186 96.96148681641 99.30062866211
101.1656036377\ 102.2080001831\ 103.1470031738\ 104.790802002\ 106.1623001099
106.5264968872\ 106.6000976562\ 107.1864013672\ 107.9601974487\ 108.6576004028
109.3817977905 110.0575027466 110.7370986938 111.5022964478 112.3454971313
113.4259033203\ 114.7030029297\ 116.1396026611\ 117.524597168\ 118.6815032959
119.6027984619 120.1311035156 120.452796936 120.5288009644 120.2871017456
119.7022018433 118.9829025269 118.2947998047 117.6970977783 117.2485961914
116.8953018188 116.8552017212 116.7442016602 116.5035018921 115.5136032104
113.3992996216 109.6421966553 103.613899231 96.65341186523 88.5816192627
84.42949676514 89.43003082275 98.93433380127 109.7593994141 119.3227996826
123.962600708 125.9761962891 127.1091995239 127.5123977661 127.6066970825
127.5477981567 127.75 127.7142028809 127.5311965942 126.4655990601 123.4237976074
121.130897522 121.1960983276 122.2130966187 122.9654998779 122.7429962158
121.417098999 119.5218963623 117.614402771 115.9937973022 114.3000030518
113.0808029175 114.2527999878 113.8004989624 111.957901001 110.2051010132
110.0324020386 111.037399292 112.5897979736 116.4097976685 125.3554992676
132.7310028076 132.44140625 127.4560012817 118.6703033447 111.1959991455
109.6832962036 110.1999969482 109.6605987549 108.545501709 107.5914993286
106.9328994751 106.6930007935 106.3610992432 105.5385971069 104.1090011597
101.4598999023 100.5074996948 103.8248977661 109.2862014771 115.3453979492
121.3044967651 125.3615036011 128.4575958252 131.658493042 134.4004058838
136.3309936523\ 137.2819976807\ 136.94090271\ 135.2402038574\ 132.0182952881
126.5102005005 118.0772018433 106.9564971924 93.43166351318 78.893409729
65.42665100098 53.99346923828 46.95552062988 41.90731811523 34.65459823608
26.93312072754 19.23698997498 13.03011989594 11.29582977295 12.26313018799
14.30101013184 15.71963977814 14.53643035889 12.50347042084 11.05910968781
10.09364032745 9.728183746338 9.891544342041 10.57409954071 11.7009601593
13.2142496109 15.05850028992 17.13635063171 19.40398025513 21.75638008118
24.17398071289 26.60359954834 29.00515937805 31.36315917969 33.34006118774
34.57675170898\ 35.44192123413\ 36.25228881836\ 36.98664855957\ 37.67966079712
38.35861968994\ 39.06468963623\ 39.79079055786\ 40.53704833984\ 41.31365966797
42.13122940063 42.98987960815 43.89471054077 44.84537124634 45.84589004517
46.8960609436\ 47.99459075928\ 49.1448097229\ 50.34869003296\ 51.61584854126
52,95174026489 54.38195037842 55.92276000977 57.56819152832 59.33430862427
61.18962860107\ 63.12168121338\ 65.10228729248\ 67.08592987061\ 69.05882263184
```

```
70.9945526123 72.88214111328 74.71560668945 76.37950897217 77.75158691406
78.96656799316 80.14407348633 81.28514099121 82.41396331787 83.53067016602
84.64399719238 85.75189971924 86.8551864624 87.95195007324 89.04023742676
90.11950683594 91.18831634521 92.24701690674 93.29527282715 94.33355712891
95.36212158203 96.38117980957 97.39093780518 98.39144897461 99.38271331787
100.3647994995 101.337600708 102.3013000488 103.255897522 104.201499939
105.1383972168 106.0669021606 106.987197876 107.8996963501 108.8048019409
109.7030029297\ 110.5947036743\ 111.4804000854\ 112.360496521\ 113.235496521
114.1060028076 114.9720993042 115.834602356 116.6936035156 117.549697876
118.4029998779 119.2539978027 120.1027984619 120.949798584 121.7951965332
122.6390991211\ 123.4816970825\ 124.323097229\ 125.1634979248\ 126.0028991699
126.8414001465 127.6790008545 128.5158996582 129.3518981934 130.18699646
131.0213012695 131.8547973633 132.6873016357 133.5187072754 134.3489990234
135.1782073975 136.0059051514 136.8321990967 137.6569061279 138.4797058105
139.3005981445\ 140.1195068359\ 140.9360046387\ 141.7501983643\ 142.5619049072
143.37109375 144.1752929688 144.9781036377
542.3372802734\ 540.2247924805\ 538.19921875\ 536.3350219727\ 534.6038818359
533.0025024414 531.5247192383 530.1644897461 528.9127197266 527.7606201172
526.6959838867 525.707824707 524.7805786133 523.9011230469 523.0505981445
522.2136230469 521.3673095703 520.4940795898 519.5668945312 518.5654296875
517.458190918 516.2224121094 514.8203125 513.2241821289 511.3941040039
509.3013000488 506.9042053223 504.1740112305 501.0664978027 497.5474853516
493.5834960938 489.1466064453 484.2145996094 478.7626037598 472.800201416
466.3125915527 459.3492126465 451.9230041504 444.099395752 435.9027099609
427.4346923828 418.7668151855 410.0032958984 401.2560119629 392.6174926758
384.1462097168 376.1123962402 368.5397033691 362.4111938477 359.5098876953
356.871887207 352.1304016113 344.3913879395 331.6651000977 316.7791137695
302.9938964844 289.3895874023 275.4454040527 263.2063903809 254.3856048584
247.9691009521 242.8092041016 238.6318054199 235.1676025391 231.0341033936
225.8204956055 220.6421051025 216.2077941895 211.9987945557 207.0962982178
202.2991943359 198.5966033936 195.2415008545 191.166595459 185.9458007812
178.0095062256\ 169.063293457\ 162.2360992432\ 153.0444030762\ 139.0328979492
121.483001709 97.38552856445 77.1823425293 71.50585174561 71.8635635376
72.30359649658 73.32214355469 73.25845336914 71.81916809082 69.17729949951
65.30210876465\ 60.50691986084\ 55.36790084839\ 51.03971862793\ 45.51343917847
38.4151802063 40.80652999878 42.08129882812 42.79203033447 42.7837600708
42.29883956909 41.47481155396 40.64841842651 40.05014038086 39.71448898315
39.67087173462 39.84794998169 40.17098999023 40.60042953491 41.03873062134
41.56034851074 42.21115875244 43.02878952026 44.20740127563 45.30303955078
45.96194076538 46.40034866333 46.83506011963 47.24398040771 47.8198890686
48.53619003296\ 49.41241073608\ 50.49995040894\ 51.75605010986\ 53.28942108154
55.17694091797 57.39392852783 59.94519042969 62.78992843628 65.90039825439
69.20741271973 72.60140991211 76.01476287842 79.36122894287 82.5676574707
85.5305480957 88.28972625732 90.7278137207 92.99163818359 95.0128326416
96.81670379639 98.42273712158 100.1064987183 102.6316986084 104.8460998535
105.4088973999 105.7104034424 106.8469009399 108.0437011719 109.0348968506
```

```
109.8016967773 110.3517990112 110.8324966431 111.4098968506 112.1179962158
113.03099823\ 114.1249008179\ 115.3575973511\ 116.5823974609\ 117.6107025146
118.4870986938 119.0966033936 119.5385971069 119.7031021118 119.6762008667
119.4708023071 119.1657028198 118.829498291 118.4777984619 118.2227020264
117.9054031372 117.6835021973 117.1983032227 116.4791030884 115.0958023071
112.8710021973 109.8590011597 106.2667999268 102.056602478 94.9548034668
91.13600921631 97.07755279541 106.0674972534 113.3251037598 119.4261016846
123.5599975586 126.1667022705 127.552696228 128.2350006104 128.7550048828
129.0525970459 129.5187072754 129.7872009277 129.9362030029 129.608505249
128.5933990479 127.4934997559 126.1011962891 124.9917984009 124.1501998901
123.37550354 123.4325027466 123.1854019165 121.7667007446 120.1258010864
121.9199981689 116.7384033203 115.8239974976 115.9828033447 114.6389007568
113.5699005127 113.3826980591 114.5175018311 115.7524032593 120.7221984863
135,262802124 148.0231018066 149.3255004883 143.670501709 130.9844055176
118.3483963013 114.8040008545 113.9962997437 111.8612976074 110.0727005005
108.297203064 106.7288970947 105.4164962769 103.8944015503 101.7666015625
99,80000305176 99 98 98.5 98.88712310791 103.8161010742 108.8873977661
113.0463027954\ 117.0762023926\ 121.5985031128\ 125.8385009766\ 129.1614990234
131.5767974854 132.7548980713 132.6929016113 131.2516021729 128.0650024414
123.8734970093\ 117.0028991699\ 106.1281967163\ 94.22300720215\ 84.5443572998
75.85797119141 67.97863006592 58.73622894287 45.85548019409 32.67477035522
21 17091941833 13.3805398941 10.96319961548 11.0313501358 11.11036014557
11.0655298233 10.29718971252 9.180251121521 8.019714355469 7.073752880096
6.65754699707 6.723347187042 7.376970767975 8.510667800903 10.09549045563
12.05084037781 14.26951980591 16.7091999054 19.25120925903 21.88007926941
24.52835083008 27.15679931641 29.86149978638 32.12094116211 33.36845016479
34.17840957642 35.03730010986 35.81853866577 36.55860900879 37.28491973877
38.01792144775 38.76819992065 39.53244018555 40.32498931885 41.15010070801
42.01065063477 42.91004180908 43.85157012939 44.84215164185 45.88336181641
46.97645187378 48.12789916992 49.33964920044 50.62390899658 51.98307037354
53.43704986572 54.9987411499 56.65700912476 58.41725158691 60.25728988647
62.17031860352 64.12748718262 66.09197235107 68.04479217529 69.955909729
71.79788208008\ 73.53505706787\ 75.13706970215\ 76.57140350342\ 77.87798309326
79.09765625 80.25868225098 81.39720916748 82.51766967773 83.6333770752
84.74281311035 85.84641265869 86.94331359863 88.03060150146 89.10871124268
90.1753692627 91.23166656494 92.27665710449 93.31133270264 94.33548736572
95.34976196289 96.35404205322 97.34867858887 98.33351135254 99.30877685547
100.2742996216 101.2304000854 102.1770019531 103.1143035889 104.0426025391
104.9621963501 105.8733978271 106.7767028809 107.6723022461 108.5608978271
109.4429016113 110.3187026978 111.1889038086 112.0539016724 112.9142990112
113.7705001831 114.6230010986 115.4720001221 116.3181991577 117.1616973877
118.0028991699 118.8421020508 119.6796035767 120.5155029297 121.3500976562
122.1836013794 123.0159988403 123.8475036621 124.6782989502 125.5082015991
126.3374023438 127.1660003662 127.9937973022 128.8209991455 129.6475067139
130.4732055664 131.2980041504 132.1219940186 132.9449005127 133.7666931152
134.5872039795 135.4064025879 136.2239074707 137.0397033691 137.8536071777
```

```
138.6654968262 139.4750976562 140.2823028564 141.087097168 141.8890075684
142.6885986328 143.4848022461
548.7047119141 546.280090332 544.0302734375 541.9970703125 540.0775146484
538.2813110352\ 536.6010131836\ 535.0291748047\ 533.5551757812\ 532.169128418
530.8571777344 529.6065063477 528.4008789062 527.2247924805 526.0590209961
524.8853759766 523.6815795898 522.4268188477 521.0952148438 519.6630859375
518.1010131836 516.3823242188 514.4746704102 512.3475952148 509.9671020508
507.3001098633 504.3128967285 500.9728088379 497.2464904785 493.1005859375
488.5054931641 483.4266967773 477.8696899414 471.8211975098 465.2984924316
458.2976074219 450.8666992188 443.0310974121 434.8662109375 426.4186096191
417.7864074707 409.044708252 400.3066101074 391.6760864258 383.3149108887
375.3569946289 368.0938110352 361.7630004883 356.9892883301 354.7478027344
353.0069885254 350.2732849121 343.6697998047 329.812286377 314.2651062012
301.5068969727 288.9981994629 275.2626037598 262.2232055664 251.8105010986
244.4098968506 240.283996582 237.4170074463 234.5605926514 230.2315063477
222.2852020264 214.4176940918 210.2548980713 206.1194000244 198.8957977295
191.7799987793 187.046295166 183.5411987305 180.116394043 175.0639038086
166.9696960449 158.2897949219 151.6266937256 144.3984985352 133.0314941406
118.9842987061 102.4198989868 88.29400634766 82.55568695068 80.8493270874
79.94287872314 79.28768920898 78.13450622559 75.98567962646 71.95850372314
66.74886322021 60.88962173462 54.95436096191 48.95566940308 41.91641998291
31.50624084473 34.75386810303 36.62414932251 37.71646118164 38.0952796936
37.99028015137 37.5611000061 37.03606033325 36.6189994812 36.33520889282
36.37372970581 36.62556838989 37.04346084595 37.59339904785 38.13647842407
38.75112915039 39.44348907471 40.28992080688 41.40230941772 42.52183914185
43.43960952759 44.29080963135 45.26927185059 46.19087982178 46.99966812134
47.8681602478 48.92044067383 50.15362930298 51.52085113525 53.08069992065
54.93822860718 57.05841064453 59.43949890137 62.04270172119 64.86406707764
67.82911682129 70.86459350586 73.90139007568 76.8617477417 79.68876647949
82.29360198975\ 84.69789886475\ 86.83770751953\ 88.81719207764\ 90.62747192383
92.37957763672 94.14688873291 95.98832702637 98.00025939941 99.98499298096
101.745300293 103.5696029663 105.822303772 107.8645019531 109.1920013428
109.9536972046 110.261100769 110.456703186 110.9324035645 111.6001968384
112.4674987793 113.4788970947 114.5994033813 115.7082977295 116.6731033325
117.5102996826 118.1597976685 118.6373977661 118.8803024292 119.0048980713
119.0880966187 119.1106033325 119.0454025269 118.9112014771 118.7718963623
118.5226974487 118.2062988281 117.616897583 116.7115020752 115.3249969482
113.2582015991 110.9885025024 108.6001968384 106.1380996704 102.9403991699
102.0463027954 107.2916030884 113.751701355 117.8173980713 120.9539031982
123.5876998901 125.7949981689 127.0911026001 127.9169006348 128.700302124
129.3453979492 130.0717926025 130.8659057617 132.1154937744 132.8894958496
131.8300018311 129.9705963135 128.3428955078 126.745300293 125.5575027466
125.0063018799 125.0164031982 124.9475021362 124.0175018311 122.6875 121.5142974854
119.4815979004 117.9576034546 117.3479995728 116.7384033203 116.1193008423
115.6865997314 116.7210998535 119.2600021362 126.1979980469 141.5928955078
155.3880004883 158.6464996338 155.0915985107 147.1143951416 136.9075012207
```

```
127.3321990967 119.6262969971 115.3175964355 112.7309036255 110.3793029785
108.3573989868 106.7726974487 104.7715988159 81 73 76 80.8653717041 84.52982330322
89.93109130859 93.4274520874 96.9263381958 101.0418014526 105.7936019897
110.860496521 115.8059997559 120.0888977051 123.6117019653 126.0162963867
127.447303772 127.907699585 127.0362014771 124.6541976929 120.177696228
113.1352996826 105.6023025513 99.72486114502 94.53233337402 90.92487335205
81.6142578125 58.99612045288 35.87421035767 23.56303024292 17.27454948425
13.63739967346 11.64494991302 10.02723026276 8.748537063599 7.43029499054
6.362115859985 5.269320011139 4.324645996094 3.842844009399 3.844110012054
4.456325054169 5.592477798462 7.219566822052 9.253665924072 11.58257007599
14.14809036255 16.82876968384 19.59240913391 22.35601043701 25.0803604126
27.74600982666 30.00646018982 31.50929069519 32.6057510376 33.61296081543
34.51459884644 35.35137939453 36.14496994019 36.92488861084 37.70293045044
38.49481964111 39.30498886108 40.14094161987 41.00465011597 41.90200042725
42.83787918091 43.82183074951 44.85699081421 45.94779968262 47.100730896
48.32006835938 49.61566925049 50.99333953857 52.46321105957 54.03559875488
55.69831085205 57.45241165161 59.27923965454 61.17189025879 63.10287094116
65.04319000244 66.96846008301 68.84938812256 70.65191650391 72.34372711182
73.92870330811 75.38124847412 76.732421875 77.99033355713 79.17803955078
80.33695983887 81.4716796875 82.59795379639 83.71417999268 84.82321929932
85.92323303223 87.01299285889 88.09197998047 89.15895080566 90.21431732178
91.25778198242 92.28988647461 93.31089782715 94.32109832764 95.32077026367
96.31002807617 97.28900146484 98.25778198242 99.21643829346 100.1651000977
101.1039962769 102.033203125 102.9531021118 103.8639984131 104.7662963867
105.6603012085 106.5466003418 107.4256973267 108.297996521 109.1640014648
110.0243988037 110.8795013428 111.7300033569 112.5762023926 113.418800354
114.2578964233 115.0942001343 115.9279022217 116.7594985962 117.5891036987
118.417098999 119.2436981201 120.0690994263 120.8934020996 121.7169036865
122.5395965576 123.3616027832 124.1829986572 125.0038986206 125.8242034912
126.6438980103 127.4632034302 128.2817993164 129.0997924805 129.9170074463
130,733505249 131,5489959717 132,363494873 133,1768035889 133,9888000488
134.7993011475 135.608001709 136.4149017334 137.2198028564 138.0223999023
138.8226928711 139.6204986572 140.4156951904 141.2057952881 141.9945068359
554.3422241211 551.8751220703 549.4879760742 547.2559204102 545.146484375
543.1538696289 541.2692260742 539.4838867188 537.7858276367 536.1641235352
534.6030273438 533.0891723633 531.6041870117 530.1323242188 528.6516113281
527.1445922852 525.5858154297 523.955871582 522.2255859375 520.3737182617
518.3668823242 516.1823120117 513.7844238281 511.1476135254 508.2354125977
505.0208129883 501.4678955078 497.5498046875 493.2349853516 488.5014038086
483.3171081543 477.6458129883 471.5072937012 464.899810791 457.8517150879
450.3670959473 442.5036010742 434.2759094238 425.7880859375 417.084197998
408.2868041992 399.4446105957 390.7267150879 382.1875915527 374.1167907715
366.6823120117 360.2737121582 355.2770996094 351.7893981934 349.9429931641
348.341796875 346.9978027344 342.0159912109 328.5862121582 313.1987915039
301.1441955566 289.5362854004 277.0173950195 264.7308044434 253.2147064209
244.3013000488 240.7859954834 239.0603027344 236.7436981201 232.3807983398
```

```
222.5449981689 212.7053070068 208.9833984375 205.4974975586 197.0498962402
188.3302001953 182.2639007568 177.4638977051 173.6078033447 169.0493011475
161.9485931396 154.5850982666 148.7738037109 142.362197876 131.9279022217
120.9076004028 112.4309997559 105.1967010498 98,90773010254 93,92278289795
91.00057220459 88.62803649902 86.34020996094 83.45031738281 78.29630279541
72.18257904053 66.06529998779 59.51026916504 54.2763710022 24.00020980835
27.70985984802 30.45483016968 32.3673286438 33.71097946167 34,40845108032
34.62675857544 34.46931838989 34.10805892944 33.71166992188 33.44514083862
33.53406906128 33.8542098999 34.34284973145 34.90148925781 35.43273162842
35.98332977295 36.58182907104 37.28760147095 38.13935089111 39.13203811646
40.22871017456 41.47779083252 43.05809020996 44.57081985474 45.82456970215
46.98532867432 48.25011825562 49.63949966431 51.11795043945 52.75959014893
54.61861038208 56.65937042236 58.89311981201 61.29093933105 63.84746932983
66.5023727417 69.20216369629 71.88594055176 74.49114990234 76.96453857422
79.22849273682 81.28949737549 83.10738372803 84.75776672363 86.26937866211
87.88259124756 89.70858001709 91.57112884521 92.88513183594 94.49449920654
97.35372161865 100.5919036865 103.8067016602 106.5246963501 108.1906967163
109.0761032104 109.3731994629 109.5048980713 110.0605010986 110.8095016479
111.7117996216 112.7335968018 113.7922973633 114.8463973999 115.782699585
116.6163024902 117.2754974365 117.7954025269 118.0936965942 118.3309020996
118.6163024902 118.8572998047 118.9697036743 118.9694976807 118.9220962524
118.7137985229 118.414100647 117.8591003418 117.0435028076 115.9327011108
114.3144989014 112.7324981689 111.0277023315 110.0691986084 110.5652008057
112.3693008423 116.3706970215 120.112197876 121.5208969116 122.3158035278
123.5820999146 125.049697876 125.8371963501 126.5428009033 127.3762969971
128.0758056641 129.2095947266 130.6042022705 132.9537963867 134.5153961182
132.8809051514 130.3188934326 128.7947998047 127.6069030762 126.8080978394
126.4057006836 126.0300979614 125.6633987427 125.0009002686 124.1160964966
121.9199981689 121.3104019165 119.4815979004 118.567199707 117.6528015137
117.9576034546 117.7758026123 118.7198028564 121.990196228 129.3892974854
143.2559967041 156.2532043457 160.8858947754 160.549697876 159.4839935303
153.8811035156 140.2729034424 126.4341964722 120.0083999634 116.5531005859
113.356300354 111.1353988647 109.4589996338 107.3730010986 62 65 66 68.89019775391
72.66522979736 79.81625366211 82.44986724854 85.02230834961 89.44217681885
94.56169128418 99.7215423584 104.8416976929 109.537399292 113.6598968506
116.7016983032 119.0640029907 120.9306030273 121.7057037354 120.8592987061
118.7052001953 116.0617980957 113.2350006104 111.0050964355 108.5843963623
108.8688964844 101.2062988281 72.13620758057 42.18524169922 30.45866966248
25.14694976807 18.85193061829 14.29765987396 10.81797981262 8.418732643127
6.410091876984 4.820584774017 3.41854095459 2.305306911469 1.682554006577
1.512177944183 2.055459976196 3.14221405983 4.78232383728 6.852105140686
9.234648704529 11.86334037781 14.60414981842 17.40991020203 20.2010307312
22.88120079041 25.37933921814 27.56081008911 29.3538608551 30.81568908691
32.05345916748 33.11489105225 34.07619094849 34.96155929565 35.79652023315
36.6131401062 37.43257904053 38.26137924194 39.10591888428 39.97124862671
40.86790847778 41.8006401062 42.78178024292 43.81480026245 44.90586853027
```

```
46.06270980835 47.28831100464 48.59352874756 49.9818611145 51.46009063721
53.03359985352 54.69326019287 56.4404296875 58.25463867188 60.12860107422
62.03385925293 63.94837188721 65.84300231934 67.69130706787 69.46666717529
71.1368637085 72.71269226074 74.17698669434 75.55087280273 76.83717346191
78.05700683594 79.24368286133 80.39962005615 81.54221343994 82.67027282715
83.7882232666 84.89497375488 85.98947906494 87.0719909668 88.14084625244
89.19718170166 90.24019622803 91.27102661133 92.28957366943 93.29654693604
94.29202270508 95.27642822266 96.24980163574 97.21243286133 98.1643371582
99.10582733154 100.0370025635 100.9582977295 101.8699035645 102.7722015381
103.6656036377 104.5504989624 105.4275970459 106.297203064 107.1598968506
108.0162963867 108.866897583 109.7121963501 110.5528030396 111.3890991211
112.2218017578 113.0512008667 113.8777008057 114.7016983032 115.5235977173
116.3436965942 117.1622009277 117.9794998169 118.7957000732 119.611000061
120.4255981445 121.2395019531 122.0529022217 122.8658981323 123.6783981323
124.4905014038 125.3022003174 126.1134033203 126.9243011475 127.7345962524
128.5442047119 129.3531951904 130.1614074707 130.9685974121 131.7747039795
132.5796051025 133.3829040527 134.1846923828 134.9846038818 135.7825012207
136.5782012939 137.3715057373 138.162399292 138.950302124 139.7359008789
140.5180969238
559.9038696289 557.1309814453 554.5217895508 552.1185302734 549.8192138672
547.6298828125 545.5405273438 543.5413208008 541.6193237305 539.7617797852
537.9525756836 536.1765136719 534.4146728516 532.6491699219 530.8587036133
529.0228271484 527.1173095703 525.1198120117 523.0031738281 520.7426147461
518.30859375 515.6743164062 512.8088989258 509.6836853027 506.2677001953
502.5313110352 498.4454040527 493.9809875488 489.1151123047 483.8228149414
478.0840148926 471.8710021973 465.200592041 458.0701904297 450.5215148926
442.5758972168 434.287689209 425.687286377 416.8734130859 407.9067077637
398.9106140137 389.9625854492 381.2340087891 372.8338012695 365.0069885254
357.8576049805 351.8382873535 347.3020935059 344.366607666 343.575592041
342.6073913574 339.7362976074 333.9975891113 323.6401977539 311.6445922852
300.5488891602 290.1065979004 281.1713867188 271.9695129395 260.7142944336
250.8603057861 245.7888031006 242.7973937988 239.8802032471 235.4989929199
228.0426940918 220.4270019531 215.3592987061 210.5131072998 203.7510986328
196.0836029053 187.8937988281 180.31199646 174.2299041748 168.5014038086
162.2250976562 156.3997955322 152.1743011475 147.0223999023 137.7059020996
128.8117980957 123.4116973877 118.7914962769 113.9521026611 108.7117996216
104.2089004517 100.360496521 97.17169952393 94.06240081787 89.86917877197
84.81133270264 79.0651473999 74.07965087891 69.59156799316 22.48987960815
25.3406791687 27.62089920044 29.35897064209 30.76685905457 31.7306804657
32.24668121338 32.26279067993 31.93162918091 31.30253982544 30.82913017273
31.02589035034 31.51088905334 32.07049179077 32.6067199707 32.97584915161
33.29875183105 33.65393829346 34.09770965576 34.69765090942 35.56185913086
36,72270965576 38.25387954712 40.14476013184 42.10673904419 44.13756942749
45.96913909912 47.34278869629 48.74483108521 50.44567871094 52.26919937134
54.17358016968 56.16640090942 58.27956008911 60.49644088745 62.81996917725
65.20104980469 67.61103820801 69.98959350586 72.28623199463 74.45571136475
```

```
76.44898223877 78.22959899902 79.74656677246 81.00762939453 81.92816925049
83.14042663574 85.26236724854 87.5221862793 89.18155670166 91.11338043213
93.88999938965 97.09546661377 100.2301025391 102.8917999268 104.8616027832
106.1968002319 107.0469970703 107.7469024658 108.6318969727 109.603302002
110.6579971313 111.7449035645 112.8193969727 113.8538970947 114.7947006226
115.6309967041 116.3363037109 116.9192962646 117.3522033691 117.7313995361
118.1204986572 118.4601974487 118.6891021729 118.8068008423 118.837600708
118.7276992798 118.4872970581 118.0570983887 117.4104003906 116.5824966431
115.4934005737 114.4646987915 113.4980010986 113.5177001953 114.9772033691
117.0897979736 120.0925979614 122.1748962402 122.4228973389 122.3199996948
122.720703125 123.4825973511 123.9534988403 124.4617996216 124.8097000122
125.1464004517 126.6036987305 128.5258026123 130.6981964111 132.0260925293
130.7512969971 128.7041931152 127.8498001099 127.4950027466 127.1804962158
126.8672027588 126.4220962524 125.9669036865 125.5173034668 124.9914016724
124.2565994263 123.3626022339 122.4228973389 120.3960037231 119,7863998413
119.7863998413 119.6706008911 119.774597168 120.5634994507 125.1399002075
137.511505127 150.0823059082 155.6369018555 157.971206665 159.1080932617
155.5491943359 145.5500030518 133.7816925049 125.9311981201 120.7444000244
116.9934997559 114.3559036255 112.0854034424 109.4348983765 55 57 59 60 61.5
63.3325881958 67.87793731689 72.47559356689 77.60710144043 83.00009918213
88.20632171631 93.13789367676 97.56301116943 101.3917007446 104.18409729
106.5647964478 108.6549987793 110.5008010864 112.5958023071 114.34400177
115.8015975952 116.9915008545 117.2990036011 116.3673019409 114.8874969482
105.9247970581 82.85154724121 58.62102127075 45.41461181641 36.4799118042
26.561460495 18.30886077881 13.52737045288 10.58090019226 7.722758769989
5.293314933777 3.218122959137 1.634312033653 .5603719949722 5.18589988e-02
.3611220121384 1.334085941315 2.901837110519 4.946970939636 7.3092918396
9.921575546265 12.62788009644 15.38615036011 18.11414909363 20.7175693512
23.12990951538 25.32953071594 27.25087928772 28.93474006653 30.37663078308
31.61290931702 32.71847915649 33.71487045288 34.62545013428 35.4899597168
36.34646987915 37.19530105591 38.04700088501 38.91131973267 39.80644989014
40.73740005493 41.71712875366 42.74977874756 43.84278869629 45.00246810913
46.23374938965 47.54389190674 48.93790054321 50.4181098938 51.98883056641
53.64233016968 55.37776947021 57.17781066895 59.03308105469 60.91764068604
62.81108856201 64.68386077881 66.50591278076 68.26068878174 69.92027282715
71.49333953857 72.96591186523 74.35520172119 75.66609954834 76.91562652588
78.12731170654 79.30623626709 80.46759033203 81.61100769043 82,74160003662
83.85806274414 84.96048736572 86.04859161377 87.12168884277 88.18035888672
89.22456359863 90.25498199463 91.27210235596 92.2763671875 93.26828765869
94.24812316895 95.21626281738 96.17288970947 97.11827087402 98.05267333984
98.97635650635 99.88970184326 100.7929992676 101.6867980957 102.5714035034
103.447303772 104.3151016235 105.1753997803 106.0286026001 106.8752975464
107.7162017822 108.5518035889 109.382598877 110.2090988159 111.0319976807
111.851600647 112.6684036255 113.4826965332 114.2950973511 115.1056976318
115.9149017334 116.7229995728 117.5300979614 118.3364028931 119.1420974731
119.947303772 120.7521972656 121.556602478 122.3609008789 123.1648025513
```

```
123.96849823 124.7717971802 125.5748977661 126.3775024414 127.1797027588
127.981300354 128.7821044922 129.5821075439 130.3809967041 131.1788024902
131.9750976562 132.7698059082 133.5628051758 134.3536987305 135.1425018311
135.9288024902 136.7127075195 137.4940032959 138.2700958252 139.0446014404
564.7626953125 561.9439086914 559.1975708008 556.5979003906 554.1096801758
551.7244873047 549.4312744141 547.2194824219 545.0744018555 542.9830932617
540.9276123047 538.8925170898 536.8568115234 534.8034057617 532.7078857422
530.551574707 528.3071899414 525.954284668 523.4628295898 520.8107299805
517.9653930664 514.9039916992 511.5924072266 508.0068969727 504.1140136719
499.8895874023 495.303314209 490.3320007324 484.9520874023 479.1431884766
472.8922119141 466.182800293 459.0263061523 451.412109375 443.4010009766
435.0213928223 426.3385009766 417.374786377 408.2475891113 398.9920959473
389.7844848633 380.6657104492 371.8815002441 363.5108947754 355.7955932617
348.62109375 342.7692871094 338.2633056641 335.3023986816 334.8948059082
334.0538024902 329.4831848145 322.9097900391 315.9274902344 307.504486084
297.5419006348 288.4099121094 282.9739990234 277.2394104004 267.1293029785
256.9400939941 250.4777069092 245.5052032471 241.3121948242 237.5424041748
233.9190063477 229.6891021729 223.6076965332 217.2904052734 212.554901123
206.6930999756 196.6808929443 186.0771942139 177.536895752 170.5130004883
164.8522033691 160.5220947266 157.5433044434 153.7236022949 145.4710998535
137.3103027344 132.6967010498 128.9485931396 125.2384033203 120.9826965332
116.1644973755 111.6787033081 108.3544006348 105.2276000977 101.7927017212
97.93728637695 92.51512145996 87.28439331055 85.30564880371 22.59671020508
24.14208030701 25.51437950134 27.21372032166 28.79241943359 29.98443031311
30.74357032776 30.89430046082 30.54603004456 29.65493965149 28.85627937317
29.02561950684 29.53310966492 30.03882026672 30.4790096283 30.65357017517
30.73591995239 30.85347938538 31.0640296936 31.45237922668 32.14416885376
33.23390960693 34.75109100342 36.59241104126 38.91764068604 41.86742019653
44.57580184937 46.28276062012 47.64115905762 49.52743148804 51.55141067505
53.503490448 55.51327133179 57.55152893066 59.63035964966 61.76216888428
63.91188812256 66.07688140869 68.19819641113 70.23992919922 72.16153717041
73.94229125977 75.50797271729 76.80333709717 77.82829284668 78.30795288086
79,18309020996 81.48739624023 84.16858673096 86.32900238037 88.55461120605
90.94278717041 93.42813873291 95.85701751709 98.15744781494 100.3850021362
102.3501968384 104.0093994141 105.4301986694 106.7725982666 108.0442962646
109.3227005005 110.5362014771 111.6641998291 112.7059020996 113.6622009277
114.5380020142 115.3037033081 115.9857025146 116.5627975464 117.0776977539
117.521697998 117.8981018066 118.1911010742 118.3856964111 118.5027999878
118.4945983887 118.3836975098 118.1427001953 117.75 117.3057022095 116.7415008545
116.3237991333 115.945098877 116.1783981323 117.3590011597 118.8550033569
120.8091964722 122.1207962036 122.3411026001 122.1965026855 122.165802002
122.1128997803 121.5380020142 121.0154037476 119.9292984009 119.8852996826
122.4746017456 125.0901031494 126.9960021973 127.7429962158 126.9542007446
126.1977005005 126.435798645 126.9604034424 127.0602035522 126.9365005493
126.5059967041 126.0206985474 125.7451019287 125.4142990112 124.7910003662
123.9849014282 122.9928970337 121.3104019165 120.7007980347 120.7007980347
```

```
121.2947998047 120.7326965332 118.8701019287 119.9683990479 129.5762023926
140.4384002686 145.8809967041 148.9624023438 150.112197876 148.5478973389
144.5341033936 138.1788024902 131.4140014648 125.1175994873 120.7892990112
117.8227996826 114.6587982178 111.4104003906 42 44 46 48 50 52 56 60.46889877319
66.25504302979 71.73384857178 76.8215637207 81.38060760498 85.2928237915
88.47859191895 90.58361816406 92.23532867432 93.4434967041 95.85159301758
100.7593994141 106.7947998047 112.8799972534 117.4264984131 119.5544967651
118.3728027344 113.9718017578 105.1071014404 91.7642364502 76.75715637207
63.43893814087 50.924659729 37.46343994141 26.12161064148 19.75036048889
15.82927036285 11.53849983215 8.078056335449 4.983224868774 2.435338973999
.6828420162201 -0.3923420012 -.397336006165 .3680880069733 1.802487015724
3.75340294838 6.001762866974 8.482378005981 11.03145027161 13.60958003998
16.17642021179 18.63480949402 20.98183059692 23.16176986694 25.18419075012
27.01055908203 28.63281059265 30.06002044678 31.32859039307 32.45600128174
33.44834136963 34.36296844482 35.24885940552 36.10884857178 36.96152877808
37.82075119019 38.71530914307 39.64556884766 40.62825012207 41.66469955444
42.76271057129 43.92808151245 45.16347122192 46.47732925415 47.87073135376
49.34780883789 50.90975189209 52.55126190186 54.27146148682 56.05366897583
57.89105987549 59.75646972656 61.63573074341 63.4928894043 65.3000869751
67.04470062256 68.69965362549 70.27346801758 71.74993133545 73.14848327637
74.47940826416 75.75482940674 76.99214935303 78.19574737549 79.37899017334
80.54122161865 81.68747711182 82.81683349609 83.92935943604 85.02543640137
86.10415649414 87.16677856445 88.21295166016 89.24397277832 90.26006317139
91.26216125488 92.25066375732 93.22619628906 94.18911743164 95.13981628418
96.07865905762 97.00596618652 97.9221496582 98.8275680542 99.72264862061
100.6078033447 101.4837036133 102.3506011963 103.209197998 104.0600967407
104.9038009644 105.7409973145 106.572303772 107.3981018066 108.2192001343
109.0361022949 109.8491973877 110.6591033936 111.4663009644 112.2711029053
113.0738983154 113.8751983643 114.6751022339 115.4738998413 116.2720031738
117.0693969727 117.8663024902 118.662902832 119.459197998 120.2553024292
121.0513000488 121.8471984863 122.6428985596 123.4384002686 124.2337036133
125.0288009644 125.8234024048 126.6175994873 127.4112014771 128.2039031982
128.9956970215 129.7864074707 130.5756988525 131.363494873 132.1495056152
132.9335021973 133.7153015137 134.4947967529 135.2718048096 136.0458068848
136.8173980713 137.5854949951
569.5477294922 566.4343261719 563.4724121094 560.7036743164 558.0286865234
555.450012207 552.9553833008 550.533203125 548.1682739258 545.8463134766
543.5490112305 541.2592163086 538.9564819336 536.6212768555 534.2305908203
531.7626953125 529.1926269531 526.4965820312 523.6475830078 520.6206054688
517.3867797852 513.9196777344 510.1903991699 506.1719055176 501.8363952637
497.1575012207 492.1106872559 486.6716918945 480.8222045898 474.541809082
467.824005127 460.6543884277 453.0439147949 444.9854125977 436.5437011719
427.7679138184 418.7073059082 409.3935852051 399.9280090332 390.3702087402
380.8728942871 371.516204834 362.5038146973 353.9269104004 345.903503418
338.4648132324 332.4757080078 328.3351135254 325.3472900391 323.2897033691
321.1416015625 317.9501037598 313.5143127441 306.8758850098 298.7856140137
```

```
290.2695922852 282.8753051758 278.4028015137 273.7471923828 265.7027893066
256.8641052246 250.5467071533 245.0350036621 239.7247009277 236.3542938232
236.120803833 234.9158935547 228.8497924805 221.9268035889 218.2236938477
213.1172027588 201.9886016846 189.3520965576 179.8589935303 172.5563964844
167.0742950439 163.1678924561 160.4555969238 156.783706665 149.5108032227
141.9700012207 137.1764984131 133.4342041016 130.1127929688 126.7012023926
122.9057006836 119.5548019409 117.7734985352 115.3585968018 109.8785018921
103.8735961914 99.90809631348 97.56466674805 95.27562713623 22.97150039673
23.69556999207 24.30336952209 25.86959075928 27.19337081909 28.47520065308
29.67481040955 30.54022026062 30.21283912659 29.22215080261 28.13097000122
27.84590911865 27.92911911011 28.13422966003 28.33618927002 28.39011001587
28.39211082458 28.41097068787 28.513879776 28.76302909851 29.23903083801
29.97075080872 31.06147956848 32.45877075195 34.87306976318 39.02349853516
43.03464126587 45.21841049194 46.6830291748 48.50659942627 50.50473022461
52.55149078369 54.63055038452 56.66622161865 58.66717910767 60.66448974609
62.6402015686 64.60582733154 66.5237197876 68.38110351562 70.13954925537
71.76715087891 73.21925354004 74.46069335938 75.49223327637 76.24324035645
77.33040618896 79.34340667725 81.73058319092 83.90849304199 85.99900054932
88.05126953125 89.9204864502 91.4916229248 93.30937194824 95.85122680664
98.54483032227 100.7757034302 102.7194976807 104.4793014526 106.0897979736
107.681602478 109.116897583 110.2921981812 111.3240966797 112.320602417
113.2565994263 114.116897583 114.9054031372 115.605796814 116.220703125
116.7421035767 117.1731033325 117.5154037476 117.7802963257 117.9789962769
118.0892028809 118.1140975952 118.0634994507 117.9401016235 117.8255004883
117.7211990356 117.6866989136 117.6615982056 117.8613967896 118.5187988281
119.4328994751 120.8488998413 122.0727996826 122.4632034302 122.452003479
122.28099823 121.1528015137 118.0942001343 114.7518005371 111.4803009033
111.0361022949 116.8654022217 122.5215988159 123.4953994751 122.9590988159
123.0699996948 123.9761962891 125.1756973267 126.2049026489 126.7113037109
126.792098999 126.5579986572 126.2065963745 125.9449996948 125.6207962036
125.0708999634 124.3702011108 123.5626983643 122.9032974243 122.6695022583
122.2248001099 122.2838973999 121.5206985474 119.7174987793 119.3742980957
123.5655975342 129.1136932373 132.6381072998 134.9337005615 135.1811065674
135.3766937256 136.908493042 136.5191955566 132.6900024414 127.3870010376
123.5370025635 120.6668014526 116.9712982178 113 40 50 48 44.84904098511
37.0728302002 39.2668800354 43.96551895142 50.15839004517 55.78099060059
60.97277069092 65.78175354004 69.9846496582 73.41230773926 75.94925689697
77.25218963623 77.69761657715 76.94696807861 78.666847229 85.87983703613
96.0223236084 107.5658035278 116.4365997314 118.8328018188 116.9047012329
112.8283004761 107.0542984009 99.36512756348 89.8399887085 78.77778625488
65.97860717773 52.70121002197 40.71607971191 31.12591934204 23.70903015137
18.08431053162 13.61073970795 9.055381774902 5.10107421875 2.356684923172
.5773950219154 -4.8190001e-03 .4200359880924 1.631667017937 3.415833950043
5.436584949493 7.665187835693 9.929371833801 12.22782993317 14.51865959167
16.77103996277 18.98596954346 21.12969017029 23.19607925415 25.1408290863
26.91752052307 28.5272808075 29.95603942871 31.21738052368 32.29333114624
```

```
33.25226974487 34.15063095093 35.00371932983 35.85009002686 36.70291900635
37.59337997437 38.52457046509 39.51264953613 40.55699157715 41.66262054443
42.83409118652 44.0747795105 45.38977050781 46.78063964844 48.24988937378
49.79948043823 51.4252281189 53.12593078613 54.88927078247 56.7082901001
58.56053924561 60.43019866943 62.28123855591 64.0849609375 65.82834625244
67.47937011719 69.05049133301 70.53163146973 71.93811035156 73.28569030762
74.58413696289 75.8458404541 77.07485198975 78.28099060059 79.46421813965
80.62841796875 81.77281951904 82.89781188965 84.00351715088 85.0896987915
86.15727996826 87.2066116333 88.23872375488 89.25443267822 90.25453948975
91.23992156982 92.21112823486 93.16889190674 94.11360168457 95.04585266113
95.96601104736 96.87460327148 97.77203369141 98.65881347656 99.53540039062
100.4023971558 101.2602996826 102.1098022461 102.9513015747 103.7855987549
104.6132965088 105.4348983765 106.2510986328 107.0625991821 107.8697967529
108.6733016968 109.4735031128 110.2712020874 111.0664978027 111.8599014282
112.651802063 113.4425964355 114.2322998047 115.0214004517 115.8099975586
116.598197937 117.3861999512 118.1741027832 118.9618988037 119.7497024536
120.5374984741 121.325302124 122.1130981445 122.9008026123 123.6883010864
124.4755020142 125.262298584 126.0485992432 126.834197998 127.6190032959
128.4026031494 129.1849975586 129.9658050537 130.7449035645 131.5220031738
132.2969970703 133.0695037842 133.8395996094 134.6069946289 135.3690948486
136.1293945312
573.6641235352 570.5042724609 567.408996582 564.4506225586 561.5919189453
558.8225708008 556.1295776367 553.5009765625 550.919921875 548.3720703125
545.8377075195 543.3001098633 540.7366943359 538.1290893555 535.4517822266
532.6851196289 529.8010864258 526.7788696289 523.5883789062 520.2081298828
516.6060791016 512.7603149414 508.6390991211 504.2203063965 499.4739074707
494.37890625 488.9092102051 483.0461120605 476.7702941895 470.0667114258
462.9278869629 455.3432922363 447.3258056641 438.8674926758 430.0425109863
420.9064025879 411.5051879883 401.8612060547 392.0802001953 382.2095031738
372.4000854492 362.6978149414 353.3392944336 344.2676086426 335.9281005859
328.1041870117 321.3734130859 316.4507141113 312.4331970215 308.0824890137
304.2926940918 302.1408996582 298.4653930664 291.6455993652 284.0867919922
277.2838134766 271.7388000488 267.3102111816 262.3601989746 255.7481994629
248.7660064697 243.5010070801 238.9739074707 233.9309997559 230.9866027832
233.1354980469 234.487197876 229.2476043701 222.5729980469 219.5682983398
214.6750030518 202.7832946777 189.8063049316 180.6300048828 173.6972961426
168.2902069092 164.178604126 160.7250061035 156.6219940186 149.8883056641
142.9544067383 137.7104034424 133.5314941406 130.3946990967 127.7142028809
125.1684036255 123.0684967041 122.6985015869 120.8783035278 113.2483978271
105.0365982056 100.092300415 97.13887023926 95.36405181885 24.64492034912
24.1474609375 24.43751907349 25.16856956482 26.0847492218 27.02750968933
27.87461090088 28.48476028442 28.80454063416 29.04562950134 27.71806907654
26.97603988647 26.53099060059 26.35209083557 26.29726982117 26.25707054138
26.23977088928 26.23716926575 26.29846954346 26.46315956116 26.76593971252
27.13781929016 27.8426990509 28.78339958191 30.87656021118 35.51568984985
40.34606170654 42.99002075195 44.9439201355 47.13146972656 49.21049118042
```

```
51.41856002808 53.58132171631 55.61307144165 57.58885955811 59.49237823486
61.33755874634 63.15953063965 64.93370819092 66.66368865967 68.3180770874
69,85186004639 71,26335144043 72,55359649658 73,78311920166 75,04122161865
76.46734619141 78.14497375488 80.02464294434 81.92825317383 83.75827026367
85.40268707275 86.80500030518 87.72199249268 89.05500793457 91.7942199707
94.89736938477 97.44100189209 99.73828125 101.8447036743 103.7574005127
105.6577987671 107.320098877 108.591003418 109.6720962524 110.7602996826
111.7902984619 112.7633972168 113.6699981689 114.478302002 115.1871032715
115.7750015259 116.2608032227 116.6427993774 116.9604034424 117.2386016846
117.4609985352 117.6508026123 117.8212966919 117.9742965698 118.1744003296
118.4115982056 118.646697998 118.756401062 118.8449020386 118.9929962158
119.3655014038 120.5736999512 121.8087005615 122.5453033447 122.7199020386
122.4975967407 120.5402984619 115.4164962769 109.0703964233 102.9534988403
100.7796020508 107.9045028687 116.8012008667 118.2080993652 118.1691970825
120.37550354 122.5727996826 124.2957000732 125.4933013916 126.204498291
126.4571990967 126.4721984863 126.2757034302 126.0022964478 125.6182022095
125.0979995728 124.5170974731 123.9509963989 123.449798584 123.1000976562
122.7846984863 122.6210021973 122.1679992676 121.4002990723 120.5995025635
119.9744033813 120.0352020264 120.9966964722 121.9833984375 120.9984970093
120,9987030029 125.4368972778 129.8634033203 130.1625976562 128.5807037354
126.8547973633 123.7128982544 120 117 40 45 34 32 33.2901802063 34.00447845459
37.11219024658 41.64004898071 46.31410980225 50.98783111572 55.47011184692
59.37355041504 62.41569900513 64.39141082764 65.01558685303 64.71533966064
62.46902084351 62.96799850464 70.7307434082 82.66670227051 97.52481079102
109.8999023438 112.8529968262 111.3716964722 110.0418014526 107.5718994141
104.7269973755 99.79795837402 91.57676696777 81.08878326416 70.19132232666
58.9189491272 46.70056915283 35.87776184082 28.42561912537 22.31933021545
15.35418987274 9.524561882019 5.509945869446 2.994577884674 1.916458964348
1.834426999092 2.695827960968 4.189149856567 5.808929920197 7.601035118103
9.408740997314 11.24308013916 13.14383983612 15.06171989441 17.10511016846
19.15259933472 21.26460075378 23.30534934998 25.24305915833 27.03928947449
28.62355995178 30.02076911926 31.16555976868 32.1502494812 33.04653167725
33.87714004517 34.71203994751 35.55366134644 36.44276046753 37.37683105469
38.37567901611 39.43394088745 40.55307006836 41.73728942871 42.98448944092
44.30184173584 45.68576049805 47.14392089844 48.6746711731 50.27853012085
51,95399093628 53,69223022461 55,48929977417 57,3243598938 59,1856803894
61.03929138184 62.85905075073 64.61003875732 66.25861358643 67.8203125
69.30117797852 70.7194519043 72.08471679688 73.40643310547 74.69317626953
75.94869232178 77.17946624756 78.38577270508 79.56980133057 80.73140716553
81.87029266357 82.98721313477 84.08167266846 85.15516662598 86.20794677734
87.24156951904 88.25686645508 89.25504302979 90.23710632324 91.20388793945
92.15627288818 93.09480285645 94.02024841309 94.93305206299 95.83389282227
96.72318267822 97.60153961182 98.4694519043 99.32758331299 100.176399231
101.0167007446 101.8488998413 102.6737976074 103.491897583 104.3040008545
105.1106033325\ 105.9124984741\ 106.7100982666\ 107.5039978027\ 108.2947998047
109.082901001 109.8687973022 110.6529998779 111.4356994629 112.217300415
```

```
112.9981002808 113.7782974243 114.5580978394 115.3376998901 116.1172027588
116.896697998\ 117.6763000488\ 118.4561004639\ 119.2359008789\ 120.0158996582
120.7958984375 121.5759963989 122.3561019897 123.1359024048 123.9154968262
124.6946029663 125.4730987549 126.2508010864 127.0274963379 127.8029022217
128.5767974854 129.349105835 130.1194000244 130.8874969482 131.6531982422
132.4163970947 133.1766052246 133.9342041016 134.688293457
577.7103271484 574.2716064453 570.9713134766 567.8499145508 564.811706543
561.8560791016 558.9697265625 556.1390991211 553.3477783203 550.5797729492
547.8159179688 545.0377197266 542.2235717773 539.3530273438 536.4024047852
533.3491821289 530.1682739258 526.8358764648 523.3253173828 519.6118164062
515.6682128906 511.4689025879 506.987487793 502.199005127 497.0787963867
491.6036987305 485.753112793 479.5068969727 472.8507080078 465.7694091797
458.2579956055 450.3085021973 441.9328918457 433.128112793 423.9648132324
414.5047912598 404.7843017578 394.8406982422 384.7432861328 374.5491943359
364.3367004395 354.1530151367 344.1659851074 334.4154052734 325.4605102539
317.6557922363 309.916595459 300.8028869629 292.5440063477 287.9125061035
284.2421875 277.7189941406 269.7774963379 263.5173950195 258.2125854492
254.1224975586 251.0527954102 246.6320037842 240.7832946777 234.0252075195
227.8282012939 224.095993042 221.6741943359 220.0897979736 220.0507965088
221.9216003418 223.0688934326 221.3014068604 217.7583007812 213.7469940186
207.4515075684 196.8067932129 185.6439056396 177.5791931152 171.3385925293
166.5303955078 162.1611022949 157.1945037842 151.7057952881 145.3583068848
139.1464996338 134.0762939453 130.0478057861 127.2500991821 125.0080032349
122.393699646 119.9708023071 118.5636978149 115.6264038086 108.7742004395
100.8676986694 94.99858856201 90.92672729492 87.01190185547 25.56007957458
24.51963043213 24.26140022278 24.4811000824 24.99764060974 25.62627983093
26.26614952087 26.84881973267 27.4331703186 28.25713920593 26.88320922852
25.91452980042 25.19506072998 24.76832008362 24.54257965088 24.39558029175
24.33131027222 24.29557991028 24.3168296814 24.42697906494 24.63018989563
24.94717025757 25.51411056519 26.38253974915 28.08017921448 31.10288047791
34.74843978882 38.26412963867 41.63230895996 44.88705062866 47.75796890259
50.15856170654 52.33055877686 54.39902877808 56.37094116211 58.22225952148
59.97679901123 61.72095108032 63.42235183716 65.08406829834 66.69915771484
68.22701263428 69.68755340576 71.09635162354 72.53772735596 74.07350921631
75.62702178955 77.23457336426 78.86248016357 80.49868011475 82.05638122559
83.35694122314 84.4474029541 85.3313293457 86.64453125 89.00096893311
91.77191162109 94.3303604126 96.76262664795 99.03811645508 101.160697937
103.1677017212 104.9481964111 106.4175033569 107.7036972046 108.9354019165
110.0966033936 111.2052993774 112.235496521 113.1592025757 113.9583969116
114.6063995361 115.1337966919 115.5604019165 115.9347991943 116.2732009888
116.5911026001 116.9502029419 117.3335037231 117.7457962036 118.201499939
118.6555023193 119.0594024658 119.3538970947 119.5486984253 119.7259979248
120.0698013306 120.891998291 121.8415985107 122.5493011475 122.6934967041
122.1789016724 119.7189025879 114.3735961914 106.3550033569 95.53357696533
88.50198364258 91.5308303833 99.40589904785 107.2636032104 114.282699585
119.00340271 122.1382980347 124.1220016479 125.1945037842 125.8519973755
```

```
126.1358032227 126.2142028809 126.0876998901 125.8396987915 125.4632034302
124.9681015015 124.4679031372 124.0015029907 123.5766983032 123.2944030762
123.0835037231 122.987197876 122.9458999634 122.8649978638 121.9674987793
120.1470031738 118.2660980225 117.2929992676 116.6697006226 114.8490982056
113.5436019897 113.266998291 115.8823013306 123.7914962769 130.6797027588
131.1125030518 127.1763000488 117 110 109 40 35 30.75008010864 29.47381973267
29.68598937988 31.86434936523 35.18960952759 38.62215042114 42.40528106689
46.52503967285 50.29030990601 53.02442932129 54.68188095093 55.03691101074
54.4827003479 52.86283111572 52.987449646 57.1297416687 65.76516723633
80.04119873047 93.46562194824 99.40798187256 101.8928985596 104.1929016113
105.8498001099 107.3333969116 106.8163986206 102.8846969604 96.32920837402
87.81239318848 77.52147674561 65.80341339111 54.05958938599 44.06789016724
34.58517074585 23.97841072083 15.06525993347 10.02453041077 7.196348190308
5.586944103241 4.941654205322 5.229317188263 6.226849079132 7.27344083786
8.434321403503 9.577212333679 10.78355979919 12.11322975159 13.59998989105
15.3525800705 17.27844047546 19.40022087097 21.55586051941 23.6432094574
25.61992073059 27.36179924011 28.88076972961 30.07716941833 31.06406974792
31.94465065002 32.74872970581 33.55686187744 34.38272857666 35.26770019531
36.20835113525 37.21829986572 38.29330062866 39.43519973755 40.63930130005
41.89749908447 43.21596908569 44.59336090088 46.0357208252 47.54356002808
49.1188583374 50.76319122314 52.47072982788 54.23838043213 56.05263900757
57.90240097046 59.76609039307 61.63203811646 63.42012023926 65.04445648193
66.57324981689 68.05467987061 69.48854064941 70.87645721436 72.22441101074
73.53894042969 74.82232666016 76.07948303223 77.31014251709 78.51566314697
79.69566345215 80.84983825684 81.97873687744 83.08238983154 84.16210174561
85.21874237061 86.25379943848 87.268699646 88.26467132568 89.24320983887
90.20519256592 91.15189361572 92.08392333984 93.00227355957 93.90746307373
94.80027770996 95.6812210083 96.55097961426 97.41007232666 98.25919342041
99.09887695312 99.92986297607 100.7527008057 101.5681991577 102.3768005371
103.179397583 103.9765014648 104.7687988281 105.5568008423 106.3413009644
107.1227035522 107.9013977051 108.6780014038 109.4530029297 110.2265014648
110.9991989136 111.7710037231 112.5425033569 113.3135986328 114.0847015381
114.855796814 115.6270980835 116.3985977173 117.1703033447 117.9422988892
118.7145004272 119.4869995117 120.2595977783 121.0322036743 121.8047027588
122.5771026611 123.3490982056 124.1205978394 124.8912963867 125.6610031128
126.4296035767 127.1967010498 127.962097168 128.7256011963 129.4868927002
130.245803833 131.0021972656 131.7559051514 132.5039978027 133.2503051758
581.1286010742 577.6450195312 574.2180175781 570.9174194336 567.7044067383
564.5676879883 561.4926757812 558.4661865234 555.4702758789 552.4896850586
549.5034179688 546.4942016602 543.4384765625 540.3173217773 537.1049194336
533.7811279297 530.3181762695 526.6956176758 522.883972168 518.862121582
514.6002807617 510.0775146484 505.2647094727 500.1416931152 494.6820068359
488.8673095703 482.6755065918 476.0914916992 469.0994873047 461.6893005371
453.8547058105 445.5918884277 436.9111938477 427.8117980957 418.3622131348
408.6231994629 398.6296081543 388.4242858887 378.0520935059 367.5676879883
357.003112793 346.3909912109 335.8193969727 325.4144897461 315.3500976562
```

```
306.8096923828 297.3854980469 283.6849060059 271.1184082031 266.0822143555
260.4677124023 246.6212005615 234.3744049072 230.9750061035 230.93699646
229.5829925537 226.8988037109 221.4308013916 214.5234985352 207.5032043457
201.8329925537 199.8562927246 200.0357971191 201.8218994141 204.096206665
204.616897583 205.2424926758 207.078994751 206.9573974609 202.4454956055
195.116104126 186.5252075195 177.9342041016 171.3323974609 165.8609008789
161.4405975342 156.6546020508 150.1307983398 143.311706543 137.337097168
132.1157989502 127.4595031738 123.672203064 121.009803772 118.7379989624
115.6405029297 112.3399963379 109.2646026611 105.2225036621 99.77764892578
93.27938842773 85.85613250732 77.83815002441 27.06755065918 25.29487991333
24.22056007385 23.72361946106 23.64636039734 23.8609790802 24.25219917297
24.74102020264 25.29476928711 25.92943954468 26.69462966919 25.74641990662
24.67823028564 23.83060073853 23.27519035339 22.94495010376 22.7255897522
22.61980056763 22.55579948425 22.55874061584 22.63946914673 22.82859992981
23.19845962524 23.80608940125 24.75470924377 26.03887939453 27.2009601593
29.22821044922 33.14920043945 37.68473815918 41.95777130127 45.7677192688
48.60581970215 50.89279174805 53.08943939209 55.04581832886 56.82580947876
58.53586959839 60.25371932983 61.96683120728 63.60620117188 65.19933319092
66.74031066895 68.2818069458 69.85265350342 71.4781036377 73.23697662354
74.94407653809 76.57106018066 78.10782623291 79.48837280273 80.73166656494
81.69460296631 82.58030700684 83.60900115967 84.96170806885 86.80699157715
89.00576782227 91.35552215576 93.76299285889 96.10637664795 98.3274230957
100.3770980835 102.236000061 103.9179000854 105.4410018921 106.8438034058
108.1567993164 109.4196014404 110.5776977539 111.6184005737 112.5 113.2186965942
113.8117980957 114.2883987427 114.6927032471 115.0581970215 115.4601974487
116.008102417 116.6537017822 117.318397522 117.9863967896 118.5654983521
119.0677032471 119.5195007324 119.8970031738 120.3275985718 120.7882003784
121.3406982422 121.8917007446 122.3929977417 122.3116989136 121.4697036743
118.8203964233 113.9928970337 106.7163009644 94.25189208984 83.9672088623
82.49812316895 87.12399291992 99.2379989624 112.242401123 118.5314025879
122.0208969116 124.0357971191 124.8292007446 125.4366989136 125.6651000977
125.776802063 125.6976013184 125.4969024658 125.1649017334 124.7220001221
124.2341995239 123.7554016113 123.3827972412 123.2228012085 123.1940002441
123.2363967896 123.2741012573 123.6051025391 123.0972976685 121.3725967407
119.0861968994 117.0520019531 115.1261978149 112.646697998 110.0698013306
104.6169967651 103.8901977539 117.6211013794 131.5406951904 133.6085968018
129.7350006104 121.054397583 118 115 37 33 25.21837043762 25.97884941101
26.09056091309 27.71504974365 30.108959198 32.52635955811 35.41104125977
39.16070175171 42.72154998779 45.18867111206 46.68516921997 46.99737167358
46.73038864136 46.2992401123 46.54455947876 46.8363609314 50.68072891235
61,9987411499 74.47528839111 82.48651885986 88.98909759521 95.05795288086
100.7977981567 106.7145996094 110.6436004639 111.9944000244 109.6803970337
104.05909729 95.64295196533 85.50829315186 74.23915100098 62.35742950439
49.99554824829 36.1304397583 24.12000083923 17.20829963684 13.37489032745
10.84506988525 9.840962409973 9.602150917053 9.800277709961 9.981509208679
10.21790027618 10.4384098053 10.77497005463 11.37664031982 12.25848960876
```

```
13.65038013458 15.36674022675 17.53342056274 19.82768058777 22.12853050232
24.3332901001 26.21011924744 27.8188495636 29.01992988586 29.96075057983
30.81214904785 31.58012962341 32.36582946777 33.18061065674 34.069190979
35.02537918091 36.05765914917 37.1600189209 38.33308029175 39.56703948975
40.8401184082 42.16416931152 43.53268814087 44.95645904541 46.43183898926
47.97122955322 49.57456970215 51.24298095703 52.97277832031 54.75473022461
56.58570861816 58.44258117676 60.34384155273 62.16558837891 63.78147888184
65.29918670654 66.79768371582 68.25552368164 69.66947174072 71.04683685303
72.3903427124 73.703956604 74.98838043213 76.24506378174 77.47263336182
78.67183685303 79.84145355225 80.98264312744 82.0952835083 83.18109893799
84.24117279053 85.27731323242 86.29128265381 87.28455352783 88.25901031494
89.21569824219 90.15622711182 91.08128356934 91.99214172363 92.88932800293
93.7738494873 94.64614868164 95.50708770752 96.35716247559 97.19714355469
98.02755737305 98.84921264648 99.66264343262 100.4686965942 101.2677993774
102.0608978271 102.8485031128 103.631401062 104.4100036621 105.1849975586
105.9570007324 106.7265014648 107.4938964844 108.259803772 109.0242996216
109.7880020142 110.5511016846 111.3139038086 112.076499939 112.8392028809
113.6020965576 114.365196228 115.1287002563 115.8925018311 116.6567001343
117.4213027954 118.1862030029 118.9514007568 119.7166976929 120.4820022583
121.2472991943 122.0121994019 122.7767028809 123.5404968262 124.3034973145
125.0652008057 125.8255004883 126.584197998 127.341003418 128.0955047607
128.8477020264 129.5973052979 130.3437957764 131.0877075195 131.8278961182
584.4812011719 580.7380981445 577.1201171875 573.6655883789 570.283996582
566.9719848633 563.7152099609 560.499206543 557.3068237305 554.1212158203
550.9224853516 547.6917114258 544.4069213867 541.0469970703 537.5883789062
534.0089111328 530.2836914062 526.3894042969 522.3004760742 517.9932250977
513.4420776367 508.6234130859 503.5130004883 498.0882873535 492.327911377
486.2114868164 479.7219848633 472.8431091309 465.5632019043 457.8714904785
449.7650146484 441.2409973145 432.3074951172 422.962890625 413.2757873535
403.3146972656 393.1037902832 382.686706543 372.0957946777 361.3919067383
350.5703125 339.6955871582 328.6535949707 317.4938049316 305.8511962891
293.7331848145 280.3015136719 264.6986083984 250.3775024414 241.4906005859
229.8092041016 206.0684051514 188.8852996826 197.5872039795 210.8509063721
207.8408966064 199.9230957031 194.2772064209 188.0001068115 180.3690948486
175.0054931641 175.3762969971 177.9635925293 179.0872039795 179.7890930176
180.6248016357 182.738494873 186.6871948242 188.9219055176 186.2863006592
180.6378936768 173.7684020996 167.099899292 161.7064971924 156.7162017822
152.0832061768 146.550201416 139.2796020508 132.0561981201 126.5809020996
122.2582015991 118.2382965088 114.5407028198 111.1203994751 107.9627990723
104.9430007935 101.6798019409 97.99339294434 93.77255249023 88.74516296387
82.78959655762 75.88813018799 69.16835021973 25.19157981873 24.206199646
23.3566608429 22.8165397644 22.59679031372 22.63224029541 22.85852050781
23.22682952881 23.71266937256 24.3026008606 24.94753074646 24.30236053467
23.17988967896 22.26671028137 21.70523071289 21.37730979919 21.16984939575
21.07246017456 21.02666091919 21.05269050598 21.15596961975 21.37906074524
21.76829910278 22.38241958618 23.32076072693 24.31174087524 25.21808052063
```

```
26.86190032959 29.83669090271 33.86293029785 38.4733505249 42.89134979248
46.4739112854 49.37405014038 51.70410919189 53.62073898315 55.26377105713
56.86608123779 58.69055175781 60.53107070923 62.17213821411 63.72257995605
65.25218200684 66.84268951416 68.57388305664 70.4161529541 72.41645050049
74.3303527832 76.09712982178 77.65483856201 78.8246307373 79.75731658936
80.4122467041 81.03330230713 81.90100097656 83.03220367432 84.58493804932
86.43778991699 88.55967712402 90.8611907959 93.16311645508 95.39971923828
97.48002624512 99.42819976807 101.2275009155 102.9049987793 104.4550018311
105.9248962402 107.385597229 108.7240982056 109.8524017334 110.7956008911
111.6201019287 112.3173980713 112.8429031372 113.2531967163 113.5510025024
113.9533996582 114.7705993652 115.758102417 116.6859970093 117.5546035767
118.2829971313 118.9169998169 119.4882965088 120.0203018188 120.5662002563
121.0594024658 121.5350036621 121.9265975952 122.2384033203 122.1600036621
121.5001983643 119.5400009155 115.5752029419 111.0011978149 106.5843963623
102.370300293 98.86894989014 99.11815643311 105.9747009277 114.7931976318
119.8408966064 122.5310974121 123.9112014771 124.4683990479 124.8843994141
125.0942993164 125.1958007812 125.1612014771 125.0140991211 124.7457962036
124.3542022705 123.8532028198 123.2277984619 122.7882995605 122.8520965576
123.1065979004 123.2939987183 123.4477996826 123.6481018066 123.137802124
121.3184967041 118.7542037964 116.2423019409 113.7341003418 111.3004989624
108.6063995361 104.8139038086 105.6864013672 117.1349029541 129.146194458
132.4317016602 129.9582977295 125 122 120 34 32 22.37109947205 23.29593086243
22.95845985413 23.95362091064 25.72146034241 27.96644020081 30.74016952515
33.99514007568 37.11569976807 39.40938949585 40.87506866455 41.22444915771
41.18119049072 41.11111831665 41.08034896851 41.28982925415 43.66318893433
50.89596939087 59.85663986206 66.3285369873 73.30042266846 81.86264038086
91.59217834473 103.1141967773 113.2332992554 119.6809997559 121.6836013794
118.6078033447 112.0584030151 103.5161972046 93.06878662109 81.14946746826
67.81330871582 53.47772979736 39.98997116089 28.62038993835 20.65756034851
17.66958999634 16.96169090271 16.06279945374 15.2102098465 14.14484024048
13.09611988068 12.06188964844 11.27684020996 10.93581008911 11.10344982147
11.97146034241 13.44668960571 15.63376045227 18.12961959839 20.71813964844
23.21508026123 25.22419929504 26.87301063538 28.03017997742 28.8729801178
29.65282058716 30.37430953979 31.12916946411 31.93981933594 32.84344100952
33.8291015625 34.90071105957 36.0447807312 37.25817871094 38.52667999268
39.82447814941 41.15686035156 42.51832962036 43.9169883728 45.35129165649
46.84061050415 48.39725112915 50.01818847656 51.69944000244 53.43690872192
55.23023986816 57.06129837036 58.92797851562 60.737159729 62.40322875977
63.98527908325 65.5228805542 67.01751708984 68.46688842773 69.87564086914
71.2520980835 72.59715270996 73.91161346436 75.19505310059 76.44583892822
77.66413879395 78.84925079346 80.00216674805 81.12335205078 82.2145614624
83.27736663818 84.31378936768 85.32605743408 86.31585693359 87.28550720215
88.23623657227 89.169921875 90.0874710083 90.99030303955 91.8790512085
92.75482177734 93.61818695068 94.4700012207 95.31083679199 96.14147949219
96.96250152588 97.7746963501 98.57865142822 99.37518310547 100.1649017334
100.9485015869 101.726600647 102.5000991821 103.2693023682 104.0350036621
```

104.7977981567 105.5580978394 106.3163986206 107.0731964111 107.8289031982 108.5839004517 109.3383026123 110.0925979614 110.8468017578 111.6011962891 112.3559036255 113.111000061 113.8666000366 114.6225967407 115.3792037964 116.1362991333 116.893699646 117.6516036987 118.4096984863 119.1679000854 119.9261016846 120.68409729 121.4417037964 122.1986999512 122.9548034668 123.7098007202 124.4635009766 125.2154998779 125.9654998779 126.7134017944 127.4589004517 128.2017974854 128.9418029785 129.6761932373 130.408493042 587.2514038086 583.4669799805 579.731628418 576.1110229492 572.5667724609 569.0861816406 565.6541137695 562.2564086914 558.8748168945 555.4937133789 552.0914916992 548.6506958008 545.1478271484 541.5634765625 537.8726806641 534.0554199219 530.084777832 525.9409179688 521.5958862305 517.0297241211 512.2147827148 507.1317138672 501.7540893555 496.0640869141 490.0385131836 483.661895752 476.9154052734 469.7875976562 462.2652893066 454.3422851562 446.013885498 437.2821044922 428.1507873535 418.6181945801 408.7515869141 398.6260986328 388.2539978027 377.6845092773 366.9323120117 356.0846862793 345.0715026855 334.045501709 322.6268920898 310.9307861328 297.9666137695 282.8098144531 266.4408874512 250.5124969482 235.0231018066 221.803894043 205.9736938477 175.9976959229 156.5944061279 176.9846038818 200.12159729 192.7303924561 178.0317993164 171.1638031006 165.9642944336 158.6598052979 153.9850006104 156.1873016357 159.6053009033 158.836807251 157.6954956055 158.9275054932 161.0632019043 164.5590057373 167.1631011963 166.1690979004 163.113494873 158.4826965332 153.1428070068 148.4497070312 143.532699585 138.3016052246 132.5010986328 125.667098999 119.3248977661 115.0712966919 111.5999984741 108.1159973145 104.4785995483 100.2265014648 96.05151367188 92.89591217041 89.70780944824 85.73050689697 81.4495010376 76.77828216553 71.6185836792 65.84461975098 59.81969833374 23.34794044495 22.69842910767 22.07806968689 21.62162971497 21.36951065063 21.31362915039 21.42960929871 21.69498062134 22.09452056885 22.61041069031 23.18127059937 22.60243034363 21.49173927307 20.61219024658 20.11996078491 19.86083030701 19.69420051575 19.63965034485 19.63492965698 19.71294975281 19.8729095459 20.15306091309 20.57980918884 21.17811965942 22.08149909973 23.11323928833 24.29921913147 25.94207000732 27.86742973328 30.77496910095 35.08086013794 39.69358062744 43.90438079834 47.45230102539 50.04777145386 52.04499053955 53.72211837769 55.32102966309 57.25045013428 59.16328811646 60.74771118164 62.24647140503 63.7258682251 65.32597351074 67.14366149902 69.14199066162 71.3547668457 73.57200622559 75.69097137451 77.38150787354 78.35394287109 78.88421630859 79,18491363525 79.53225708008 80.15000152588 81.05592346191 82.35278320312 83,96559143066 85.88458251953 88.01680755615 90.21440887451 92.42108154297 94.51824188232 96.52822113037 98.40709686279 100.1834030151 101.8308029175 103.4107971191 105.0142974854 106.4912033081 107.6901016235 108.7429962158 109.7620010376 110.5902023315 111.165802002 111.5585021973 111.8422012329 112.318397522 113.4247970581 114.7464981079 115.8648986816 116.8991012573 117.7459030151 118.4732971191 119.1572036743 119.789100647 120.4291000366 120.9757003784 121.4474029541 121.7667007446 121.9381027222 121.8336029053 121.4244995117 120.4360961914 117.8574981689 116.1265029907 119.7240982056 122.8077011108 119.4832992554 116.3046035767 116.8973007202 118.9453964233

```
121.0618972778 122.7093963623 123.5378036499 123.8920974731 124.2001037598
124.3793029785 124.4766998291 124.476600647 124.3768997192 124.1651000977
123.8202972412 123.3656997681 122.6808013916 122.1760025024 122.417098999
122.8412017822 123.089302063 123.193901062 123.1604003906 122.4748001099
120.7077026367 118.2734985352 115.6782989502 113.1306991577 110.9176025391
109.5277023315 109.1768035889 111.8309020996 119.0210037231 126.6271972656
130.3217010498 129.166305542 124 121 118.5 33 31 21.20000076294 20.99217033386 22 22.5
23 24.32806968689 27.18177986145 30.12851905823 32.87689971924 35.0777015686
36.61462020874 37.15670013428 37.24208068848 37.10205841064 37.09783172607
38.03619003296 40.06391143799 43.70048141479 48.47594070435 52.27759933472
57.91172027588 66.72640991211 78.61544036865 94.13471221924 109.262802124
120.487197876 127.0139007568 128.141998291 124.6156005859 118.6113967896
109.5716018677 98.57457733154 85.98724365234 72.52593231201 58.7935218811
43.57172012329 31.57445907593 27.50901985168 26.40086936951 24.21614074707
22.04173088074 19.51671028137 16.97145080566 14.41522979736 12.2777299881
10.80383968353 10.0391702652 10.28248023987 11.38018035889 13.55762004852
16.37285041809 19.42848014832 22.27975082397 24.39776992798 25.91459083557
26.9275894165 27.6586894989 28.38402938843 29.10021018982 29.86149024963
30.69580078125 31.62206077576 32.6498298645 33.77502822876 34.98212814331
36.24990081787 37.55984115601 38.88563156128 40.23202896118 41.58555984497
42.96091079712 44.34741973877 45.7795715332 47.27180862427 48.8274307251
50.44036102295 52.11296844482 53.85409164429 55.63333892822 57.44602966309
59,23851013184 60.97917175293 62.65187835693 64.24794006348 65.78365325928
67.27101135254 68.71971893311 70.13288116455 71.51390075684 72.85871887207
74.16944122314 75.44204711914 76.67828369141 77.87734222412 79.04061126709
80.16893768311 81.2642364502 82.32861328125 83.36412811279 84.37368011475
85,35900115967 86,32299041748 87,2668762207 88,19309234619 89,10243988037
89.99671936035 90.87651824951 91.74315643311 92.59716796875 93.43958282471
94.27088928223 95.09201049805 95.90345001221 96.70610046387 97.50050354004
98.28749847412 99.06767272949 99.84184265137 100.6106033325 101.3747024536
102.1345977783 102.8910980225 103.6446990967 104.3960037231 105.1453018188
105.8933029175 106.640296936 107.3865966797 108.1324996948 108.87840271
109.6242980957 110.3705978394 111.1173019409 111.8645019531 112.6122970581
113.3607025146 114.109703064 114.8593978882 115.6094970703 116.3601989746
117.1111984253 117.8623962402 118.6136016846 119.3647994995 120.1156005859
120.8657989502 121.6153030396 122.3636016846 123.1107025146 123.8560028076
124.5995025635 125.3407974243 126.0795974731 126.8158035278 127.5488967896
128.2792053223 129.0057067871
589.9614868164 585.9395751953 582.0296020508 578.2672119141 574.5675048828
570.9254760742 567.326171875 563.754699707 560.1937255859 556.6259765625
553.0319213867 549.3922119141 545.6851806641 541.8903198242 537.984375
533.9459228516 529.7510986328 525.3776245117 520.8018188477 516.0009765625
510.9519958496 505.6332092285 500.0231933594 494.1017150879 487.8503112793
481.2520141602 474.2925109863 466.959197998 459.2431030273 451.1370849609
442.6398925781 433.7528991699 424.4812927246 414.8254089355 404.8482971191
394.6184082031 384.1543884277 373.5025024414 362.6856994629 351.7773132324
```

340.7284851074 329.6069030762 318.1892089844 306.5445861816 293.8481140137 279.7992858887 264.7738952637 249.2884063721 233.6103057861 218.3943939209 202.0077972412 179.9526062012 169.0166015625 186.7012939453 203.4971008301 191.9073028564 172.3795013428 160.3226013184 153.0885009766 149.2274932861 147.9790039062 148.5751953125 149.4447021484 148.9963989258 148.3330993652 147.953704834 146.9622955322 143.9808044434 141.3780975342 141.0693969727 140.5612945557 137.3392944336 132.8300018311 128.4573974609 123.5383987427 117.6703033447 112.1824035645 108.4820022583 105.7805023193 103.5399017334 101.2723999023 98.39508056641 94.89235687256 90.72812652588 86.33609008789 82.06803131104 77.85752868652 73.52546691895 69.31561279297 65.31813812256 61.19997024536 57.55982971191 53.11743164062 21.50016021729 21.06130027771 20.62982940674 20.2767906189 20.04457092285 19.94610977173 19.98002052307 20.14308929443 20.43448066711 20.85397911072 21.40171051025 20.64860916138 19.69457054138 18.96920013428 18.55927085876 18.35795974731 18.25853919983 18.26152038574 18.32947921753 18.4817199707 18.72112083435 19.09057044983 19.62153053284 20.32430076599 21.27160072327 22.39060974121 23.68767929077 25.19597053528 26.87236022949 29.28030014038 32.84629058838 37.00503921509 41.29291152954 45.14836120605 47.99557876587 50.29581069946 52.42816162109 54.38446044922 56.18756103516 57.84218978882 59.31290054321 60.69593811035 62.06819915771 63.60118865967 65.40691375732 67.47894287109 69.88610839844 72.4966506958 75.36408233643 77.54844665527 78.02751922607 77.81133270264 77.72522735596 77.807762146 78.21288299561 78.9255065918 80.02498626709 81.44422912598 83.18636322021 85.16268920898 87.27649688721 89.44654846191 91.54431152344 93.58186340332 95.50289916992 97.3210067749 98.99620819092 100.5976028442 102.1811981201 103.6656036377 104.9751968384 106.2490005493 107.6550979614 108.8044967651 109.3080978394 109.6029968262 110.1120986938 110.8925018311 112.1845016479 113.6573028564 114.908996582 116.0316009521 116.9488983154 117.7282028198 118.4800033569 119.2042999268 119.9449996948 120.5800018311 121.0434036255 121.3177032471 121.4169998169 121.2808990479 120.7492980957 120.2631988525 119.9365997314 120.2440032959 121.056602478 121.6977005005 122.4056015015 122.043296814 121.439201355 121.0800018311 121.5314025879 122.4571990967 122.9248962402 123.1706008911 123.3461990356 123.4653015137 123.6031036377 123.6704025269 123.5904006958 123.4136962891 123.1613998413 122.8565979004 122.4725036621 122.1822967529 122.2233963013 122.3794021606 122.5437011719 122.5693969727 122.3439025879 121.6177978516 120.0652999878 118.0258026123 115.7397994995 113.5597000122 111.7901992798 111.3003997803 112.4798965454 115.2822036743 120.7437973022 126.6593017578 131.6161956787 131.4391021729 120.014503479 118 116 31.5 30 21.57939910889 19.19207954407 17.1671295166 17.31777000427 18.86450004578 21.01734924316 23.68785095215 26.88614082336 29.87092971802 31.9498500824 33.46532058716 34.5122718811 35.00133895874 34.64025115967 34.3662109375 35.01499938965 35.99744033813 37.66926956177 39.76636886597 41.83237075806 45.57315063477 51.16180038452 60.85264968872 76.52702331543 93.70115661621 108.6072006226 120.4988021851 129.387802124 133.1941986084 129.9739990234 122.5059967041 113.5867004395 102.8096008301 90.28616333008 76.56578063965 61.96192932129 49.52904129028 42.72024154663 38.52936935425 34.35956954956 30.3100605011

```
26.04990005493 21.81476974487 17.46532058716 13.70557975769 10.94589042664
9.137875556946 8.493141174316 9.04847240448 11.17109966278 14.40985965729
18.34285926819 21.91246986389 23.86219978333 24.94018936157 25.68017959595
26.25576972961 26.95544052124 27.71903991699 28.55390930176 29.45648956299
30.40897941589 31.46829986572 32.68824005127 33.9945602417 35.33135986328
36.68938064575 38.04800033569 39.40800857544 40.75730895996 42.10614013672
43.45040893555 44.81832122803 46.22373962402 47.6828994751 49.20357894897
50.7908782959 52.46026992798 54.18479156494 55.96157073975 57.76676940918
59.57950973511 61.34186935425 62.98141098022 64.54781341553 66.08070373535
67.57730102539 69.03663635254 70.45796203613 71.83644866943 73.17353057861
74.46737670898 75.71927642822 76.9302520752 78.1017074585 79.23513793945
80.33271789551 81.39684295654 82.43003845215 83.4354019165 84.41510009766
85.37225341797 86.30844116211 87.22624206543 88.12670135498 89.01171112061
89.88204193115 90.73902130127 91.58331298828 92.41590118408 93.23742675781
94.04873657227 94.8504486084 95.64337921143 96.42813110352 97.20554351807
97.97619628906 98.7409286499 99.50028991699 100.2550964355 101.0057983398
101.7531967163 102.4977035522 103.2400970459 103.9805984497 104.7199020386
105.4582977295 106.1960983276 106.9336013794 107.6713027954 108.4091033936
109.1473999023 109.886100769 110.6256027222 111.3657989502 112.1066970825
112.8483963013 113.5906982422 114.3337020874 115.0772018433 115.8211975098
116.5654983521 117.3099975586 118.054397583 118.798500061 119.542098999
120.2848968506 121.0267028809 121.7671966553 122.5061035156 123.2429962158
123.9776992798 124.7099990845 125.4395980835 126.1663970947 126.8871994019
127.605796814
592.137878418 588.0797729492 584.0634155273 580.1503295898 576.3024291992
572.5067749023 568.7479248047 565.01171875 561.2797241211 557.536315918
553.7603759766 549.9345703125 546.0358886719 542.0458984375 537.9401245117
533.6992797852 529.2985839844 524.7186279297 519.9338989258 514.9257202148
509.6690063477 504.1463928223 498.3345947266 492.2179870605 485.7764892578
478.9975891113 471.8656921387 464.3725891113 456.5078125 448.2685852051
439.6524047852 430.6642150879 421.308013916 411.591003418 401.5643920898
391.297088623 380.8046875 370.1459960938 359,3353881836 348,4624023438
337.4508056641 326.3493041992 315.0490112305 303.7359924316 292.0914916992
280.5416870117 268.3612976074 254.9219970703 240.4969940186 225.19090271
210.9425964355 199.658493042 195.8695983887 205.7061004639 212.8948974609
198.3220977783 177.75050354 163.1457977295 153.0758056641 151.242401123
151.9759979248 149.55909729 147.3657073975 147.1916046143 146.7503051758
144.541305542 139.9642944336 130.5359954834 122.202796936 121.3777008057
122.0421981812 119.2331008911 115.2180023193 110.9504013062 105.8678970337
99.46617126465 94.33589935303 93.61981964111 94.21724700928 93.58014678955
92.14906311035 89.74401855469 86.44616699219 82.73094940186 78.38178253174
73.2115020752 67.98020172119 63.29586029053 59.08110046387 55.45986938477
53.74826812744 51.71302032471 48.85768890381 19.72234916687 19.45471000671
19.17033958435 18.91348075867 18.7133808136 18.58448982239 18.53533935547
18.57402038574 18.70858955383 18.9658908844 19.46751976013 18.47419929504
17,7340297699 17,2202091217 16,94795036316 16,83662986755 16,81467056274
```

```
16.89492988586 17.05425071716 17.30979919434 17.63352966309 18.09210014343
18.72686004639 19.5557308197 20.61672019958 21.88373947144 23.37026023865
24.93305015564 26.52503013611 28.47735977173 31.06933021545 34.38813018799
38.41506958008 42.43581008911 45.57479095459 48.28174972534 51.03973007202
53.40684890747 55.10198974609 56.48049926758 57.83095932007 59.13737869263
60.4075088501 61.82009887695 63.47891998291 65.53018951416 68.05435180664
70.92024230957 74.36269378662 76.94602203369 77.06292724609 76.33763122559
76.04820251465 75.94494628906 76.1491317749 76.69387054443 77.62454986572
78.88983917236 80.48776245117 82.3396987915 84.3844833374 86.53147125244
88.6240234375 90.67588043213 92.60247802734 94.42128753662 96.06588745117
97.61950683594 99.1040802002 100.5283966064 101.9078979492 103.3128967285
104.9763031006 106.3738021851 106.8314971924 107.1411972046 108.0458984375
109.2753982544 110.8583984375 112.4860992432 113.7871017456 114.8779983521
115.7811965942 116.5953979492 117.3990020752 118.1865005493 119.012298584
119.7266998291 120.2241973877 120.5300979614 120.6630020142 120.6305999756
120.0774002075 120.0102005005 121.6231002808 122.5919036865 118.5574035645
115.1140975952 118.9944000244 122.9806976318 123.0400009155 122.1678009033
122.028503418 122.282699585 122.3500976562 122.4870986938 122.4940032959
122.5317001343 122.664100647 122.7630996704 122.6679992676 122.4932022095
122.292098999 122.0849990845 121.9571990967 121.8567962646 121.6961975098
121.5845031738 121.6743011475 121.6371002197 121.2929992676 120.5799026489
119.3471984863 117.8132019043 116.0248031616 114.456703186 113.2676010132
113.2235031128 114.8740005493 117.6391983032 121.7049026489 125.9697036743
131.4369049072 131.2149047852 118 116 114 30 29 21.41328048706 17.63726043701
14.74030971527 14.77641963959 16.1665096283 19.51337051392 21.93370056152
24.25420951843 26.71120071411 29.13554954529 30.73315048218 32.42079925537
33.38367080688 32.86032867432 32.00865936279 32.03295898438 32.19469070435
32.52045822144 33.14693069458 34.11532974243 36.13333129883 37.98009109497
43.59658050537 56.27841186523 72.67489624023 88.9825668335 105.4098968506
122.1221008301 133.4627075195 134.6125030518 129.6466064453 124.4030990601
116.3795013428 105.2810974121 93.06523132324 80.41359710693 68.79485321045
59.47370910645 51.76182174683 45.31222915649 39.48242950439 33.57883071899
27.78412055969 21.48690986633 15.97889041901 11.55589962006 8.392316818237
6.870800018311 6.920118808746 8.950448989868 12.44773006439 16.92325019836
20.94236946106 22.70916938782 23.45384979248 24.13799095154 24.66996002197
25.44582939148 26.32998085022 27.27520942688 28.29726982117 29.30138015747
30.40180969238 31.71636962891 33.11877059937 34.52531814575 35.94131088257
37.340259552 38.72348022461 40.07133102417 41.39925003052 42.69704055786
43.99470901489 45.29167175293 46.6304397583 48.02545928955 49.49856948853
51.07899093628 52.73701858521 54.48628997803 56.29418945312 58.16976165771
60.01129150391 61.70317840576 63.31924819946 64.91429901123 66.46949005127
67.97831726074 69.44319152832 70.85283660889 72.21343231201 73.52468109131
74.78896331787 76.0089263916 77.18580627441 78.32202911377 79.41969299316
80.48184204102 81.51094818115 82.51081848145 83.483543396 84.4328994751
85.36038208008 86.26904296875 87.15984344482 88.0350189209 88.89527130127
89.74215698242 90.57626342773 91.39874267578 92.21012115479 93.01142883301
```

```
93.80317687988 94.58628082275 95.36126708984 96.12906646729 96.89018249512
97.64549255371 98.39552307129 99.14109039307 99.88271331787 100.6211013794
101.3567962646 102.0903015137 102.8221969604 103.5529022217 104.2827987671
105.012298584 105.7416992188 106.4711990356 107.2011032104 107.9315032959
108.6625976562 109.3945007324 110.1271972656 110.8607025146 111.5951004028
112.3302993774 113.0662994385 113.8029022217 114.5400009155 115.2774963379
116.015296936 116.7529983521 117.4906005859 118.2276000977 118.9639968872
119.6993026733 120.4332962036 121.1657028198 121.8962020874 122.62449646
123.3503036499 124.0734024048 124.7931976318 125.5102005005 126.2232971191
594.2603759766 589.9887695312 585.8159790039 581.7747192383 577.7866821289
573.8453979492 569.9360961914 566.0438232422 562.1514892578 558.2423706055
554.2971801758 550.2973022461 546.2219848633 542.0512084961 537.7634887695
533.3380126953 528.7529296875 523.987121582 519.0189819336 513.8280029297
508.3934020996 502.6958007812 496.7166137695 490.4382019043 483.8453063965
476.9238891602 469.662902832 462.0527038574 454.0871887207 445.762512207
437.0804138184 428.0451965332 418.6642150879 408.9433898926 398.9338989258
388.6975097656 378.2597045898 367.6727905273 356.9787902832 346.2603149414
335.483001709 324.6588134766 313.8468017578 303.1083068848 292,7338867188
282.9142150879 273.4483947754 264.4457092285 254.0155029297 240.558303833
227.858001709 217.8995056152 212.4781951904 216.6676940918 219.1410064697
210.0137939453 196.9898986816 184.3470001221 173.6806030273 167.8966064453
163.9972991943 159.741897583 156.1755981445 153.93359375 151.7104949951
147.9813995361 141.5794067383 131.9931945801 123.4360961914 119.3556976318
117.3476028442 114.4664993286 110.8617019653 106.1359024048 100.5414962769
93.68321228027 88.4623336792 87.28156280518 87.61054229736 87.00554656982
85.52439880371 83.23435211182 80.26595306396 76.74334716797 72.54109954834
67.55573272705 62.34811019897 57.41458892822 52.84656906128 50.37728118896
49.33539962769 48.40935897827 46.88257980347 18.1016998291 17.9729309082
17.80435943604 17.62558937073 17.44691085815 17.271900177 17.11034011841
16.98181915283 16.90704917908 16.88318061829 16.91410064697 16.10489082336
15.56577014923 15.26525020599 15.21973991394 15.28563976288 15.32964992523
15.46471977234 15.76533985138 16.15899085999 16.55632019043 17.07357978821
17.78400039673 18.72093963623 19.93910980225 21.45706939697 23.39208984375
25.19997024536 26.3501701355 27.41316986084 28.90312004089 31.26955986023
35.09241104126 39.31837844849 42.8283996582 46.02709960938 49.17304992676
51.8059387207 53.57910919189 54.92448043823 56.25366973877 57.53606033325
58.75654983521 59.99971008301 61.29648971558 63.04898834229 65.66188812256
68.66045379639 71.74307250977 74.00160980225 74.47325134277 74.16648101807
73.9402923584 73.81204223633 73.91226959229 74.30721282959 75.11531829834
76.25744628906 77.74536132812 79.5086517334 81.52387237549 83.66893005371
85.77639770508 87.83120727539 89.74223327637 91.51254272461 93.08849334717
94.54786682129 95.92133331299 97.2405166626 98.54434967041 99.86624908447
101.2705001831 102.5102005005 103.2142028809 103.9344024658 105.2659988403
107.0108032227 109.2632980347 111.3582992554 112.5426025391 113.3615036011
114.1971969604 115.0189971924 115.8591003418 116.6981964111 117.5469970703
118.3050994873 118.8994979858 119.3229980469 119.5615997314 119.638999939
```

```
119.4746017456 119.7717971802 121.1930007935 121.5252990723 118.5898971558
116.4811019897 118.9691009521 122.251701355 122.8348999023 122.2463989258
121.9943008423 121.9481964111 121.9008026123 121.9023971558 121.8352966309
121.7749023438 121.7911987305 121.7800979614 121.6354980469 121.4061965942
121.0972976685 120.764503479 120.3989028931 120.1259994507 120.1818008423
120.3348999023 120.5136032104 120.5509033203 120.2633972168 119.6897964478
118.7209014893 117.5467987061 116.1604003906 114.9562988281 114.2218017578
114.3575973511 115.7968978882 117.8097991943 120.3397979736 122.5390014648
124.3552017212 120.8906021118 117 114 112 25 23 20.72640037537 19 18.11757087708
19.63035011292 18.51165008545 19.8516998291 20.58136940002 21.64410972595
23.24453926086 25.58231925964 27.63212013245 29.99198913574 31.44939041138
30.85717964172 29.58428001404 28.90619087219 28.29109954834 27.6830291748
27.29968070984 27.46294021606 28.03611946106 28.6821308136 31.46985054016
38.11154937744 49.5578918457 65.63578796387 84.98438262939 105.6425018311
122.2407989502 129.6298065186 130.6477966309 129.4680023193 124.8114013672
116.3351974487 106.3386001587 95.39916229248 84.1374130249 73.99809265137
64.45684814453 56.4666595459 49.26039886475 42.00592041016 34.60647964478
26.4979801178 19.06879043579 12.55058002472 7.572223186493 5.335176944733
5.058857917786 6.850674152374 10.28783035278 14.27264976501 17.82284927368
19.81362915039 20.97052955627 21.96092987061 22.83686065674 23.83146095276
24.91006088257 26.05530929565 27.2445602417 28.38788986206 29.58184051514
30.94681930542 32.39128112793 33.86296081543 35.34049987793 36.78870010376
38.20217895508 39.55718994141 40.86243057251 42.10789871216 43.31605911255
44.49388885498 45.68955993652 46.92755889893 48.25714111328 49.73355102539
51.31986999512 53.02233123779 54.8201789856 56.7095489502 58.59992980957
60.38734054565 62.10726928711 63.7794418335 65.40204620361 66.96797180176
68.47624206543 69.91578674316 71.29457855225 72.61932373047 73.89186859131
75.11682891846 76.29589080811 77.43177032471 78.5270690918 79.5848236084
80.60806274414 81.60060882568 82.56508636475 83.50531768799 84.42315673828
85.32169342041 86.20216369629 87.06677246094 87.91641235352 88.75263214111
89.57613372803 90.38804626465 91.18901824951 91.98001098633 92.76161956787
93.53472137451 94.29988098145 95.05795288086 95.80951690674 96.55541992188
97.2961807251 98.03260803223 98.76522064209 99.49472808838 100.2216033936
100.9465026855 101.6698989868 102.3921966553 103.1138000488 103.8351974487
104.5565032959 105.2781982422 106.0002975464 106.7230987549 107.4466018677
108.1710968018 108.8964004517 109.6228027344 110.3500976562 111.0783004761
111.8072967529 112.5371017456 113.2675018311 113.9983978271 114.729598999
115.4608001709 116.1919021606 116.9225006104 117.6524963379 118.381401062
119.1091003418 119.8350982666 120.5593032837 121.2811965942 122.0006027222
122.717300415 123.4309997559 124.1386032104 124.8436965942
595.9003295898 591.5985717773 587.3317871094 583.1563720703 579.0360107422
574.9575805664 570.9061279297 566.8676147461 562.82421875 558.7606811523
554.6572265625 550.4967041016 546.2576904297 541.9224243164 537.4682006836
532.8770751953 528.1262207031 523.1973876953 518.0681152344 512.7211303711
507.1347045898 501.2929992676 495.1763916016 488.7715148926 482.0617980957
475.0375061035 467.6863098145 460.0028076172 451.9804992676 443.6189880371
```

```
434.9183044434 425.8866882324 416.5313110352 406.865814209 396.9346008301
386.8005065918 376.490814209 366.0613098145 355.5696105957 345.1087036133
334.6885070801 324.3125915527 314.1726989746 304.2280883789 295.0190124512
286.6297912598 279.3317871094 274.4223937988 268.5162963867 257.9295043945
246.908493042 236.6813964844 228.6345977783 227.1708068848 226.4187927246
224.0442962646 219.6199951172 210.3193054199 199.8188934326 189.6224975586
180.9237060547 175.558303833 171.0935058594 166.3327941895 161.1376953125
155.4476013184 149.008102417 141.9533996582 134.9234008789 127.9017028809
122.1099014282 118.2585983276 114.5494003296 109.1278991699 102.9442977905
96.04096221924 90.22705841064 87.29126739502 85.58828735352 83.65960693359
81.6488571167 79.33458709717 76.50224304199 73.09274291992 69.02578735352
64.514503479 59.61137008667 54.57136917114 49.42736816406 48.03580856323
47.54093170166 47.22229003906 46.60327911377 16.69779014587 16.67094993591
16.58791923523 16.46332931519 16.28289985657 16.02644920349 15.69764995575
15.33034992218 14.97303962708 14.62971973419 14.18920040131 13.54516983032
13.19717979431 13.09605026245 13.28497028351 13.56503009796 13.72799968719
13.9597196579 14.41823005676 14.96183013916 15.43305969238 16.01198959351
16.77090072632 17.79043960571 19.13884925842 20.82398986816 23.12174987793
25.1171207428 25.91662979126 26.41315078735 27.10330963135 28.6949596405
32.18436813354 36.34160995483 39.99961853027 43.48104858398 46.8591003418
49,70309829712 51.66884994507 53.17816925049 54.62699127197 55.94578933716
57.16046142578 58.319480896 59.3203086853 60.75733184814 63.29843902588
66.1135635376 68.49716949463 70.30780029297 71.27440643311 71.65306091309
71.6954498291 71.62899780273 71.64266204834 71.89916992188 72.57737731934
73.59963989258 75.03025054932 76.76364898682 78.79062652588 80.97470092773
83.10178375244 85.16088867188 87.03880310059 88.74138641357 90.22473144531
91.54711914062 92.75512695312 93.92735290527 95.12418365479 96.28690338135
97.31490325928 98.24426269531 99.08078765869 100.2182006836 101.9990997314
104.2714004517 107.1380996704 109.6470031738 110.7496032715 111.3713989258
112.2029037476 113.0394973755 113.9029006958 114.7670974731 115.6125030518
116.3946990967 117.0932006836 117.6640014648 118.0366973877 118.3391036987
118.6075973511 118.9240036011 119.335899353 119.3740997314 118.8654022217
118.6707000732 119.4048995972 120.4434967041 121.0998001099 121.3031997681
121.3920974731 121.3911972046 121.3081970215 121.226600647 121.0786972046
120.9236984253 120.7990036011 120.6551971436 120.4405975342 120.1406021118
119.6826019287 119.1554031372 118.4420013428 117.9564971924 118.2498016357
118.7286987305 119.0596008301 119.2285995483 119.0914993286 118.7182006836
117.9925003052 117.0935974121 115.9866027832 115.0395965576 114.5093994141
114.5054016113 115.389503479 116.3523025513 117.3846969604 117.2135009766
114.789100647 113 112 111 109.5 20 20 16.90379905701 18.03076934814 18.71158981323
19.25540924072 19.25972938538 19.23283004761 19.17144012451 19.09387969971
19,15205001831 21.5102596283 23.91313934326 26.79956054688 28,71124076843
28.25778961182 26.85577964783 25.75200080872 24.54113006592 23.35955047607
22.32272911072 21.87623023987 21.79673957825 22.18659973145 23.46401977539
24.72381973267 30.31071090698 43.7318687439 61.80459976196 81.89038085938
100.4126968384 112.5756988525 120.6900024414 126.0370025635 127.2414016724
```

```
123.7064971924 116.1430969238 106.5992965698 95.52517700195 85.05686950684
75.08522033691 66.75788879395 59.0096282959 51.10287094116 42.95537185669
33.67264175415 24.18695068359 14.53542041779 7.414168834686 4.449934005737
4.677023887634 6.467024803162 9 083229064941 11.84850025177 14.37183952332
16.43160057068 18.06464958191 19.58375930786 20.90806007385 22.26272010803
23.62779045105 24.97270011902 26.32233047485 27.60585021973 28.88162994385
30.30960083008 31.80257987976 33.34796905518 34.90768814087 36.41767883301
37.87889862061 39.2452507019 40.53318023682 41.72496032715 42.8431892395
43.89525985718 44.92903137207 45.96968841553 47.12308883667 48.46036911011
49.95397949219 51.61368942261 53.39056015015 55.27880859375 57.2056312561
59.09523010254 60.92858886719 62.69353103638 64.39063262939 66.01077270508
67.55850219727 69.02159118652 70.41208648682 71.74579620361 73.0231628418
74.25009918213 75.42875671387 76.56188201904 77.65247344971 78.70394897461
79.71941375732 80.70334625244 81.65823364258 82.5884475708 83.49571228027
84.38346099854 85.25289154053 86.10639953613 86.94486999512 87.76998138428
88.58242797852 89.38347625732 90.17369842529 90.95416259766 91.72540283203
92.48837280273 93.2435836792 93.99192810059 94.73393249512 95.47045898438
96.20201873779 96.9294128418 97.65312194824 98.37389373779 99.09217834473
99.80863189697 100.5235977173 101.2378005981 101.9513015747 102.6647033691
103.3781967163 104.0921020508 104.8067016602 105.5220031738 106.2381973267
106.9553985596 107.6735992432 108.3929977417 109.1132965088 109.8347015381
110.5569992065 111.2800979614 112.0039978027 112.728302002 113.4530029297
114.1779022217 114.9026031494 115.6268997192 116.3506011963 117.0733032227
117.7947006226 118.514503479 119.2323989868 119.9479980469 120.6611022949
121.3714981079 122.0784988403 122.7825012207 123.4823989868
597.4931030273 593.0026855469 588.5986938477 584.3098144531 580.0656738281
575.858581543 571.6743774414 567.4987182617 563.3153076172 559.1080932617
554.8590087891 550.5501708984 546.1627197266 541.6774291992 537.0748901367
532.3355712891 527.4398803711 522.3687744141 517.1030273438 511.6239929199
505.9142150879 499.9562988281 493.7349853516 487.2355041504 480.4458007812
473.354888916 465.954498291 458.2377929688 450.2037963867 441.8533935547
433.1854858398 424.1998901367 414.9195861816 405.367401123 395.5842895508
385.6224975586 375.5231018066 365.3428955078 355.150604248 345.0302124023
335.0199890137 325.1369934082 315.5823059082 306.4190063477 298.1007080078
290.780090332 284.7341918945 280.4779968262 275.7797851562 268.3944091797
260.9010925293 255.5236968994 250.0482025146 244.400100708 239.7322998047
236.6179962158 233.2288970947 226.1804962158 216.5897064209 206.853805542
198.5769042969 194.4658050537 190.4609985352 182.7384033203 174.0160980225
166.6925048828 160.6466064453 155.9423980713 150.4703063965 142.4062042236
134.4832000732 129.554397583 125.0902023315 118.3936004639 111.0826034546
104.3945007324 98.22052764893 92.88659667969 88.32982635498 84.57360839844
81.5997467041 78.99239349365 76.18821716309 72.49577331543 68.28639221191
63.8415184021 58.95663070679 53.59049987793 49.86029052734 47.86999130249
47.29626083374 47.21500015259 47.11473083496 15.54874038696 15.57621955872
15.53810977936 15.43531990051 15.22181987762 14.84008979797 14.26642036438
13.55685997009 12.824259758 12.16814994812 11.33555984497 10.81896972656
```

```
10.62522029877 10.70333003998 11.0437002182 11.49483013153 11.90219020844
12.35933971405 12.93486022949 13.56352043152 14.16454982758 14.83343982697
15.60070037842 16.61327934265 18.02223014832 19.76308059692 21.87365913391
23.70318031311 24.73269081116 25.45490074158 26.24840927124 27.72516059875
30.51646995544 33.95222091675 37.36703872681 40.77973937988 44.11637115479
47.06005096436 49.35293960571 51.25382995605 52.90568161011 54.34943008423
55.65393829346 56.83110809326 57.93231964111 59.32704925537 61.40861129761
63.64614868164 65.62581634521 67.28588104248 68.39984130859 69,11418914795
69.37867736816 69.38469696045 69.35092926025 69.49517059326 70.0263671875
70.92714691162 72.35458374023 74.13184356689 76.21396636963 78.46882629395
80.65238189697 82.72541809082 84.58142089844 86.21688079834 87.59638977051
88.74500274658 89.65228271484 90.56252288818 91.74099731445 92.87564849854
93.72324371338 94.40168762207 94.81530761719 95.79717254639 98.12753295898
101.0271987915 103.9677963257 106.4367980957 107.8214035034 108.7349014282
109.685798645 110.6089019775 111.5170974731 112.3970031738 113.2591018677
114.0735015869 114.8224029541 115.4739990234 115.9619979858 116.4321975708
116.9565963745 117.3021011353 117.4548034668 117.6654968262 117.8718032837
118.0945968628 118.4767990112 118.8365020752 119.3388977051 119.9111022949
120.2194976807 120.3039016724 120.2510986328 120.1305007935 119.9595031738
119.7362976074 119.5389022827 119.3173980713 119.0384979248 118.6602020264
118.1179962158 117.4851989746 116.7229995728 116.2522964478 116.4925003052
116.9708023071 117.346496582 117.5972976685 117.6651000977 117.519203186
116.9793014526 116.2092971802 115.2456970215 114.3383026123 113.7210006714
113.3781967163 113.5667037964 113.5272979736 113.0529022217 111.2144012451 110.5
109.5 108.5 108 107 106 17 15.53975963593 16.01413917542 17.2177696228 17.92757987976
18.26597976685 18.08925056458 17.55516052246 16.71066093445 16.11236953735
16.83659934998 19.24831962585 22.11227989197 24.20478057861 24.47978019714
23.76321983337 22.67098045349 21.28968048096 19.83106040955 18.46900939941
17.61459922791 17.25114059448 17.57990074158 17.93420028687 18.17663002014
20.59008026123 26.76337051392 36.94007873535 50.64107894897 65.46881103516
78.12542724609 91.56733703613 108.6136016846 122.2095031738 126.2073974609
122.9451980591 113.6455993652 101.7058029175 91.51422119141 82.26526641846
74.84969329834 67.85070800781 60.52104949951 52.62051010132 43.5048789978
32.31460952759 17.15055084229 5.338224887848 3.82848906517 6.679741859436
8.489700317383 9.869824409485 11.08675003052 12.38529014587 13.8818397522
15.56326961517 17.32230949402 19.01869010925 20.79586982727 22.55637931824
24.08250045776 25.5421295166 26.9185295105 28.2461605072 29.75769042969
31,35430908203 32,99100112915 34,64360809326 36,2460899353 37,77138900757
39.16038894653 40.43272018433 41.5849609375 42.61996078491 43.5391998291
44.38275909424 45.17858123779 46.09910964966 47.26607894897 48.64630126953
50.27309036255 52.05278015137 53.94606018066 55.92161941528 57.89244842529
59.82030105591 61.674949646 63.44945144653 65.11679077148 66.69452667236
68.1749420166 69.57018280029 70.90563201904 72.18322753906 73.40882873535
74,58438873291 75.71235656738 76.79605102539 77.83917236328 78.84520721436
79.81889343262 80.76307678223 81.68212127686 82.57804870605 83.45420074463
84.31199645996 85.15379333496 85.9806137085 86.79412841797 87.59513092041
```

```
88.3849029541 89.16409301758 89.9337387085 90.69444274902 91.44711303711
92.19230651855 92.93087005615 93.66333770752 94.39051818848 95.11293792725
95.83138275146 96.54633331299 97.25849914551 97.96835327148 98.67651367188
99.3833694458 100.0895004272 100.7950973511 101.5008010864 102.206703186
102.9131011963 103.6202011108 104.3283004761 105.0373001099 105.7474975586
106.4588012695 107.1713027954 107.8849029541 108.5996017456 109.3152999878
110.0319976807 110.7493972778 111.4673995972 112.185798645 112.9044036865
113.6229019165 114.341003418 115.0585021973 115.775100708 116.4904022217
117.2041015625 117.915802002 118.6252975464 119.3320999146 120.0363006592
120.7372970581 121.4319992065 122.1240005493
598.6558227539 594.141784668 589.6564941406 585.250793457 580.8906860352
576.5637817383 572.2554931641 567.9526977539 563.638671875 559.2991943359
554.9155883789 550.4719848633 545.9489135742 541.3297119141 536.5938720703
531.7252197266 526.7030029297 521.5114135742 516.1301879883 510.544708252
504.736114502 498.6910095215 492.3933105469 485.8322143555 478.9948120117
471.8739929199 464.4609985352 456.7522888184 448.746307373 440.4495849609
431.8564147949 422.9642944336 413.8074035645 404.4240112305 394.8474121094
385.1260070801 375.3102111816 365.458404541 355.6466064453 345.9455871582
336.429901123 327.1044006348 318.1936035156 309.7640075684 302.1322937012
295.3996887207 289.8363952637 285.232208252 281.0226135254 276.2051086426
271.9111022949 271.1018066406 269.1553039551 261.7547912598 253.9871063232
248.9559020996 244.2019958496 237.6513061523 229.9284973145 222.0798034668
215.3244934082 212.6170959473 208.9342956543 198.9219970703 187.928604126
179.9989013672 174.1665039062 171.0144042969 167.2852935791 159.1374053955
150.4197998047 144.7660064697 139.2469940186 131.1604003906 122.9350967407
116.44090271 110.1632995605 102.8050994873 95.8212890625 90.31902313232
85.93058013916 82.40966796875 79.06675720215 74.67220306396 69.92754364014
65.18672943115 60.03108978271 54.25228881836 50.86259841919 48.47576904297
47.62063980103 47.46210098267 47.42826843262 14.69497966766 14.70131015778
14.6459197998 14.51305961609 14.22214031219 13.67500972748 12.77093029022
11.61283969879 10.35212039948 9.168865203857 8.345976829529 7.9252409935
7.857673168182 8.096603393555 8.590052604675 9.21538066864 9.908950805664
10.61964035034 11.3352804184 12.08193969727 12.80945014954 13.58559989929
14,36188983917 15.33294010162 16.73325920105 18.35132980347 20.05686950684
21.72130966187 23.2301902771 24.57168006897 25.83737945557 27.32924079895
29.38138961792 31.93197059631 34.83794021606 37.9899597168 41.18236160278
44.24332809448 46.95489120483 49.28261184692 51.1635017395 52.73286056519
54.16527938843 55.48397827148 56.87627029419 58.28760910034 59.85134124756
61.49980163574 63.11700057983 64.69975280762 65.93823242188 66.84735870361
67.27954101562 67.36739349365 67.32048034668 67.29865264893 67.57617950439
68.33554077148 69.81498718262 71.77308654785 73.98879241943 76.29940795898
78.51579284668 80.57967376709 82.39959716797 83.96058654785 85.24398040771
86.25364685059 86.91088867188 87.57362365723 88.70063018799 89.80912017822
90.54002380371 91.08550262451 91.154296875 91.88542175293 94.5272064209
97.71798706055 100.4061965942 102.6917037964 104.386100769 105.6867980957
106.8290023804 107.8279037476 108.7555007935 109.6332015991 110.4981994629
```

```
111.3319015503 112.1209030151 112.8313980103 113.4012985229 113.9338989258
114.5362014771 115.0411987305 115.3455963135 115.6433029175 116.0134963989
116.2946014404 116.4834976196 116.7106018066 117.2754974365 117.9872970581
118.4709014893 118.7192993164 118.7296981812 118.5593032837 118.3632965088
118.1423034668 117.9296035767 117.6941986084 117.388999939 116.9728012085
116.412399292 115.731300354 114.9330978394 114.4677963257 114.5366973877
114.893699646 115.257598877 115.5856018066 115.8525009155 115.9003982544
115.4477996826 114.6733016968 113.7631988525 112.7434997559 111.8487014771
110.9441986084 110.3963012695 109.4674987793 107.859703064 107.3000030518 106.5 106
105.5 105 104.5 104 17.70564079285 15.06783008575 14.91199016571 15.65983009338
16.20310020447 16.51182937622 16.54253005981 16.06303024292 14.78549957275
13.24993038177 12.12053012848 14.27042007446 16.84273910522 19.05707931519
20.26609039307 20.47912025452 19.65884971619 18.19158935547 16.65096092224
15.19606018066 14.1985502243 13.69458007812 14.12170982361 14.81826019287
15.95316028595 16.96764945984 20.72640037537 20.72640037537 23.52730941772
33.26374816895 44.67586898804 60.92195129395 86.87969207764 110.4348983765
120.6872024536 121.6575012207 113.6384963989 101.7904968262 93.25367736816
85.71585083008 80.28074645996 75.35082244873 70.00018310547 63.42205047607
54.99782943726 43.76459884644 25.22463989258 9.910751342773 8.958478927612
12.29922008514 12.28647041321 11.95475959778 11.50790023804 11.39873981476
12.09967041016 13.4007396698 15.1701002121 17.21816062927 19.60816955566
21.8028793335 23.45653915405 24.79739952087 26.15835952759 27.58840942383
29.26861000061 31.05100059509 32.83282852173 34.61587905884 36.31637954712
37.92134094238 39.32751846313 40.58100891113 41.68616867065 42.63731002808
43.43965148926 44.12339019775 44.72470855713 45.37733078003 46.26858901978
47.48566818237 49.04132843018 50.85705947876 52.77009963989 54.72721099854
56.74531173706 58.7492980957 60.70806884766 62.56415176392 64.27313232422
65.85835266113 67.34301757812 68.74619293213 70.08503723145 71.36437225342
72.58763885498 73.75900268555 74.87970733643 75.9545211792 76.98753356934
77.98259735107 78.94500732422 79.87750244141 80.78476715088 81.66871643066
82.53282165527 83.3784866333 84.208152771 85.02285766602 85.82438659668
86.61357116699 87.39176940918 88.15962219238 88.91826629639 89.6682510376
90.41053771973 91.14563751221 91.87442016602 92.59735870361 93.31527709961
94.02867889404 94.73831176758 95.44464874268 96.14839935303 96.84998321533
97.55005645752 98.24897766113 98.94728851318 99.64528656006 100.3433990479
101.0419006348 101.7409973145 102.4410018921 103.141998291 103.8441009521
104.5474014282 105.2519989014 105.9578018188 106.6649017334 107.3731002808
108.0823974609 108.7928009033 109.5038986206 110.2156982422 110.9279022217
111.6404037476 112.3527984619 113.0650024414 113.7764968872 114.4869995117
115.1962966919 115.9039001465 116.6095962524 117.31300354 118.0138015747
118.7117996216 119.4063034058 120.0977020264 120.7848968506
599.778503418 595.1008911133 590.4976196289 585.9935302734 581.526184082
577.0878295898 572.6649780273 568.2443237305 563.8106079102 559.3491821289
554.8436889648 550.2775268555 545.6334838867 540.8944702148 536.0429077148
531.0612792969 525.9326171875 520.6397094727 515.1663818359 509.4967041016
503.615814209 497.5093994141 491.1653137207 484.5718078613 477.7202148438
```

```
470.6025085449 463.2142944336 455.5527954102 447.6166992188 439.4065856934
430.9266967773 422.1798095703 413.2041015625 404.0380859375 394.7224121094
385.3070068359 375.8407897949 366.3789978027 356.9971923828 347.7755126953
338.7732849121 330.037109375 321.6852111816 313.8088989258 306.4385070801
299.4927062988 293.7803039551 290.3052062988 287.7456970215 284.4718933105
281.5245056152 279.3793029785 276.2080993652 271.0863952637 265.2744140625
260.432800293 255.6253967285 249.5666046143 242.9207000732 235.6439971924
228.9571990967 224.4476928711 218.7940063477 209.6495056152 199.9362030029
192.4095001221 186.9029998779 183.4082946777 179.5818939209 173.2324066162
165.8768005371 159.3069000244 152.4248046875 144.3625946045 136.4120941162
129.654800415 123.0090026855 115.9131011963 108.693901062 101.8320007324
95.7141494751 90.30986785889 85.17140197754 79.62261199951 73.944190979
68.25805664062 62.41498184204 56.34896850586 51.72473144531 48.96411895752
47.72050094604 47.27405929565 46.86240005493 14.19464015961 14.05237960815
13.88920974731 13.63570976257 13.18587970734 12.41956996918 11.17197036743
9.391070365906 7.447405815125 6.102178096771 5.240064144135 4.862308979034
4.902976036072 5.313104152679 6.040050029755 6.925364017487 7.809689044952
8.696089744568 9.624975204468 10.56262016296 11.40439987183 12.24726963043
13.08386993408 14.03660964966 15.31521987915 16.73207092285 18.16189956665
19.85018920898 21.99971961975 24.0446395874 25.32051086426 26.41728973389
28.02931976318 30.00785064697 32.3477897644 35.12944030762 38.37321853638
41.73559188843 44.8373298645 47.5385093689 49.52766036987 51.1520614624
52.73804092407 54.28258132935 55.91046142578 57.33584976196 58.51770019531
59.6937789917 61.04072189331 62.56589889526 64.0505065918 65.22575378418
65,78530883789 65,91805267334 65,79174041748 65,52768707275 65,2412109375
65.60862731934 67.40112304688 69.82466888428 72.22009277344 74.58126831055
76.78765869141 78.80745697021 80.56791687012 82.06577301025 83.28021240234
84.22926330566 84.90464782715 85.5563583374 86.45551300049 87.34538269043
88.00570678711 88.54837799072 88.92566680908 89.87782287598 92.14317321777
94.83321380615 97.22100830078 99.35304260254 101.0663986206 102.5102005005
103.7124023438 104.7161026001 105.6228027344 106.4721984863 107.3188018799
108.158203125 109.0018997192 109.7690963745 110.37840271 110.9244003296
111.4190979004 111.9508972168 112.7315979004 113.408203125 113.5804977417
113.5757980347 113.685798645 113.9428024292 114.5317001343 115.365196228
116.2592010498 116.8479003906 116.756401062 116.3946990967 116.1841964722
116.0205993652 115.884803772 115.7301025391 115.4921035767 115.1323013306
114.6240997314 113.8594970703 112.7446975708 111.9819030762 112.0279998779
112.3981018066 112.7578964233 113.1303024292 113.5902023315 113.8144989014
113.2453994751 112.2863998413 111.4273986816 110.3664016724 108.9309005737
107.3683013916 106.2154006958 106.4000015259 106.1999969482 106 105.8000030518 105.5
105 104.5 103 102 18.71375083923 15.38156986237 14.09770965576 14.25584983826
14.03213977814 14.19670009613 14.46107006073 14.66493988037 13.06877040863
11.40402030945 10.19318962097 9.794034957886 12.07057952881 14.42759037018
16.56517028809 17.73187065125 16.886510849 15.14721012115 13.60857963562
12.30095005035 11.51498031616 11.35614967346 12.0832901001 13.59764957428
16.32649993896 17.44732093811 20.72640037537 20.72640037537 21.3360004425
```

```
21.34614944458 31.97602081299 48.26974868774 70.92073822021 92.05074310303
103.3907012939 106.7630004883 102.5726013184 95.0724105835 89.51508331299
85.07216644287 82.66921234131 81.08083343506 80.00874328613 76.89351654053
68.97667694092 58.26139068604 45.23377990723 33.52722167969 26.89234924316
22.71504020691 18.79355049133 15.52978038788 13.075050354 11.61431026459
11.14361953735 11.75718021393 13.33080005646 15.69707965851 19.02397918701
22.02313041687 23.27852058411 24.00511932373 25.2604598999 26.8425693512
28.78313064575 30.85284042358 32.85276031494 34.80339050293 36.63481903076
38.31851959229 39.76187896729 41.00148010254 42.04898071289 42.92100143433
43.64739990234 44.24383926392 44.75796127319 45.18354034424 45.53594970703
46.30994033813 47.92230987549 49.9059715271 51.7954788208 53.67562866211
55.6693611145 57.72660827637 59.82123184204 61.80179977417 63.49597167969
65.03421020508 66.51481628418 67.92742919922 69.27490997314 70.55933380127
71.78266906738 72.94911956787 74.06197357178 75.12613677979 76.1477432251
77.13062286377 78.08071899414 79.00084686279 79.89569091797 80.76722717285
81.61881256104 82.45195007324 83.26907348633 84.07131195068 84.860496521
85.63752746582 86.40383148193 87.16011810303 87.90753936768 88.64668273926
89.37847137451 90.10344696045 90.82241821289 91.53589630127 92.24462890625
92.94912719727 93.65007781982 94.34796905518 95.04347229004 95.7370223999
96.42920684814 97.12040710449 97.81115722656 98.50171661377 99.19257354736
99.88387298584 100.5759963989 101.2689971924 101.9632034302 102.6585006714
103.3552017212 104.0532989502 104.7526016235 105.4533004761 106.1552963257
106.8583984375 107.5625991821 108.2676010132 108.9733963013 109.6796035767
110.3861999512 111.0926971436 111.7988967896 112.5045013428 113.209197998
113.9125976562 114.6143035889 115.3141021729 116.0114974976 116.7063980103
117.3983001709 118.087097168 118.7693023682 119.448600769
600.5247192383 595.8295288086 591.1577148438 586.5535888672 581.9868164062
577.4453735352 572.9163208008 568.387512207 563.8436279297 559.271484375
554.6547241211 549.9788208008 545.2263793945 540.3825073242 535.4295043945
530.3524780273 525.1342163086 519.7603149414 514.2144165039 508.4836120605
502.5528869629 496.4111938477 490.046295166 483.449798584 476.6129150391
469.5309143066 462.1995849609 454.620513916 446.7887878418 438.7025146484
430.3745117188 421.8167114258 413.0679931641 404.1689147949 395.1646118164
386.1081848145 377.0466003418 368.0263061523 359.1271972656 350.4201049805
341.9674072266 333.8151855469 326.0216064453 318.6336975098 311.6123962402
304.4807128906 298.8098144531 296.4744873047 295.2522888184 292.9943847656
290.0804138184 285.3286132812 280.2973937988 277.6849060059 274.9959106445
271.0035095215 266.5082092285 261.2265014648 255.1437072754 248.0043029785
240.2548980713 232.7611999512 225.2035064697 217.8800048828 210.9942016602
204.6983032227 199.3612976074 194.8067932129 190.3822021484 185.8735046387
180.4517059326 173.4855041504 165.9317016602 158.4320983887 151.045501709
144.0048065186 137.1672058105 130.8195037842 124.2679977417 116.8219985962
109.1625976562 101.5830001831 94.28568267822 87.21705627441 80.40534210205
73.27837371826 66.28926849365 59.705078125 52.73532104492 49.63542175293
47.52125930786 46.19839096069 36.27119827271 14.08679008484 13.64083003998
13.23941993713 12.72459983826 11.93704032898 10.80609035492 9.358366012573
```

```
6.509245872498 4.427215099335 2.975298881531 2.087793111801 1.743358969688
1.84542798996 2.38015794754 3.28604388237 4.38579416275 5.450767040253
6.579463005066 7.840889930725 9.025254249573 9.967570304871 10.80035972595
11.65721988678 12.61069011688 13.76920986176 15.06595039368 16.35316085815
18.03453063965 20.66831970215 23.16164970398 24.34571075439 25.20129013062
26.61133956909 28.28993988037 30.2019405365 32.66064834595 35.93196105957
39.49822998047 42.83525085449 45.77136993408 47.81211090088 49.48960113525
51,23754882812 52,95925140381 54,80855178833 56,4760017395 57,72840118408
58,79607009888 60.02285003662 61.34373092651 62.82022094727 64.1206817627
64.70652770996 64.85075378418 64.69132232666 64.32037353516 63.65217971802
63.70608139038 65.73133850098 68.45819091797 70.89054107666 73.24057006836
75.40524291992 77.35080718994 79.04669952393 80.47731781006 81.64122009277
82.58048248291 83.35637664795 84.03983306885 84.71293640137 85.36089324951
85.95012664795 86.60767364502 87.42305755615 88.59520721436 90.30835723877
92.28227996826 94.27111816406 96.17645263672 97.81915283203 99.24405670166
100.4095001221 101.37449646 102.236000061 103.0214996338 103.8065032959
104.600402832 105.4586029053 106.2300033569 106.8663024902 107.3655014038
107.6643981934 108.1743011475 109.3818969727 110.4417037964 110.3877029419
110.1008987427 110.283203125 110.7007980347 111.3215026855 112.1636962891
113.2843017578 114.1022033691 113.9578018188 113.5198974609 113.4136962891
113.391998291 113.3880996704 113.3388977051 113.1698989868 112.8750991821
112.4613037109 111.8468017578 110.7107009888 109.6247024536 109.3044967651
109.3994979858 109.6614990234 110.113899231 110.5354003906 110.6148986816
109.800201416 108.5494995117 107.7677001953 106.5935974121 104.695602417 103
102.8000030518 102.5999984741 102.4000015259 102.1999969482 102 101.8000030518
101.5999984741 101.0999984741 100.5 100 20.08263015747 15.99792957306 12.53756999969
11.32588005066 11.34294033051 11.47144985199 11.60927963257 11.59117984772
11,14085006714 10,28328990936 9,32558631897 9,237922668457 10,48134994507
11.86769962311 13.26266956329 14.54257011414 13.67930030823 11.87948989868
10.61061954498 9.637853622437 9.261968612671 9.588187217712 10.73727035522
12.71070957184 16.66097068787 19.81200027466 19.81200027466 19.81200027466
21.3360004425 21.3360004425 28.99646949768 42.63008117676 57.85485839844
72.01322174072 81.37181091309 85.86865997314 85.57707214355 82.99458312988
81.29218292236 80.53021240234 81.70671844482 83.77697753906 87.6784286499
88.82814788818 82.39826202393 73.43699645996 67.23513031006 59.94313049316
47.62789916992 35.31455993652 26.84626960754 20.64440917969 16.2286605835
13.58535003662 11.59757995605 11.05189990997 12.08926010132 14.43922996521
18.35792922974 21.80813980103 22.7191696167 23.03071975708 24.41677093506
26.21883964539 28.48299026489 30.92308044434 33.18481063843 35.3652381897
37.32133102417 39.06455993652 40.5098991394 41.69813919067 42.65948867798
43.42123031616 44.05823135376 44.57363128662 45.03227996826 45.39995956421
45.42712020874 45.79454040527 47.30484008789 49.16611099243 50.8498916626
52,62113189697 54.58583068848 56.67185974121 58.87607955933 60.96300888062
62,65893936157 64.17870330811 65.68144989014 67.11435699463 68.47464752197
69.76847076416 70.99075317383 72.15197753906 73.25498199463 74.30724334717
75.31627655029 76.2861328125 77.22348022461 78.13089752197 79.01307678223
```

79.87200164795 80.71083068848 81.53122711182 82.33548736572 83.12496948242 83.901512146 84.66610717773 85.42031097412 86.16483306885 86.90090942383 87.62908935547 88.35038757324 89.06523132324 89.77448272705 90.47856903076 91.17826843262 91.87400054932 92.56646728516 93.25611877441 93.94360351562 94.62933349609 95.31388092041 95.99761962891 96.68105316162 97.36444854736 98.04824066162 98.73262786865 99.41793060303 100.1043014526 100.7919006348 101.4806976318 102.1709976196 102.8628005981 103.5559005737 104.25050354 104.9462966919 105.6434020996 106.3415985107 107.040802002 107.7406997681 108.4411010742 109.1417999268 109.8424987793 110.5429992676 111.2427978516 111.9418029785 112.6393966675 113.3354034424 114.0294036865 114.7210006714 115.4100036621 116.0960006714 116.7783966064 117.4576034546 118.1324005127 601.2382202148 596.4041137695 591.6328125 586.9448852539 582.2866821289 577.6505737305 573.0244140625 568.3961181641 563.7523193359 559.0795288086 554.36328125 549.5891113281 544.7418823242 539.8065185547 534.7678222656 529.6107177734 524.3209228516 518.8834838867 513.2858276367 507.513885498 501.5567932129 495.4028015137 489.0433044434 482.4695129395 475.6763916016 468.6592102051 461.4164123535 453.9482116699 446.2533874512 438.3312988281 430.1984863281 421.8655090332 413.3823852539 404.7984924316 396.1535949707 387.495513916 378.8716125488 370.3340148926 361.9448852539 353.7732849121 345.8746948242 338.30859375 331.1242980957 324.3944091797 318.0382080078 311.9565124512 307.1925964355 304.7789916992 303.384185791 301.7113952637 299.0448913574 294.4892883301 289.9195861816 286.7239074707 283.8100891113 280.0892028809 275.9812011719 272.1774902344 267.2065124512 259.3937072754 249.9176025391 240.0122070312 231.2602996826 225,4539031982 220.900604248 215.7810974121 210.6609954834 205.9985961914 201.616394043 197.44090271 192.6555938721 186.5738067627 179.8681945801 172.9897003174 166.0419006348 159.2028961182 152.4913024902 146.1645050049 139.6999969482 132.7626953125 124.6979980469 115.0641021729 105.4346008301 97.24286651611 89.35077667236 80.27780914307 71.47485351562 64.13964080811 56.83013153076 51.35900115967 47.2039604187 43.82234954834 14.86583042145 14.2541103363 13.42492961884 12.63449954987 11.69818973541 10.37607955933 8.524568557739 6.001159191132 3.12998008728 1.100028038025 -.276142001152 -1.10133194923 -1.40364801884 -1.28538095951 -.731305003166 .1854760050774 1.36001098156 2.689661979675 4.22144985199 6.052326202393 7.684984207153 8.565848350525 9.2013463974 10.02855014801 10.99429988861 12.14581012726 13.43054008484 14.7926197052 16.51622009277 18.85187911987 21.08922958374 22.52853965759 23.69289970398 25.13014984131 26.75345993042 28.57786941528 30.91778945923 34.08422088623 37.56024932861 40.80958175659 43.68447875977 45.85346984863 47.71817016602 49,56644058228 51,46942901611 53.59508895874 55.7907409668 58.12726974487 60.0298614502 60.96305847168 61.65814971924 62.67549133301 63.6400604248 64.15038299561 64.31320953369 64.20472717285 63.94258117676 63.60388946533 63.89551925659 65.58387756348 67.88670349121 70.13939666748 72.34449005127 74.39560699463 76.26286315918 77.87743377686 79.25170898438 80.36685943604 81.29297637939 82.06931304932 82.7170715332 83.3025970459 83.84845733643 84.38990783691 85.08557891846 85.99173736572 87.08783721924 88.49418640137 90.02837371826 91.64019012451 93.2721862793 94.72004699707 96.00293731689

```
97.06091308594 97.93824768066 98.68515014648 99.34483337402 99.97132110596
100.6287994385 101.3658981323 102.0375976562 102.6295013428 103.0137023926
103.0346984863 103.3955993652 104.7339019775 105.9573974609 106.0253982544
105.8679962158 106.302696228 106.966003418 107.6026992798 108.3238983154
109.1423034668 109.7522964478 109.8748016357 109.8143005371 109.9599990845
110.198600769 110.4116973877 110.4972991943 110.3201980591 110.0372009277
109.8179016113 109.6134033203 109.4546966553 108.7454986572 106.7518997192
105.1707000732 105.717300415 106.5994033813 106.1486968994 105.2779006958
102 102 98 18 16.02651977539 9.791579246521 8.437191009521 8.89586353302
8.518330574036 8.480004310608 8.563985824585 8.830598831177 9.488768577576
8.365362167358 8.368292808533 9.948346138 9.580183029175 9.575242042542
9.789134979248 9.379039764404 8.285519599915 7.463356018066 6.960999011993
7.075526237488 7.857110977173 9.410036087036 11.75218963623 15.26266956329
15.84959983826 16.15439987183 16.15439987183 16.15439987183 17.47657966614
25.54828071594 35.60940933228 46.54727935791 56.56639862061 63.41278839111
67.68279266357 67.46472930908 66.56051635742 68.46101379395 71.88955688477
76.52356719971 82.32485198975 90.69793701172 95.45369720459 92.91309356689
88.58811187744 81.23204803467 72.8309173584 60.94012832642 47.4377784729
35.53913116455 26.43291091919 21.10316085815 17.63908004761 13.50374984741
10.82417964935 11.35527038574 13.63057994843 16.63611030579 19.3586807251
20.71093940735 21.7883605957 23.53693008423 25.72616004944 28.37833976746
31.18734931946 33.83544158936 36.31855010986 38.42995071411 40.20989990234
41.61949920654 42.71129989624 43.54476165771 44.17055130005 44.65972900391
45.07252120972 45.48207092285 45.92707061768 46.47425079346 47.1111907959
47.77857971191 48.64667892456 49.93053817749 51.52333068848 53.42197036743
55.53084945679 57.71723937988 59.81261825562 61.61634063721 63.25344085693
64.81419372559 66.28893280029 67.67665100098 68.98222351074 70.20709228516
71.36165618896 72.45538330078 73.49492645264 74.49095153809 75.4474029541
76.37171173096 77.26631164551 78.13578796387 78.98201751709 79.8080291748
80.61550140381 81.40676879883 82.18324279785 82.94690704346 83.69888305664
84.44078063965 85.1734085083 85.89803314209 86.61522674561 87.32598876953
88.03077697754 88.73036956787 89.4252166748 90.11599731445 90.80317687988
91.48735809326 92.16899871826 92.84868621826 93.52684020996 94.20401763916
94,88053131104 95.5569229126 96.23341369629 96.9104385376 97.5881729126
98.26693725586 98.94683837891 99.62808990479 100.3106994629 100.9949035645
101.6804962158 102.3676986694 103.0562973022 103.7462997437 104.4375991821
105.1299972534 105.8234024048 106.5176010132 107.2124023438 107.9074020386
108.6026000977 109.2974014282 109.9916992188 110.6849975586 111.3769989014
112.0672988892 112.7556991577 113.4415969849 114.1248016357 114.8050994873
115.4820022583 116.1521987915 116.8191986084
601.6301269531 596.7830810547 591.9547119141 587.1826171875 582.4403076172
577.7172851562 573.0017700195 568.2830810547 563.5479736328 558.7849121094
553.979309082 549.1187133789 544.1881103516 539.174621582 534.0634765625
528.8419189453 523.4954833984 518.0125732422 512.3801269531 506.5874023438
500.6234130859 494.4794921875 488.1473999023 481.6210021973 474.8960876465
```

```
467.970489502 460.8428039551 453.5145874023 445.9862976074 438.2605895996
430.3568115234 422.2846984863 414.1039123535 405.8727111816 397.6238098145
389.3981933594 381.2474975586 373.2237854004 365.3775024414 357.7593994141
350.4313049316 343.4307861328 336.8649902344 330.7836914062 325.3534851074
320,7088012695 316,9314880371 314,1196899414 311,924987793 310,2493896484
308.0609130859 304.4834899902 300.5046081543 296.2781982422 292.1499023438
288.2048950195 284.3729858398 281.6650085449 277.503692627 269.0314941406
258.6481018066 247.7429962158 238.4264984131 234.1076965332 231.1564025879
226.69140625 221.8903045654 217.0500946045 212.5980072021 208.538192749
204.3925018311 199.4947967529 193.891494751 187.7769927979 181.257598877
174.7984008789 168.3215942383 161.9685058594 155.4243011475 148.9635925293
141.2386016846 130.5242004395 119.4283981323 110.3616027832 101.2722015381
90.01136779785 79.08751678467 70.23663330078 61.81214904785 54.00616836548
47.24642181396 40.80947113037 16.13035011292 14.65205001831 13.26206970215
11.92835998535 10.36970043182 8.350033760071 5.700961112976 2.242530107498
-.534371972084 -2.39862704277 -3.58361291885 -4.27120113373 -4.46946287155
-4.32252979279 -3.79717111588 -2.99016094208 -1.79177796841 -0.21699899435
1.684314966202 3.978959083557 5.976241111755 6.834836006165 7.373626232147
8.267075538635 9.289210319519 10.49654960632 11.86410045624 13.37843036652
15.05710029602 16.84997940063 18.66391944885 20.3657207489 21.99731063843
23.6735496521 25.43403053284 27.37820053101 29.72538948059 32.74279022217
35.98952102661 38.96773910522 41.68991088867 43.94078826904 45.95045089722
47.81135940552 49.79782104492 52.12186050415 54.75878143311 58.17729949951
61.05326843262 62.00149917603 62.29225921631 62.9239692688 63.45774841309
63.80871963501 64.01795959473 64.01850891113 64.03054046631 64.2329788208
64.85122680664 66.1169128418 67.81020355225 69.73892974854 71.74490356445
73.65676879883 75.42733001709 76.96109008789 78.27744293213 79.34925079346
80.23561096191 80.97257995605 81.5856628418 82.12297821045 82.63488769531
83.15650177002 83.79865264893 84.62299346924 85.57607269287 86.71144104004
87.93238067627 89.23587036133 90.55551147461 91.73341369629 92.7986831665
93.6937713623 94.43979644775 95.06362915039 95.57772827148 96.04679870605
96.47598266602 96.97989654541 97.5216217041 98.13617706299 98.65683746338
98.60347747803 98.77982330322 100.0160980225 101.2276000977 101.43699646
101.5278015137 102.2621002197 103.0958023071 103.6893005371 104.1220016479
104.3582000732 104.6299972534 105.0002975464 105.4993972778 106.0497970581
106.4737014771 106.8523025513 107 106.797996521 106.5773010254 106.5617980957
106.6778030396 107.4039993286 107.2095031738 103.8626022339 100.7788009644
101.5026016235 102.5083007812 100.9618988037 98.7766418457 97.37698364258
96.21145629883 94.94264984131 93.79476165771 92.63823699951 91.67697906494 94 97 96
94 92 90 86 84 82 80 17.5 15.89150047302 9.148944854736 6.220057010651 6.168460845947
5.942368984222 5.986063957214 6.423745155334 6.062078952789 6.881978988647
6.647698879242 6.016559123993 6.770071029663 6.604597091675 5.950887203217
6.068362236023 6.384383201599 5.100084781647 4.344216823578 4.378042221069
5.001479148865 6.218976974487 8.088463783264 10.31634998322 12.87907981873
14.49291992188 13.74285030365 12.82411956787 13.89626979828 16.86911010742
22.60650062561 29.53992080688 36.87517929077 43.71397018433 48.474609375
```

```
51.61071014404 50.68273925781 50.35475921631 54.78295898438 61.26802062988
68.18756866455 77.40113830566 89.09871673584 95.66632843018 97.60076904297
95.47039031982 89.89301300049 80.28595733643 70.09342956543 58.65250015259
46.14770889282 35.33792877197 29.21950912476 24.6430606842 17.88726997375
12.98925018311 12.47507953644 13.81546020508 15.21356964111 16.89435005188
18.75894927979 20.81650924683 23.13970947266 25.77737045288 28.86989021301
32.15018081665 35.17150115967 37.90438842773 40.07489013672 41.77122879028
43.05992889404 43.97290039062 44.63771820068 45.08374023438 45.40261077881
45.67826080322 46.00996017456 46.49856948853 47.55562973022 48.4125213623
48.17078018188 48.02727890015 48.94942092896 50.43560028076 52.29948043823
54.38669967651 56.50262069702 58.57817077637 60.50191116333 62.28844070435
63.93460083008 65.46266937256 66.88182830811 68.20324707031 69.42944335938
70.57604980469 71.65895843506 72.68521118164 73.66813659668 74.61138916016
75.52292633057 76.40509033203 77.2620010376 78.09573364258 78.90886688232
79.70337677002 80.48149108887 81.24481964111 81.99549865723 82.73468780518
83.46423339844 84.18489837646 84.89810180664 85.60436248779 86.30471038818
86,99955749512 87,68966674805 88,37545776367 89,05757141113 89,73638916016
90.41255950928 91.08644104004 91.75862121582 92.42948150635 93.09954833984
93.76915740967 94.43876647949 95.10865783691 95.77919006348 96.45056152344
97.123046875 97.79680633545 98.47197723389 99.14864349365 99.82688140869
100.5066986084 101.1881027222 101.8710021973 102.5552978516 103.2409973145
103.9278030396 104.6156997681 105.304397583 105.9936981201 106.6832962036
107.3730010986 108.0624008179 108.7511978149 109.4390029907 110.1256027222
110.8104019165 111.4932022095 112.1735992432 112.8510971069 113.5257034302
114.1966018677 114.8640975952 115.5270004272
601.9965209961 597.0338745117 592.1229248047 587.2802734375 582.4611816406
577.6586303711 572.862121582 568.0610961914 563.2442016602 558.3997192383
553.5153808594 548.5786132812 543.5767822266 538.4970703125 533.3272705078
528.0546264648 522.6674804688 517.1541137695 511.504486084 505.7080993652
499.7568969727 493.6422119141 487.3590087891 480.9014892578 474.2681884766
467.4570922852 460.4703979492 453.3113098145 445.9797973633 438.474609375
430.8255004883 423.0513000488 415.2091064453 407.3564147949 399.5262145996
391.7634887695 384.1131896973 376.6283874512 369.3443908691 362.3109130859
355.5711975098 349.1635131836 343.2051086426 337.7409973145 333.1160888672
329.5932922363 326.5205993652 323.5022888184 320.7793884277 318.8792114258
316.7684020996 313.2933959961 309.1650085449 304.5830078125 299.9471130371
295.8427124023 292.024810791 288.6796875 284.1530151367 276.4841918945
267.3023986816 257.8893127441 250.0319976807 245.9824066162 242.9394989014
238.7456970215 233.8222961426 227.7718048096 222.4934997559 219.7480926514
217.366897583 213.2263946533 208.1640014648 202.5182952881 196.3470001221
190.3164978027 184.2498931885 178.1058959961 171.6441040039 164.713394165
156.8215026855 147.5610961914 137.5124969482 127.2676010132 116.1638031006
103.3768005371 90.5295791626 78.8084564209 68.04306793213 57.65097045898
48.37456893921 38.77640914917 17.55989074707 15.17971038818 12.98062992096
10.81877994537 8.450842857361 5.621331214905 1.51980805397 -1.79586696625
-4.32612514496 -5.98960018158 -6.97999000549 -7.44920015335 -7.48623418808
```

```
-7.2261838913 -6.71867799759 -6.11603784561 -5.04714107513 -3.21458005905
-1.02055895329 1.16422700882 3.05693602562 4.287949085236 5.259449005127
6.352970123291 7.525450229645 8.836091041565 10.2797203064 11.85422992706
13.42619037628 14.93041038513 16.56357002258 18.43428039551 20.42597007751
22.34614944458 24.29622077942 26.45738983154 28.89653015137 31.77644920349
34,7643699646 37.56106948853 40.15279006958 42.33808898926 44.27848815918
45.97101974487 47.83034896851 50.20071029663 53.01062011719 56.36603927612
59.36177062988 61.24322128296 62.31993103027 62.94501113892 63.29647064209
63.61420059204 63.89963912964 64.06272888184 64.30402374268 64.7674331665
65.4711227417 66.58776855469 67.97033691406 69.63848876953 71.44947052002
73.18747711182 74.82111358643 76.25861358643 77.50196075439 78.50807952881
79.33390045166 80.016746521 80.58171081543 81.0662612915 81.52201080322
82.00166320801 82.56117248535 83.26036834717 84.0443572998 84.93788909912
85.88722991943 86.89360046387 87.90442657471 88.82470703125 89.6622467041
90.37281799316 90.97218322754 91.47009277344 91.86618804932 92.19937896729
92.41905975342 92.48013305664 92.77586364746 93.81871032715 94.93843078613
95.34783935547 95.72648620605 96.57803344727 97.39398193359 97.70230865479
97.99674224854 98.64878082275 99.30428314209 99.74549865723 99.8030166626
99.30013275146 99.06175994873 99.6950378418 100.7752990723 101.7649002075
102.3858032227 102.5660018921 102.4881973267 102.3737030029 102.3382034302
102.4007034302 102.5442962646 102.8868026733 102.3592987061 99.86865997314
97.46106719971 97.30520629883 97.14373016357 95.03675079346 91.96150970459
88.41578674316 85.96684265137 86.40125274658 87.68855285645 88.020362854
88.04135894775 87.93325805664 87.35971069336 85.91510772705 83.88758087158
81.56748962402 78.71006774902 75.05251312256 70.83251953125 66.02127075195 65 16 17
8.588047981262 6.071096897125 5.20639705658 5.183813095093 5.384323120117
5.43177318573 5.144023895264 4.98761177063 4.714191913605 4.519797801971
4.006947040558 3.546937942505 2.762732028961 2.396074056625 1.323379039764
1.373975038528 1.15981900692 1.659989953041 2.731527090073 4.272229194641
6.265811920166 8.278841972351 10.11736965179 11.48639011383 11.64340019226
11,93202018738 13,53102970123 15,92201042175 19,62825012207 23,85376930237
28.46064949036 32.86222839355 36.16506958008 38.54679107666 38.7674407959
39.93518066406 44.4495010376 50.77658081055 57.04951095581 66.54766845703
79,71293640137 94.10243988037 99.431640625 100.0681991577 95.43405151367
86.6919708252 77.89779663086 68.05088043213 59.14165115356 50.51979064941
42.39363098145 34.543800354 26.25094985962 19.86002922058 16.89060020447
15.72863006592 15.6195898056 16.53009986877 18.2336807251 20.68773078918
23.37612915039 26.39174079895 30.12215995789 34.05112838745 37.43463134766
40.29973983765 42.37429046631 43.83312988281 44.86096954346 45.51276016235
45.92161941528 46.14073944092 46.25891113281 46.35284042358 46.49982070923
46.80311965942 47.41843032837 47.71953964233 47.14334106445 46.76507949829
47.7120513916 49.36703872681 51.25101089478 53.29724121094 55.38246917725
57.46466827393 59.44794082642 61.32485961914 63.04420089722 64.62596130371
66.08309936523 67.42532348633 68.65426635742 69.79163360596 70.86305236816
71,87558746338 72.8454208374 73.77588653564 74.67524719238 75.54538726807
76.39029693604 77.21170806885 78.01225280762 78.79376983643 79.55874633789
```

```
80.30885314941 81.04647064209 81.77285766602 82.49002838135 83.1987991333
83.90062713623 84.59609222412 85.28617095947 85.9712677002 86.65209960938
87.32906341553 88.00273895264 88.67350006104 89.34190368652 90.00833129883
90.67330169678 91.33718109131 92.00045776367 92.66345214844 93.32662200928
93,99018096924 94.65451812744 95.31980895996 95.98634338379 96.65421295166
97.32359313965 97.99452972412 98.6671295166 99.34136199951 100.0171966553
100.6946029663 101.3734970093 102.0538024902 102.7352981567 103.4178009033
104.1011962891 104.7852020264 105.4694976807 106.1539001465 106.8379974365
107.5214996338 108.2040023804 108.8852005005 109.5646972656 110.2421035767
110.917098999 111.5892028809 112.2582015991 112.9238967896 113.5824966431
114.237701416
602.096496582 597.1237792969 592.1652832031 587.2526245117 582.3629760742
577.4879150391 572.6171875 567.7421264648 562.8510131836 557.934387207
552.9801025391 547.9776000977 542.9146728516 537.7805175781 532.5634155273
527.2526245117 521.8375854492 516.3084716797 510.6563110352 504.8724975586
498.9501037598 492.8826904297 486.6661987305 480.2969055176 473.7745056152
467.0983886719 460.2728881836 453.3041992188 446.1925964355 438.932800293
431.5632019043 424.1101074219 416.6300964355 409.1766967773 401.7897033691
394.5103149414 387.3821105957 380.4566040039 373.7609863281 367.3453063965
361.2341003418 355.4613952637 350.1337890625 345.245300293 341.1524047852
338.2828979492 335.7025146484 332.5960998535 329.6304931641 327.7139892578
325.6568908691 322.2640075684 318.0101013184 312.9504089355 307.8286132812
303.6489868164\ 299.7556152344\ 295.2991027832\ 290.1229858398\ 283.3138122559
275.8476867676 268.6756896973 262.467010498 258.4075927734 255.1681976318
251.650894165 247.1116027832 240.1784973145 233.9891967773 232.3903045654
231.2460021973 227.0809936523 221.8374938965 216.4145965576 210.8430938721
205.5019989014 200.0048065186 194.2621002197 187.9674987793 180.6790008545
172.8298034668 165.5066070557 156.9658966064 145.716506958 133.054901123
119.12550354 104.7442016602 89.86212158203 75.57890319824 63.56618881226
50.89546966553 37.97737884521 18.94547080994 15.42078018188 12.13080978394
8.910765647888 5.453878879547 .7514179944992 -3.17599201202 -6.17718982697
-8.33924484253 -9.69778823853 -10.388999939 -10.5607204437 -10.3284502029
-9.88070297241 -9.24549198151 -8.72920703888 -7.74925422668 -5.76512718201
-3.49233198166 -1.65121304989 1.10080000e-02 1.589651942253 3.046730995178
4.414495944977 5.77518081665 7.220018863678 8.713768005371 10.29520988464
11.86322975159 13.26926040649 14.81529998779 16.8091506958 18.96447944641
21.05061912537 23.22973060608 25.66641998291 28.26376914978 31.0430393219
33.84033966064 36.49235153198 38.95449066162 41.03289031982 42.86162948608
44.35522842407 45.97047042847 48.149269104 50.75717163086 53.60182189941
56.46915054321 59.2202911377 61.31533050537 62.33826828003 62.79333877563
63.28894042969 63.69226074219 64.02321624756 64.48087310791 65.0788269043
65,84454345703 66,88250732422 68,10865783691 69,61444091797 71,24929046631
72.81424713135\ 74.31730651855\ 75.65022277832\ 76.81452178955\ 77.74105072021
78.49932098389 79.1176071167 79.62713623047 80.05432128906 80.44798278809
80.85691833496 81.30716705322 81.85117340088 82.45028686523 83.13565826416
83.85341644287 84.59439849854 85.32685852051 85.98664093018 86.58862304688
```

```
87.09557342529 87.52393341064 87.89084625244 88.17199707031 88.40646362305
88.53954315186 88.32906341553 88.55381011963 90.13619232178 91.85205841064
92.69718933105 93.20202636719 93.60034942627 93.95572662354 94.31400299072
94.70040893555 95.14325714111 95.50260162354 95.72590637207 95.63414764404
94.76545715332 94.13054656982 94.81622314453 95.86801147461 96.73229980469
97.39227294922 97.45510101318 97.3595199585 97.47753143311 97.58791351318
97.66445159912 97.60076141357 97.24154663086 96.44561004639 95.28076934814
93.93795776367 92.90840911865 91.45790863037 88.98404693604 85.64470672607
80.58043670654 77.13498687744 79.21656036377 82.77584075928 84.41478729248
85,24633789062 85,12637329102 84,18614196777 82,76154327393 80,90263366699
78.69876861572 76.14906311035 72.9750213623 69.25247955322 65.03028869629
60.33028030396 21.41713905334 15.24835014343 8.815508842468 5.986983776093
4.982040882111 4.888449192047 4.193443775177 3.79562997818 3.487272977829
3.146091938019 2.755975961685 2.167676925659 1.462980985641 0.617908000946
-.446940004826 -1.76376199722 -1.85306501389 -1.91154301167 -1.48670196533
-.650404989719 .7152680158615 2.361816883087 4.241892814636 5.970115184784
7.230764865875 8.303468704224 9.161581993103 10.21251964569 12.12434959412
14.15643024445 16.33628082275 18.57657051086 21.26350021362 24.01275062561
26.17923927307 28.27131080627 29.78804969788 32.11594009399 35.73175048828
40.78252029419 45.69929885864 53.0368309021 65.13394165039 81.91829681396
96.17382049561 101.8588027954 100.7460021973 92.09694671631 73.26820373535
76.24749755859 71.30853271484 65.69538879395 56.43965911865 46.45341110229
37.29246139526 29.27700996399 23.14738082886 19.23510932922 17.82732963562
18.31362915039 19.70659065247 22.09004974365 24.96171951294 28.51302909851
32.91979980469 37.33536148071 40.780128479 43.44601821899 45.20217895508
46.20534133911 46.87673187256 47.17580032349 47.29521942139 47.25212097168
47.15496826172 47.03012084961 46.94831085205 46.86874008179 46.77759170532
46.50741958618 45.83483886719 45.56090927124 46.67816925049 48.43965911865
50.26245117188 52.25180053711 54.31195068359 56.39527893066 58.42882919312
60.36817932129 62.15140151978 63.79230117798 65.28562164307 66.6459197998
67.87534332275 69.0005569458 70.06094360352 71.06104278564 72.01909637451
72.93865203857 73.82671356201 74.6858291626 75.5189666748 76.32837677002
77.11628723145 77.88487243652 78.63670349121 79.37361907959 80.09826660156
80.81195831299 81.51692962646 82.21399688721 82.90473175049 83.58965301514
84.26972961426 84.94537353516 85.61724090576 86.28569793701 86.95126342773
87.61430358887 88.27526855469 88.93457794189 89.59265899658 90.24989318848
90.90672302246 91.56345367432 92.22046661377 92.87803649902 93.53650665283
94.19602966309 94.85688018799 95.51917266846 96.1830368042 96.84855651855
97.5157699585 98.18466949463 98.85524749756 99.52744293213 100.2011032104
100.8761978149 101.5525970459 102.2300033569 102.908203125 103.587097168
104.2662963867 104.9455032349 105.62449646 106.3029022217 106.9803009033
107.6563034058 108.3305969238 109.0027008057 109.6723022461 110.3391036987
111.0027999878 111.6625976562 112.318901062 112.9704971313
602.1774291992 597.1105957031 592.0844116211 587.112487793 582.1588745117
577.2175292969 572.2800292969 567.3374023438 562.3803710938 557.3994140625
552.3842773438 547.3248291016 542.2109985352 537.0322265625 531.7791748047
```

```
526.4417114258 521.0114135742 515.4791259766 509.8381958008 504.0808105469
498.2025146484 492.1972961426 486.0638122559 479.7990112305 473.4046020508
466.8808898926 460.2341918945 453.4696960449 446.5935058594 439.6072998047
432.542388916 425.4183044434 418.3059997559 411.2763977051 404.3555908203
397.5795898438 390.9928894043 384.6488037109 378.5686950684 372.8006896973
367.337097168 362.2051086426 357.4189147949 352.9844970703 349.1658935547
346.1278076172 343.390411377 340.6520996094 338.1283874512 336.3985900879
334.679107666 332.2940063477 328.5765991211 322.1200866699 315.5346069336
311.6076965332 308.1116943359 303.4016113281 298.0855102539 291.3857116699
284.5358886719 278.2945861816 272.8606872559 269.3796081543 267.2358093262
266.6238098145 264.616394043 257.6766052246 250.8928985596 249.0921020508
247.37159729 241.2312011719 234.1808929443 229.104598999 224.6768035889
220.1566009521 215.4167022705 210.2904968262 204.5415039062 197.9429016113
190.9008026123 183.8786010742 175.2335968018 163.542098999 150.1488952637
136.0912017822 120.8933029175 103.5729980469 86.11408233643 70.45031738281
54.36666870117 38.36754989624 19.73111915588 14.79428005219 10.26698970795
5.673210144043 .0158610008657 -4.70269823074 -8.40781497955 -11.0226898193
-12.7136802673 -13.5866298676 -13.8082304001 -13.5486297607 -12.9321699142
-12.1515398026 -11.2464704514 -10.3791704178 -9.18480873108 -7.35143899918
-5.36285114288 -3.67100691795 -2.08658099174 -.599420011044 .9117169976234
2.502768993378 4.086853981018 5.657585144043 7.228044986725 8.835668563843
10.47469043732 12.13432979584 13.87382984161 15.70102977753 17.67283058167
19.84815979004 22.22789955139 24.8622303009 27.60347938538 30.40010070801
33.13496017456 35.70050811768 38.05570983887 40.0552406311 41.7679901123
43.17197036743 44.50693130493 45.9670791626 47.85145187378 50.54005050659
53.55229187012 56.25951004028 58.60815811157 60.47470855713 61.7126083374
62.44390106201 62.95965957642 63.54676055908 64.24884796143 65.00224304199
65.83435058594 66.86087036133 68.01358032227 69.39861297607 70.89775848389
72.37766265869 73.79572296143 75.0366973877 76.10547637939 76.96237182617
77.65339660645 78.20623016357 78.64813232422 79.00356292725 79.31424713135
79.63160705566 79.96507263184 80.36115264893 80.79386138916 81.27993774414
81.78150939941 82.28341674805 82.76412963867 83.1895904541 83.569190979
83.87941741943 84.14644622803 84.38562774658 84.60080718994 84.81838226318
85.0478515625 85.25038146973 86.00077056885 87.93176269531 89.82718658447
90.43549346924 90.4877166748 90.59015655518 90.72460174561 90.98645782471
91.31163787842 91.62783050537 91.83957672119 91.90577697754 91.87777709961
91.75375366211 91.57173919678 91.29466247559 90.98374938965 90.63070678711
90.56983947754 91.2430267334 92.00707244873 92.24321746826 92.29670715332
92.41525268555 92.30795288086 91.82566070557 91.18816375732 90.40487670898
89.33898162842 88.05087280273 86.24635314941 83.87139892578 81.02136230469
77.34854888916 75.16235351562 76.80204772949 79.87512207031 81.98322296143
83.08158111572 82.70025634766 81.31188201904 79.49500274658 77.47427368164
75.51103210449 73.39449310303 70.73317718506 67.4299697876 63.4327507019
59,37001037598 57 13.31974983215 7.90798997879 5.910805225372 4.536105155945
3.022227048874 2.473263025284 1.994353055954 1.509503960609 1.190467953682
.7808200120926 -4.9562000e-02 -.910546004772 -1.86070799828 -2.77556705475
```

```
-3.4720261097 -3.44043898582 -3.27473592758 -2.7709209919 -1.88715898991
-.473603010178 1.065747022629 2.456329107285 3.637921094894 4.588499069214
5.58046913147 6.613729953766 7.873198986053 9.532340049744 11.04061985016
12.41018009186 13.65301036835 15.05996990204 16.62953948975 18.07517051697
19.78689002991 21.6806602478 24.00823020935 26.95043945312 30.88232040405
35.90295028687 41.98154067993 52.0216293335 65.77947998047 85.2964630127
100.2385025024 103.4459991455 96.09049987793 85.91903686523 81.49388885498
79.52877044678 73.63641357422 67.08541870117 59.28456878662 49.42364883423
39.20872879028 29.80083084106 23.04751014709 21.80380058289 23.03668022156
23.59590911865 25.15872001648 28.70443916321 33.23488998413 38.04148101807
42,50273132324 45.51882171631 47.53519058228 48.64390945435 49.00685882568
49,09523010254 48,9504699707 48,70190811157 48,36122894287 47,97731018066
47.57606887817 47.21578979492 46.80773925781 46.34962081909 45.87963867188
45.32688903809 45.25556182861 46.17588043213 47.63430023193 49.33792877197
51,24549102783 53,27304840088 55,37028884888 57,44424819946 59,44065093994
61.28718948364 62.98645019531 64.50232696533 65.86859130859 67.09311676025
68.2036819458 69.24996948242 70.23840332031 71.18641662598 72.09660339355
72.9753112793 73.82420349121 74.64650726318 75.44409942627 76.21967315674
76.97534942627 77.71412658691 78.43798065186 79.1498336792 79.85106658936
80.54411315918 81.22978973389 81.9097366333 82.58444213867 83.25489807129
83.9214630127 84.58474731445 85.24507904053 85.90292358398 86.55859375
87.21251678467 87.86506652832 88.51664733887 89.16757965088 89.81831359863
90.46909332275 91.12033843994 91.77224731445 92.42517089844 93.079246521
93.73475646973 94.39176177979 95.05043029785 95.71077728271 96.37288665771
97.03672790527 97.702293396 98.36947631836 99.0382232666 99.70835113525
100.3797988892\ 101.0522003174\ 101.7255020142\ 102.3994979858\ 103.0737991333
103.7481002808 104.4220962524 105.0954971313 105.7678985596 106.4389038086
107.1081008911 107.775100708 108.4395980835 109.1010971069 109.7595977783
110.4143981934 111.0621032715 111.7059020996
602.046081543 596.9697875977 591.9041137695 586.8737792969 581.861328125
576.8598022461 571.8610839844 566.8580932617 561.8416748047 556.8040161133
551.7354736328 546.6276855469 541.4713134766 536.2573852539 530.9777832031
525.6239013672 520.1884765625 514.6644287109 509.0458984375 503.3272094727
497.5050048828 491.5752868652 485.5378112793 479.3911132812 473.1383972168
466.7811889648 460.3269042969 453.7793884277 447.1516113281 440.450592041
433.7059936523 426.9247131348 420.1950073242 413.5958862305 407.1484069824
400.8750915527 394.8322143555 389.0694885254 383.6091003418 378.5064086914
373.7211914062 369.3057861328 365.1325073242 361.2773132324 357.5563049316
354.0574951172 351.0210876465 348.7211914062 347.0571899414 345.8461914062
344.6105957031 343.3909912109 340.2901916504 332.607208252 324.9520874023
321,4883117676 318.8298034668 313.9645996094 308.0815124512 300.6557006836
293.3053894043 287.0650024414 282.0094909668 279.0575866699 277.7632141113
279.7023010254 280.2695007324 274.1319885254 267.1633911133 264.8984985352
262.1123046875 254.041595459 245.6351013184 241.1468963623 237.7879943848
234.0354003906 230.0870056152 225.6071929932 220.6016998291 215.0451965332
208.8323059082 201.9160003662 193.2230987549 181.7601928711 168.2431030273
```

```
153.9857940674 137.9091949463 117.8835983276 97.09980010986 77.70427703857
58.33103179932 39.63431930542 19.28170967102 12.71979045868 6.898668766022
-9.7602002e-02 -6.11564493179 -10.7214899063 -14.0810403824 -16.1813697815
-17.2712192535 -17.5238609314 -17.1302890778 -16.326379776 -15.2090797424
-14.0159196854 -12.7009401321 -11.3715400696 -9.90840435028 -8.3000869751
-6.64718389511 -5.09081888199 -3.59247589111 -2.26905107498 -.874669015408
.8086249828339 2.54314994812 4.206686973572 5.841681003571 7.507485866547
9.212304115295 11.11610984802 13.03314971924 14.63873958588 16.41657066345
18.67314910889 21.21434020996 24.0301990509 26.91264915466 29.79632949829
32.55373001099 35.068359375 37.33628845215 39.25846099854 40.87651062012
42.20737838745 43.3395614624 44.15050125122 45.34799957275 47.81301879883
50.59088897705 52.74359893799 54.86822891235 57.31127166748 59.47700881958
60.72826004028 61.61193847656 62.65092086792 63.55498886108 64.39122772217
65.24118041992 66.30249786377 67.50322723389 68.88069152832 70.35270690918
71,79160308838 73,1643371582 74,32385253906 75,30491638184 76,09069824219
76.72383880615 77.20272827148 77.57319641113 77.84332275391 78.05767059326
78.27410888672 78.48806762695 78.7522277832 79.03328704834 79.34906005859
79,66439056396 79,95983886719 80,22778320312 80,43769836426 80,61090087891
80.72303771973 80.82804107666 80.94011688232 81.10442352295 81.34947967529
81.80130767822 82.57314300537 83.81062316895 85.8638381958 87.64114379883
87.85693359375 87.53633117676 87.51274871826 87.54347229004 87.70166778564
87.91510009766 88.08950042725 88.20580291748 88.1750869751 88.23164367676
88.87138366699 89.12873840332 87.84533691406 86.15107727051 84.61013793945
83.81597137451 85.01970672607 86.55386352539 86.82440948486 86.77433776855
86.91548919678 86.86435699463 86.50451660156 85.96629333496 85.32747650146
84.37097167969 83.00852203369 81.28978729248 79.36038970947 77.54486846924
76.01278686523 75.50940704346 76.4681930542 78.13121032715 79.76367950439
80,59748077393 79,79817199707 78,12538909912 76,11631774902 74,00708007812
72.20365905762 70.20655059814 67.51162719727 64.34471130371 59.91265869141
55.63236999512 55 10.02390003204 6.677731990814 4.840035915375 3.127918958664
1.559839010239 .6780269742012 .1486199945211 -.307060986757 -.794808983803
-1.4262919426 -2.23832988739 -3.03809809685 -3.71131896973 -4.35717487335
-4.52117776871 -4.20504188538 -3.8644349575 -3.43178510666 -2.76220202446
-1.5417920351 -.305765002966 .5464550256729 1.264714002609 2.070378065109
2.983592987061 3.990566015244 5.07982301712 6.287839889526 7.320545196533
8.363703727722 9.192196846008 9.920825958252 10.72651004791 11.47994995117
12.83337974548 14.75444030762 17.045129776 19.24122047424 22.21710014343
27.2838306427 30.3960609436 36.56884002686 47.62113952637 65.66895294189
93,78740692139 103.3147964478 101.8080978394 88.99185180664 86.34121704102
81.63484191895 79.24800109863 76.33277893066 71.76682281494 61.7689704895
50.11473083496 38.45428848267 29.97924041748 29.1976890564 30.99934959412
30.481300354 31.14646911621 35.04655075073 40.22360992432 45.12184143066
49.12797164917 51.14258956909 51.92797851562 52.09812164307 51.77339935303
51.3215713501 50.69271087646 50.07130050659 49.41040039062 48.71923828125
48.01527023315 47.35438919067 46.68820953369 46.0223197937 45.48751068115
45.16497039795 45.24195098877 45.85131072998 46.92763900757 48.452709198
```

```
50.27571105957 52.26819992065 54.36162185669 56.45914840698 58.51115036011
60.43841171265\ 62.19398117065\ 63.72301101.685\ 65.06897735596\ 66.27744293213
67.38153076172 68.42141723633 69.40528106689 70.3468170166 71.25045013428
72.12033081055 72.9598236084 73.7710723877 74.55687713623 75.31999969482
76.06284332275 76.78880310059 77.49987030029 78.19934844971 78.88861846924
79.57023620605 80.24507141113 80.9147567749 81.57981109619 82.24114990234
82.89914703369 83.55431365967 84.20697784424 84.85752105713 85.5062713623
86.15357208252 86.79978179932 87.44523620605 88.09028625488 88.73528289795
89.38050842285 90.02631378174 90.67292785645 91.32064819336 91.96964263916
92.62010192871 93.27214813232 93.92590332031 94.58139038086 95.23867797852
95.8977432251 96.55853271484 97.2209777832 97.88498687744 98.55042266846
99.21708679199 99.88484191895 100.5533981323 101.2226028442 101.8921966553
102.5616989136 103.2310028076 103.899597168 104.5671005249 105.2332000732
105.8974990845\ 106.5596008301\ 107.21900177\ 107.87550354\ 108.5288009644
109.1781005859 109.8237991333 110.4645004272
601.9011230469 596.7498779297 591.6287841797 586.5490112305 581.4829711914
576.4262695312 571.3723754883 566.3145141602 561.2454223633 556.1572875977
551.0427856445 545.8936767578 540.7028198242 535.4616699219 530.1641845703
524.8024291992 519.3715209961 513.8646240234 508.2785949707 502.6084899902
496.8529052734 491.0090942383 485.0783996582 479.0606079102 472.9602966309
466.7803039551 460.5284118652 454.2107849121 447.8406066895 441.4227905273
434.9959106445 428.5848083496 422.2589111328 416.0870056152 410.0982971191
404.3237915039 398.8174133301 393.6308898926 388.7974853516 384.3734130859
380.3348083496 376.7366027832 373.3858032227 370.2941894531 366.8779907227
362.7825012207 359.2832946777 357.4702148438 356.7359924316 356.4526977539
356.0548095703 355.2951965332 352.2708129883 344.592590332 337.1903991699
334.854095459 333.1278076172 327.8305053711 320.4707946777 310.9942932129
301.8186035156 295.1289978027 290.1499023438 287.0751037598 285.7524108887
286.6520080566 286.7644958496 282.6939086914 277.4827880859 274.4475097656
270.687286377 263.9462890625 257.2495117188 253.1159973145 250.0670013428
247.1100006104 243.9105987549 239.9062042236 235.4501037598 230.7404022217
225.4176940918 219.3896026611 211.7082977295 201.7566986084 188.8643951416
172.4678955078 153.271697998 130.5950927734 106.850402832 84.64827728271
62.94897842407 41.17490005493 17.34951019287 8.984480857849 .4872840046883
-6.97999620438 -13.0941801071 -17.4138202667 -20.1811904907 -21.6022701263
-21.9378795624 -21.435300827 -20.3066101074 -18.8246593475 -17.1100997925
-15.4074401855 -13.6691198349 -11.9968099594 -10.3856801987 -8.82853317261
-7.34760904312 -5.93134403229 -4.55352210999 -3.27057695389 -1.91153597832
-.330496013165 1.342542052269 3.002419948578 4.661331176758 6.357683181763
8.052906990051 9.721791267395 11.39554023743 13.05101013184 14.9727602005
17.43144989014 20.2132396698 23.19105911255 26.21162986755 29.2252407074
32.06258010864 34.51350021362 36.68735122681 38.59690856934 40.18347167969
41.38792037964 42.37113189697 43.30619049072 44.42644119263 46.05976104736
47.76229095459 48.99477005005 50.4734916687 52.67065048218 55.16324996948
57.5397605896 59.59503173828 61.23899841309 62.4308013916 63.16849136353
63.88191986084\ 65.03854370117\ 66.39705657959\ 67.90976715088\ 69.47476959229
```

```
70.9409866333 72.29135894775 73.41771697998 74.32866668701 75.04989624023
75.61546325684 76.02770233154 76.32064819336 76.5050201416 76.62316131592
76.74212646484 76.85423278809 77.00392150879 77.16203308105 77.32974243164
77.48483276367 77.61107635498 77.69716644287 77.7179107666 77.69686889648
77.62921142578 77.58168792725 77.58596801758 77.7048034668 77.9919128418
78.57364654541 79.52781677246 80.80577087402 82.50713348389 83.87580108643
84.23317718506 84.18209075928 84.19418334961 84.22415924072 84.33010101318
84.44523620605 84.52382659912 84.5376663208 84.42404937744 84.39512634277
84.64051818848 84.4324798584 83.1263885498 81.37156677246 79.87547302246
79,19309234619 79,93891906738 81,06271362305 81,40856933594 81,45356750488
81.53845214844 81.49183654785 81.22564697266 80.81385040283 80.31478881836
79.55903625488 78.41333770752 77.06836700439 75.59986114502 74.55236816406
74.1032409668 74.33721160889 75.768699646 77.10289001465 77.39663696289
77.01158905029 75.87259674072 74.27731323242 72.63096618652 70.86221313477
68.91472625732 66.37349700928 62.57556152344 58.3080291748 54.34941864014
50.86750030518 50 6.436307907104 5.943266868591 3.514815092087 1.576360940933
-.290854007006 -1.03685200214 -1.5882730484 -2.11258411407 -2.7172191143
-3.50129508972 -4.35155820847 -5.04084300995 -5.00948810577 -5.61869907379
-4.93148183823 -4.60303115845 -4.36379003525 -4.10781621933 -3.76987099648
-3.02883291245 -2.25969910622 -1.69878804684 -1.15172898769 -.487708002329
.3224039971828 1.281648039818 2.268940925598 3.253573894501 4.127949237823
4.880833148956 5.387829780579 5.622664928436 5.698881149292 5.49732208252
6.232677936554 9.018778800964 12.04662036896 13.6637096405 15.4944601059
18.06922912598 20.56963920593 22.9111995697 26.07342910767 40.25419998169
58.8736114502 93.38672637939 109.3826980591 99.91567230225 93.94859313965
87.66716003418 85.11572265625 84.01201629639 83.69519805908 73.79811096191
61,69504165649 51.36528015137 44.21350097656 42.53894042969 42.88095092773
42.09350967407 42.44369125366 45.45528030396 49.87522888184 54.64546966553
57.96430969238 57.7544593811 56.27029037476 55.33285140991 54.42647171021
53.43611907959 52.37540817261 51.35467910767 50.36870956421 49.39136886597
48.43069076538 47.51205062866 46.64442062378 45.84236907959 45.25648117065
44.95824050903 44.98038864136 45.4008102417 46.23878097534 47.62237930298
49.37408828735 51.30009078979 53.35493850708 55.45544815063 57.56293106079
59,62234115601 61.48336029053 62.96635055542 64.2340927124 65.41951751709
66.52323150635 67.56764984131 68.55619812012 69.49780273438 70.39697265625
71.26042175293 72.09052276611 72.89122009277 73.66499328613 74.41571044922
75.14581298828 75.85917663574 76.55790710449 77.24550628662 77.92343139648
78.59429168701 79.25894165039 79.91905975342 80.57507324219 81.22794342041
81.8779296875 82.52557373047 83.17108917236 83.8148727417 84.45716094971
85.09831237793 85.73860931396 86.37840270996 87.01795196533 87.65762329102
88.29768371582 88.93845367432 89.58013153076 90.22300720215 90.86723327637
91.51300811768 92.16040039062 92.80956268311 93.46048736572 94.11325073242
94.76777648926 95.4241027832 96.08204650879 96.74157714844 97.40251922607
98.06471252441 98.7279586792 99.39203643799 100.0567016602 100.7217025757
101.3865966797 102.0513000488 102.7152023315 103.3780975342 104.0394973755
104.6989974976 105.356300354 106.0109024048 106.6624984741 107.310798645
```

```
107.9553985596 108.5925979614 109.2257995605
601.5953979492 596.4334716797 591.2786865234 586.1505126953 581.0352783203
575.928527832 570.8239746094 565.716796875 560.5999755859 555.4677734375
550.3131103516 545.1293945312 539.9102783203 534.6491088867 529.3405761719
523.978515625 518.5590209961 513.0772705078 507.5313110352 501.9176025391
496.2366027832 490.4865112305 484.6705932617 478.7894897461 472.849395752
466.8536987305 460.8121032715 454.7308959961 448.624206543 442.4906005859
436.3858032227 430.3450012207 424.4267883301 418.6713867188 413.1318054199
407.8315124512 402.8395996094 398.1936950684 393.9507141113 390.1635131836
386.8197021484 384.008605957 381.4814147949 379.2890014648 376.7974853516
373.1390075684 369.8803100586 368.8089904785 368.8168029785 369.1726989746
369.4754943848 369.0325012207 366.641998291 360.2443847656 353.8646850586
352.6055908203 351.0042114258 344.328704834 335.1000976562 322.9350891113
311.2033081055 303.1369018555 297.4558105469 293.8629150391 291.7904052734
290.6968994141 289.4472961426 287.1651916504 283.9858093262 280.4725952148
276.4014892578 271.8883972168 267.6007080078 264.0404968262 261.1552124023
258.8562011719 256.3629150391 252.8013000488 248.75 244.7151031494 240.1533050537
234.9351959229 228.3524932861 220.3256072998 208.6708068848 190.9512939453
168.8177032471 142.7559967041 115.9161987305 90.84983825684 66.27306365967
41.68041992188 13.6675195694 4.148622989655 -6.40715122223 -14.4714097977
-20.4606704712 -24.2999897003 -26.415189743 -27.061000824 -26.5589008331
-25.1879405975 -23.2150001526 -20.9679107666 -18.5609397888 -16.3102207184
-14.1468801498 -12.2172498703 -10.4829101562 -8.96068572998 -7.59625101089
-6.30903720856 -5.06027317047 -3.8333671093 -2.54350805283 -1.1426179409
.3581120073795 1.944170951843 3.585371017456 5.324872970581 6.989057064056
8.400882720947 9.865760803223 11.58069992065 13.6473903656 16.22657966614
19.11076927185 22.16444969177 25.30861091614 28.51823997498 31.46917915344
33.88481903076 35.94509124756 37.81834030151 39.38502883911 40.48666000366
41.43452835083 42.66728973389 43.8317489624 44.65184020996 45.32775878906
45.71306991577 46.47877120972 48.12311935425 50.4469909668 53.47937011719
56.48043060303 58.64641952515 60.19467926025 61.01456832886 61.69388961792
63.0679397583 64.6988067627 66.49118041992 68.24355316162 69.76167297363
71.07023620605 72.16752624512 73.0704498291 73.76837921143 74.30832672119
74.64749145508 74.85649108887 74.94268035889 74.95121002197 74.98039245605
75.00659179688 75.08164978027 75.15045166016 75.20784759521 75.24514770508
75.23664093018 75.18361663818 75.04261016846 74.8517074585 74.62375640869
74.42936706543 74.30767059326 74.38567352295 74.71085357666 75.34915924072
76.30486297607 77.41069030762 78.57364654541 79.53869628906 80.1647567749
80.52793884277 80.70854187012 80.79625701904 80.88134002686 80.93715667725
80.95230865479 80.90117645264 80.73454284668 80.44403839111 79.98121643066
79.16605377197 77.96151733398 76.6979675293 75.81542205811 75.4528427124
75.58821868896 75.97104644775 76.17292785645 76.27210998535 76.29815673828
76.2042388916 76.04012298584 75.76526641846 75.4197769165 74.92384338379
74,15099334717 73.31488037109 72.36057281494 71.79522705078 71.80905151367
72.36431121826 74.01949310303 75.15560913086 74.20388793945 72.55039978027
71.10051727295 69.67085266113 68.5387878418 67.02146911621 64.69207000732
```

```
61.35799026489 56.22787094116 51.12940979004 47.1760597229 43.7576713562 41
2.655901908875 1.874871969223 1.533285021782 -.131726995111 -1.57727694511
-2.55834102631 -3.3124859333 -3.96430492401 -4.5805478096 -5.51785182953
-6.29564380646 -6.73797178268 -6.86975383759 -5.7489991188 -4.98318195343
-4.78881597519 -4.87608385086 -4.97538900375 -5.01665401459 -4.78484678268
-4.45463895798 -4.05563402176 -3.581594944 -3.03426098824 -2.33238792419
-1.4570800066 -.527054011822 .3708679974079 1.133025050163 1.758167028427
2.117752075195 2.147408008575 1.896911025047 .9525619745255 1.013844013214
4.24866104126 7.765779972076 8.873280525208 9.70293712616 11.69328022003
13.21385955811 14.80916976929 17.74725914001 25.53675079346 36.62203979492
53.22933959961 96.03263092041 108.768699646 98.87024688721 90.3971786499
90.32441711426 90.85952758789 87.78497314453 72.84342193604 72.91536712646
65.19066619873 59.79460906982 56.91033172607 55.6865196228 54.86494064331
55.2057800293 57.10908126831 59.96215820312 63.79441070557 66.17579650879
63.88573074341 60.33306884766 58.39398956299 56.81978988647 55.27053070068
53.86848831177 52.50325012207 51.20359039307 49.95484924316 48.76662063599
47.64332962036 46.63235855103 45.75202941895 45.10749053955 44.74565887451
44.68730163574 44.94409942627 45.6188583374 46.8871307373 48.53207015991
50.35972976685 52.35419082642 54.4352684021 56.56000137329 58.70848083496
60.65031051636\ 62.10417938232\ 63.32675933838\ 64.52298736572\ 65.64163208008
66.6979675293 67.69806671143 68.64084625244 69.53778076172 70.39405822754
71,21484375 72,00420379639 72,76558685303 73,50388336182 74,22141265869
74.92282104492 75.60994720459 76.28659820557 76.95413208008 77.61517333984
78.27060699463 78.92198181152 79.56983947754 80.21492767334 80.85765075684
81,49833679199 82,13735961914 82,77487945557 83,411277771 84,04676055908
84.681640625 85.31617736816 85.95070648193 86.58547973633 87.22077941895
87.85690307617 88.49403381348 89.13242340088 89.77223968506 90.4136505127
91.05674743652 91.70162200928 92.34829711914 92.99681854248 93.64713287354
94.29920196533 94.95294189453 95.60822296143 96.2649230957 96.92283630371
97.58180236816 98.24156951904 98.90190124512 99.5625 100.2230987549 100.8833007812
101.5427017212 102.2011032104 102.8579025269 103.5129013062 104.1654968262
104.8152999878 105.462097168 106.1055984497 106.7449035645 107.3805007935
108.011100769
601.2797851562 596.0598144531 590.8601074219 585.6896972656 580.5296020508
575.3765869141 570.2263793945 565.07421875 559.9149780273 554.7432861328
549.5540161133 544.3408203125 539.0994262695 533.8234863281 528.5098266602
523.1530151367 517.7512207031 512.3002929688 506.8004150391 501.2488098145
495.6480102539 489.9973144531 484.3013000488 478.5620117188 472.7865905762
466.9796142578 461.1513061523 455.3096923828 449.4664001465 443.6231994629
437.837097168 432.1500854492 426.6120910645 421.2685852051 416.1588134766
411.3104858398 406.7909851074 402.6473999023 398.9457092285 395.7406005859
393.0663146973 390.9771118164 389.4125061035 388.4139099121 387.6925964355
387.1319885254 386.5874938965 386.0520935059 386.050201416 386.7283935547
387.5672912598 387.9866027832 387.1018066406 383.6859130859 379.6115112305
377.2033081055 373.0396118164 364.0255126953 352.0729064941 337.3027038574
322.8366088867 311.6552124023 303.4989013672 299.1731872559 296.6073913574
```

```
294.3558959961 292.5021057129 290.4536132812 288.0210876465 284.8482971191
281.400604248 278.0469970703 275.0325012207 272.4251098633 270.175201416
268.6994934082 266.9410095215 263.737701416 259.9556884766 256.3635864258
252.2350006104 246.9833984375 240.7973022461 234.0773925781 223.899597168
208.3878936768 186.2617034912 154.9275054932 122.5950012207 95.48719787598
68.49514770508 40.32999038696 9.283341407776 -2.86979007721 -14.0926103592
-22.188949585 -27.7661590576 -31.1122608185 -32.5793991089 -32.4146995544
-30.9971809387 -28.6827507019 -25.7831401825 -22.70952034 -19.5908508301
-16.7472896576 -14.1654901505 -12.0008602142 -10.1869897842 -8.70481586456
-7.46493196487 -6.33800792694 -5.26273488998 -4.17013978958 -3.03205704689
-1.79784202576 -.453566014767 1.028954982758 2.647768974304 4.412603855133
6.114905834198 7.670663833618 9.267185211182 10.90515041351 12.84039974213
15,19690990448 17,85280036926 20,86455917358 24,11750984192 27,57510948181
30.72470092773 33.0512008667 34.94606018066 36.69694900513 38.19160079956
39.32410812378 40.32611846924 41.4495010376 42.37752914429 42.97494888306
43.33494186401 43.57978057861 44.100440979 45.13595962524 46.78189086914
48.96229934692 51.4362411499 53.88008117676 55.94509887695 57.3136100769
58.54402923584 60.2589302063 62.27598953247 64.59427642822 66.73087310791
68.19403839111 69.33783721924 70.44458007812 71.39698028564 72.15663909912
72.72498321533 73.02108764648 73.14392852783 73.12666320801 73.02069854736
72.95889282227 72.92636108398 72.96697998047 72.99669647217 72.97411346436
72.92124938965 72.83471679688 72.68808746338 72.41777801514 72.07398986816
71,70794677734 71,35340881348 71,02245330811 70,93910980225 71,30288696289
71.97844696045 72.85726165771 73.77683258057 74.67294311523 75.49671936035
76,14807128906 76,67133331299 76,99439239502 77,16333007812 77,28618621826
77.33779907227 77.32234191895 77.21237182617 76.98364257812 76.50792694092
75.73573303223 74.65989685059 73.16187286377 71.93128967285 71.55261230469
71.50820159912 71.52319335938 71.55345916748 71.47019195557 71.39582061768
71.26904296875 71.10093688965 71.0182723999 70.91858673096 70.77059936523
70.55075073242 70.11028289795 69.61218261719 69.05731201172 68.72653198242
68.80242156982 69.1755065918 70.01197052002 70.2412109375 69.02612304688
67.22016906738 65.38670349121 63.82736968994 62.91640853882 61.31256103516
58.00471878052 53.39498901367 47.74691009521 42.48315048218 39.01942825317 35 30
1.690417051315 - 766350984573 - 1.38487994671 - 2.16182899475 - 3.12307906151
-4.06984806061 -5.13458490372 -6.00690507889 -6.79678916931 -7.65280914307
-8.253947258 -8.25196838379 -7.41479682922 -5.72737312317 -4.62638998032
-4.90059280396 -5.67533016205 -6.19769191742 -6.57639503479 -6.67634105682
-6.59431695938 -6.3587231636 -6.00394582748 -5.63606119156 -5.07675886154
-4.12947416306 -3.08146500587 -2.19590592384 -1.46528697014 -.928969025612
-.580618977547 -.359872996807 -.507863998413 -1.41320502758 -1.61445403099
.3955259919167 2.732002973557 3.722474098206 4.426013946533 5.788829803467
8.006686210632 11.34469032288 13.37648010254 15.84829998016 20.83325958252
29.97595024109 51.63098907471 91.2586517334 97.08570098877 95.85513305664
93.29815673828 95.15627288818 93.80196380615 91.39909362793 83.31684875488
76,75228881836 71.2659072876 67.96262359619 66.05383300781 65.79913330078
66.52068328857 67.38083648682 68.46981048584 70.22059631348 70.83408355713
```

```
68.21353149414 64.46634674072 61.32627105713 58.64916992188 56.70092010498
55.09363937378 53.46382904053 51.89667892456 50.40676116943 49.01356124878
47.73345947266 46.6060295105 45.65391159058 44.94298934937 44.52244949341
44.39231109619 44.57369995117 45.15299987793 46.24365997314 47.70386123657
49.42230987549 51.33713912964 53.3705291748 55.46923828125 57.54819869995
59.45037078857 60.99040985107 62.32109832764 63.57075119019 64.7318572998
65.81395721436 66.82584381104 67.77528381348 68.66972351074 69.51989746094
70.33046722412 71.10836791992 71.85695648193 72.58271026611 73.28807830811
73.97802734375 74.65450286865 75.32118225098 75.97943878174 76.63181304932
77.27908325195 77.92279052734 78.56336212158 79.20162200928 79.83780670166
80.47235107422 81.10546112061 81.73741912842 82.3684387207 82.99883270264
83.62877655029 84.25861358643 84.88854217529 85.51886749268 86.1498336792
86.78170776367 87.41468048096 88.04898834229 88.68475341797 89.32216644287
89.96128082275 90.60221099854 91.24494171143 91.88951873779 92.53588104248
93.18399810791 93.83376312256 94.48506164551 95.13773345947 95.79163360596
96.44653320312 97.10220336914 97.7583770752 98.41481781006 99.07118225098
99.7271270752 100.3823013306 101.0363006592 101.6886978149 102.3392028809
102.9872970581 103.632598877 104.2748031616 104.9134979248 105.548500061
106.1759033203 106.7988967896
600.8508300781 595.6177978516 590.3889160156 585.1781005859 579.9765014648
574.7813720703 569.5889892578 564.3961791992 559.1984863281 553.9918823242
548.7719726562 543.5341186523 538.274597168 532.9885864258 527.6740722656
522.3270263672 516.9470214844 511.5310058594 506.0808105469 500.5950012207
495.0776062012 489.5291137695 483.9556884766 478.3601074219 472.7511901855
467.133605957 461.5192871094 455.9158935547 450.3377990723 444.783203125
439.3146972656 433.9678039551 428.7972106934 423.8367004395 419.1317138672
414.6864013672 410.595489502 406.8803100586 403.6495056152 400.9172973633
398.8075866699 397.30859375 396.5885009766 396.6871948242 397.7647094727
400.5028991699 403.192199707 403.8417053223 404.0523986816 404.8861083984
405.708404541 406.6754150391 407.2594909668 406.7721862793 405.200012207
401.9977111816 395.6007080078 384.7615966797 370.1686096191 353.108795166
335.8653869629 321.0961914062 309.9155883789 304.0701904297 300.824798584
297.4789123535 294.8732910156 292.683013916 290.5927124023 287.9841003418
285.3107910156 282.8880004883 280.7452087402 278.8778991699 277.3176879883
276.5537109375 275.4201049805 272.6227111816 269.2416992188 266.1821899414
262.4483947754 257.1586914062 250.9432983398 244.9985961914 236.3090057373
224.0144958496 203.6578979492 168.7467041016 130.4510955811 99.18456268311
69.35864257812 39.10282897949 2.252784967422 -9.93744659424 -21.2470207214
-29.0938491821 -34.5410499573 -37.5279083252 -38.465839386 -37.4886207581
-35.1651496887 -31.8113899231 -27.9299106598 -23.9874801636 -20.1118793488
-16.713350296 -13.7367095947 -11.4086198807 -9.59612846375 -8.18558502197
-7.08856296539 -6.12651395798 -5.24288082123 -4.33000183105 -3.36930894852
-2.32819604874 -1.16051995754 .1598699986935 1.673177957535 3.352602005005
5.202879905701 7.159029960632 8.959202766418 10.49244976044 12.03470993042
13.96728992462 16.36296081543 19.26487922668 22.52844047546 26,13962936401
29.46678924561 31.79775047302 33.62879180908 35.32957839966 36.78178024292
```

```
37.99420928955 39.03219985962 39.97248077393 40.70138168335 41.26485061646
41.69221878052 42.1328086853 42.68244171143 43.21849060059 44.04423904419
45.01408004761 46.43603897095 48.67663955688 51.02949142456 52.9012298584
54.76321029663 56.89527130127 59.22605895996 61.99966049194 64.47686004639
65.93800354004 67.02380371094 68.22927093506 69.32723236084 70.25109863281
70.89221954346 71.12647247314 71.09429931641 70.94132995605 70.74738311768
70.61998748779 70.56281280518 70.62267303467 70.66287994385 70.63403320312
70.56223297119 70.4114074707 70.18737792969 69.80700683594 69.33100128174
68.86225128174 68.40866851807 67.90953063965 67.67417907715 67.99297332764
68.60157775879 69.28395080566 70.01519012451 70.76013946533 71.48223876953
72.15508270264 72.73383331299 73.15065002441 73.43065643311 73.62496185303
73.71025085449\ 73.68440246582\ 73.5133972168\ 73.20703887939\ 72.64138031006
71.77377319336 70.639503479 69.04180145264 67.77416229248 67.70639801025
67.95263671875 67.86588287354 67.66014099121 67.30348205566 66.88414001465
66.46132659912 66.17938232422 66.20245361328 66.36154174805 66.47026062012
66.50930023193 66.34147644043 66.10018157959 65.76963043213 65.47557830811
65.33518218994 65.14157104492 64.81427001953 64.13542175293 62.98283004761
61.31703186035 59.28934860229 57.25141906738 56.05987930298 54.29685974121
50.14039993286 44.9695892334 39.32320022583 34.1245803833 30.56250953674 22
6.09600019455 3.14030014e-02 -2.63955307007 -3.44828391075 -3.95300889015
-4.79927206039 -5.9764380455 -7.24866485596 -8.26945114136 -9.00920200348
-9.94937038422 -10.284529686 -9.96518039703 -8.41927719116 -6.35992193222
-5.00626993179 -5.6819729805 -7.00338315964 -7.81988286972 -8.43983364105
-8.73636817932 -8.77810001373 -8.62821960449 -8.33237171173 -8.07159900665
-7.58227777481 -6.53932189941 -5.38072109222 -4.51116800308 -3.8125629425
-3.32956600189 - 2.98585295677 - 2.52848792076 - 2.35483908653 - 2.91668891907
-3.3086309433 -2.778881073 -1.91821801662 -1.07128596306 -.142704993486
1.105556964874 3.071152925491 6.884715080261 11.18511962891 10.23789978027
11.54928970337 18.04128074646 31.91324043274 54.67980957031 78.36446380615
94.43551635742 97.00817108154 98.13968658447 97.91092681885 96.30332183838
91.43765258789 85.31001281738 79.23473358154 75.55785369873 73.52970123291
73.94022369385 75.11675262451 75.1142578125 74.80432891846 74.61772155762
73.57562255859 71.04445648193 67.59568786621 63.66316986084 60.10879135132
57,79125976562 56.0404586792 54.14892959595 52.36484909058 50.67752075195
49.13582992554 47.74129867554 46.54359054565 45.5325088501 44.774269104
44.29420089722 44.11106109619 44.25471115112 44.74959945679 45.63970184326
46,90082168579 48.49893188477 50.34505081177 52.32183837891 54.34563827515
56.29912948608 58.1310005188 59.77050018311 61.24626922607 62.58644104004
63.80363082886 64.91732025146 65.94299316406 66.89733886719 67.79174804688
68,63480377197 69.43430328369 70.19989013672 70.9352722168 71.6490020752
72.34293365479 73.02271270752 73.68993377686 74.34812927246 74.99865722656
75,64366912842 76.28414154053 76.92125701904 77.55568695068 78.18797302246
78.81851959229 79.44761657715 80.07557678223 80.70255279541 81.32885742188
81.95467376709 82.58026123047 83.20583343506 83.83167266846 84.45799255371
85,08506774902 85,71311950684 86,34233856201 86,97292327881 87,60502624512
88.23877716064 88.87426757812 89.51155853271 90.1506729126 90.79160308838
```

```
91.43430328369 92.07872772217 92.72477722168 93.37233734131 94.02124786377
94.67133331299 95.32238006592 95.97415924072 96.62641906738 97.27886962891
97.93121337891 98.58306121826 99.2341003418 99.88390350342 100.5320968628
101.1782989502 101.8219985962 102.4628982544 103.1006011963 103.7348022461
104.3647003174 104.9908981323 105.6118011475
600.4146118164 595.1380004883 589.8726806641 584.6259155273 579.3862304688
574.1520996094 568.921081543 563.6909179688 558.4583129883 553.2200927734
547.9733276367 542.7139282227 537.4398193359 532.1469116211 526.834777832
521.5001831055 516.1442871094 510.7655944824 505.3669128418 499.9483947754
494.5152893066 489.0696105957 483.6184997559 478.1661987305 472.7221069336
467.292388916 461.888885498 456.520904541 451.2009887695 445.9314880371
440.7691955566 435.7578125 430.9317016602 426.3187866211 421.9562072754
417.859588623 414.1093139648 410.7488098145 407.8678894043 405.4979858398
403.7849121094 402.7746887207 402.6712036133 403.5127868652 405.7247009277
409.611114502 413.8561096191 417.592010498 420.121307373 420.5953979492
420.4349060059 421.1845092773 422.2102050781 422.816986084 422.8547973633
422.6018066406 418.3652954102 407.253692627 391.2354125977 371.6913146973
351.3067932129 333.3052062988 319.0768127441 310.6062011719 305.2049865723
300.3953857422 296.795501709 294.4353942871 292.6751098633 290.5476989746
288.4822998047 286.6243896484 285.0213012695 283.6818847656 282.5833129883
281.9175109863 280.9794921875 279.0288085938 276.6465148926 274.3646850586
271.3207092285 266,7764892578 261.2087097168 255.2223968506 247,4010925293
237.2987060547 218.5863952637 184.6260986328 143.7760009766 102.5330963135
66.18891906738 16.4037399292 -2.91941690445 -16.5400905609 -26.5105495453
-34,7232589722 -40,4550018311 -43,3343582153 -43,7788391113 -42,1004600525
-38.8372802734 -34.4402198792 -29.5188808441 -24.7294406891 -20.143289566
-16.1749992371 -12.8370800018 -10.421380043 -8.70198154449 -7.44785118103
-6.5439581871 -5.77543497086 -5.09254789352 -4.38590908051 -3.63686990738
-2.80314493179 -1.85572302341 -.774886012077 .5183519721031 2.039496898651
4.036141872406 6.710990905762 8.998719215393 9.966088294983 10.67821025848
12.25975990295 14.50879955292 17.260679245 20.41329956055 23.89022064209
27.19257926941 29.82213973999 31.96640968323 33.72983932495 35.21356964111
36.5150718689 37.62152862549 38.5569190979 39.28720092773 39.82654953003
40.31280899048 40.90967941284 41.47861862183 41.89728927612 42.2950592041
42.78055953979 43.60068893433 44.9208984375 46.65254974365 48.49826812744
50,59463882446 52,99522018433 55,56093978882 58,32080078125 60.80223083496
62.56832885742 64.014503479 65.43444824219 66.78220367432 68.09535217285
68.97274017334 68.97624969482 68.60253143311 68.30709075928 68.05406951904
67.9068069458 67.8888168335 68.01737213135 68.12545776367 68.1916885376
68.18270874023 67.97769927979 67.6647567749 67.20126342773 66.62329864502
66.08737945557 65.59246826172 65.11918640137 64.85862731934 64.98309326172
65.33293151855 65.76035308838 66.27356719971 66.87210845947 67.52227783203
68.20626831055 68.83968353271 69.3279800415 69.70198822021 69.96533966064
70.10106658936 70.08870697021 69.90904998779 69.55924987793 68.99266815186
68.19061279297 67.21649932861 66.05573272705 65.1558303833 65.00785827637
65.04678344727 64.77160644531 64.30097961426 63.63814926147 62.82564926147
```

```
61.8858795166 61.30001068115 61.58464050293 62.16875076294 62.54375076294
62.77346038818 62.77429962158 62.62971115112 62.34611129761 61.92353057861
61.42992019653 60.63304901123 59.47089004517 58.23796081543 56.96086120605
55.23358917236 52.76900863647 50.00764083862 47.83140182495 45.5433807373
42,20030975342 38,18087005615 33,36735153198 28,51453018188 24,43992996216 18
2.418610095978 -2.43870902061 -4.03243398666 -4.7544708252 -5.25319719315
-6.30012989044 -7.75347995758 -9.54375267029 -10.7297401428 -11.6873598099
-12.3112697601 -12.3327503204 -11.6513700485 -10.2098197937 -8.59675884247
-7.59692621231 - 8.04250240326 - 9.09285354614 - 10.0041799545 - 10.72356987
-11.0188903809 -11.0317401886 -10.8544597626 -10.5076398849 -10.0531797409
-9.39789581299 -8.3925075531 -7.32147884369 -6.51848983765 -5.89715003967
-5.49068498611 -5.20437479019 -4.88290786743 -4.74230194092 -5.05853223801
-5.4860701561 -5.44886398315 -5.08994007111 -4.43396615982 -3.43014001846
-2.18164896965 -.404027998447 2.527904987335 4.912553787231 5.48956823349
6.955524921417 10.23952007294 18.43827056885 30.82033920288 56.0987701416
75.98233032227 92.01013183594 95.41636657715 96.63784790039 96.12509155273
93.88249969482 89.39392852783 85.40277862549 78.82237243652 77.26849365234
77.36057281494 78.16027832031 78.50930786133 78.30683135986 77.60079193115
76.00834655762 72.80433654785 68.82969665527 64.87869262695 61.26541900635
58.6452293396 56.59244918823 54.52841186523 52.54598999023 50.72484970093
49.08443069458 47.6199798584 46.37121963501 45.35050964355 44.57844161987
44.07181930542 43.84836959839 43.93685913086 44.31523895264 44.97721862793
46.01792907715 47.55617904663 49.38388824463 51.29782104492 53.23896026611
55,1151008606 56,91859054565 58.59000015259 60.14691925049 61.57585906982
62.86214828491 64.00492858887 65.04123687744 66.00420379639 66.90012359619
67.7367477417 68.5240020752 69.27675628662 69.99890899658 70.7007598877
71.38432312012 72.05516052246 72.71473693848 73.36615753174 74.01053619385
74.64987945557 75.28488922119 75.91683959961 76.54615783691 77.17359924316
77.7993927002 78.42395019531 79.04746246338 79.67021942139 80.2924118042
80.91428375244 81.53603363037 82.15791320801 82.78012084961 83.40294647217
84.02657318115 84.6512298584 85.27709197998 85.90437316895 86.53317260742
87.1636505127 87.79582977295 88.4298324585 89.06561279297 89.70320129395
90.34253692627 90.98356628418 91.62615966797 92.2702331543 92.9156036377
93.56211090088 94.20953369141 94.85762023926 95.50614929199 96.15480804443
96.8032989502 97.45124816895 98.09832000732 98.74410247803 99.38820648193
100.0301971436 100.6697998047 101.3063964844 101.9396972656 102.5696029663
103.1955032349 103.8135986328 104.4271011353
599.9074707031 594.6151733398 589.3242797852 584.0435791016 578.7686767578
573.4985961914 568.2318725586 562.9672241211 557.7025756836 552.4357299805
547.1646728516 541.8864135742 536.5999755859 531.3024291992 525.9943847656
520.6735839844 515.3430786133 510.0018005371 504.6547851562 499.3027038574
493.9527893066 488.6075134277 483.2763061523 477.9632873535 472.6799926758
467.4324951172 462.2344055176 457.0942077637 452.0274047852 447.0343017578
442.1706848145 437.4755859375 432.9742126465 428.6713867188 424.617401123
420.8113098145 417.3497009277 414.2488098145 411.6318054199 409.4708862305
408.0191040039 407.2620849609 407.5365905762 408.7085876465 411.2464904785
```

```
415.0979919434 419.9071960449 426.104095459 430.8349914551 430.7702026367
429.7997131348 430.6267089844 431.6672973633 432.3629150391 432.3909912109
434.1600036621 431.9696960449 421.0867004395 404.8298034668 384.745300293
363.4894104004 344.2289123535 328.1310119629 317.2690124512 309.740814209
303.4436950684 299.0491027832 296.4059143066 294.7695922852 292.9092102051
291.2922058105 289.7685852051 288.4695129395 287.462890625 286.6184082031
285.8503112793 284.9935913086 283.8439941406 282.4088134766 280.8362121582
278.4970092773 274.8994140625 270.162689209 264.3601989746 256.628112793
248.1085968018 231.7713928223 201.6683959961 161.7725067139 111.4360961914
64.27616882324 25.86532020569 -1.85403704643 -19.301399231 -29.4311008453
-38.7958106995 -45.1942596436 -48.1648902893 -48.4221191406 -46.1687698364
-42.1546096802 -36.6613502502 -30.6993999481 -24.9649200439 -19.61536026
-15.2234401703 -11.6786699295 -9.29128646851 -7.78645420074 -6.70109176636
-5.99370288849 -5.40657997131 -4.89672517776 -4.39000797272 -3.83864402771
-3.21272492409 -2.47628593445 -1.63688802719 -0.57871901989 .7286530137062
2.484402894974 5.321874141693 7.865276813507 8.425946235657 8.803590774536
10.40834999084 12.57071971893 15.13613986969 18.07484054565 21.27895927429
24.47396087646 27.40732002258 29.93758964539 31.87659072876 33.46252059937
34.8844909668 36.08990097046 37.10203170776 37.92559814453 38.56140136719
39.1752204895 39.97507095337 40.64107131958 40.9986000061 41.20330047607
41.44147872925 41.83234024048 42.23746109009 43.10010910034 44.63293075562
46.64218902588 49.01308822632 51.57688903809 54.14101028442 56.56438064575
58.68635940552 60.54811096191 62.22513961792 63.74634170532 65.35501861572
66.41291809082 66.21790313721 65.60962677002 65.28743743896 65.05621337891
64.93020629883 64.92687988281 65.06253051758 65.32353973389 65.67244720459
65.83686828613 65.56539916992 65.04264068604 64.45713806152 63.86703109741
63.34410095215 62.88703918457 62.51155853271 62.26272964478 62.16080856323
62.20251083374 62.32040023804 62.58890151978 63.02799987793 63.57558822632
64.27326202393 64.96688842773 65.53791046143 66.02667236328 66.36563873291
66.5482711792 66.549949646 66.36144256592 65.99707794189 65.46846008301
64.79960632324 64.10904693604 63.50049972534 63.05268096924 62.84590148926
62.57378005981 62.03813934326 61.24993133545 60.2845993042 59.21575164795
57.90386962891 57.08068847656 57.57318878174 58.46641159058 58.98881149292
59.34255981445 59.4130897522 59.25260162354 58.88869857788 58.23514938354
57.3731803894 56.10354995728 54.4280090332 52.46995925903 50.6283493042
48.6372795105 45.95021057129 43.21485137939 40.56167984009 37.865650177
35.38048934937 32.47050857544 28.45660972595 26 22 14 -1.59879899025 -3.51584506035
-4.70281791687 -5.64784383774 -6.51753520966 -7.69459915161 -9.21907329559
-11.3438901901 -13.1582899094 -14.4018201828 -14.9168796539 -14.6272497177
-13.6583099365 -12.5754699707 -11.6109695435 -11.0644302368 -11.172129631
-11.705160141 -12.4732999802 -13.1695995331 -13.380490303 -13.3128900528
-13.1075401306 -12.6497001648 -11.9514398575 -11.0533504486 -10.012260437
-9.0624666214 -8.3677854538 -7.89074993134 -7.57687520981 -7.36889076233
-7.25169706345 -7.25404596329 -7.42706012726 -7.67511796951 -7.74577999115
-7.5543551445 -6.95183801651 -5.95934200287 -4.67556905746 -3.21172595024
-1.32657897472 -4.8709001e-02 .3299480080605 1.705760955811 5.310783863068
```

```
10.9370803833 19.36490058899 31.75429916382 54.61978912354 75.11695098877
86.68605804443 89.99430084229 91.42746734619 92.53508758545 88.69631958008
85.56886291504 77.94518280029 77.36456298828 77.1656036377 77.53024291992
78.2544631958 78.55621337891 77.76251983643 75.91442108154 72.19915771484
68.00406646729 64.70918273926 61.64907836914 58.98147964478 56.63660812378
54,36009979248 52,3399810791 50,48215103149 48,84930038452 47,37316894531
46.12892913818 45.11656188965 44.35879135132 43.84022140503 43.59053039551
43.62981033325 43.92671966553 44.41024017334 45.27210998535 46.74171066284
48.51388168335 50.3235206604 52.17588043213 53.9873008728 55.75548171997
57,43880081177 59,03359985352 60,52843093872 61,88175964355 63,06262969971
64.12030792236 65.09578704834 65.99285125732 66.82131958008 67.59364318848
68.33345794678 69.04319763184 69.73502349854 70.4104385376 71.07456207275
71,72881317139 72,37536621094 73,01560974121 73,65075683594 74,28191375732
74.90985870361 75.53533935547 76.15883636475 76.78086090088 77.40162658691
78.02152252197 78.64070129395 79.25946044922 79.87795257568 80.49645233154
81.11514282227 81.73425292969 82.35399627686 82.97463989258 83.59632873535
84.21926879883 84.84362030029 85.46949768066 86.09703063965 86.7262802124
87.35729217529 87.99006652832 88.62461853027 89.2608795166 89.89877319336
90.53817749023 91.17900085449 91.82108306885 92.46423339844 93.10822296143
93.75285339355 94.39782714844 95.04290008545 95.68771362305 96.33193206787
96.97519683838 97.61711883545 98.25731658936 98.89533996582 99.53082275391
100.1632995605 100.7925033569 101.4180984497 102.0391998291 102.6564025879
103.2683029175
599.3952026367 594.0723266602 588.7520751953 583.4403076172 578.1328125
572.8292236328 567.5291748047 562.232421875 556.9379882812 551.6445922852
546.3511962891 541.0557250977 535.7581787109 530.4567260742 525.1530151367
519.8463134766 514.5401000977 509.2351989746 503.9375 498.6494140625 493.378692627
488.1297912598 482.9125976562 477.7331848145 472.6030883789 467.5303039551
462.5280151367 457.6064147949 452.779510498 448.0538024902 443.4707946777
439.0658874512 434.849395752 430.8291015625 427.033996582 423.4750061035
420.2145080566 417.2791137695 414.750213623 412.6359863281 411.124786377
410.2630004883 410.3053894043 411.287689209 413.4195861816 416.7202148438
421.2135925293 427.1817016602 431.6315917969 431.0934143066 430.1214904785
432.9509887695 435.5524902344 434.7674865723 432.3359985352 430.6228942871
425.7532043457 414.0801086426 398.6264038086 382.354309082 365.2463989258
348.570098877 333.6773071289 322.3174133301 313.6459960938 307.1418151855
302.563293457 299.353302002 297.2063903809 295.4361877441 294.0284118652
292.6600952148 291.4934997559 290.6279907227 289.8992919922 289.1866149902
288.5132141113 287.7113952637 286.7264099121 285.4122924805 283.4411010742
280.5591125488 276.7521972656 272.1729125977 265.842590332 257.8399963379
243.6472930908 219.2628936768 182.4272003174 130.0391998291 78.75617980957
38.18824005127 5.22517490387 -15.7302103043 -29.6159896851 -40.7265090942
-48.0177688599 -51.6414718628 -51.9818611145 -49.5039787292 -44.8222694397
-38.39012146 -31.3594799042 -24.5925598145 -18.4125900269 -13.80148983 -10.3051099777
-8.06627845764 -6.84780788422 -6.02415418625 -5.51481723785 -5.11504077911
-4.77059221268 -4.41053199768 -4.02493190765 -3.59003901482 -3.07388901711
```

```
-2.429666996 -1.64874303341 -.720282018185 .3536989986897 1.569285035133
2.94082903862 4.50655412674 6.266380786896 8.273855209351 10.50174999237
12.95493030548 15.67008972168 18.70083999634 21.83180999756 24.80913925171
27.49667930603 29.69285011292 31.5333404541 33.12181854248 34.47916030884
35.62606048584 36.60813903809 37.48651885986 38.39371109009 39.52104187012
40.37746047974 40.52238845825 40.38431930542 40.34413146973 40.36365127563
40.48229980469 40.97534942627 42.08316040039 43.66246032715 45.47660064697
47.57749176025 50.04029083252 52.56808853149 54.80419921875 56.82851028442
58.59848022461 60.14049911499 61.5756187439 62.46702957153 62.37145996094
61.94549942017 61.80839920044 61.75841140747 61.69763946533 61.67055892944
61.6671295166\ 62.01139068604\ 63.12586975098\ 63.90188980103\ 63.23923873901
62,15264892578 61,50395965576 61,02688980103 60,59862136841 60,23122024536
59.92432022095 59.64823150635 59.40272140503 59.1962890625 59.02194976807
59.02540969849 59.23310089111 59.62042999268 60.29893112183 61.05731964111
61,77796936035 62.44807052612 62.88975143433 63.12324905396 63.12900161743
62.93264007568 62.56845092773 62.08967971802 61.53076934814 61.05442047119
60.76184082031 60.62916946411 60.80701065063 60.67507171631 59.71839904785
58.44358062744 57.24493026733 56.09236907959 54.96802139282 54.33221817017
54.66263961792 55.35250091553 55.86851882935 56.21815109253 56.26168060303
56.03771972656 55.53747940063 54.69866943359 53.58034896851 52.03134918213
50.0475692749 47.35678863525 43.51306915283 40.14376831055 38.92412185669
38.26002120972 36.79095840454 34.666431427 31.51576042175 27.8580493927
23.60157966614 18.64026069641 13 8 -2.3123281002 -3.28512597084 -5.50441122055
-6.41974592209 -7.6684718132 -9.19875335693 -11.0525798798 -13.2689800262
-15.5091495514 -17.1555404663 -17.6585502625 -17.1691093445 -16.2450504303
-15.3338499069 -14.667599678 -14.2694702148 -14.3085002899 -14.5809698105
-15.0735502243 -15.574549675 -15.7285003662 -15.6594800949 -15.4434099197
-14.9314603806 -14.0779399872 -12.9741697311 -11.6150999069 -10.5112600327
-10.0959100723 -9.95433807373 -9.75671577454 -9.60443210602 -9.54174041748
-9.53860092163 -9.63624095917 -9.76003265381 -9.82176303864 -9.67290210724
-9.11118793488 -8.09907245636 -6.59524822235 -4.89972400665 -2.94916701317
-1.628221035 -1.921620965 -1.4552090168 1.864135026932 7.636259078979 12.2004404068
20,1239490509 33.469581604 56.82500076294 72.77861022949 81.50213623047
85.14624786377 84.83261108398 81.87473297119 78.53085327148 72.58560943604
73.38659667969 73.6954574585 74.06793212891 74.47898101807 74.37777709961
73.0793762207 70.87233734131 67.62497711182 64.42783355713 62.74483108521
61.03475952148 58.36883163452 55.64826965332 53.4211807251 51.53226089478
49.83459091187 48.32384109497 46.96197891235 45.787940979 44.81636810303
44.07337188721 43.57950973511 43.33576965332 43.35633087158 43.61600112915
44.09315872192 44.91133117676 46.2054901123 47.77954864502 49.45206069946
51.19190979004 52.92742919922 54.65258026123 56.32381057739 57.93291854858
59.45367050171 60.84616088867 62.07761001587 63.18021011353 64.17012786865
65.06800842285\ 65.88683319092\ 66.64212799072\ 67.36724853516\ 68.06558227539
68.74931335449 69.41924285889 70.07948303223 70.73081207275 71.37500762939
72.0129699707 72.6459274292 73.27464294434 73.90010070801 74.52284240723
75.14362335205 75.76271820068 76.38066864014 76.99765777588 77.61402893066
```

```
78.22998046875 78.84575653076 79.46154785156 80.07760620117 80.69412231445
81.31134033203 81.92942047119 82.54859924316 83.16900634766 83.79083251953
84.41416168213 85.03912353516 85.66575622559 86.29414367676 86.92421722412
87.55603027344 88.18948364258 88.8245010376 89.46099853516 90.09883880615
90.73783874512 91.37785339355 92.01864624023 92.6600112915 93.30165100098
93.94329833984 94.58463287354 95.22528839111 95.86492919922 96.50315093994
97.13955688477 97.77375030518 98.40532684326 99.03385162354 99.65897369385
100.2805023193 100.8979034424 101.5074005127 102.1118011475
598.8513183594 593.5095825195 588.1663818359 582.8261108398 577.4882202148
572.1533813477 566.8223266602 561.4954833984 556.1730957031 550.8546142578
545.5399780273 540.2280273438 534.9199829102 529.6143188477 524.3146972656
519.0200805664 513,7368164062 508.4649963379 503.2132873535 497.9838867188
492.7872924805 487.6275024414 482.516998291 477.4614868164 472.4750061035
467.5649108887 462.7467041016 458.0293884277 453.4299926758 448.9560852051
444.6372070312 440.4966125488 436.5398864746 432.7690124512 429.2052001953
425.850189209 422.749786377 419.9041137695 417.3930969238 415.1895141602
413.4760131836 412.2214050293 411.7113952637 411.9324035645 413.1416015625
415.0956115723 418.2331848145 422.7590026855 425.7730102539 424.5360107422
422.7911987305 426.4111022949 429.5710144043 426.7944030762 421.8528137207
416.6622009277 408.8926086426 396.6146850586 383.0144958496 372.0010070801
361.0548095703 348.7022094727 336.6405029297 325.9348144531 317.0891113281
310.9717102051 306.5871887207 302.9117126465 300.3680114746 298.5676879883
297.2309875488 295.9388122559 294.799987793 293.9086914062 293.2965087891
292.5981140137 292.0043029785 291.2590026855 290.2856140137 288.9366149902
287.0950012207 284.7542114258 281.7261047363 278.3717041016 273.2940979004
265.8068847656 253.4151000977 235.332901001 205.5048980713 154.4736022949
100.9563980103 56.44108963013 19.32024002075 -7.84937286377 -26.0468006134
-39.7528991699 -48.5579605103 -53.3088188171 -54.461730957 -52.2438392639
-47.3915596008 -40.308971405 -32.1528091431 -23.8849601746 -16.8328895569
-12.1891298294 -9.31910991669 -7.50181484222 -6.44616699219 -5.71380090714
-5.24515914917 -4.93741416931 -4.67126703262 -4.43847799301 -4.18597984314
-3.92477107048 -3.60993003845 -3.14749193192 -2.63060903549 -2.08819007874
-1.70199799538 -2.14662289619 -1.96292901039 .6060460209846 3.767842054367
6.179388999939 8.503119468689 10.87779045105 13.39634990692 16.24325942993
19.22777938843 22.12988090515 24.89492034912 27.35136985779 29.46899032593
31.25297927856 32.74322891235 34.04217910767 35.21857070923 36.37113952637
37.54296875 38.9310798645 39.95967102051 40.00128936768 39.64614868164
39.42676925659 39.25574111938 39.26903915405 39.5954208374 40.29108810425
41.33909988403 42.47076034546 44.0089302063 46.29164123535 48.77820968628
50,97053146362 52,9719581604 54,72060012817 56,16064071655 57,30936813354
58.00859069824 58.12297058105 58.0238494873 58.1626701355 58.31158065796
58.32202911377 58.33010101318 58.22903823853 58.55654907227 60.23305892944
61.50986099243\ 60.54286956787\ 59.08045959473\ 58.50981140137\ 58.17832946777
57.85774993896 57.59717941284 57.36479949951 57.10005950928 56.77838897705
56.41566085815 56.00442886353 55.67161178589 55.5044708252 55.68265151978
56.37712097168 57.34096908569 58.26972961426 59.07761001587 59.56726074219
```

```
59,78910827637 59,76906967163 59,54124832153 59,18471908569 58,75846099854
58.29793930054 57.95193099976 57.81901931763 57.85358047485 58.33848953247
58.40700912476 57.19395065308 55.60848999023 54.34844970703 53.29415130615
52.52452087402 52.15732955933 52.25304031372 52.63050842285 53.05472183228
53.34518051147 53.29537963867 52.91492843628 52.24625015259 51.2268409729
49.95569992065 48.21522903442 46.09114074707 43.04689025879 37.64477920532
33.28358840942 33.6205291748 34.92166137695 34.55712127686 32.85681915283
28.73016929626 23.82431983948 18.99465942383 13.81556987762 2.438400030136
.4451859891415 -2.65119791031 -3.85144901276 -5.50570297241 -7.73817300797
-9.34115219116 -11.0735998154 -12.8898801804 -15.1297397614 -17.5721492767
-19.7890605927 -20.1183300018 -19.6316604614 -18.9748897552 -18.2451190948
-17.7551994324 -17.4264698029 -17.4228897095 -17.5689201355 -17.8185691833
-18.0786304474 -18.1068096161 -17.9971809387 -17.7768993378 -17.2370491028
-16.3836708069 -15.2585697174 -13.6844797134 -12.4347896576 -12.1771602631
-12.2214603424 -12.0191402435 -11.8273296356 -11.7406702042 -11.6885204315
-11.7031497955 -11.7121601105 -11.7040100098 -11.5084295273 -10.9863901138
-10.0155496597 -8.38913154602 -6.51391220093 -4.20262289047 -2.56587505341
-3.00687599182 -3.03894996643 -6.4176999e-02 3.969786882401 6.837248802185
12.03003025055 20.49675941467 28.91988945007 45.00761032104 66.81743621826
71.62605285645 71.34671020508 69.58339691162 64.73011016846 64.58918762207
66.94117736816 67.95864105225 68.52496337891 68.65524291992 68.00846862793
66.15756988525 63.59988021851 60.69057846069 58.51842880249 58.53696060181
58.62379074097 56.50151824951 53.8505897522 51.98736953735 50.3787612915
48.91062164307 47.61473083496 46.41366958618 45.3717918396 44.46805953979
43.76903915405 43.30952072144 43.0873298645 43.10239028931 43.36507034302
43.88943099976 44.6964302063 45.8067817688 47.15359115601 48.66373062134
50.28327941895 51.93471908569 53.60451889038 55.24169158936 56.83666992188
58.35688018799 59.77838897705 61.07353973389 62.22581100464 63.22861099243
64.11102294922 64.91298675537 65.65624237061 66.37233734131 67.06461334229
67.74447631836 68.41271209717 69.07174682617 69.72295379639 70.36666870117
71.00440979004 71.63655853271 72.2643737793 72.88844299316 73.50964355469
74.12856292725 74.74571990967 75.36157226562 75.97646331787 76.5906829834
77.20449066162 77.81812286377 78.43180847168 79.045753479 79.66018676758
80.27530670166 80.89131164551 81.5083770752 82.1266784668 82.74635314941
83.36752319336 83.99025726318 84.61463165283 85.24067687988 85.86839294434
86.49772644043 87.12864685059 87.76107788086 88.39491271973 89.0299911499
89,66618347168 90.30326843262 90.94107055664 91.57936096191 92.21785736084
92.85626983643 93.49429321289 94.1315536499 94.76773071289 95.40241241455
96.03521728516 96.66571807861 97.2935333252 97.91822052002 98.53943634033
99.15696716309 99.76992034912 100.3787994385 100.9822006226
598.3043212891 592.9434204102 587.5770874023 582.2094726562 576.8430786133
571.4788818359 566.1182861328 560.762878418 555.4135742188 550.0709228516
544.7354736328 539.4069824219 534.0875244141 528.7767944336 523.4786987305
518.1942138672 512.9293823242 507.686706543 502.4749145508 497.2980957031
492.1669921875 487.087890625 482.0729980469 477.1304016113 472.2738952637
467.5130004883 462.862701416 458.3338012695 453.9426879883 449.7030944824
```

```
445.6268920898 441.7280883789 438.0029907227 434.4509887695 431.0776977539
427.8877868652 424.8861083984 422.0728149414 419.4684143066 417.0667114258
414.9320983887 413.0657043457 411.5809936523 410.4837036133 409.887298584
409.736114502 410.8320922852 413.7673034668 415.129486084 411.7448120117
407.1982116699 405.4717102051 403.9942016602 400.6091918945 396.3012084961
392.6051940918 386.765411377 375.4410095215 364.3588867188 357.9284973145
352.2676086426 344.2391967773 335.2969970703 326.5957946777 318.9000854492
313.5198059082 309.4429931641 306.3005065918 304.1695861816 302.566986084
301.2943115234 300.0806884766 298.878692627 297.8008117676 297.0645141602
296.4431152344 295.8410949707 294.8399047852 293.5433959961 292.0960083008
290.3703918457 288.2532958984 285.6636047363 282.4975891113 278.0989990234
272.3761901855 263.7239074707 251.0252990723 227.5487976074 185.8283996582
135.8513031006 83.43743133545 35.94705963135 3.640008926392 -18.790309906
-35.0849609375 -45.8892211914 -52.7179908752 -55.5235710144 -54.3911895752
-49.9092597961 -42.685459137 -33.4159317017 -22.5761604309 -13.5767402649
-10.1315603256 -9.09263134003 -7.89631986618 -6.90776395798 -6.02880811691
-5.36714506149 -4.97153806686 -4.69571399689 -4.51223087311 -4.37516212463
-4.23901081085 -4.09285783768 -3.82516288757 -3.51508998871 -3.18798089027
-3.04980611801 -3.30339598656 -2.84052801132 -.743497014046 2.026108026505
4.441693782806 6.713621139526 9.023690223694 11.41627025604 13.95761013031
16.66128921509 19.50828933716 22.37849998474 25.08422088623 27.47126960754
29.3446598053 30.89159965515 32.29954910278 33.6245803833 34.94816970825
36.25775146484 37.60404968262 38.62070846558 38.98522949219 38.91651916504
38.61289978027 38.2804107666 38.1676902771 38.28747177124 38.72459030151
39.40365982056 40.26749038696 41.52101898193 43.34352111816 45.40394973755
47.32791137695 49.13368988037 50.76371002197 52.11598968506 53.13541030884
53.83615112305 54.14611053467 54.32746124268 54.57698059082 54.7758102417
54.88906097412 54.98014068604 55.04763031006 55.45655059814 56.65201187134
57.5186882019 56.96936035156 56.0209197998 55.55744171143 55.30144119263
55,1082611084 54,95998001099 54,84132003784 54,64971923828 54,34904098511
53.92293167114 53.32302093506 52.61886978149 51.75914001465 51.44863128662
52.51216125488 54.03400039673 55.17227935791 56.03232955933 56.47566986084
56.5975189209 56.47776031494 56.17039871216 55.76924133301 55.33504104614
54.92150878906 54.62253189087 54.51039886475 54.53870010376 54.80350112915
54.71772003174 53.75933837891 52.50183105469 51.41164016724 50.54803085327
49.98910903931 49.70927047729 49.78067016602 50.06813049316 50.54481887817
50.86304855347 50.59860992432 49.96210098267 49.11882019043 47.99493026733
46.60446929932 44.83269882202 42.66131973267 39.73281097412 35.49448013306
32.35966873169 32.58953094482 33.44171905518 32.34558868408 29.58527946472
25.18877029419 19.99394989014 14.68023014069 2.438400030136 -1.98720097542
-6.89046621323 -8.5576915741 -8.98812961578 -9.99074840546 -10.9938497543
-12.0209999084 - 13.3740100861 - 15.0497903824 - 17.0301895142 - 19.1090106964
-20.6909008026 -21.2462291718 -21.2737808228 -21.2914009094 -21.1581192017
-20.7757701874 -20.4106292725 -20.418970108 -20.5197601318 -20.6407699585
-20.7324008942 -20.6007194519 -20.4057998657 -20.1440105438 -19.6259708405
-18.9616298676 -18.0695209503 -16.7886600494 -15.725230217 -15.2073802948
```

```
-14.8635902405 -14.4456501007 -14.0753803253 -13.8418798447 -13.6788597107
-13.5828504562 -13.5002098083 -13.4322004318 -13.2372703552 -12.76101017
-11.8803100586 -10.4559297562 -8.74772167206 -6.77696418762 -5.29502820969
-5.08075094223 -4.66273880005 -2.57646894455 -.327374011278 1.320999979973
4.710463047028 12.59076023102 17.90973091125 25.50790977478 28.57991027832
44.41804122925 53.35087966919 53.12115097046 50.12940979004 54.37847900391
58.21239089966 60.38692092896 61.51538848877 61.80583953857 61.05163955688
59.00830078125 56.06322860718 52.05165100098 49.42596817017 50.78004837036
52.71458816528 52.36455917358 51.11167907715 49.95264053345 48.80611038208
47.70788955688 46.66717910767 45.69915008545 44.82543945312 44.06451034546
43.4591217041 43.05200958252 42.85263061523 42.88092041016 43.14760971069
43.6643409729 44.41328811646 45.4061088562 46.59532928467 47.95951080322
49.45463180542 51.00807952881 52.60084915161 54.18598937988 55.75009155273
57.26222991943 58.71463012695 60.09455108643 61.31705856323 62.28572845459
63.11030960083 63.89031982422 64.6270980835 65.34204864502 66.03639221191
66.71868896484 67.38932037354 68.05116271973 68.70461273193 69.35051727295
69.98972320557 70.62294769287 71.25109863281 71.87515258789 72.49577331543
73.11389923096 73.72992706299 74.34455871582 74.95805358887 75.57083892822
76.18314361572 76.79525756836 77.40738677979 78.01978302002 78.63262176514
79.24614715576 79.860496521 80.47590637207 81.0924911499 81.71042633057
82.32977294922 82.95066070557 83.57308197021 84.1971282959 84.82274627686
85.44994354248 86.07861328125 86.70871734619 87.3401184082 87.97268676758
88.60624694824 89.24066162109 89.87568664551 90.51110076904 91.1466217041
91.78198242188 92.41686248779 93.0509185791 93.68379211426 94.31507873535
94.94442749023 95.57138824463 96.1955871582 96.81659698486 97.43406677246
98.04778289795 98.65731048584 99.25869750977 99.85478210449
597.7631225586 592.379699707 586.9921264648 581.6002807617 576.2072753906
570.8151855469 565.426574707 560.0437011719 554.6685180664 549.301574707
543.9453735352 538.599609375 533.2678222656 527.9495239258 522.6508178711
517.371887207 512.1215820312 506.9017944336 501.7233886719 496.5903015137
491.5158996582 486.5054931641 481.5744934082 476.7297973633 471.9883117676
467,3583068848 462.8576049805 458.4959106445 454.2914123535 450.2620849609
446.4034118652 442.7211914062 439.2031860352 435.8489990234 432.6448974609
429.6018066406 426.6798095703 423.8808898926 421.1622009277 418.5239868164
415.9295959473 413.3678894043 410.8301086426 408.287902832 405.7833862305
403.3758850098 401.2720947266 400.9769897461 399.7750854492 394.6929931641
388.4093017578 381.8745117188 375.8870849609 372.1850891113 369.440612793
368.1864929199 365.5574035645 356.4852905273 347.9312133789 345.2185974121
343.4368896484 339.0367126465 333.1924133301 326.5795898438 320.2576904297
315.8815917969 312.800994873 310.762512207 309.2650146484 307.7988891602
306.3475952148 305.4742126465 304.7011108398 303.625 302.8788146973 301.9959106445
300.9495849609 299.1184997559 297.140411377 295.3721923828 293.5282897949
291.4047851562 288.7366943359 285.5281066895 281.6666870117 277.7239074707
271.8887939453 263.4885864258 247.1159973145 217.1970062256 175.8901977539
116.4350967407 58.88454055786 20.99081039429 -5.84830188751 -26.3538894653
-40.2732200623 -50.0727500916 -55.2455787659 -55.7123908997 -52.2017402649
```

```
-45.3522415161 -35.9474906921 -23.450750351 -13.0276203156 -10.4366502762
-10.5624904633 -9.30945491791 -8.08631515503 -6.81462621689 -5.71903181076
-5.07462596893 -4.66264915466 -4.57508277893 -4.5457701683 -4.51978683472
-4.48410987854 -4.36461400986 -4.23572301865 -4.0540728569 -3.79109501839
-3.29522609711 -2.33773589134 -.915807008743 .9442009925842 3.022811889648
5.195968151093 7.460928916931 9.766501426697 12.02542972565 14.43603038788
17.14179039001 19.96606063843 22.74711036682 25.25402069092 27.17614936829
28,78693962097 30.33529090881 31.81311035156 33.29011154175 34.65689849854
35.86697006226 36.81832122803 37.55852890015 37.90935897827 37.69522857666
37.3260307312 37.15402984619 37.14754867554 37.36026000977 37.81224060059
38.52408981323 39.54034042358 40.84669113159 42.35108947754 43.87255096436
45.3787689209 46.81972885132 48.06927108765 49.03456878662 49.77407073975
50.30236053467 50.69532012939 50.99737167358 51.23167037964 51.46097946167
51.69221115112 51.97761917114 52.34490966797 52.80702972412 53.12919998169
53.0757598877 52.84836959839 52.62247085571 52.43975067139 52.34278869629
52,29122161865 52,28493881226 52,21849060059 52,04331970215 51,62604904175
50,898021698 49,94812011719 48.55373001099 47.88988876343 49.28248977661
51.20806884766 52.37445831299 53.12791061401 53.41402053833 53.34894180298
53 1047706604 52 70248031616 52 26243972778 51 81377029419 51 41696929932
51.10786056519 50.92301177979 50.8108291626 50.74132156372 50.51287841797
49.95845031738 49.23310089111 48.46421051025 47.80842971802 47.38687896729
47.1859703064 47.25065994263 47.50133132935 48.01655960083 48.32373809814
47.86811065674 47.03010177612 46.10150909424 44.92630004883 43.49666976929
41.76885986328 39.65422821045 37.37852096558 35.05572128296 33.33781051636
32.91928863525 32.31298065186 29.70801925659 25.91470909119 21.54165077209
16.38740921021 11.30570983887 -2.25132989883 -8.97442817688 -15.2917604446
-16.5159492493 -15.8232097626 -16.1001491547 -16.4314899445 -16.862859726
-17.5642700195 -18.3730602264 -19.3697395325 -20.4033603668 -21.3113594055
-22.0445404053 -22.6135692596 -23.3383998871 -23.7841491699 -23.5190696716
-23.1198806763 -23.2003002167 -23.3723201752 -23.5161991119 -23.5225200653
-23.2074108124 -22.7409992218 -22.237909317 -21.835729599 -21.6513404846
-21.3283596039 -20.5368499756 -19.541229248 -18.5615901947 -17.6802806854
-16.9123401642 -16.299030304 -15.8547096252 -15.5188102722 -15.3120698929
-15.1530599594 -15.0283002853 -14.829750061 -14.3916196823 -13.6840600967
-12.6149702072 -11.2735204697 -9.78723716736 -8.36014175415 -7.24763822556
-6.33068990707 -5.16200494766 -4.02107095718 -2.22899198532 .4212299883366
3.978588104248 8.926263809204 15.04162025452 21.37434959412 21.76137924194
29.54211044312 31.12435913086 36.29001998901 43.83882904053 48.76850128174
51 97534942627 53.7738609314 54.48711013794 53.88879013062 52.01322937012
49,08803939819 44.33834075928 41.09243011475 43.09988021851 46.27310180664
47.47317123413 47.82894134521 47.60567092896 47.00035858154 46.33631134033
45.59648132324 44.89002990723 44.22026824951 43.62636947632 43.14125061035
42.79885864258 42.6340713501 42.68402099609 42.94902038574 43.43693161011
44.12673950195 45.01726150513 46.08610916138 47.32527923584 48.69729995728
50.14371871948 51.6488494873 53.16537857056 54.68449020386 56.1724281311
57.62303924561 59.05327987671 60.32173156738 61.26158905029 62.04735946655
```

```
62.82641983032 63.56639099121 64.28713989258 64.98966217041 65.67793273926
66.35489654541 67.02168273926 67.67980957031 68.32933044434 68.97158050537
69.60691833496 70.2366027832 70.8614730835 71.48248291016 72.10056304932
72.71627807617 73.3303604126 73.94316864014 74.55515289307 75.1665725708
75.77773284912 76.38887023926 77.00019836426 77.61195373535 78.22431182861
78.83748626709 79.45163726807 80.06690979004 80.6834564209 81.30135345459
81.92069244385 82.54151916504 83.16385650635 83.78769683838 84.41298675537
85.03970336914 85.66771697998 86.29694366455 86.92722320557 87.55841064453
88.19033813477 88.82277679443 89.45548248291 90.08821868896 90.720703125
91.35262298584 91.98361206055 92.61334228516 93.24138641357 93.86741638184
94.49098205566 95.11170959473 95.72917938232 96.34303283691 96.95304870605
97.55834197998 98.15950012207 98.75496673584
597.2208862305 591.8289794922 586.4235229492 581.007019043 575.5885009766
570.1697998047 564.7540283203 559.3441772461 553.9428710938 548.5518798828
543.173828125 537.8095092773 532.4625854492 527.1342773438 521.8302001953
516.5527954102 511.3102111816 506.1064147949 500.9520874023 495.8534851074
490.8232116699 485.8691101074 481.0060119629 476.2434082031 471.5974121094
467.0788879395 462,7049865723 458.4873962402 454.4443969727 450.5968017578
446.9291992188 443.4366149902 440.107208252 436.9382019043 433.903503418
430.9988098145 428.1654052734 425.3859863281 422.5772094727 419.7112121582
416.6864013672 413.467010498 409.9591064453 406.1445922852 401.8985900879
397.3711853027 391.6221923828 383.6683959961 376.5006103516 373.3688049316
370.6989135742 365.6727905273 360.7239074707 357.1005859375 354.8352050781
353.396697998 351.2939147949 345.8015136719 340.891998291 339.5120849609
338.9563903809 337.417388916 334.1563110352 327.5985107422 321.207611084
318.4263000488 317.3319091797 316.9931030273 316.5694885254 314.4855957031
312.3308105469 312.4443969727 312.8653869629 312.2940979004 311.6235961914
310.1465148926 307.8739929199 304.5495910645 301.2511901855 299.138885498
297.2294921875 294.4729003906 291.2698059082 288.2716064453 285.0380859375
281.4053955078 276.6592102051 270.2862854004 258.6737976074 237.6360931396
202.8780059814 148.7987060547 91.39924621582 47.44274902344 13.38239955902
-12.7622699738 -31.9706707001 -45.4140892029 -53.4840087891 -56.2415390015
-54,3355712891 -48,7472190857 -40,3234405518 -29,7123508453 -20,4720001221
-16.4143791199 -14.5221395493 -12.3144197464 -10.1924295425 -8.12240886688
-6.41430282593 -5.24414396286 -4.58627080917 -4.65885210037 -4.86721086502
-4.76636505127 -4.64660596848 -4.57665920258 -4.51042890549 -4.39782190323
-4.05378484726 -3.37141704559 -2.40543007851 -1.09537899494 .4526239931583
2.243113994598 4.251805782318 6.355223178864 8.498126983643 10.60247993469
12,79932022095 15,18008995056 17,68482971191 20,17651939392 22,49447059631
24.47750091553 26.25503921509 27.97685050964 29.66576004028 31.3478603363
32.83716964722 34.00873947144 34.96133041382 35.77603912354 36.2989616394
36.358959198 36.20235061646 36.09772109985 36.05541992188 36.12672042847
36.36870956421 36.84553909302 37.52716827393 38.44285964966 39.50986099243
40.67181015015 41.89469146729 43.09299087524 44.19250869751 45.09540176392
45.86714172363 46.51132965088 47.03324890137 47.43270874023 47.76292037964
48.11434936523 48.45309066772 48.72887039185 48.91955184937 49.11672973633
```

```
49.30904006958 49.39318084717 49.47998046875 49.54019165039 49.53715133667
49.53351974487 49.57220077515 49.69583129883 49.81967163086 49.91751098633
49.69287109375 48.84646987915 47.74716186523 46.63114929199 46.26058959961
47.48233032227 49.10356140137 50.01119995117 50.4291305542 50.3607711792
50.00804901123 49.58555984497 49.08797073364 48.59309005737 48.1176109314
47.70425033569 47.34106826782 47.01630020142 46.75836181641 46.66244888306
46.57051849365 46.2520904541 45.84362030029 45.35245895386 44.88541030884
44.60634994507 44.47990036011 44.54420089722 44.7343788147 45.06076049805
45.19522857666 44.79642105103 44.07075881958 43.18832015991 42.09378051758
40.76943969727 39.21876144409 37.37234115601 35.66603851318 34.24842834473
32.87306976318 31.60021972656 29.62993049622 26.51222038269 22.70121002197
18.20450973511 13.32594013214 8.390237808228 -5.88460206985 -14.2479295731
-21.1183204651 -22.9374008179 -22.2950496674 -21.6648693085 -21.0234794617
-20.8145294189 -20.8509807587 -21.1649398804 -21.6039600372 -22.1582698822
-22.8437309265 -23.5163192749 -24.2833995819 -25.1755409241 -25.7924804688
-25,7397708893 -25,5276508331 -25,7090091705 -26,0252799988 -26,4336605072
-26.5527992249 -25.9177703857 -24.9469203949 -23.8680801392 -23.3974208832
-24.4297790527 -25.3473091125 -24.5833892822 -23.1162490845 -21.7411308289
-20.4444999695 -19.3710308075 -18.5169696808 -17.800579071 -17.2354698181
-16.9121208191 -16.6954498291 -16.5214004517 -16.3416004181 -15.9883098602
-15.5111503601 -14.9167098999 -13.9867696762 -12.4515695572 -10.5713500977
-8.73504543304 -7.3710308075 -6.94203281403 -6.65481281281 -5.47730302811
-3.80910992622 -1.32727897167 2.258955955505 6.894456863403 11.31748008728
14.28295040131 17.69824981689 22.55080986023 28.64646911621 34.97188186646
40.2479095459 43.9995803833 46.44588851929 47.53615188599 47.34135055542
45.94364929199 43.6175994873 40.33152008057 38.21364974976 39.52375030518
42.02486038208 43.62366104126 44.69095993042 45.11391067505 45.06777954102
44.8307800293 44.44966888428 44.02613067627 43.58126068115 43.15863037109
42,7933807373 42.53271102905 42.41329956055 42.49100112915 42.75458908081
43.21055984497 43.83922958374 44.6342086792 45.59186935425 46.72045135498
47.97914886475 49.32337188721 50.73443984985 52.17715835571 53.63520050049
55.075050354 56.48648834229 57.85437011719 59.08258056641 60.06473922729
60,90946960449 61,71234893799 62,47315979004 63,20964813232 63,92370986938
64.62344360352 65.30944824219 65.98457336426 66.64922332764 67.30432891846
67.95076751709 68.58946228027 69.22148895264 69.84813690186 70.47026062012
71.08910369873 71.70517730713 72.31944274902 72.93216705322 73.54399108887
74.15509796143 74.76587677002 75.3765335083 75.98732757568 76.59844207764
77.21012115479 77.82250976562 78.4358291626 79.05017089844 79.66570281982
80.28249359131 80.90065002441 81.52017974854 82.14112854004 82.76345825195
83.38715362549 84.0121383667 84.63832092285 85.26558685303 85.89380645752
86.52282714844 87.15247344971 87.78251647949 88.41272735596 89.04286193848
89.67263793945 90.30174255371 90.9298324585 91.55657196045 92.18153381348
92.80438995361 93.42469787598 94.04209136963 94.65614318848 95.26651000977
95.87299346924 96.47515869141 97.06902313232 97.65728759766
596.7219238281 591.3029174805 585.8767089844 580.4392700195 574.9967041016
569.5521850586 564.1102294922 558.673828125 553.2465820312 547.8306884766
```

```
542.4296875 537.0446166992 531.6804199219 526.337890625 521.0247192383
515.7423706055 510.5014038086 505.304901123 500.1661071777 495.0898132324
490.091796875 485.1784973145 480.3678894043 475.6676025391 471.0974121094
466.6661071777 462.3940124512 458.2915039062 454.3797912598 450.6823120117
447.1754150391 443.8482971191 440.6817932129 437.6838989258 434.8002929688
432.0411071777 429.3004150391 426.5916137695 423.7365112305 420.7582092285
417.4023132324 413.7150878906 409.395111084 404.5693054199 398.8132019043
392.7125854492 384.084197998 369.7979125977 357.6131896973 356.9475097656
359.1578063965 357.3988952637 355.0509033203 352.2713012695 349.995513916
347.684387207 345.7575073242 343.1495056152 340.9896850586 339.6029968262
339.0274963379 339.5419921875 338.1293029785 331.7268066406 324.958404541
323.6346130371 324.1570129395 325.2153930664 325.1297912598 321.9388122559
319.5288085938 321.5150146484 324.5639038086 325.2395935059 324.3909912109
321.4509887695 317.4895019531 312.3711853027 307.4494934082 304.4085083008
301.3530883789 297.2904052734 293.2991943359 290.5653991699 288.0281982422
284.6763916016 280.4201965332 275.0938110352 265.5853881836 250.12550354
222.8529052734 177.6118927002 126.0291976929 79.33908081055 38.22576141357
4.648431777954 -20.7573890686 -38.749710083 -49.8673210144 -55.1260490417
-55.6235084534 -51.9395294189 -45.5740699768 -37.9338912964 -30.4816093445
-24.6399402618 -20.0018005371 -16.1903991699 -12.9304800034 -9.91635131836
-7.3464717865 -5.37007713318 -4.24699306488 -4.39258718491 -4.91508722305
-4.84122180939 -4.6395277977 -4.59449005127 -4.51096200943 -4.35750484467
-3.98832201958 -3.30057692528 -2.36357188225 -1.11745297909 0.337424993515
1.964401960373 3.778924942017 5.692968845367 7.675223827362 9.652746200562
11.65629959106 13.66444015503 15.68661022186 17.65862083435 19.64513969421
21.63599967957 23.60914993286 25.50881004333 27.33107948303 29.14878082275
30.73747062683 31.93810081482 32.89775848389 33.7691192627 34.42226028442
34.80236053467 34.97280883789 35.02172088623 35.01272964478 34.98601913452
35.0354385376 35.2504196167 35.61386108398 36.16479873657 36.86629867554
37.69984054565 38.62821960449 39.57217025757 40.50241088867 41.34297943115
42.12306976318 42.83374023438 43.45468902588 43.96078872681 44.40390014648
44.88288879395 45.28588104248 45.49966049194 45.61368179321 45.74496841431
45.90699005127 46.06293106079 46.27103042603 46.49055099487 46.66931915283
46.75717926025 46.85673904419 47.07738113403 47.31026077271 47.6177406311
47.58750915527 46.72719955444 45.72491073608 45.15655136108 45.12596893311
45.9666595459 46.97332000732 47.38640975952 47.40002822876 46.97484970093
46.33089828491 45.77075958252 45.20275115967 44.70119094849 44.24620819092
43.83945846558 43.46438980103 43.03841018677 42.71318817139 42.69046020508
42.7395401001 42.60102081299 42.40385818481 42.12068939209 41.84125900269
41.7014503479 41.64744949341 41.72562026978 41.83761978149 41.9334487915
41.89641952515 41.61067962646 41.0936088562 40.36510848999 39.43894958496
38.31407928467 37.06137084961 35.56705856323 34.16110992432 33.04996109009
31.60104942322 29.28074073792 26.28693962097 23.01687049866 19.1947593689
14.32085990906 9.340804100037 -3.02857804298 -11.3448896408 -20.5317497253
-27.1502990723 -29.1030406952 -28.6978397369 -27.472650528 -25.9239692688
-24.9004707336 -24.265920639 -24.0400505066 -24.1270294189 -24.3803405762
```

```
-24.8147201538 -25.3557605743 -26.0307102203 -26.8335494995 -27.4310894012
-27.5542602539 -27.5608100891 -27.9180698395 -28.3742809296 -29.0389194489
-29.2998600006 -28.401599884 -27.1390705109 -25.6896400452 -25.1084308624
-27.0723991394 -28.926279068 -28.0924091339 -26.310880661 -24.7762203217
-23.230140686 -21.9415607452 -20.8021392822 -19.6951694489 -18.8749294281
-18.4458198547 -18.2644405365 -18.0659103394 -17.8560390472 -17.5378894806
-17.1591396332 -16.8960990906 -16.2042503357 -14.5331201553 -12.4467201233
-10.2564697266 -8.7120847702 -8.78554821014 -9.14460086823 -8.36780261993
-6.97817611694 -4.59074783325 -1.65630996227 1.134340047836 4.062660217285
7.167458057404 11.09058952332 15.81177043915 21.41729927063 27.28260993958
32.52299880981 36.7096786499 39.6403503418 41.17177963257 41.46133041382
40.71730041504 39.41912841797 38.12984848022 37.41830062866 37.89072036743
39.10009002686 40.49906921387 41.81790161133 42.66091156006 43.11191177368
43.31407165527 43.28136825562 43.15174865723 42.9278717041 42.6798286438
42.43939971924 42.26721954346 42.20095825195 42.30870819092 42.57077026367
42.99338912964 43.56304168701 44.27297973633 45.13204956055 46.15726852417
47.30884933472 48.55075073242 49.86798095703 51.23065948486 52.61917114258
53.99599838257 55.33821105957 56.60705947876 57.77423095703 58.80572128296
59,73030090332 60.57648849487 61.36471939087 62.12147140503 62.85065078735
63.56372070312 64.26085662842 64.94526672363 65.61753845215 66.27879333496
66.93007659912\ 67.57263183594\ 68.20760345459\ 68.83657836914\ 69.46041870117
70.08059692383 70.69766998291 71.31268310547 71.92595672607 72.53814697266
73.14949798584 73.76039886475 74.37107086182 74.98177337646 75.59272003174
76.20411682129 76.81614685059 77.42900085449 78.04279327393 78.65765380859
79.27368164062 79.89095306396 80.50949859619 81.12933349609 81.75042724609
82.37277984619 82.99627685547 83.62085723877 84.24639892578 84.87277984619
85.49983978271 86.12738800049 86.75523376465 87.38311004639 88.01081085205
88.63803863525 89.26448822021 89.88981628418 90.51370239258 91.13572692871
91.75554656982 92.37272644043 92.98692321777 93.59767913818 94.20469665527
94.80773925781 95.40592193604 95.99987030029 96.58798217773
596,2236938477 590.8059082031 585.366027832 579.9055786133 574.4395141602
568.9702148438 563.5017700195 558.0388793945 552.5848999023 547.1431274414
541.7171020508 536.3088989258 530.9235229492 525.5629272461 520.2343139648
514.9412231445 509.6929931641 504.4952087402 499.3598022461 494.2943115234
489.3128967285 484.424987793 479.6467895508 474.9891052246 470.4697875977
466.1007080078 461.9005126953 457.8817138672 454.0690917969 450.4912109375
447,1207885742 443.9413146973 440.9323120117 438.0822143555 435.3566894531
432.753112793 430.1766967773 427.6046142578 424.8727111816 421.9431152344
418.563293457 414.6701049805 409.9867858887 404.4543151855 398.058013916
391.1083984375 381.6588134766 368.1409912109 357.2496948242 355.9945983887
358.5628967285 358.7319030762 357.7178955078 355.3534851074 352.8382873535
351.56640625 350.8395080566 348.5079956055 346.0999145508 344.7623901367
344.7343139648 346.8078918457 347.221496582 341.945098877 335.8772888184
334.2889099121 334.7033081055 335.2149963379 333.8042907715 328.5100097656
325.7225952148 332.0722961426 340.1290893555 342.8262939453 341.645690918
336.2572021484 329.5573120117 323.8245849609 318.1955871582 312.1787109375
```

```
305.8623046875 299.7355957031 294.6662902832 291.8225097656 289.8922119141
287.7428894043 284.7373046875 280.5538024902 272.8887939453 258.9952087402
236.0276947021 199.6461029053 155.5675964355 109.9113998413 64.86805725098
23.73411941528 -9.39222240448 -30.6347808838 -43.974899292 -52.2241783142
-55.7493209839 -54.6638412476 -50.5177383423 -44.8320808411 -38.1810913086
-31.9415798187 - 25.9437904358 - 20.8320808411 - 16.4103603363 - 12.3287601471
-8.63497257233 -5.25513076782 -3.11513590813 -3.25712299347 -4.15532016754
-4.4177031517 -4.46329879761 -4.46978378296 -4.37969493866 -4.1563949585
-3.72919511795 -3.0083630085 -2.07826089859 -.966111004353 .3504639863968
1.93810403347 3.687669038773 5.482433795929 7.31392621994 9.115278244019
10.85929012299 12.5224199295 14.06083011627 15.39704990387 16.91789054871
18.94356918335 21.12434959412 23.08950996399 24.92683982849 26.69043922424
28.25665092468 29.54954910278 30.65579032898 31.68754005432 32.57315063477
33.24599838257 33.7032585144 33.91407012939 33.95087814331 33.8599395752
33,73999023438 33,71345901489 33,77819061279 34,00590133667 34,37953186035
34.90789031982 35.55519104004 36.27502059937 37.04458999634 37.81277084351
38.58539962769 39.33818054199 40.04541015625 40.67752075195 41.25556945801
41.81140136719 42.27389907837 42.57387924194 42.7723197937 42.93257904053
43.10446929932 43.29550170898 43.52788925171 43.76375961304 43.96992111206
44.10596847534 44.23952102661 44.43915176392 44.64680099487 44.8510093689
44.7925491333 44.18037033081 43.51099014282 43.17261123657 43.1099281311
43.49591064453 43.84593963623 43.80701065063 43.49446868896 42.83438110352
42.05924987793 41.42007064819 40.85647964478 40.44911956787 40.12973022461
39.85005187988 39.59339904785 39.28926849365 39.05944061279 39.02587890625
39.06700897217 39.02574157715 38.95635986328 38.84671020508 38.73955154419
38.70581054688 38.71667098999 38.80345916748 38.86751937866 38.86111068726
38.77275848389 38.52807998657 38.14234161377 37.59426879883 36.8618888855
35.95809936523 34.91226959229 33.6510887146 32.30902862549 30.97794914246
29.0890007019 26.28204917908 22.84173965454 19.07189941406 14.7732000351
9.416803359985 3.58745598793 -10.9054803848 -21.1942806244 -29.4787502289
-34.5261688232 -35.7601890564 -34.9917907715 -33.5229110718 -31.5236797333
-29,4544906616 -27.8111190796 -27.1926193237 -27.0441398621 -26.9011306763
-26.9365291595 -27.2811908722 -27.8263492584 -28.5059509277 -29.0562400818
-29.1604804993 -29.2518196106 -29.7463207245 -30.3289203644 -30.9176292419
-31.0807209015 -30.2812004089 -29.1869297028 -28.2132091522 -27.9883403778
-29.3184890747 -30.5749797821 -30.2257404327 -29.0178699493 -27.5993595123
-26.0573005676 -24.6307907104 -23.1620807648 -21.4655208588 -20.1683998108
-19.8808193207 -19.9492301941 -19.7168006897 -19.3687591553 -18.9501991272
-18.4795894623 -17.999130249 -17.1751308441 -15.7414798737 -14.0250501633
-12.3204402924 -11.2235498428 -11.4032096863 -11.7003898621 -10.8848695755
-9.40790271759 -7.38740491867 -5.15843391418 -2.95495796204 -.456075996161
2.570718050003 6.400083065033 11.10254955292 16.29132080078 21.75421905518
26.88478088379 31.05842971802 34.25193023682 36.1057510376 36.89390945435
36.7716217041 36.35229873657 36.0591506958 35.91357040405 36.38021850586
37.18452072144 38.37210083008 39.74211120605 40.76657104492 41.51465988159
41.98762130737 42.23154067993 42.32341003418 42.2954788208 42.20806884766
```

```
42.09598922729 42.00843048096 41.99655914307 42.13668060303 42.40254974365
42,79613113403 43.31174087524 43.94847106934 44.71854019165 45.6348991394
46.67197036743 47.81420135498 49.03723907471 50.31673812866 51.62895965576
52.93716812134 54.21104049683 55.41690063477 56.55311965942 57.59086990356
58.55049133301 59.43008041382 60.24610900879 61.02611160278 61.77479171753
62.5033493042 63.21282958984 63.90726089478 64.58735656738 65.2550201416
65.91134643555 66.55800628662 67.19627380371 67.82791137695 68.45393371582
69.07592010498 69.694480896 70.31075286865 70.92507171631 71.53816986084
72,1502532959 72,76175689697 73,3729095459 73,98399353027 74,59516906738
75.20671081543 75.81876373291 76.43153381348 77.04509735107 77.65965270996
78.27522277832 78.89192199707 79.50975036621 80.1287612915 80.74889373779
81.37013244629 81.99239349365 82.61560058594 83.23963928223 83.86437988281
84.48964691162 85.11531066895 85.74109649658 86.36683654785 86.99226379395
87.61710357666 88.24104309082 88.86376953125 89.4849319458 90.10414886475
90.72104644775 91.3352432251 91.94635772705 92.55397033691 93.15775299072
93.75750732422 94.35282897949 94.93968200684 95.52069854736
595.805480957 590.3549804688 584.8944091797 579.4155273438 573.9270019531
568.4329833984 562.9390258789 557.4489746094 551.9680175781 546.4987182617
541.0460205078 535.6115112305 530.2015991211 524.8178100586 519.4688720703
514.1572265625 508.8945007324 503.6848144531 498.5426940918 493.4736938477
488.4952087402 483.6141967773 478.8503112793 474.2117919922 469.7200927734
465.3839111328 461.2276916504 457.2600097656 453.5123901367 450.0156860352
446.7409057617 443.6737976074 440.7867126465 438.0635070801 435.471496582
433.0306091309 430.6206054688 428.2573852539 425.7172851562 423.0451049805
419.8403015137 416.1676940918 411.5069885254 405.8716125488 399.1509094238
391.8504943848 383.8345947266 374.7997131348 368.632598877 368.3515014648
370.6152954102 371.8388061523 372.0421142578 370.2767944336 368.4530944824
368.4338989258 368.1546936035 364.2054138184 360.207611084 358.3056945801
357.4841918945 358.8955993652 359.2432861328 355.4765930176 350.9638061523
349.4964904785 348.5306091309 347.6624145508 345.9547119141 340.8223876953
339.246307373 349.7280883789 361.579498291 365.2669067383 363.8389892578
355.9484863281 346.0643005371 338.7117004395 331.229309082 321.1915893555
311.1203918457 303.1571960449 296.9601135254 293.6169128418 291.8569946289
290.6517944336 288.9555969238 285.8098144531 278.9909057617 265.542388916
245.6096954346 218.3426055908 183.2521057129 141.2899017334 95.35028839111
48.41202926636 7.85897397995 -18.2984008789 -35.2950592041 -47.6399307251
-54.4921607971 -56.1706809998 -54.3628807068 -50.2158889771 -44.4134788513
-38.0802497864 -31.4607791901 -25.4695301056 -19.9475193024 -14.8354797363
-10.1997299194 -5.62557220459 -2.50873804092 -2.41623902321 -3.41244602203
-3.82389497757 -4.11527681351 -4.19007492065 -4.0694527626 -3.79560399055
-3.27966499329 -2.49814295769 -1.56298398972 -.527253985405 .6927869915962
2.27925491333 4.032786846161 5.724181175232 7.399787902832 8.998203277588
10.47498035431 11.80646038055 12.96551990509 13.77803993225 14.85029983521
16.79626083374 18.98360061646 20.82378005981 22.53529930115 24.14289093018
25.6090297699 26.99884033203 28.28125953674 29.51634979248 30.65258979797
31.63802909851 32.37471008301 32.76943969727 32.85485076904 32.70132064819
```

```
32.42213058472 32.16859817505 31.98134040833 31.92944908142 32.0202293396
32.26815032959 32.65990829468 33.16828918457 33.78472900391 34.47257995605
35.2229309082 36.00038909912 36.78227996826 37.54677963257 38.25569152832
38.88372039795 39.42142105103 39.84904098511 40.18458938599 40.42858123779
40.63520050049 40.83002853394 41.02981185913 41.19948959351 41.3556098938
41.48566818237 41.60153961182 41.72813034058 41.8143081665 41.82389068604
41.70529174805 41.38961029053 41.04196166992 40.82368087769 40.63798904419
40.53102111816 40.30379104614 39.87752151489 39.24411010742 38.36307907104
37.47914886475 36.76895141602 36.29217147827 36.05904006958 35.95338821411
35.85863113403 35.75212860107 35.63172149658 35.53443908691 35.49058914185
35.49171066284 35.4884185791 35.50069046021 35.52487182617 35.55680847168
35.62339019775 35.6947593689 35.80963134766 35.87440109253 35.85047149658
35.74221038818 35.52153015137 35.23474884033 34.86594009399 34.38996124268
33.74501037598 32.89064025879 31.74266052246 30.27807998657 28.49684906006
26.12434005737 23.06510925293 19.34516906738 15.04835033417 10.07592964172
3.949018955231 -2.99362611771 -22.3008708954 -33.3252105713 -39.2231216431
-42.1166801453 -42.7868690491 -41.8119506836 -40.2713699341 -37.9735794067
-34.9557914734 -32.2823104858 -30.9954109192 -30.3893795013 -29.6500606537
-29.166349411 -29.2210693359 -29.4717102051 -29.9205493927 -30.3766708374
-30.4614200592 -30.6197395325 -31.2508296967 -31.9407596588 -32.4687194824
-32.6004104614 -32.0281295776 -31.3064193726 -30.9702091217 -30.974199295
-31.2287597656 -31.4920692444 -31.4939899445 -31.0409202576 -30.056640625
-28.7027702332 -27.2741394043 -25.6715908051 -23.6239395142 -21.9985408783
-21.7883300781 -21.9155197144 -21.4549293518 -20.8913993835 -20.2435302734
-19.491859436 -18.6355209351 -17.6076202393 -16.4978504181 -15.4084396362
-14.4652996063 -13.874830246 -13.9441099167 -13.8826704025 -12.7220697403
-11.1587200165 -9.55934238434 -7.80799484253 -5.78312492371 -3.30115509033
-.312649995089 3.396121025085 7.797381877899 12.63467979431 17.7787399292
22.66733932495 26.73134040833 29.97421073914 32.05913162231 33.31204986572
33.81259155273 34.00671005249 34.26811981201 34.54008865356 35.12879943848
35.90209960938 37.00503921509 38.25204086304 39.28997039795 40.17565917969
40.83018875122 41.28081130981 41.56525039673 41.70613098145 41.77206039429
41.77812957764 41.77492904663 41.81457901001 41.98640823364 42.25582122803
42.62451934814 43.09172821045 43.66539001465 44.34859085083 45.15216827393
46.07654953003 47.12189102173 48.26005172729 49.45753860474 50.68761062622
51.92021179199 53.13003158569 54.28656005859 55.39197158813 56.42464828491
57.39487838745 58.29364013672 59.13505935669 59.93854904175 60.70611953735
61.45016098022 62.17102050781 62.87493896484 63.5620803833 64.23578643799
64.89674377441 65.54750823975 66.18900299072 66.82359313965 67.45202636719
68.07624816895 68.69669342041 69.31468963623 69.93051147461 70.54495239258
71.15821838379 71.77076721191 72.3828125 72.99465179443 73.60648345947
74.21852874756 74.83096313477 75.44396972656 76.05767059326 76.67220306396
77.28762054443 77.90402984619 78.52143096924 79.13984680176 79.75926208496
80.37962341309 81.00086212158 81.6229095459 82.24564361572 82.86891937256
83.4926071167 84.11652374268 84.74046325684 85.36419677734 85.98750305176
86.6100769043 87.23165893555 87.85191345215 88.47048950195 89.08702087402
```

```
89.70114898682 90.31246185303 90.92060852051 91.52517700195 92.12584686279
92.72241210938 93.31398010254 93.90120697021 94.48248291016
595.3895874023 589.9492797852 584.4782714844 578.9772949219 573.4666137695
567.9484863281 562.4282226562 556.9110717773 551.4013061523 545.9030761719
540.420715332 534.9570922852 529.5178833008 524.1060791016 518.7296142578
513.3925170898 508.1051940918 502.8739013672 497.7114868164 492.6260070801
487.632598877 482.7412109375 477.9690856934 473.3276062012 468.8353881836
464.5039978027 460.3583984375 456.4154052734 452.7008972168 449.2417907715
446.0172119141 443.0126037598 440.2112121582 437.5956115723 435.1492004395
432.8702087402 430.6917114258 428.5992126465 426.4533996582 424.2354125977
421.6516113281 418.6535949707 414.7943115234 409.9518127441 404.0851135254
396.7738037109 390.7750854492 388.5281982422 389.8818054199 395.5668029785
401.7619018555 404.5180969238 405.7008972168 406.2362976074 406.3764038086
406.3453063965 404.4555969238 397.4309997559 390.3738098145 388.0122070312
385.8121948242 379.8593139648 374.3474121094 373.253692627 372.8452148438
370.8937988281 368.4688110352 366.6377868652 366.1173095703 367.6809997559
372.4740905762 381.870513916 391.0158996582 394.6408081055 392.475402832
382.5409851074 369.4468994141 356.9757080078 344.1882019043 330.2735900879
317.3761901855 308.6224975586 302.195098877 297.0515136719 293.9407958984
292.9660949707 292.037902832 289.5557861328 283.6553955078 272.2225952148
257.2275085449 239.1687927246 213.6779022217 176.5561065674 131.5446929932
82.4154586792 36.60810089111 1.261976003647 -24.7500095367 -41.1573486328
-50.7985992432 -55.5590591431 -56.1621398926 -53.6395111084 -48.7160797119
-42.6126708984 -35.7261314392 -29.1452407837 -22.8391399384 -17.1004009247
-11.9301099777 -7.32932281494 -4.12066221237 -3.21488499641 -3.42421793938
-3.56413602829 -3.75322294235 -3.79475498199 -3.65905594826 -3.31744098663
-2.69804310799 -1.75257003307 -.695315003395 .3491770029068 1.542346954346
3.09659910202\ 4.804516792297\ 6.409822940826\ 7.936121940613\ 9.347929954529
10.59792041779 11.65672016144 12.543800354 13.24695968628 14.16506004333
15.66184997559 17.36447906494 18.89129066467 20.34160995483 21.71805953979
23.06373023987 24.45140075684 25.84700965881 27.24860954285 28.63883972168
29.99262046814 31.07689094543 31.66128921509 31.79866027832 31.5060005188
31,0126209259 30,56288909912 30,16556930542 29,88202095032 29,72480964661
29.72621917725 29.88257026672 30.20232009888 30.67399024963 31.28318977356
32,00783920288 32.81629180908 33.68032836914 34.56518173218 35.4037399292
36.14463043213 36.79325866699 37.30636978149 37.71860122681 38.01934051514
38.23421859741 38.43352127075 38.59592056274 38.70735931396 38.79169082642
38.83721923828 38.85662841797 38.87474060059 38.83975982666 38.74555969238
38.62181854248 38.42565917969 38.2179107666 38.04174041748 37.75122070312
37.36882019043 36.81145858765 36.02050018311 35.03731155396 33.79512023926
32.64165115356 31.87907028198 31.53173065186 31.6506690979 31.90998077393
31.98747062683 31.986120224 31.96244049072 31.9285697937 31.91822052002
31.93092918396 31.97772026062 32.06744003296 32.1888999939 32.33097839355
32.49668884277 32.65692901611 32.8175201416 32.91720962524 32.91801834106
32.81248092651 32.55261993408 32.2890586853 32.14189910889 31.95453071594
31.5978603363 30.93236923218 29.80106925964 28.18235969543 26.10865020752
```

```
23.42992019653 20.03083992004 15.91261959076 11.06464958191 5.442508220673
-1.20642900467 -20.3726406097 -31.6500797272 -41.6805114746 -47.3098297119
-49.8725318909 -51.032749176 -50.7403488159 -48.8322486877 -45.7897491455
-42.2626495361 -38.8044586182 -36.0628814697 -34.0681800842 -32.6645088196
-31.662279129 -31.0714702606 -30.7441196442 -30.7803401947 -31.0697898865
-31.2914791107 -31.689950943 -32.4480400085 -33.3070983887 -34.1775894165
-34.6478309631 -34.1823005676 -33.5471687317 -33.274520874 -33.0426712036
-32.8245201111 -32.6688613892 -32.54114151 -32.3687210083 -31.9852790833
-31.1560897827 -29.8195095062 -28.2946891785 -26.8298797607 -25.6095294952
-24.8652591705 -24.2199497223 -23.336019516 -22.4045600891 -21.3705806732
-20.276720047 -19.2304191589 -18.2008495331 -17.2643203735 -16.5578708649
-15.9988899231 -15.5429296494 -15.3445701599 -14.8397703171 -13.5284996033
-12.0772104263 -10.9369697571 -9.69692611694 -8.00044059753 -5.75010681152
-2.86730504036 .6692320108414 4.926599979401 9.632838249207 14.87115001678
19.83625030518 23.68984985352 26.78152084351 28.99395942688 30.53792953491
31.49506950378 32.15230178833 32.79610061646 33.38465118408 34.10538101196
34.91930007935 35.97134017944 37.12092971802 38.17988967896 39.14548110962
39.91592025757 40.5168800354 40.94997024536 41.24132156372 41.42369842529
41.52822875977 41.59461975098 41.6824798584 41.87545013428 42.14469909668
42.49095916748 42.91543960571 43.42517089844 44.01856994629 44.69622039795
45.49740982056 46.46828079224 47.54370880127 48.66485977173 49.81576156616
50.97240066528 52.11777114868 53.22805023193 54.30265045166 55.32215881348
56.29161071777 57.19997024536 58.05807876587 58.8755607605 59.65707015991
60.41178894043 61.14181900024 61.85266113281 62.54563903809 63.22394180298
63.88893127441 64.54306793213 65.18769836426 65.82502746582 66.45607757568
67.08262634277 67.70530700684 68.3253326416 68.94303894043 69.55918884277
70.17402648926 70.78800201416 71.40132141113 72.01431274414 72.62712860107
73.24004364014 73.85318756104 74.46676635742 75.08090209961 75.69570159912
76.3112487793 76.92762756348 77.54485321045 78.16293334961 78.78185272217
79,40154266357 80.02197265625 80.64305877686 81.26467132568 81.88667297363
82.5089263916 83.1312789917 83.75350189209 84.37538909912 84.99671173096
85.61717987061 86.23652648926 86.85443878174 87.47055053711 88.08451080322
88.69596862793 89.30452728271 89.90984344482 90.51148223877 91.10915374756
91.70263671875 92.29161071777 92.87194061279 93.44618225098
595.0895996094 589.6104736328 584.1179199219 578.6002807617 573.0679931641
567.5258178711 561.979675293 556.434387207 550.8953857422 545.3660888672
539.8521118164 534.3555908203 528.8834838867 523.4379882812 518.0283813477
512.6574707031 507.3375854492 502.0733032227 496.879486084 491.7623901367
486.7394104004 481.8179931641 477.0184020996 472.3483886719 467.8313903809
463.4742126465 459.3099060059 455.3547973633 451.6347045898 448.1666870117
444.9447937012 441.9543151855 439.1907043457 436.6400146484 434.2933044434
432.145111084 430.1608886719 428.3406066895 426.5889892578 424.9219055176
423.0979919434 421.1599121094 418.6022033691 415.5111083984 411.391204834
404.8801879883 401.9119873047 406.4143066406 415.3771972656 426.3320922852
436.1922912598 440.596496582 443.136505127 446.8497009277 448.5812072754
448.1712036133 443.8764953613 433.1408996582 421.9486083984 418.0848083496
```

```
413.2019958496 399.0409851074 387.125793457 388.138885498 391.794708252
389.9891052246 387.5770874023 386.6153869629 389.1018981934 399.041809082
411.0844116211 419.108001709 424.6112976074 427.4530944824 424.4829101562
413.4354858398 397.2284851074 379.3129882812 359.9161071777 341.1448059082
325.657409668 316.1177062988 309.9187927246 303.1773071289 298.112701416
296.2807006836 295.3681945801 293.0935974121 288.7661132812 279.9482116699
268.8082885742 258.032989502 240.2386016846 208.5780029297 167.0028991699
119.3515014648 70.36354827881 25.7108001709 -9.87607765198 -31.667470932
-44.463760376 -52.4173812866 -55.7663192749 -54.8552284241 -50.8245582581
-45.1462783813 -38.277130127 -31.4225406647 -24.7009296417 -18.6310100555
-13.3547201157 -9.14760684967 -6.15895414352 -4.46476793289 -3.72297406197
-3.35649800301 -3.29365706444 -3.16805505753 -2.95171999931 -2.54025793076
-1.87384903431 -.877551019192 .2984800040722 1.4480509758 2.769692897797
4.374242782593 6.01939201355 7.508553981781 8.862218856812 10.06715965271
11.08547973633 11.92741012573 12.64636039734 13.36361026764 14.1856098175
15.15555000305 16.23718070984 17.31669998169 18.39438056946 19.4504108429
20.60961914062 21.96211051941 23.44965934753 24.99344062805 26.54904937744
28.182970047 29.52366065979 30.27572059631 30.49807929993 30.14998054504
29.53193092346 28.95640945435 28.40169906616 27.91280937195 27.5355091095
27.30584907532 27.24575996399 27.38809967041 27.72468948364 28.25274085999
28.94873046875 29.77672958374 30.70782089233 31.69120025635 32.67182922363
33.564868927 34.32786941528 34.89601135254 35.31663894653 35.61766052246
35,84595870972 36.04827880859 36,18595123291 36,23588180542 36,20914840698
36.11711883545 35.98746109009 35.86199188232 35.72332000732 35.55908966064
35.40528106689 35.24211120605 35.05495071411 34.85118865967 34.48649978638
33.94198989868 33.18592834473 32.16389846802 30.92914009094 29.47493934631
28.16568946838 27.38061904907 27.11484909058 27.44922065735 27.93136978149
28.10596084595 28.16864967346 28.2157497406 28.24592018127 28.28115081787
28.33628082275 28.44449996948 28.60103988647 28.80529975891 29.0431098938
29.31067085266 29.567029953 29.80441093445 29.97226905823 30.04602050781
30.00972938538 29.76279067993 29.54607009888 29.59086036682 29.62571907043
29.4790096283 28.94881057739 27.81127929688 26.08052062988 23.8491897583
20.95112037659 17.31716918945 12.92728996277 7.546658039093 1.730334997177
-5.11600780487 -25.4374694824 -37.3943786621 -48.0845489502 -53.7565689087
-56.7253799438 -58.9464416504 -59.3175582886 -57.1154403687 -53.5942497253
-49.9607505798 -46.0329818726 -41.8952407837 -38.2180213928 -35.5736198425
-33.8316192627 -32.5552787781 -31.8624191284 -31.6678104401 -31.7490501404
-32.1028709412 -32.6787490845 -33.4752311707 -34.4372711182 -35.6496887207
-36.5124092102 -36.2374305725 -35.6136283875 -35.2404899597 -34.7987518311
-34.3019485474 -33.8269195557 -33.4229393005 -33.2115707397 -33.270450592
-33.0768089294 -32.0214004517 -30.7667102814 -30.0781402588 -29.3493690491
-28.0706195831 -26.6715507507 -25.4288806915 -24.0544605255 -22.426410675
-20.8886394501 -19.7258892059 -18.8853302002 -18.1805591583 -17.6553001404
-17.2244701385 -16.7472991943 -16.2151908875 -15.4116201401 -14.1182003021
-12.838640213 -12.0445098877 -11.1537303925 -9.67887210846 -7.63913202286
-4.94655323029 -1.62795102596 2.386220932007 7.030680179596 12.50666999817
```

```
17.7589302063 21.51693916321 24.44420051575 26.71640968323 28.44919013977
29.69385910034 30.67044067383 31.57117080688 32.37194824219 33.25688934326
34.1602897644 35.21207809448 36.32151031494 37.38240814209 38.38483047485
39.21939849854 39.91616821289 40.46033859253 40.8645401001 41.14331817627
41.32810974121 41.4598197937 41.58893966675 41.80101013184 42.06581115723
42.39176177979 42.77592086792 43.22843170166 43.7458190918 44.31587982178
45.00621032715 45.90042877197 46.90436935425 47.94020843506 49.00965881348
50.09376907349 51.17826843262 52.24507904053 53.28931045532 54.28762054443
55.2458190918 56.15298080444 57.01644897461 57.84093856812 58.6296081543
59,39139938354 60.12675094604 60.84265899658 61.53921890259 62.22116088867
62.88898086548 63.54613876343 64.19341278076 64.83352661133 65.46716308594
66.09631347656 66.7213973999 67.34377288818 67.96365356445 68.58186340332
69.19860076904 69.81433868408 70.42928314209 71.04371643066 71.65786743164
72.27194976807 72.88610839844 73.50054931641 74.11538696289 74.73072814941
75.34664916992 75.96322631836 76.5804977417 77.19846343994 77.81709289551
78.43633270264 79.05613708496 79.67642974854 80.29708862305 80.91799163818
81.53897857666 82.15989685059 82.7805480957 83.40072631836 84.02017974854
84.63867950439 85.25592041016 85.87159729004 86.48535919189 87.09687042236
87.70575714111 88.3116607666 88.91423034668 89.51304626465 90.10781097412
90.69834136963 91.28375244141 91.86473083496 92.43961334229
594.7930297852 589.3319702148 583.8317260742 578.2924804688 572.7387084961
567.1727294922 561.5999755859 556.026184082 550.4559936523 544.8941040039
539.3450927734 533.8126831055 528.3026123047 522.8184204102 517.367980957
511.9562072754 506.5934143066 501.2860107422 496.0469970703 490.8846130371
485.8139038086 480.8447875977 475.9941101074 471.2727966309 466.7015075684
462.2925109863 458.0743103027 454.0660095215 450.2912902832 446.7705078125
443.5038146973 440.4888000488 437.7189025879 435.1700134277 432.861114502
430.7886962891 428.9630126953 427.3757019043 426.0444030762 424.9740905762
424.1530151367 423.6236877441 423.0910949707 422.5134887695 420.6954956055
416.2797851562 416.5520935059 426.8687133789 440.9056091309 452.1332092285
461.1093139648 468.558013916 474.9931030273 481.229888916 484.0158996582
482.5927124023 475.583404541 461.0956115723 445.5591125488 436.1789855957
425.3929138184 407.8604125977 394.365814209 394.6719055176 399.3290100098
400.4317932129 401.6181945801 405.2001953125 413.2515869141 428.541809082
444.9660949707 457.250793457 465.0017089844 467.1614990234 463.1347961426
452.0235900879 434.3021850586 410.8862915039 384.3525085449 358.3969116211
337.6918029785 326.6083068848 319.9783935547 313.050201416 306.8812866211
302.1303100586 299.1026916504 297.7092895508 295.5118103027 289.3052978516
281.1108093262 272.2851867676 257.7874145508 232.5556030273 197.2478027344
152.7471923828 102.7867965698 52.19031906128 9.332235336304 -17.6826190948
-34.703578949 -46.1143989563 -52.5163002014 -53.6358795166 -50.6394805908
-45.4342002869 -38.7083206177 -31.8673706055 -25.0874900818 -19.0151596069
-13.8222904205 -9.85287952423 -6.9099612236 -5.03274917603 -3.8630130291
-3.13268089294 -2.77407503128 -2.37339305878 -1.95172703266 -1.44046401978
-.793425023556 -7.7468999e-02 .9185280203819 2.471615076065 4.273716926575
6.048758029938 7.691882133484 9.061473846436 10.22589015961 11.19029045105
```

```
11.97449016571 12.62539958954 13.18027019501 13.72385025024 14.28868961334
14.92084026337 15.56422042847 16.19610023499 16.82642936707 17.3888092041
18.1959400177 19.54776954651 21.16394042969 22.77961921692 24.39418983459
26.02008056641 27.38371086121 28.24502944946 28.60799026489 28.42926025391
27.93749046326 27.33843040466 26.67996025085 26.02592086792 25.43818092346
24.99637985229 24.72854995728 24.70282936096 24.90843009949 25.35800933838
26.018409729 26.85537910461 27.83406066895 28.89965057373 30.01626968384
31.13927078247 32.07223129272 32.58263015747 32.88439941406 33.13988113403
33.36079025269 33.59770965576 33.74617004395 33.72666931152 33.56954956055
33.29156112671 32.96957015991 32.6916809082 32.43735122681 32.19926071167
31.99534988403 31.80765914917 31.60897064209 31.40197944641 31.02342987061
30.37000083923 29.53779029846 28.48885917664 27.2818107605 26.05138015747
24.94572067261 24.17275047302 23.84605979919 23.92557907104 24.12779998779
24.24382972717 24.31211090088 24.37788963318 24.46614074707 24.55109024048
24.65789985657 24.82641029358 25.05256080627 25.35567092896 25.70690917969
26.08193969727 26.44919013977 26.78339958191 27.0548992157 27.24320030212
27.33692932129 27.29682922363 27.26893043518 27.38750076294 27.47035980225
27.37307929993 26.88599967957 25.82208061218 24.14978027344 21.87398910522
18.91637039185 15.20890045166 10.71656990051 5.305984973907 -.683402001858
-6.98768901825 -30.0712394714 -41.2357215881 -51.3243713379 -57.8636207581
-62.0269699097 -64.512046814 -64.9056472778 -63.0609703064 -59.8842201233
-56.5256996155 -52.4728317261 -47.6273994446 -42.5685386658 -37.6502494812
-34.1039390564 -33.0420799255 -33.0098381042 -32.8829803467 -32.9143409729
-33.2290687561 -33.7643013 -34.3956184387 -35.2434387207 -36.4514312744
-37.4367599487 -37.5541992188 -37.2543411255 -36.9216003418 -36.4089012146
-35,7453308105 -34,9677200317 -34,0428390503 -33,4896392822 -33,7729415894
-34.0573692322 -33.5317497253 -32.7677688599 -32.241809845 -31.5166397095
-30.3463592529 -28.9811496735 -27.8235702515 -26.246389389 -23.5026302338
-20.9829902649 -20.012960434 -19.6754302979 -19.2024097443 -18.7637195587
-18.3211307526 -17.7623405457 -17.0986404419 -16.2584495544 -15.1688899994
-14.1521701813 -13.3776502609 -12.4610500336 -11.0759801865 -9.18157196045
-6.68161821365 -3.67035603523 -0.1957180053 4.127653121948 9.949104309082
15.65690040588 19.61978912354 22.61582946777 24.97164916992 26.81607055664
28.26277923584 29.46961021423 30.6075592041 31.62092971802 32.57934951782
33.51942062378 34.59038162231 35.70629882812 36.79627990723 37.831199646
38.72665023804 39.49306869507 40.10488891602 40.58140182495 40.93296813965
41.18780899048 41.37493896484 41.54537963867 41.77017974854 42.03062057495
42.33472061157 42.68439102173 43.08843994141 43.54792022705 44.06613922119
44.68965911865 45.47103881836 46.35581970215 47.29415130615 48.27616882324
49.28923034668 50.31678009033 51.3394203186 52.35025024414 53.325050354
54.266040802 55.16353988647 56.02286148071 56.84506988525 57.63423156738
58.39596939087 59.13262176514 59.84910964966 60.54706954956 61.23012924194
61.89973068237 62.55867004395 63.20820999146 63.85060882568 64.48677825928
65.11842346191 65.74610900879 66.3709487915 66.99327850342 67.61379241943
68.23271179199 68.85048675537 69.46733093262 70.08352661133 70.69925689697
71.31478881836 71.93022918701 72.54579162598 73.16156768799 73.77770233154
```

```
74.39423370361 75.01125335693 75.6287689209 76.24681091309 76.86533355713
77.48430633545 78.10366821289 78.72334289551 79.3431930542 79.96312713623
80.58297729492 81.20262145996 81.82183074951 82.44042205811 83.05815124512
83.67476654053 84.29000854492 84.90355682373 85.51509094238 86.12423706055
86,73066711426 87,33403015137 87,93395233154 88,53003692627 89,12200164795
89.70967102051 90.2926864624 90.86692047119 91.4348526001
594.6459960938 589.1400146484 583.6171875 578.0626220703 572.4879760742
566,8980712891 561,2990112305 555,6956787109 550.0936889648 544,4970092773
538.9110717773 533.3389282227 527.7872924805 522.258605957 516.7620849609
511.3012084961 505.8876037598 500.5260009766 495.2308959961 490.0085144043
484.8754882812 479.8393859863 474.9191894531 470.121887207 465.4728088379
460.9809875488 456.678314209 452.5762023926 448.7069091797 445.0840148926
441.7239074707 438.6254882812 435.7897949219 433.1711120605 430.8287963867
428.7461853027 426.9948120117 425.5336914062 424.5103149414 423.8839111328
423.8870849609 424.5108032227 425.8801879883 427.7388000488 429.9844055176
429.9119873047 433.1683044434 445.8193969727 459.5286865234 466.925201416
472.6614990234 481.1162109375 488.7694091797 495.0473937988 497.9065856934
496.079498291 487.7421875 470.678314209 451.3554992676 436.9612121582
423.3197021484 406.1170959473 393.3900146484 392.596496582 397.208190918
401.0729980469 407.3440856934 416.0484924316 429.2680969238 448.8461914062
468.2333068848 483.7309875488 493.2632141113 495.0353088379 489.8555908203
478.9677124023 460.6524963379 434.5682067871 405.4396972656 376.5896911621
352.7235107422 339.7692871094 331.9731140137 324.5934143066 318.3463134766
311.2242126465 306.033996582 304.9772033691 304.0927124023 299.5985107422
292.8822021484 283,7096862793 269.9490966797 249.3704071045 220.1656951904
180.9463043213 134.4071044922 82.93943023682 34.87429046631 1.414222955704
-21.9347496033 -38.2190093994 -46.8688392639 -49.4624099731 -47.5934104919
-43.0321884155 \ -36.7740211487 \ -30.268819809 \ -23.7738304138 \ -18.0305995941
-13.1432199478 -9.44676017761 -6.74421787262 -4.86514616013 -3.63524198532
-2.73467206955 -2.05591392517 -1.25409495831 -.440295010805 .2372689992189
.8612899780273 1.337411999702 2.116992950439 4.001606941223 6.204862117767
7.987978935242\ 9.588799476624\ 10.8650598526\ 11.77914047241\ 12.4610004425
12.94567966461 13.46687984467 13.91102981567 14.26825046539 14.60258960724
14.91631031036 15.2112903595 15.4489402771 15.64033985138 15.75481987
16.23335075378 17.48751068115 19.10445022583 20.67666053772 22.23294067383
23.76981925964 25.07987976074 26.04921913147 26.6047706604 26.68086051941
26.41230010986 25.8399105072 25.1081199646 24.28852081299 23.48287010193
22.82938957214 22.35787963867 22.17383956909 22.25849914551 22.63364982605
23.26199913025 24.09873962402 25.11170005798 26.22842979431 27.42152023315
28.69486045837 29.75025939941 30.19187927246 30.38812065125 30.60047912598
30.77709007263 31.00414085388 31.12586975098 31.01699066162 30.73727989197
30.29516029358 29.80200958252 29.38958930969 29.02507019043 28.69127082825
28.41004943848 28.12464904785 27.86697006226 27.63365936279 27.25852012634
26.54664993286 25.59505081177 24.40057945251 23.26837921143 22.49921035767
21.81608963013 21.23100090027 20.6551990509 20.26398086548 20.07682991028
20.09754943848 20.26292037964 20.39740943909 20.54582023621 20.68000030518
```

```
20.84935951233 21.08715057373 21.4121799469 21.83123970032 22.31179046631
22.80459022522 23.28484916687 23.73617935181 24.13694000244 24.47002029419
24.74721908569 24.96883964539 25.15798950195 25.32641029358 25.39015960693
25.28055953979 24.81160926819 23.88888931274 22.35931968689 20.17995071411
17.29151916504 13.65567016602 9.243838310242 4.008786201477 -1.66495800018
-7.62944602966 -33.726348877 -44.5608596802 -53.4647293091 -60.7892990112
-65.824256897 -68.3209762573 -68.789352417 -67.5570983887 -65.0767974854
-62.2569999695 -58.5433502197 -53.6021385193 -47.9055709839 -41.1129188538
-35.6995201111 -34.4393615723 -34.6861801147 -34.4105110168 -34.3448905945
-34.601890564 -35.0728607178 -35.5298194885 -36.1729812622 -37.2128410339
-38.1558189392 -38.5756416321 -38.6132011414 -38.3961601257 -37.8836593628
-37.1822090149 -36.2878417969 -34.9799118042 -34.0660095215 -34.3609313965
-34.8828010559 -34.7725486755 -34.3896408081 -33.8516082764 -33.0609397888
-32.1099205017 - 30.9628391266 - 30.0044193268 - 28.3997802734 - 24.8609008789
-21.6251392365 -20.8913097382 -20.9266605377 -20.4996299744 -20.0055809021
-19.3742103577 -18.6792793274 -17.9882698059 -17.2591991425 -16.4749698639
-15.6457004547 -14.7420797348 -13.6583299637 -12.2825298309 -10.5018997192
-8.1887588501 -5.37628984451 -2.29136610031 1.760130047798 7.852046966553
13.90487957001 18.03506088257 21.16988945007 23.63076972961 25.5913105011
27,16680908203 28,50748062134 29,77972984314 30,93209075928 31,9741897583
32.99011993408 34.13768005371 35.29933929443 36.42459106445 37.48983001709
38.42115020752 39.23059082031 39.8804397583 40.39989089966 40.80374145508
41.10974121094 41.34310913086 41.54475021362 41.77880859375 42.03036880493
42.31314086914 42.62889099121 42.99098968506 43.40621948242 43.89345169067
44.46257019043 45.13235855103 45.88684844971 46.71527862549 47.60903930664
48.55501174927 49.53400039673 50.5145111084 51.48834991455 52.43212890625
53.34806060791 54.22671890259 55.07189178467 55.88439178467 56.66646957397
57,42375183105 58.15690994263 58.87163925171 59.56829833984 60.25135040283
60.92134094238 61.58160018921 62.23279190063 62.87738037109 63.51591110229
64.15016174316 64.78047180176 65.40798187256 66.03291320801 66.65595245361
67.27728271484 67.89734649658 68.5163269043 69.13452148438 69.7520904541
70.36929321289 70.98625183105 71.60315704346 72.22009277344 72.83721160889
73.45455169678 74.07219696045 74.69016265869 75.3084487915 75.92704772949
76.54591369629 77.16497039795 77.78414154053 78.40334320068 79.02245330811
79.64131164551 80.25978088379 80.87767028809 81.49478149414 82.11089324951
82,725730896 83,33907318115 83,95057678223 84,55995178223 85,16683959961
85,77091217041 86,37180328369 86,9691696167 87,56260681152 88,15186309814
88.7367401123 89.31636810303 89.89148712158 90.46040344238
594.5029296875 589.0225219727 583.4943847656 577.9185180664 572.3231201172
566.7094726562 561.0833129883 555.450012207 549.8145141602 544.1815795898
538.5557861328 532.9411010742 527.3430175781 521.7653198242 516.2155761719
510.6987915039 505.2244873047 499.7992858887 494.4349975586 489.1398010254
483.9274902344 478.8075866699 473.7956848145 468.9016113281 464.1460876465
459.5421142578 455.1164855957 450.8866882324 446.8778076172 443.1072998047
439.5918884277 436.3387145996 433.3469848633 430.5869140625 428.1101074219
425.9142150879 424.0786132812 422.5947875977 421.6231079102 421.1607055664
```

```
421.5203857422 422.7113037109 425.2948913574 429.3187866211 435.612487793
444.8445129395 453.7777099609 458.5386962891 460.8150939941 462.6395874023
463.6854858398 464.5338134766 464.9771118164 465.2796936035 464.7438049316
465.3421020508 459.8398132324 440.8443908691 419.4194946289 407.0810852051
397.557800293 385.9111938477 377.3345031738 376.0028991699 379.6322021484
387.0302124023 397.6159973145 408.2568969727 423.5777893066 449.1011047363
472.2865905762 482.8529968262 486.7763977051 488.949005127 485.137298584
472.2571105957 453.024810791 431.6323852539 409.2132873535 388.8236083984
370.8982849121 355.666809082 344.0221862793 336.9831848145 331.4592895508
324.8131103516 319.5262145996 316.800201416 314.1227111816 309.0280151367
301.7781066895 293.0094909668 280.4731140137 260.0985107422 233.775100708
202.771697998 164.887298584 119.2359008789 71.11311340332 25.87738037109
-10.2890100479 -29.9090805054 -39.0018386841 -42.3144607544 -41.1796913147
-37.5542106628 -32.1391601562 -26.2376194 -20.2578697205 -15.1644697189
-10.8513402939 -7.66491222382 -5.36464691162 -3.72928404808 -2.61710500717
-1.89043903351 -1.11694896221 .3246200084686 1.84373998642 2.794492959976
3.531402111053 4.216876983643 5.094749927521 6.759091854095 8.692379951477
10.20022010803 11.5729598999 12.872590065 13.68885040283 13.78814029694
13.76338005066 14.25720977783 14.75069046021 14.9310798645 15.02698993683
15.114569664 15.15297985077 15.02702999115 14.82299041748 14.78960037231
15.15005016327 16.04738044739 17.31826972961 18.73373031616 20.18405914307
21.67329978943 23.04174995422 24.14838027954 24.91725921631 25.17416000366
25.04359054565 24.52043914795 23.72773933411 22.73664093018 21.69816970825
20.82036018372 20.14430046082 19.79998016357 19.76815986633 20.07327079773
20,66540908813 21,50025939941 22,5198802948 23,64455986023 24,8263092041
25.99538993835 26.95840072632 27.47742080688 27.75196075439 27.93263053894
28.03750991821 28.12644958496 28.09905052185 27.88562965393 27.51435089111
27.00443077087 26.44177055359 25.92712020874 25.44841957092 25.00326919556
24.59804916382 24.19436073303 23.84659957886 23.59078025818 23.21611022949
22.51145935059 21.40986061096 19.58805084229 18.14547920227 18.16227912903
18.33573913574 17.81723022461 16.88643074036 15.94260025024 15.35556983948
15.51616954803 15.97982978821 16.24629974365 16.45159912109 16.62791061401
16.84020996094 17.17325019836 17.62318992615 18.20809936523 18.85737037659
19.48015022278 20.08057975769 20.66820907593 21.21994018555 21.71221923828
22.16879081726 22.58437919617 22.9280796051 23.20433998108 23.33628082275
23.28635978699 22.9340801239 22.18239974976 20.86721992493 18.87899017334
16.19636917114 12.74322032928 8.506152153015 3.276382923126 -2.44117593765
-29.5576896667 -38.9248504639 -48.9221496582 -58.2310600281 -64.5475692749
-68.6782989502 -71.1270523071 -71.9909515381 -71.4284133911 -69.7730026245
-67.4770126343 -64.3306274414 -60.3944091797 -55.2904510498 -48.45470047
-42.3538589478 -39.1666717529 -37.5594902039 -36.5840301514 -36.1499099731
-36.253528595 -36.7254905701 -37.2002906799 -37.7994194031 -38.5808296204
-39.3299102783 -39.7655181885 -39.9202919006 -39.7639007568 -39.3086509705
-38.6594390869 -37.8230705261 -36.7513618469 -35.9593391418 -35.9551010132
-36.2013511658 -36.1310997009 -35.8394317627 -35.3246116638 -34.5830688477
-33.6579093933 -32.5639305115 -31.4060993195 -29.6629600525 -26.7669296265
```

```
-24.1458892822 -23.1812705994 -22.838180542 -22.3069992065 -21.6134204865
-20.5691394806 -19.5783405304 -18.9756908417 -18.4684391022 -17.8077907562
-16.9886703491 -15.992099762 -14.8044500351 -13.4584503174 -11.7785997391
-9.54116725922 -6.74042081833 -3.3516960144 1.008452057838 6.963054180145
12.80673027039 16.83312034607 19.90752983093 22.46759986877 24.57175064087
26.28256034851 27.70682907104 28.94367027283 30.09210968018 31.3268699646
32.56958007812 33.82773971558 35.05720901489 36.22518920898 37.31238174438
38.27193069458 39.10578918457 39.78981018066 40.34503936768 40.7806892395
41.11885070801 41.37808990479 41.59815979004 41.8327293396 42.07389068604
42.33303070068 42.61737060547 42.93894958496 43.31106948853 43.75033950806
44.25428009033 44.83795928955 45.48696899414 46.19704055786 46.99060058594
47.88571929932 48.83015060425 49.76914978027 50.70082092285 51.60739135742
52.4902305603 53.34209823608 54.16572952271 54.96092987061 55.73038101196
56.47721099854 57.20336914062 57.91241073608 58.60586929321 59.28667068481
59.95611953735 60.61653137207 61.2689704895 61.91521072388 62.55601882935
63.19269180298 63.82567977905 64.45588684082 65.08354949951 65.70924377441
66.333152771 66.95568084717 67.57698822021 68.19737243652 68.81699371338
69.43607330322 70.05473327637 70.67315673828 71.29145812988 71.90975189209
72.52806854248 73.14650726318 73.7650680542 74.38377380371 75.00257873535
75.62146759033 76.24035644531 76.85919189453 77.47785949707 78.09623718262
78.71421813965 79.33162689209 79.94830322266 80.56401824951 81.17858886719
81.79177093506 82.40326690674 83.012840271 83.62014007568 84.22485351562
84.82663726807 85.42514038086 86.02002716064 86.61092376709 87.1975402832
87.77973175049 88.3571472168 88.92566680908 89.48769378662
594.5410766602 589.0098266602 583.4581298828 577.8685302734 572.2526855469
566.6154785156 560.9625244141 555.2985839844 549.6292114258 543.958190918
538,2908935547 532.6303100586 526.9827880859 521.3510131836 515.7434082031
510.1632995605 504.6213989258 499.1224975586 493.6794128418 488.2981872559
482.9937133789 477.7728881836 472.6528015137 467.6398010254 462.7571105957
458.0120849609 453.4357910156 449.040802002 444.8562011719 440.890411377
437.1711120605 433.6954040527 430.4825134277 427.4928894043 424.7998046875
422.3677978516 420.3312988281 418.6321105957 417.5315856934 416.9106140137
417.3118896484 418.4685058594 421.6115112305 426.6170959473 435.1520996094
451.308013916 462.9643859863 457.3406982422 446.8616027832 443.0534057617
439.3138122559 431.7952880859 424.1502990723 418.0039978027 414.195892334
417.1137084961 415.6755065918 397.2054138184 377.104309082 369.5924987793
365.771697998 360.1915893555 356.4758911133 354.8793029785 357.9768981934
368.2174987793 381.4151000977 391.4061889648 405.5817871094 433.3620910645
458.2304077148 463.5465087891 461.8953857422 464.3315124512 461.6664123535
447.3663024902 429.8630065918 416.5176086426 404.7713928223 396.2127075195
386.5932922363 370.3518066406 355.5187988281 349.0405883789 345.2131958008
340.3436889648 335.2659912109 329.9284973145 324.6272888184 318.5592956543
311.7831115723 303.584197998 291.1560058594 269.2981872559 243.4721069336
219.5137939453 190.161895752 151.9438018799 106.9546966553 53.23727035522
6.550608158112 -16.2932796478 -26.8325099945 -31.9634799957 -32.0267105103
-29.7489299774 -25.3805198669 -20.1702404022 -14.8778896332 -10.5980901718
```

```
-7.26155281067 -4.85194921494 -3.04194903374 -1.71907103062 -.713091015816
-.118538998067 .7645450234413 2.857425928116 4.89666891098 5.886836051941
6.510673999786 7.372794151306 8.537832260132 10.14673995972 11.69106006622
12.65221977234 13.3695602417 14.38070011139 15.04598045349 14.64861011505
14.21763038635 14.72894001007 15.41738033295 15.65598964691 15.62724018097
15,4657201767 15,1179599762 14,58434009552 14,23509025574 14,33104038239
14.68395042419 15.15167045593 15.86240959167 16.9591293335 18.29833030701
19.78660011292 21.2661895752 22.59981918335 23.60227966309 24.05042076111
24.06172943115 23.51600074768 22.61173057556 21.40887069702 20.08946990967
18.98858070374 18.1153793335 17.62804031372 17.4990196228 17.7423992157
18.30596923828 19.13368034363 20.14912033081 21.25226020813 22.36256980896
23.33507919312 24.1502494812 24.72340011597 25.08175086975 25.23184013367
25.22192955017 25.13158988953 24.91802978516 24.58576965332 24.13458061218
23.58231925964 22.98258972168 22.38861083984 21.81127929688 21.24025917053
20.69083976746 20.11458969116 19.58999061584 19.19500923157 18.65616989136
17.84288978577 16.47580909729 13.94190979004 11.86594009399 12.16460037231
12.90320014954 12.44583034515 11.627409935 10.70312023163 10.09109020233
10.59535980225 11.38352012634 11.79473018646 12.1101102829 12.36849975586
12.6811504364 13.15797042847 13.78651046753 14.5382604599 15.33917999268
16.08836936951 16.8114490509 17.55791091919 18.28022956848 18.94757080078
19.57323074341 20.14459991455 20.63706970215 21.03787994385 21.26672935486
21.29524993896 21.06159973145 20.52730941772 19.52161026001 17.88526916504
15.50255966187 12.33063983917 8.342052459717 3.4253718853 -1,78607404232
-31.7021808624 -40.4485282898 -50.9013710022 -61.3066902161 -66.7471466064
-70.0031967163 -72.6500167847 -74.0230865479 -74.2693328857 -73.5173034668
-71.8410491943 -69.4024200439 -66.6290664673 -62.6407699585 -56.5121307373
-50.1127090454 -44.7720909119 -40.8767585754 -38.9324493408 -38.2465400696
-38.2872009277 -38.7285194397 -39.211730957 -39.733291626 -40.2407989502
-40.7044296265 -41.0323791504 -41.1838798523 -41.0718383789 -40.7317008972
-40.2204399109 -39.5893211365 -38.9134788513 -38.3476104736 -38.0007705688
-37.782989502 -37.5421791077 -37.2022399902 -36.6851501465 -35.9629898071
-35.0556793213 -33.9029083252 -32.4785804749 -30.7874507904 -28.8973808289
-27.1772098541 -25.9981098175 -25.1492595673 -24.4344100952 -23.5799999237
-22.1827907562 -20.8632602692 -20.2733192444 -19.8629493713 -19.1753807068
-18.311170578 -17.2238903046 -15.9640302658 -14.6543102264 -13.0123796463
-10.7991600037 -7.88549995422 -4.04107809067 .5996180176735 6.284452915192
11,76336956024 15,67586994171 18,82883071899 21,57560920715 23,86879920959
25.68712043762 27.16931915283 28.33633995056 29.44603919983 30.8619594574
32.31602096558 33.68402862549 34.98978042603 36.20093917847 37.30696105957
38.27912902832 39.12084960938 39.82115936279 40.39376831055 40.84394836426
41.19554901123 41.46831893921 41.69541168213 41.92451095581 42.1487197876
42.3825302124 42.63319015503 42.91611099243 43.24063873291 43.62712097168
44.06840896606 44.57876968384 45.14651870728 45.76016998291 46.46276855469
47.3037109375 48.20594024658 49.09247970581 49.97644042969 50.83864974976
51.68112945557 52.49953079224 53.29455947876 54.06745147705 54.81885910034
55.55215072632 56.26792144775 56.96969985962 57.6580696106 58.33589935303
```

```
59.00382995605 59.66410064697 60.31729888916 60.96509933472 61.60795974731
62.24708938599 62.88272857666 63.51568984985 64.14614868164 64.77461242676
65.40123748779 66.0263671875 66.65016937256 67.27290344238 67.89470672607
68.51582336426 69.13636016846 69.75647735596 70.37628936768 70.99590301514
71.61534881592 72.23471832275 72.85401153564 73.47324371338 74.09239196777
74.71141815186 75.33026123047 75.94883728027 76.56709289551 77.1848526001
77.8020324707 78.41847229004 79.03399658203 79.64842224121 80.26154327393
80.87310791016 81.48287963867 82.09056854248 82.6958694458 83.29846954346
83.89804077148 84.49421691895 85.08670043945 85.67513275146 86.25917053223
86.8387298584 87.41290283203 87.98251342773 88.54577636719
594.5833740234 589.084777832 583.5305175781 577.9197998047 572.2841186523
566.6235961914 560.9434204102 555.2487792969 549.5441894531 543.8341064453
538.1229248047 532.4141845703 526.7133178711 521.0236816406 515.3521118164
509.7031860352 504.0853881836 498.5049133301 492.9718017578 487.4938049316
482.0824890137 476.7467041016 471.4995117188 466.349609375 461.3150939941
456.407409668 451.6492919922 447.0544128418 442.6467895508 438.4429931641
434.4605102539 430.7066955566 427.187286377 423.8775024414 420.8281860352
418.0311889648 415.5721130371 413.4349060059 411.8017883301 410.6679992676
410.3627929688 410.8422851562 412.905090332 416.6630859375 423.6459960938
435.7286071777 441.217010498 429.986114502 414.1690063477 406.4930114746
400.2395019531 389.9523925781 380.1180114746 374.4099121094 372.7192077637
374.9081115723 374.5636901855 362.9431152344 350.4978942871 346.016204834
344.3700866699 340.8085021973 338.1495056152 338.0681152344 342.1207885742
352.5791931152 364.4729919434 371.2601928711 380.8693847656 401.3562927246
420.8384094238 429.3055114746 431.7084960938 431.0304870605 426.3016967773
415.7853088379 405.5409851074 400.862701416 399.0054016113 397.928314209
392.9023132324 379.5531005859 366.0745849609 360.8510131836 358.655090332
355.8418884277 350.7687988281 341.2456970215 332.2821960449 329.2865905762
326.5820007324 318.6470031738 304.9621887207 282.2066955566 256.5950927734
233.6965942383 207.1452026367 171.8757019043 129.175994873 79.97738647461
35.52433013916 7.669141769409 -8.89991474152 -17.2167701721 -19.9746894836
-19.7746105194 -16.7565307617 -11.9981002808 -7.07505607605 -4.12491321564
-2.30120801926 -1.04706704617 7.40299970e-02 1.299842953682 2.476675987244
3.385919094086 4.713035106659 7.246493816376 9.417310714722 9.580381393433
9.275243759155 9.90758228302 11.28551959991 13.68260002136 15.57030010223
15.37176036835 14.63426017761 14.63877010345 14.66061973572 14.2172498703
13,91954994202 14,36026954651 15,20324993134 16,23081016541 16,7078704834
15.8338098526 14.58343982697 13.78757953644 13.55037021637 14.13234996796
14.75601959229 14.69369983673 14.6873998642 15.43010044098 16.6558303833
18.19828987122 19.87307929993 21.49408912659 22.77927017212 23.48214912415
23.63874053955 22.99439048767 21.86783027649 20.37718009949 18.7287902832
17.35759925842 16.28960990906 15.66827964783 15.45792961121 15.65359020233
16.19041061401 17.0112991333 18.01070976257 19.07855033875 20.10741996765
20.96620941162 21.68199920654 22.17033004761 22.46010971069 22.51814079285
22.37587928772 22.135679245 21.78474998474 21.32765960693 20.78075027466
20.12721061707 19.43571090698 18.77920913696 18.11436080933 17.41419029236
```

16.67045974731 15.84652042389 14.9980802536 14.15316009521 13.10247993469 11.71135044098 9.654656410217 6.504570960999 3.701024055481 2.63992190361 2.486138105392 2.705193042755 3.082262039185 3.461074113846 4.0191822052 4.974635124207 5.994454860687 6.731744766235 7.306900978088 7.760151863098 8.266474723816 9.035524368286 9.941300392151 10.83786010742 11.73834991455 12.61765003204 13.47900009155 14.38739967346 15.28901004791 16.13097953796 16.91757011414 17.6280708313 18.26295089722 18.83399963379 19.20196914673 19.24064064026 19.08478927612 18.86657905579 18.32937049866 17.26617050171 15.40046977997 12.41854000092 8.599501609802 4.10944890976 -.597990989685 -29.6960792542 -38.6016807556 -48.3192901611 -57.8899803162 -64.8270797729 -69.5518569946 -72.8151016235 -74.8269882202 -75.8925476074 -76.0045394897 -75.2405319214 -73.6524124146 -71.2344970703 -67.5178909302 -61.9656715393 -55.3820610046 -48.6671905518 -43.2988586426 -41.1772003174 -40.7955207825 -40.9043312073 -41.2875595093 -41.5073394775 -41.7084503174 -41.9858818054 -42.2481193542 -42.3961982727 -42.4825401306 -42.4853096008 -42.3471412659 -41.996509552 -41.5445404053 -41.0242385864 -40.4698982239 -39.9857292175 -39.5199813843 -39.1069984436 -38.6750183105 -38.0959205627 -37.3569488525 -36.4316902161 -35.2718200684 -33.8512001038 -32.3830299377 -30.916759491 -29.5556106567 -28.4706707001 -27.5538005829 -26.9557800293 -26.1972103119 -24.6984004974 -23.1745204926 -22.2229995728 -21.4828796387 -20.6520805359 -19.6921405792 -18.5610599518 -17.291519165 -15.919719696 -14.2286500931 -12.0143995285 -9.05163288116 -5.14781713486 -.581969022751 4.774207115173 9.974550247192 14.19828987122 17.86024093628 20.92841911316 23.45022010803 25.40243911743 26.94564056396 28.20762062073 29.40424919128 30.83124923706 32.30508041382 33.73189926147 35.09275054932 36.34183120728 37.46643066406 38.43856048584 39.27202987671 39.96746063232 40.53594970703 40.98263168335 41.3334312439 41.61191940308 41.84199905396 42.05593109131 42.25629043579 42.4575881958 42.67044830322 42.91040039062 43.18740844727 43.51906967163 43.90346908569 44.35277175903 44.86029052734 45.42755889893 46.07809829712 46.83790969849 47.6568107605 48.48091888428 49.30759048462 50.11798095703 50.9141998291 51.69285964966 52.45486068726 53.20043945312 53.93075180054 54.64720916748 55.35092926025 56.04349899292 56.72595977783 57.39974975586 58.06578063965 58.7253112793 59.37908935547 60.02814865112 60.67300033569 61.31441116333 61.9527015686 62.58839035034 63.22169876099 63.85298156738 64.48240661621 65.11022949219 65.73663330078 66.36181640625 66.98594665527 67.60920715332 68.23174285889 68.85366821289 69.47511291504 70.09615325928 70.71684265137 71.33725738525 71.95738983154 72.57727050781 73.1968536377 73.81611633301 74.43499755859 75.0534362793 75.67133331299 76.28856658936 76.90502929688 77.52056884766 78.13503265381 78.74822235107 79.35994720459 79,96999359131 80.57807922363 81.18393707275 81.78732299805 82.38787078857 82.98529052734 83.57922363281 84.16934967041 84.75533294678 85.33688354492 85.91387939453 86.48602294922 87.04913330078 87.60555267334 594.8359985352 589.2813720703 583.7028808594 578.0803222656 572.4254760742 566.7421264648 561.0355224609 555.3098754883 549.5700073242 543.8198242188 538.0637207031 532.3046264648 526.5479736328 520.7968139648 515.0576782227 509.3341064453 503.6351013184 497.9649963379 492.3344116211 486.7489013672

```
481.220703125 475.7561035156 470.3687133789 465.0643005371 459.8613891602
454.7683105469 449.8055114746 444.979095459 440.3187866211 435.8367919922
431.5516052246 427.4619140625 423.5794067383 419.8670959473 416.3835144043
413.099395752 410.1012878418 407.3301086426 404.9855041504 403.0238037109
401.7308044434 401.0393981934 401.2793884277 402.4948120117 404.1329956055
407.0892028809 404.8642883301 390.8107910156 374.2244873047 365.5943908691
358.3138122559 347.7166137695 338.9520874023 336.1918029785 336.5462036133
337.1253967285 337.009185791 332.8266906738 328.4107055664 326.8002929688
325.8356933594 322.7973937988 320.7107849121 322.4224853516 327.2070922852
336.516204834 345.7687988281 348.8942871094 352.8481140137 363.9572143555
376.4902038574 388.7561035156 396.3432922363 393.3193969727 387.0703125
381.8057861328 379.3793945312 382.3363952637 387.0245056152 390.3792114258
389.5650024414 380.8330078125 371.0497131348 368.1973876953 367.3320007324
366.570892334 362.942199707 351.3342895508 341.1492004395 342.5812072754
343.9536132812 335.5028991699 320.2179870605 296.729095459 270.3522033691
246.483795166 219.7388000488 186.0446014404 147.5102996826 106.625 67.36711120605
35.05619812012 11.68381977081 -1.06078195572 -6.43141078949 -8.08629226685
-6.7657828331 -2.96527600288 1.120658993721 2.674381971359 3.335925102234
3.853302955627 4.323512077332 5.289128780365 6.496365070343 7.706869125366
9.252963066101 11.75327968597 13.55916023254 12.79718017578 11.74359989166
12.24067974091 13.69557952881 16.63022041321 18.82847976685 17.6309299469
15.61874961853 14.70911026001 14.12534046173 13.80239009857 13.82647037506
14.1944103241 15.05171012878 16.65059089661 17.57851982117 16.1556892395
14.26883983612 13.3744096756 13.211810112 14.07721042633 14.89274024963
14.39151954651 13.88642978668 14.42463970184 15.54146003723 17.10730934143
18.93391036987 20.78302001953 22.45045089722 23.57266998291 23.8763999939
23.01498031616 21.39575004578 19.48744010925 17.54179000854 15.96175003052
14.76253032684 14.04304981232 13.775639534 13.92255020142 14.42920017242
15.22879981995 16.19714927673 17.20892906189 18.18226051331 18.95809936523
19.54612922668 19.87343025208 19.9647808075 19.85494995117 19.57653045654
19.21747970581 18.75053977966 18.18409919739 17.52968978882 16.76944923401
15.9797296524 15.24561023712 14.48696041107 13.64960956573 12.69859027863
11.60381984711 10.33961963654 8.908935546875 7.192031860352 5.123611927032
2.527086019516 -.928628027439 -4.2534031868 -6.74246311188 -8.03444290161
-7.37588787079 -5.80769777298 -4.05463981628 -2.23529195786 -.807226002216
.4195530116558\ 1.487923979759\ 2.389018058777\ 3.115019083023\ 3.895008087158
5.011216163635 6.16242313385 7.120580196381 8.03862285614 9.013927459717
10.03785037994 11.13764953613 12.22667980194 13.25372982025 14.2127199173
15.05916976929 15.81830978394 16.54916000366 17.06674957275 17.15835952759
17.10677909851 17.19173049927 17.04713058472 16.49875068665 15.1553401947
12,46928024292 9,046497344971 5,326103210449 1,441319942474 -25,2021102905
-32.9669494629 -43.1433105469 -52.0984992981 -60.2227897644 -66.8490600586
-71.1938171387 -74.0287399292 -76.2005386353 -77.4223175049 -77.6646194458
-76.9253082275 -74.6254730225 -70.9359512329 -65.9259414673 -59.6679611206
-52.3181610107 -46.0926895142 -43.9270401001 -43.6394195557 -43.5468406677
-43.7705612183 -43.6957206726 -43.6224212646 -43.7577400208 -43.9179191589
```

```
-43.9435195923 -43.9795417786 -44.0916786194 -44.1450881958 -43.9534492493
-43.6166114807 -43.1359710693 -42.5410308838 -41.9280090332 -41.3062896729
-40.7546882629 -40.1948204041 -39.5246696472 -38.7310295105 -37.7807884216
-36.6743507385 -35.3867683411 -34.0918197632 -32.849861145 -31.6887302399
-30.6701507568 -29.7958507538 -29.3308506012 -28.7234401703 -27.3032608032
-25.687210083 -24.3783607483 -23.1818809509 -22.1061096191 -21.0611801147
-19.9042205811 -18.6216392517 -17.1462097168 -15.3478002548 -13.0788602829
-10.2003602982 -6.48199892044 -2.09119606018 3.015503883362 8.230939865112
13.00072956085 17.26841926575 20.66637992859 23.40267944336 25.45903968811
27.04142951965 28.38479995728 29.65418052673 31.06546020508 32.52914810181
33.98805999756 35.37387084961 36.64012908936 37.76477813721 38.72386932373
39.53499984741 40.21171951294 40.76218032837 41.19324111938 41.53213882446
41.80574035645 42.02666854858 42.21649169922 42.38394927979 42.54713821411
42.7159614563 42.90921020508 43.13457107544 43.41133117676 43.74024963379
44.13758850098 44.60049057007 45.14228820801 45.75424957275 46.43368911743
47.16349029541 47.91424179077 48.6777305603 49.43019866943 50.17443847656
50.90985107422 51.63555908203 52.35213088989 53.05952835083 53.75846862793
54.44924926758 55.1323890686 55.80849075317 56.47814941406 57.1420211792
57.80078125 58.45497894287 59.10523986816 59.75196838379 60.3956489563
61.03652954102 61.67496871948 62.31111907959 62.94525909424 63.57751083374
64.20810699463 64.83715820312 65.46488189697 66.09140777588 66.71691894531
67.34150695801 67.96534729004 68.58850097656 69.21106719971 69.83309173584
70.45464324951 71.07569122314 71.6962890625 72.31638336182 72.9359664917
73.55497741699 74.17333221436 74.79093933105 75.40770721436 76.02352142334
76.63822174072 77.25166320801 77.8636932373 78.47408294678 79.08262634277
79.68908691406 80.29319763184 80.8946762085 81.49321746826 82.08853149414
82.6802520752 83.26809692383 83.8517074585 84.43081665039 85.0053024292
85.57430267334 86.13865661621 86.69657897949
595.0930175781 589.578125 583.9998168945 578.3571166992 572.6837768555
566.978515625 561.2454223633 555.4893188477 549.713684082 543.9229736328
538.1204833984 532.3098144531 526.4949951172 520.6795043945 514.8687133789
509.0667114258 503.2803955078 497.5148925781 491.7785949707 486.0777893066
480.4218139648 474.8179016113 469.2760925293 463.803894043 458.4140930176
453.1160888672 447.922088623 442.8392944336 437.8926086426 433.1021118164
428.4684143066 423.9883117676 419.6658935547 415.4881896973 411.4703979492
407.5928955078 403.8828125 400.3164978027 396.9761047363 393.8764953613
391.067199707 388.580291748 386.1411132812 383.7684936523 379.6411132812
373.0115966797 364.2372131348 353.0119934082 341.8460083008 332.5382080078
324.2797851562 316.4896850586 310.8992004395 308.3653869629 307.5694885254
307.5466003418 307.8082885742 306.0278015137 304.5661010742 305.0928039551
305.2041015625 303.6416931152 303.0911865234 305.7807006836 310.4075012207
316.9887084961 322.8999938965 325.4119873047 327.6785888672 333.1455078125
341.2470092773 351.7597961426 359.1091003418 356.1086120605 350.9728088379
349.8570861816 352.3593139648 357.415802002 363.3056030273 369.6146850586
372.990814209 369.9106140137 365.5976867676 364.837310791 365.5697021484
367.9255065918 367.8775024414 361.5227050781 356.7990112305 361.4755859375
```

```
364.1879882812 354.2344970703 336.3330993652 312.6849975586 286.3757019043
261.0559082031 234.095199585 204.4689941406 171.8460998535 133.3919067383
93.54982757568 57.31549072266 28.55073928833 13.39550018311 6.931581020355
4.712409973145 4.910758018494 5.81959104538 7.404304981232 8.497239112854
9.353671073914 10.09926986694 10 57594013214 10.45884037018 10.6364402771
11.92115020752 13.39667034149 14.46193981171 14.7937297821 14.06474971771
13.42673969269 13.99604988098 15.39426040649 17.55270957947 18.94734954834
17.96957015991 16.21966934204 15.05556964874 14.31735992432 14.12508010864
14.2722196579 14.58010005951 15.27628040314 16.34095954895 16.79966926575
15.74934959412 14.28526973724 13.38566970825 13.12397003174 13.5330696106
13.8761100769 13.54199028015 13.3039598465 13.87065029144 14.99853992462
16.5486907959 18.40493011475 20.43199920654 22.5158996582 24.53613090515
25.39034080505 23.78911018372 21.14435005188 18.70651054382 16.48382949829
14.78026008606 13.54294967651 12.7831697464 12.47821998596 12.59527015686
13.07034015656 13.8432598114 14.77186012268 15.73536968231 16.6603603363
17.40114021301 17.88215065002 17.92613983154 17.69599914551 17.35584068298
16.92277908325 16.461769104 15.91314029694 15.22585010529 14.45586013794
13.63529968262 12.77995967865 11.91421985626 11.00347995758 10.01819038391
8.860969543457 7.47783613205 5.802208900452 3.777198076248 1.498232960701
-.914421975613 -3.58145403862 -6.69799995422 -9.77094173431 -12.3501300812
-13.82654953 -13.629940033 -12.2022600174 -10.2285499573 -8.12431716919
-6.38757419586 -4.8945851326 -3.57002806664 -2.3599460125 -1.28785705566
-.152317002416 1.283972978592 2.60759305954 3.424333095551 4.175508022308
5.250648021698 6.486107826233 7.78915977478 9.083835601807 10.3235502243
11.48429012299 12.4986000061 13.39976024628 14.20018005371 14.79673957825
15.10958003998 15.29951953888 15.50119018555 15.49927997589 15.11509990692
14.06344032288 12.01795005798 9.410154342651 6.586130142212 3.637679100037
-22.4587593079 -30.3764705658 -38.2868385315 -46.2671890259 -54.1280517578
-61.3354911804 -66.954498291 -71.1964263916 -74.8534927368 -77.5042266846
-78.8708877563 -78.9910964966 -77.2072372437 -73.9625167847 -69.7130584717
-64.1692123413 -57.1338386536 -50.8162612915 -47.7425918579 -46.4248085022
-45.795501709 -45.6149787903 -45.4447402954 -45.3938484192 -45.5040283203
-45.6786308289 -45.783908844 -45.90417099 -46.0515708923 -46.1522598267
-46.0829315186 -45.8185806274 -45.2877006531 -44.5785293579 -43.8027305603
-43.0241394043 -42.3713989258 -41.7277603149 -40.986869812 -40.1494102478
-39.184261322 -38.1192893982 -36.9473800659 -35.7797889709 -34.6724891663
-33.6099281311 -32.605381012 -31.6894302368 -30.9788208008 -30.2372398376
-29.1713504791 -27.8201904297 -26.2935390472 -24.7504692078 -23.4872207642
-22.3619499207 - 21.1643009186 - 19.8272590637 - 18.25922966 - 16.3768291473 - 14.07833004
-11.336139679 -8.08853530884 -4.02103900909 1.429584026337 7.248351097107
12.50220966339 17.19219017029 20.88188934326 23.77425003052 25.91514968872
27.48588943481 28.70141029358 29.87184906006 31.39742088318 32.99723052979
34.48680114746 35.8673286438 37.10363006592 38.19029998779 39.1157913208
39.89543151855 40.54116821289 41.06517028809 41.47708892822 41.79946899414
42.05191040039 42.2472114563 42.40243911743 42.52917098999 42.64580154419
42,76530838013 42.90591049194 43.07807159424 43.29970932007 43.57696914673
```

```
43.92457962036 44.34550094604 44.8500289917 45.41564941406 46.03823852539
46.70022964478 47.37995147705 48.07522964478 48.76573181152 49.45325088501
50.14165878296 50.82968139648 51.51630020142 52.20098114014 52.88264083862
53.56103134155 54.23513031006 54.90525817871 55.57106018066 56.23295974731
56.8910484314 57.54571914673 58.19720840454 58.84579086304 59.49171829224
60.13516998291 60.77632141113 61.4153213501 62.0523109436 62.68740081787
63.32077026367 63.95251846313 64.58281707764 65.2117767334 65.83957672119
66.46630096436 67.09208679199 67.71700286865 68.34116363525 68.9645614624
69.58728790283 70.20932769775 70.83071136475 71.45139312744 72.07134246826
72.69051361084 73.30883026123 73.92622375488 74.54257202148 75.15776824951
75.77168273926 76.38414764404 76.99504089355 77.60414886475 78.21124267578
78.81611633301 79.41850280762 80.0181427002 80.61472320557 81.20794677734
81.79750823975 82.38310241699 82.96437835693 83.54107666016 84.11311340332
84.68019104004 85.23812866211 85.78922271729
595.5864257812 590.01171875 584.4094238281 578.7573852539 573.0667724609
567.3402709961 561.5820922852 555.7958984375 549.9854125977 544.1538696289
538.3051147461 532.4415283203 526.5676269531 520.6857299805 514.8010864258
508.9169921875 503.0400085449 497.1741027832 491.3270874023 485.5039978027
479.7135009766 473.9610900879 468.2561035156 462.6041870117 457.0156860352
451.4971008301 446.0582885742 440.7015075684 435.4497070312 430.3234863281
425.3139038086 420.4067993164 415.6098022461 410.915802002 406.3099060059
401.7620849609 397.2656860352 392.8034057617 388.345489502 383.9307861328
379.3438110352 374.7150878906 369.2112121582 362.9697875977 354.0940856934
340.1769104004 326.6590881348 319.9328918457 314.5262145996 305.290802002
296.9223022461 292.6646118164 290.2286987305 287.3810119629 285.4578857422
285.0203857422 285.2561035156 284.2276916504 283.6997070312 284.9396972656
286.1159973145 286.2449951172 286.9487915039 290.1423950195 293.9224853516
297.3989868164 300.3272094727 303.1185913086 305.5798950195 308.000213623
312.0697937012 319.5494995117 325.794708252 324.0043029785 321.4595947266
323.8387145996 328.2886962891 331.9009094238 336.6430969238 344.1737976074
350.7092895508 353.2549133301 353.9348144531 354.7864074707 356.5739135742
361.5519104004 366.6117858887 368.1860961914 369.8012084961 376.7618103027
378.9383850098 367.2605895996 347.6976013184 324.4392089844 298.862487793
272.344909668 246.4515991211 221.9951019287 194.153793335 156.9696960449
116.7268981934 79.1614074707 47.60105895996 29.73930931091 20.69535064697
16.83209037781 16.35561943054 14.53907966614 13.36892986298 14.00436019897
15.15104961395 16.27329063416 16.83004951477 15.81093978882 14.84181976318
15.92700004578 17.06855964661 16.56044006348 15.72496986389 15.48056983948
15.75168037415 16.6224899292 17.86441993713 18.93473052979 19.3819694519
18.90154075623 17.84124946594 16.71917915344 16.03800964355 16.13923072815
16.6123790741 17.00814056396 17.24662017822 17.23111915588 17.05643081665
16.62228012085 16.04258918762 15.26791954041 14.58063030243 14.09657001495
13.83495044708 13.67751026154 13.84471035004 14.50086021423 15.52954006195
17.01613998413 18.79991912842 20.86366081238 23.06101989746 25.56467056274
26.72810935974 24.43827056885 20.95873069763 18.25580978394 15.88191986084
14.13409042358 12.93400001526 12.1369304657 11.78612995148 11.83699035645
```

```
12.24472999573 12.94029998779 13.82242965698 14.759349823 15.59265995026
16.22183990479 16.48909950256 16.20307922363 15.66211032867 15.11598968506
14.52458000183 13.9623298645 13.33586978912 12.52540969849 11.65268039703
10.78120994568 9.851667404175 8.838870048523 7.743715763092 6.563852787018
5.193356990814 3.583026885986 1.561293005943 -.945136010647 -3.68502497673
-6.29887914658 -8.89610385895 -11.5082197189 -13.9471797943 -16.0867595673
-17.4374809265 -17.7343292236 -16.980890274 -15.37541008 -13.4034700394 -11.580739975
-9.88241863251 -8.32602024078 -6.87539720535 -5.4933347702 -4.09881496429
-2.46393299103 -1.04460203648 -.358440995216 0.265477001667 1.443385958672
2.839595079422 4.28865814209 5.788620948792 7.272034168243 8.634165763855
9.810383796692 10.78907966614 11.63376045227 12.34062004089 12.91508960724
13.36353969574 13.63646030426 13.65890026093 13.31912994385 12.52845001221
11.17632961273 9.433680534363 7.497241020203 5.220016956329 -18.3281402588
-25.963350296 -32.7333106995 -39.9017791748 -47.1783790588 -54.1879997253
-60.5215606689 -66.2996368408 -72.0649108887 -76.7406082153 -79.3268432617
-80.0606689453 -78.5157165527 -75.4418106079 -71.8495635986 -67.075302124
-60.9341888428 -55.068901062 -51.3026809692 -48.9198799133 -47.5879707336
-47.0471916199 -46.8533401489 -46.9606895447 -47.166519165 -47.4517707825
-47.7152404785 -47.9791984558 -48.1479988098 -48.2483787537 -48.2165489197
-47.9682502747 -47.3571281433 -46.5321884155 -45.635269165 -44.7281799316
-43.9859008789 -43.2639808655 -42.4468193054 -41.5697593689 -40.598739624
-39.5745391846 -38.4951591492 -37.4210395813 -36.3804206848 -35.3563690186
-34.3532218933 -33.341758728 -32.316860199 -31.2829608917 -30.3928794861
-29.3387794495 -27.7705593109 -26.1594600677 -24.8761196136 -23.6707706451
-22.389629364 -20.9708003998 -19.2855205536 -17.3160991669 -14.9686403275
-12.2591600418 -9.32532596588 -5.43596982956 .4560599923134 6.912230014801
12.62086963654 17.64133071899 21.49835968018 24.42543029785 26.60264968872
28.19205093384 29.31909942627 30.40648078918 32.017578125 33.70664978027
35.17473983765 36.50716018677 37.68576812744 38.71255874634 39.59379959106
40.3342590332 40.94347000122 41.43556976318 41.82117080688 42.1176109314
42.33602142334 42.49263000488 42.60235977173 42.67924118042 42.7425994873
42.80545043945 42.8889503479 43.00342941284 43.16954040527 43.39387893677
43.6930809021 44.06806182861 44.52967071533 45.05630111694 45.63888931274
46.24747085571 46.85940933228 47.4779586792 48.10076141357 48.73389053345
49.377368927 50.03009033203 50.68888092041 51.35279083252 52.01852035522
52.68589019775 53.35174179077 54.01663970947 54.67898178101 55.33929824829
55,99689102173 56.65217971802 57.30490112305 57.95537185669 58.6035194397
59.24950027466 59.89332962036 60.53512954712 61.1749382019 61.81287002563
62,44898986816 63.0834312439 63.71630096436 64.34771728516 64.9778213501
65,60668182373 66,23444366455 66,86115264893 67,48690795898 68,11173248291
68,73567199707 69.35872650146 69.98092651367 70.60222625732 71.22258758545
71.84195709229 72.46028137207 73.07746124268 73.69342041016 74.3080368042
74.92118835449 75.53273010254 76.14251708984 76.75035095215 77.3560333252
77.95934295654 78.56004333496 79.15783691406 79.75248718262 80.34368133545
80.93110656738 81.51448822021 82.09348297119 82.66780853271 83.23741912842
83.80145263672 84.3607635498 84.91354370117
```

596.0844116211 590.5565185547 584.9580078125 579.2877807617 573.5811157227 567.8348999023 562.0524291992 556.2371826172 550.3922119141 544.520690918 538.6253051758 532.708984375 526.7750244141 520.8256835938 514.8654174805 508.8973083496 502.9263916016 496.9569091797 490.9946899414 485.0448913574 479.1135864258 473.2066955566 467.3304138184 461.4905090332 455.6932983398 449.9448852539 444.2499084473 438.612487793 433.0439147949 427.5563964844 422.1408996582 416.7943115234 411.5032043457 406.2565917969 401.0176086426 395.7517089844 390.4248962402 385.0252990723 379.4435119629 373.6563110352 367.4226074219 360.7471923828 352.986114502 344.020904541 332.7896118164 318.2568969727 305.4096069336 298.1243896484 292.6069946289 284.8479919434 277.8804931641 274.5455932617 272.792388916 270.8434143066 269.237701416 268.7785949707 269.0497131348 268.9609985352 269.3204040527 270.5791015625 272.0232849121 272.9888000488 274.3948059082 277.1238098145 279.7688903809 281.7976989746 283.696685791 285.6520996094 287.4349060059 288.8085021973 291.0394897461 296.0304870605 301.4393920898 303.8233947754 305.5888061523 307.5898132324 309.6708068848 311.7990112305 315.5469055176 322.674987793 330.5757141113 335.9515075684 339.1677856445 339.8078918457 341.3469848633 347.8207092285 356.8135986328 365.2856140137 372.0780029297 377.3008117676 376.1758117676 365.4989929199 347.5504150391 323.403503418 297.2645874023 273.3909912109 251.9028930664 233.0829925537 210.0502929688 175.0301055908 136.811706543 105.0969009399 76.67182922363 50.1533203125 31.35861968994 25.80577087402 25.27419090271 22.31064033508 19.79927062988 19.21125984192 19.65867996216 20.22402000427 20.32266998291 19.44150924683 18.47130966187 18.64270973206 18.90854072571 18.36224937439 17.88937950134 18.12643051147 19.04470062256 20.54954910278 22.03063964844 22.79740905762 22.9496307373 22.51362991333 21.5892906189 20.11240959167 19.28112030029 20.29775047302 21.71841049194 22.37858009338 22.18600082397 20.86062049866 19.83219909668 20.25057029724 20.68824005127 19.64447021484 18.1141204834 16.90737915039 16.15766906738 15.91777992249 16.16927909851 16.64418029785 17.38431930542 18.69632911682 20.29191017151 22.09494018555 23.94473075867 25.53469085693 25.89909934998 23.78244972229 20.66976928711 18.04530906677 15.77987003326 14.13049983978 13.00185966492 12.20497989655 11.77095985413 11.72420978546 12.00973033905 12.57322978973 13.37324047089 14.36902999878 15.16250038147 15,33631038666 15,0908203125 14,56266021729 13,87668037415 13,17798995972 12.4603395462 11.75983047485 11.00547981262 10.10781955719 9.166927337646 8.227569580078 7.201686859131 6.065437793732 4.81190776825 3.394191026688 1.83887898922 .1864800006151 -1.91569304466 -4.71858787537 -7.73150396347 -10.5346803665 -13.116350174 -15.5355300903 -17.6697406769 -19.4211406708 -20.6313991547 -20.9667205811 -20.5136604309 -19.2670707703 -17.5663204193 -15.8725004196 -14.167140007 -12.5736503601 -11.0359096527 -9.55883598328 -8.09961605072 -6.56600093842 -5.23591184616 -4.36642313004 -3.52628302574 -2.33144903183 -.920337021351 .6121760010719 2.27755188942 4.093040943146 5.749372005463 6.929940223694 7.852492809296 8.772117614746 9.629062652588 10.37996006012 10.99341011047 11.38710975647 11.50510978699 11.33580970764 10.87413978577 10.01793956757 9.002034187317 8.072140693665 5.751955986023 -10.1269702911 -17.8926696777 -25.4320297241 -32.7160682678 -39.7591400146

```
-46.5102310181 -52.3547210693 -58.7621307373 -67.9147567749 -75.9910430908
-79.469543457 -80.1802368164 -78.4725799561 -75.1733627319 -71.4090881348
-66.8319473267 -61.6430397034 -56.6590805054 -53.0897293091 -50.5094299316
-48.8877601624 -48.1555900574 -48.0356292725 -48.3094596863 -48.6817588806
-49.1139411926 -49.5277290344 -49.9009017944 -50.1618003845 -50.2910881042
-50.22397995 -49.9173812866 -49.2851905823 -48.4343185425 -47.486831665
-46.5127296448 -45.6339683533 -44.7749404907 -43.8833999634 -42.962348938
-41.9799118042 -40.9720191956 -39.9531707764 -38.9381904602 -37.9487304688
-36.9487190247 -35.9211807251 -34.803478241 -33.5828285217 -32.2793388367
-30.849319458 -29.4801807404 -28.3557300568 -27.2777309418 -26.1411800385
-24.9249095917 -23.56731987 -22.0157699585 -20.2035198212 -18.0853290558
-15.5853595734 -12.6934900284 -9.38604736328 -5.12828397751 .7450169920921
7.25505399704 13.49339962006 18.92416000366 22.67548942566 25.39098930359
27.54590988159 29.20104980469 30.48883056641 31.70031929016 33.18885040283
34.70169067383 36.06364822388 37.29182815552 38.38262939453 39.33898162842
40.15858078003 40.84938049316 41.41534042358 41.86864089966 42.21694946289
42.47378921509 42.64859008789 42.75606155396 42.81122970581 42.83002853394
42.83166885376 42.83180999756 42.85171127319 42.90430831909 43.00981140137
43.17707824707 43.42213058472 43.74739837646 44.16254043579 44.65464019775
45.22579956055 45.80828094482 46.3358001709 46.85897827148 47.41646957397
47.99996185303 48.60506820679 49.22785186768 49.86378097534 50.51023101807
51,16318893433 51.82141113281 52,48104095459 53,14176177979 53,80175018311
54.46099853516 55.11864089966 55.77474975586 56.42895889282 57.08135986328
57,73178863525 58.38029098511 59.02679824829 59.67136001587 60.31394958496
60.95465087891 61.59350967407 62.23059844971 62.86600875854 63.4998588562
64.13223266602 64.76322937012 65.39295196533 66.02146148682 66.64881896973
67.27506256104 67.90023040771 68.52430725098 69.14733886719 69.7692565918
70.39003753662 71.0096206665 71.62796020508 72.24495697021 72.86054992676
73.474609375 74.08701324463 74.69763183594 75.30632781982 75.91291809082
76.51719665527 77.11894989014 77.71797180176 78.31398010254 78.90670776367
79.49588012695 80.0811920166 80.66237640381 81.23909759521 81.8111114502
82.3783416748 82.94049835205 83.4934463501 84.03942108154
596.8422851562 591.2521972656 585.6311035156 579.9550170898 574.2338256836
568.4694213867 562.6643066406 556.8215942383 550.9434814453 545.0328979492
539.0922241211 533.1234741211 527.1298217773 521.1129150391 515.0765991211
509.0232849121 502.957611084 496.8825073242 490.803314209 484.7237854004
478.6489868164 472.5834960938 466.5317993164 460.4988098145 454.487701416
448.5032958984 442.5469970703 436.6239013672 430.7322998047 424.8764038086
419.0481872559 413.2572937012 407.4627075195 401.654296875 395.766998291
389,7810974121 383.611114502 377.2900085449 370.5860900879 363.5078125
355,7088928223 347.282989502 337.6987915039 327.0401916504 315.3452148438
302,8765869141 291,7968139648 283,1937866211 276,3763122559 269,7695922852
264.4558105469 261.4941101074 259.783996582 258.5891113281 257.8810119629
257.6770935059 257.9952087402 258.4811096191 259.2864990234 260.2377929688
261.3857116699 262.7601013184 264.2605895996 266.1950073242 267.8659973145
269.3309936523 270.6236877441 271.9938049316 273.2911071777 274.4560852051
```

```
276.2749938965 279.5487976074 284.2401123047 290.4200134277 295.6852111816
296.266998291 295.7112121582 296.4056091309 299.0173950195 305.0950927734
312.3221130371 318.7287902832 323.536895752 324.2369995117 325.7869873047
333.3453979492 343.7781982422 355.6856079102 365.2630004883 368,1264038086
364.5491027832 356.5421142578 342.5566101074 320.1644897461 296.2641906738
275.9278869629 257.4772949219 240.9618988037 220.4653930664 187.275604248
152.5292053223 129.2960968018 106.1283035278 73.09172821045 45.12292098999
36.84624862671 35.40188980103 30.86067008972 27.25242996216 25.39616012573
24.52989959717 24.01874923706 23.57765007019 23.2058506012 22.81341934204
22.61582946777 22.53833007812 22.56142044067 23.03652954102 24.12409973145
25.78568077087 27.61553001404 29.24115943909 29.80183982849 29.64814949036
29.47579956055 28.85187911987 27.26182937622 26.52259063721 28.26333999634
30.31181907654 31.18642044067 31.05183029175 29.01417922974 27.28914070129
28.30772972107 29.27515983582 27.67720031738 25.41662025452 23.59300041199
22.16361045837 21.47027015686 21.13522911072 20.77382087708 20.9079208374
21.96393966675 23.43379020691 24.97507095337 26.09748077393 26.35063934326
25.52799987793 23.46624946594 20.93622016907 18.66696929932 16.78339004517
15.32157039642 14.17860984802 13.30420017242 12.70584964752 12.49773979187
12.60124969482 12.96492958069 13.54393005371 14.43422031403 15.05836963654
14.73390007019 14.01858043671 13.33269023895 12.55125999451 11.75351047516
10.92057991028 10.08769035339 9.21102809906 8.195889472961 7.158992767334
6.061141014099\ 4.930065155029\ 3.728064060211\ 2.290775060654\ .5968009829521
-1.29647600651 -3.05011200905 -5.11507892609 -7.96552705765 -11.0131998062
-13.8284101486 -16.3994808197 -18.7064495087 -20.620759964 -22.0737400055
-23.0185909271 -23.3072891235 -22.9958591461 -22.1009101868 -20.7862796783
-19.3448104858 -17.7887802124 -16.2797603607 -14.7896404266 -13.3464097977
-11.9701900482 -10.6585302353 -9.45715808868 -8.3628282547 -7.26699304581
-6.06467580795 -4.71162223816 -3.18824696541 -1.48582398891 .5052189826965
2.343065977097 3.497245073318 4.430625915527 5.566740989685 6.619177818298
7.525802135468 8.240436553955 8.712473869324 8.974828720093 9.019407272339
8.891156196594 8.449405670166 7.876197814941 7.770586013794 5.881926059723
-2.59898900986 -9.9792470932 -18.001789093 -25.7121391296 -32.3481292725
-38.6149406433 -43.6412010193 -50.4019508362 -62.7650985718 -74.018119812
-78.3741531372 -78.5845184326 -76.3668518066 -72.3864212036 -68.2598724365
-63.9941596985 -59.9706001282 -56.3304100037 -53.4720993042 -51.2898292542
-49.7449493408 -48.9848098755 -48.9440307617 -49.3737602234 -49.9326591492
-50.5683403015 -51.158870697 -51.6933784485 -52.0489387512 -52.2287101746
-52.0870094299 -51.6759490967 -51.017288208 -50.1592216492 -49.2107810974
-48.2004089355 -47.2101898193 -46.229511261 -45.269569397 -44.3077087402
-43.2967987061 -42.2971191406 -41.3142700195 -40.3462600708 -39.3879394531
-38.3809509277 -37.3176002502 -36.1247291565 -34.7920799255 -33.2812004089
-31.3247699738 -29.6051998138 -28.9031791687 -28.3661003113 -27.3648109436
-26.1320209503 -24.6807098389 -22.9897403717 -21.0438709259 -18.75922966
-16.0731201172 -12.8330001831 -8.88839530945 -4.14629983902 1.665642976761
8.002891540527 14.44295024872 20.13010978699 23.74510955811 26.26803016663
28.48217964172 30.2626991272 31.78922080994 33.15763092041 34.49935913086
```

```
35.77754974365 36.99267959595 38.11079025269 39.11476898193 40.00283813477
40.76295852661 41.40687942505 41.92847061157 42.34360122681 42.6467590332
42.85800933838 42.97790145874 43.02745819092 43.0181388855 42.96944046021
42.90174102783 42.83134078979 42.78289031982 42.76824951172 42.81079864502
42.91765975952 43.1063117981 43.37804031372 43.74319839478 44.1904296875
44.74129867554 45.29782104492 45.75447845459 46.20259857178 46.71175003052
47.25505065918 47.82677078247 48.42544174194 49.04222106934 49.67612075806
50.31893920898 50.97011184692 51.62451934814 52.28224182129 52.94041824341
53.59925842285 54.25720977783 54.91447067261 55.57024002075 56.22468185425
56.87736129761 57.52836990356 58.17747879028 58.82474899292 59.47005081177
60.11346054077 60.75495910645 61.39463043213 62.03253936768 62.66873931885
63.30335998535 63.93643951416 64.56809234619 65.19835662842 65.82730865479
66.45496368408 67.0813369751 67.70644378662 68.33027648926 68.95279693604
69.57401275635 70.19380950928 70.81215667725 71.4289932251 72.04419708252
72.65769195557 73.26936340332 73.87906646729 74.48667907715 75.09201812744
75.6949005127 76.29512023926 76.89246368408 77.48668670654 78.07750701904
78.66468048096 79.24788665771 79.82689666748 80.4013671875 80.97106933594
81.53592681885 82.09509277344 82.64951324463 83.19731903076
597.6052856445 592.0692749023 586.4564208984 580.7650146484 575.0313110352
569.2504882812 563.4249267578 557.5563964844 551.6469726562 545.6989746094
539.7141113281 533.6943969727 527.641784668 521.5582885742 515.4462280273
509.3082885742 503.1474914551 496.9668884277 490.7698059082 484.5599975586
478.3405151367 472.1152954102 465.8869018555 459.6589050293 453.4320983887
447,2099914551 440,9910888672 434,7780151367 428,5633850098 422,3485107422
416.1221008301 409.8882141113 403.6017150879 397.2398986816 390.7405090332
384.0723876953 377.1564025879 369.9773864746 362.3598937988 354.2504882812
345.4307861328 335.8557128906 325.3539123535 313.837310791 302.0545043945
290.1694946289 279.4448852539 271.2922058105 264.790802002 259.3320007324
255.2984924316 252.8943939209 251.4803924561 250.6965026855 250.4562988281
250.4649047852 250.7935943604 251.4380950928 252.245803833 253.0805053711
254.0839996338 255.3488006592 256.6655883789 258.0264892578 259.1939086914
260.2102966309 261.1976013184 262.1955871582 263.2969970703 264.5436096191
266.2146911621 268.8724975586 273.0855102539 279.1724853516 284.3380126953
285.7546081543 285.4888000488 285.8316955566 287.8103942871 292.1108093262
297.5029907227 303.2995910645 308.6612854004 311.9383850098 315.638092041
322.3291931152 330.7437133789 339.1423950195 346.3174133301 351.2297058105
351,1700134277 344,9189147949 334,9761962891 322,4667053223 307,5093078613
288.8815002441 268.7702026367 248.1092071533 224.2521057129 193.8574981689
164.8108062744 146.1145019531 126.3687973022 96.78881835938 69.41261291504
55.96873092651 49.21981048584 42.48466873169 37.16157150269 33.57099914551
31.22178077698 29.58824920654 28.73774909973 28.61334991455 29.02879905701
30.19466972351 31.47952079773 31.88743972778 32.8595085144 35.61315917969
38.53499984741 40.01303100586 40.94596862793 41.15037918091 40.8256187439
40.9451713562 40.90242004395 40.46612930298 40.80733108521 42.03623962402
43.34917068481 44.62377929688 45.18671035767 44.0645904541 42.98025131226
43.28762817383 43.27143859863 41.44091033936 38.91740036011 36.356300354
```

```
33.92860031128 31.86610984802 29.85905075073 27.47228050232 26.05514907837
27.01046943665 28.73638916016 29.97759056091 30.45166969299 29.76704978943
28.01914978027 24.88146972656 21.85157012939 20.2555809021 19.20189094543
17.95219039917 16.72382926941 15.65709018707 14.78915023804 14.31140041351
14.14157009125 14.18715000153 14.37926959991 14.66849040985 14.74536037445
14.26679992676 13.52140045166 12.7074098587 11.83360958099 10.94274997711
10.00574970245 9.082777023315 8.089800834656 6.909691810608 5.672391891479
4.333172798157 3.050626993179 1.97765994072 .5423570275307 -1.71714198589
-4.2309718132 -6.38885116577 -8.57591915131 -11.1425504684 -13.8445501328
-16.5034694672 -18.9679107666 -21.060300827 -22.7324695587 -23.9613494873
-24.7419300079 -25.016620636 -24.8521308899 -24.2071094513 -23.2173309326
-22.0446796417 -20.7214107513 -19.3896598816 -18.0481395721 -16.7462501526
-15.5145597458 -14.3733501434 -13.2600498199 -12.1676301956 -11.0421600342
-9.85854911804 -8.58988380432 -7.17236614227 -5.59972906113 -3.86371994019
-2.19835495949 -.902760028839 \ .3408749997616 \ 1.916880011559 \ 3.368197917938
4.351708889008 5.05840921402 5.581665039062 5.948719978333 6.187705993652
6.340213775635 6.367290019989 6.323391914368 6.563244819641 5.158565998077
.0861269980669 -6.52341985703 -12.9773302078 -19.5352897644 -25.1745204926
-30.54088974 -35.6586990356 -43.491859436 -57.5891609192 -70.5602722168
-75.7206726074 -75.6995620728 -71.7982406616 -66.346786499 -62.2511482239
-58.9192695618 -56.2919807434 -54.1879997253 -52.4278793335 -50.9926605225
-49.9495010376 -49.4442901611 -49.5191001892 -50.0231208801 -50.8456802368
-51.7417182922 -52.5320510864 -53.2310218811 -53.7421607971 -54.0007896423
-53.8129997253 -53.3008308411 -52.5719299316 -51.6739501953 -50.7018890381
-49.6633796692 -48.628868103 -47.5938987732 -46.5811882019 -45.5646514893
-44.4976615906 -43.4683799744 -42.5439605713 -41.6455192566 -40.7104911804
-39.7017402649 -38.6013183594 -37.3756599426 -36.0152816772 -34.4812202454
-32.6980285645 -31.1766300201 -30.3712692261 -29.708820343 -28.6359100342
-27.2704296112 -25.6924495697 -23.8679103851 -21.7711791992 -19.3083992004
-16.4082698822 -12.8223199844 -8.40109443665 -3.33450889587 2.568973064423
8.791766166687 14.89457988739 20.34004020691 24.13946914673 26.90453910828
29.24367904663 31.1925907135 32.86363983154 34.29801177979 35.60496902466
36.77112960815 37.88365936279 38.9171295166 39.84717941284 40.67168045044
41.38196182251 41.98070907593 42.46311950684 42.83599853516 43.09497070312
43.25345993042 43.31460952759 43.29735946655 43.21612930298 43.09144973755
42.94614028931 42.79870986938 42.674949646 42.58868026733 42.56325912476
42.60646820068 42.73524856567 42.94916915894 43.25588989258 43.6449508667
44.11825180054 44.60765075684 45.04615020752 45.48577880859 45.96995925903
46.48828887939 47.03575897217 47.61326980591 48.22008895874 48.84748077393
49.48463058472 50.13074874878 50.78197860718 51.43759155273 52.09508895874
52.7540512085 53.4129486084 54.07164001465 54.72927856445 55.38584136963
56.0408782959 56.69438171387 57.34608078003 57.99597167969 58.64390945435
59.28993988037 59.93399810791 60.57616043091 61.21644973755 61.85494995117
62.49171829224 63.12683105469 63.76034927368 64.39232635498 65.02281188965
65.65181732178 66.27937316895 66.90545654297 67.53008270264 68.15321350098
68,77480316162 69.39479827881 70.01316070557 70.62978363037 71.24462127686
```

```
71.85753631592 72.46846008301 73.07723999023 73.68376159668 74.28784942627
74.88932800293 75.4880065918 76.08368682861 76.67611694336 77.26503753662
77.85019683838 78.43132781982 79.00816345215 79.58038330078 80.14778900146
80.71029663086 81.26767730713 81.81575775146 82.35675048828
598.6489257812 593.0499267578 587.4166259766 581.7236938477 575.9796142578
570.1848754883 564.3408203125 558.4489746094 552.5106811523 546.5275268555
540.5006713867 534.4318847656 528.3223876953 522.173828125 515.9879760742
509.7668151855 503.512512207 497.2276000977 490.9140930176 484.5752868652
478.2124023438 471.8291931152 465,425201416 459,0042114258 452,5635986328
446.1069030762 439.6274108887 433.12890625 426.5971984863 420.0369873047
413.4234924316 406.7666015625 400.0032043457 393.1234130859 386.0444946289
378.7650146484 371.1637878418 363.2551879883 354.8546142578 345.9851989746
336.4493103027 326.2752990723 315.4444885254 303.8807067871 292.3221130371
280.8095092773 270.5972900391 262.966796875 257.1712036133 252.6894073486
249.6244049072 247.6557006836 246.5796966553 246.2012023926 246.178604126
246.1988067627 246.4317016602 247.0390014648 247.7640075684 248.43409729
249.1587982178 250.116897583 251.1000061035 252.0679016113 252.932800293
253.825302124 254.708404541 255.5948028564 256.6846923828 258.2410888672
260.3015136719 262.8774108887 266.4140014648 271.0505981445 275.2825012207
277.9348144531 279.3739929199 280.7466125488 282.0812072754 283.8512878418
287.1740112305 292.3723144531 298.549987793 304.3215942383 310.1878967285
316.484588623 322.4472961426 324.9827880859 327.3978881836 334.3333129883
339.4906921387 336.6650085449 332.4237060547 331.2809143066 325.3570861816
307.7907104492 283.5380859375 256.1604003906 227.2637023926 198.7247009277
173.563293457 157.158493042 140.8865966797 117.9334030151 94.95570373535
78.31083679199 65.64756774902 55.83382034302 48.76544189453 43.54890060425
39.98225021362 37.23020935059 35.99591827393 36.42943954468 38.24628829956
41.45444107056 44.54201889038 45.86367034912 46.50902938843 46.65832138062
46.08055114746 45.30513000488 44.81103897095 44.60649871826 44.42636871338
42.98231887817 42.82714080811 50.93252944946 56.24641036987 60.40063858032
60.74235153198 62.43315124512 64.04286193848 64.08558654785 63.3941116333
62.69844818115 61.44118881226 59.35660171509 56.52600097656 53.15460968018
49.51749038696 45.82027053833 42.07799911499 37.7106590271 34.56240081787
35.06740188599 36.57556915283 37.15652084351 36.97521972656 35.59181976318
33.12297058105 29.17215919495 25.55374908447 24.38147926331 23.79177093506
22.26226043701 20.69208908081 19.33830070496 18.16220092773 17.40780067444
16.86045074463 16.51365089417 16.22592926025 15.80177021027 15.25823974609
14.63638973236 13.89134979248 12.94270038605 11.92008972168 10.94299983978
9,930075645447 8,988484382629 7,933898925781 6,605286121368 5,124372005463
3,360848903656 1.706900000572 .5236660242081 -1.06041204929 -3,76207399368
-6.76925182343 -9.25114917755 -11.5046596527 -13.7575902939 -16.0297393799
-18.4301795959 -20.6863307953 -22.527759552 -23.9641609192 -25.0285606384
-25.7136707306 -26.0116901398 -25.9670391083 -25.5485095978 -24.8506603241
-23.9740791321 -22.9448604584 -21.87541008 -20.7732696533 -19.6928901672
-18.6512794495 -17.6760292053 -16.7026100159 -15.7011899948 -14.6582202911
-13.564740181 -12.4092903137 -11.1443195343 -9.81391239166 -8.47625923157
```

```
-7.13153219223 -5.80594682693 -4.31124591827 -2.3338060379 -.477573990822
.6292319893837 1.372787952423 2.011552095413 2.523499011993 2.963885068893
3.370563983917 3.772864103317 4.027620792389 4.411014080048 3.334136962891
-.231435999274 -5.02923202515 -10.0031900406 -15.0104999542 -19.2131595612
-23.6227092743 -28.5720100403 -36.2756996155 -50.2302284241 -63.1751899719
-68.3402481079 -68.3843917847 -63.6616210938 -57.7050018311 -54.4531097412
-52.470790863 -51.4257392883 -50.8202209473 -50.3257484436 -49.8336410522
-49.4678115845 -49.3472595215 -49.5069618225 -50.1082496643 -51.2241096497
-52.4651603699 -53.5867195129 -54.5563087463 -55.185760498 -55.492729187
-55.2303085327 -54.5740509033 -53.7776985168 -52.8317108154 -51.8532791138
-50.8310089111 -49.8076286316 -48.7780990601 -47.7507781982 -46.7226905823
-45.6266403198 -44.5853004456 -43.6977386475 -42.8407592773 -41.9088401794
-40.8959693909 -39.7794494629 -38.5471687317 -37.2112998962 -35.8144302368
-34.4137611389 -33.1505889893 -32.1279792786 -31.1204891205 -29.844499588
-28.3374099731 -26.6433506012 -24.679189682 -22.405620575 -19.7359008789
-16.6034202576 -12.8220901489 -8.21268844604 -2.81125402451 3.367254018784
9.624176025391 15.23332023621 20.07036972046 23.92649078369 27.02580070496
29.61750030518 31.76190948486 33.55939102173 35.05228042603 36.36791992188
37.50738143921 38.59077835083 39.58800888062 40.47904968262 41.27608108521
41.9584197998 42.54030990601 42.99319839478 43.33868026733 43.55067825317
43.65795898438 43.65040969849 43.55913162231 43.39474105835 43.18381881714
42.95225143433 42.71910095215 42.51557922363 42.35250091553 42.25830078125
42.23593902588 42.30569076538 42.4610786438 42.70959854126 43.0323600769
43.41772079468 43.83950042725 44.27396011353 44.72805023193 45.2059211731
45.71173095703 46.24351119995 46.80731964111 47.407081604 48.03052902222
48.66286087036 49.30603027344 49.95508956909 50.609790802 51.26715087891
51.92686843872 52.58697891235 53.24739074707 53.90697097778 54.56575012207
55.22311019897 55.87905883789 56.53324890137 57.18566894531 57.83612823486
58.4846496582 59.13114929199 59.77568054199 60.4182510376 61.05892181396
61.69775009155 62.33478927612 62.97010040283 63.60369873047 64.23565673828
64.86595916748 65.49463653564 66.1216583252 66.74701690674 67.37069702148
67.99266052246 68.61283111572 69.2311630249 69.84757232666 70.46199798584
71.07433319092 71.68448638916 72.29232025146 72.8977432251 73.50054931641
74.10063171387 74.69776916504 75.29176330566 75.8823928833 76.46939849854
77.05255889893 77.63159179688 78.20625305176 78.7762298584 79.34134674072
79.90151977539 80.45593261719 81.00554656982 81.54847717285
599.6983032227 594.1608276367 588.5410766602 582.8367919922 577.0848999023
571.2786865234 565.4190063477 559.5065917969 553.5421142578 547.5266113281
541.4605712891 535.3455200195 529.1818237305 522.9711303711 516.7139892578
510.4124145508 504.0674133301 497.6810913086 491.254486084 484.7898864746
478.2875976562 471.7499084473 465.1755065918 458.5664978027 451.9190063477
445.2343139648 438.5050964355 431.7311096191 424.8995056152 418.0083007812
411.0362854004 403.9830932617 396.7951965332 389.450012207 381.8869934082
374.0822143555 365.9559936523 357.4855041504 348.5718994141 339.1784057617
329.2594909668 318.7959899902 307.9274902344 296.6812133789 285.6239013672
275.0284118652 265.6447143555 258.3440856934 252.7832946777 248.7928924561
```

```
246.2261962891 244.9152984619 244.4246063232 244.4205932617 244.4976043701
244.1044006348 243.9015045166 244.5977935791 245.4199066162 245.7635040283
246.0668945312 246.7189941406 247.4821929932 248.2415924072 249.0202941895
249.8638000488 250.7743988037 251.7913970947 253.0556945801 254.7268981934
256.8609008789 259.5939941406 262.8523864746 266.7593994141 270.8724975586
274.9177856445 278.3457946777 280.9309082031 281.6925048828 279.6155090332
279.9453125 288.2811889648 298.1583862305 302.1885986328 306.1972961426
316.7499084473 325.4737854004 323.1484069824 320.7880859375 327.4884033203
335.850189209 340.2312927246 344.9573974609 350.9661865234 349.2738952637
331.383392334 302.9289855957 269.9790039062 236.8524017334 206.9143066406
182.0597991943 165.3616027832 150.7671966553 133.1985931396 114.8854980469
98.19463348389 82.96085357666 70.2495880127 60.96625900269 55.49826049805
51.79932022095 47.62807846069 45.69739151001 48.26694869995 52.97986984253
57.5724105835 61.77967071533 65.24318695068 68.79135131836 72.86363220215
72.6643371582 72.97512054443 71.58492279053 68.57626342773 72.07245635986
73.84783935547 77.45333862305 80.60447692871 81.67961883545 82.87906646729
82.53708648682 85.29237365723 88.25538635254 87.83321380615 86.04467010498
85.06558990479 83.58152008057 80.87238311768 77.24194335938 72.672706604
67.64237976074 62.80968093872 58.04256057739 53.09524154663 49.2387008667
47.9557800293 47.70484161377 47.22975921631 46.30825042725 44.27944946289
41.45553970337 37.98432922363 34.81000900269 33.0002784729 31.41333961487
28.70503997803 26.09049034119 24.47199058533 23.18145942688 21.96932029724
20.92523956299 20.14847946167 19.43413925171 18.53860092163 17.56019020081
16.51754951477 15.45353031158 14.23939037323 13.01161956787 11.94097995758
10.91071033478 9.999835014343 8.941780090332 7.493312835693 5.663914203644
3.253669977188 .8964840173721 -1.08734202385 -3.31231188774 -5.99994897842
-8.8454208374 -11.3253297806 -13.4319400787 -15.521730423 -17.5971794128
-19.6773204803 -21.6280593872 -23.1794700623 -24.3629302979 -25.2684803009
-25.8978805542 -26.2484607697 -26.347530365 -26.1721096039 -25.7770195007
-25.2041702271 -24.4927997589 -23.7208003998 -22.9026508331 -22.0861797333
-21.2789802551 -20.5144996643 -19.7299098969 -18.8964996338 -18.0128803253
-17.0804004669 -16.0995197296 -15.0442895889 -13.9786701202 -12.9365901947
-11.8940696716 -10.9509897232 -9.65707015991 -7.57539510727 -5.48586893082
-4.061191082 -3.00616502762 -2.12317705154 -1.36900305748 -.685720980167
-7.1797997e-02.4701769948006.7945050001144.9668409824371.2887569963932
-2.26495409012 -5.59886217117 -9.00424194336 -12.4897298813 -15.4733200073
-18.4255905151 -21.1264801025 -26.1846904755 -36.9952888489 -47.3072090149
-51.5147399902 -51.8349609375 -48.992061615 -45.661190033 -44.7068595886
-45.0094108582 -45.8682403564 -46.8228797913 -47.6198806763 -48.0956306458
-48.2117805481 -48.3149108887 -48.5959815979 -49.3567199707 -50.8823394775
-52.5904502869 -54.2665100098 -55.6671218872 -56.36536026 -56.6127891541
-56.2662506104 -55.4557914734 -54.5490684509 -53.5659217834 -52.6059799194
-51.6414489746 -50.6740188599 -49.6947898865 -48.7109985352 -47.7250404358
-46.7266998291 -45.7582588196 -44.8422889709 -43.939540863 -43.0168914795
-42.0292396545 -40.9329605103 -39.7440986633 -38.463809967 -37.1836395264
-35.9485397339 -34.7384109497 -33.6073989868 -32.3938903809 -30.999540329
```

```
-29.4135398865 -27.5869407654 -25.4668598175 -22.9877300262 -20.1191997528
-16.8114299774 -13.0090999603 -8.7563867569 -3.43022608757 3.821504116058
10.91644001007 15.83917999268 19.74242973328 23.33149909973 26.52166938782
29.37178039551 31.79458999634 33.72716140747 35.30308914185 36.67374038696
37.85054016113 38.96799087524 39.99509048462 40.91603851318 41.73038101196
42.43688964844 43.02959823608 43.48843002319 43.81781005859 43.99893188477
44,05186843872 43.976978302 43.80224990845 43.5474395752 43.24024963379
42.91312026978 42.58773040771 42.29750061035 42.05535125732 41.88882827759
41.80144882202 41.81045913696 41.90916061401 42.10232925415 42.36891174316
42.69750976562 43.07934951782 43.49436950684 43.94498062134 44.42058944702
44.92221069336 45.45386123657 46.01615142822 46.60921859741 47.22520065308
47.85456085205 48.49570083618 49.14416122437 49.79888916016 50.45706939697
51.11800003052 51.77978897095 52.4421081543 53.10385894775 53.76488876343
54.42461013794 55.08295059204 55.73957061768 56.39440917969 57.04726028442
57.69813919067 58.34693908691 58.99369812012 59.63840103149 60.28113937378
60.92190170288 61.56076049805 62.19775009155 62.83288955688 63.46622848511
64.09774780273 64.72746276855 65.35534667969 65.98140716553 66.60558319092
67.22785186768 67.84813690186 68.46640777588 69.08257293701 69.69654846191
70.30827331543 70.91761779785 71.52449798584 72.1287689209 72.73030853271
73.32894897461 73.9245223999 74.51682281494 75.10563659668 75.69072723389
76.27185821533 76.84879302979 77.42127227783 77.98901367188 78.55182647705
79.10970306396 79.66235351562 80.20561981201 80.74170684814
601.0455932617 595.4462280273 589.8095703125 584.1090698242 578.3519897461
572.5374145508 566.6649780273 560.7352294922 554.7476196289 548.703125
542.6015014648 536.4436035156 530.2293701172 523.9600219727 517.6356201172
511.2575073242 504.8258056641 498.3427124023 491.8074035645 485.2225952148
478.5862121582 471.9009094238 465.1625976562 458.3742980957 451.5282897949
444.6275939941 437.6596984863 430.6276855469 423.5118103027 416.315612793
409.0083007812 401.5983886719 394.0245056152 386.2807006836 378.2969055176
370.0728149414 361.5260009766 352.6662902832 343.4065856934 333.7385864258
323.6762084961 313.2202148438 302.5989990234 291.8551025391 281.5289001465
271.9205932617 263.4389038086 256.4132080078 250.9573974609 247.1266021729
244.7805938721 243.8471069336 243.6923980713 243.8200073242 243.8316040039
243.0090942383 242.366897583 243.1024017334 244.0110015869 244.1166992188
244.1371002197 244.6006011963 245.2127990723 245.9208068848 246.7077026367
247.616897583 248.670501709 250.0399932861 251.6479034424 253.5055999756
255.8197021484 258.7504882812 261.9896850586 265.3778991699 269.5562133789
275.1600036621 280.7481994629 285.1570129395 286.9491882324 283.4534912109
282.5505065918 293.9829101562 307.1586914062 308.4385986328 310.9906921387
326.9674987793 338.7958984375 331.9242858887 324.5504150391 330.5676879883
342.2019042969 353.4533996582 362.7016906738 369.9226074219 367.5284118652
348.1810913086 318.3999023438 283.330291748 247.4393005371 216.0312042236
190 058303833 171 608001709 157.0975036621 143.6632995605 130.1208953857
115.0282974243 99.83453369141 86.13375854492 75.30829620361 69.81240081787
66.54398345947 61.49562072754 59.29666900635 63.91093063354 70.68305969238
75.81392669678 81.24681091309 87.33463287354 90.85848999023 98.37748718262
```

```
102.0226974487 103.1237030029 97.68482971191 90.77403259277 94.83630371094
104.6240997314 108.236000061 111.6209030151 109.085899353 109.5661010742
109,1250991821 112,5708999634 115,3551025391 113,332901001 110,2667999268
109.0243988037 107.4483032227 104.1619033813 99.75023651123 94.07025909424
87.88997650146 82.18952178955 76.58556365967 71.24598693848 66.80695343018
63.68305969238 61.60079956055 59.78876876831 57.8441696167 55.12971115112
52.12142181396 49.38317871094 46.91524887085 44.54217147827 41.70259857178
37.57006072998 33.51354980469 31.328540802 29.76926994324 28.04491043091
26.52783966064 25.32998085022 24.1942691803 22.8491191864 21.46537971497
20.01729011536 18.49209022522 16.80344963074 15.21881008148 14.00821971893
13.02624034882 12.19363021851 11.18229961395 9.789349555969 7.726585865021
4.737727165222 1.304043054581 -2.04525589943 -5.08585691452 -7.55609989166
-9.66307830811 -11.7816801071 -13.8755302429 -16.0925807953 -18.1854000092
-20.0007400513 -21.5352497101 -22.7504501343 -23.7478809357 -24.571390152
-25.2252197266 -25.6762599945 -25.9591999054 -26.0385494232 -25.9547195435
-25.7053909302 -25.3347892761 -24.8987197876 -24.4039802551 -23.8865699768
-23.3522205353 -22.8335399628 -22.2831802368 -21.6752300262 -21.0158596039
-20.2955703735 -19.5391101837 -18.7238006592 -17.9112091064 -17.1163597107
-16.3325099945 -15.7720403671 -14.8340101242 -12.8950395584 -10.7759895325
-9.12803268433 -7.74562501907 -6.57990121841 -5.57887506485 -4.66469478607
-3.89504909515 -3.28845596313 -3.01987290382 -3.15651702881 -3.99681591988
-5.64923286438 -7.70054006577 -9.75105476379 -11.7525501251 -13.5623102188
-15.2154798508 -15.624830246 -17.6195201874 -24.3720703125 -31.2795791626
-34.1542015076 -35.0605201721 -34.7983703613 -34.4713897705 -35.6677398682
-37.587020874 -39.5439109802 -41.6545600891 -43.6631393433 -45.228931427
-46.0936317444 -46.5626792908 -47.0913887024 -47.9880599976 -49.6780509949
-51.9285087585 -54.4799499512 -56.4835014343 -57.2360191345 -57.0620307922
-56.4530487061 -55.5836906433 -54.6706085205 -53.7412605286 -52.8754806519
-52.0290412903 -51.1734809875 -50.3115196228 -49.4277000427 -48.5551185608
-47.6960411072 -46.8309516907 -45.8880615234 -44.9350891113 -44.0152587891
-43.0571899414 -42.0037994385 -40.8867797852 -39.696849823 -38.5012893677
-37.3426017761 -36.1517181396 -34.916519165 -33.5710411072 -32.1054801941
-30.4552097321 -28.5267505646 -26.2652492523 -23.5833892822 -20.4925003052
-17.0049190521 -13.1164598465 -9.16733646393 -4.09734916687 3.844263076782
11.49011993408 15.63272953033 18.69984054565 22.06504058838 25.28989982605
28.4197101593 31.09620094299 33.18741989136 34.82284164429 36.32252120972
37.65892028809 38.91194915771 40.06731033325 41.09334182739 42.00494003296
42.78749084473 43.45138168335 43.93825912476 44.28303909302 44.43450164795
44.43965911865 44.28588867188 44.01884841919 43.65935897827 43.24420166016
42.81206130981 42.3850402832 42.00527954102 41.6798210144 41.44424819946
41.29333877563 41.24813079834 41.2956199646 41.44179916382 41.66728973389
41.95896911621\ 42.31312942505\ 42.71160125732\ 43.15481185913\ 43.62722015381
44.13206863403 44.66987991333 45.2361907959 45.82511138916 46.43539047241
47.06246948242 47.70301818848 48.35155105591 49.00716018677 49.66648864746
50.32899856567 50.99258041382 51.65692901611 52.32080078125 52.98408126831
53.646068573 54.30669021606 54.96557998657 55.62268066406 56.277759552 56.930809021
```

```
57.58174133301 58.23056030273 58.87726974487 59.52188110352 60.16445922852
60.80500030518 61.44356155396 62.08012008667 62.71474075317 63.34737014771
63.97806167603 64.60674285889 65.23342132568 65.85801696777 66.48055267334
67.10090637207 67.71906280518 68.33490753174 68.94841766357 69.55947113037
70.16799926758 70.7738571167 71.37698364258 71.97720336914 72.57438659668
73.16835784912 73.75894165039 74.34591674805 74.92907714844 75.50817871094
76.08299255371 76.65328216553 77.21880340576 77.77931976318 78.33484649658
78.88453674316 79.42936706543 79.96748352051
602.4000244141 596.8696289062 591.2526245117 585.5457763672 579.7866210938
573.9666137695 568.0850830078 562.1412963867 556.1345825195 550.0650024414
543.9318237305 537.7352294922 531.4749755859 525.1514892578 518.7645263672
512.3151245117 505.8024902344 499.2283935547 492.5914001465 485.8930969238
479.1311035156 472.3066101074 465.4155883789 458.4585876465 451.4289855957
444.326385498 437.1406860352 429.8702087402 422.4999084473 415.0267028809
407.4287109375 399.7034912109 391.8100891113 383.7326965332 375.4295959473
366.884185791 358.059387207 348.9455871582 339.5148010254 329.7473144531
319.7185974121 309.4601135254 299.1953125 289.0224914551 279.3652038574
270.5282897949 262.6596984863 256.0620117188 250.779006958 247.016998291
244.6168060303 243.4340057373 242.9360961914 242.6157073975 242.221496582
241.4378967285 240.8999938965 241.3323059082 242.041305542 242.4792938232
242.8524932861 243.307800293 243.8975067139 244.7220001221 245.6602020264
246.6036987305 247.8251953125 249.7429046631 251.9151000977 254.1584014893
256.8500976562 260.1221008301 263.4294128418 266.3472900391 270.692199707
278.3736877441 287.1521911621 294.6648864746 299.8935852051 302.0736083984
305.8106079102 316.349395752 327.9804992676 332.0480957031 338.9162902832
358.8193054199 371.2703857422 357.4273071289 343.3116149902 351.4379882812
367.5694885254 379.6557922363 385.2781066895 381.4027099609 369.0777893066
350.1937866211 324.1401062012 290.4248962402 255.1755981445 224.1125030518
197.7115936279 178.2382049561 163.5048980713 151.5402984619 140.6842956543
128.5505981445 115.9204025269 103.9983978271 94.1372833252 88.18744659424
84.44188690186 80.82697296143 80.02082061768 84.19219970703 89.97160339355
94.49417877197 100.3956985474 110.0641021729 119.9095001221 124.9291992188
128.1165008545 132.1439971924 134.0599060059 134.9839935303 135.6540985107
137.4226074219 141.6083068848 143.4338989258 142.9671020508 144.1029968262
146.0619049072 146.3273010254 144.7176971436 140.8589019775 136.7902069092
134.4049987793 131.9671020508 128.1900939941 123.3077011108 117.2764968872
110.6641998291\ 104.0076980591\ 97.15622711182\ 90.11847686768\ 84.0179901123
80.5267868042 78.06376647949 74.91058349609 71.59652709961 68.02797698975
64.56965637207 61.86106109619 59.73363113403 58.06895828247 55.29212188721
49.9044303894 44.31768035889 40.73886871338 38.12900924683 35.92126083374
34.06324005127 32.39451980591 30.74007987976 28.76119995117 26.82356071472
25.23218917847 23.43557929993 20.81851005554 18.41791915894 17.20266914368
16.48203086853 15.68974971771 14.78302001953 13.80535984039 11.92498016357
8.402514457703 3.793977975845 -1.66907000542 -6.17914199829 -7.7978720665
-8.51767730713 -10.2046804428 -12.4368896484 -15.2616300583 -17.8278007507
-19.2416992188 -20.1597099304 -21.1057090759 -22.0022792816 -22.8405799866
```

```
-23.5937099457 -24.2262096405 -24.7441997528 -25.1217193604 -25.3722305298
-25.4854698181 -25.4871501923 -25.4069690704 -25.2565994263 -25.0655193329
-24.8377609253 -24.6018505096 -24.3215293884 -23.9782104492 -23.572719574
-23.09623909 -22.5724906921 -22.0074100494 -21.4300708771 -20.8582496643
-20.274520874 -19.7412490845 -18.8879508972 -17.3523292542 -15.5710096359
-13.9840297699 -12.5166301727 -11.2273397446 -10.0738697052 -9.00564956665
-8.10067558289 -7.38370895386 -7.05241203308 -7.20757102966 -7.96559476852
-9.7171421051 -11.3154296875 -12.0035495758 -12.4325504303 -13.1640501022
-13.8550195694 -13.9374198914 -14.9552698135 -19.0615196228 -23.6189804077
-25.844329834 -27.3769607544 -28.0274295807 -28.5396003723 -29.4055404663
-30.494550705 -31.8944206238 -34.0126686096 -37.3150596619 -40.4998893738
-42.5092697144 -43.8399391174 -44.8913192749 -46.0226287842 -47.3834609985
-49.801700592 -54.2808418274 -57.8946800232 -57.9507598877 -56.5658683777
-55.566619873 -54.7057914734 -53.9505195618 -53.241230011 -52.5837211609
-51.9406204224 -51.2710800171 -50.5802993774 -49.8866004944 -49.1862602234
-48.4465408325 -47.6505889893 -46.7757492065 -45.8572387695 -44.9345817566
-43.98046875 -42.9660797119 -41.9059410095 -40.799041748 -39.6759796143
-38.5670204163 -37.3882598877 -36.1095504761 -34.6964912415 -33.1308708191
-31.3975200653 -29.4702606201 -27.1597099304 -24.2644691467 -20.9047298431
-17.1559906006 -13.0520401001 -8.68962287903 -3.50200200081 3.293108940125
9.648113250732 13.41092014313 16.34837913513 19.72170066833 23.20192909241
26.73385047913 29.76765060425 31.86391067505 33.48696136475 35.18788909912
36.82028961182 38.31369018555 39.68748855591 40.92972946167 42.01678085327
42.95896911621 43.74089050293 44.31187057495 44.68824005127 44.84059143066
44.79861068726 44.56686019897 44.19347000122 43.72068023682 43.18669891357
42.64028930664 42.10717010498 41.63198852539 41.22528076172 40.92078018188
40.71459960938 40.62223052979 40.6315612793 40.74214172363 40.9387512207
41.20764923096 41.54418945312 41.93278884888 42.37015151978 42.84268951416
43.3508682251 43.89165878296 44.45975112915 45.0502281189 45.66064834595
46.28792190552 46.9289894104 47.57857894897 48.23534011841 48.89627075195
49,56048965454 50.22602081299 50.89241027832 51.55842971802 52.22385025024
52.88800048828 53.55076980591 54.211769104 54.8709487915 55.52806091309
56,18310928345 56.83597183228 57.48667907715 58.13520050049 58.78155136108
59.42575836182 60.06784820557 60.70782852173 61.3456993103 61.98147964478
62.61513900757 63.24668121338 63.87606811523 64.50327301025 65.12825012207
65.75095367432 66.37132263184 66.98928070068 67.60478973389 68.21775817871
68.82810974121 69.43575286865 70.04058837891 70.64250946045 71.24137878418
71.83706665039 72.4294128418 73.01824188232 73.60336303711 74.18456268311
74.76161193848 75.33428955078 75.90238189697 76.46563720703 77.02387237549
77.57707214355 78.125 78.66349029541 79.19474029541
604.0667724609 598.4769287109 592.8472900391 587.1505126953 581.3922729492
575.5703735352 569.6832275391 563.7296142578 557.707824707 551.6173706055
545,4570922852 539.2269287109 532.9254760742 526.5534057617 520.1094970703
513.594909668 507.0079040527 500.350189209 493.6188964844 486.816192627
479.9375915527 472.9854125977 465.9525146484 458.8414916992 451.6420898438
444.3568115234 436.9713134766 429.4883117676 421.8882141113 414.1740112305
```

```
406.3193969727 398.3294067383 390.1654968262 381.8268127441 373.2746887207
364.5082092285 355.5022888184 346.2640075684 336.7916870117 327.0768127441
317.2355041504 307.3024902344 297.5104064941 287.9176940918 278.8934020996
270.661895752 263.3409118652 257.125 252.0588989258 248.2765045166 245.6067962646
243.8473052979 242.662902832 241.6101989746 240.724395752 240.0610961914
239.6941070557 239.7926940918 240.2355041504 240.9898071289 241.7854003906
242.3034973145 242.8952026367 243.8157958984 244.9248046875 245.9432983398
247.4497070312 250.1515960693 253.1257019043 256.1729125977 259.3505859375
262.6818847656 266.4303894043 269.5614929199 274.699005127 283.9408874512
294.7344970703 304.3403930664 313.934387207 324.0964050293 334.5557861328
345.003112793 353.6885070801 358.8075866699 365.9036865234 384.74609375
397.390411377 380.6405944824 362.9631958008 372.3887939453 387.3283996582
394.6487121582 394.1003112793 378.3828125 356.8836975098 340.3045959473
319.8673095703 289.9977111816 257.68359375 228.283996582 202.8641052246
183.0626068115 168.0798034668 156.6071929932 147.1522064209 137.7012939453
128.4230041504 119.5027008057 111.8815994263 106.3974990845 102.7985992432
101.0640029907 101.5390014648 104.4051971436 109.3665008545 113.6607971191
120.5183029175 133.4947052002 145.0032958984 148.0946960449 150.5323944092
160.411605835\ 169.1490936279\ 169.5984039307\ 169.0229949951\ 174.3479003906
178.741104126 174.891998291 170.700302124 174.6748046875 178.4772033691
175.2727966309 170.1062011719 165.574798584 161.2444000244 157.9403991699
154.6011047363 150.6212005615 145.7848968506 139.6246032715 132.7256011963
125.4639968872 117.8279037476 109.4728012085 102.3315963745 99.27203369141
96.60990142822 91.61408233643 86.51373291016 81.93830108643 78.45757293701
75.595703125 73.15870666504 71.74954223633 69.14086151123 62.97792053223
56.30791091919 51.69382095337 48.08654022217 45.43885040283 43.37916946411
41,26837921143 39.14496994019 36.54769897461 34.01539993286 32.18383026123
30.10869979858 26.67337989807 23.5168800354 22.22874069214 21.52421951294
20.51350021362 19.49489021301 18.81129074097 17.17753982544 13.42061042786
8.241960525513 1.39265704155 -4.22273015976 -5.07964801788 -4.8590388298
-6.55854082108 -9.05470752716 -12.4853200912 -15.5487804413 -16.7245998383
-17.3001499176 -18.2078208923 -19.1396102905 -20.0822505951 -21.0300693512
-21.8911991119 -22.7029495239 -23.4024391174 -24.0113506317 -24.4990692139
-24.8886108398 -25.1850605011 -25.4022808075 -25.5635604858 -25.6669101715
-25.7450504303 -25.7695808411 -25.7222595215 -25.6035308838 -25.396150589
-25.128610611 -24.8117599487 -24.4658107758 -24.0945892334 -23.6526794434
-23.084859848 -22.2981204987 -21.2283000946 -19.9374408722 -18.5680007935
-17.1690006256 -15.8725204468 -14.6579303741 -13.5194501877 -12.5538902283
-11.763879776 -11.3223304749 -11.3629798889 -11.8903503418 -13.5566396713
-14.9688796997 -14.769780159 -14.2410297394 -14.3003501892 -14.5461902618
-14.9609699249 -15.9239902496 -18.2800006866 -21.0424404144 -22.9362602234
-24.6652297974 -25.5216293335 -25.984500885 -25.7688503265 -25.5634498596
-25.9988498688 -27.4968395233 -31.3907794952 -35.6532783508 -38.6354293823
-40.9689903259 -42.6968193054 -44.1059684753 -45.1047210693 -47.0819206238
-52.549030304 -57.2227592468 -56.6988105774 -54.6452293396 -53.7149505615
-52.9461708069 -52.4560203552 -52.0598602295 -51.6793708801 -51.2813186646
```

```
-50.855670929 -50.4407501221 -49.99451828 -49.5091896057 -48.9004707336
-48.1977806091 -47.4195404053 -46.5769805908 -45.6752586365 -44.736289978
-43.7670707703 -42.7752799988 -41.7442703247 -40.6837005615 -39.6095199585
-38.4496994019 -37.1744194031 -35.74243927 -34.1198997498 -32.3043708801
-30.361530304 -28.0120201111 -24.9419498444 -21.3670005798 -17.4008598328
-13.0043201447 -8.10192584991 -2.89667010307 2.439970016479 7.254981994629
10.58810043335 13.48095035553 16.77112960815 20.19689941406 23.85154914856
27.04043960571 29.20672035217 31.03421020508 33.18339157104 35.299949646
37.17259979248 38.82892990112 40.37511062622 41.76808929443 42.95323181152
43.94575881958 44.63122940063 45.07291030884 45.22103881836 45.13296890259
44,80849838257 44.31790924072 43.71646118164 43.04930114746 42.37759017944
41.72687149048 41.15414810181 40.6632194519 40.29919052124 40.04531097412
39,92116928101 39,90763092041 40.00138092041 40.188621521 40.44968032837
40.78184127808 41.16522979736 41.6012802124 42.07429122925 42.58578872681
43.1283416748 43.69882965088 44.29222869873 44.90544128418 45.53443145752
46.17663955688 46.8274307251 47.48559951782 48.14805984497 48.81396102905
49.48128890991 50.1495513916 50.81750106812 51.48487091064 52.15097045898
52,81563949585 53,47853088379 54,13954162598 54,79846954346 55,45528030396
56.10987854004 56.76226043701 57.41239929199 58.06029891968 58.70598983765
59.34944915771 59.99071884155 60.6297492981 61.26657104492 61.90113830566
62.53343963623 63.16342926025 63.79108047485 64.41634368896 65.03914642334
65.65944671631 66.27718353271 66.89228057861 67.50466918945 68.1142578125
68.7209777832 69.32472229004 69.92539978027 70.52288818359 71.1170501709
71.7077331543 72.2947769165 72.87801361084 73.45720672607 74.03220367432
74.60272979736 75.16860961914 75.72960662842 76.28552246094 76.83637237549
77.38131713867 77.92141723633 78.45472717285
605.7420043945\ 600.228515625\ 594.6251220703\ 588.9276733398\ 583.1740112305
577.3538208008 571.4650268555 565.5054931641 559.4733276367 553.3671264648
547.1849975586 540.9265136719 534.5900268555 528.1754760742 521.6817016602
515.1090087891 508.4556884766 501.7226867676 494.9071960449 488.0101013184
481.0273132324 473.9594116211 466.8005981445 459.5508117676 452.2020874023
444.7538146973 437.1955871582 429.5260925293 421.7322998047 413.8118896484
405.7491149902 397.5416870117 389.1715087891 380.633392334 371.9125976562
363.0021972656 353.9071044922 344.634185791 335.2106018066 325.6453857422
316.0535888672 306.5010986328 297.1624145508 288.1440124512 279.6860046387
272.0010986328 265.1271972656 259.2405090332 254.3014984131 250.395904541
247.3365020752 244.9940032959 243.1246032715 241.4075927734 240.06590271
239.1983032227 238.7232055664 238.6333007812 238.9145050049 239.5052947998
240.2077941895 240.7377929688 241.3238067627 242.1694030762 243.3251953125
244.7523956299 247.0220031738 250.7154998779 254.8191986084 259.254699707
263.3316040039 265.859588623 269.2825927734 275.3564147949 283.3158874512
292.3879089355 302.533203125 312.2741088867 324.3309936523 341.3539123535
358.5616149902 373.0718994141 380.8973999023 376.8186035156 372.4961853027
380.1335144043 386.915802002 381.8019104004 373.9368896484 371.9251098633
371.2760925293 371.3692932129 366.2244873047 350.6994018555 332.5913085938
318.8261108398 302.9234008789 277.9666137695 249.6197052002 223.2254943848
```

```
200.0072021484 182.5420074463 169.1298065186 158.6307067871 150.1790008545
142.0395050049 134.6945037842 128.1446075439 122.9944992065 120.4921035767
119.2587966919 118.1131973267 118.2801971436 121.1538009644 126.9702987671
135.4089050293 146.5798950195 160.2355041504 169.8141937256 168.5603027344
167.7062988281 178.2854003906 189.0278930664 189.3869018555 186.6125030518
188.3347015381 189.7722930908 187.8240966797 186.3088989258 188.5364990234
190.0077972412 187.8643951416 184.6448974609 182.6307067871 180.4692993164
176.8957977295 172.8990936279 170.0939941406 166.345199585 159.3238983154
151.4494934082 144.779800415 137.9022979736 130.049697876 123.5756988525
121.3935012817 118.2220001221 109.1181030273 99.94362640381 95.61814880371
93.32956695557 90.12966918945 86.63709259033 83.57823181152 79.65795898438
73.69506835938 67.51487731934 62.9436416626 59.24200057983 56.45948028564
54.26845932007 51.95272064209 49.49208068848 46.60567092896 43.69152832031
41.12574005127 38.37665939331 34.93801879883 31.78837013245 29.89100074768
28.45638084412 26.7693195343 25.23596000671 24.26297950745 22.66378974915
19.358959198 14.75298023224 8.905244827271 4.1231508255 2.848896026611
2.289712905884 -.135882005095 -3.36140799522 -6.85141086578 -9.85841655731
-11.545999527 -12.660900116 -13.8367395401 -15.003279686 -16.2136993408
-17.4328994751 -18.6143798828 -19.7628307343 -20.8482704163 -21.8476104736
-22.7191791534 -23.4963302612 -24.2041893005 -24.8261909485 -25.3539905548
-25.8041400909 -26.2215595245 -26.575340271 -26.8426399231 -27.021490097
-27.1005096436 -27.09141922 -27.0161991119 -26.883430481 -26.7025508881
-26.4238796234 -26.0312805176 -25.5053901672 -24.7857303619 -23.876209259
-22.7690296173 -21.5347309113 -20.3241691589 -19.138759613 -18.0358104706
-17.0779399872 -16.3130493164 -15.8092298508 -15.6536798477 -15.7439203262
-16.1697998047 -16.610080719 -16.8962593079 -17.1047801971 -17.2972507477
-17.7181892395 -18.4637107849 -19.3431491852 -20.5859394073 -21.9586906433
-23.2549095154 -24.6134605408 -25.5131893158 -25.9034690857 -25.7487297058
-25.4810390472 -25.5893192291 -26.6406097412 -29.1334991455 -32.3995513916
-35,7945289612 -38,8998908997 -41,0035705566 -42,4921188354 -43,4668693542
-44.8553886414 -47.8494911194 -50.5766410828 -51.3101005554 -51.056930542
-50.6055297852 -50.169670105 -50.1819610596 -50.2477111816 -50.1123008728
-49.9118995667 -49.8312988281 -49.7871398926 -49.6480293274 -49.4052505493
-48.9910011292 -48.4224586487 -47.746799469 -46.9821891785 -46.138961792
-45.2445983887 -44.3504486084 -43.4420089722 -42.4940681458 -41.5023384094
-40.4782600403 -39.3624191284 -38.1209487915 -36.7112007141 -35.0994491577
-33.2450904846 -31.1333198547 -28.6077098846 -25.4864597321 -21.8642196655
-17.7929096222 -13.2615995407 -8.28572463989 -3.29252004623 1.65728700161
5.934218883514 8.623315811157 10.9330701828 13.46761989594 16.1515007019
19.17456054688 22.00960922241 24.47690963745 26.99111938477 29.99315071106
32.98482131958 35.34865188599 37.33750152588 39.30656051636 41.12434005737
42.6912689209 43.97919082642 44.86241149902 45.39220046997 45.555599975586
45.40935897827 44.99359893799 44.37633132935 43.63315963745 42.81895828247
42.00802993774 41.23274993896 40.5532989502 39.98149871826 39.56372070312
39.27912902832 39.13422012329 39.11478042603 39.21569061279 39.41535186768
39.68503189087 40.02201843262 40.41119003296 40.8503112793 41.32788085938
```

```
41.84257888794 42.38832855225 42.96144866943 43.55733108521 44.17282104492
44.80361938477 45.44713973999 46.09943008423 46.75901031494 47.42295837402
48.09033966064 48.75925064087 49.42910003662 50.09869003296 50.7677116394
51.43545150757 52.10174942017 52.76623916626 53.42882919312 54.08930969238
54.74765014648 55.4037399292 56.05759048462 56.70914077759 57.35840988159
58.00539016724 58.65007019043 59.29243850708 59.93249893188 60.57022094727
61.20557022095 61.83850860596 62.46900939941 63.09701156616 63.72245025635
64.3452911377 64.96544647217 65.58287811279 66.19750213623 66.80922698975
67.41802215576 68.02375793457 68.62638092041 69.22576904297 69.82182312012
70.41442108154 71.00340270996 71.58865356445 72.16993713379 72.74713134766
73.32000732422 73.88836669922 74.45202636719 75.01072692871 75.56433105469
76.11283111572 76.65602874756 77.18974304199 77.71617126465
607.7407836914 602.1713867188 596.5607299805 590.8800048828 585.133972168
579.3192749023 573.4329223633 567.4722290039 561.4343261719 555.3173828125
549.1190795898 542.8383789062 536.4730834961 530.0233154297 523.4866943359
516.8641967773\ 510.1530151367\ 503.3544921875\ 496.4645996094\ 489.4849853516
482.4100036621 475.2410888672 467.9707946777 460.6007995605 453.1209106445
445.5331115723\ 437.8251953125\ 429.9993896484\ 422.0412902832\ 413.9540100098
405.7217102051\ 397.3481140137\ 388.820892334\ 380.1449890137\ 371.3150024414
362.3319091797 353.2181091309 343.9855957031 334.688293457 325.3392944336
316.0645141602\ 306.9150085449\ 298.0534973145\ 289.5620117188\ 281.6159973145
274.3642883301 267.8855895996 262.3103942871 257.4949035645 253.4284973145
249.9326934814 246.9898986816 244.4199066162 242.0077972412 240.1455993652
238.9810028076\ 238.383102417\ 238.1201934814\ 238.153793335\ 238.4214019775
238.8311004639\ 239.2480926514\ 239.7911987305\ 240.4631958008\ 241.5693054199
243.1972045898 245.9176025391 250.0238037109 255.4694976807 262.0293884277
267.7341918945 269.8026123047 272.8992919922 281.7648925781 292.1098937988
299,8348999023 307.4827880859 315.5219116211 327.4381103516 348.0043029785
368.6440124512 385.1361999512 392.1471862793 379.8692016602 363.9920043945
359.1708984375 358.454498291 363.9916992188 366.7312011719 353.3616943359
337.4117126465 330.2629089355 323.2655944824 312.4483947754 300.9700927734
290.5866088867 278.1530151367 258.1303100586 235.637802124 213.8265075684
194.0072937012 179.4954986572 168.1539001465 158.4682006836 150.5406036377
143.0861053467\ 136.8816986084\ 132.0921936035\ 129.1210021973\ 129.3536071777
130.5278015137 129.8125 130.3793945312 134.2245025635 140.9385070801 152.320602417
164.7714996338\ 176.0352020264\ 182.9544067383\ 178.4837036133\ 174.6773986816
184.4481048584 194.6065979004 193.213394165 188.8354949951 188.216003418
188.1367950439 189.012298584 190.321105957 190.2982025146 190.1125946045
190.2964019775 190.5513000488 191.8040924072 192.0567016602 188.5736999512
184.6826934814 183.7684936523 181.4738006592 173.9501037598 165.2781982422
159.4105072021\ 154.112701416\ 147.7176055908\ 142.4197998047\ 141.1520996094
138.2476959229\ 126.7904968262\ 115.2004013062\ 111.7141036987\ 109.8072967529
105.0761032104 100.054397583 95.09686279297 89.98194122314 84.23742675781
78.85215759277 74.86089324951 71.79560089111 69.29239654541 67.00126647949
64.38262939453\ 61.58771133423\ 58.39345932007\ 54.9878692627\ 51.581199646
48.13233947754 44.8604888916 41.86801147461 39.34275817871 37.06924819946
```

```
34.63293838501 32.43004989624 30.93165969849 29.1625995636 26.36261940002
22.86268043518 18.77260017395 15.11989021301 13.13957977295 11.26659011841
7.814804077148 4.002076148987 .6666479706764 -2.25728392601 -4.59106206894
-6.50509691238 -8.18627929688 -9.7349281311 -11.3161201477 -12.8998603821
-14.4305400848 -15.9615898132 -17.4384498596 -18.8377094269 -20.0985603333
-21.2680797577 -22.3904495239 -23.4153709412 -24.3285102844 -25.1428508759
-25.9263706207 -26.6457901001 -27.2410907745 -27.7281608582 -28.1277809143
-28.3949298859 -28.5879306793 -28.6799106598 -28.6566200256 -28.6046791077
-28.4109191895 -28.1719894409 -27.7985591888 -27.188129425 -26.4034690857
-25.3814697266 -24.3473491669 -23.310710907 -22.3640804291 -21.5332603455
-20.8437995911 -20.3176994324 -20.0353507996 -19.7633800507 -19.0772705078
-18.7282600403 -19.7808895111 -21.1072902679 -21.747800827 -22.4281406403
-23.4936904907 -24.4498901367 -25.0346603394 -25.5933799744 -26.3071899414
-27.1223392487 -27.5993690491 -27.8288707733 -27.8266296387 -27.7572402954
-27.8407993317 -28.3569507599 -29.1917495728 -30.9587192535 -34.3372688293
-37.7393417358 -39.8333816528 -41.1545295715 -42.0577011108 -42.6257896423
-42.6223106384 -42.905090332 -44.6994781494 -46.3629798889 -46.5465011597
-46.4360694885 -46.9414482117 -47.461151123 -47.6359596252 -47.8062591553
-48.2652015686 -48.6723709106 -48.8382492065 -48.8058700562 -48.6098518372
-48.240398407 -47.7025489807 -47.0374107361 -46.2892990112 -45.5012283325
-44.7088890076 -43.8957290649 -43.0290908813 -42.1180992126 -41.157459259
-40.101600647 -38.9209709167 -37.5636787415 -36.0024185181 -34.1472206116
-31.9055595398 -29.2289295197 -26.0910491943 -22.4693908691 -18.3607196808
-13.8743000031 -9.05752468109 -4.23798322678 0.619391977787 4.644976139069
6.803955078125 8.267010688782 9.708866119385 11.31719017029 13.29281997681
15.83333969116 19.0414390564 22.42630004883 26.34893989563 30.00667953491
32.7818107605 35.347240448 37.94115066528 40.33666992188 42.34160995483
44.01248931885 45.10643005371 45.71168899536 45.8708190918 45.64670944214
45.12110137939 44.36058044434 43.46183013916 42.48598861694 41.52260971069
40.61069107056 39.82563018799 39.17124176025 38.71390151978 38.41143035889
38.26943969727 38.27042007446 38.39957046509 38.63185119629 38.92250061035
39.27803039551 39.67918014526 40.12730026245 40.60971069336 41.12791824341
41.67594146729 42.25123977661 42.84909057617 43.46630096436 44.09851074219
44.74317932129 45.39667129517 46.05730056763 46.72232055664 47.39073944092
48.06076812744 48.73175048828 49.40256118774 50.07278060913 50.74179840088
51.40935897827 52.07513046265 52.73897171021 53.40073013306 54.06031036377
54.71765899658 55.37271118164 56.02547836304 56.67589950562 57.32398986816
57.96968841553 58.61304092407 59.25395965576 59.89244842529 60.52845001221
61.16193008423 61.79281997681 62.42107009888 63.04661941528 63.66941070557
64.28935241699 64.90640258789 65.52047729492 66.13152313232 66.73943328857
67.34413909912 67.94557189941 68.54363250732 69.13820648193 69.72920227051
70.31645202637 70.89984130859 71.47918701172 72.05432891846 72.62507629395
73.19125366211 73.75263977051 74.30905151367 74.86031341553 75.40644073486
75.94664001465 76.48194885254 77.0104598999
609.7495727539 604.2637939453 598.6859741211 593.0109863281 587.2766113281
581.4713134766 575.5916137695 569.6342773438 563.5958862305 557.4738769531
```

```
551.265625 544.9691162109 538.5823974609 532.104675293 525.533996582 518.8704833984
512.1115722656 505.2579956055 498.3060913086 491.2562866211 484.1040039062
476.8492126465 469.486114502 462.0140991211 454.4263916016 446.7221069336
438.8935852051 430.9401855469 422.854095459 414.6354064941 406.2778015137
397.7825012207 389.1496887207 380.3836975098 371.495300293 362.491607666
353.4071960449 344.2645874023 335.1264038086 326.0307006836 317.079498291
308.3471984863 299.9390869141 291.9548034668 284.4616088867 277.5407104492
271.3724060059 266.2207946777 261.6636962891 257.3982849121 253.4528961182
249.9371032715 246.6522064209 243.3348999023 240.7321014404 239.4582977295
238.8869018555 238.3952941895 238.0825958252 238.0045013428 238.0975952148
238.2760009766 238.6105041504 239.0249023438 239.8135070801 241.0453948975
243.3495941162 246.8847961426 253.2077941895 264.1405029297 273.7594909668
276.1904907227 278.9222106934 288.3996887207 298.3859863281 303.0573120117
305.9395141602 309.9584960938 318.371887207 334.7542114258 350.8124084473
360.6557006836 362.4119873047 353.7448120117 340.1733093262 328.4179992676
320.8706054688 320.8955993652 320.1928100586 309.7116088867 295.5390930176
285.3160095215 278.1018066406 272.0130004883 265.6463012695 256.0928955078
244.7389068604 232.2035980225 218.4423065186 202.7017059326 187.2850036621
175.1071014404 164.846496582 155.9203033447 148.3381958008 141.6763000488
136.3751983643 132.4225006104 130.258102417 130.3179016113 131.4750976562
132.5196990967 135.2393951416 141.5847015381 148.699005127 153.875 158.2355041504
163.5690002441 166.5619049072 164.1367034912 162.4967956543 168.1564941406
174.400604248 175.2113952637 174.2494049072 175.0377960205 176.1504058838
176.8647003174 178.2057952881 180.6437988281 183.3970031738 185.7951965332
188.2512054443 190.4160003662 190.9942016602 188.8771057129 186.7915039062
187.9839019775 187.4080963135 180.5484008789 172.137298584 166.5489044189
162.1761932373 157.8428955078 154.3800048828 153.2498931885 150.9983978271
144.6461029053 137.6027984619 133.1602935791 128.3217010498 120.2688980103
112.3578033447 107.5646972656 103.1351013184 96.09343719482 89.81072235107
87.16272735596 85.71872711182 83.82376861572 81.53105926514 78.5541229248
75.25119781494 71.53697967529 67.49327087402 63.39265060425 59.40575027466
55.8964881897 52.73590087891 49.8856010437 47.17486953735 44.4831199646
42.01525878906 39.94707107544 37.82606124878 35.08298873901 32.09949874878
28.83513069153 25.56476020813 23.01859092712 20.20170974731 16.48769950867
12.71022987366 9.219096183777 6.024615764618 3.372251987457 0.977774977684
-1.25050294399 -3.29673790932 -5.3434510231 -7.36046504974 -9.30358409882
-11.2358598709 -13.1338100433 -14.9380702972 -16.613910675 -18.1974201202
-19.7189693451 -21.1417198181 -22.4304695129 -23.6116199493 -24.7976398468
-25.9230308533 -26.8628692627 -27.6792297363 -28.4301109314 -29.0197601318
-29.4757404327 -29.7710704803 -29.9067592621 -30.0274105072 -30.0870990753
-30.1656093597 -30.1941699982 -29.9715003967 -29.4897098541 -28.7251796722
-27.8161697388 -26.9512195587 -26.3421592712 -25.8071403503 -25.1790790558
-24.6678390503 -24.5475997925 -24.4257793427 -24.0281505585 -24.0335597992
-25.0160903931 -26.3539791107 -27.2780208588 -28.1396102905 -29.1689090729
-29.964799881 -30.4309597015 -30.7306098938 -31.0818595886 -31.4116401672
-31.4403991699 -31.2760391235 -30.9059391022 -30.5280303955 -30.3588504791
```

```
-30.3888702393 -30.8968696594 -32.3612098694 -35.4180908203 -38.4672584534
-39.720741272 -40.1377487183 -40.418598175 -40.1618995667 -39.3167304993
-38.9393501282 -39.8087615967 -41.0670700073 -41.4922714233 -41.6487083435
-42.2809715271 -43.0751991272 -43.8574981689 -44.8119812012 -46.1482505798
-47.2684898376 -47.5754013062 -47.5740585327 -47.7072792053 -47.6734199524
-47.2475395203 -46.653049469 -46.0927009583 -45.4944000244 -44.8143997192
-44.0832214355 -43.3224411011 -42.5110702515 -41.6379013062 -40.6641998291
-39.5607910156 -38.2786598206 -36.7772293091 -34.979598999 -32.8488998413
-30.2505493164 -27.0260791779 -23.3228092194 -19.2188491821 -14.8126602173
-10.1827201843 -5.53349399567 -.905977010727 2.740058898926 4.292781829834
4.854708194733 5.253839015961 5.794518947601 6.835768222809 9.36367225647
14.28691005707 19.34440994263 22.92486953735 26.00855064392 29.33263969421
32.83026885986 36.24502182007 39.31233978271 41.89456939697 44.02458953857
45.38219070435 46.05165100098 46.18156814575 45.86206054688 45.19506072998
44.26613998413 43.19458007812 42.04594039917 40.91082000732 39.85321044922
38.96480941772 38.24383926392 37.74306869507 37.43257904053 37.32255935669
37.37630081177 37.55199813843 37.82733917236 38.15858078003 38.54479980469
38.96984863281 39.43235015869 39.92309951782 40.44448852539 40.99557113647
41.57244873047 42.1714515686 42.78939056396 43.42211151123 44.06718826294
44.72100830078 45.38198852539 46.04737091064 46.71622085571 47.38671875
48.05826950073 48.72970962524 49.4006690979 50.0704498291 50.73884963989
51.40549087524 52.07025146484 52.73292922974 53.39348983765 54.05179977417
54.70783996582 55.36156082153 56.01292037964 56.66191101074 57.30849075317
57.95262145996 58.59426116943 59.23337936401 59.86991119385 60.50379943848
61.13497924805 61.76337814331 62.38893127441 63.0115814209 63.63124084473
64.24783325195 64.86129760742 65.47157287598 66.0785369873 66.68218231201
67.28237915039 67.87905883789 68.47210693359 69.06144714355 69.64692687988
70.22843170166 70.80579376221 71.37886047363 71.94745635986 72.51139831543
73.07051086426 73.62460327148 74.17350769043 74.71726989746 75.25567626953
75.7845916748 76.30621337891
612.0902709961 606.553527832 600.9738769531 595.3225708008 589.6030273438
583.8112182617 577.9423828125 571.9934082031 565.9597167969 559.8383789062
553.6262207031 547.3209838867 540.9199829102 534.4227905273 527.8264160156
521.1317138672 514.3350830078 507.4378967285 500.4354858398 493.3295898438
486.1140136719 478.7901916504 471.3510131836 463.7979125977 456.1225891113
448.3270874023 440.4028930664 432.3525085449 424.1690063477 415.8558044434
407.4100036621 398.8362121582 390.1411132812 381.3308105469 372.429901123
363.4483947754 354.438293457 345.4179992676 336.4731140137 327.6383056641
319.0226135254 310.6856079102 302.7178039551 295.2074890137 288.157989502
281.5591125488 275.6492919922 270.8229980469 266.4435119629 262.003112793
257,702911377 253,7940979004 250,0301055908 246,0422058105 242,8222045898
241.3220977783 240.5467071533 239.5794067383 238.8103942871 238.3466949463
238.1094055176 238.0016937256 238.0395050049 238.1266021729 238.5301055908
239.199798584 240.8464050293 243.3218994141 248.9895019531 262.0993041992
274.7058105469 277.9917907715 280.1129150391 288.3767089844 295.5333862305
295.8843994141 294.7478027344 295.2705078125 298.5205078125 307.3945007324
```

```
315.8374938965 317.7882995605 315.2698059082 312.1577148438 305.2618103027
292.337097168 280.4061889648 273.0107116699 266.6469116211 260.4223937988
253.1430053711 244.3618011475 237.8023986816 235.737701416 233.3435058594
223.7183990479 213.3488006592 207.5428924561 201.4532012939 191.2189025879
179.9342956543 169.9476013184 160.5484924316 152.1609039307 144.8101043701
138.6757965088 133.896194458 130.3193054199 128.0993041992 126.9327011108
127.3578033447 129.6493988037 133.8791046143 141.824798584 147.9277038574
145.6464996338 141.3630981445 140.6119995117 140.6094970703 141.3802032471
142.7276000977 144.0509033203 145.8805999756 148.4716033936 151.5117034912
155.0514984131 158.3314056396 159.0525970459 160.3854980469 165.6340942383
171.5968017578 175.8070983887 179.1916046143 181.0482025146 181.5382995605
181.0415039062 180.6082000732 183.1315002441 184.2117004395 179.0021057129
172.3153076172 167.8912963867 164.5384063721 162.2360992432 160.7048950195
159.6311035156 158.6824035645 158.8963012695 157.7216033936 153.1566925049
146.3540039062 136.1490936279 126.4798965454 122.5127029419 118.7141036987
110.5027008057\ 103.3411026001\ 101.4063034058\ 101.3279037476\ 99.79016113281
97.61698913574 94.24729156494 90.09262084961 85.54247283936 80.65454864502
75.97290039062 71.52565002441 67.74761199951 64.4320602417 61.29256057739
58.35203933716 55.56988143921 52.91278839111 50.35066986084 47.80350112915
44.9998588562 42.14265823364 39.21960830688 36.13185119629 33.05587005615
29.70541954041 26.145860672 22.44572067261 18.62342071533 15.10729980469
12.14601993561 9.493556976318 6.807765007019 4.142218112946 1.536893963814
-.990768015385 -3.36441707611 -5.68159484863 -7.88759183884 -10.063170433
-12.1793403625 -14.155960083 -16.0568695068 -17.7843208313 -19.4521503448
-21.1005592346 -22.7424793243 -24.2880592346 -25.5462703705 -26.6336593628
-27.7355899811 -28.7384300232 -29.6182899475 -30.3096294403 -30.7894001007
-31.1234493256 -31.2420902252 -31.3592891693 -31.4864292145 -31.4471893311
-31.3220806122 -30.9736690521 -30.4167900085 -29.9427509308 -29.8119602203
-29.6930809021 -29.2523803711 -28.8969192505 -29.089509964 -29.4542808533
-29.8680896759 -30.5130405426 -31.4447994232 -32.5828704834 -33.5523986816
-34.4654083252 -35.2692718506 -35.9259490967 -36.5266418457 -36.9153785706
-37.0129699707 -36.8783302307 -36.412021637 -35.718711853 -34.7730903625
-33.8340606689 -33.2132301331 -33.0027198792 -33.512588501 -34.8165588379
-37.3161582947 -39.5633201599 -39.7533988953 -39.1565284729 -38.7699203491
-38.0857391357 -37.1797409058 -36.4490509033 -36.0120506287 -36.0077400208
-36.091178894 -36.4047698975 -37.1108016968 -38.1354789734 -39.5144996643
-41.1894493103 -43.3097190857 -45.0617294312 -45.5530090332 -45.6396598816
-46.1631317139 -46.4984703064 -46.25989151 -45.8331184387 -45.5327301025
-45.1763801575 -44.6429901123 -44.0338897705 -43.4008293152 -42.7095184326
-41.9376411438 -41.05809021 -40.0432701111 -38.8420791626 -37.413848877
-35,7022018433 -33,7453308105 -31,2898006439 -28,0562896729 -24,3380203247
-20.304599762 -16.0480594635 -11.6257400513 -7.29812097549 -3.04382991791
.1675740033388 1.196169018745 1.15956401825 .8415510058403 .6265310049057
.9807620048523 3.001960992813 8.690091133118 15.10356998444 18.85618019104
22.07168960571 26.22742080688 30.46298980713 34.7378616333 38.7887802124
41.85348892212 44.25691986084 45.6950302124 46.37498092651 46.5008392334
```

```
46.00080108643 45.18338012695 44.07369995117 42.82818984985 41.50130081177
40.18437957764 38.97386932373 37.97882080078 37.1883392334 36.67248916626
36.38333129883 36.33583068848 36.47393035889 36.7113494873 37.04256820679
37.41946029663 37.84273147583 38.2939414978 38.77338027954 39.27222061157
39.79650878906 40.34951019287 40.9270401001 41.52611160278 42.14360046387
42.77582931519 43.42023849487 44.07350158691 44.73386001587 45.39881134033
46.06723022461 46.73751068115 47.40888977051 48.0803604126 48.75141906738
49.42148971558 50.09022903442 50.75733947754 51.42261886597 52.08591842651
52.74710083008 53.40612030029 54.06285858154 54.71731948853 55.36941146851
56.0191192627 56.66635894775 57.31113052368 57.95333862305 58.59294891357
59.22988128662 59.86405944824 60.49541091919 61.12387084961 61.74934005737
62.37176895142 62.99105834961 63.6071395874 64.21993255615 64.82936096191
65.43536376953 66.03785705566 66.63677978516 67.23203277588 67.8235168457
68.41117095947 68.9948425293 69.57441711426 70.14975738525 70.72071838379
71.28711700439 71.84882354736 72.40563201904 72.95738220215 73.50390625
74.04527282715 74.58067321777 75.1111831665 75.63487243652
614.4426879883 608.9962158203 603.4564208984 597.8176269531 592.1168212891
586.3422851562 580.4893188477 574.5532836914 568.5297851562 562.4152832031
556.2059936523 549.8991699219 543.4921875 536.9838256836 530.3715820312
523.6555786133 516.832824707 509.9036865234 502.8648986816 495.7164916992
488.4541931152 481.077911377 473.5824890137 465.9679870605 458.2290039062
450.3659057617 442.3742980957 434.2550964355 426.0067138672 417.6318054199
409.133605957 400.517791748 391.7969970703 382.9819946289 374.1022949219
365.1773986816 356.2611999512 347.3883972168 338.6383972168 330.066192627
321,7644042969 313.8099060059 306.2663879395 299.2210998535 292.6177062988
286.469909668 280.8970031738 276.0501098633 271.5556945801 267.0830993652
262.7289123535 258.682800293 254.7765960693 250.8591003418 247.5529937744
245.3511047363 243.6772003174 241.9026031494 240.4114990234 239.5697937012
239,06640625 238.5944976807 238.2223052979 237.9051055908 237.7933044434
237.9456939697 238.5935974121 239.6622009277 242.9250030518 250.2835998535
258.3362121582 263.8587036133 267.2802124023 269.2633056641 268.9183044434
266.0375061035 263.0231018066 262.5692138672 263.0286865234 264.057800293
265.7365112305 269.1434020996 270.4349975586 263.5591125488 254.8847045898
250.0814056396\ 245.6038970947\ 240.0596008301\ 234.5005950928\ 227.5305023193
221.0435943604 215.9114990234 212.5196990967 211.6172943115 210.0335998535
203.5892028809 196.7830963135 192.7767028809 188.7973937988 181.5016021729
172.7740936279 164.6307067871 156.3726959229 148.1109924316 140.6069946289
134.4730987549\ 129.6770019531\ 126.1917037964\ 123.6445999146\ 121.7897033691
121.4725036621 122.7916030884 125.7755966187 130.7093048096 133.2615966797
130.3421936035 125.6691970825 122.8881988525 122.3085021973 123.2521972656
124.4708023071 124.6965026855 124.9088973999 125.2670974731 127.8088989258
133.545501709 139.3927001953 142.5635986328 145.8013000488 151.0650024414
156.6696929932 160.7581939697 163.6871032715 165.250793457 165.8932037354
166.217300415 166.4983978271 167.5359954834 168.2364959717 167.2268981934
165.3274993896 163.2442016602 161.6645965576 161.5411987305 161.9541931152
161.9915008545 162.8273010254 165.4631958008 166.862701416 165.2097015381
```

```
160.995300293 154.6132049561 148.1988067627 143.3309020996 137.6936035156
130.1342010498 123.4873962402 119.9177017212 118.3695983887 117.3394012451
115.5225982666 111.4461975098 106.1513977051 100.2210006714 94.14360809326
88.85938262939 84.09033966064 80.09916687012 76.69766998291 73.42378234863
70.30729675293 67.25479125977 64.23796081543 61.35972976685 58.5259513855
55.65462112427 52.83609008789 49.98736953735 46.94934844971 43.74098968506
40.32188034058 36.76399993896 32.88990020752 28.46212005615 24.35799980164
21.40354919434 18.7940196991 15.74176979065 12.47455978394 9.244156837463
6.168803215027 3.349338054657 .7084450125694 -1.64699697495 -4.04980707169
-6.77518701553 -9.33051109314 -11.3549804688 -13.1759996414 -15.2632703781
-17.4768505096 -19.6942996979 -21.7316894531 -23.2031707764 -24.456489563
-25.9226398468 -27.4771595001 -29.1154308319 -30.5636806488 -31.7168292999
-32.3584098816 -32.0470809937 -31.549079895 -31.1700401306 -30.8677692413
-31.098859787 -31.4070205688 -31.6479797363 -32.0428085327 -32.5316009521
-32.9328689575 -33.1015205383 -33.321269989 -33.9070510864 -34.7358589172
-35.6926803589 -36.7463111877 -38.073009491 -39.3985404968 -40.3939208984
-41.211101532 -41.7122993469 -42.1850509644 -43.0879211426 -43.71875 -43.4160194397
-42.6730194092 -41.917930603 -40.8506088257 -39.2009086609 -37.5343208313
-36.3963508606 -35.8167304993 -35.9472885132 -36.6665306091 -38.126789093
-39.2835197449 -39.1463508606 -38.4230384827 -37.6160392761 -36.6304397583
-35.4609794617 -34.1156997681 -32.6354598999 -31.5290107727 -31.0919208527
-31.2911701202 -32.0965614319 -33.3766899109 -35.019821167 -37.029460907
-39.3066711426 -41.2308502197 -42.2388496399 -42.880771637 -43.6759109497
-44.2878913879 -44.486240387 -44.4902687073 -44.486541748 -44.3800086975
-44.1043586731 -43.712348938 -43.2528686523 -42.7050209045 -42.0566902161
-41.2831916809 -40.3649406433 -39.2557487488 -37.9157104492 -36.3042106628
-34.4059104919 -32.0268287659 -28.9833393097 -25.4747104645 -21.6152000427
-17.577829361 -13.4618797302 -9.54531097412 -6.01647281647 -3.43673300743
-2.51454401016 -2.53223395348 -2.98507499695 -3.51005291939 -3.61391210556
-2.57150506973 .3260349929333 5.247015953064 12.83703994751 20.12759971619
24.14570999146 27.78731918335 33.64669036865 39.29574966431 42.36243057251
44.36994934082 45.96657943726 46.80638122559 46.83180999756 46.12895965576
45.08391189575 43.79608154297 42.35771179199 40.83901977539 39.33718109131
37.97351837158 36.856590271 35.9980506897 35.50154876709 35.28068161011
35,32225036621 35.56591033936 35.89342880249 36.29294967651 36.72119903564
37.18000030518 37.65784072876 38.15312957764 38.65967941284 39.1861000061
39,74013900757 40.3172416687 40.91522979736 41.53110122681 42.16152954102
42.80411911011 43.45552825928 44.11421966553 44.77759933472 45.44469833374
46.11378097534 46.78424072266 47.45494842529 48.12551116943 48.7952003479
49.46379852295 50.13087081909 50.79627990723 51.45978927612 52.12129974365
52.7806892395 53.43790054321 54.09281921387 54.74542999268 55.3956413269
56,0433807373 56,6886100769 57.33123016357 57.97119140625 58.60839080811
59.2427482605 59.87417984009 60.50259017944 61.12789154053 61.75001144409
62.36885070801 62.98434066772 63.5964012146 64.2049407959 64.80991363525
65.41121673584 66.00879669189 66.60257720947 67.19246673584 67.77837371826
68.36019134521 68.93781280518 69.51110076904 70.07991790771 70.6441192627
```

```
71.20352935791 71.75801849365 72.30740356445 72.85154724121 73.39051818848
73.9241027832 74.44818878174 74.9649810791
617.1320800781 611.6403198242 606.1049804688 600.4967041016 594.8184204102
589.0654296875 583.2321777344 577.3142700195 571.3065185547 565.2047729492
559.0048217773 552.7041015625 546.2988891602 539.7885131836 533.1696777344
526.4429931641 519.6049194336 512.6566772461 505.5939941406 498.4182128906
491.124206543 483.713104248 476.1794128418 468.5245056152 460.7430114746
452.8369140625 444.8026123047 436.6430969238 428.3584899902 419.9534912109
411.4350891113 402.8100891113 394.0982971191 385.3096008301 376.4843139648
367.638092041 358.8399963379 350.1177978516 341.5682067871 333.2329101562
325.220703125 317.5922851562 310.4226074219 303.7853088379 297.6391906738
292.0144042969 286.7486877441 281.7994995117 277.071685791 272.5693969727
268.2919921875 264.2807922363 260.5289001465 257.0275878906 253.7895965576
250.8081054688 248.0541992188 245.3726043701 243.1766052246 241.9181976318
241.0695953369 240.1383972168 239.2890930176 238.508895874 237.854095459
237.4577941895 237.2496032715 237.0516052246 237.4255981445 237.849395752
239.7570037842 246.1719970703 250.445098877 246.1811981201 239.2052001953
234.2454071045 230.3780059814 229.5189056396 228.5070037842 223.3766021729
220.2232971191 226.8699035645 232.0171051025 221.2749938965 210.546295166
214.3108062744 219.4777069092 218.1273956299 214.0639953613 206.3338928223
199.3769989014 197.3992004395 197.0588989258 196.1757049561 194.7770996094
191.6753997803\ 188.0691986084\ 184.3914031982\ 180.0007019043\ 173.8394012451
166.5803070068 159.7270050049 152.4143066406 144.478805542 136.8177032471
130.396697998 125.2097015381 121.5520019531 118.8208999634 116.4811019897
114.9517974854 114.274597168 114.0351028442 114.1262969971 113.3116989136
111.8743972778 109.8309020996 107.6800003052 106.6480026245 107.048500061
107.883102417 107.9972000122 107.78099823 106.2189025879 106.9477005005
113.4789962769 121.2876968384 126.9378967285 131.9300994873 136.6450958252
140.6683044434 143.6027984619 145.316192627 145.9786987305 146.4221038818
147.558807373 148.5704956055 148.0576934814 147.9358062744 150.6710968018
153.5798034668 154.1340026855 154.5924072266 156.4860992432 158.6273040771
159.8730926514 161.7973937988 165.3905029297 168.8950042725 171.3717041016
171.6654968262 170.5117950439 167.3751068115 161.6775970459 155.595993042
150.7835998535 146.2749938965 141.5885009766 137.7321929932 136.0404968262
134.024597168 128.9268951416 122.1882019043 114.5930023193 107.2488021851
101.4844970703 96.9860534668 93.03392791748 89.56089782715 86.06134033203
82.56282043457 79.11595916748 75.6918182373 72.5411529541 69.53880310059
66.59406280518 63.70362091064 60.77267837524 57.71585845947 54.50777816772
51,12799072266 47.61948013306 43.80887985229 39.18127822876 34.69047927856
31.63540077209 28.72868919373 25.119140625 21.3396396637 17.59712982178
13.97898960114 10.67374992371 7.743867874146 5.363758087158 3.028925895691
-4.6319999e-02 -2.99428701401 -5.07305288315 -7.1573882103 -9.9321346283
-12.8296699524 -15.552740097 -17.8772201538 -19.4857997894 -20.9886398315
-22.8633403778 -24.9879894257 -27.3898601532 -29.7252006531 -31.8257808685
-32.916179657 -32.330039978 -30.8757705688 -29.4952297211 -28.8994197845
-29.5713195801 -31.0144805908 -32.3620414734 -33.5744400024 -34.6494216919
```

```
-35,588508606 -36,4677009583 -37,3944015503 -38,4839401245 -39,7206802368
-41.1390190125 -42.7277297974 -44.706199646 -46.452671051 -47.4975891113
-48.0963897705 -48.2264289856 -48.4872207642 -49.5282096863 -50.2748908997
-49.5001602173 -48.1848182678 -47.1312408447 -45.7144317627 -43.4647483826
-41.1898117065 -39.6521987915 -38.6620483398 -38.2938613892 -38.3222084045
-38.6113204956 -38.7838783264 -38.5359916687 -37.9218292236 -36.9590911865
-35,7276382446 -34,3042106628 -32,6037788391 -30,3280105591 -28,4024200439
-27.3564891815 -27.1760292053 -28.0179595947 -29.4058094025 -31.0521297455
-32.981010437 -35.0227203369 -36.9409713745 -38.4422607422 -39.6626205444
-40.7676887512 -41.6670913696 -42.3649711609 -42.8590202332 -43.187210083
-43.3480911255 -43.3521614075 -43.2104682922 -42.9448318481 -42.5508995056
-42.0314903259 -41.3668518066 -40.5470199585 -39.5303115845 -38.2883911133
-36.7643699646 -34.9145812988 -32.6550102234 -29.900850296 -26.7112598419
-23.0851402283 -19.290599823 -15.4700098038 -12.0054998398 -9.2034702301
-7.21075820923 -6.26817512512 -6.08498907089 -6.41676616669 -6.90253019333
-7.08256292343 -6.67087602615 -6.49318790436 -3.45371389389 7.541411876678
18.88865089417 23.00971031189 26.67513084412 34.37044906616 41.47838973999
44.43254852295 45.55767059326 46.65763092041 47.14289093018 46.86111831665
46.00387954712 44.83964920044 43.3904800415 41.79748153687 40.12049102783
38.46945953369 36.93891143799 35.65029907227 34.72523117065 34.2854309082
34.21493148804 34.39054107666 34.73480987549 35.14305877686 35.60354995728
36.07614135742 36.56462860107 37.06492996216 37.57318878174 38.08639907837
38.61389923096 39.16822052002 39.74337005615 40.33901977539 40.9518699646
41.57928085327 42.21866989136 42.86711883545 43.5228805542 44.18368911743
44.84838104248 45.51544952393 46.18407821655 46.85335159302 47.52265930176
48.19144821167 48.85931015015 49.52592086792 50.19100189209 50.85437011719
51.51585006714 52.17535018921 52.8327293396 53.48791885376 54.14078903198
54,79132080078 55.43938064575 56.08491134644 56.72779846191 57.36798095703
58.00532150269 58.63975143433 59.27114868164 59.89942932129 60.52447891235
61.14622116089 61.76454925537 62.37937927246 62.99063873291 63.59823989868
64.20211029053 64.80219268799 65.39839172363 65.9906463623 66.57890319824
67.16303253174 67.74297332764 68.31860351562 68.889793396 69.45644378662
70.01838684082 70.57550811768 71.1276473999 71.674659729 72.21640014648
72.75293731689 73.28349304199 73.8091583252 74.32801055908
619.8350830078 614.4396972656 608.951171875 603.3621826172 597.7102050781
591.9827880859 586.1741943359 580.2794189453 574.2929077148 568.2100830078
562.0269165039 555.7393798828 549.3447265625 542.8411254883 536.2260742188
529.4993286133 522.6583251953 515.7031860352 508.6311950684 501.4425048828
494.133605957 486.7047119141 479.1523132324 471.4767150879 463.675201416
455.7489013672 447.6972961426 439.5231018066 431.2297973633 422.8223876953
414.3111877441 405.7055053711 397.0263061523 388.2894897461 379.5331115723
370.783203125 362.1007995605 353.5278015137 345.1494140625 337.0288085938
329.2546081543 321.8978881836 315.0356140137 308.749786377 303.0394897461
297.995513916 293.1376037598 288.0928955078 283.1557006836 278.5808105469
274.362701416 270.466003418 266.9541015625 263.9136962891 260.8010864258
257.1546020508 253.4683074951 250.2496032715 247.6240997314 245.7525024414
```

```
244.2733001709 242.7958984375 241.4066925049 240.1260070801 238.9324951172
237.8495941162 236.8329925537 235.94140625 234.7740936279 233.4458007812
233.6123046875 236.9138031006 238.6643066406 233.9642944336 227.0863037109
221.4474029541 217.420501709 215.0848999023 212.3177032471 207.0092010498
203.9633026123 207.349899292 210.1578979492 203.6945037842 198.3670959473
202.8768005371 208.5612030029 207.5491027832 202.8954925537 196.5075073242
191.1222991943 189.4636993408 189.1056976318 188.346496582 187.3047943115
185.6387023926 183.3365020752 179.9597930908 175.3943023682 169.7431030273
163.2657928467 156.0563049316 148.5782012939 141.5131072998 134.4674987793
127.1772994995 121.0634002686 117.551902771 114.9195022583 111.8985977173
108.8460006714 105.5669021606 102.0427017212 98.53926086426 95.8588180542
95.03842163086 94.72579193115 92.87445068359 91.4164276123 92.37201690674
93.92888641357 94.49849700928 94.53806304932 93.88690185547 95.03880310059
100.2236022949 106.9989013672 112.908996582 118.0604019165 122.4151992798
125.5699005127 127.3415985107 127.6250991821 125.7260971069 124.6484985352
127.3339996338 130.3681945801 130.7270965576 131.3249053955 134.0648956299
137.7902069092 141.0162963867 143.9600982666 146.8876037598 149.6790008545
151.9011993408 154.8791046143 159.6510009766 165.9745941162 174.37449646
180.2899017334 178.9143981934 174.4691925049 170.7998962402 168.546295166
170.0596923828 170.8818054199 167.1889953613 161.9654998779 157.633895874
153.0018005371 146.578704834 138.2391967773 127.8989028931 118.4436035156
113.0742034912 109.7248001099 106.348197937 102.9630966187 99.03897857666
94.88696289062 90.85759735107 86.9450302124 83.4828414917 80.33531951904
77.35260009766 74.42886352539 71.44957733154 68.37548828125 65.10510253906
61.74929046631 58.3731803894 54.9739112854 51.66400909424 48.04616928101
43.76184844971 39.23154067993 34.86042022705 30.58216094971 26.45384979248
22.42296028137 18.42774963379 15.04835033417 12.95798969269 11.09228992462
8.419184684753 5.695609092712 3.45792889595 .7750430107117 -3.35065507889
-7.46204996109 -10.1080102921 -12.0826797485 -13.9982595444 -16.0067596436
-18.3360691071 -20.9863605499 -23.9233093262 -27.0178699493 -30.3461799622
-32.358581543 - 31.728969574 - 29.4309501648 - 26.3725891113 - 24.8679103851
-27.0966796875 -30.662530899 -33.0830192566 -34.8562698364 -36.3449783325
-37.7184410095 -39.1905784607 -40.7562789917 -42.3815803528 -44.0921211243
-45.980140686 -48.2165794373 -51.2540016174 -53.7953491211 -54.6230201721
-54.6555290222 -54.5522384644 -54.59400177 -55.1060409546 -55.2665405273
-54.2167892456 -52.6002883911 -50.9869194031 -49.0614700317 -46.6734199524
-44.305229187 -42.5287704468 -41.210269928 -40.3735389709 -39.7930984497
-39,3800506592 -39,0050582886 -38,4717102051 -37,7617683411 -36,7318687439
-35.4041595459 -33.8307914734 -31.9506206512 -29.7461395264 -27.7323703766
-25.9981899261 -25.1649799347 -26.0146408081 -27.3663806915 -28.3936500549
-29.6696605682 -31.4040603638 -33.272228241 -34.8611106873 -36.3381996155
-37.7997589111 -39.1168518066 -40.2144889832 -41.1109085083 -41.7731895447
-42.225990295 -42.4866790771 -42.5766792297 -42.5031700134 -42.2654418945
-41.8765487671 -41.3223991394 -40.5977706909 -39.6738586426 -38.5279083252
-37.1123313904 -35,3890190125 -33.3414306641 -30.9397792816 -28.1046390533
-24.6697101593 -21.0245399475 -17.4584407806 -14.3163499832 -11.8897104263
```

```
-10.1491498947 -9.31952571869 -9.08720302582 -9.43089199066 -9.79973316193
-9.36394786835 -8.35654067993 -7.06849479675 -3.10687398911 6.361765861511
16.66135978699 23.18626022339 29.76239967346 38.97245025635 46.84524154663
49.89435958862 50.11589813232 48.88980102539 47.34210968018 46.6319694519
45.7873916626 44.44012832642 42.86331939697 41.16653060913 39.39374923706
37.63180923462 35.9341583252 34.33964157104 33.22552108765 33.00603866577
33.24967956543 33.58866882324 34.02653884888 34.49602127075 34.99568939209
35.49811172485 36.00782012939 36.52112960815 37.03746032715 37.55440139771
38.08283996582 38.63496017456 39.20668029785 39.79827880859 40.4068107605
41.02970123291 41.66466903687 42.30876159668 42.96046829224 43.61745834351
44.27877044678 44.94274902344 45.60876846313 46.27571105957 46.94313812256
47.61032104492 48.27693939209 48.9425201416 49.6068611145 50.2696685791
50.930809021 51.59006881714 52.24736022949 52.90253067017 53.55548858643
54.20611953735 54.85432815552 55.5 56.14302062988 56.78327178955 57.42065048218
58.05503845215 58.68632125854 59.31436920166 59.93909072876 60.56037902832
61.17813110352 61.79224014282 62.40264129639 63.00923919678 63.61196899414
64.21076965332 64.80554962158 65.39626312256 65.98281097412 66.56513977051
67.14315032959 67.71675872803 68.28584289551 68.85028839111 69.40998077393
69,96476745605 70.51454162598 71.05914306641 71.59845733643 72.13256835938
72.66130065918 73.1805267334 73.69248962402
622.8770751953 617.4428710938 611.9650268555 606.4138183594 600.791809082
595.0939941406 589.3142700195 583.4475708008 577.4877929688 571.4302978516
565.2700805664 559.0037841797 552.6276245117 546.1401977539 539.5385131836
532.8228149414 525.9899291992 519.0410766602 511.9726867676 504.7862854004
497.4779052734 490.0487060547 482.4952087402 474.8190917969 467.0179138184
459.0940856934 451.0481872559 442.8840026855 434.6069946289 426.2231140137
417.7456970215 409.18359375 400.5629882812 391.8971862793 383.2314147949
374.5860900879 366.0313110352 357.5968017578 349.3822937012 341.4371032715
333.8649902344 326.7110900879 320.082611084 314.0538024902 308.625793457
304.0271911621 299.5362854004 294.541809082 289.5665893555 285.0472106934
280.9359130859 277.1496887207 273.7554931641 270.9873962402 267.9607849121
263.8039855957 259.5621948242 256.1192932129 253.2095031738 250.7312011719
248.5668029785 246.4998016357 244.5498962402 242.7778930664 241.0184020996
239.2454071045 237.4499053955 235.9815063477 234.4532928467 233.2019042969
232.3899993896 232.3164978027 231.2955932617 227.8372039795 223.2362060547
218.6224060059 214.4055023193 210.8005981445 207.3587036133 204.1528930664
202.162399292 201.4611968994 201.4503936768 200.3092041016 200.3545074463
203.8394012451 206.7035980225 204.1228027344 199.3231964111 195.0272979736
191.2895050049 189.213394165 187.9705047607 186.9689941406 186.0413970947
184.9963989258 183.0574035645 179.3094940186 174.5007019043 169.258605957
163.2265930176 155.4817962646 147.4524993896 141.1557006836 134.7398071289
126.7665023804 119.6566009521 115.9817962646 113.1727981567 109.5632019043
104.8603973389 98.61385345459 92.21537017822 86.37773895264 82.6076965332
82.53587341309 83.1439666748 81.28711700439 79.82420349121 81.39929962158
83.5877532959 84.59722900391 85.38925170898 86.29540252686 88.10784912109
91.45281219482\ 95.91326904297\ 100.9070968628\ 105.5978012085\ 109.4438018799
```

```
111.890296936 112.8312988281 112.0488967896 108.1872024536 105.6149978638
109.3482971191 114.2042007446 115.8522033691 117.2654037476 119.2939987183
122.3569030762 127.0865020752 131.8271942139 135.2082061768 138.0605926514
140.6591033936 144.1490936279 149.3314056396 157.1210021973 169.9709014893
179.9761047363 177.8258972168 172.6593017578 172.0236053467 174.3173065186
182.2050018311 188.8323974609 187.6148071289 182.6398925781 176.6855926514
169.2803039551 161.3385009766 152.2299957275 140.6049957275 130.4284057617
126.0173034668 123.4145965576 119.9672012329 116.3153991699 111.3498001099
106.3630981445 101.7618026733 97.48499298096 93.8567276001 90.56767272949
87.51689147949 84.61245727539 81.64158630371 78.55288696289 75.20184326172
71.79862976074 68.49688720703 65.47248840332 63.4666595459 60.75214004517
55.39274978638 49.41415023804 44.4944190979 39.90357971191 35.58153915405
31.43494987488 27.04890060425 23.41581916809 21.64224052429 20.27325057983
18.06607055664 15.59276008606 12.95421981812 9.648217201233 4.397480010986
-.680368006229 -3.05186200142 -4.88396120071 -7.32039690018 -9.95126247406
-12.7772903442 -15.7765703201 -19.0346698761 -22.4543800354 -26.5479106903
-29,4221401215 -29,1963596344 -27,3935699463 -24,2338695526 -22,4564609528
-25.9090309143 -30.6015892029 -33.2765884399 -35.445110321 -37.3199615479
-39.0855903625 -41.1272392273 -43.1577301025 -45.1267700195 -47.3046417236
-49.7133903503 -52.5639610291 -56.6068000793 -59.9283905029 -60.7831306458
-60.7222709656 -60.7176895142 -60.5997886658 -60.3623580933 -59.7444381714
-58.2763214111 -56.3200912476 -54.0769386292 -51.6262588501 -49.2509803772
-46.9625511169 -45.0888214111 -43.5331611633 -42.2906417847 -41.2714996338
-40.3766212463 -39.5922889709 -38.8453903198 -38.0309791565 -36.9662399292
-35.6525993347 -34.0593605042 -32.2629814148 -30.4881401062 -28.4519100189
-25.7738494873 -24.0175991058 -24.6753406525 -26.1409606934 -26.6729793549
-27.2852401733 -28.6842498779 -30.3297996521 -31.8295192719 -33.3691902161
-35.0998802185 -36.7684898376 -38.2039604187 -39.4224586487 -40.3814086914
-41.0927810669 -41.6002693176 -41.8908309937 -41.9938011169 -41.900138855
-41.6362304688 -41.1839904785 -40.5497398376 -39.7102508545 -38.655670166
-37.3573608398 -35.7851600647 -33.9467391968 -31.8810195923 -29.3876094818
-26.1631393433 -22.7148303986 -19.4077701569 -16.4621505737 -14.153550148
-12.5423002243 -11.810210228 -11.6711301804 -12.1015701294 -12.2123098373
-10.927980423 -8.76472377777 -5.5808339119 -.532489001751 7.061318874359
16.1890296936 25.29224967957 34.47359848022 43.95600891113 51.48529052734
54.57624816895 54.46923828125 51.2333984375 47.3477897644 46.08491134644
45.29758071899 43.83441162109 42.17337036133 40.43128967285 38.62779998779
36.82691955566 35.08361053467 33.30513000488 32.06998062134 32.03483963013
32.51464080811 32.93770980835 33.43672943115 33.94631958008 34.46585083008
34.98815155029 35.50717163086 36.02783966064 36.54552841187 37.06391906738
37.5904006958 38.13920974731 38.70574951172 39.29212188721 39.8948097229
40.51195907593 41.14110183716 41.77970123291 42.42610931396 43.07830047607
43.73513031006 44.39519882202 45.05767059326 45.72161865234 46.38642883301
47.05144119263 47.71622085571 48.38034820557 49.04349899292 49.70539855957
50.36582183838 51.02457809448 51.6814994812 52.33644866943 52.9892616272
53,63983917236 54,28800964355 54,93368148804 55,57669067383 56,21691894531
```

```
56.85422897339 57.48847961426 58.11954116821 58.74729919434 59.37160873413
59.99237060547 60.60948181152 61.22282028198 61.8323097229 62.43787002563
63.03942108154 63.63687896729 64.23020172119 64.81931304932 65.4041519165
65,98464202881 66,56069946289 67,1322479248 67,69918823242 68,26141357422
68.81880950928 69.37126159668 69.91863250732 70.46082305908 70.99770355225
71.52935791016 72.05503082275 72.57582855225 73.08982849121
625.9345092773 620.6021118164 615.1776123047 609.6527709961 604.0646972656
598.4005737305 592.6544799805 586.8208007812 580.8936157227 574.8671875
568.7374267578 562.4995117188 556.1505737305 549.688293457 543.1102905273
536.4160766602 529.6038208008 522.6735229492 515.6232299805 508.4533996582
501.1615905762 493.7486877441 486.2125854492 478.5544128418 470.7739868164
462.8734130859 454.8550109863 446.7232055664 438.4848937988 430.1473999023
421.7244873047 413.2279052734 404.6817932129 396.104888916 387.5361022949
379.0043945312 370.5681152344 362.270904541 354.191192627 346.390411377
338.9534912109 331.9464111328 325.4548950195 319.5534057617 314.2633056641
309.7018127441 305.3182067871 300.7065124512 296.1129150391 291.7760925293
287.7872924805 284.0710144043 280.6397094727 277.5815124512 274.2269897461
270.0454101562 265.8641052246 262.4088134766 259.3609008789 256.5385131836
253.8856048584 251.3475952148 248.941696167 246.7050933838 244.4978942871
242.2642974854 240.0807952881 238.0540008545 236.2247924805 234.7232055664
233.2182006836 231.9803009033 230.3356018066 227.5742034912 224.4562988281
220.9609985352 217.1918945312 213.8170928955 210.804397583 208.4620056152
206.5102996826 204.713394165 203.9593048096 204.282699585 205.4418029785
207.886505127 208.7962036133 206.0877990723 202.4326019287 199.1188049316
196.0196990967 193.8639984131 192.1497039795 191.00050354 190.0830993652
188.9356994629 186.6528015137 182.1757965088 176.9916992188 172.6184997559
167.7026062012 160.5370025635 152.8273010254 146.1614990234 139.3603973389
131.6405944824 124.4740982056 119.2042999268 114.9672012329 111.4859008789
106.1050033569 96.16397094727 86.51664733887 81.06629180908 78.5608291626
77.90878295898 77.69267272949 76.36334228516 75.55210113525 76.6282119751
78.27734375 79.23980712891 80.23719787598 81.43081665039 82.8596572876
84.96935272217 87.85314178467 91.97054290771 96.22006225586 99.38036346436
101.290802002 101.7421035767 100.7771987915 97.98574829102 96.37557220459
98.85051727295 102.5830993652 104.8144989014 106.7266998291 108.9321975708
111.9396972656 116.1728973389 120.5025024414 123.6118011475 125.948600769
127.5690994263 129.8321990967 133.6300048828 140.4400939941 151.9617004395
161.6145935059 163.1141052246 162.4006958008 164.2747039795 169.6053924561
180 0214996338 189 4237976074 193 204498291 192 349105835 187 9385070801
180,7563018799 171.6954956055 162.3869934082 154.6446075439 148.3345947266
143.883102417 139.7812042236 134.825302124 129.279006958 122.4125976562
115.9720993042 111.2434005737 107.1381988525 103.3324966431 99.8680267334
96.73676300049 93.86103057861 91.08889770508 88.11454772949 84.5551071167
80.88204956055 77.47870635986 74.45658874512 72.07588195801 68.99430847168
64.06832122803 58.5153503418 53.60763931274 49.10174179077 44.92221832275
40.98204040527 37.1598815918 34.03261184692 32.20520019531 30.67086982727
28.53031921387 25.8814201355 22.47501945496 18.49369049072 13.74363040924
```

```
9.243640899658 6.385675907135 3.743020057678 .4149279892445 -3.03282594681
-6.24594211578 -9.37153530121 -12.6741895676 -16.0759391785 -19.651309967
-22.6060009003 -24.0916595459 -24.9402103424 -25.8954296112 -27.1402702332
-28.9529895782 -31.0909900665 -33.1921081543 -35.3248100281 -37.4577713013
-39.6528282166 -42.0005302429 -44.1822891235 -45.9801712036 -48.2014007568
-51.4401702881 -55.2024803162 -59.3455810547 -62.7691116333 -64.7002334595
-65.7840881348 -66.3307876587 -66.2901611328 -65.6251602173 -64.3254470825
-62.2361793518 -59.6871795654 -56.8364601135 -53.9510192871 -51.4602394104
-49.18227005 -47.2059402466 -45.4998703003 -44.1052017212 -42.8725509644
-41.5538101196 -40.3862495422 -39.5944404602 -38.8426895142 -37.833820343
-36.6263198853 -35.1928100586 -33.632648468 -32.1112289429 -29.6705303192
-25.1768703461 -21.7141094208 -22.4368190765 -24.4654693604 -25.3912506104
-26.1234092712 -27.1912708282 -28.4919204712 -29.855840683 -31.3713798523
-33.1307601929 -34.9272689819 -36.5554008484 -38.0048789978 -39.1813812256
-40.1075706482 -40.7928581238 -41.2463188171 -41.4851493835 -41.5137214661
-41.3493881226 -40.9866409302 -40.430229187 -39.6694412231 -38.6962203979
-37.4992408752 -36.0569992065 -34.3870582581 -32.5039215088 -30.2213306427
-27.3037891388 -24.1532306671 -21.112569809 -18.3034801483 -15.8791399002
-14.1739797592 -13.6706800461 -13.7743701935 -14.1665000916 -13.8723697662
-11.8025197983 -8.89651298523 -6.28769683838 -1.85611402988 7.773725986481
19,39044952393 30.04623985291 39,52429962158 45.82783889771 50.16352081299
54.42446899414 55.95269012451 51.97039031982 46.9471206665 45.2773399353
44.48155975342 42.99814987183 41.32312011719 39.59122848511 37.8341217041
36.11582183838 34.48434829712 32.96271133423 31.93247032166 31.79309082031
32.11581039429 32.51753997803 33.00542068481 33.51316833496 34.03953933716
34.55941009521 35.07806015015 35.59392929077 36.10750961304 36.61906051636
37.13940048218 37.6813583374 38.24134063721 38.8204498291 39.41596984863
40.02584075928 40.64794158936 41.2797203064 41.91976928711 42.565990448
43.21744918823 43.87261962891 44.53081130981 45.19094848633 45.85250854492
46.51470184326 47.17715072632 47.8392906189 48.50085067749 49.16143035889
49.82083129883 50.47875976562 51.13507080078 51.78955078125 52.44203186035
53.09233856201 53.74034118652 54.38586044312 55.0287399292 55.66881942749
56.30596160889 56.93997955322 57.57075881958 58.19813919067 58.8219909668
59.44216156006 60.05857086182 60.67108154297 61.27962112427 61.88407897949
62.48440170288 63.0805015564 63.67232894897 64.25981140137 64.84290313721
65.42150115967 65.99558258057 66.56504821777 67.12982177734 67.68979644775
68.24487304688 68.79495239258 69.33992767334 69.87967681885 70.41410064697
70.94331359863 71.46713256836 71.98148345947 72.48858642578
629.3289794922 623.9652099609 618.5579833984 613.0778808594 607.5272216797
601.9010009766 596.1926879883 590.3969726562 584.5073852539 578.5186157227
572.4251708984 566.2235717773 559.9097290039 553.4816894531 546.9368286133
540.2753295898 533.4943847656 526.5955200195 519.5759277344 512.4373779297
505.1770935059 497.7968139648 490.294708252 482.6730041504 474.9318847656
467.0744018555 459.1039123535 451.0252075195 442.8469848633 434.576385498
426.2294006348 417.8165893555 409.3648071289 400.8900146484 392.4338989258
384.0199890137 375.7101135254 367.540802002 359.5898132324 351.9028930664
```

```
344.5703125 337.6459960938 331.216796875 325.325592041 320.013885498 315.3429870605
311.0010986328 306.9478149414 302.9578857422 299.0065917969 295.1770019531
291.3334960938 287.6834106445 284.1841125488 280.5910949707 276.6492004395
272.7226867676 269.3345031738 266.1708984375 263.0017089844 259.924987793
256.9866943359 254.1441955566 251.5435028076 249.0030975342 246.5422973633
244.1479034424 241.8175964355 239.675201416 237.8591003418 236.1912994385
234.6517944336 233.2675933838 231.7402954102 229.8446960449 227.1425933838
224.1616973877 221.6654968262 219.6983947754 218.2944946289 216.790802002
214.5041046143 212.9642028809 213.1392059326 214.19140625 215.2769927979
215.1533050537 213.0343933105 210.084197998 207.2209014893 204.4658966064
202.1450042725 200.2805023193 199.0523071289 198.0397033691 196.4483947754
193.8332977295 189.0131072998 183.7555999756 180.3699951172 176.1636962891
169.262802124 161.5937957764 154.3227996826 147.2265930176 140.0733947754
133.037399292 126.2121963501 120.1279983521 116.4811019897 111.212600708
99.45951080322 87.81179046631 82.9468536377 80.81121826172 78.48809051514
77.18647766113 76.30246734619 75.9909362793 76.44384002686 77.1955871582
77.81070709229 78.47844696045 79.34712219238 80.28526306152 81.35884094238
83.04522705078 86.32684326172 89.77546691895 92.12684631348 93.50890350342
93.7311630249 93.22682189941 92.38176727295 92.08229827881 93.00463104248
94.78484344482 96.86575317383 99.18480682373 101.596496582 104.3143997192
107.4097976685 110.388999939 112.7082977295 114.3246002197 114.9036026001
115.7718963623 117.8220977783 121.8127975464 129.032699585 136.7185058594
142.0641021729 146.7828979492 151.2490997314 157.4488983154 167.6763000488
178.1687927246 186.4026031494 190.6855010986 189.4337005615 184.0242004395
175.5032958984 167.2597961426 164.4429016113 162.7386932373 158.6128997803
153.6748962402 148.0211029053 141.2619018555 132.6811981201 124.459602356
119.2857971191 115.3015975952 111.3354034424 107.8721008301 104.6924972534
101.8374023438 99.18630981445 96.30065155029 92.58351135254 88.72637176514
85.25060272217 81.9408493042 78.7141418457 75.1443862915 70.98178100586
66.49429321289 62.10531997681 57.92790985107 54.09053039551 50.65427017212
47.68777084351 45.26029968262 43.31991958618 41.60095977783 39.5597114563
36.67221069336 32.38977050781 27.44366073608 23.02507019043 19.0447807312
15.58308982849 12.31569004059 8.440979957581 4.60666513443 1.276633024216
-1.90898299217 -5.21123600006 -8.50538921356 -11.4080095291 -14.3347997665
-17.6255302429 -21.3811397552 -26.7972106934 -31.2870597839 -31.4759197235
-30.9295692444 -32.3636894226 -34.3907203674 -36.696559906 -39.2209510803
-41.7610206604 -44.2600708008 -46.2354888916 -48.4813995361 -52.2707481384
-56.4876289368 -60.5412483215 -64.3666687012 -67.7666320801 -70.3529663086
-71.6366195679 -71.8563232422 -70.8692626953 -68.9307098389 -66.1619491577
-62.8691596985 -59.2684898376 -55.8890991211 -53.2974700928 -51.0655288696
-49.1733703613 -47.506690979 -46.0676498413 -44.7414016724 -43.0788993835
-41.5775108337 -40.7834892273 -40.1223106384 -39.2227096558 -38.1685218811
-36.9377708435 -35.4868392944 -34.0399589539 -31.4694690704 -25.7868499756
-21.0668792725 -21.690120697 -23.9039592743 -25.0348892212 -26.0050392151
-26.7766990662 -27.6342697144 -28.7430095673 -30.1504192352 -31.8477191925
-33.6540184021 -35.3733711243 -36.9262504578 -38.2367782593 -39.2909011841
```

```
-40.103351593 -40.6648483276 -41.0102310181 -41.127620697 -41.0465087891
-40.7542991638 -40.266658783 -39.5734786987 -38.675151825 -37.5672111511
-36.2366981506 -34.6806602478 -32.8994903564 -30.784160614 -28.1768302917
-25.3682003021 -22.6122398376 -19.9886894226 -17.4964694977 -15.6915102005
-15.3461103439 -15.510720253 -15.6682901382 -15.0740098953 -12.495639801
-9.26163387299 -7.55905818939 -3.03614997864 9.737277030945 24.37635040283
35.89714813232 44.33716964722 46.63610839844 47.5133895874 52.60205078125
55,78564071655 51.57862091064 45.99777984619 44.26770019531 43.44390106201
41.91432952881 40.29368972778 38.63911056519 37.00783157349 35.45018005371
34.06396102905 32.93613052368 32.18431854248 31.89891052246 31.9698009491
32.26200866699 32.70177078247 33.18320083618 33.69509124756 34.20087051392
34.70495986938 35.20946884155 35.71186065674 36.21417999268 36.72520065308
37.25915145874 37.81076812744 38.38148880005 38.96836090088 39.56980895996
40.18360137939 40.80754852295 41.44012832642 42.0795211792 42.72465133667
43.37419128418 44.02730178833 44.68302154541 45.3406791687 45.99956130981
46.65914154053 47.31888961792 47.97842025757 48.63737106323 49.29541015625
49.95227050781 50.60771942139 51.26153182983 51.91347885132 52.56340026855
53.2110710144 53.85631942749 54.49895858765 55.13880157471 55.7756690979
56,40940093994 57.03982162476 57,66675949097 58.29008102417 58.90962982178
59.52529144287 60.13692092896 60.74446105957 61.3477897644 61.94683837891
62.54153823853 63.1318397522 63.71765899658 64.29895019531 64.87566375732
65,44772338867 66.01508331299 66.57765960693 67.13536071777 67.68811035156
68.23580932617 68.77835845947 69.31565093994 69.84761047363 70.37433624268
70.89508056641 71.41097259521 71.92009735107
632.7407836914 627.4833984375 622.1359863281 616.6892700195 611.1801147461
605.5955810547 599.9298706055 594.1768188477 588.3303833008 582.3848266602
576.3350830078 570.176574707 563.9061889648 557.5211181641 551.0194091797
544.4005737305 537.662902832 530.8073120117 523.8317871094 516.7379760742
509.5242919922 502.1918945312 494.7406005859 487.1722106934 479.4881896973
471.691986084 463.7878112793 455.7813110352 447.6812133789 439.4963989258
431.2414855957 422.9301147461 414.5851135254 406.2268066406 397.8895874023
389.6032104492 381.4159851074 373.370513916 365.5257873535 357.9378051758
350.6653137207 343.7644958496 337.3062133789 331.3518066406 325.9932861328
321.3075866699 317.1682128906 313.6170043945 310.2172851562 306.7582092285
303.1149902344 298.8208007812 294.6690063477 291.2974853516 288.0422973633
284.3731994629 280.6340026855 277.0804138184 273.5777893066 270.032989502
266,5523071289 263,2141113281 260,0210876465 257,1690063477 254,4842071533
251.9541015625 249.5142059326 247.0569000244 244.724105835 242.5231933594
240.6119995117 239.1121063232 238.3845062256 238.8518066406 238.69090271
235.9745941162 232.9347991943 231.7794036865 231.5222015381 231.6531066895
230.7617034912 227.3063049316 224.0350036621 223.495803833 224.3773956299
226.4002075195 227.2306060791 224.4019012451 220.6233062744 217.8292999268
215.2003936768 212.7725067139 210.7973022461 209.6519927979 208.7200012207
207.1336975098 204.7731933594 201.3126983643 197.4815979004 194.2073974609
189.3374938965\ 180.7530975342\ 171.5180969238\ 164.400100708\ 157.9922027588
151.1589050293 144.0984954834 137.0547027588 130.5252075195 125.4711990356
```

```
119.8408966064 111.5719985962 102.4068984985 93.52381896973 86.46183776855
82.96444702148 81.40245819092 80.21038818359 79.65908050537 79.88562011719
80.22176361084 80.1029510498 80.04134368896 80.28486633301 80.66568756104
81.22998809814 82.29669952393 84.42916870117 86.74108123779 88.35257720947
89.3254776001 89.40377044678 89.24736785889 89.09934997559 89.04824829102
89.5669631958 90.52974700928 92.09102630615 94.14302825928 96.24495697021
98.30993652344 100.4446029663 102.3559036255 103.7726974487 104.6859970093
104.8591995239 105.0102996826 105.8656997681 107.1966018677 109.0019989014
113.032699585 120.1541976929 127.8874969482 132.6056060791 137.4808044434
145.9835968018 156.1428985596 166.4541015625 174.2357025146 175.9329986572
173.341003418 168.3339996338 163.6974945068 162.9427947998 162.9801025391
161.5858001709 159.1759033203 157.0003051758 152.7019042969 143.2014007568
133.0993041992 126.5226974487 121.5447006226 117.4794006348 114.1318969727
110.9839019775 108.0989990234 105.2386016846 102.116897583 98.50357055664
94.78468322754 91.33525848389 87.91306304932 84.46283721924 80.94635009766
77.19127655029 73.39836883545 69.6393737793 66.00443267822 62.74769973755
59,9213104248 57,58477020264 55,57764816284 53,83042907715 52,34651947021
51.19509887695 48.71603012085 43.1887512207 36.49589157104 30.21273040771
24.85388946533 21.34855079651 18.51281929016 15.60332965851 12.74472045898
9.696522712708 6.547399997711 3.165925979614 -.306661993265 -3.550978899
-7.0833067894 -11.007809639 -15.8105602264 -21.9081306458 -26.7769203186
-28.3210506439 -28.7256507874 -30.3362808228 -32.5857887268 -35.017539978
-37.6778411865 -40.5404701233 -43.7153015137 -47.2904815674 -50.6809997559
-53.3214797974 -56.3902511597 -61.3579597473 -66.7416534424 -71.2240982056
-74.7481231689 -76.7313613892 -77.2175979614 -76.0577392578 -73.5909881592
-70.1476287842 -66.012588501 -61.4138908386 -57.3471298218 -54.7712516785
-52.825969696 -51.2845306396 -49.9133911133 -48.4455795288 -46.9986190796
-45.1625595093 -43.45154953 -42.56275177 -41.9057502747 -41.1082496643 -40.181098938
-39.0203018188 -37.6038093567 -35.924079895 -33.363571167 -29.1840000153
-25.6263504028 -24.9414196014 -25.5856704712 -26.3101100922 -27.0083904266
-27.2452106476 -27.5275497437 -28.277759552 -29.498790741 -31,2240200043
-33.1102790833 -34.8201293945 -36.3652305603 -37.6777114868 -38.7640800476
-39.6134109497 -40.2312507629 -40.626209259 -40.8014183044 -40.768119812
-40.5266990662 -40.0844497681 -39.4409599304 -38.5966796875 -37.5518989563
-36.300491333 - 34.8288002014 - 33.1303100586 - 31.1663093567 - 28.8404407501
-26.3705005646 -23.9292392731 -21.5860290527 -19.4529094696 -17.8792095184
-17.3247394562 -17.1322193146 -16.8681507111 -15.9729795456 -13.7108402252
-10.6915302277 -7.93327283859 -1.4576779604 13.76165008545 30.17420005798
40.92633056641 47.24131011963 48.52108001709 48.75743103027 52.32609939575
54.52502822876 50.21559143066 44.61196899414 42.79732131958 41.98526000977
40.55018997192 39.05934143066 37.5852394104 36.16539001465 34.83673095703
33.70497894287 32.8434715271 32.24647903442 31.98373985291 31.96781921387
32,17398071289 32,54774093628 32,97826004028 33,44926834106 33,91865921021
34.39405822754 34.87421035767 35.35927963257 35.84815979004 36.34931182861
36.87232971191 37.41397857666 37.97446060181 38.55142974854 39.14307022095
39.74750137329 40.36246109009 40.98667907715 41.61827850342 42.25634002686
```

```
42.89942932129 43.54684066772 44.19746017456 44.85070037842 45.50569152832
46.16197967529 46.81887817383 47.47605133057 48.13299179077 48.78939819336
49.44491958618 50.09928894043 50.75220870972 51.40348052979 52.05284118652
52.7000617981 53.34492111206 53.98722076416 54.62673950195 55.26327896118
55.8966293335 56.52663040161 57.15306854248 57.77582168579 58.39468002319
59.00954818726 59.62026977539 60.22677993774 60.82892990112 61.42668914795
62.0199508667 62.6086807251 63.19281005859 63.77228927612 64.34706878662
64.91709899902 65.48233032227 66.0426864624 66.59809875488 67.14849090576
67.6937789917 68.23387908936 68.76870727539 69.29818725586 69.82244873047
70.34131622314 70.85077667236 71.35304260254
636.4846191406 631.2034912109 625.8798828125 620.4846801758 615.020324707
609.4818115234 603.8624267578 598.1569824219 592.3587036133 586.4622802734
580.4622192383 574.354309082 568.1345825195 561.8012695312 555.3516235352
548.7858276367 542.1019287109 535.3012695312 528.3822021484 521.3466186523
514.1928710938 506.9234008789 499.5379943848 492.0390014648 484.4287109375
476.7106933594 468.890411377 460.9732055664 452.9690856934 444.8864135742
436.7410888672 428.5452880859 420.3232116699 412.0922851562 403.8873901367
395.7341918945 387.6781921387 379.7546081543 372.0180053711 364.5192871094
357.3023986816 350.4097900391 343.9043884277 337.8546142578 332.3515930176
327.5145874023 323.4964904785 320.438293457 317.8222045898 315.1477050781
311.867401123 307.2070007324 302.4764099121 299.1140136719 296.1021118164
292.5860900879 288.9435119629 285.1972045898 281.3145141602 277.330291748
273.3359069824 269.5967102051 266.1094970703 263.1672058105 260.5379943848
258.2166137695 255.9524993896 253.5697021484 251.1685943604 248.6399993896
246.5843963623 245.0178985596 244.6383056641 246.4698944092 247.699005127
245.096206665 242.2942047119 242.5023956299 243.6311950684 244.7742004395
244.4537963867 240.1273956299 235.5886993408 234.3097991943 234.7868041992
237.6979980469 239.6139984131 236.3067016602 231.903793335 229.2321929932
227.1065979004 225.1416015625 223.4978027344 222.5265045166 221.4174957275
219.5505065918 217.3515930176 215.2117004395 212.570098877 209.0818939209
203.6253967285 193.9577026367 183.7230072021 176.9376983643 170.8948974609
163.9337005615 156.8811950684 149.9093933105 143.1269073486 136.6311035156
130.5756072998 126.265296936 120.3649978638 108.1205978394 96.46092987061
91.71321868896 89.55526733398 87.45604705811 86.27062988281 86.03021240234
85.94365692139 85.05436706543 84.13066101074 83.67214202881 83.48351287842
83.74025726318 84.35269165039 85.41216278076 86.59052276611 87.50106048584
88.1371383667 88.16886901855 88.09512329102 88.10195922852 88.14746856689
88.44217681885 89.0114364624 90.09359741211 91.5023727417 92.92748260498
94.25319671631 95.42955780029 96.32318878174 96.86269378662 97.03386688232
96.94174194336 96.62299346924 96.62156677246 96.27131652832 93.90367889404
94.15191650391 101.5335006714 110.2255020142 113.8375015259 117.2493972778
123.8752975464 132.3013000488 142.8571929932 151.7610015869 154.974105835
155.3489990234 154.8533935547 154.3401031494 155.0419006348 156.1425933838
157.4183959961 158.4454956055 160.5213928223 159.2814941406 149.7431945801
138.4452972412 130.946105957 125.4066009521 121.6498031616 118.7473983765
115.675201416 112.6286010742 109.393699646 106.1137008667 102.6996002197
```

```
99.27520751953 95.93356323242 92.59581756592 89.21183013916 85.87819671631
82.54135131836 79.31387329102 76.17156219482 73.24362945557 70.70887756348
68.549659729 66.82427978516 65.28038787842 63.78498077393 62.36698913574
61.64291000366 59.44347000122 53.09049987793 45.26898956299 37.52270126343
30.88227081299 27.39521026611 25.21891021729 23.39168930054 21.59049987793
18.66496086121 15.38296031952 11.70825958252 7.805035114288 4.102744102478
-2.5092000e-02 -4.3149061203 -9.12892723083 -14.4550800323 -19.077129364
-22.3199806213 -24.7103500366 -27.2081794739 -29.7738800049 -32.367401123
-35.1986618042 -38.3766212463 -42.0550384521 -47.0255813599 -51.6176109314
-53.4279212952 -55.842628479 -62.2139892578 -69.2053222656 -74.76927948
-79.1319732666 -81.6062316895 -82.3494873047 -81.0544662476 -78.1241836548
-74.1404266357 -69.3420028687 -63.9156303406 -59.0481300354 -56.0799713135
-54.396068573 -53.5268211365 -52.8199005127 -51.4107284546 -49.5519104004
-47.4226493835 -45.5172691345 -44.4905395508 -43.8427581787 -43.2472190857
-42.5228004456 -41.4191513062 -39.9085884094 -37.9368591309 -35.712600708
-33.6214103699 -31.6996898651 -29.8682899475 -28.7031497955 -28.7109107971
-28.9981498718 -28.6925697327 -28.5178794861 -28.9140300751 -29.8519001007
-31.4386196136 -33.2336082458 -34.7920303345 -36.2071304321 -37.4397506714
-38.4719810486 -39.3063697815 -39.9233093262 -40.3357009888 -40.5315208435
-40.5267295837 -40.3134002686 -39.9040794373 -39.2945213318 -38.4898986816
-37.4894218445 -36.2909812927 -34.8883209229 -33.2605514526 -31.4258804321
-29.3515300751 -27.1849308014 -25.0390701294 -23.031539917 -21.3519592285
-20.0272293091 -19.2094707489 -18.5502490997 -17.8406391144 -16.6896305084
-14.8625802994 -11.7955198288 -7.49863910675 .9063140153885 18.0311794281
35.12459945679 44.14743041992 48.77666854858 50.3558807373 50.71036911011
52,45043945312 52,66801834106 47,89926147461 42,57904815674 40,96157836914
40.24345016479 38.96049880981 37.67449188232 36.44387054443 35.30344009399
34.25065994263 33.37337112427 32.7216796875 32.27867889404 32.0668296814
32.04468154907 32.19984054565 32.49393081665 32.85391998291 33.26726150513
33.68899917603 34.12749862671 34.57905960083 35.04259109497 35.51657867432
36.00616073608 36.51736831665 37.04755020142 37.59672927856 38.16260910034
38.74353027344 39.33757019043 39.94277954102 40.55778121948 41.18091964722
41.81118011475 42.4472694397 43.08835983276 43.73339080811 44.381690979
45.03239822388 45.68495178223 46.33869171143 46.99314117432 47.64783096313
48.30234909058 48.95631027222 49.60940933228 50.26131057739 50.91173934937
51.5604095459 52.20706939697 52.85145950317 53.49333953857 54.13246154785
54.76860046387 55.40153121948 56.03105926514 56.65695953369 57.27907943726
57.89720916748 58.51126098633 59.12102890015 59.72647094727 60.32741928101
60.92383956909 61.51564025879 62.10277938843 62.68518829346 63.2628288269
63.8356590271 64.40363311768 64.96671295166 65.52481079102 66.07791900635
66.62593078613 67.168800354 67.70644378662 68.23877716064 68.7657699585
69.2875213623 69.80330657959 70.31427764893 70.81852722168
640.2468261719 635.0759277344 629.8181762695 624.4633789062 619.0477294922
613.5587158203 607.9904174805 602.3367919922 596.5921020508 590.7503051758
584.8063964844 578.7554931641 572.5946044922 566.3209228516 559.9326171875
553.4293212891 546.8098754883 540.0751953125 533.2244873047 526.2595214844
```

```
519.1793823242 511.9866027832 504.6813964844 497.2668151855 489.7453918457
482.121307373 474.3999938965 466.5881958008 458.6948852539 450.7301025391
442.7078857422 434.6426086426 426.554901123 418.4648132324 410.4010925293
402.391998291 394.4732971191 386.6834106445 379.0632019043 371.6625061035
364.5119934082 357.6608886719 351.134185791 344.9802856445 339.2307128906
333.8313903809 329.5682067871 327.2513122559 325.8461914062 324.5628051758
322.2513122559 317.5306091309 312.31640625 308.2573852539 304.6657104492
300.9706115723 297.2171936035 293.4902038574 289.4761962891 284.8048095703
280.0848999023 275.8937072754 272.1948852539 269.2810974121 266.9435119629
265.1577148438 263.3908081055 261.1523132324 258.6264038086 255.8894958496
253.4420928955 251.2713012695 250.2879943848 251.3343048096 252.1813964844
251.1497039795 250.128692627 250.8558044434 252.1273040771 252.8475036621
252.0744934082 248.7351989746 245.0769042969 243.5339050293 243.4904937744
245.2415008545 246.3845977783 244.3477935791 241.5066070557 239.7787017822
238.8943939209 239.116897583 239.1878051758 237.9949951172 235.8813018799
232.9627990723 229.866897583 227.1109924316 224.0321960449 220.3650970459
215.3041992188 208.2716064453 200.4226989746 192.8466033936 185.396697998
177.9640045166 170.5847015381 163.1934967041 155.7985992432 148.6278076172
142.3675994873 137.6777954102 131.7557067871 122.0409011841 112.0115966797
105.4459991455 101.0427017212 97.76293182373 95.52272796631 94.16259765625
93.10970306396 91.68203735352 90.28988647461 89.24784851074 88.55290222168
88.29147338867 88.30207061768 88.59426879883 88.96758270264 89.260887146
89,4864730835 89,4021987915 89,2798614502 89,24080657959 89,21639251709
89.31816864014 89.56800079346 90.16870880127 90.93762969971 91.69346618652
92.28988647461 92.62001800537 92.68549346924 92.44416809082 92.01260375977
91.45440673828 90.7642288208 90.20088195801 89.09789276123 86.98815917969
87.00553894043 91.93608856201 98.26434326172 101.8943023682 105.3184967041
110.657699585 117.3906021118 125.2547988892 131.8547973633 133.4826965332
134.2518005371 137.1602935791 140.4515991211 143.0487976074 145.6602935791
148.9967956543 152.5200042725 155.87159729 155.3647003174 146.967300415
136.5411987305 129.9828948975 125.6850967407 123.5793991089 121.9092025757
118.7198028564 115.106300354 111.7698974609 108.5839996338 105.4189987183
102.2965011597 99.18229675293 96.04753112793 92.91356658936 89.88481903076
86,97625732422 84,26392364502 81,73829650879 79,49942016602 77,68621826172
76.23356628418 75.19106292725 74.12480163574 72.83690643311 71.15738677979
68.85162353516 65.39827728271 60.10263824463 53.71115112305 46.99885940552
41.16709899902 37.63356018066 35.30929946899 33.3196105957 31.14882087708
27.74793052673 23.86218070984 19.66411972046 15.43058013916 12.03001976013
8.204084396362 3.084784030914 -2.32227706909 -7.41926193237 -12.1233301163
-15.9205904007 -19.2343292236 -22.3352203369 -25.2716293335 -28.4535503387
-31.7880992889 -35.1698608398 -38.9093818665 -43.2900314331 -47.6817893982
-51.5325889587 -56.3664093018 -63.807598114 -71.663482666 -78.4782562256
-83.8041229248 -86.6291427612 -87.4603271484 -85.9996185303 -82.6626968384
-78.2580871582 -73.0401306152 -67.3619384766 -61.9664993286 -57.4710617065
-55.0010299683 -56.040309906 -57.2255592346 -55.2895202637 -52.2948112488
-49.7097015381 -47.5659713745 -46.2146492004 -45.4901695251 -45.4770698547
```

```
-45.3495407104 -44.2213401794 -42.5573501587 -40.6885108948 -38.9657096863
-37.5034217834 -35.9652099609 -34.2539405823 -32.7288017273 -32.1446113586
-31.960729599 -31.4959793091 -31.1692008972 -31.2315597534 -31.7615604401
-32.8178787231 -34.0860710144 -35.308429718 -36.4805984497 -37.5363311768
-38.46144104 -39.2138786316 -39.788608551 -40.1702308655 -40.3578910828
-40.3495903015 -40.1455192566 -39.7474784851 -39.1566085815 -38.3737182617
-37.402381897 -36.2415809631 -34.8975296021 -33.3657493591 -31.6734008789
-29.8008708954 -27.8783397675 -25.9934005737 -24.2626495361 -22.8159503937
-21.5809707642 -20.6507205963 -19.7362804413 -18.762430191 -17.3762607574
-15.1126804352 -11.4687700272 -6.5998249054 2.566977024078 20.51100921631
37.51345825195 44.98860931396 48.42105102539 50.76892089844 51.75719070435
51.83338928223 50.01145172119 44.94818115234 40.07514953613 38.70426177979
38.19763183594 37.14017105103 36.12561035156 35.18817901611 34.34748077393
33.60717010498 32.99803924561 32.55487060547 32.25905990601 32.12363052368
32.12041854858 32.24488067627 32.4720916748 32.76988983154 33.12192153931
33.49821090698 33.90042877197 34.32133102417 34.76163101196 35.21826934814
35.69441986084 36.19234848022 36.70998001099 37.24671173096 37.80059814453
38.36980819702 38.95272064209 39.54734039307 40.15250015259 40.76651000977
41.38845062256 42.01696014404 42.65127182007 43.29022979736 43.93318939209
44.57920074463 45.22769927979 45.87791061401 46.52941131592 47.18154907227
47.83396911621 48.48617935181 49.13785171509 49.78857040405 50.43804931641
51.08592987061 51.73194885254 52.37577819824 53.01716995239 53.6558303833
54.29151916504 54.9239692688 55.55298995972 56.17831039429 56.79977035522
57.41714096069 58.03033065796 58.63912963867 59.24346160889 59.8431892395
60.43825149536 61.02856063843 61.61407089233 62.19474029541 62.77051925659
63.34136962891 63.90726089478 64.46814727783 65.0240020752 65.57476806641
66.1203918457 66.66081237793 67.19597625732 67.72585296631 68.25032043457
68.76956939697 69.28347015381 69.78800201416 70.28542327881
644.3322143555 639.1461181641 633.9188842773 628.6220092773 623.2581176758
617.8225708008 612.3090209961 606.7119750977 601.025390625 595.2437133789
589.3615722656 583.3745727539 577.2791748047 571.0731201172 564.7543945312
558.3229980469 551.7775878906 545.1196289062 538.3483276367 531.4658203125
524.4716796875 517.3682861328 510.1570129395 502.8405151367 495.4222106934
487.9061889648 480.2990112305 472.6064147949 464.8388061523 457.0050964355
449.120513916 441.1976013184 433.2576904297 425.3185119629 417.4078063965
409.5505065918 401.7799072266 394.1311035156 386.6365966797 379.3421020508
372.2702941895 365.4790039062 358.9659118652 352.7579040527 346.9065856934
341.0809936523 336.575012207 334.74609375 334.0819091797 333.7221069336
332.3125915527 327.8942871094 322.5109863281 317.8298034668 313.4090881348
309.2150878906 305.2049865723 301.3846130371 297.1588134766 291.7850036621
286.291595459 281.7604064941 277.9692993164 275.2471923828 273.3203125
272.1889038086 271.1152954102 269.3645019531 267.1391906738 264.7219848633
261.9559936523 258.7821960449 256.515411377 255.5787963867 255.9002075195
256.7296142578 257.8558044434 258.9451904297 259.5043945312 258.9512939453
257.4215087891 255.2301025391 252.891998291 251.5117950439 250.8303070068
250.9828033447 251.2301025391 250.596496582 249.8484954834 249.3354034424
```

```
249.574005127 251.7384033203 253.3193054199 251.9024047852 248.9761962891
245.2548980713 241.1824951172 237.4178924561 233.5722961426 229.5433959961
225.3016967773 221.5158996582 216.6882019043 208.8356018066 200.1251068115
192.2292938232 184.3824005127 176.4515991211 168.6764984131 161.1018981934
154.1634979248 147.8112030029 141.4591064453 135.1083068848 128.2953033447
120.8401031494 114.2475967407 109.7562026978 106.4729003906 103.8630981445
101.7603988647 99.75843811035 98.026222229 96.51634979248 95.32151031494
94.52445983887 93.97901153564 93.63474273682 93.40966796875 93.18409729004
93.00392913818 92.68534851074 92.39832305908 92.16307830811 91.96267700195
91,90689849854 91,90841674805 92,07272338867 92,25109100342 92,36609649658
92.28214263916 91.90033721924 91.23457336426 90.29067230225 89.25842285156
88.25356292725 87.24825286865 86.37270355225 85.59020233154 85.23441314697
85,9008026123 87,930519104 90,93457794189 94,12074279785 97,74266815186
102.1624984741 106.9138031006 111.4636001587 114.9313964844 114.5866012573
114.8310012817 119.8986968994 125.8823013306 129.8582000732 133.6156005859
138.4653015137 142.7801971436 145.6672058105 145.1410064697 138.3276062012
129.9969940186 125.5626983643 122.9740982056 122.6298980713 122.3955993652
119.365196228 115.6738967896 112.6249008179 109.7446975708 106.8998031616
104.1192016602 101.2795028687 98.46453857422 95.67909240723 93.03704071045
90.53856658936 88.30236053467 86.32875061035 84.71338653564 83.53912353516
82.72091674805 82.30127716064 81.80890655518 80.97995758057 79.04975891113
75.0103302002 70.15453338623 66.02722167969 61.75494003296 56.85943984985
52,40155029297 49.07899093628 46.4947013855 44.20692062378 41.40705871582
37.22449111938 32.2335395813 26.94182014465 22.17712020874 19.0590801239
15.83040046692 10.31733989716 4.357748985291 -.502871990204 -5.03858089447
-9.04441738129 -12.7046203613 -16.1994094849 -19.5929908752 -23.4498996735
-27.3780994415 -31.0191192627 -34.6975288391 -38.253238678 -42.5331993103
-48.8213500977 -56.2898597717 -64.5013809204 -73.1611633301 -81.7061767578
-88.3532485962 -91.5344161987 -91.9142227173 -90.064453125 -86.5587997437
-82.0189208984 -76.7707519531 -71.2054519653 -65.7468414307 -60.004360199
-56.4905090332 -58.7211303711 -61.1861495972 -58.5305290222 -54.6060791016
-51.7807693481 -49.4434509277 -47.848449707 -47.0424804688 -47.5029907227
-47.9418716431 -46.8640708923 -45.3069496155 -43.852558136 -42.450668335
-41.1027984619 -39.698009491 -38.3135108948 -37.0019493103 -36.1062698364
-35.5094795227 -35.0058784485 -34.6488685608 -34.3945198059 -34.3872718811
-34.7451896667 -35.380821228 -36.1770401001 -37.05260849 -37.8890304565
-38.6580505371 -39.2934303284 -39.7861289978 -40.1114692688 -40.2625617981
-40.2344284058 -40.0210800171 -39.623790741 -39.0397186279 -38.2698402405
-37.3184890747 -36.185710907 -34.8905296326 -33.4373588562 -31.8700904846
-30.163690567 -28.4460792542 -26.7765903473 -25.2242908478 -23.8966808319
-22.6906299591 -21.6842498779 -20.6326198578 -19.5316905975 -17.8229198456
-14.8788099289 -10.5854196548 -5.30238199234 3.674671888351 21.13793945312
37 99914932251 44.70215988159 47.76866149902 51.10842895508 52.42750930786
50.98059082031 47.47755050659 42.17176055908 37.409740448 36.10005950928
35.93375015259 35.19483947754 34.51274108887 33.89923095703 33.36602020264
32.93519973755 32.59313964844 32.35200119019 32.20550918579 32.15412139893
```

```
32.18429946899 32.29111862183 32.46368026733 32.70388031006 32.99839019775
33.33052825928 33.69887924194 34.09022903442 34.50817871094 34.94704055786
35.40916824341 35.89291000366 36.3974609375 36.92110061646 37.46237945557
38.01932907104 38.59053039551 39.17412948608 39.76895904541 40.37345123291
40.98664093018 41.60723114014 42.2343711853 42.86695861816 43.50423812866
44.14527893066 44.78944015503 45.43592834473 46.08422851562 46.73366928101
47.38381958008 48.03414916992 48.68426895142 49.3337097168 49.98215103149
50.62916946411 51.27447891235 51.91770935059 52.55855941772 53.19672012329
53.83192062378 54.4638710022 55.09233093262 55.71702957153 56.33779907227
56,95439147949 57,5666809082 58,17446899414 58,77767944336 59,37614822388
59.96982955933 60.55862045288 61.14249038696 61.72138977051 62.29528045654
62.8641204834 63.42790985107 63.98659896851 64.54016876221 65.08857727051
65.63178253174 66.16974639893 66.7024307251 67.2297668457 67.75173187256
68.26846313477 68.77925109863 69.28526306152 69.7845916748
648.4376831055 643.3643798828 638.2083740234 632.9586791992 627.6503295898
622.2716064453 616.8170166016 611.2807006836 605.6572265625 599.940612793
594.1262207031 588.208984375 582.1862792969 576.0551147461 569.8142700195
563.4633178711 557.0015258789 550.4301147461 543.7487792969 536.9595947266
530.0629882812 523.0612182617 515.9559936523 508.7503967285 501.4479980469
494.0534973145 486.5728149414 479.0130004883 471.383392334 463.6942138672
455.9585876465 448.1908874512 440.4093933105 432.6333007812 424.8861083984
417.1933898926 409.5830078125 402.0885009766 394.736907959 387.5681152344
380.6062011719 373.8963928223 367.4577026367 361.3301086426 355.5606079102
350.0870056152 345.8111877441 343.6058959961 342.4725952148 341.5516967773
339.895904541 336.366394043 331.7463989258 326.7828979492 321.7439880371
317.029510498 312.5726928711 308.3312988281 303.6187133789 297.6021118164
291.562713623 286.8414001465 283.1687011719 280.7481994629 279.3340148926
278.7644042969 278.4440917969 277.8190917969 276.7049865723 275.1505126953
272.265411377 267.2770996094 262.6943054199 260.2556152344 260.3409118652
263.1618041992 266.3262939453 267.5787963867 267.3223876953 265.6452026367
263.3923034668 260.9522094727 258.7171936035 257.4006958008 256.4374084473
256.1470031738 256.3902893066 256.4006958008 256.6123962402 256.8806152344
257.5577087402 259.3692016602 260.4743041992 259.3760986328 256.7691040039
253.3768005371 249.5207061768 245.7303009033 241.8233947754 237.678894043
233.9317932129 230.9586029053 227.1654968262 221.1773071289 213.6927947998
205.620803833 197.2675018311 189.0359039307 180.8896942139 172.8114013672
165.1654052734 158.3397064209 152.2980041504 146.7425994873 140.8137969971
133.7489013672 126.8309020996 122.0048980713 118.2626037598 114.8268966675
111.8308029175 109.1461029053 106.8832015991 104.993598938 103.395401001
102.1268005371 101.0824966431 100.193901062 99.42887115479 98.73866271973
98.13803863525 97.55753326416 97.04844665527 96.62007141113 96.25187683105
96.00301361084 95.76657867432 95.55905914307 95.27973175049 94.88751220703
94.26463317871 93.29064941406 91.98589324951 90.3092880249 88.70599365234
87.58226013184 86.68073272705 85.78679656982 85.41290283203 85.9532623291
86.62542724609 87.10391998291 87.99687194824 89.89433288574 92.58406066895
95.72487640381 98.63553619385 101.2507019043 103.1881027222 103.3291015625
```

```
104.6258010864 109.1551971436 114.6651992798 119.0971984863 123.2261962891
127.5883026123 130.9649963379 132.3352050781 131.3359069824 126.4568023682
120.956199646 118.1588973999 116.7947998047 117.234703064 117.7485961914
116.292098999 114.0529022217 111.8421020508 109.5783004761 107.2413024902
104.8487014771 102.3886032104 99.9303817749 97.52298736572 95.2544631958
93.17523193359 91.37030029297 89.88339996338 88.77323913574 86.86799621582
85.34400177002 84.12480163574 82.90560150146 81.68640136719 80.16239929199
78.6383972168 77.54004669189 73.29358673096 69.52641296387 65.62803649902
61,96369934082 59,1867980957 56,9479598999 55,48432922363 52,99071884155
47.60660171509 40.74583053589 33.26259994507 26.91152954102 23.68828010559
20.93839073181 16.05868911743 10.6831703186 6.180689811707 1.939934968948
-1.94078695774 -5.64025211334 -9.39842510223 -13.1999101639 -17.3281707764
-21.6096401215 -25.7727508545 -29.9286594391 -34.1658782959 -39.3952789307
-46.389831543 -54.454410553 -62.7303009033 -72.1503829956 -84.3292236328
-94.1376876831 -96.5791473389 -95.3112335205 -93.01146698 -89.5482635498
-85.1974563599 -80.2486495972 -75.0510101318 -69.8254470825 -64.6895065308
-61.283531189 -61.6223716736 -62.1939811707 -59.6184501648 -56.0993118286
-53.1657600403 -50.7764587402 -49.3106803894 -48.6369400024 -48.93724823
-49.3415107727 -48.7622718811 -47.8140487671 -46.9319801331 -45.9424705505
-44.6812515259 -43.3635482788 -42.2458114624 -41.1396102905 -40.0028381348
-39,109249115 -38,7474403381 -38,4329605103 -37,6849517822 -36,9551391602
-36.7453804016 -36.8885803223 -37.2956085205 -37.868938446 -38.462310791
-39.0417098999 -39.5309791565 -39.9168815613 -40.1615715027 -40.2592086792
-40.1925392151 -39.958480835 -39.5494194031 -38.9651184082 -38.202129364
-37.2652511597 -36.1529006958 -34.8832397461 -33.4532012939 -31.9426403046
-30.3958492279 -28.8580303192 -27.34375 -25.9089508057 -24.6334209442 -23.4321994781
-22.3336906433 -21.1785392761 -19.9719600677 -18.0448303223 -14.7803602219
-10.2585201263 \; -4.73811101913 \; 3.880043029785 \; 19.56751060486 \; 35.38888168335
44.32949829102 49.83351135254 52.50148010254 52.42760848999 50.74592971802
46.93772888184 40.41442108154 34.67919158936 33.3455581665 33.50576019287
33.16114044189 32.88061904907 32.60589981079 32.37963104248 32.24314117432
32.15702056885 32.12701034546 32.14019012451 32.16680908203 32.22290039062
32.31341171265 32.43814086914 32.62899017334 32.87532043457 33.16999816895
33.50736999512 33.87562942505 34.27433013916 34.69766998291 35.14570999146
35.6159286499 36.10704040527 36.61748886108 37.14575958252 37.69017028809
38.24935150146 38.82160949707 39.40584182739 40.00051116943 40.60469055176
41.2170791626 41.83683013916 42.46277999878 43.09418106079 43.73001861572
44.36967086792 45.01224136353 45.65719985962 46.30379867554 46.95158004761
47.59991073608 48.24840927124 48.89649963379 49.54383087158 50.18994903564
50.83451080322 51.47708129883 52.11737060547 52.75498962402 53.38967895508
54.02109146118 54.64897918701 55.27304077148 55.89310073853 56.50888061523
57,1202507019 57,72700881958 58,32905960083 58,92625045776 59,51852035522
60.10577011108\ 60.68796920776\ 61.2650718689\ 61.83703994751\ 62.40386962891
62.96551895142\ 63.52199172974\ 64.07324981689\ 64.61929321289\ 65.16005706787
65.69554138184 \ 66.2257232666 \ 66.75052642822 \ 67.2699432373 \ 67.78414916992
68.29302215576 68.79261779785 69.28515625
```

```
652.8538818359 647.7741699219 642.655090332 637.4691772461 632.2192993164
626.9011230469 621.5087890625 616.0374755859 610.4812011719 604.8347167969
599.0930175781 593.2517700195 587.3079223633 581.2589111328 575.1032104492
568.8408203125 562.4711303711 555.9954833984 549.4138183594 542.728515625
535.9398803711 529.05078125 522.0631103516 514.9799804688 507.8055114746
500.5440979004 493.2025146484 485.7869873047 478.307800293 470.7738037109
463.1993103027 455,5967102051 447,9848937988 440.3806152344 432.8073120117
425.2875061035 417.8474121094 410.5161132812 403.3190917969 396.2900085449
389.4567871094 382.8504943848 376.5297851562 370.5367126465 365.0288085938
360.0992126465 356.0820007324 353.234588623 351.0456848145 348.9090881348
346.546295166 343.7457885742 340.0736083984 335.129699707 329.7233886719
324.5408935547 319.4041137695 314.4270019531 308.9780883789 302.2366943359
295.8295898438 291.1821899414 287.8453063965 285.924987793 285.0534057617
285.0100097656 285.4440917969 286.0051879883 286.2525939941 285.9750061035
284.1307983398 278.8517150879 273.1073913574 269.5260009766 268.5490112305
272.012298584 276.078704834 276.6586914062 275.3641052246 272.6991882324
269.3612976074 266.0516967773 263.3222961426 261.9284973145 261.2969055176
261.1943054199 261.5303039551 261.8594055176 262.3981018066 262.9070129395
263.4303894043 264.1268005371 264.219909668 263.3619995117 261.4892883301
258.9013061523 255.7572937012 252.387298584 248.8442993164 244.9241943359
241.2841033936 238.2234039307 234.8318023682 230.6593933105 225.0509033203
217.4019012451 208.9456939697 200.8013000488 192.5769958496 184.108001709
176.0641021729 169.0352020264 162.8730010986 157.1701049805 151.3896942139
144.8565979004 138.5182952881 133.9617004395 130.1461029053 126.2705993652
122.6952972412 119.4548034668 116.6302032471 114.3244018555 112.4179992676
110.7485961914 109.2918014526 107.9399032593 106.7123031616 105.5879974365
104.6138000488\ 103.7198028564\ 102.960899353\ 102.2994003296\ 101.7302017212
101.3123016357 100.8636016846 100.3812026978 99.76348114014 98.97422790527
97.92211914062 96.49742126465 94.73766326904 92.5209197998 90.50570678711
89.32875823975 88.57039642334 87.77649688721 87.49273681641 88.35926818848
89.06665802002 88.51644897461 88.02175140381 88.7459564209 90.07527160645
91.65234375 93.14962005615 94.38983917236 95.68757629395 96.9249420166
99.03447723389 102.1846008301 106.0365982056 110.1100006104 113.9104995728
117.1083984375 118.9033966064 118.5257034302 116.4903030396 113.0106964111
109.8696975708 108.7244033813 108.8467025757 110.0833969116 111.261100769
111.56199646 111.1295013428 110.0355987549 108.5074005127 106.7279968262
104.7670974731 102.7098007202 100.6323013306 98.5983505249 96.7038269043
94.99809265137 93.57977294922 92.48497772217 91.77339172363 91.13520050049
89.91600036621 88.69680023193 87.47760009766 86.25839996338 84.73439788818
83.51519775391 81.99120330811 80.46914672852 76.67709350586 73.22743225098
70.22434997559 67.92450714111 66.06063842773 65.36871337891 63.2808303833
57.17176055908 49.19564819336 40.3113899231 32.58320999146 28.81049919128
25,95976066589 21.21216011047 16.38981056213 12.26980018616 8.550065994263
5.292904853821 1.804044961929 -2.11541199684 -6.36218881607 -10.7338495255
-15.2051696777 -19.7893104553 -24.6336307526 -29.9319896698 -36.1534004211
-43.502948761 -51.6279602051 -59.555519104 -69.1869888306 -84.2975234985
```

```
-96.7325973511 -98.9048233032 -96.7439117432 -94.6030807495 -91.6658096313
-87.7822723389 -83.4299316406 -78.7222213745 -74.0662765503 -69.9671401978
-66.6694869995 -64.5492172241 -62.6476783752 -60.0908203125 -57.1795310974
-54.1734809875 -51.801700592 -50.5996513367 -50.25730896 -50.3481216431
-50.5155792236 -50.379119873 -50.054561615 -49.6848716736 -49.058719635
-47.8768997192 -46.5907402039 -45.7325706482 -44.8241691589 -43.5579605103
-42.4292106628 -42.0940208435 -41.7824211121 -40.5770606995 -39.3474082947
-38.7632293701 -38.5001182556 -38.5583114624 -38.8375892639 -39.1726989746
-39.5541687012 -39.8811798096 -40.1467399597 -40.2975692749 -40.3282585144
-40.2134208679 -39.9483299255 -39.5214118958 -38.930519104 -38.1703796387
-37.2451705933 -36.1485786438 -34.904800415 -33.483341217 -32.0123214722
-30.5734500885 -29.1491603851 -27.7035007477 -26.2973003387 -25.0163497925
-23.7713794708 -22.6004505157 -21.3316898346 -20.0409698486 -18.029750824
-14.7613601685 -9.99875545502 -4.10213899612 4.76792383194 19.3362903595
34.18173980713 45.0179901123 51.89730834961 53.05815124512 51.10010147095
49.39213180542 45.80688858032 38.54986953735 32.17417907715 30.84523010254
31.32579040527 31.27405929565 31.33827018738 31.33370018005 31.37430000305
31.50230026245 31.67770957947 31.88662910461 32.05406951904 32.14881896973
32.19902038574 32.26593017578 32.36169052124 32.52209091187 32.7378692627
33.00585174561 33.32186126709 33.67139053345 34.05590820312 34.46485137939
34.90032958984 35.35692977905 35.83514022827 36.33229064941 36.84772109985
37.37950897217 37.92668151855 38.48754882812 39.06111907959 39.64590835571
40.24100875854 40.84511184692 41.45735931396 42.07658004761 42.70198822021
43.33256912231 43.96760940552 44.60620117188 45.24774932861 45.8914604187
46.53681945801 47.18313980103 47.82995986938 48.47668838501 49.1229095459
49.76808929443 50.41188049316 51.05379867554 51.69350814819 52.33058166504
52.96474075317 53.59558868408 54.22288894653 54.84627914429 55.46561050415
56.08055114746 56.690990448 57.29668045044 57.89754867554 58.49343109131
59.0842590332 59.66994094849 60.25043869019 60.82571029663 61.39574050903
61.96051025391 62.52001190186 63.07423019409 63.62316131592 64.16678619385
64.70510864258 65.23809814453 65.76573181152 66.28798675537 66.80486297607
67.31651306152 67.82225799561 68.32327270508 68.81768035889
657.2916259766 652.326171875 647.2833251953 642.1506958008 636.9625854492
631,7081298828 626,382019043 620,979309082 615,4946899414 609,9227905273
604.2592163086 598.4990844727 592.6403198242 586.6796875 580.6165771484
574.4503173828 568.1809082031 561.809387207 555.3366088867 548.7642822266
542.0936279297 535.3272705078 528.4675292969 521.517578125 514.481628418
507.3644104004 500.1722106934 492.9122009277 485.5935058594 478.2258911133
470.8218994141 463.395111084 455.9617919922 448.5397033691 441.1489868164
433.812286377 426.5520935059 419.3962097168 412.3684082031 405.4999084473
398.8211975098 392.3640136719 386.1926879883 380.3476867676 375.00390625
370.2645874023 366.142791748 362.812713623 359.7590942383 356.6365966797
353.6387023926 350.6713867188 347.1469116211 342.4277038574 337.0221862793
331.4117126465 325.5494995117 319.5008850098 312.934387207 305.3597106934
298.6398925781 294.453704834 291.8835144043 290.6419067383 290.438293457
291.0530090332 292.3330993652 293.8507080078 295.5144042969 297.2788085938
```

```
298.155090332 297.3586120605 294.6781005859 289.3731994629 285.4166870117
286.7623901367 288.8179931641 287.4194946289 284.250793457 280.3070983887
275.7854919434 270.7179870605 266.782989502 265.829498291 266.1120910645
266.2467956543 266.5150146484 266.7640075684 267.099609375 267.4255981445
267.5604858398 267.5859069824 267.2387084961 266.2742004395 264.8059997559
262.700012207 260.1047973633 257.2438049316 254.1472015381 250.8630981445
247.6174926758 244.6226043701 241.4969024658 237.7769927979 232.9196929932
226.2821960449 218.7449951172 211.3923034668 203.6940002441 195.254699707
186.9192047119 179.483795166 172.7957000732 166.6282958984 160.6994934082
154.6298065186 148.9647979736 144.5124053955 140.7037963867 137.241897583
133.8795928955 130.2947998047 126.9490966797 124.2695999146 122.0413970947
120.1116027832 118.3460006714 116.5587005615 114.8529968262 113.339302063
112.0074996948 110.8305969238 109.8190994263 108.9412002563 108.1999969482
107.6411972046 107.0544967651 106.3933029175 105.570098877 104.4825973511
103.1266021729 101.4218978882 99.40561676025 97.12579345703 95.0495223999
93.56934356689 92.49855041504 91.61715698242 91.1594619751 91.44635009766
91.53733062744 90.73928833008 89.84832000732 89.71421051025 89.95664978027
90.3370513916 90.69040679932 90.88983917236 91.53043365479 92.68952941895
94.4150390625 96.90646362305 99.77903747559 103.0326004028 106.0690994263
108.1860961914 108.7603988647 107.2142028809 104.2419967651 99.40072631836
96.07276916504 97.54856109619 100.6383972168 103.3009033203 105.5782012939
106.9616012573 107.6479034424 107.4916000366 106.6798019409 105.4880981445
104.0090026855 102.368598938 100.6577987671 98.97235107422 97.39703369141
96.01452636719 94.8959197998 94.10359191895 93.66520690918 92.65920257568
91,13520050049 90.22080230713 89,30639648438 88.39199829102 87.78240203857
87.17279815674 86.5632019043 85.97119903564 82.55166625977 79.55431365967
76.983543396 74.91854858398 73.14610290527 71.91143798828 69.48348999023
64.29089355469 57.39791870117 49.68244934082 42.53221893311 37.42929840088
32.82339096069 26.76725006104 21.16715049744 17.4158706665 14.64988994598
12.67146968842 10.05731010437 5.596982002258 .5153229832649 -4.22048091888
-8.91189002991 -13.6023797989 -18.7037391663 -24.4875602722 -31.2555503845
-39.4580688477 -48.0641288757 -55.9800300598 -65.6277999878 -79.611541748
-91.3934707642 -95.4571990967 -95.4121398926 -94.1277694702 -92.1436767578
-89.5353775024 -86.1765670776 -82.0608215332 -77.7844085693 -73.9971313477
-70.3854370117 -67.3460083008 -64.4941177368 -61.5699310303 -58.5168495178
-54.7262992859 -51.7926712036 -51.325958252 -51.8483314514 -52.0862503052
-52.1844711304 -52.1150283813 -51.9720001221 -51.7250518799 -51.2045593262
-50.2840805054 -49.2501106262 -48.4172210693 -47.4827308655 -46.2303504944
-44.965549469 -44.0930099487 -43.3157997131 -42.2886581421 -41.2801589966
-40.5385704041 -39.9971313477 -39.7808609009 -39.7945594788 -39.9210700989
-40.1184387207 -40.3003387451 -40.4459381104 -40.5033302307 -40.4622688293
-40.2947502136 -39.9941596985 -39.5446090698 -38.9432411194 -38.1806182861
-37.2610397339 -36.1795692444 -34.9561500549 -33.5869598389 -32.1667289734
-30.7583808899 -29.3388996124 -27.865819931 -26.4086799622 -25.0620307922
-23.7529201508 -22.4900493622 -21.1346797943 -19.6944103241 -17.6067199707
-14.4575500488 -9.39211845398 -1.95274603367 8.803239822388 25.48883056641
```

```
41.39625167847 49.47483062744 52.8710899353 52.2332611084 48.94356155396
45.91083908081 41.74628829956 35.29806900024 29.95005989075 28.9678401947
29.62495994568 29.80057907104 29.99054908752 30.12508010864 30.32906913757
30.70610046387 31.1687297821 31.67202949524 32.04893112183 32.12728118896
32.09592819214 32.12969970703 32.20975112915 32.35794830322 32.56254959106
32.82141113281 33.12701034546 33.46805953979 33.84236907959 34.24192047119
34.66621017456 35.11159896851 35.57752990723 36.06241989136 36.56531906128
37.08499908447 37.62034988403 38.17008972168 38.73313140869 39.3081817627
39.89426040649 40.49013137817 41.09490966797 41.70742034912 42.32685852051
42.95215988159 43.58261108398 44.21723937988 44.85540008545 45.4962310791
46.13917922974 46.78348922729 47.42866897583 48.07403182983 48.71915054321
49.3634185791 50.00645065308 50.64772033691 51.28684997559 51.92338180542
52.55699157715 53.18727111816 53.81396102905 54.43669891357 55.05525970459
55.66934967041 56.27882003784 56.88343811035 57.48310089111 58.07764053345
58.66699981689 59.25107955933 59.82984924316 60.40327072144 60.97132873535
61.53401947021 62.09133148193 62.64326858521 63.18983840942 63.73104095459
64.2668762207 64.79734039307 65.32241821289 65.84210968018 66.35639953613
66.86549377441 67.36927032471 67.86389160156 68.3515625
662.0247192383 657.0618286133 652.0618286133 646.9982910156 641.8745727539
636.6870117188 631.4301757812 626.0999145508 620.6906738281 615.1978149414
609.6165771484 603.9431762695 598.174621582 592.3087158203 586.3444213867
580.2811889648 574.1193847656 567.8602294922 561.5040893555 555.053527832
548.5095825195 541.8753051758 535.1527709961 528.3455810547 521.4581298828
514.4946899414 507.4621887207 500.3670043945 493.2188110352 486.0263061523
478.8027038574 471.5595092773 464.3139038086 457.0806884766 449.8807983398
442.7327880859 435.6604919434 428.6859130859 421.8371887207 415.1379089355
408.6300048828 402.3351135254 396.329498291 390.6246948242 385.3573913574
380.6200866699 376.2821044922 372.4009094238 368.6516113281 364.7380981445
360.970703125 357.4956970215 353.7903137207 349.2827148438 343.9912109375
337.9332885742 331.2568054199 324.1632080078 316.6900939941 308.5349121094
301.4715881348 297.5212097168 295.587097168 294.9991149902 295.6217041016
296.9825134277 298.9592895508 301.2396850586 304.0111999512 307.5436096191
311.0278930664 314.9400939941 316.1181945801 310.2343139648 303.712097168
302.5448913574 301.8367919922 298.150604248 293.3399047852 288.3680114746
282.9721984863 276.4945068359 271.4660949707 270.7500915527 271.588104248
271.6064147949 271.6010131836 271.4303894043 271.1770935059 270.9443054199
270.5238037109 270.004699707 269.2437133789 268.232208252 266.9191894531
265.1937866211 263,1304016113 260.8135986328 258.2972106934 255.6822967529
252.9505004883 250.0503997803 246.8780975342 243.1873016357 238.6963043213
233.1107940674 226.7861022949 220.4904937744 213.5791015625 205.5384979248
197.275894165 189.5858001709 182.3242950439 175.399597168 169.1179046631
163.4747924805 158.5057983398 154.2324981689 150.4781036377 147.5095977783
144.5751953125 140.8932952881 137.3101959229 134.4842987061 132.0375976562
129.8807067871 127.8444976807 125.6748962402 123.6166000366 121.7957992554
120.1894989014 118.7304992676 117.4694976807 116.3268966675 115.3728027344
114.6523971558 113.9887008667 113.334602356 112.4247970581 111.1141967773
```

```
109.4822006226 107.5649032593 105.5143966675 103.4027023315 101.3899002075
99.56938171387 98.05142974854 96.90296173096 96.06561279297 95.53753662109
94.94761657715 94.15450286865 93.27221679688 92.54918670654 91.9197769165
91.3646774292 90.87547302246 90.35736846924 90.26669311523 90.7237701416
91.80969238281 93.58875274658 95.73444366455 98.13928222656 100.1143035889
101.1283035278 100.756401062 98.5474395752 95.01999664307 88.91232299805
84.92371368408 88.2399520874 93.63828277588 97.38349151611 100.4887008667
102.7005004883 104.075302124 104.6381988525 104.4625015259 103.8426971436
102.8102035522 101.5668029785 100.1831970215 98.80431365967 97.50174713135
96.38005065918 95.49459075928 94.91030883789 94.64497375488 94.71865844727
93.57360076904 92.65920257568 90.83039855957 90.22080230713 89.61119842529
88.69680023193 87.47760009766 86.5632019043 85.64880371094 84.49743652344
82.14572143555 80.17504882812 78.23262786865 76.18264007568 73.43334960938
69.57434082031 64.81504821777 59.50363922119 53.65102005005 47.4287109375
40.79962158203 33.14971923828 26.46031951904 22.39665031433 19.96072006226
18.81459999084 17.07760047913 12.45396995544 6.873706817627 2.118834018707
-2.61172890663 -7.25836706161 -12.335269928 -18.2702007294 -25.1975307465
-33.83852005 -42.8945503235 -51.021030426 -59.7358207703 -70.8932266235
-81.3436126709 -88.3218765259 -92.4258575439 -93.404586792 -92.4314727783
-90.8695526123 -88.4029006958 -84.7157287598 -80.6227035522 -76.8565368652
-73.0962371826 -69.7090835571 -66.4970703125 -63.4353981018 -60.3531303406
-56.117729187 -52.8251419067 -52.8404083252 -53.7867393494 -53.8941383362
-53.8885383606 -53.7925682068 -53.6125183105 -53.3070487976 -52.8196105957
-52.1624717712 -51.3631591797 -50.5130386353 -49.528968811 -48.3614883423
-47.1127090454 -45.8197288513 -44.5730705261 -43.6687583923 -42.852809906
-41.995059967 -41.3160400391 -40.9268913269 -40.7364311218 -40.6823997498
-40.7212982178 -40.7635307312 -40.7966384888 -40.7589607239 -40.6458587646
-40.4225387573 -40.0838890076 -39.6091308594 -38.9950294495 -38.2275886536
-37.3129997253 -36.24243927 -35.0444297791 -33.7206306458 -32.3258285522
-30.8797607422 -29.3902397156 -27.81483078 -26.2492408752 -24.8090801239
-23.3964595795 -22.0528507233 -20.5930690765 -19.036239624 -16.8009300232
-13.7774600983 -8.57840442657 -.022213999182 12.25172996521 30.95371055603
47.16547012329 51.51865005493 50.32452011108 47.63817977905 43.73305892944
40.17860031128 36.43843078613 31.79713058472 28.13799095154 27.6664390564
28.36743927002 28.57051086426 28.82461929321 29.04257011414 29.36418914795
29,93128967285 30.59201049805 31.31204986572 31.85396957397 31.93173027039
31.85424041748 31.89897918701 31.98535919189 32.14159011841 32.35427093506
32.61590957642 32.9242515564 33.26248168945 33.63301849365 34.02516937256
34.44123077393 34.8762588501 35.33140182495 35.80461120605 36.29587936401
36.80390167236 37.32802963257 37.86698150635 38.41989898682 38.98546981812
39.56282043457 40.1506690979 40.7481918335 41.35416030884 41.96780014038
42.58798980713 43.21398925781 43.84476089478 44.47964859009 45.11769866943
45.75835037231 46.40073013306 47.04433822632 47.68840026855 48.33245849609
48.9758605957\ 49.61817932129\ 50.25880050659\ 50.89738082886\ 51.53337097168
52.16645050049 52.79616165161 53.42224121094 54.04426956177 54.66205978394
55,27527999878 55.88375854492 56.48725891113 57.08567047119 57.67884063721
```

```
58.26670074463 58.84914016724 59.42613983154 59.99766921997 60.56372833252
61.12429046631 61.67937850952 62.22901916504 62.77318954468 63.3119392395
63.84524917603 64.37315368652 64.895652771 65.41275024414 65.92443847656
66.43092346191 66.93154907227 67.42751312256 67.91693878174
666.7805786133 661.9326171875 657.0128173828 652.0084228516 646.9520263672
641.8341064453 636.6499023438 631.395324707 626.0653076172 620.6552124023
615.1610717773 609.5786743164 603.9058837891 598.1400756836 592.2805786133
586.3267822266 580.2794189453 574.1394042969 567.9077148438 561.5866088867
555.1776123047 548.6834716797 542.1068115234 535.4509887695 528.7203979492
521.919921875 515.0554199219 508.134185791 501.1646118164 494.1560974121
487.1200866699 480.0690002441 473.0173034668 465.9805908203 458.9764099121
452.0238037109 445.1429138184 438.3554992676 431.6857910156 425.1583862305
418.8059082031 412.6517944336 406.7532043457 401.1440124512 395.8949890137
391.0975952148 386.5120849609 382.0292053223 377.5848083496 373.1424865723
368.8270874023 364.6997070312 360.6217041016 356.4260864258 351.3269958496
344.362701416 336.6271972656 329.1929931641 321.6029052734 313.312286377
306.0085144043 301.2065124512 298.7796020508 299.0534057617 300.7939147949
302.7723999023 305.200592041 307.9816894531 311.3174133301 315.286895752
319.5404968262 323.6742858887 325.2359008789 321.8268127441 316.7998962402
314.436706543 312.0071105957 307.701385498 302.6429138184 297.1044921875
291.2680969238 285.1953125 280.3995056152 278.6643981934 278.3337097168
277.6940917969 276.9801025391 276.1105957031 275.1408996582 274.1155090332
273.0161132812 271.8729858398 270.7062072754 269.5534057617 268.3396911621
266.9417114258 265.366394043 263.532409668 261.520111084 259.3411865234
256.9202880859 254.2485046387 251.200302124 247.6712036133 243.6083984375
238.7447967529 233.3193969727 227.5885925293 221.2057952881 213.9933929443
206.3639068604 198.8726959229 191.3430023193 183.6524963379 176.8488006592
171.7380981445 167.5187988281 163.4783935547 159.7671051025 156.6289978027
153.612197876 150.2548065186 147.0363006592 144.5014953613 142.1685943604
139.7030944824 137.2557983398 134.883895874 132.6553039551 130.6690063477
128.8643951416 127.1809997559 125.6532974243 124.2270965576 123.0186004639
122.1083984375 121.425201416 121.0848999023 120.3976974487 118.7274017334
116.6678009033 114.6277999878 112.6222991943 110.6932983398 108,7117004395
106.5941009521 104.6342010498 103.195098877 102.0376968384 101.0832977295
100.1745986938 99.16821289062 98.09702301025 96.91812133789 95.64576721191
94.39433288574 93.18372344971 92.05631256104 91.19172668457 90.63649749756
90.78296661377 92.18031311035 93.99156188965 95.63603210449 96.72030639648
96.79331207275 95.75035858154 93.31398010254 89.95037841797 85.41213226318
82.84013366699 85.32657623291 89.74224090576 93.49767303467 96.79295349121
99.31453704834 101.1337966919 102.1087036133 102.3945999146 102.1313018799
101.4362030029 100.4741973877 99.34748077393 98.19798278809 97.10148620605
96.16692352295 95.4320602417 94.96115112305 94.75128936768 94.81690979004
95.11033630371 93.87840270996 92.65920257568 91.13520050049 90.52559661865
89.61119842529 89.00160217285 88.39199829102 87.78240203857 86.86799621582
85.40312957764 83.50737762451 81.54811859131 79.39248657227 77.00523376465
74.0969619751 71.07943725586 68.15795898438 63.84909820557 57.18783950806
```

```
49.26636886597 41.24060058594 34.01890182495 28.02256011963 23.88129043579
22.294090271 20.70385932922 16.93420028687 12.31385040283 8.050679206848
3.75387096405 -.644545018673 -5.51826381683 -11.2714004517 -17.8984794617
-25.6385002136 -33.935798645 -42.292098999 -50.358631134 -58.1532096863
-67.2233734131 -79.3477401733 -89.8906402588 -93.5801467896 -93.586769104
-92.2788696289 -89.7594604492 -86.3628616333 -82.4639129639 -78.6973724365
-74.9164276123 -71.4500732422 -68.2522964478 -65.3770294189 -62.7688217163
-60.1331100464 -58.0224685669 -56.9222183228 -56.3414115906 -55.8671798706
-55.5307693481 -55.2818603516 -55.0477790833 -54.7142410278 -54.2854385376
-53.7145309448 -53.0179100037 -52.2046508789 -51.2891082764 -50.2901916504
-49.271648407 -48.3794403076 -47.2953300476 -45.6299209595 -44.029838562
-43.0294494629 -42.3411407471 -41.8679008484 -41.5635795593 -41.3841896057
-41.2946395874 -41.2268981934 -41.1582603455 -41.0394706726 -40.8582305908
-40.5840911865 -40.2077789307 -39.7089309692 -39.0811309814 -38.3097991943
-37.3961982727 -36.3318786621 -35.1361999512 -33.8117408752 -32.376411438
-30.8345603943 -29.214220047 -27.5210094452 -25.8451404572 -24.2876701355
-22.770280838 -21.3092308044 -19.7652702332 -18.1372299194 -15.8988304138
-12.7167396545 -7.74513292313 -.491091012955 10.45207023621 27.82737922668
41.89645004272 43.75009155273 40.04201889038 35.66164016724 31.90600013733
30.83931922913 30.29140090942 28.22987937927 26.44058036804 26.5154209137
27.11692047119 27.45145988464 27.82047080994 28.18630027771 28.6429901123
29.26112937927 29.94780921936 30.64450073242 31.1807308197 31.38101959229
31.44219970703 31.54525947571 31.67635917664 31.86506080627 32.09878921509
32.3793296814 32.69921112061 33.04582977295 33.41764831543 33.8084602356
34.21871948242 34.64654159546 35.09225845337 35.55559158325 36.03615951538
36.53366088867 37.04724884033 37.57619094849 38.11949920654 38.67613983154
39.24515151978 39.82540893555 40.41598892212 41.0157699585 41.6238899231
42.23923110962 42.86101913452 43.48817062378 44.1199798584 44.75545120239
45.39393997192 46.03453826904 46.67668914795 47.31956863403 47.96266937256
48.60527038574 49.24692153931 49.88695907593 50.52500915527 51.16048049927
51.79304885864 52.42219924927 53.04764938354 53.66899108887 54.28598022461
54.8983001709 55.50576019287 56.10810852051 56.70524978638 57.29700088501
57.88331985474 58.46408081055 59.03927993774 59.60887908936 60.17288970947
60.73128890991 61.28411865234 61.83139038086 62.37313842773 62.90938949585
63.44015884399 63.96548080444 64.48535919189 64.99981689453 65.50888061523
66.01275634766 66.51138305664 67.00093841553 67.4836807251
671.8140869141 666.9771728516 662.1060180664 657.1751708984 652.1884765625
647.1430053711 642.0341796875 636.8583984375 631.6107788086 626.2872924805
620.883972168 615.3972167969 609.8245239258 604.1638183594 598.4144287109
592.5759887695 586.6489257812 580.6345214844 574.5338745117 568,3491821289
562.0822143555 555.7357177734 549.3123779297 542.8156738281 536.2498779297
529.6196289062 522.9315185547 516.1915283203 509.4085083008 502.5907897949
495.750213623 488.8970031738 482.0462036133 475.2105102539 468.4078979492
461.6535949707 454.9688110352 448.3695068359 441.8822021484 435.5232849121
429.3234863281 423.2886962891 417.471496582 411.8965148926 406.5824890137
401.6315917969 396.7491149902 391.7264099121 386.6976013184 381.8280029297
```

```
377.0924987793 372.3587036133 367.7477111816 363.591003418 358.4619140625
350.6173095703 341.9863891602 334.3656921387 326.8163146973 318.6141967773
311.2330932617 305.6234130859 302.504699707 303.2294006348 305.7616882324
308.0911865234 310.8471984863 314.0866088867 317.7561950684 321.729309082
325.5311889648 328.2766113281 329.4111938477 328.6659851074 326.3980102539
323.9700927734 320.7874145508 316.8687133789 312.0504150391 306.0971069336
300.1639099121 295.0147094727 291.0317077637 288.2020874023 286.1784057617
284.3642883301 282.6726989746 280.9193115234 279.0707092285 277.2159118652
275.3204040527 273.5288085938 271.9379882812 270.6083068848 269.5007019043
268.4117126465 267.2598876953 265.8544006348 264.2106933594 262.3176879883
260.1206054688 257.6268005371 254.7548980713 251.4181976318 247.6524963379
243.3903045654 238.5973968506 233.3014984131 227.4360961914 221.1620941162
214.4510040283 207.4934997559 200.2012939453 192.2115020752 185.0101013184
180.1912994385 176.3347015381 172.2864074707 168.512802124 165.1011047363
161.9243011475 158.9304046631 156.2124023438 154.0921020508 151.999206543
149.3836975098 146.6710968018 144.2176971436 141.9656982422 139.9075927734
138.0281066895 136.1591949463 134.3672027588 132.6383972168 131.1029052734
129.8905029297 129.0760040283 128.9815979004 128.5879058838 126.7264022827
124.4026031494 122.3506011963 120.3703994751 118.5206985474 116.568397522
114.2145004272 111.9406967163 110.2562026978 108.860496521 107.6458969116
106.5360031128 105.4156036377 104.1334991455 102.5591964722 100.7854003906
99.0115737915 97.28275299072 95.65759277344 94.21353149414 92.75467681885
92.03172302246 93.04083251953 94.47300720215 95.35706329346 95.64044952393
94.97692108154 93.48255157471 91.0447769165 88.40895843506 85.99907684326
84.89510345459 85.94415283203 88.35025024414 91.35344696045 94.41398620605
96.92970275879 98.85885620117 100.0279998779 100.5307006836 100.4932022095
99.99420166016 99.23432159424 98.27443695068 97.29443359375 96.33455657959
95.53183746338 94.88523864746 94.4708480835 94.24638366699 94.22863006592
94.34219360352 94.58162689209 93.87840270996 92.96399688721 92.04959869385
90.83039855957 90.22080230713 89.30639648438 88.39199829102 87.78240203857
86.93332672119 85.12777709961 83.31553649902 81.39447021484 79.49600982666
77.45498657227 75.51439666748 74.26320648193 71.44593048096 64.93300628662
56.98257827759 49.72676086426 42.52257919312 34.58670043945 28.05155944824
25.03947067261 23.02234077454 20.04280090332 16.74431037903 13.3646402359
9,762420654297 5.923198223114 1.461742997169 -3.92716193199 -10.0484600067
-16.5993003845 -23.7448596954 -32.0676307678 -40.1654281616 -45.9008789062
-53.9326095581 -70.5534591675 -86.3240737915 -92.2056808472 -93.5394897461
-92.7026672363 -90.0791473389 -86.8760299683 -83.1029586792 -79.4381637573
-75.783493042 -72.527130127 -69.6542129517 -67.1204528809 -65.1842269897
-64.292427063 -63.4084014893 -61.1231117249 -58.8692398071 -57.7279090881
-57.0422401428 -56.5947113037 -56.2896995544 -55.9209098816 -55.5084190369
-54.9685707092 -54.3228302002 -53.5428695679 -52.6982803345 -51.8668518066
-51.069229126 -50.6429595947 -49.787071228 -47.435218811 -45.0394210815
-43.8803596497 -43.1924705505 -42.6512298584 -42.2910614014 -42.0264511108
-41.8408088684 -41.6800689697 -41.5266799927 -41.3331985474 -41.0915107727
-40.7679405212 -40.3562393188 -39.8324508667 -39.1912689209 -38.4154281616
```

```
-37.5030899048 -36.4435005188 -35.2403907776 -33.8928794861 -32.3955802917
-30.724149704 -28.9502792358 -27.0967597961 -25.2694206238 -23.5674705505
-21.9035701752 -20.3531208038 -18.7152900696 -17.041809082 -14.7634801865
-11.4218797684 -6.85874223709 -1.31046497822 6.681333065033 20.43988990784
31.68296051025 32.10208129883 28.17900085449 23.9344291687 20.83470916748
22.31985092163 24.84882926941 25.03063964844 24.89521026611 25.38154983521
25.93502998352 26.43379974365 26.93972969055 27.45652961731 28.01498031616
28.62714004517 29.24662017822 29.8338394165 30.32025909424 30.6612701416
30.8997592926 31.09984970093 31.29389953613 31.53344917297 31.80843925476
32.12020111084 32.46086883545 32.81995010376 33.19844818115 33.59009170532
33.99781036377 34.419921875 34.85824966431 35.31280899048 35.7840385437
36.271900177 36.7759513855 37.29560089111 37.830078125 38.37841033936
38.93973922729 39.51293945312 40.09714889526 40.69120025635 41.29426956177
41,90518188477 42,52315139771 43,14701080322 43,77608108521 44,40921020508
45.04579925537 45.68481826782 46.32571029663 46.96754074097 47.60980987549
48.25170135498 48.89276885986 49.53227996826 50.16984176636 50.8048210144
51,43687820435 52,06546020508 52,69029998779 53,31090927124 53,92707824707
54.53845977783 55.14487075806 55.74602127075 56.34183883667 56.93212890625
57.51684951782 58.09587860107 58.66923141479 59.23683929443 59.79874038696
60.35493850708 60.90546035767 61.4503288269 61.98960113525 62.52331924438
63.05149078369 63.57418060303 64.09140014648 64.60320281982 65.10958862305
65.61080169678 66.10620880127 66.59700775146 67.08139038086
676.8713989258 672.1489257812 667.3610229492 662.4943847656 657.5800170898
652.6093139648 647.5786132812 642.484375 637.3223876953 632.088684082
626.7800292969 621.3922729492 615.9240722656 610.3729858398 604.7385864258
599.0205078125 593.2194213867 587.3363037109 581.3726196289 575.3306274414
569.2119140625 563.0195922852 556.7562255859 550.4252929688 544.0311279297
537.5781860352 531.0728149414 524.5209960938 517.9307861328 511.3107910156
504.6708068848 498.021697998 491.3756103516 484.7459106445 478.1469116211
471.5939025879 465.1030883789 458.69140625 452.3770141602 446.1798095703
440.1106872559 434.1777038574 428.4041137695 422.8120117188 417.384185791
412.1564941406 406.9179992676 401.5239868164 396.0812988281 390.6553955078
385.3843994141 380.4259033203 375.5278930664 370.5809020996 364,6784057617
356.6742858887 347.9057006836 339.491607666 331.3320922852 323.2721862793
316.0663146973 310.6802062988 307.6065979004 307.7905883789 309.8819885254
312.2760925293 315.1882019043 318.7897033691 322.7301025391 326.7901000977
330.332611084 332.5245056152 333.8432006836 334.0952148438 333.2626037598
331.4957885742 328.8281860352 325.9942016602 321.8344116211 314.937286377
308.1624145508 304.0975952148 301.1091003418 297.9753112793 294.8402099609
291.8171081543 288.9678955078 286.1853942871 283.3948059082 280.6296081543
277.8955078125 275.2416992188 273.0412902832 271.5942993164 270.6571044922
269.9498901367 269.2312011719 268.1442871094 266.745513916 265.0026855469
262.9242858887 260.5094909668 257.7431030273 254.5778045654 251.0930023193
247.2828063965 243.0375976562 238.3173065186 233.1681060791 227.6287994385
221.7770996094 215.700302124 209.1703948975 202.0041046143 195.2332000732
189,8377990723 185,216003418 180,8672943115 176,8939971924 173,3961029053
```

```
170.2653961182 167.31590271 164.7613983154 162.8014984131 160.8701019287
158.5554962158 156.0655975342 153.5731964111 151.2760925293 149.354598999
147.5525970459 145.5648956299 143.5054931641 141.4635925293 139.5115966797
137.7245025635 136.4674072266 136.2218017578 135.8652954102 134.3229064941
132.2879943848 130.2611999512 128.2350006104 126.2587966919 124.1701965332
121.8735961914 119.6416015625 117.8319015503 116.2916030884 114.9498977661
113.7698974609 112.7433013916 111.4406967163 109.4169998169 107.0970001221
104.8924026489 102.7904968262 100.8601989746 99.10473632812 97.52897644043
96.57025146484 96.80609130859 97.36937713623 97.50898742676 97.12814331055
95.95977020264 94.21636199951 91.85341644287 89.66018676758 87.95052337646
87.02097320557 87.65592193604 89.14949035645 91.33930969238 93.87566375732
95.9959487915 97.68876647949 98.7268371582 99.21373748779 99.17552185059
98.73459625244 98.02311706543 97.13865661621 96.22270202637 95.33492279053
94.59111785889 93.98924255371 93.58571624756 93.32346343994 93.19381713867
93.09906768799 92.93280792236 92.87516021729 93.07376861572 93.26289367676
93.0383605957 91.13520050049 90.83039855957 90.41737365723 88.76363372803
86.92780303955 85.25562286377 83.62362670898 81.99157714844 80.46351623535
78.97102355957 77.58583068848 76.39436340332 73.92729949951 68.8662109375
62.71279144287 57.12369918823 50.77278900146 42.43096160889 34.5486907959
29.49300003052 26.00653076172 23.04597091675 20.44922065735 17.80764961243
15.06387996674 12.29104042053 8.737320899963 3.611726045609 -2.29762506485
-8.39375495911 -15.194729805 -23.0776100159 -31.2887592316 -38.9165802002
-48.8492202759 -64.4270324707 -79.3733215332 -87.1586074829 -90.5102462769
-90.8435897827 -89.0244979858 -86.1110916138 -82.5181808472 -79.1022872925
-75.7583465576 -72.8796005249 -70.4368972778 -68.313117981 -66.7788925171
-65.9961166382 -64.9799194336 -62.9414100647 -60.7116584778 -59.2762985229
-58.3777809143 -57.7755393982 -57.3547782898 -56.9474487305 -56.528968811
-56.0195388794 -55.4175682068 -54.665019989 -53.8515396118 -53.0189399719
-52.2083587646 -51.5469398499 -50.4483909607 -48.3679389954 -46.2078590393
-44.8346710205 -43.9348602295 -43.3255615234 -42.9080085754 -42.5800895691
-42.3231697083 -42.0928611755 -41.8704681396 -41.6180000305 -41.3230895996
-40.958240509 -40.5132789612 -39.9674110413 -39.3120613098 -38.5310287476
-37.6169509888 -36.5594596863 -35.3451881409 -33.9669494629 -32.3981208801
-30.6105594635 -28.6747608185 -26.6149501801 -24.5866203308 -22.6877593994
-20.8642292023 -19.2366600037 -17.5779895782 -15.7935304642 -13.5198602676
-10.476770401 -6.6810002327 -1.76869595051 4.295272827148 12.68669986725
19.97491073608 22.21203041077 21.81295013428 19.50444984436 17.78446006775
19.28451919556 21.69683074951 22.82374954224 23.45734024048 24.23262023926
24.89101028442 25.48830986023 26.11042022705 26.72130012512 27.32333946228
27.93872070312 28.52198982239 29.06723022461 29.56197929382 29.96101951599
30.29458999634 30.5635509491 30.81701087952 31.13311958313 31.47834014893
31.83510017395 32.20384979248 32.58171081543 32.96955108643 33.36616897583
33.77354812622 34.19287872314 34.62556838989 35.0733795166 35.53657913208
36.01623153687 36.51174163818 37.02320098877 37.54969024658 38.09059906006
38.64498138428 39.21189117432 39.79037094116 40.37937927246 40.97797012329
41.58501052856 42.1996383667 42.82070159912 43.44739151001 44.07859039307
```

```
44.71356964111 45.35131072998 45.99113845825 46.63214111328 47.2737197876
47.91505813599 48.55564117432 49.19470977783 49.83184051514 50.46636962891
51.0979385376 51.72597122192 52.35015869141 52.97003173828 53.58535003662
54.19575881958 54.8010597229 55.40098953247 55.99542999268 56.58420181274
57.1672706604 57.74451828003 58.31594848633 58.88151931763 59.4412689209
59.99518966675 60.54335021973 61.08576965332 61.62250900269 62.15362930298
62.67916107178 63.19916915894 63.71369171143 64.22277832031 64.72646331787
65.22498321533 65.71829223633 66.2027130127 66.68044281006
682.1859741211 677.483215332 672.7490234375 667.9595947266 663.1193237305
658.2258911133 653.2755737305 648.265625 643.1917724609 638.0510253906
632.8397827148 627.5549926758 622.1948242188 616.7573242188 611.2421264648
605.6486816406 599.9780883789 594.2313232422 588.4097900391 582.5156860352
576.5509033203 570.5181884766 564.4205932617 558.2614135742 552.0446777344
545.7750244141 539.4583129883 533.100402832 526.708984375 520.2916259766
513.8579711914 507.4172058105 500.9811096191 494.5603942871 488.1687927246
481.8179931641 475.5234069824 469.2966918945 463.1542053223 457.1104125977
451.1640930176 445.3139953613 439.5614013672 433.9211120605 428.3387145996
422.8142089844 417.2399902344 411.5701904297 405.8226928711 399.9162902832
394.1789855957 389.0056152344 383.7656860352 377.9061889648 371.1531066895
363.1424865723 354.3526000977 345.2343139648 336.3016967773 328.1012878418
321.2661132812 316.4808044434 313.8721008301 313.3775939941 314.4060058594
316.359588623 319.2141113281 323.0812988281 327.3830871582 331.4216918945
334.7921142578 336.6690063477 337.7843017578 338.4446105957 338.2730102539
337.1747131348 335.3035888672 333.7370910645 330.7059020996 323.7101135254
316.700012207 313.705291748 311.3768920898 307.7712097168 303.7755126953
299.5762023926 295.5190124512 291.6422119141 287.8680114746 284.3353881836
280.9663085938 277.6612854004 275.0278015137 273.4692993164 272.5885009766
272.063293457 271.5877075195 270.6568908691 269.3758850098 267.6994018555
265.6484069824 263.2380065918 260.5065002441 257.4104003906 254.0827026367
250.5653991699 246.7754058838 242.7171936035 238.2696990967 233.4703063965
228.3343048096 223.1112976074 217.5467987061 211.5196990967 205.441192627
199.5009002686 194.0142059326 189.2819976807 185.1450042725 181.6369934082
178.5722961426 175.633102417 173.0818939209 171.1324005127 169.3441925049
167.4273986816 165.4131011963 163.1380004883 160.9208068848 159.1625976562
157.3565063477 155.1797943115 152.8677978516 150.5507049561 148.3072967529
146.0525970459 144.3049926758 143.7153015137 143.2492980957 142.025894165
140.4062042236 138.4678039551 136.345993042 134.141494751 131.9013061523
129.7346954346 127.6834030151 125.8581008911 124.2294998169 122.8006973267
121.5337982178 120.5505981445 119.2294998169 116.8818969727 114.1976013184
111.7406997681 109.4091033936 107.2777023315 105.4241027832 103.9703979492
102.9651031494 102.4998016357 102.1569976807 101.5787963867 100.6384963989
99,13263702393 97.32943725586 95.10456085205 93.07926940918 91.42658996582
90.40416717529 90.64440155029 91.57386016846 93.04773712158 94.80146789551
96.26315307617 97.45826721191 98.15128326416 98.40856170654 98.22131347656
97.68531799316 96.9242477417 96.00715637207 95.09301757812 94.20349884033
93.48050689697 92.87602996826 92.4669418335 92.15329742432 91.92363739014
```

```
92.35440063477 92.65920257568 92.65920257568 92.35440063477 92.35440063477
92.04959869385 92.04959869385 89.76483917236 88.56419372559 87.17022705078
85.62651062012 84.14938354492 82.71663665771 81.37850952148 80.15724945068
78,9681930542 77.67124176025 75.98211669922 73.57032775879 70.16953277588
66.11962127686 62.41764068604 57.35443878174 49.32313919067 40.85720825195
34.14233016968 29.05890083313 25.78722953796 23.5938205719 21.48657035828
19,49799919128 17,73420906067 15,12232017517 10,45254993439 4,833639144897
-.835429012775 -7.24053907394 -14.4942398071 -23.0687503815 -33.3584289551
-45.306640625 -59.1534881592 -71.8075866699 -80.6551895142 -85.9904937744
-87.6425476074 -86.7867507935 -84.1181869507 -80.6292037964 -77.6262435913
-74.9077301025 -72.6678237915 -70.7562789917 -69.05909729 -67.644241333
-66.3963088989 -65.0579071045 -63.4906311035 -61.852230072 -60.5203514099
-59.4930114746 -58.748840332 -58.232219696 -57.7656707764 -57.3435516357
-56.8613891602 -56.2882804871 -55.5466918945 -54.7042617798 -53.807510376
-52.8220100403 -51.7322616577 -50.4097595215 -48.8153495789 -47.179901123
-45.7497291565 -44.6176300049 -43.9101982117 -43.4399490356 -43.0543212891
-42.7493400574 -42.4657592773 -42.19190979 -41.8901596069 -41.5519485474
-41.1491508484 -40.6747016907 -40.1055297852 -39.4351387024 -38.6449584961
-37.7256088257 -36.6680488586 -35.4424514771 -34.0463104248 -32.4250411987
-30.5557498932 -28.4871902466 -26.2292308807 -23.9261608124 -21.7249698639
-19.7111492157 -18.081829071 -16.5117301941 -14.6740503311 -12.6301803589
-10.3086700439 -7.20832014084 -2.45293307304 2.395009994507 6.118009090424
9.576294898987 13.96918010712 17.51775932312 17.6814994812 17.36072921753
18.30032920837 19.66045951843 20.90646934509 21.97967910767 23.00469970703
23.84387016296 24.62686920166 25.33975028992 26.00238037109 26.62005996704
27.22333908081 27.78692054749 28.32387924194 28.82298088074 29.26460075378
29.65859031677 29.98752975464 30.30965995789 30.70937919617 31.12760925293
31.53112030029 31.93251037598 32.33219909668 32.73292160034 33.13666915894
33.54629898071 33.9644203186 34.39331817627 34.83562088013 35.29214096069
35.76465988159 36.2527885437 36.75706100464 37.27663040161 37.81108856201
38.35953140259 38.9210395813 39.49473953247 40.07947921753 40.67440032959
41.27825927734 41.89022827148 42.50902175903 43.13388061523 43.7635383606
44.39733886719 45.03408050537 45.67316818237 46.31352996826 46.95463943481
47.59553909302 48.23574829102 48.87445068359 49.51121139526 50.14532089233
50.77640914917 51.40386962891 52.02740097046 52.6464881897 53.26092910767
53.87030029297 54.47444152832 55.07305908203 55.66606903076 56.25325012207
56.83459091187 57.40998077393 57.97941970825 58.54286956787 59.10039138794
59.65198135376 60.19770050049 60.73759841919 61.27175140381 61.80020904541
62.32304000854 62.84030914307 63.35208129883 63.85839080811 64.35930633545
64.85507965088 65.34512329102 65.83062744141 66.30980682373
687.525390625 682.9351196289 678.2866821289 673.5657958984 668.8018188477
663.9874267578 659.1198120117 654.1962280273 649.2133789062 644.1679077148
639.0573120117 633.8781738281 628.6293945312 623.3087768555 617.9165039062
612.4517822266 606.9157714844 601.3095703125 595.6345825195 589.8930053711
584.0866699219 578.2186889648 572.2916259766 566.3088989258 560.2747192383
554.1932983398 548.0701293945 541.9111938477 535.7230224609 529.5131835938
```

```
523.2896728516 517.061706543 510.8381958008 504.6300048828 498.4464111328
492.2995910645 486.1989135742 480.1564941406 474.1803894043 468.2856140137
462.4530029297 456.6738891602 450.9360046387 445.2437133789 439.5354003906
433.7936096191 427.9772949219 422.0463867188 416.0227050781 409.8684082031
403.8297119141 398.1632080078 392.3960876465 386.2525024414 379.2470092773
370.7011108398 361.404510498 352.0187988281 342.6980895996 333.5708007812
326.259185791 322.5038146973 320.8514099121 320.0629882812 320.196685791
321.1272888184 323.3435974121 327.6171875 332.5401000977 336.5249938965
339.6026000977 341.291595459 342.2287902832 342.6973876953 342.5552978516
341.6570129395 340.2717895508.338.9642944336 336.7573852539 332.6491088867
328.2810974121 325.3070068359 322.1254882812 317.6693115234 312.5502929688
307.2019042969 302.0427856445 297.1687011719 292.5361022949 288.4879150391
284.8277893066 281.5194091797 278.9688110352 277.2551879883 276.1282043457
275.3676147461 274.6904907227 273.7188110352 272.4331054688 270.7196960449
268.6173095703 266.0965881348 263.2601013184 260.0851135254 256.7723999023
253.4268951416 250.046005249 246.7310028076 243.1107940674 238.9111022949
234.328704834 229.5097961426 224.4566955566 219.1136016846 213.5287017822
207.9029998779 202.4875946045 197.7169036865 193.5717010498 190.0312957764
186.9490966797 184.1333007812 181.6862030029 179.6914978027 177.966506958
176.3157958984 174.7503051758 173.179901123 171.499206543 169.636505127
167.4810028076 164.9477996826 162.3052062988 159.828994751 157.4924926758
155.2781982422 153.466003418 152.4306945801 151.592300415 150.3392944336
148.8045043945 146.9093017578 144.7252960205 142.3309936523 139.9716949463
137.9017944336 135.9974060059 134.1817932129 132.4750976562 130.9319000244
129.5101013184 128.2330932617 126.6601028442 124.3748016357 121.7995986938
119.2874984741 116.8760986328 114.6529006958 112.7245025635 111.224899292
110.0740966797 109.3892974854 108.6379013062 107.4017028809 105.8635025024
104.0576019287 102.1214981079 99.99526977539 98.02839660645 96.41278839111
95.25821685791 94.96865081787 95.20894622803 95.90202331543 96.8092880249
97.57369232178 98.16226959229 98.36897277832 98.24957275391 97.7573928833
97.00286102295 96.06210327148 95.02870941162 94.0276184082 93.09548187256
92.33458709717 92.04959869385 92.04959869385 92.04959869385 92.04959869385
92.04959869385 92.35440063477 92.35440063477 92.35440063477
91.74479675293 91.74479675293 89.00160217285 86.11502075195 84.76290893555
83.33930206299 81.94954681396 80.6184387207 79.41993713379 78.32440185547
77.29461669922 76.0502166748 74.37184143066 72.37101745605 69.84147644043
67.06462097168 64.34603881836 60.05693817139 52.77186965942 44.50038146973
37.30218887329 31.59697914124 28.26086997986 26.29383087158 24.56720924377
23.010389328 21.43995094299 19.15793037415 15.41635990143 10.79518032074
5.871451854706 .2206050008535 -6.24424695969 -14.6551704407 -25.5271701813
-38.1780090332 -53.3522987366 -66.9403686523 -75.81640625 -81.636756897
-84.0528869629 -83.728012085 -80.719581604 -76.9141235352 -74.8041381836
-73.2758865356 -71.7619018555 -70.3343734741 -69.0240631104 -67.7342834473
-66.4100799561 -65.087348938 -63.6612701416 -62.2822685242 -61.0999298096
-60.0716896057 -59.3284301758 -58.7954483032 -58.3341598511 -57.9245986938
-57.5059318542 -56.9632492065 -56.1481399536 -55.1898498535 -54.2028999329
```

```
-53.0929489136 -51.84141922 -50.5170211792 -49.0901603699 -47.6775817871
-46.3633995056 -45.2136688232 -44.436958313 -43.8955116272 -43.4630012512
-43.1136016846 -42.7897186279 -42.4748916626 -42.1357002258 -41.7608909607
-41.3272018433 -40.8247299194 -40.2341194153 -39.5469589233 -38.746761322
-37.8245391846 -36.7701301575 -35.5543518066 -34.1673698425 -32.5363082886
-30.6267700195 -28.465719223 -26.0407600403 -23.4468994141 -20.6942100525
-18.3029193878 -16.9555492401 -15.7840795517 -13.9880104065 -12.2655801773
-11.1474103928 -8.84552192688 -3.38578510284 1.678293943405 3.614546060562
5.30536699295 8.839389801025 12.70444965363 14.42203998566 15.1206703186
16.39024925232 17.74225997925 19.15418052673 20.60025978088 21.8681602478
22.93598937988 23.83626937866 24.61623001099 25.3086605072 25.92915916443
26.51914024353 27.07064056396 27.60016059875 28.10674095154 28.58505058289
29.03663063049 29.44961929321 29.86079025269 30.3124294281 30.77202033997
31.21579933167 31.6483707428 32.07091903687 32.48711013794 32.90018081665
33.31391143799 33.73271942139 34.15922927856 34.5975112915 35.04856109619
35.51519012451 35.99708175659 36.49534988403 37.00912094116 37.53828811646
38.08187103271 38.63909912109 39.2089881897 39.79050064087 40.38262176514
40.98418045044 41.59421157837 42.21146011353 42.83506011963 43.46377182007
44.09679031372 44.7329788208 45.37160873413 46.01165008545 46.65246963501
47.29312896729 47.93310165405 48.57152938843 49.20798110962 49.84170913696
50.47232055664 51.09922027588 51.72206115723 52.34035110474 52.95383834839
53.56212997437 54.1650390625 54.7622795105 55.35375976562 55.93928909302
56.51882171631 57.09225082397 57.65961074829 58.22087860107 58.77608108521
59.32526016235 59.86846923828 60.40576934814 60.93724822998 61.46298980713
61.98305130005 62.49752044678 63.00645828247 63.50996017456 64.00804901123
64.50100708008 64.98885345459 65.46794891357 65.94053649902
693.0996704102 688.5374145508 683.9467773438 679.3060913086 674.6198120117
669.8864746094 665.1032714844 660.2681884766 655.378112793 650.4304199219
645.4224853516 640.3518066406 635.2169799805 630.0164794922 624.7498779297
619.417175293 614.0192260742 608.5571289062 603.0322875977 597.4468994141
591.8029785156 586.103515625 580.3510131836 574.5490112305 568.7012939453
562.8123168945 556.8870849609 550.9310302734 544.9503173828 538.9517211914
532.9426269531 526.9304199219 520.9232788086 514.9298095703 508.9578857422
503.0168151855 497.112701416 491.2540893555 485.4428100586 479.6910095215
473.9678955078 468.2579040527 462.5327148438 456.7990112305 450.992401123
445.1003112793 439.0960998535 432.9551086426 426.7188110352 420.3811950684
414.0437927246 407.7822875977 401.4184875488 395.0274963379 387.8258972168
378.8528137207 369.1973876953 359.8929138184 350.6781921387 341.0351867676
333,4498901367 330.6553955078 329.6015014648 328.0401000977 327.1853942871
327.258392334 329.1137084961 333.816986084 339.0078125 342.5863952637
345.1597900391 346.4339904785 346.9519958496 346.8505859375 346.2208862305
345.2651062012 344.0013122559 342.6406860352 341.1700134277 340.1184082031
338.5051879883 335.5162963867 331.5065917969 326.6931152344 320.9671020508
314.8992919922 308.6372070312 302.5076904297 297.186706543 292.9656066895
289.5646972656 286.6127929688 284.1737976074 282.2356872559 280.7569885254
279.5975036621 278.578704834 277.4486999512 276.0809020996 274.3147888184
```

```
272.1231079102 269.4309997559 266.4208068848 262.9974975586 259.5390930176
256.1600952148 252.9120941162 250.1846923828 247.2640991211 243.6757049561
239.6750946045 235.2843017578 230.6076965332 225.775604248 220.733795166
215.6652069092 210.6896057129 206.1217956543 202.0455932617 198.4812927246
195,4058990479 192,7046966553 190,3650054932 188,3509979248 186,666305542
185.2053985596 183.9593963623 182.9757995605 181.7438964844 179.7532958984
177.2720947266 174.524597168 171.7062988281 169.1817016602 166.9031066895
164.8686981201 163.1246948242 161.7032012939 160.4358978271 159.0657043457
157.5019989014 155.5834960938 153.3717041016 150.862701416 148.4141998291
146.4105072021 144.5753936768 142.7281951904 140.9452972412 139.2675018311
137.6302032471 135.9759979248 134.1647949219 132.066192627 129.754196167
127.3133010864 124.8908004761 122.638999939 120.6499023438 119.0456008911
117.7426986694 116.873298645 115.8792037964 114.1677017212 112.2163009644
110.2538986206 108.2442016602 106.0920028687 104.0569000244 102.3343963623
100.9721984863 100.1695022583 99.74733734131 99.66870117188 99.75293731689
99.7661895752 99.67529296875 99.29712677002 98.69248962402 97.79138946533
96.70924377441 95.49726867676 94.25701904297 93.12230682373 92.08541107178
91.27249145508 90.61781311035 90.17906188965 89.85479736328 89.56255340576
89.27390289307 91.44000244141 92.04959869385 92.04959869385 91.74479675293
91.74479675293 91.74479675293 90.52559661865 89.61119842529 88.0871963501
85.34400177002 82.60079956055 79.24800109863 76.51094055176 75.44429016113
74.43382263184 73.27881622314 71.77480316162 70.08318328857 68.11350250244
65.89199829102 63.55506896973 59.84355163574 53.59164047241 46.3251914978
39.55255889893 33.91220855713 30.64344978333 28.71657943726 27.0726108551
25.6652507782 23.99887084961 21.88554000854 19.08069038391 15.58267021179
11.53633975983 6.650152206421 1.090680956841 -6.27903413773 -16.0351009369
-28.4506702423 -44.8612594604 -60.4019203186 -70.6918792725 -77.0939025879
-80.1293029785 -80.006362915 -76.6323623657 -72.7690429688 -71.5859832764
-71.1430130005 -70.2429428101 -69.3074035645 -68.3656768799 -67.3209991455
-66.104309082 -64.8122406006 -63.445640564 -62.1915206909 -61.1519203186
-60.2969284058 -59.6556091309 -59.1388206482 -58.6779518127 -58.2524909973
-57.8516082764 -57.3068695068 -56.405418396 -55.3345718384 -54.2666282654
-53.1031990051 -51.8255996704 -50.5195617676 -49.1991500854 -47.9186096191
-46.7168807983 -45.6532897949 -44.8716201782 -44.2795410156 -43.8101196289
-43.427318573 -43.0709381104 -42.7265090942 -42.356918335 -41.9540214539
-41.4926795959 -40.9660491943 -40.352230072 -39.6464805603 -38.8285713196
-37.8952293396 -36.8344688416 -35.6221389771 -34.2583198547 -32.6563110352
-30.7895107269 -28.5963306427 -26.0539302826 -23.2482395172 -20.0694503784
-17.3931808472 -16.3470497131 -15.6171197891 -13.9214696884 -12.3257303238
-11.9267702103 -10.5095500946 -4.83090782166 .7734060287476 2.354515075684
3.414678096771 5.876349925995 8.696906089783 10.76681041718 12.45880031586
14.26959991455 15.96039962769 17.70215988159 19.39032936096 20.84930038452
22.10695075989 23.11273002625 23.93281936646 24.63607978821 25.24686050415
25.82169914246 26.36211013794 26.89056015015 27.40693092346 27.91897964478
28.42416954041 28.9236907959 29.42144966125 29.92030906677 30.41292953491
30.89205932617 31.35560035706 31.80180931091 32.23471832275 32.65829086304
```

```
33.07733154297 33.49769973755 33.92269134521 34.35781860352 34.80424880981
35.26610183716 35.74287033081 36.23641967773 36.74571990967 37.27093887329
37.81103134155 38.36524963379 38.93265914917 39.51203918457 40.10251998901
40,70267868042 41.31172943115 41.92816162109 42.55123901367 43.17951965332
43.81232833862 44.44831085205 45.08687973022 45.72682952881 46.36761856079
47.00817871094 47.64804077148 48.28628158569 48.92247009277 49.55582046509
50.1859703064 50.81225967407 51.43437957764 52.05178833008 52.66426086426
53.27136993408 53.87295913696 54.46873092651 55.0585899353 55.64234161377
56.21995925903 56.79135131836 57.35654067993 57.91550064087 58.46828842163
59.01494979858 59.55556106567 60.09017944336 60.61890029907 61.14183044434
61.65904998779 62.17063903809 62.67668151855 63.17726898193 63.67247009277
64.16255950928 64.64700317383 65.12702178955 65.60083770752
698.6994018555 694.246887207 689.7437133789 685.1749267578 680.5679931641
675.9171142578 671.2202148438 666.4750976562 661.6796875 656.8314819336
651.9285888672 646.9683837891 641.950012207 636.8715820312 631.7335205078
626.5352172852 621.2780151367 615.9628295898 610.5911865234 605.1651000977
599.6868286133 594.1588134766 588.5841064453 582.9661254883 577.3082885742
571.6151123047 565.8909301758 560.1411743164 554.37109375 548.5872802734
542.7952270508 537.0023193359 531.2141113281 525.4384155273 519.6804199219
513.9494018555 508.2448120117 502.5721130371 496.9266967773 491.3146057129
485.7047119141 480.0801086426 474.4002075195 468.6445922852 462.7771911621
456.7861938477 450.6462097168 444.3261108398 437.8687133789 431.2720031738
424.5474853516 417.7249145508 410.7709960938 403.7471923828 396.1344909668
387.3212890625 378.1105041504 369.2934875488 360.7055053711 352.2005004883
345.7051086426 343.2554016113 341.6711120605 337.9114074707 335.0152893066
335.6802062988 338.691986084 343.3052062988 347.8345947266 350.370513916
351.7640991211 352.138885498 351.834197998 350.8995056152 349.5728149414
348.3016052246 346.9772033691 345.6492919922 344.6729125977 344.1076049805
343.0314025879 340.7482910156 337.4737854004 333.9724121094 329.2809143066
322.7242126465 315.2239990234 307.3174133301 300.8351135254 297.596496582
295.4718017578 292.6517944336 289.9100036621 287.7627868652 285.9970092773
284.600402832 283.3771972656 282.067199707 280.5797119141 278.7482910156
276.433013916 273.4841003418 270.1370849609 266.3706970215 262.5823974609
258.8793945312 255.4430999756 252.7304992676 250.1024932861 247.2317962646
244.1083984375 240.538192749 236.6163024902 232.3213043213 227.8112030029
223.2225952148 218.6295013428 214.2315979004 210.2185974121 206.8352966309
203.9118041992 201.2467956543 198.9053955078 197.0195007324 195.4687957764
194.0865936279 192.8917999268 191.7660064697 190.3822937012 188.4479064941
186.0738983154 183.5433044434 180.9774017334 178.5144042969 176.2920074463
174.3377990723 172.5529937744 170.9915008545 169.55859375 168.2247009277
166.7265930176 164.7037963867 162.3842010498 159.8983001709 157.4803924561
155.3768005371 153.403793335 151.4517059326 149.5352020264 147.6678924561
145.8175964355 143.9837036133 142.1246948242 140.1562042236 138.0184936523
135.5724029541 133.0800933838 130.8385925293 128.8217010498 127.112701416
125.6158981323 124.3162994385 122.8945999146 121.024597168 119.0280990601
117.1961975098 115.2729034424 112.9568023682 110.6517028809 108.75050354
```