
Programmatic Environmental Assessment for Army 2020 Force Structure Realignment

Chapter 5, Acronyms
Chapter 6, List of Preparers
Chapter 7, References
Appendix A, Summary of Economic Impacts

January 2013



Assisted by:
Potomac-Hudson Engineering, Inc.
Gaithersburg, MD 20878



1 **5 Acronyms**

Acronym	Definition
AAFES	Army Air Force Exchange Service
ABCT	Armored Brigade Combat Team
ACP	Access Control Points
ACS	Army Community Services
ACUB	Army Compatible Use Buffers
ADNL	A-weighted DNL
AGL	above ground level
AICUZ	Air Installation Compatibility Use Zones
AIRFA	American Indian Religious Freedom Act
AIT	Advanced Individual Training
AMF	Army Modular Force
AQCR	Air Quality Control Region
AR	Army Regulation
ARAC	Army Radar Approach Control
ARC	Army Reconnaissance Course
ARPA	Archaeological Resources Protection Act
ASIP	Army Stationing and Installation Plan
ASP	Ammunition Supply Point
AST	aboveground storage tank
AWWU	Anchorage Water and Wastewater Utility
BCT	Brigade Combat Team
BEB	Brigade Engineer Battalion
BfSB	Battlefield Surveillance Brigade
BLM	Bureau of Land Management
BMP	Best Management Practice
BRAC	Base Realignment and Closure
CAA	Clean Air Act
CAB	Combat Aviation Brigade
CACTF	Combined Arms Collective Training Facility
CALFEX	Combined Arms Live-Fire Exercise
CAPs	Criteria Air Pollutants
CCD	Census County Divisions
CDC	Child Development Center
CDNL	C-weighted DNL
CDPHE	Colorado Department of Public Health and Environment
CEQ	Council on Environmental Quality
CERCLA	Comprehensive Environmental Response, Compensation, and Liability Act
CFA	controlled firing areas
CFR	Code of Federal Regulations
CH ₄	methane
CO	carbon monoxide
CO ₂	carbon dioxide
CO ₂ e	carbon dioxide equivalent
CRM	Cultural Resources Manager

CRMP	Cultural Resources Management Program
CSA	Chief of Staff of the Army
CWA	Clean Water Act
CWW	Columbus Water Works
DA	Department of the Army
DANC	Development Authority of the North Country
dB	decibels
dBA	A-weighted decibel
dBC	C-weighted frequency
DEIS	Draft Environmental Impact Statement
DFMWR	Directorate of Family Morale Welfare and Recreation
DMDC	Defense Manpower Data Center
DMR	Dillingham Military Reservation
DNL	day-night average level
DoD	Department of Defense
DPW	Directorate of Public Works
DRMO	Defense Reutilization and Marketing Office
DSG	Defense Strategic Guidance
DTA	Donnelly Training Area
EIFS	Economic Impact Forecast System
EIS	Environmental Impact Statement
EMU	ecological management units
E.O.	Executive Order
EOD	explosives ordnance disposal
EPA	Environmental Protection Agency
EPACT	Energy Policy Act of 2005
EPEC	El Paso Electric Company
EPGC	El Paso Gas Company
EPWU	City of El Paso Water Utility
ERF	Eagle River Flat
ERP	Environmental Restoration Program
ESA	Endangered Species Act
ESMP	Endangered Species Management Plan
FAA	Federal Aviation Administration
FDU	Force Design Update
FNSI	Finding of No Significant Impact
FMWA	Family Morale Welfare and Recreation
FORSCOM	Forces Command
FRA	Fort Richardson
FRP	Facility Reduction Program
FWA	Fort Wainwright
FY	Fiscal Year
GDPR	Global Defense Posture Realignment
GHG	greenhouse gas
GHMTA	Good Hope Maneuver Training Area
GIS	geographic information system
gpd	gallons per day
gpm	gallons per minute
	, -

GRTA	Gerstle River Training Area
H ₂ S	hydrogen sulfide
HAP	Hazardous Air Pollutant
HET	Heavy Equipment Transports
HMA	Housing Market Analysis
HMMP	Hazardous Material Management Program
HMMWV	High Mobility Multi-Purpose Wheeled Vehicle
HWMP	Hazardous Waste Management Program/Plan
I-	Interstate
IBCT	Infantry Brigade Combat Team
ICRMP	Integrated Cultural Resources Management Plan
ICUZ	Installation Compatible Use Zone
INRMP	Integrated Natural Resources Management Plan
IONMP	Installation Operational Noise Management Program
ISR	intelligences, surveillance, and reconnaissance
ITAM	Integrated Training Area Management
IUA	Intensive Use Area
IWTF	Industrial Waste Treatment Facility
JBER	Joint Base Elmendorf-Richardson
JBLE	Joint Base Langley-Eustis
JBLM	Joint Base Lewis-McChord
JLUS	Joint Land Use Study
JRTC	Joint Readiness Training Center
KLOA	Kawailoa Training Area
KMA	Keamuku parcel
KTA	Kahuku Training Area
kV	kilovolt
kWh	kilowatt-hour
LBP	lead-based paint
L _{dn}	day-night average sound level
LFX	live-fire exercises
LOS	Level of Service
LRAM	Land Rehabilitation and Maintenance
LUA	Limited Use Area
LUPZ	Land Use Planning Zone
MBTA	Migratory Bird Treaty Act
MCoE	Maneuver Center of Excellence
μg/m ³	micrograms per cubic meter
μPa	micro-Pascal
MEB	Maneuver Enhancement Brigade
METL	Mission Essential Task List
mgd	million gallons per day
MGS	Mobile Gun System
MILCON	Military Construction
MIM	Maneuver Impact Mile
MLRS	Multiple Launch Rocket Systems
mm	millimeter
MMBTU	million British Thermal Units

MMPA	Marine Mammal Protection Act
MMR	Makua Military Reservation
MOAs	Military Operations Areas
mph	miles per hour
MPRC	Multi-purpose Range Complex
MS4	Municipal Separate Storm Sewer System
MSA	Metropolitan Statistical Area
MSDS	Material Safety Data Sheet
MSL	mean sea level
MW	megawatt
N ₂ O	nitrous oxide
NAAQS	National Ambient Air Quality Standards
NAGPRA	Native American Graves Protection and Reparation Act
NASA	National Aeronautics and Space Administration
NEPA	National Environmental Policy Act
NESHAP	National Emissions Standards for Hazardous Air Pollutants
NHPA	National Historic Preservation Act
NHL	National Historic Landmark
NMFS	National Marine Fisheries Service
NMS	National Military Strategy
NNSR	Nonattainment New Source Review
NOx	nitrogen oxides
NPDES	National Pollutant Discharge Elimination System
NRHP	National Register of Historic Places
NSR	New Source Review
NSS	National Security Strategy
NTC	National Training Center
NWI	National Wetlands Inventory
NZ	Noise Zone
O ₃	ozone
OSHA	Occupational Safety and Health Administration
OU	Operable Units Drivetization of Army Lodging
PAL	Privatization of Army Lodging
PCBs	polychlorinated biphenyls
PCEs	primary constituent element
pCi/L	Picocuries per liter
PCMS	Piñon Canyon Maneuver Site
PCS	permanent change of station
PEA	Programmatic Environmental Assessment
	Programmatic Environmental Assessment of the Ongoing Mission – U.S. Army
PEAFLW	Maneuver Support Center and Fort Leonard Wood
PEIS PHC	Programmatic Environmental Impact Statement Public Health Command
PK15(met)	peak sound pressure level
PM 5	particulate matter
PM2.5	particulate matter whose diameter is less than or equal to 2.5 micrometers
PM10	particulate matter whose diameter is less than or equal to 10 micrometers
PN	Project Number
POLs	petroleum, oils, and lubricants

POV privately owned vehicle ppb parts per billion	
ppm parts per million	
PRG Preliminary Remediation Goals	
PSD Prevention of Significant Deterioration	
PTA Pohakuloa Training Area	
QDR Quadrennial Defense Review	
R Restricted Area	
RCI Residential Community Initiative	
RCRA Resource Conservation and Recovery Act	
RCW red-cockered woodpecker	
RECONS Regional Economic System	
ROD Record of Decision	
ROI region of influence	
ROW right-of-way	
RTLA Range and Training Land Assessment Program	
RTV Rational Threshold Value	
RYFO Resumption of Year-Round Firing Opportunities	
SAC Small Arms Complex	
SBCT Stryker Brigade Combat Team	
SBER Schofield Barracks East Range	
SBMP Schofield Barracks Main Post	
SBMR Schofield Barracks Military Reservation	
SDWA Safe Drinking Water Act	
SFG Special Forces Group	
SHPO State Historic Preservation Officer	
SIC Standard Industrial Classification	
SIP State Implementation Plan	
SLUA Special Limited Use Area	
SMA Special Management Area	
SO ₂ sulfur dioxide	
SO _x sulfur oxides	
SOPs Standard Operating Procedures	
SPCC Spill Prevention, Control, and Countermeasures	
SUSBDE Sustainment Brigade	
SUA Special Use Airspace	
SWMP Stormwater Management Plan	
SWPPP Stormwater Pollution Prevention Plan	
TAA Total Army Analysis	
TAMC Tripler Army Medical Center	
TC Training Circular	
TCP Traditional Cultural Property	
TCFE Transportation Center Fort Eustis	
TDY temporary duty	
TFTA Tanana Flats Training Area	
TLEP Training Land Expansion Program	
TMDL total maximum daily load	
TPDES Texas Pollutant Discharge Elimination	

tpy	tons per year					
TRADOC	Training and Doctrine Command					
TSCA	Toxic Substances Control Act					
TVA	Tennessee Valley Authority					
U.S.	United States					
UAS	Unmanned Aerial System					
UIC	underground injection control					
USACE	U.S. Army Corps of Engineers					
USAG	U.S. Army Garrison					
USAG FWA	U.S. Army Garrison Fort Wainwright					
USAG-HI	U.S. Army Garrison Hawai'i					
USARAK	U.S. Army Alaska					
USC	United States Code					
USDA	U.S. Department of Agriculture					
USFS	U.S. Forest Service					
USFWS	U.S. Fish and Wildlife Service					
UST	underground storage tank					
UXO	unexploded ordnance					
VDOT	Virginia Department of Transportation					
VEC	Valued Environmental Component					
VOC	volatile organic compound					
WMD	weapons of mass destruction					
WWTP	wastewater treatment plant					
YTA	Yukon Training Area					

6 List of Preparers

6.1 Installation Points of Contact

Name	Installation, Affiliation, or Organization	Role	Degree	Years of Experience
John Brown	Fort Benning IMBE/PWE	NEPA Program Manager	A.A., General Studies	11
Tracy Ferring	Fort Benning IMBE/PWE	NEPA Analysis/Writer	M.S., Environmental Science B.S., Major Geology, Minor Chemistry	4
John Barrera	Fort Bliss DPW-E	NEPA Program Manager	B.A., Biology	25
Ginny Carswell	Fort Bragg DPW-E	NEPA Program Manager	M.S., Agriculture	8
Gene Zirkle	Fort Campbell DPW-E	NEPA Program Manager	M.S., Biology	22
Deb Owings	Fort Carson DPW-ED	NEPA Program Manager	M.S., Biology	9
Cait Schadock	Fort Drum PW Environmental Division	NEPA Program Manager	B.A., Anthropology/Biology	25
Robert Drumm	Fort Gordon DPW-E	Chief, Natural Resources Branch/ NEPA Program Manager	M.S., Biology	16
Kimberly Musser	Fort Hood	NEPA Specialist	B.S., Communication	8
John Baker	Fort Irwin DPW-E	NEPA Program Manager	M.S., Ecology	22
Linda Serret	Joint Base Elmendorf- Richardson	NEPA Coordinator	B.A., Environmental Studies JD	4
Stephen Strother	Joint Base Langley- Eustis (Eustis) 733 CED/CEA/EE	NEPA Program Manager	B.A., Geography	7
Bill Van Hoesen	Joint Base Lewis- McChord, WA	NEPA Program Manager	B.S., Forest Management	31
Mike Hasty	Fort Knox DPW-EMD	NEPA Program Manager	B.S., Geosciences	9
Carol Anderson	Fort Lee DPW-E	Environmental Chief	B.A., Geography	22
Dana Bradshaw	Fort Lee DPW-E	Natural Resources Manager	M.A., Biology	27
Andrew Duggan	Fort Lee	Air Quality Program	M.S., Environmental	12

Name	Installation, Affiliation, or Organization	Role	Degree	Years of Experience	
	DPW-E	Manager			
Debbie Kilpatrick	Fort Lee DPW-E	NEPA Program Manager	1800 Hours Professional Development	15	
Corienne Reisch	Fort Lee DPW-E	NEPA Intern	B.A., Geography	1	
Amy Wood	Fort Lee DPW-E	Cultural Resources Manager	M.A., Archaeology and Heritage	15	
Angela K. Rinck	Fort Leonard Wood DPW Environmental Division	NEPA Program Manager	M.S., Fisheries & Wildlife B.S., Biology	8	
Elizabeth Hoyt	Fort Polk DPW/ENRMD	NEPA Program Manager	B.S., Biology	8	
Monte Metzger	Fort Riley DPW-E	NEPA Program Manager	B.S., Forestry	9	
Alvin Char	US Army Garrison, Hawai'i	Chief, Environmental Program	M.S., Public Health B.S., Biology	30	
Lee Silverstrim	Fort Sill DPW-Environmental Quality Div	NEPA Coordinator/ Solid Waste and Stormwater Programs Manager	Environmental Science	20	
Amber Franks	Fort Stewart/Hunter Army Airfield, DPW- Environmental Division	NEPA Program Manager	MBA, Business Administration	10	
Melissa Kendrick	Fort Stewart/Hunter Army Airfield, DPW- Environmental Division	NEPA Specialist/ Cumulative Impacts Analyst	M.S., Environmental Analysis and Management	15	
Carrie McEnteer	Fort Wainwright	NEPA Program Manager	B.S., Watershed Science	15	

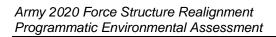
6.2 Army Environmental Command

Name	Installation, Affiliation, or Organization	Affiliation, or Role		Years of Experience	
Mike Ackerman	US Army Environmental Command	NEPA Program Manager	M.S., Conservation Biology	8	

6.3 Potomac-Hudson Engineering Team

Name	Installation, Affiliation, or Organization	Role	Degree	Years of Experience	
Paul DiPaolo	Potomac-Hudson Engineering, Inc.	EA Reviewer/Document Manager	B.S., Environmental Science and	2	

Name	Installation, Affiliation, or Organization	Role	Degree	Years of Experience
			Policy	
Robin Griffin	Potomac-Hudson Engineering, Inc.	EA Reviewer	M.S., Environmental Management B.A., English Composition	20
Jamie Martin- McNaughton	Potomac-Hudson Engineering, Inc.	Sharepoint Coordinator	B.S., Geology- Biology	6
Robert Naumann	Potomac-Hudson Engineering, Inc.	EA Reviewer	M.S., Environmental Science B.S., Natural Resources	13
Melissa Sanford	Engineering, Inc. B.:		B.S., Meteorology B.S., Business Management	5
Rachel Spangenberg	Potomac-Hudson Engineering, Inc.	EA Reviewer	B.S., Biology	23
Debra Walker	Potomac-Hudson Engineering, Inc.	Project Manager/QA/QC Manager	B.S., Biology	35



This page intentionally left blank.

7 References

1

2 **7.1 CHAPTERS 1-4.0**

- 3 Defense Manpower Data Center (DMDC). 2012. Active duty demographic profile [Excel File].
- Department of Defense (DoD). 2011. The National Military Strategy of the United States of America. February 8, 2011.
- 6 DoD. 2010. Quadrennial Defense Report. February 2010.
- 7 DoD. 2012a. Defense Budget Priorities and Choices. January 2012.
- DoD 2012b. Sustaining U.S. Global Leadership: Priorities for 21st Century Defense. January,
 2012.
- Odierno. 2011. General Raymond T. Odierno, Chief of Staff, United States Army Before the
 Committee on Armed Services. United States House of Representatives First Session,
 112th Congress on the Future of the Military Services and Consequences of Defense
- 13 Sequestration. November 2, 2011.
- The President. 2010. National Security Strategy. May 2010.
- 15 U.S. Army. 2004a. Army Training Circular 25-8 *Army Training Ranges*. April 2004.
- 16 U.S. Army. 2004b. Army Training Circular 25-1 *Training Land.* March 2004.
- U.S. Army 2005. Army Regulation 210-20, Real Property Master Planning for Army Installations.May 2005.
- U.S. Army. 2007. Final Programmatic Environmental Impact Statement (PEIS) for Army Growth
 and Force Structure Realignment of the United States Army. Prepared for
 Headquarters, Department of the Army, Washington, DC. Prepared by the U.S. Army
 Environmental Command, Aberdeen Proving Ground, MD. October 2007.
- U.S. Army 2007. Army Regulation 200-1, Environmental Protection and Enhancement (December 2007).
- U.S. Army. 2011. Army Field Manual 7-0 *Training Units and Developing Leaders for Full Spectrum Operations*. February 2011.
- U.S. Army. 2012. 21st Century Strategic Guidance. April 19, 2012.
- U.S. Army Corps of Engineers (USACE). 2002. Final Programmatic Environmental Impact
 Statement for Army Transformation. U.S. Army Corps of Engineers, Mobile District.
 March 2002.

7.2 FORT BENNING

- Fort Benning. 2001. Environmental Assessment of the Integrated Natural Resources
 Management Plan for Fort Benning Army Installation, Columbus, Georgia. July 2001.
- Fort Benning. 2004. Final Environmental Impact Statement Digital Multi-Purpose Range Complex. Directorate of Public Works, Fort Benning, Georgia. April 2004.
- Fort Benning. 2008. Integrated Cultural Resource Management Plan. Fort Benning Environmental Management Division. Fort Benning, Georgia. April 2008.
- Fort Benning. 2010. 2009 Installation-wide Air Emissions Inventory (AEI). Fort Benning, Georgia.

- Georgia Forestry Commission (GFC). 2008. Prescribed Fire in Georgia. A Strategic Plan 2008-2 2010.
- U.S. Army Corps of Engineers (USACE). 2007. Final Environmental Impact Statement. BRAC
 2005 and Transformation Actions at Fort Benning, GA. Mobile District. October 2007.
- 5 USACE. 2008. Final Biological Assessment for Proposed Maneuver Center of Excellence 6 Actions at Fort Benning, Georgia. Mobile District. October 27, 2008.
- 7 USACE. 2009. Fort Benning Maneuver Center of Excellence Final EIS. Mobile District. June.
- 8 USACE. 2011. Draft Final Environmental Impact Statement Fort Benning Training Land Expansion. August 2011.
- U.S. Army Medical Department. 2010. All About Martin Army Community Hospital (MACH).
 Accessed November 29, 2010 at
 http://www.martin.amedd.army.mil/meddepts/about.htm.
- U.S. Census Bureau. 2010. Census Quick Facts for Georgia and Alabama Counties Population Density. Accessed October 13, 2010 at http://quickfacts.census.gov/qfd/states/13/13053.html.
- 15 The Valley Partnership. 2008. Fort Benning Joint Land Use Study. May 2008.
- The Valley Partnership Joint Development Authority. 2009a. Fort Benning Regional Growth
 Management Plan Cusseta-Chattahoochee County Georgia 2009. Accessed October
 19, 2010 at http://www.fortbenningandthevalley.com/regional_plans.php#map.

7.3 FORT BLISS

- Balfour Beatty. 2008. Balfour Beatty Communities, Inc. Website. Accessed November 20, 2008 at http://ftblissfamilyhousing.com/.
- Collins, E.W. and J.A. Rainy. 1994. Tertiary and Quaternary tectonics of the Hueco Bolson,
 Trans-Pecos Texas and Chihuahua, Mexico. In Keller, G.R. and Cather, S.M., eds.,
 Basins of the Rio Grande Rift: Structure, Stratigraphy, and Tectonic Setting. Geological
 Society of America Special Paper 291:265-282.
- Danks, H.V. 1994. Regional diversity of insects in North America. American Entomologist 40(1): 50-55.
- Defense Manpower Data Center (DMDC). 2012. Active duty demographic profile [Excel File].
- 29 El Paso Times. 2012. Sluggish Growth Predicted for El Paso in 2012. January 2, 2012.
- Martinez, Carlos. 2012. Personal Communication. Chief, El Paso Independent School District Research and Planning Department.
- Parmenter, R.R. and T.R. Van Devender 1995. Diversity, Spatial Variability, and Functional Roles of Vertebrates in the Desert Grassland. In: The Desert Grassland, P. McClaran and T.R. Van Devender eds., 196-229. University of Arizona Press. Tucson, Arizona.
- Parmenter, R.R., S.L. Brantley, J.H. Brown, C.S. Crawford, D.C. Lightfoot, and T.L. Yates.

 1995. Diversity of Animal Communities on Southwestern Rangelands: Species Patterns,
 Habitat Relationships, and Land Management. In Biodiversity on Rangelands, Natural
 Resources and Environmental Issues Volume IV, N.E. West ed., 50-71. College of
 Natural Resources, Utah State University. Logan, Utah.
- Reinert, Scott. 2012. Personal Communication. El Paso Water Utilities Geohydrologist. January 24, 2012.

- Rodriguez, Eulalio. 2012. Personal Communication. Fort Bliss DPW engineer. January 27, 2012.
- Schmidt, R.H. 1979. A Climatic Delineation of the 'Real' Chihuahuan Desert. Journal of Arid Environments Volume 2:243-250.
- Texas Education Agency. 2012. Accessed July 25, 2012 at http://mansfield.tea.state.tx.us/TEA.AskTED.Web/Forms/DownloadFile.aspx.
- 7 Texas Water Development Board (TWDB). 2011. Far West Texas Water Plan. http://www.twdb.state.tx.us/wrpi/rwp/3rdRound/2011_RWP/RegionE/Word/ January.
- 9 U.S. Army. 1995. Force Structure Alignment, *Programmatic Environmental Assessment, Finding*10 of No Significant Impact
- U.S. Army. 2000. Fort Bliss, Texas and New Mexico, Mission and Master Plan Programmatic
 Environmental Impact Statement. U.S. Army Air Defense Artillery Center and Fort Bliss.
 Fort Bliss, Texas and New Mexico. December 2000.
- U.S. Army. 2001. Fort Bliss Integrated Natural Resource Management Plan. U.S. Army Air
 Defense Artillery Center and Fort Bliss. Fort Bliss, Texas and New Mexico. November
 2001.
- U.S. Army 2007. Department of the Army. Installation Operational Noise Management Plan Fort Bliss, TX. U.S. Army Center for Health Promotion and Preventive Medicine (USACHPPM) (now the PHC). Aberdeen Proving Ground, Maryland. February 2007.
- U.S. Army 2010. Fort Bliss Army Growth and Force Structure Realignment. Final Environmental
 Impact Statement. Directorate of Public Works- Environment. Fort Bliss, Texas and New
 Mexico. March 2010.
- U.S. Army Corps of Engineers (USACE). 2007. Fort Bliss, Texas and New Mexico, Mission and
 Master Plan: Final Supplemental Programmatic Environmental Impact Statement. Fort
 Worth, TX: U.S. Army Corps of Engineers.
- U.S. Department of Agriculture (USDA). 2004. Soil Survey of Fort Bliss Military Reservation,
 New Mexico and Texas. Natural Resources Conservation Service. Washington, D.C.

7.4 FORT BRAGG, NORTH CAROLINA

- 29 Beaty, Robert. 2011. Personal Communication. Fort Bragg Airfield Manager. December 8, 2011.
- Fort Bragg/Pope Air Force Base Regional Land Use Advisory Commission. 2003. *Fort Bragg/Pope Air Force Base Joint Land Use Study*. Fort Bragg, NC: Environmental Division. May 2003.
- Fort Bragg/Pope Air Force Base Regional Land Use Advisory Commission. 2008. Fort Bragg/Pope Air Force Base Joint Land Use Study Update. Fort Bragg, NC: Environmental Division. March 2008.
- Gioia, John. 2012. Personal Communication. Fort Bragg Directorate of Public Works First
 Sergeants Barracks Program. July 16, 2012.
- Jones, Coby. Personal Communication. Fort Bragg Directorate of Public Works Energy Program Coordinator. December 12, 2011.
- Locklear, Howard Mickey. Personal Communication. Fort Bragg Directorate of Public Works Housing. July 2012.
- 42 Parsons. 2009. Long Range Component. Environmental Management Branch. October 2008.

- Parsons. 2010. *PEA for the Implementation of the Real Property Master Plan.* Environmental Management Branch. October 2010.
- 3 USACE. 2006a. Environmental Assessment. Implementation of BRAC 05 and Army Modular Force Transformation Actions at Fort Bragg, NC. Mobile District.
- 5 USACE. 2006b. Fort Bragg 200-1. Environmental Quality. Installation Hazardous Waste 6 Management Plan. October 2006.
- USACE. 2012. Draft Implementation of the Privatizing of Army Lodging Program at Fort Bragg,
 NC. Mobile District. September 2012.
- 9 U.S. Army. 2006. Final Environmental Assessment and Finding of No Significant Impact for the Simmons Army Airfield (SAAF) Runway Improvements at Fort Bragg Military Reservation, North Carolina. January 2006.
- 12 U.S. Army. 2007. Fort Bragg and Camp Mackall Integrated Cultural Resources Management Plan 2007-2011. June 2007.
- 14 U.S Army. 2008. *Grow the Army Environmental Assessment*. Fort Bragg, NC: Environmental Division. August 2008.
- 16 U.S. Army. 2011. Draft Integrated Natural Resources Management Plan. November 2011.
- 17 U.S Government Printing Office. 2007. 36 Code of Federal Regulations Part 800. August 2004.
- 18 U.S Government Printing Office. 2007. Title 40, Volume 3, Section 52.21 Code of Federal Regulations. July 2007.

20 7.4 FORT CAMPBELL, KENTUCKY

- 21 BHATE Environmental Associates, Inc. 2004. Environmental Assessment: Force Structure 22 Modularity Transformation Fort Campbell, KY.
- Fort Campbell. 1999. Integrated Natural Resources Management Plan.
- Fort Campbell. 2004. Environmental Assessment to Analyze Standard Practices for Construction Projects in the Cantonment Area Fort Campbell, KY.
- Fort Campbell. 2005. Range and Training Land Program Development Plan Programmatic Environmental Assessment. Prepared by Parson's Engineering.
- Fort Campbell. 2011. Real Property Master Plan. Web based plan accessed from the installation internal NEC network January 2012.
- 30 U.S. Army. 1994. Environmental Assessment Rear Area Master Plan. Headquarters
 31 Department of the Army, 101st Airborne Division (Air Assault) and Fort Campbell, Fort
 32 Campbell, KY.
- U.S. Department of Agricultural (USDA). 1975. Soil Conservation Service. Soil Survey of
 Montgomery County, Tennessee. U.S. Department of Agriculture, Washington, DC.
- USDA. 1981. Soil Conservation Service. Soil Survey of Lyon and Trigg Counties, Kentucky.
 U.S. Department of Agriculture, Washington, DC.

37 7.5 FORT CARSON, COLORADO

Colorado Department of Public Health and Environment (CDPHE), 2009. *Colorado Springs Carbon Monoxide Attainment/Maintenance Plan Revision*. Denver CO. December 2009.

- Fort Carson. 1980. Memorandum of Agreement Regarding Fort Carson Military Reservation among Fort Carson, the SHPO, and the Advisory Council on Historic Preservation. U.S. Army, Fort Carson. November 1980.
- Fort Carson. 2002. *Integrated Cultural Resources Management Plan 2002-2006*. Prepared by Gene Stout and Associates, Fort Carson, CO.
- Fort Carson. 2005. Fort Carson Utilities Study Expansion Plan through 2010. Prepared by Black & Veatch. December.
- Fort Carson. 2007. *Integrated Natural Resources Management Plan* 2007-2011. Directorate of Public Works, Environmental Division, Fort Carson, CO.
- Fort Carson. 2009a. Final Environmental Impact Statement for Implementation of Fort Carson Grow the Army Stationing Decisions. Fort Carson, CO and U.S. Army Environmental Command, MD. Assistance by PHE, MD. February 2009.
- Fort Carson 2009b. Pinon Canyon Maneuver Site, Real Property Master Plan Digest Update.
 Prepared by HB&A. January 2009.
- Fort Carson. 2010. Integrated Wildland Fire Management Plan, Fort Carson And Piñon Canyon Maneuver Site, Department of the Army, 2010 DRAFT. Fort Carson, CO.
- Fort Carson. 2011a. *Integrated Solid Waste Management Plan.* 2011. Directorate of Public Works, Environmental Division, Fort Carson, CO. May 2011
- Fort Carson. 2011b. *Stormwater Management Plan.* 2011. Update December 2011. Fort Carson, CO. Prepared by AECOM Technical Services, Inc.
- Pikes Peak Area Council of Governments (PPACG). 2008. Fort Carson Regional Growth Plan.
 Accessed at http://www.ppacg.org/military-impact/fort-carson-regional-growth-plan-intro.
- Tazik, D.J. 1991. Effects of Army Training Activities on Bird Communities at the Piñon Canyon
 Maneuver Site, Colorado. Technical Report N-91/31; U.S. Army Construction
 Engineering Research Laboratories, Champaign, IL. 113 pp. September.
- U.S. Army Public Health Command. 2012. Installation Operational Noise Management Plan,
 Fort Carson, Colorado. July 2012.
- U.S. Army. 1995. Programmatic Environmental Assessment for Army Force Structure Realignment. U.S. Army Corps of Engineers, Mobile District. March.
- 30 U.S. Army Corps of Engineers (USACE). 2002. Programmatic Environmental Impact Statement for Army Transformation. Prepared by Tetra Tech EM, Inc. February.
- 32 USACE. 2006. *Construction of FY06 Facilities at Fort Carson, Colorado*, Environmental Assessment. Prepared by CH2M Hill. February 2006.
- U.S. Department of Agriculture (USDA). 1981. Soil Survey of El Paso County Area, Colorado.
 Larsen, L. S., U.S. Department of Agriculture, Soil Conservation Service, Lakewood,
 Colorado. June 1981.
- U.S. Environmental Protection Agency (EPA) Protection of the Environment. 2010. 40 CFR
 52.21 U.S. Environmental Protection Agency (EPA)
- USFWS, 2010. Environmental Conservation Online System Species Reports [Web page].

 Endangered Species Program, U.S. Fish and Wildlife Services, Arlington, VA. Accessed at http://www.fws.gov/endangered/.
- 42 36 Code of Federal Regulations (CFR) Subpart B. *Protection of Historic Properties*.

7.6 FORT DRUM, NEW YORK

- 2 EPA. 2011. Environmental Protection Agency Green Book Nonattainment Areas for Criteria Pollutants. Accessed on January 4, 2012 at http://www.epa.gov/oaqps001/greenbk/ancl3.html.
- Page. 2012. Personal Communication with Mr. Franklin Page, Air Quality Program Manager,
 Fort Drum Directorate of Public Works Environmental Division, Fort Drum, New York.
 January 4, 2012.
- 8 Snyder. J. 2011. Updated Recommendations for 2008 Ozone NAAQS Nonattainment Areas 9 October 26, 2011. Jared Snyder, Assistant Commissioner, Office of Air Resources, 10 Climate Change and Energy. Accessed January 4, 2012 at 11 http://www.dec.ny.gov/chemical/78158.html.
- U.S. Army. 2000. Programmatic Environmental Assessment (PrEA) for Fort Drum, New York.
 Prepared for Public Works, Environmental Division, Fort Drum, NY. Prepared by
 Parsons Engineering Science, Inc. October 2000.
- U.S. Army. 2007. Final Programmatic Environmental Impact Statement (PEIS) for Army Growth
 and Force Structure Realignment of the United States Army. Prepared for
 Headquarters, Department of the Army, Washington, DC. Prepared by the U.S. Army
 Environmental Command, Aberdeen Proving Ground, MD. October 2007.
- U.S. Army. 2010. Integrated Cultural Resources Management Plan (ICRMP) 2011-2015, Fort
 Drum, New York. Prepared by the Directorate of Public Works Environmental Division
 Cultural Resources Section, Fort Drum, NY 13602. October 2010.
- U.S. Army. 2011a. Environmental Assessment for Stationing Actions to Support the Grow the
 Army Initiative at Fort Drum, NY. Prepared for the Directorate of Public Works
 Environmental Division Natural Resources Branch, Fort Drum, NY. Prepared by the
 Environmental Planning Branch Environmental Quality Programs Division U.S. Army
 Environmental Command, San Antonio TX. February 2011.
- U.S. Army. 2011b. Integrated Natural Resources Management Plan (INRMP) 2011-2015, Fort
 Drum, New York. Prepared by Natural Resources Branch of the Directorate of Public
 Works Environmental Division and the Integrated Training Area Program of the
 Directorate of Planning Training, Mobilization & Security, Fort Drum, NY. April 2011.
- U.S. Army Center for Health Promotion and Preventative Medicine (USACHPPM). 2007.
 Operational Noise Consultation 52-EN-06W7a-07, Operational Noise Contours for Fort Drum, March 2007. March 27, 2007.
- U.S. Fish and Wildlife Service (USFWS). 2012. Biological Opinion on the Effect of Proposed
 Activities on the Fort Drum Military Installation (2012-2014) in the Towns of Antwerp,
 Champion, LeRay, Philadelphia, and Wilna, Jefferson County, and the Town of Diana,
 Lewis County, New York on the Federally-Endangered Indiana bat (*Myotis sodalis*). U.S.
 Fish and Wildlife Service, New York Field Office, Cortland, New York. February 2, 2012
 at http://www.fws.gov/midwest/endangered/mammals/inba/bos/12 NY FortDrum.pdf>.
- White, J. 2012. Personal Communication with Mr. Joe White, Air Operations Officer, Fort Drum Directorate of Plans, Mobilization, Training, and Security, Fort Drum, New York. January 6 and 20, 2012.

7.7 FORT GORDON, GEORGIA

1

- CSRA Regional Development Center 2005. Partnership for Growth: Fort Gordon Joint Land
 Use Study (JLUS). Prepared for Fort Gordon, Augusta-Richmond County, Columbia
 County, Jefferson County, McDuffie County. Prepared by CSRA Regional Development
 Center. August 2005.
- Dwight D. Eishenhower 2011. Army Medical Center (DDEAMC), Military Health System (MHS)
 Management Analysis and Reporting Tool (M2).
- 8 EPA 2009. Map of EPA Regions. Accessed June 2010 at http://www.epa.gov/OUST/regions/regmap.htm.
- 10 EPA 2010a. EPA-Air Data Website. Accessed June 2010 at http://www.epa.gov/air/data/geosel.html.
- 12 EPA 2010b. Green Book Website. Accessed June 2010. At http://www.epa.gov/oar/oaqps/greenbk/.
- Georgia Department of Natural Resources (GADNR). 2008. Water Quality in Georgia 2007-2008. Prepared by Environmental Protection Division, Atlanta. Available on line at http://www.gaepd.org/Documents/305b.html.
- Georgia Department of Transportation (GDOT). 2008. Average Daily Traffic Counts, Richmond
 County. 2008. Accessed June 16, 2010 at
 http://www.dot.state.ga.us/GDOTSearch/Results.aspx?k=aadt.
- Fort Gordon. 2006. Programmatic Agreement among the United States Army and the Georgia State Historic Preservation Officer (SHPO) Regarding the Operation, Maintenance, and Development of the Fort Gordon Army Installation at Fort Gordon, Georgia. June 2006.
- Fort Gordon. 2008. Integrated Natural Resources Management Plan. U.S. Army Garrison, Fort Gordon, Fort Gordon, Georgia. September.
- Fort Gordon. 2009. Fort Gordon MS4 [Municipal Separate Storm Sewer System Permit (Approved]). State of Georgia, Department of Natural Resources, Environmental Protection Division. January 15, 2009.
- Fort Gordon. 2010. 2010 Air Emissions Summary. Fort Gordon Directorate of Public Works, Fort Gordon, Georgia.
- Fort Gordon. 2011 Integrated Cultural Resources Management Plan. U.S. Army Garrison, Fort Gordon, Fort Gordon, Georgia. January 2011.
- 32 U.S. Army. 2007. Army Regulation 200–1 Environmental Quality Environmental Protection.
- U.S. Army Corps of Engineers (USACE). 2010. Final Environmental Assessment for the
 Implementation of the Privatization of Army Lodging Program at Fort Gordon, Georgia.
 Mobile District. September 2010.
- University of South Carolina Aiken (USCA). 2011. The Economic Impact of the Savannah River Site on Five Adjacent Counties in South Carolina and Georgia. The O'Connell Center for Executive Development. May 2011.

7.8 FORT HOOD, TEXAS

- Combs, Susan. 2012. Window on State Government, Fort Hood. Texas Comptroller of Public Accounts. Accessed on July 30, 2012 at
- 42 http://www.window.state.tx.us/specialrpt/tif/central/indProfiles.php.

- Fort Hood. 2007a. Integrated Cultural Resources Management Plan. Cultural Resources
 Branch, Environmental Division, Directorate of Public Works, Fort Hood, Texas.
- 3 Fort Hood. 2007b. Endangered Species Management Plan for Fort Hood, Texas: FY06-10.
- 4 Fort Hood. 2007c. Fort Hood's Title V Federal Operating Permit.
- Fort Hood. 2009. Spill Prevention, Control, and Countermeasures Plan (SPCCP) and Installation Response Plan (IRP).
- Fort Hood. 2011. Integrated Natural Resource Management Plan. Natural Resources Branch, Environmental Division, Directorate of Public Works, Fort Hood, Texas. October 2011.
- 9 Fort Hood. 2012. Mary Hammer. Talking Paper.
- Texas Department of Transportation (TxDOT). 2011. Draft Environmental Assessment U.S.
 190 from Spur 172 to Farm to Market 2410 Bell County Texas CSJ: 0231-03-103-0231-03-107. U.S. Department of Transportation, Federal Highway Administration, Waco District. June 2011.
- 14 U.S. Army. 2004. Environmental Assessment for Transformation to Modular Brigades and Construction of Support Facilities at Fort Hood, Texas.
- U.S. Army Corps of Engineers (USACE). 1987. Corps of Engineers Wetlands Delineation
 Manual. Environmental Laboratory.
- U.S. Department of Agriculture (USDA). 1977. Soil Survey of Bell County, Texas. U.S.
 Department of Agriculture, Soil Conservation Service, in cooperation with Texas
 Agricultural Experiment Station and United States Department of the Army, Fort Hood,
 Texas.
- USDA. 1985. Soil Survey of Coryell County, Texas. U.S. Department of Agriculture, Soil Conservation Service, in cooperation with Texas Agricultural Experiment Station and United States Department of the Army, Fort Hood, Texas.

7.9 FORT IRWIN, CALIFORNIA & THE NATIONAL TRAINING CENTER

- California Department of Education 2010. California Ed-Data website. Accessed at http://www.ed-data.k12.ca.us/Navigation/fsTwoPanel.asp?bottom=%2Fprofile%2Easp% 3Flevel%3D06%26reportNumber%3D16.
- Fire Departments Net. 2010. Barstow Fire Protection District. Accessed at http://www.firedepartments.net/California/Barstow/BarstowFireProtectionDistrict.html
- Fort Irwin. 2005. August. Supplemental Environmental Impact Statement for Proposed Addition of Maneuver Training Land at Fort Irwin, California. Volumes I and II.
- Fort Irwin. 2006. *Integrated Natural Resources Management Plan and Environmental Assessment, 2006 2011.*
- 35 U.S. Army Corps of Engineers (USACE). 2002. *Final Programmatic Environmental Impact Statement for Army Transformation.* U.S. Army Corps of Engineers, Mobile District.

7.10 JOINT BASE ELMENDORF-RICHARDSON

- Alaska Community Database Community Information Summaries. 2012. at http://www.commerce.state.ak.us/dca/commdb/CIS.cfm). Accessed August 1, 2012.
- State of Alaska, Department of Environmental Conservation (ADEC) 2001. Wildfire Smoke, A Guide for Public Health Officials. Accessed on January 10, 2012 at http://www.dec.state.ak.us/air/am/smoke.htm.

25

- ADEC 2010a. Alaska's Final 2010 Integrated Water Quality Monitoring and Assessment Report. July 15, 2010. Accessed at
- 3 <u>http://www.dec.state.ak.us/water/wqsar/Docs/2010_Integrated_Report_Final_20100715</u> 4 <u>corrected_july_19.pdf.</u>
- 5 ADEC 2010b. Alaska's Impaired Waters 2010. September 2010. Accessed on January 6, 2011 at http://www.dec.state.ak.us/water/wqsar/Docs/2010impaired waters.pdf. (last accessed).
- 8 Alaska Department of Labor & Workforce Development (ADLWD) 2012a. Alaska Economic 9 Trends January 2012. Accessed on January 5, 2011 at: http://labor.state.ak.us/trends/
- ADLWD 2012b. Research and Analysis, Alaska's 100 Largest Private Sector Employers in 2010. Accessed on January 6, 2012 at http://labor.alaska.gov/research/lgstemp/lgstemp.htm.
- Anchorage School District (ASD) 2012a. Maps, Elementary, Middle School, High School, and JBER. Accessed on January 7, 2012 at http://asdk12.org/depts/Demographics/boundary/.
- ASD 2012b. 2011-2012 School List Anchorage School District Anchorage Alaska. Accessed on January 7, 2012 at http://asdk12.org/forms/uploads/School_List.pdf.
- ASD 2012c. Summaries for 2011-12. Accessed on January 7, 2012 at http://asdk12.org/depts/demographics/membership/index.asp.
- Anchorage Water and Wastewater Utility (AWWU). 2011a. Water Quality Reports. Accessed on January 9, 2011 at http://www.awwu.biz/website/Reports/Reports Frame.htm.
- AWWU 2011b. Annual Reports, 2010 Annual Report. Accessed on January 9, 2011 at http://www.awwu.biz/website/Reports/Reports_Frame.htm.
- 24 CH2M Hill 1994. Comprehensive Evaluation Report, Eagle River Flats, Fort Richardson, 25 Alaska. July 1994.
- CH2M Hill 1997. Operable Unit C, Final Remedial Investigation Report, Fort Richardson,
 Alaska. May 1997.
- Dougan. 2011. Personal Communication with Mary Dougan, Community Planner, 673 CES/CEAOP, JBER AK. Emails dated December 1, 2, 28, 30 2011.
- Dougan 2012. Personal Communication with Mary Dougan Community Planner, 673 CES/CEAOP, JBER AK. Email dated January 9, 2012.
- 32 U.S. Environmental Protection Agency (EPA). 2011. National Ambient Air Quality Standards.
- Accessed on December 1, 2011at http://www.epa.gov/air/criteria.html.
- 34 EPA 2012a. General Conformity, Basic Information. Accessed on January 6, 2012 at http://www.epa.gov/air/genconform/background.html.
- 36 EPA. 2012b. EPA website on Climate Change. Accessed at http://epa.gov/climatechange/ 37 emissions/index.html.
- EPA. 2012c. U.S. EPA, National Priorities List, Final National Priorities List (NPL) Sites by State. Accessed at http://www.epa.gov/superfund/sites/query/queryhtm/nplfin.htm#AK.
- Fowler. 2011. Personal Communication with Paula Fowler, Air Quality Program Manager, 673 CES/CEANQ, JBER AK. Emails dated December 27-29, 2011.

- Fowler. 2012. Personal Communication with Paula Fowler, Air Quality Program Manager, 673 CES/CEANQ, JBER AK. Emails dated July 16 23, 2012.
- 3 Garner. 2011. Personal Communication with Chris Garner. December 2011.
- Garrett, Theodore L., ed. 2004. The RCRA Practice Manual, Second Edition, American Bar Association.
- Gordon. 2012. Personal Communication with Mark Gordon. Emails dated January 4, 9, 17. 2012.
- 8 Griese. 2012. Personal Communication with Herman Griese. Emails dated December 2011 to January 2012.
- Haas. 2011. Personal Communication with Don Hass, JBER Water Program Manager.
 December 28, 2011.
- 12 Installation Range Office (IRO) 2012. Personal Communication with the IRO at JBER-13 Richardson. January 11, 2012.
- Joint Base Elmendorf-Richardson (JBER) Brochure. No Date (n.d.).
- JBER 2010a. Environmental Assessment for Military Housing Privatization, Joint Base Elmendorf-Richardson, Alaska. September 2010.
- JBER 2010b. JBER Oplan 19-3, Environmental Management Plan. May 2011.
- JBER 2010c. 2010 Updated and Interim JBER Integrated Natural Resource Management Plan (INRMP). September 2011.
- JBER 2011a. F22 Plus Up Environmental Assessment, Joint Base Elmendorf-Richardson, Alaska. June 2011.
- JBER 2011b. Cultural Resource and Probability Analysis of Joint Base Elmendorf-Richardson,
 Revised-Final. October 2011.
- 24 JBER 2011c. Environmental Restoration Program (ERP), ERP Atlas. May 2011.
- Mat-Su Agency Partnership 2011. Community Assessment. March 2011. Accessed on August 1, 2012 at http://www.mapartnership.org/community/Community/Assessment2011.pdf.
- Municipality of Anchorage (MoA). 2000. Anchorage Census Tract Demographics. Accessed on January 6, 2012 at http://www.muni.org/Departments/OCPD/
 Sourcebook/CensusTractDemographics.pdf.
- MoA 2004. Anchorage CO Maintenance Plan. Accessed on January 6, 2012 at

 http://www.muni.org/Departments/health/environment/AirQ/Pages/AirQualityPlanning.as

 22 px.
- MoA. 2012. Anchorage Housing Market Analysis. Accessed on July 23, 2012 at http://www.muni.org/departments/ocpd/planning/pages/default.aspx(last.
- National Marine Fisheries Service (NMFS) 2010. Informal Consultation Correspondence between Matthew Moran and NMFS. January 5, 2010.
- NMFS. 2012. Northwest Regional Office, National Oceanic and Atmospheric Administration.
 Interim Sound Threshold Guidance. Accessed January 2, 2012 at
 http://www.nwr.noaa.gov/Marine-Mammals/MM-sound-thrshld.cfm.
- National Oceanic and Atmospheric Administration (NOAA) 2008. Conservation Plan for the Cook Inlet Beluga Whale (*Delphinapterus leucas*). Accessed on January 6, 2012 at

- 1 http://www.fakr.noaa.gov/protectedresources/whales/beluga/management.htm#conserva tion. December 2008.
- Pacific Air Forces (PACAF) 2011. GeoBase Geo Integration Office, 673 CES/CEPT.
 Interactive GIS System. Accessed December 2011.
- 5 PACAF. 2012. GeoBase Geo Integration Office, 673 CES/CEPT. Interactive GIS System. 6 Accessed January 2012.
- Parsons. 2009. Housing Community Profile Report (HCPR), Elmendorf/Fort Richardson, Alaska. October 26, 2009.
- 9 Robinson. 2011. Personal Communication with Talmadge Robinson, Forester, 673 10 CES/CEANC, JBER AK. Email dated December 29, 2011.
- Robinson. 2012. Personal Communication with Talmadge Robinson, Forester, 673 CES/CEANC, JBER AK. February 24, 2012.
- 13 Scudder. 2011. Personal Communication. Email dated March 11, 2011.
- 14 Scudder. 2012. Personal Communication with Jon Scudder. Email dated January 5, 2012.
- State of Alaska 2012. Communities and Regions of Alaska. Division of Community and Regional Affairs. Accessed on August 1, 2012 at http://dcra.commerce.alaska.gov/ComBoroMap/CRMap.pdf.
- Troyer 2012. Personal Communication with Nicole Troyer. Email dated January 6, 2012 to January 11, 2012.
- 20 U.S. Army. 2007. *Environmental Assessment: Integrated Natural Resources Management Plan for the U.S. Army Garrison, Alaska.* U.S. Army Garrison, Alaska. Final. January 2007.
- U.S. Army. 2008a. Final Supplemental Programmatic Environmental Impact Statement
 (SPEIS), Army Growth and Force Structure Realignment to Support Operations in the
 Pacific Theater. Prepared by U.S. Army Environmental Command. July 2008.
- U.S. Army. 2008b. Programmatic Environmental Assessment for Use of the M1117 Armored Security Vehicle at Army Installations in the United States, Department of the Army. February 2008.
- U.S. Army. 2010. Army demographics, FY10 Army Profile. Accessed on January 6, 2012 at http://www.armyg1.army.mil/hr/demographics.asp (active duty component).
- 30 U.S. Army. 2011. Test and Evaluation Command Proposed Force Structure Actions Community 31 Impact Analysis. JBER, Alaska. Draft Final Report. October 2011.
- 32 U.S. Army. 2012. Army Ranks & Pay Grade. Accessed on January 7, 2012 at http://www.us-army-info.com/pages/ranks.html
- 34 U.S. Army Corps of Engineers (USACE). 2000. Glacial Geology and Stratigraphy of Fort Richardson, Alaska. April 2000.
- 36 U.S. Army Garrison (USAG) Alaska 2010. Range Complex and Training Land Upgrades Final
- Finding of No Significant Impact and Programmatic Environmental Assessment, Fort
- 38 Richardson and Fort Wainwright. March 2010.
- USAG Fort Richardson (FRA). 2005. EA for Conversion of the Airborne Task Force to anAirborne Brigade Combat Team, Fort Richardson, Alaska. September.
- U.S. Army Alaska (USARAK) 2002. Final EA and Finding of No Significant Impact, Range
 Upgrade/Expansion Projects. Fort Richardson, Alaska. 2002.

- USARAK. 2004. Final Environmental Impact Statement for Transformation of U.S. Army Alaska.
 Vols. 1 and 2. U.S. Army Alaska, Department of Public Works: Fort Wainwright, AK.
 Available at: http://www.usarak.army.mil/conservation/Transformation_EIS.htm.
- 4 USARAK. 2005. Environmental Assessment: Integrated Training Area Management Program Management Plan. U.S. Army Alaska.
- USARAK 2008. Environmental Assessment and Draft Finding of No Significant Impact Grow
 the Army Force Structure Realignment. September.
- 8 U.S. Census 2009a. Value and Costs by State: 2009. Accessed on January 7, 2012 at http://www.census.gov/compendia/statab/cats/construction_housing/homeownership_an d_housing_costs.html.
- U.S. Census 2009b. Alaska and Anchorage municipality, Fact Sheet American FactFinder.
 Accessed on January 7, 2012 at http://factfinder.census.gov (2005-2009 American
 Community 5-Year Estimates).
- U.S. Census 2010a. Population Distribution and Change: 2000 to 2010. Accessed on January
 6, 2012 at http://2010.census.gov/2010census/
- U.S. Census 2010b. 2010 Census: United States Profile. Accessed on January 6, 2012 at
 http://www.census.gov/geo/www/maps/2010_census_profile_maps/census_profile_2010
 _main.html.
- 19 U.S. Census 2010c. Overview of Race and Hispanic Origin: 2010. Accessed on January 6, 2012 at http://2010.census.gov/2010census/.
- U.S. Census 2010d. The Older Population. Accessed on January 6, 2012 at http://2010.census.gov/2010census/.
- U.S. Census 2010e. Population Finder, 2010 Census Interactive Population Search. Accessed on January 6, 2012 at http://2010.census.gov/2010census/.
- U.S. Census 2010f. 2010 Census Interactive Population Search, AK Alaska. Accessed on January 6, 2012 at http://2010.census.gov/2010census/popmap/ipmtext.php?fl=02.
- U.S. Census 2010g. Census 2010, Overview of Race and Hispanic Origin: 2010. Accessed on January 6, 2012 at http://2010.census.gov/2010census/.
- U.S. Department of Agriculture (USDA) 2012a. Natural Resources Conservation Service (NRCS). Prime and Important Farmlands. Accessed on January 6, 2012 at http://www.ak.nrcs.usda.gov/technical/soils/ soilslocal.html.
- 32 USDA 2012b. NRCS. Permafrost Zones. Accessed on January 6, 2012 at http://www.ak.nrcs. usda.gov/ technical/ permafrost.html.
- 34 U.S. Department of Health and Human Services (DHHS) 2011. 2011 HHS Poverty Guidelines. Accessed on January 7, 2012 at http://aspe.hhs.gov/poverty/11poverty.shtml.
- U.S. Department of Labor (USDL) 2011a. Bureau of Labor Statistics (BLS), Local Area
 Unemployment Statistics (seasonally adjusted). Accessed on January 6, 2012 at
 http://www.bls.gov/lau/.
- U.S. Department of Veterans Affairs (VA) 2012. Veterans Health Administration Locations.
 Accessed on January 7, 2012
 http://www2.va.gov/directory/guide/division_flsh.asp?dnum=1.

7

- USFWS. 2008. Birds of Conservation Concern 2008. U.S. Department of Interior, Fish and Wildlife Service, Division of Migratory Bird Management, Arlington, Virginia. 85 pp. [Online version available at http://www.fws.gov/migratorybirds/]
- Walker, D. A., S. A. Elias, N. A. Auerbach, and S. K. Short. 1997. Final Report Alpine
 Biodiversity, Fort Richardson, Alaska. Department of Defense Army Legacy Resource
 Management Program Project. DAMD17-93-J-3038. 95pp.

7.11 JOINT BASE LANGLEY-EUSTIS, VIRGINIA

- 8 Barry, P.; Birkett, C.J. and McDaid, C.L. 2012. The 2011- 2015 Integrated Cultural Resources 9 Management Plan Joint Base Langley-Eustis (Eustis), Document on file with the 733d 10 Mission Support Group Civil Engineering Division, Environmental Element, Fort Eustis, 11 Virginia.
- Fort Eustis 2008. Final Environmental Assessment for Grow the Force 2008, Fort Eustis, Virginia. July 2008.
- Fort Eustis 2012. Draft Integrated Natural Resources Management Plan 2012-2017, Fort Eustis, Virginia. Geo-Marine, Inc., Newport News, Virginia.
- U.S. Army Center for Health Promotion and Preventative Medicine (USACHPPM). 2007.
 Installation Noise Management Plan for Fort Eustis and Fort Story, Virginia. Aberdeen
 Proving Ground, Maryland.

19 7.12 JOINT BASE LEWIS-MCCHORD

- Fort Lewis. 2004. Final Environmental Assessment for Fiscal Year 2005 Stationing Actions at Fort Lewis and Yakima Training Center, Washington.
- Fort Lewis. 2005. Fort Lewis Installation Operational Noise Management Plan. Prepared by the U.S. Army Center for Health, Promotion and Preventive Medicine. September.
- Fort Lewis. 2007. Fort Lewis Integrated Natural Resources Management Plan. Prepared by ENSR, Int. 2000 (last year approved).
- Fort Lewis. 2010. Final Environmental Impact Statement for the Fort Lewis Army Growth and Force Structure Realignment. July 2010.
- Fort Lewis. 2011. "Record of Decision, Fort Lewis Army Growth and Force Structure Realignment." February 2011.
- 30 Joint Base Lewis-McChord. 2012. JBLM Regulation 95-1, "Aviation Flight Regulations." June.
- U.S. Army. 2001. Final Environmental Assessment, Implementation of the Army Residential Communities Initiative at Fort Lewis, Washington. Prepared by ENSR, Int. February.
- 33 U.S. Army. 2009. Army Regulation 420-1, Army Facilities Management. March 2009.

34 7.13 FORT KNOX, KENTUCKY

- Fort Knox. 2008a. Integrated Natural Resource Management Plan. Environmental Management Division Directorate of Public Works. United States Army Garrison, Fort Knox. October 2008.
- Fort Knox. 2008b. Sunny Stone, Adam Smith and Ryan Murphy. Fort Knox Standards for the Treatment of Historic Buildings. Construction Engineering Research Laboratory, U.S. Army Engineering Research and Development Center. Champaign, IL. July 2008.

- Fort Knox. 2010. Integrated Cultural Resources Management Plan, FY 2010-2014. Manroop
 Chawla, Adam Smith, Andrew Hamblin, Sunny Adams, R. Criss Helmkamp and Matthew
 Rector. Construction Engineering Research Laboratory, U.S. Army Engineering
 Research and Development Center. Champaign, IL. March 2010.
- 5 U.S. Army. 1995. Force Structure Alignment, Programmatic Environmental Assessment, Finding of No Significant Impact. March.

7.14 FORT LEE, VIRGINIA

7

- 8 Army Stationing and Installation Plan (ASIP). 2012. Common Operating Picture Report. May 2012
- Boling, Robert 2012. Personal Communication with Unaccompanied Personnel Housing Chief.
 Directorate of Public Works.
- 12 Crater Planning District Commission 2010. Temporary Living Quarters Market and Fiscal Impact
 13 Analysis. Alexandria, VA. Prepared by RKG Associates. Prepared for Crater Planning
 14 District Commission. January 2010.
- Fort Lee. 2005. Final Environmental Assessment Supplemental 49th Group Unit Stationing Fort Lee, Virginia. Springfield, VA. Prepared by Versar, Inc. Prepared for Environmental Management Office, Directorate of Public Works and Logistics Fort Lee, VA. February 2005.
- Fort Lee. 2008. Growth Management Plan. Petersburg, VA. Prepared by RKG Associates. Prepared for Crater Planning District Commission. February 2008.
- Fort Lee. 2010a. Real Property Master Plan Environmental Assessment. U.S. Army Garrison Fort Lee, VA. May. Colorado Springs, Colorado. Prepared by Colorado DataScapes. Prepared for U.S. Army Engineering and Support Center, Huntsville.
- Fort Lee. 2010b. Growth Management Plan Supplement. Petersburg, VA. Prepared by RKG Associates. Prepared for Crater Planning District Commission.
- Fort Lee. 2010c. Integrated Cultural Resources Management Plan. Fort Lee Cultural Resources
 Manager for US Army Garrison Fort Lee.
- Hunter, Wendy 2012. Personal Communication with Residential Communities Initiative (RCI)
 Government Liaison. Directorate of Public Works. Fort Lee, VA.
- Morris, Dennis 2012. Personal Communication with Crater Planning District Commission. Petersburg, VA. January 2012.
- Royster, John 2012. Personal Communication with Master Planner. Directorate of Public Works. Fort Lee, VA.
- U.S. Army Corps of Engineers (USACE). 2006. Final Environmental Impact Statement,
 Implementation of Base Closure and Realignment (BRAC) Recommendations and Other
 Army Actions at Fort Lee, Virginia and Fort A.P. Hill, Virginia. Fairfax, VA: Prepared by
 Tetra Tech Inc. Prepared for U.S. Army Corps of Engineers Mobile District. May 2006.
- Wood, Amy. 2012. Personal Communication with Cultural Resources Manager. Environmental Management Office. Fort Lee, VA. January.

7.15 FORT LEONARD WOOD, MISSOURI

41 Army Stationing and Installation Plan (ASIP). 2012. Common Operating Picture Report. May 2012.

- 1 Parker, Bryan 2012. Personal Communication with FLW Master Planner. Fort Leonard Wood. 2 Missouri.
- 3 U.S. Army Corps of Engineers (USACE). 2003. FLW Integrated Cultural Resources 4 Management Plan FY 2002-2006. U.S. Army Corps of Engineers Engineer Research 5 Development Center Construction Engineering Research Laboratory. 2003.
- USACE 2006. Programmatic Environmental Assessment of the Ongoing Mission U.S. Army Maneuver Support Center and Fort Leonard Wood. U.S. Army Corps of Engineers 8 Kansas City District. 2006.

7.16 FORT POLK, LOUISIANA

6

7

- 10 Delaney, D.K., L. Pater, R. Dooling, B. Lohr, B. Brittan-Powell, L. Swindell, T. Beaty, L. Carlie, 11 E. Spadgenske, B. MacAllister, and R. Melton 2002. Assessment of training noise 12 impacts on the red-cockaded woodpecker: 1998-2000. U.S. Army Corps of Engineers, 13 ERDC/CERL Technical Report 02/32. February 2002.
- 14 ESMC 2011. Joint Readiness Training Center and Fort Polk. 2011. Integrated Natural 15 Resources Management Plan Endangered Species Management Component. Deridder, 16 LA; Quantitative Ecological Services, Inc.
- 17 Fort Polk 2004. Fort Polk Integrated Natural Resources Management Plan. Gene Stout and 18 Associates. July 2004.
- 19 Fort Polk 2005. Land Use Requirements Study. Fort Polk and USACE Huntsville Center 20 (Prepared by John Gallup & Associates and The Chosen Group). April 2005.
- 21 Fort Polk 2008. Real Property Master Plan Digest Fort Polk, Louisiana. Prefinal submittal. U.S. 22 Army Engineering and Support Center, Huntsville. September 2008.
- 23 Fort Polk 2010. Fort Polk Growth and Master Plan Environmental Assessment. JRTC and Fort 24 Polk, Louisiana. Directorate of Public Works Environmental and Natural Resources 25 Management Division. August 2010.
- 26 Fort Polk 2012. Fort Polk Integrated Cultural Resources Management Plan. Gene Stout and 27 Associates. July 2012.
- 28 Joint Readiness Training Center. 2004. Fort Polk, Louisiana and U.S. Army Corps of Engineers. 29 Final Environmental Impact Statement for 2nd Armory Calvary Regiment Transformation 30 and Installation Mission Support, Joint Readiness Training Center (JRTC) and Fort Polk, 31 Louisiana and Long-Term Military Training Use of Kisatchie National Forest Lands. 32 Prepared by Tetra Tech, Inc. Fairfax, VA. January 2004.
- 33 Louisiana Site Selection 2009. Entergy, Louisiana Site Selection Center. Accessed on 34 February 28, 2012 at http://louisianasiteselection.com/SelectProfile.aspx.
- 35 USACE 2011. JRTC and Fort Polk Installation Operational Noise Management Plan. Prepared 36 for U.S. Army Corps of Engineers, Tulsa District, Tulsa, Oklahoma, May 2011.
- 37 U.S. Army. 1995. Force Structure Alignment, Programmatic Environmental Assessment, Finding 38 of No Significant Impact. U.S. Army Corps of Engineers, Mobile District.
- 39 U.S. Census. 2010: Census. 2000. U.S. Census Bureau, 2000 Census. Accessed 2/28/20012 40 at http://factfinder.census.gov.
- 41 U.S. Department of Agriculture (USDA). 2002. Kisatchie Creek Watershed Resource 42 Management Plan. - http://www.fs.usda.gov/main/kisatchie/landmanagement/planning.
- 43 49 United States Code (USC) § 40103[b]; FAA Joint Order 7400.2G.

7.17 FORT RILEY, KANSAS

1

- Abel, H 2007. Environmental Protection Specialist (Installation Questionnaire). April. Fort Riley, Kansas.
- Fort Riley 2005. Final Environmental Assessment for the Residential Communities Initiative at Fort Riley, Kansas. October 2005.
- Fort Riley 2006a. Programmatic Agreement Among Fort Riley, Kansas and the Kansas State
 Historic Preservation Officer, for the Maintenance, Rehabilitation, Construction, and
 Repair Operations at Fort Riley, Kansas. Environmental Division, Directorate of Public Works.
- Fort Riley 2006b. Operational Noise Consultation 52-ON-046Q-06, Aircraft, Small and Large Caliber Weapons Noise Contours for Fort Riley, Kansas. January 2006.
- Fort Riley 2010. Integrated Natural Resources Management Plan, Fort Riley, Kansas. Environmental Division, Directorate of Public Works.
- U.S. Army Corps of Engineers (USACE). 2002. Final Programmatic Environmental Impact
 Statement for Army Transformation. U.S. Army Corps of Engineers, Mobile District.
 February.
- 17 U.S. Army 1995. Force Structure Alignment, Programmatic Environmental Assessment, Finding of No Significant Impact. U.S. Army Corps of Engineers, Mobile District.
- U.S. Department of Labor (USDL) 2012. Bureau of Labor Statistics (BLS), Local Area
 Unemployment Statistics (seasonally adjusted). Accessed at http://www.bls.gov/lau/

7.18 SCHOFIELD BARRACKS AND U.S. ARMY GARRISON, HAWAI'I

- Belt Collins 1993. Schofield Barracks Real Property Master Plan. Prepared for USASCH. May 1993.
- 24 EPA. 1995. Compilation of Air Pollutant Emission Factors. Volume I: Stationary Point and Area Sources. 5th Edition. (Supplements and updated issued, 1996-2011). (AP-42.) Office of Air Quality Planning and Standards. Research Triangle Park, North Carolina. January 1995.
- 28 EPA. 2009. Technology Transfer Network Clearinghouse for Inventories and Emissions Factors-29 AP 42, Fifth Edition, Volume 1 Chapter 15: Ordinance Detonation. Accessed at 30 http://www.epa.gov/ttn/chief/ap42/ch15/index.html
- Hawaii Department of Health (HDOH) 2001. Hawaii Administrative Rules, Title 11, Chapter 59: Ambient Air Quality Standards.
- Maly, Kepa 1999. Mauna Kea Science Reserve and Hale Pôhaku Complex: Oral History and Consultation Study, and Archival Literature Research, Ahupua'a of Ka'ohe (Hâmâkua District) and Humu'ula (Hilo District), Island of Hawai'i. Prepared for Group 70 International. Kumu Pono Associates, Hilo, Hawai'i.
- Maly, Kepa and Onaona Maly 2002. OVERVIEW: EXCERPTS FROM—HE WAHI MO'OLELO NO KA '_INA A ME N_ 'OHANA O WAIKI'I MA WAIK LOA (KALANA O WAIMEA, KOHALA), A ME KA '_INA MAUNA: A Collection of Traditions and Historical Accounts of the Lands and Families of Waiki'i at Waikoloa (Waimea Region, South Kohala), and the Mountain Lands, Island of Hawai'i (TMK Overview Sheet 6-7-01). November.
- 42 Maly, Kepa and Onaona Maly 2004. HUMU'ULA A ME PI'IHONUA: HE MAU'AINA MAUNA O HAWAI'I, HUMU'ULA AND PI'IHONUA: LANDS THAT ADORN THE CHIEFS ON THE

- MOUNTAIN LANDS OF HAWAI'I. A Collection of Native Traditions, Historical Accounts, and Oral History Interviews. March.
- Maly, Kepa and Onaona Maly 2005. "MAUNA KEA-KA PIKO KAULANA O KA AINA", (MAUNA KEA-THE FAMOUS SUMMIT OF THE LAND) A Collection of Native Traditions, Hisotrical Accounts, and Oral History Interviews for: Mauna Kea, the Lands of Ka'ohe, Humu'ula and the Aina Mauna on the Island of Hawai'i. March.
- U.S. Public Health Command (PHC). 2010. U.S. Army Hawai'i Statewide Operational Noise
 Management Plan. U.S. Army Hawai'i. Prepared by US Army Public Health Command
 (Provisional). September 2010.
- PRC Environmental Management, Inc. 1995. FY94 OMA PCB Testing, Replacement, and Disposal of Electrical Equipment, Various Installations, Hawai'i. January 17, 1995. Pages 1-4.
- 13 U.S. Army 1995. Force Structure Alignment, Programmatic Environmental Assessment, Finding of No Significant Impact. U.S. Army Corps of Engineers, Mobile District.
- U.S. Army Corps of Engineer (USACE) 2005. Wetlands of USARHAW, Executive Summary.
 Island of O'ahu, Hawai'i. Honolulu District. September.
- U.S. Army Environmental Center (USAEC). 1998. Prevention of Lead Migration and Erosion
 from Small Arms Ranges. U.S. Army Environmental Center's Range IIX Team and U.S.
 Army Training Support Center.
- USAEC 2008a. Final Environmental Impact Statement for the Permanent Stationing of the 21 2/25th SBCT. Aberdeen Proving Ground, Maryland. February 2008.
- USAEC 2008b. Record of Decision for the Permanent Stationing of the 2/25th SBCT. Aberdeen Proving Ground, Maryland.
- USAG-HI 2004. SBCT EIS Final Environmental Impact Statement Transformation of the 2nd Brigade, 25th Infantry Division (L) to a Stryker Brigade Combat Team in Hawai'i.
 - USAG-HI 2008. Final Implementation Plan for Oahu Training Areas: Schofield Barracks Military Reservation, Schofield Barracks East Range, Kawailoa Training Area, Kahuku Training Area, and Dillingham Military Reservation.
- USAG-HI 2010. Integrated Natural Resources Management Plan, 2010- 2014, Island of Hawai'i.
 Pōhakuloa. Prepared for the Directorate of Public Works, Environmental Division,
 Natural Resources Section. Prepared by the Center for Environmental Management of
 Military Lands, Colorado State University, Fort Collins, Colorado. July 2010. XUSAG-HI
 2011. Draft Programmatic Environmental Impact Statement (EIS) for Modernization of
 Training Infrastructure at Pohakuloa Training Area (PTA), Hawaii. prepared by US Army
 Environmental Command.
- U.S. Fish and Wildlife Service (USFWS) 2003a. Biological Opinion of the U.S. Fish and Wildlife
 Service for Routine Military Training and Transformation of the 2nd Brigade 25th Infantry
 Division (Light) U.S. Army Installations. Island of O'ahu. October 23, 2003.
- USFWS. 2003b. Biological Opinion of the U.S. Fish and Wildlife Service for Routine Military
 Training and Transformation of the 2nd Brigade 25th Infantry Division (Light) U.S. Army
 Installations. Island of Hawai'i. December 23, 2003.
- 42 USFWS 2008. Reinitiation of Formal Section 7 Consultation for Additional Species and New 43 Training Actions at Pohakuloa Training Area, Hawai'i.

26

27

- 1 VanderWerf 2000. A Study to Determine the Effect of Noise from Military Training on the
- 2 Endangered Oahu Elepaio, Schofield Barracks Military Reservation, Island of Oahu.
- Y. Ebisu & Associates and Will Chee-Planning, Inc. July.

7.19 FORT SILL, OKLAHOMA

- 5 Army and Air Force Exchange Service (AAFES) 2011. Environmental Assessment for the
- 6 Construction and Operation of a Shoppette/Gas Station with Car Wash at Fort Sill.
- 7 September 2011.

4

- 8 Bennett, Andrew 2010. Personal Communication with Fort Sill Business and Operations 9 Division Chief. April 2010.
- 10 Brown, Chris 2011. Personal Communication with Fort Sill Energy Manager. December.
- 11 IMCOM–Central, District Information Summary. January 2012.
- Fort Sill 2003. Integrated Natural Resources Management Plan and Environmental Assessment 2002-2006. November 2003.
- Greene, Grady 2012. Personal Communication with the Fort Sill Hazardous Waste Management Office Chief. January.
- Langford, Clint 2012. Personal Communication with Fort Sill Fire Chief. January 2012.
- Love, Cassandra. 2012. Personal Communication with Unaccompanied Personnel Housing Manager. January 2012.
- 19 Picerne Military Housing, http://sillpicerne.com/news, January 2012.
- 20 Rhodes, Cathy. 2012. Personal Communication with Reynolds Army Community Hospital. 21 January.
- Savage, Cythnia. 2012. Personal Communication with Fort Sill Cultural Resources Office.
 January.
- 24 Silverstrim, Lee 2011. Personal Communication with Fort Sill Stormwater Manager. December.
- Sherman, Scott 2011. Personal Communication with Fort Sill Environmental Division Air Program Manager. December 2011.
- Spencer-Ragland, Brenda 2012. Personal Communication with Fort Sill Family and MWR Director. January 2012.
- Thorton, Buddy. 2011. Personal Communication with Fort Sill Air Traffic Control Chief. December 2011.
- 31 U.S. Army 2008. *Army Operational Noise Contours, Fort Sill, Oklahoma*, Operational Noise 32 Consultation No. 52-ON-09WM-08. June 2008.
- U.S. Army Corps of Engineers (USACE). 2008. Final Environmental Assessment for the Residential Communities Initiative at Fort Sill, OK. Mobile District. January 2008.
- U.S. Department of Labor (USDL) 2012. Bureau of Labor Statistics (BLS), Local Area
 Unemployment Statistics (seasonally adjusted). Accessed at http://www.bls.gov/lau/.

37 **7.20 FORT STEWART, GEORGIA**

Fort Stewart 2005. Joint Land Use Study. Coastal Georgia Regional Development Center. September.


- Fort Stewart 2007. Integrated Natural Resource Management Plan Fiscal Year 2007 Review.
 Environmental Division, Directorate of Public Works. September.
- Fort Stewart 2008a. Final Environmental Assessment to Implement the Army Campaign Plan
 Decision at Fort Stewart, Georgia. Environmental Division, Directorate of Public Works.
 October.
- Fort Stewart 2008b. Final Environmental Assessment to Implement the Renewal of the
 Installation's Integrated Cultural Resources Management Plan and Programmatic
 Agreement for Fort Stewart and Hunter Army Airfield, Georgia. Environmental Division,
 Directorate of Public Works. June.
- Final Environmental Impact Statement and Record of Decision for Training and Garrison
 Support Facilities Construction and Operation, Fort Stewart, Georgia. Environmental
 Division, Directorate of Public Works. June.

7.21 FORT WAINWRIGHT, ALASKA

- Andersen, R., J.D.C. Linnell, and R. Langvatn 1996. "Short term behavior and physiological response of moose alces to military disturbance in Norway." *Biological Conservation* 77: 169-176.
- Alaska Department of Community and Economic Development 2002. Alaska Community Database. Accessed at http://www.dced.state.ak.us/cbd/commdb/CF_BLOCK.htm.
- Alaska Department of Fish and Game 2012. Species. State of Alaska, Alaska Department of Fish and Game. Accessed at: http://www.wildlife.alaska.gov.
- Alaska Fire Service and U.S. Army Alaska (USARAK) 1995. Inter-departmental support Agreement Number 140138-95089-905.
- Alaska Wildland Fire Coordinating Group. 1998. Alaska Interagency Wildland Fire Management
 Plan. October 1998. Accessed on April 3, 2002 at
 http://www.dnr.state.ak.us/forestry/pdfs/98AIFMP.pdf
- Boreal Partners in Flight Working Group 1999. Landbird Conservation Plan for Alaska
 Biogeographic Regions. Version 1.0. U.S. Fish and Wildlife Service, Anchorage, Alaska.
 October 1999.
- Bureau of Land Management (BLM) and U.S. Army 1994. Fort Greely Proposed Resource
 Management Plan Final Environmental Impact Statement.
- Doyon Utilities 2012. Welcome to Doyon Utilities. Accessed at http://www.doyonutilities.com.
- U.S. Environmental Protection Agency (EPA). 2009. Technology Transfer Network
 Clearinghouse for Inventories and Emissions Factors- AP 42, Fifth Edition, Volume 1
 Chapter 15: Ordinance Detonation. Accessed at
 http:www.epa.gov/ttn/chief/ap42/ch15/index.html.
- Fairbanks North Star Borough (FNSB) 2006. Final Joint Land Use Study. United States Army, Fort Wainwright. United States Air Force, Eielson Air Force Base. Fairbanks North Star Borough, Planning Department. July 2006.
- Houlthuijzen, M.A., W. Eastland, A.R. Ansell, M.N. Kochert, R.D. Williams, and L.S. Young
 1990. Effects of Blasting on Behavior and Productivity of Nesting Prairie Falcons. Pages
 270-281.

- Jorgenson, M. Torre, J.E. Roth, M.K. Raynolds, M.D. Smith, W. Lentz, A.L. Zusi-Cobb, and C.H. 1 2 Racine 1999. An Ecological Land Survey for Fort Wainwright, Alaska. CRREL Report 3 99-9. Prepared by ABR, Inc. Prepared for U.S. Army Alaska. September 1999.
- 4 Jorgenson, M. Torre, J.E. Roth, M.D. Smith, S. Schlentner, W. Lentz, E.R. Pullman and C.H. 5 Racine 2001. An Ecological Land Survey for Fort Greely, Alaska. ERDC/CRREL Report 6 TR-01-4. Prepared by U.S. Army Corps of Engineers: Engineer Research and 7 Development Center. Prepared for U.S. Army Alaska. February 2001.
- 8 Marcotte, J. 1991. Wild Fish and Game Harvest and Use by Residents of Five Upper Tanana 9 Communities, Alaska, 1987-1988. Alaska Department of Fish and Game: Juneau, 10 Alaska.
- 11 McKennan, R.A. 1981. Tanana, The Handbook of North American Indian: Subarctic, vol. 6. 12 Smithsonian Institution: Washington, D.C.
- 13 Price, K. 2002. Homesteads on Fort Wainwright, Alaska. Center for Environmental Management 14 of Military Lands, Colorado State University: Fort Collins, Colorado.
- 15 Swanson, D. K. and M. Mungoven 2001. Soil Survey of Fort Wainwright Area, Alaska-An Interim 16 Report, U.S. Department of Agriculture Natural Resource Conservation Service. January 17 2001.
- 18 U.S. Army 2002a. Army Wildland Fire Policy Guidance. Assistant Chief of Staff for Installation 19 Management. Washington, D.C. August 2002.
- 20 U.S. Army 2002b. U.S. Army Alaska Regulation 350-2: U.S. Army Alaska Range Regulation, 21 Training. Headquarters U.S. Army Alaska, Fort Richardson, AK. July 15.
- 22 U.S. Army Garrison (USAG) Alaska. 2007. Environmental Assessment Construction and 23 Operation of a Railhead Facility and Truck Loading Complex. Fort Wainwright, Alaska. 24 August.
- 25 USAG Alaska 2007 - 2011. U.S. Army Garrison, Alaska. U.S. Army Garrison Alaska Integrated 26 Natural Resources Management Plan 2007-2011USAG Alaska 2009. Draft Fire 27 Management Plan, Donnelly Training Area, Alaska. Natural Resources Branch.
- 28 USAG Fort Wainwright 2011. Pamphlet 200-1: Hazardous Material Management Program. 29 Prepared for Department of the Army Headquarters, U.S. Army, Alaska, Fort 30 Wainwright, AK. May 2011.
- 31 U.S. Army Alaska (USARAK). 2004. Final Environmental Impact Statement for Transformation 32 of U.S. Army Alaska. Vols. 1 and 2. U.S. Army Alaska, Department of Public Works: Fort 33 Wainwright, AK. Available at:
- 34 http://www.usarak.army.mil/conservation/Transformation_EIS.htm.USARAK_2005.
- 35 Environmental Assessment: Integrated Training Area Management Program 36 Management Plan. U.S. Army Alaska.
- 37 USARAK. 2006. Final Environmental Impact Statement for the Construction and the Operation 38 of a Battle Area Complex and a Combined Arms Collective Training Facility within U.S. 39 Army Training Lands in Alaska. June 2006.
- 40 USARAK 2008. Environmental Assessment and Draft Finding of No Significant Impact Grow 41 the Army Force Structure Realignment. September.
- 42 Utility Services of Alaska, Inc. 2012. Fairbanks Sewer & Water website. Accessed at 43 http://www.akwater.com/water_treatment.shtml.

Appendix A Socioeconomics Summary Charts



Economic Index Forecast System (EIFS) Summary Table: Army 2020 Force Structure Realignment

	Projected Economic Impact and RTV- Alternative 2					Projected Economic Impact and RTV- Alternative 1				
Installation Name	Military Population Gain	Sales	Income	Employment	Population	Military Population Loss	Sales	Income	Employment	Population
Fort Benning	no gain	no gain	no gain	no gain	no gain	-7,074	-3.16 (10.55 to -7.34)	-4.99 (10.01 to -6.01)	-5.94 (5.03 to -8.29)	-5.74 (2.58 to -1.56)
Fort Bliss	3,000	0.88 (7.98 to -7.15)	0.82 (8.07 to -6.54)	1.34 (3.9 to -4.29)	0.70 (1.21 to -1.66)	-8,000	-2.34 (7.98 to -7.15)	-2.18 (8.07 to -6.54)	-3.59 (3.9 to -4.29)	-1.87 (1.21 to -1.66)
Fort Bragg	no gain	no gain	no gain	no gain	no gain	-8,000	-4.09 (12.36 to -6.8)	-3.13 (9.14 to -5.96)	-5.34 (6.62 to -7.5)	-3.53 (2.36 to -0.7)
Fort Campbell	3,000	2.78 (13.63 to -8.6)	2.34 (12.75 to -6.99)	3.87 (11.51 to -5.25)	2.70 (7.59 to -1.62)	-8,000	-7.42 (13.63 to -8.6)	-6.24 (12.75 to -6.99)	-10.32 (11.51 to -5.25)	-7.19 (7.59 to -1.62)
Fort Carson	3,000	0.81 (7.56 to -8.16)	0.72 (8.06 to -7.74)	1.37 (3.74 to -4.23)	0.92 (3.21 to -1.57)	-8,000	-2.16 (7.56 to -8.16)	-1.93 (8.06 to -7.74)	-3.66 (3.74 to -4.23)	-2.44 (3.21 to -1.57)
Fort Drum	3,000	2.9 (15.54 to -5.73)	2.64 (13.09 to -4.00)	4.71 (5.29 to -3.23)	3.02 (3.18 to -0.88)	-8,000	-7.73 (15.54 to -5.73)	-7.10 (13.09 to -4.00)	-12.56 (5.29 to -3.23)	-8.06 (3.18 to -0.88)
Fort Gordon	no gain	no gain	no gain	no gain	no gain	-4,317	-3.04 (9.85 to -10.61)	-2.62 (6.53 to -5.85)	-4.66 (3.95 to -9.52)	-3.11 (2.23 to -1.42)
Fort Hood	3,000	1.16 (9.48 to -8.15)	1.09 (6.84 to -7.66)	1.68 (4.01 to -3.43)	1.18 (4.57 to -1.14)	-8,000	-3.10 (9.48 to -8.15)	-2.90 (6.84 to -7.66)	-4.49 (4.01 to -3.43)	-3.15 (4.57 to -1.14)
Fort Irwin	no gain	no gain	no gain	no gain	no gain	-2,375	-0.38 (13.48 to -5.93)	-0.27 (12.75 to -4.33)	-0.60 (3.64 to -3.85)	-0.30 (3.64 to -2.16)
Joint Base Elmendorf-Richardson	1,000	0.67 (18.14 to -12.89)	0.67 (17.02 to - 10.77)	0.90 (9.94 to -3.67)	0.85 (5.46 to -2.08)	-4,341	-2.93 (18.14 to -12.89)	-2.93 (17.02 to -10.77)	-3.90 (9.94 to -3.67)	-3.7 (5.46 to -2.08)
Joint Base Langley-Eustis	no gain	no gain	no gain	no gain	no gain	-2,730	-0.94 (10.81 to -8.18)	-0.96 (10.06 to -6.52)	-1.71 (2.96 to -2.88)	-1.34 (3.28 to -1.00)
Joint Base Lewis-McChord	no gain	no gain	no gain	no gain	no gain	-8,000	-2.61 (8.95 to -6.14)	-1.37 (9.02 to -5.88)	-3.19 (2.56 to -8.09)	-1.92 (2.36 to -2.77)
Fort Knox	1,000	1.69 (9.11 to -7.48)	1.58 (9.23 to -6.42)	2.52 (7.08 to -6.99)	1.75 (6.62 to -4.53)	-3,840	-6.48 (9.11 to -7.48)	-6.05 (9.23 to -6.42)	-9.66 (7.08 to -6.99)	-6.67 (6.62 to -4.53)
Fort Lee	no gain	no gain	no gain	no gain	no gain	-2,432	-1.57 (12.76 to -8.35)	-1.48 (12.40 to -6.17)	-2.22 (3.24 to -7.97)	-1.77 (3.36 to -0.96)
Fort Leonard Wood	no gain	no gain	no gain	no gain	no gain	-3,864	-8.00 (8.81 to -8.54)	-6.75 (8.02 to -7.81)	-11.21 (5.85 to -6.2)	-7.5 (4.25 to -3.17)
Fort Polk	1,000	0.81 (8.90 to -9.28)	0.81 (7.17 to -7.71)	1.41 (5.1 to -5.15)	0.88 (3.43 to -2.42)	-5,316	-4.31 (8.90 to -9.28)	-4.30 (7.17 to -7.71)	-7.53 (5.1 to -5.15)	-4.70 (3.43 to -2.42)
Fort Riley	3,000	4.40 (10.72 to -8.95)	5.04 (9.16 to -8.19)	6.54 (5.48 to -3.60)	5.57 (8.06 to -2.81)	-8,000	-11.75 (10.72 to -8.95)	-13.45 (9.16 to -8.19)	-17.71 (5.48 to -3.60)	-14.9 (8.08 to -2.81)
Schofield Barracks	1,500	0.26 (11.96 to -4.16)	0.37 (10.83 to -4.04)	0.68 (3.64 to -1.78)	0.38 (3.50 to -0.94)	-8,000	-1.38 (11.96 to -4.16)	-1.99 (10.83 to -4.04)	-2.89 (3.64 to -1.78)	-2.03 (3.50 to -0.94)
Fort Sill	no gain	no gain	no gain	no gain	no gain	-4,714	-9.23 (9.92 to -12.21)	-8.45 (8.63 to -10.04)	-13.61 (7.24 to -5.25)	-9.50 (7.77 to -3.75)
Fort Stewart	3,000	8.06 (27.26 to -12.15)	4.62 (8.46 to -6.26)	8.27 (18.58 to -7.34)	5.17 (4.56 to -2.63)	-8,000	-21.48 (27.26 to -12.15)	-12.32 (8.46 to -6.26)	-22.04 (18.58 to -7.34)	-13.8 (4.56 to -2.63)
Fort Wainwright	1,000	2.72 (40.5 to -19.03)	2.12 (40.42 to -15.15)	3.82 (23.35 to -6.65)	2.58 (7.01 to -1.68)	-4,915	-13.36 (40.5 to -19.03)	-10.45 (40.42 to -15.15)	-18.80 (23.35 to -6.65)	-12.68 (7.01 to -1.68)

EIFS analysis by USACE, Mobile District; EIFS data from 1969-2000; Rational Threshold Value (RTV) with historical RTV range; Red indicates a potentially significant socioeconomic impact Preparation/Revision: December 22, 2011; December 30, 2011; January 20, 2012; January 30, 2012; July 8, 2012

Region Economic System (RECONS) Summary Table: Army 2020 Force Structure Realignment

		Gain Scenario/Impact		Loss Scanaria/Impact					
			Gain Scenario/impact			Loss Scenario/Impact			
Installation Name	Total Installation Population FY 2011	Military Population Gain	Regional Sales Volume Impact	Regional Job Impact	Regional Income Impact	Military Population Loss	Regional Sales Volume Impact	Regional Job Impact	Regional Income Impact
Fort Benning	39,243	no gain	no gain	no gain	no gain	- 7,074	-2.51	-5.93	-5.23
Fort Bliss	32,352	3,000	0.58	1.27	0.82	-8,000	-1.56	-3.39	-2.20
Fort Bragg	56,983	no gain	no gain	no gain	no gain	-8,000	-2.56	-4.71	-2.97
Fort Campbell	32,425	3,000	2.80	3.98	2.58	-8,000	-7.48	- 10.63	- 6.88
Fort Carson	25,823	3,000	0.54	1.29	0.70	-8,000	-1.42	-3.4	-1.88
Fort Drum	19,079	3,000	2.76	4.75	2.86	-8,000	-7.35	-12.65	-7.63
Fort Gordon	13,864	no gain	no gain	no gain	no gain	-4,317	-2.19	-4.31	-2.61
Fort Hood	47,437	3,000	0.92	1.62	1.12	-8,000	-2.45	-4.33	-2.99
Fort Irwin	5,539	no gain	no gain	no gain	no gain	-2,375	-0.23	-0.58	-0.50
Joint Base Elmendorf- Richardson	6,923	1,000	0.27	0.75	0.45	-4,341	-1.26	-3.28	-2.01
Joint Base Langley-Eustis	9,899	no gain	no gain	no gain	no gain	-2,730	-0.83	-1.62	-0.96
Joint Base Lewis-McChord	36,777	no gain	no gain	no gain	no gain	-8,000	-1.80	-3.09	-1.38
Fort Knox	13,665	1,000	1.28	2.33	1.55	-3,840	-5.73	-9.16	-6.80
Fort Lee	16,257	no gain	no gain	no gain	no gain	-2,432	-0.91	-1.99	-1.26
Fort Leonard Wood	27,213	no gain	no gain	no gain	no gain	-3,864	-5.80	-10.25	-6.49
Fort Polk	10,877	1,000	0.52	1.51	0.90	-5,316	-2.75	-6.85	-4.13
Fort Riley	20,009	3,000	3.18	6.17	4.93	-8,000	-8.48	-16.46	-13.16
Schofield Barracks	18,563	1,500	0.20	0.68	0.39	-8,000	-1.10	-2.85	-2.07
Fort Sill	22,444	no gain	no gain	no gain	no gain	-4,714	-9.66	-13.66	-9.22
Fort Stewart	24,622	3,000	7.46	7.93	4.76	-8,000	-19.92	-21.14	-12.70
Fort Wainwright	7,430	1,000	1.40	3.36	1.5	-4,915	-7.13	-16.54	-7.32

RECONS analysis by USACE, Mobile District

• Total direct and secondary effects at the regional level
Preparation/Revision: December 1, 2011; January 9 – 12, 2012; January 17, 2012; January 30, 2012; July 8, 2012

