National Environmental Public Health Tracking Network Data Sources

A system of Integrated health, exposure, and hazard data from a variety of national, state, and city sources

Data From State and City Sources

CDC funds health departments in 23 states and New York City to build local tracking networks that contribute to the National Tracking Network. These health departments supply the data below.

Note: Some new states are not ready to submit data and are not included here.

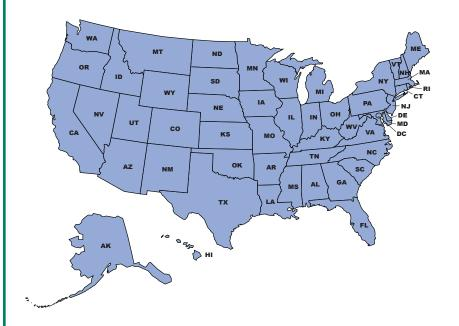
Community

	Asthma Hospitalizations	Carbon Monoxide Hospitalizations	Carbon Monoxide ER Visits	Drinking Water Supply	Heart Attack Hospitalizations	Birth Defects
					Mylma	AL A
California						
		The same of the sa		0		
Kansas						O
Louisiana						
Maine				o		0
Maryland				•		0
Massachusetts		•		•		0
Minnesota		•		•	•	
Missouri		•	•	<u> </u>	•	0
New Hampshire		•	·····	<u> </u>	•	0
New Jersey		0	·····	·····	<u> </u>	0
New Mexico	O	·····	·····			0
New York City	······	0	· · · · · ·		O	0
New York State	O	•	0	0	0	0
Oregon	O	0		·····	0	
Pennsylvania		· O		·····O	O	
South Carolina	O	·····O	·····O	·····O	·····O	
	O					
Washington	O	O		O	O	
Wisconsin	O	O	O	O	O	·····O·····



Data from National Sources

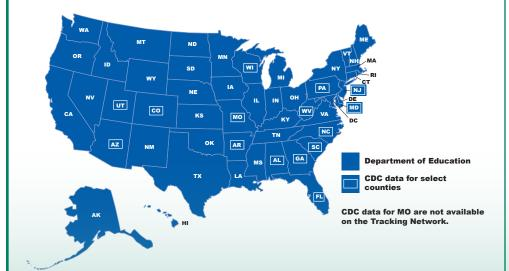
Federal agencies provide data to the Tracking Network for the content areas on this page. These data are available for every state.





Developmental Disabilities

Sources: U.S. Department of Education plus CDC data for select counties in 15 states





Air Quality Monitoring (Monitor + Modeled)

PM_{2.5} and Ozone

Source: U.S. Environmental Protection Agency



Behavioral Risk Factor Surveillance System Data

Asthma Prevalence and Smoking Prevalence Source: CDC



Census Data

Age of Housing; Population Characteristics; Socioeconomic Status; Types of Transportation

Sources: U.S. Census Bureau and CDC



Health Impact of Fine Particles in Air

Sources: CDC, U.S. Environmental Protection Agency, and U.S. Census Bureau



Vital Statistics

Mortality Data and Reproductive and Birth Outcomes

Source: CDC

cdc.gov/ephtracking

Federal agencies provide data to the National Tracking Network for the content areas shown below. Though these data are from national sources, each agency provides data for only the shaded states.

Biomonitoring: Population Exposures

National estimate only. Not available by individual state.

Source: CDC

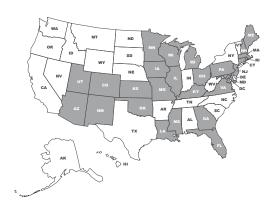




Childhood Lead Poisoning

Source: CDC





Climate Change

Sources: CDC, National Aeronautics and Space Administration, National Oceanic and Atmospheric Administration, and U.S. Census Bureau





Rate of New Cancer Cases

Sources: National Cancer Institute and CDC



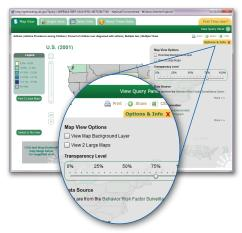


Explore Tracking Data

Access data.



View details.



- Read instructions.
- Choose display options.
- Follow links to more information.

Customize display results.



• Select from multiple viewing options.



- Change layout.
- Show/hide data.



• Sort and re-order columns.

Save and share.



• Print, email, and export your results.

Coming Soon!

Expanded water data

National Environmental Public Health Tracking Network

www.cdc.gov/ephtracking

Centers for Disease Control and Prevention 1600 Clifton Road, Atlanta, Georgia 30333, U.S.A. Tel: (404) 639-3311 Public Inquiries: (404) 639-3534 • (800) 311-3435 www.cdc.gov