

Indiana Soil Survey 1902-2007

Mike Wigginton Soil Scientist Indianapolis, Indiana January 18, 2007



105 years and counting...

Posey County First Indiana Soil Survey

SOIL SURVEY OF POSEY COUNTY, INDIANA.

By HERBERT W. MAREAN.

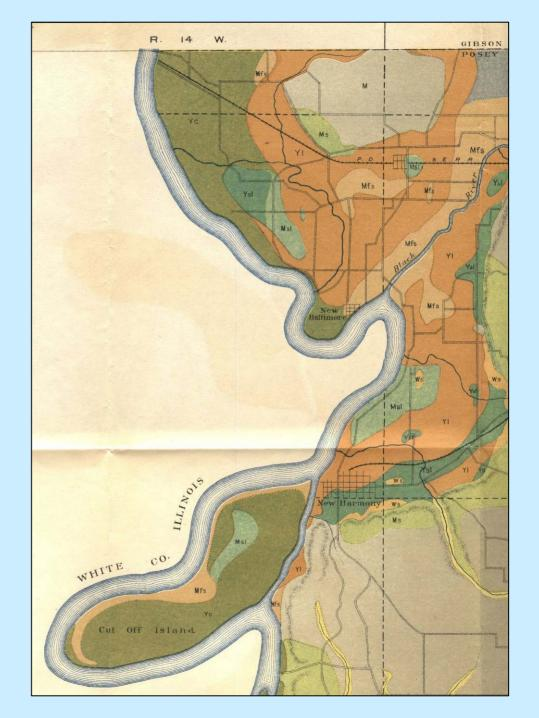
LOCATION AND BOUNDARIES OF THE AREA.

Posey County is situated in the extreme southwestern corner of the State of Indiana. It is bounded on the south by the Ohio River, on the east by Vanderburg County, on the north by Gibson County, and



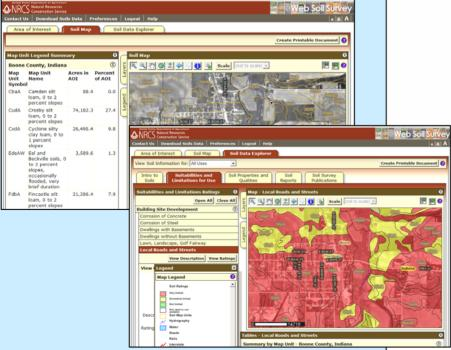
Fig. 12.—Sketch map showing area surveyed in Indiana

along its entire western border flows the Wabash River. The county has a population of about 23,000, composed mostly of whites, though there is a small colored population along the southern boundary. Mount Vernon, the county seat, is situated in the middle southern part of the county, on the Ohio River. It has a population of about 5,000.



January 2007 Warren County

Digital soils data for the last Indiana county posted to the Soil Data Warehouse.





Helping People Help the Land An Equal Opportunity Provider and Employer

Soil Survey History

- **1898** Soil survey work initiated by the Division of Agricultural Soils
- 1899 National Cooperative Soil Survey established
- 1912 Soil Survey Division established in Bureau of Soils
- 1927 Soil Survey Division Transferred to Bureau of Chemistry and Soils
- 1935 Component of the Soil Investigations unit
- 1938 Soil Survey Division Transferred to Bureau of Plant Industry
- **1946 -** Assigned to Soil Divisions unit, Bureau of Plant Industry, Soils & Agricultural Engineering
- **1951 -** Re-designated U.S. Soil Survey, Soil Group
- 1952 Soil Survey assigned to Soil Conservation Service



Soil Survey History

1894 - 1895 Division of Agricultural Soils/USDA, Weather Bureau
1895 - 1897 Division of Agricultural Soils/USDA
1897 - 1901 Division of Soils/USDA
1901 - 1927 Bureau of Soils/USDA
1927 - 1938 Bureau of Chemistry and Soils/USDA

1938 - 1943 Bureau of Plant Industry/USDA

1943 - 1952 Bureau of Plant Industry, Soils, & Agricultural Engineering/USDA


1952 - 1994 Soil Conservation Service/USDA


1994 - present Natural Resources Conservation Service/USDA



May 3, 1899

Milton Whitney first chief of Soil Survey (National)





Early Soil Surveys 1902-1959

County	Date
Posey	1902
Madison	1903
Booneville Area	1904
Marshall	1904
Scott	1904
Newton	1905
Tippecanoe	1905
Greene	1906
Clark, Floyd, and Harrison	1907
Marion	1907
Allen	1908
Boone	1912
Hamilton	1912
Montgomery	1912
Tipton	1912
Delaware	1913
Hendricks	1913
Clinton	1914
Elkhart	1914
Warren	1914
Grant	1915
Starke	1915

County	Date
Wells	1915
White	1915
Benton	1916
Porter	1916
Lake	1917
Decatur	1919
Adams	1921
Clay	1922
Gibson	1922
Kosciusko	1922
Lawrence	1922
Monroe	1922
Hancock	1925
Putnam	1925
Wayne	1925
Miami	1927
Blackford	1928
Ohio and Switzerland	1930
Vermillion	1930
Randolph	1931
Dubois	1937
Rush	1937

County	Date
Pike	1938
Washington	1939
Jennings	1940
Steuben	1940
Knox	1943
LaPorte	1944
Vanderburgh	1944
Brown	1946
Fulton	1946
Martin	1946
Bartholomew	1947
Johnson	1948
Franklin	1950
Morgan	1950
St. Joseph	1950
Noble	1953
Cass	1955
Newton	1955
Carroll	1958
Tippecanoe	1959

1837-1896

Early References to soils in reports from Indiana Department of Geology and Natural Resources

1837 Report of a Geological Reconnaissance of the State of Indiana, David Dale Owen, State Geologist

1859-1860 Report of the Reconnaissance of Indiana, Richard Owen, State Geologist

Indiana Department of Geology and Natural Resources Annual Reports. References to soils have been included since 1869.

1st	1869	Franklin
3rd	1871	Dubois, Parke, Pike, Dearborn, Ohio & Switzerland
5th	1873	Warren
12th	1882	Marion, Newton
13th	1883	Johnson
15th	1886	Benton, Boone, Hancock
17th	1891	Carroll
21st	1896	Vigo

Indiana Department of Geology and Natural Resources 1st Annual Report Franklin County Soils

SOIL AND AGRICULTURE.

There is considerable variety in the soil of Franklin county. The Whitewater bottoms are, or at least once were, as productive lands as could be found anywhere; they contain a large per cent. of vegetable matter, or humus, with clay, sand and lime -- in fact all the elements of fertility. Some of these lands have produced pretty fair crops of corn for fifty successive years without the use of any kind of manures. This constant cropping in corn, however, is perceptibly exhausting them, and points out the necessity of a rotation in crops, and the application of fertilizers, if we expect them to maintain their fertility.

Forty years ago wheat could not be profitably produced in the alluvial bottoms on account of the great amount of vegetable matter which the soil contained. This has to a considerable extent been exhausted by the growing of corn and these lands now produce good crops of wheat. In the eastern part of the county, Bath, Springfield, and Whitewater townships, there is a large amount of level and very productive land. Many parts of this section were formerly considered to be of little value on account of their swampy character, but, since they have been cleared and drained, hey are considered, taken all in all, to be the most desirable lands we have. The soil is largely composed of vegetable matter with a subsoil of yellow clay...


1907 Soil Survey Progress Map

In a parallel effort, the Indiana Department of Geology and Natural Resources published three soil survey reports for 17 southern Indiana Counties in their 32nd Annual Report in 1907.



Soil Survey of Monroe, Brown, Lawrence, Martin, Orange, Washington, and Jackson Counties

Black and white line maps of parent materials for each county



Soil Survey of Monroe, Brown, Lawrence, Martin, Orange, Washington, and Jackson Counties.

BY C. W. SHANNON AND L. C. SNIDER.

The counties in this group occupy an area in central southern Indiana of about 3,000 square miles. The north line of this area is about 30 miles south of Indianapolis, and the southern boundary is about 15 miles from the Ohio. Transportation facilities are good, and the cities of Chicago, Indianapolis, Louisville, St. Louis and Cincinnati are easily reached, and several cities within the area are in a very prosperous condition and are the center of great industrial activity.

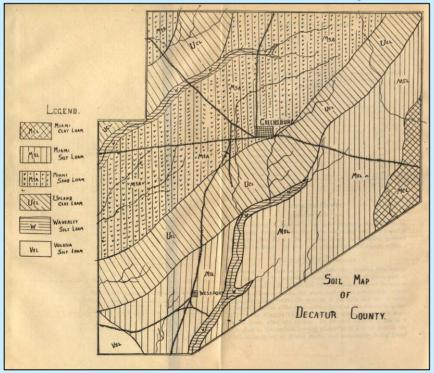
Geology of the Area.—The seven counties here treated lie for the most part in the driftless part of the State, and the surface rocks of the area belong to the Subcarboniferous or Mississippian Period, hence in the discussion of the soils of this section we are dealing principally with residual types. The Knobstone formation covers the whole of Brown and the eastern portions of Monroe, Lawrence and Washington and the greater part of Jackson County. This formation consists of shales and sandstones, and its general characteristics have been discussed under the subject of "Indiana Soil Types." The Harrodsburg, Salem and Mitchell limestones lie on the order named above the knobstone, or to the west of the knobstone area. Each of these comprise large areas in the counties of Monroe, Lawrence, Washington, and about 15 square miles of Harrodsburg are found in western Jackson, and the Mitchell covers more than a third of Orange County. The Huron group. a series of limestones, sandstones and shales, extend over western Monroe, Lawrence and eastern Martin and about one-half of Orange.

The Mansfield sandstone occurs to some extent in Lawrence, and covers large areas in Martin and Orange. The coal measures proper are confined to isolated patches and ridges in Martin County.

Very small amounts of glacial material occur in northern Monroe and Brown and is thinly distributed over the eastern half of Jackson, except in a few places, such as Chestnut Ridge, where

Soil Survey of Decatur, Jennings, Jefferson, Ripley, Dearborn, Ohio, and Switzerland Counties, Indiana

Black and white line maps of parent materials for each county



A Soil Survey of Decatur, Jennings, Jefferson, Ripley, Dearborn, Ohio and Switzerland Counties, Indiana.

By L. C. WARD.

THE TERRITORY.

The territory embraced in this report consists of the seven counties above mentioned, lying in the southeastern corner of Indiana. The area is bounded on the south by the Ohio River, on the east by the State of Ohio, and on the north and west by the limiting lines of the counties named above. With the exception of Decatur County, a common bond of geology justifies the consideration of this territory in a single report.

The work done is an attempt to classify the soils of the territory on the basis, first, of their origin, and, secondly, their physical and chemical composition. The methods, in the main, are those used by the Soil Survey of the United States Department of Agriculture; and wherever possible the system of nomenclature used by that survey has been followed.

Geology and Physiography.


No discussion of the soils of a region can be intelligently begun without some discussion of its geological history, and the subsequent effects of weathering, stream action and other agencies which have operated to make it what it is. These will be considered in detail in connection with the descriptions of the soils by counties. But it seems desirable here to consider these subjects in their general relations with the area as a whole. This general description must be understood as applying to all the region except Decatur County, which, in two-thirds of its area, is entirely different from the remainder of the territory.

Geologically, the region under discussion forms part of the western side of the Cincinnati dome, a name given by geologists to an island which arose from the ancient interior sea, and has probably been land ever since. This dome is elliptical, with its

(197)

Soil Survey of Clark, Floyd and Harrison Counties

Black and white soil line maps for Clark and part of Floyd Counties and Harrison and part of Floyd Counties



A Soil Survey of Clark, Floyd and Harrison Counties.

By ROBERT W. ELLIS.

DESCRIPTION OF THE AREA.

The territory under consideration in this report embraces the counties of Clark, Floyd and Harrison. These counties all border on the Ohio River. They are bounded on the north by the counties of Jefferson, Scott and Washington. Washington County also forms the western boundary of Clark County, while Crawford County lies west of Harrison. The area comprises about 1,000 square miles, being approximately 50 miles in length and 20 in breadth, lying with its greater extension in a northeast-southwest direction. The Ohio River courses along its southeastern boundary, a distance of 30 miles above the Falls and 55 miles below the Falls, and its central portion is nearly opposite Louisville, Ky. A brief statement of facts concerning the surface features, the settlement, the industrial facilities, etc., is given for each county, as follows:

Clark County.—The population of Clark County in 1900 was about 32,000, being an average of 85 people to the square mile. The population is largely white, but a considerable percentage of colored population exists in the larger towns. The county embraces most of the tract known as "Clark's Grant," this being the portion of land assigned to Capt. George Rogers Clark in recognition of his services against the British in the Revolutionary War.*

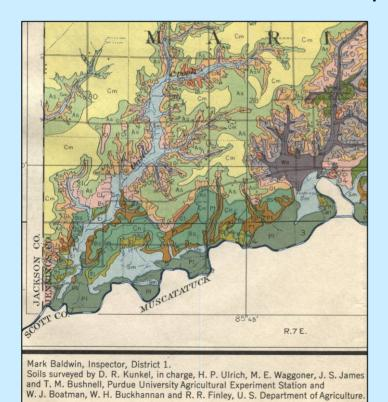
The first settlements were made in 1787, and the settlers came from Pennsylvania, from Virginia, from North Carolina, from Maryland and from New York. Development was slow till after the Civil War, when its progress became very rapid.

^{*}Clark's Grant comprises an area about 15 miles square and it is laid off in 500-acre tracts numbered successively from 1 to 298. The lines of these tracts do not run in north-south and east-west directions but approximately parallel or at right angles to the Ohio river a few miles above the Falls. One line runs about north 30° west, the other, north 60° east. Most of the roads follow the directions of these lines, but some of them follow irregular courses between towns, without reference to section lines or points of the compass.

Jennings County, Indiana

First soil survey in U.S. mapped using aerial photographs

Published 1932 w/ color line map



SOIL SURVEY JENNINGS, A TOTAL Soil Survey **Jennings County** Indiana H. P. Ulrich, A. T. Wiancko, M. E. Warren, M. B. Tames, and T Purdue University Agricultural Experiment Station W. J. Boatman, W. H. Buckhannan, and R. R. Finley United States Department of Agriculture This number is the last Soil Survey Report for the Year 1932 UNITED STATES DEPARTMENT OF AGRICULTURE BUREAU OF PLANT INDUSTRY In cooperation with the Purdue University Agricultural Experiment Station DCT 2 6 1940

1922 Clay County, Indiana

Part II. Management of Clay County Soils section added

U. S. DEPARTMENT OF AGRICULTURE

BUREAU OF SOILS

IN COOPERATION WITH THE PURDUE UNIVERSITY AGRICULTURAL EXPERIMENT STATION



SOIL SURVEY OF CLAY COUNTY INDIANA

BY

GROVE B. JONES, IN CHARGE, AND C. B. MANIFOLD, OF THE U. S. DEPARTMENT OF AGRICULTURE, AND T. M. BUSHNELL AND R. P. OYLER, OF THE PURDUE UNIVERSITY AGRICULTURAL EXPERIMENT STATION

PART II. THE MANAGEMENT OF CLAY COUNTY SOILS

BY

A. T. WIANCKO AND S. D. CONNER, DEPARTMENT OF SOILS AND CROPS, PURDUE UNIVERSITY AGRICULTURAL EXPERIMENT STATION

[Advance Sheets-Field Operations of the Bureau of Soils, 1922]



WASHINGTON GOVERNMENT PRINTING OFFICE 1927

1938 Soil classification system

Category VI	Category V	Category IV	Category III	Category II	Category I
Order	Suborder	Great soil groups	Family 1	Series ¹	Type ¹
	(Soils of the cold zone	1. Tundra soils		-32	
		(2. Desert soils	Mesa	Mesa Chipeta	Mesa gravelly loam. Chipeta silty clay loam.
		3. Red Desert soils	Mohave	Mohave Reeves	Mohave loam. Reeves fine sandy loam.
	1. Light-colored soils of arid regions	4. Sierozem	Portneuf	Portneuf	Portneuf silt loam. Joplin loam.
(Pedocals	l)	5. Brown soils	Joplin	Weld	Weld loam.
100 to		6. Reddish Brown soils	Springer	Springer White House	Springer fine sandy loam. White House coarse sandy loan
		(7. Chestnut soils	Rosebud	Rosebud Keith	Rosebud fine sandy loam. Keith silt loam.
		8. Reddish Chestnut soils	Amarillo	Amarillo	Amarillo fine sandy loam.
	2. Dark-colored soils of the semi- arid, subhumid, and humid	9. Chernozem soils	Barnes	Abilene Barnes	Abilene clay. Barnes very fine sandy loam.
Zonal soils	grasslands.	10. Prairie soils	Carrington	Carrington	Carrington loam. Tama silt loam.
Zonai sons		11. Reddish Prairie soils	Zaneis	Zaneis Renfrow	Zaneis very fine sandy loam. Renfrow silt loam.
		[12. Degraded Chernozem soils			
	(3. Soils of the forest-grassland tran-		(Holland	Holland Vista Fallbrook	Holland sandy loam. Vista sandy loam. Fallbrook fine sandy loam.
	sition.	13. Noncalcic Brown or Shantung		Sierra	Sierra coarse sandy loam.
		Brown soils.	Placentia	Placentia Ramona	Placentia fine sandy loam. Ramona sandy loam.
Pedalfers			Weihaiwei	Weihaiwei Tinghsien	Weihaiwei loam. Tinghsien fine sandy loam.
			(Kalkaska	Kalkaska	Kalkaska loamy sand. Au Train loamy sand.
			Rubicon	(Rubicon	Rubicon sand.
	4. Light-colored podzolized soils of the timbered regions.	14. Podzol soils	Hermon	(Roselawn (Hermon	Roselawn sand. Hermon loam.
			(Hermon	Colton Becket	Colton loamy sand. Becket loam.
10 Unfamiliar terms in these	e tables are defined in the Glossary, p	0. 1162.			
Chamina oction in these	, and the delined in the crosser y, p	A INDERES II			

1943 Knox County

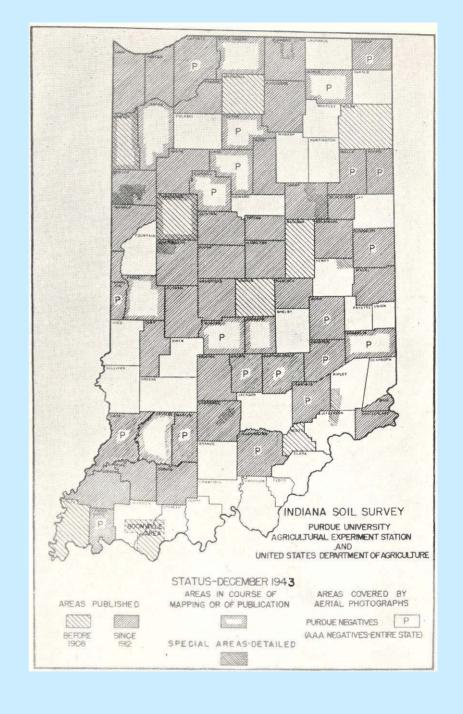
First Indiana general soil map



Figure 2.—Generalized soil map showing eight different soil associations in Knox County, Ind.: 1, Alford silt loam and associates; 2, Princeton silt loam and associates; 3, sandy Princeton soils and associates; 4, Oaktown and Elkinsville soils and associates; 5, Fox and Homer soils; 6, Warsaw and Buckner soils; 7, Abington, Montgomery, and similar soils; 8, alluvial soils.

December 1943

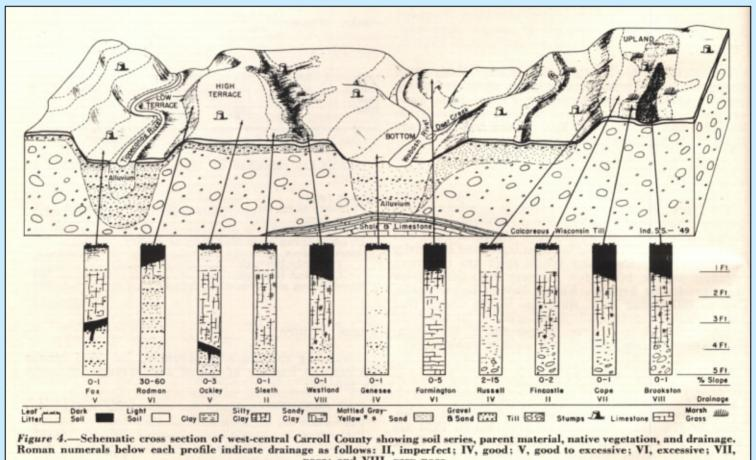
Indiana Soil Survey Status Map



Vanderburgh County, Indiana First estimated crop yields at two levels of management

								1	nd.1	Bay.		<u> </u>								12 P. Hat 17 3
Soil (soil types, phases, and land types)	Slope	(or	orn pen- olli- ted)	Co (hy)	orn brid)	Wi	heat	ber	oy- ans ed)	Les- pe- deza hay	and	othy red- hay	clo	ed ver ay		falfa ay	Pota- toes	(relation	ture ative ting n nty)	Principal crops or use of land
		A	В	Λ	В	Λ	В	A	В	Λ	A	В	Α.	В	A	В	В	Λ	В	
Adlan alla lanna									Bu.	Tons										General crops (corn. wheat.
Adler silt loam	1	40	200		****	10	1	20				7,33	1500						90	soybeans, hay).
Alford silt loam, level phase	3-6						22		20							m n	150 150		100	Do.
Alford silt loam, level phase	0-3		mar.	-0		****	22		20 20			1.7				3.0	150		100 100	Do. Do.
Alford silt loam, eroded slope phase	6-10		0.0		1111		2.0					1.6							200	Do.
Alford silt loam, severely eroded slope phase	6-10		1			2434												70		Pasture.
Alford silt loam, severely eroded hill phase	10-14				2000								-							Do.
Algiers silt loam, colluvial phase	0-3	50				18		20 20					2.0						100	Corn, soybeans, hay.
Ayrshire silt loam (drained)	0-3	100	50		55	10		20	20										80	General crops.
Boehne silt loam	0-3	25	00	1			1	15											-	Corn, soybeans.
Boehne silt loam, gentle-slope phase	3-6	25						14										70		Do.
Ginat silt loam (drained)	0-3	18	2000			10				9 0	1.0						******			General crops.
Hosmer silt loam. Hosmer silt loam, level phase	3-6	35		-0.00		18 19		18	****		1.5					2.0	125 130	70		Do. Do.
Hosmer silt loam, eroded phase.	3-6	28				14		15	****	3 /5	1.5				*****		100	60	7	Do.
Hosmer silt loam, slope phase	6-10	30			1	15				7.0	1.4					2.0		200		Woods.
Hosmer silt loam, eroded slope phase	6-10	25				14		15	****		1.4					1.8			5	Wheat, soybeans, hay.
Hosmer silt loam, hill phase	10-14	++++											-				******			Woods. Wheat, lespedeza, pasture.
Hosmer silt loam, severely eroded slope phase.	6-10																			Idle.
Hosmer silt loam, severely eroded hill phase	10-14				****											-2-2-				Hay, wheat, pasture.
Huntington fine sandy loam	0-3	40						20							3.0			100		Corn, soybeans.
Huntington silt loam. Huntington silt loam, gentle-slope phase	0-3	50		55				25										100		Do.
Huntington silt loam, gentle-slope phase Huntington silty clay loam	3-6	50 35		55				25										100	****	Do. Do.
Huntington silty clay loam, gentle-slope phase.		35		40					****						3.0			100		Do. Do.
Huntington silty clay loam, slope phase	6-10	30												*****	3.0			90		Do.
Inglefield silt loam	0-3	35				12		18		1.1			1.5					80		General crops.
Iona silt loam. Iona silt loam, eroded gentle-slope phase	0-3		50				22					1.7		1.5			130		100	Do.
Iona silt loam, eroded gentle-slope phase	3-6	35	50			18	22	40-0		1.3	1.5	1.7		1.5		2.7	120	70	90	Do. Do.
Johnsburg silt loam. Johnsburg silt loam, eroded phase		33						20		1.3							120	60		Do.
Kevesport silt loam	0-3	30						17 22		1.1					- 12.			60		Do.

Carroll and Tippecanoe Counties First block diagrams in Indiana



poor; and VIII, very poor.

1960-1998

Modern Soil Surveys


Fayette and Union	1960
Scott	1962
Owen	1964
Fountain	1966
Madison	1967
Parke	1967
Pulaski	1968
Allen	1969
Perry	1969
Howard	1971
Sullivan	1971
Delaware	1972
Lake	1972
Spencer	1973
Clark and Floyd	1974
Daviess	1974
Elkhart	1974
Hendricks	1974
Shelby	1974
Vigo	1974
Boone	1975
Crawford	1975
Harrison	1975
Bartholomew	1976
Jennings	1976
Vanderburgh	1976
Noble	1977
St. Joseph	1977
Hamilton	1978
Hancock	1978
Marion	1978
Vermillion	1978
	-

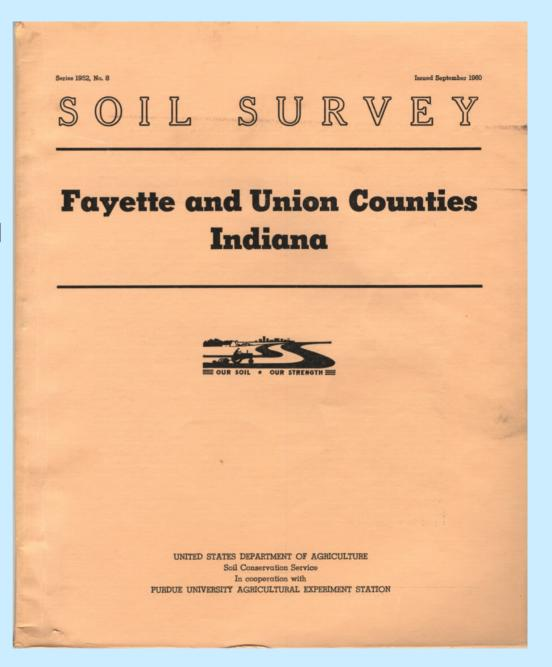
Johnson	1979
Miami	1979
Posey	1979
Warrick	1979
Clinton	1980
Dubois	1980
LaGrange	1980
Marshall	1980
Cass	1981
Dearborn and Ohio	1981
Knox	1981
Monroe	1981
Morgan	1981
Porter	1981
Putnam	1981
Steuben	1981
Clay	1982
DeKalb	1982
Huntington	1982
LaPorte	1982
Starke	1982
White	1982
Decatur	1983
Wabash	1983
Orange	1984
Jefferson	1985
Lawrence	1985
Ripley and parts of Jennings	1985
Adams	1986
Blackford and Jay	1986
Rush	1986
Fulton	1987

Henry	1987
Pike	1987
Randolph	1987
Switzerland	1987
Wayne	1987
Grant	1988
Greene	1988
Martin	1988
Washington	1988
Benton	1989
Franklin	1989
Gibson	1989
Kosciusko	1989
Montgomery	1989
Tipton	1989
Brown and part of Bartholomew	1990
Jackson	1990
Jasper	1990
Warren	1990
Whitley	1990
Carroll	1991
Wells	1992
Bartholomew	1992
Kosciusko	1992
Lake	1992
Parke	1992
Newton	1998
Tippecanoe	1998

1960 Fayette and Union Counties

First Indiana survey published with air photo base maps





Owen County

First engineering test data tables and wildlife section in Indiana

		TABLE 9.	-Engineeri	ng test data 1	for soil san	mples taken	fn
					Moisture	-density 1	T
Soil name and location	Parent material	SCS report No.	Depth	Horizon	Maximum dry	Optimum moisture	1
					density	moisture	
Princeton fine sandy loam: NE½NW½ sec. 27, T, 9 N., R. 4 W	Windblown deposits.	\$89 Ind-60- 59-4 59-6	Inches 12-36 44-72	B2	Lb.eu.ft. 121 112	Percent 11 13	
Robinson silt loam: SW, corner, sec. 35, T. 10 N., R. 3 W	Illinoian lacustrine deposits.	42-1 42, 4 42-6	0-20 20-40 42-70+	A B2m C1g	107 100 111	17 20 15	1
Tilsit silt loam: NE¼NE¼, sec. 16, T. 10 N., R. 4 W. (Modal profile).	Sandstone.	18-4 18-6 18-7	16-28 43-55 55-66	B21 B3m	102 106 116	21 18 15	
NE4NW34 sec. 32, T. 11 N., R. 4 W. (Weak pan).	Sandstone,	19-1 19-2 19-3	0-8 25-43 52-79	Ap B22m C1	103 109 120	19 18 13	200
SW¼NE¼ sec. 3, T. 11 N., R. 4 W. (Shallow).	Sandstone.	20-1 20-2 20-3	7-14 24-46 46-50	A2 B22m C1	107 106 119	18 20 12	1
Vigo silt loam; SW4SEM sec. 26, T. 10 N., R. 6 W. (Modal profile).	Illinoian till.	3-1 3-2 3-3 3-4	$\begin{array}{c} 0-23 \\ 23-42 \\ 50-144 \\ 144+ \end{array}$	A B2m D1 D2	109 105 114 125	15 18 16 10	7
NW4NE34 sec. 2, T. 11 N., R. 4 W. (Grades to Ava soils).	Illinoian till.	4-1 4-2 4-3	$\begin{array}{c} 3-12 \\ 26-38 \\ 52-114 \end{array}$	A2 B22m C1	99 102 116	20 20 12	
NE%SW% sec. 2, T. 9 N., R. 6 W. (Grades to Ava soils).	Illinoian till.	5-1 5-2 5-3	0-8 25-39 53-135	Ap B22m C1	108 110 113	16 17 16	
Zanesville silt loam: NW. corner, NW% sec. 6, T. 10 N., R. 4 W.	Loess over stratified sandstone, siltstone, and shale.	54-5 54-8 54-9	18-36 36-45 52-62	B2 and B2m_ B24m C1	102 100 107	20 21 17	
Zipp silty clay loam; SEl/SW/4 sec. 25, T. 9 N., R. 6 W	Glacial outwash.	56-1 56-3 56-4	0-25 25-45 45-100	A and Bg Bg2	93 101 110	23 18 17	

Commerce, Bureau of Public Roads, in accordance with standard

is for 0.1 inch penetration.

4 Mechanical analyses according to AASHO Designation T 88-57. Results by this procedure frequently may differ somewhat from results that

101.0	147.7		. 0	100	55	00	10	00	
91. 6 91. 3 109. 0	22. 7 18. 3 17. 3	3 2 6	2.1 4.8 .8			100	99 100 97	92 79 28	
onservat aterial is	e been ob ion Services analyzed	e (SC	S). In	n the	AASHO er meth	procedu od and	the va	fine	71.07

soil profiles, Owen County, Ind .- Continued

CBR test 1

20, 3 10, 5

CBR Swell

ided

 $\frac{22}{31}$

65

Unified 6

ML-CL.

ML-CL, CL, ML-CL,

ML-CL, CL, CL,

ML-CL.

CL.

CL.

Classification

A-4(8) ML-CL, A-7-6(15) CL, CL, CL,

AASHO 5

A-6(8)... A-6(11)...

A-4(8) CL, A-7-6(18) CL, A-6(8) CL,

A-7-6(14). CL, A-6(9).... CL,

A-6(12)---A-6(11)---

A-7-6(11). A-7-6(12). A-6(8)....

A-7-5(16) MH. A-7-6(19) CH. A-2-4(0) SM-SC.

ticity

OWEN COUNTY, INDIANA

Percentage smaller

than-

0.05 0.02 0.007 0.002

54 66 46

42

30 22 45 31

42 37 13 54 53 23

Mechanical analyses

No. 10 No. 40 No. (2.0 (0.42 200 0.05 0.02 mm.) mm.) (0.074 mm. mm.

85 95 71

97 99 72

80 65

27 12 24

Percentage passing sieve-

No. 4 No. 10 No. 40

100 81

100 98 99 94

100

92

100

mm.) mm.)

100

100

100

100

100

100 94

100

Commerce, Bureau of Public Roads, in accordance with standard procedures of the American Association of State Highway Officials (AASHO), except the CBR test.

Based on the Moisture-density Relations of Soils Using 5.5-lb. Rammer and 12-in. Drop, AASHO Designation T 99-57, Method C.

The soil sample is prepared according to AASHO Designation T 87-49. Water is added to bring the moisture content to within

AASDU Lesignation 1 server, attendo a, to whim at 1 points per cubic foot of maximum dry density, a surcharge of 35 pounds is added, and the specimen is soaked from top and bottom for 4 days. The penetration is performed at a rate of 0.05 inch per minute, while the 35-pound surcharge is on the specimen. The CBR value

including that coarser than 2 millimeters in diameter. In the SCS soil survey procedure, the fine material is analyzed by the pipette method and the material coarser than 2 millimeters in diameter is excluded from calculations of grain-size fractions. The mechanical analyses used in this table are not suitable for use in naming textural classes for soils.

⁴Based on Standard Specifications for Highway Materials and Methods of Sampling and Testing (Pt. 1, Ed S): The Classification of Soils and Soil-Aggregate Mixtures for Highway Construction Purposes, AASHO Designation M 145-49.
⁴Based on the Unified Soil Classification System, Tech. Memo, No. 3-357, v. 1, Waterways Expt. Sta., Corps of Engin., Mar. 1953.
¹Insufficient material for CBR test.

U.S. National **Cooperative Soil Survey** adopts 7th Approximation for U.S. soil survey activities

First Indiana survey published using 7th **Approximation**

> Parke County 1967

PARKE COUNTY, INDIANA

TABLE 12 - Soil series classified according to the new and the old systems of classification

Series		New classification			Old classification	n
Series -	Family	Subgroup	Suborder	Order	Great soil group	Order
lford llison armiesburg yrshire	Fine silty, mixed, mesic. Fine silty, mixed, mesic. Fine silty, mixed, mesic. Fine loamy, mixed, mesic.	Typic Normudalfs Cumulic Hapludolls Typic Hapludolls Aeric Ochraqualfs	Udalfs Udolls Udolls Aqualfs	Alfisols Mollisols Mollisols Alfisols	Gray-Brown Podzolie Alluvial	Zonal. Azonal. Azonal. Zonal.
onpas amden helsea	Fine silty, mixed, mesic. Fine silty, mixed, mesic. Sandy, siliceous, mesic.	Cumulie Haplaquolls Typic Normudalfs Alfic Normipsamments_	Aquolls Udalfs Psamments.	Mollisols Alfisols Entisols	Humic Gley Gray-Brown Podzolie Gray-Brown Podzolie (intergrading toward	Intrazonal. Zonal. Zonal.
incinnati	Fine silty, mixed, mesic.	Typic Fragiudalfs	Udalfs	Alfisols	Regosol). Red-Yellow Podzolic (intergrading toward Gray-Brown Podzolic).	Zonal.
el	Fine loamy, mixed, nonacid, mesic.	Aquie Cumulie Haplorthents.	Orthents	200000000000000000000000000000000000000	Alluvial	Azonal.
lston	Fine loamy, mixed, mesic.	Typic Argiudolls	Udolls	Mollisols	Brunizems	Zonal.
incastle	Fine silty, mixed, mesic.	Aeric Ochraqualfs	Aqualfs	Alfisols	Gray-Brown Podzolie (intergrading toward Low-Humic Gley). Gray-Brown Podzolie	Zonal.
0x	Fine loamy, mixed, mesic.	Typic Normudalfs	Udalfs		Gray-Brown Podzolie	Zonal.
enesee	Fine loamy, mixed,	Cumulic Haplorthents	Orthents	Entisols	Alluvial	Azonal.
ennepin	nonacid, mesic. Fine loamy, mixed, mesic.	Alfie Eutrochrepts	Ochrepts	Inceptisols	Regosol (intergrading toward Gray-Brown	Azonal.
lickory	Fine loamy, mixed, mesic.	Typic Normudults	Udults	Ultisols	Podzolic). Red-Yellow Podzolic (intergrading toward	Zonal.
Iuntsville va	Fine silty, mixed, mesic. Fine silty, mixed, mesic.	Cumulie Hapludolls Aeric Ochraqualfs	Udolls Aqualfs	Mollisols Alfisols	Gray-Brown Podzolie). Alluvial. Gray-Brown Podzolie (intergrading toward Low-Humic Gley).	Azonal. Zonal.
inwood Vegley	Fine loamy, siliceous, mesic.	Typic Normudults	Udults	Histosols Ultisols	Organic Red-Yellow Podzolic (intergrading toward Gray-Brown Podzolic).	Intrazonal Zonal.
ekley	Fine silty, mixed, mesic.	Typic Normudalfs	Udalfs	Alfisols	Gray-Brown Podzolie	Zonal.
urke	Fine silty, mixed, mexic.	Typic Normudults	Udults	Ultisols	Red-Yellow Podzolic (intergrading toward Gray-Brown Podzolic).	Zonal
	Fine loamy, siliceous, mesic.	Typic Normudalfs	Udalfs	Alfisols	Gray-Brown Podzolie	Zonal.
Ragsdale	Fine silty, mixed,	Typic Argiaquolls	Aquolls	Mollisols	Humic Gley	Intrazonal.
Reesville 2	mesic. Fine silty, mixed, mesic.	Aeric Ochraqualfs	Aqualfs	Alfisols	Gray-Brown Podzolie (intergrading toward	Zonal,
Rodman 3					Low-Humic Gley). Regosol (intergrading	Azonal.
Russell	Fine silty, mixed,	Typic Normudalfs	Udalfs	Alfisols	toward Brown Forest). Gray-Brown Podzolic	Zonal.
	mesic. Fine loamy, mixed, nonacid, mesic.	Aeric Cumulic Norma- quepts.	Aquepts	Inceptisols	Alluvial (intergrading toward Low-Humic Gley).	Azonal.
Sleeth	mesic.	Aeric Ochraqualfs	Aqualfs	Alfisols	Gley). Gray-Brown Podzolic (intergrading toward Low-Humic Gley).	Zonal.
Warsaw	Fine loamy, mixed,	Typic Argiudolls	Udolls	Mollisols	Brunizems	Zonal.
Westland	mesic. Fine loamy, mixed,	Typic Haplaquolls	Aquolls	Mollisols	Humic Gley	Intrazonal
WhitsonZipp	T21 1	Typic Albaqualfs Typic Normaquepts	Aqualfs Aquepts	Alfisols Inceptisols	Planosol Humic Gley	Intrazonal Intrazonal

89

Linwood soils have not been placed in a family, a subgroup, or a suborder.

Receville soils on the Illinoian till plain are dominantly Typic Ochraqualfs in a fine, mixed, mesic family that borders a fine silty, The Rodman soils are not classified in the higher categories, because the series likely will be redefined, and its new definition and

Allen County

First trees & shrubs for wildlife planting table in Indiana

Time A Shoul and around some plantings

Plant	Characteristics of plant	Suitable uses, by shrub suitability groups				
and the same		Group 1	Group 2	Gro	oup 3	Group 4
Arrowwood	Ultimate height of 10 to 12 feet; slow growing; shade tolerant.	Wildlife borders	Wildlife borders	- Andrews All		
Autumn olive	Ultimate height of 8 to 14 feet; shade tolerant.			Wildlife b		
Blackberry	Ultimate height of 4 to 6 feet; thorny; fruit producers.		Wildlife borders	Wildlife b	orders	
Blackhaw	Ultimate height of 15 to 20 feet; slow growing; shade tolerant.			Wildlife b areas at ponds.	round	Wildlife bor- ders; areas around ponds.
Cherry, Manchu	Ultimate height of 3 to 6 feet; shade tolerant; grows only where plant competition is slight.			Wildlife b	orders	Wildlife borders.
Coralberry	Ultimate height of 4 to 6 feet; shade tolerant; may spread into un- clipped and nontilled areas.	Wildlife borders; gullies and road cuts.	Wildlife borders; gullies and road cuts.	Wildlife gullies cuts.	Table 4 vines, and	itability groups gives information other ground cov
Crabapple, Siberian.	Ultimate height of 15 to 20 feet; shade tolerant.	Wildlife borders; areas around ponds.		Wildlife areas a ponds.	and to pr	o protect soils an covide food and o classification of
Cranberry, highbush.	Ultimate height of 6 to 12 feet; slow growing; shade tolerant. Ultimate height of 2 to 4	Shelterbelts and windbreaks; wild- life borders.	Shelterbelts and windbreaks; wild- life borders.	Shelterbe windbr life bor Wildlife	the "Guid	e to Mapping Un s land were not

Shrub suitability groups

Table 4 gives information about some of the shrubs, vines, and other ground cover that can be used to control erosion, to protect soils and farm buildings from wind, and to provide food and cover for wildlife. The shrub suitability classification of each individual soil is given in the "Guide to Mapping Units," Borrow pits, Gravel pits, and Made land were not placed in a shrub suitability group.

Many plantings serve more than one purpose. Those that help to control erosion in the steeper areas may also help to reduce the cost of mowing and other maintenance work. Shelterbelts and windbreaks to the north and west of farm buildings give year-round protection from wind, as well as adding to the attractiveness of the landscape. Highbush cranberry, multiflora rose, and Amur honeysuckle are useful for erosion control, for protection from wind, and for wildlife food and cover, and they also make good hedges.

1969 Allen County

First in Indiana, outdoor recreation potential by soil association



Figure 13.—Pond constructed in an area of Pewamo silty clay

Recreation '

Because of the wide variety and seasonal nature of recreational activities, many different areas can be used for these purposes. Allen County has many areas that have either natural ponds or good sites for pond construction (fig. 13). It also contains some areas that cannot be used profitably for crops, pasture, or timber but that can be developed for recreation. Among these are swampy and marshy areas, wooded areas that have short, steep slopes, and bottom lands that have been cut by stream channels. If managed for multiple use, such areas also provide food and cover for wildlife, protection against runoff, and storage for water. Primitive areas are potential nature laboratories that can be used for educational and scientific purposes.

Four areas that have potential for recreational development are recognized. The soils in these areas are suitable for recreational uses but not for farming. They are described briefly, and their potential uses are discussed in the

following paragraphs.

Area 1 is within the watersheds of Cedar Creek and the St. Joseph River. It includes both wooded bottom lands and rugged, severely eroded, wooded uplands within soil associations 1, 2, and 4. This area has potential as a wildlife sanctuary and, in its primitive state, as a nature laboratory that can be used for educational and scientific purposes. It can also be managed for watershed protection.

Area 2 is in the valleys of the Manmee River and the St. Marys River. It includes wooded bottom lands and steep, wooded streambanks in all soil associations except association 5. This area has potential as a wildlife sanctuary.

Area 3 is within the watershed of the Little River. It includes seriously eroded wooded uplands, rugged wooded terrain around headwaters, and wet areas and sandy ridges in the valleys, in soil associations 4, 5, and 7. It has potential as a wildlife sanctuary and, in its primitive state, as a nature laboratory that can be used for educational and scientific purposes. It can also be managed for watershed protection.

Area 4 is in the northwestern part of the county, in soil associations 3, 4, and 5. It is characterized by potholes, bogs, lakes, and ditches, and by seriously eroded uplands. This area has potential as a wildlife sanctuary and, in its primitive state, as a nature laboratory that can be used for educational and scientific purposes.

Howard County

First in Indiana, limitations for 6 common classes of outdoor recreation

			TABLE 9LIMITATIONS OF	SOILS FOR RECREATIONAL USES		
Soil series and map symbols	Intensive play areas	Picnic areas, parks, and extensive play areas	Bridle paths, nature trails, and hiking trails	Golf fairways	Cottages and service and utility buildings	Tent, camp, and trailer sites
Blount: BmA, BmB2	Moderate: seasonal high water table; compact and sticky when wet; slow to dry after rain.	ter table; compact and	Moderate: wet for short per- iods; muddy and slippery when wet; may need surfac- ing.	Moderate: seasonal high water table; compacts easily when wet; turf easily damaged.	Moderate to severe: seasonal high water table restricts sanitary systems.	Moderate; sites remain wet and soft for short periods; compacts easily; walks and roads need surfacing.
Brookston: Bs	Severe; seasonal high water table; occasional ponding; needs drainage; poor traf- ficability; sod easily damaged when wet; very sticky when wet.	Severe: seasonal high water table; occasional ponding; needs drainage; poor traf- ficability; sod easily damaged when wet; very sticky when wet.	Severe: wet for long periods; muddy and slippery when wet; needs surfacing and is difficult to maintain.	Severe: seasonal high water table; occasional ponding; needs drainage; poor traf- ficability; turf easily damaged when wet.	Severe: seasonal high water table and occasional ponding restricts sanitary systems; needs drainage; subject to frost heave.	Severe: seasonal high water table; cccasional ponding; needs drainage; sites remain wet for long periods; walks and roads need surfacing; very sticky when wet.
Carlisle: Ca	Very severe: seasonal high water table; needs drain- age; poor trafficability when wet; sod easily damaged; subject to soil blowing when dry.	Very severe: seasonal high water table; needs drain- age; poor trafficability when wet; sod easily dam- aged; subject to soil blowing when dry.	Very severe: seasonal high water table; poor traf- ficability; difficult to maintain.	Very severe: seasonal high water table; needs drainage; poor trafficability; turf easily damaged.	Very severe: seasonal high water table restricts sanitary systems; low shrink-swell; low bearing capacity; subject to soil blowing when dry.	Very severe: sites remain wet for long periods; poor trafficability; diffi- cult to maintain walks and roadways; subject to soil blowing when dry.
Crosby: CsA, CsB2, CyB2: (For properties of Miami soils in CyB2, refer to the Miami series.)	Moderate: seasonal high water table; compact and sticky when wet; slow to dry after rain.	Moderate: seasonal high water table; compact and sticky when wet; slow to dry after rain.	Moderate: wet for short per- iods; muddy and slippery when wet; may need surfac- ing.	Moderate: seasonal high water table; compacts easily when wet; turf easily damaged.	Moderate to severe: seasonal high water table restricts sanitary systems.	Moderate; sites remain wet and soft for short periods; compacts easily; walks and roads need surfacing.
Fincastle: Fc	Moderate: seasonal high water table; compact and sticky when wet; slow to dry after rain.	Moderate; seasonal high water table; compact and sticky when wet; slow to dry after rain.	Moderate: wet for short per- iods; muddy and slippery when wet; may need surfac- ing.	Moderate: seasonal high water table; compacts easily when wet; turf easily damaged.	Moderate to severe: seasonal high water table restricts sanitary systems.	Moderate: sites remain wet and soft for short periods; compacts easily; walks and roads need surfacing.
Fox: FoA, FoB2, FsC3.	Slight on 0 to 2 percent slopes; moderate on 2 to 6 percent slopes; severe on 6 to 12 percent slopes; erosive; compact and sticky when wet; extensive level- ing may expose the sand and gravel substratum.	Slight on 0 to 6 percent slopes; moderate on 6 to 12 percent slopes; erosive; compact and sticky when wet; extensive leveling may expose the sand and gravel substratum.	Moderate: 0 to 12 percent slopes; muddy and slippery when wet; erosive; may need surfacing; extensive leveling may expose the sand and gravel substra- tum.	Slight on 0 to 6 percent slopes; moderate on 6 to 12 percent slopes; erosive; extensive leveling may expose the sand and gravel substratum.	Slight on 0 to 6 percent slopes; moderate on 6 to 12 percent slopes; erosive; extensive level- ing may expose the sand and gravel substratum.	Slight on 0 to 6 percent slopes; moder- ate on 6 to 12 percent slopes; wet and soft after rain; walks and roads need surfacing; compacts easily; ex- tensive leveling may expose the sand and gravel substratum.
Genesee: Gh	Severe: occasional flooding; compacts easily when wet.	Moderate: occasional flooding during season of use.	Moderate: occasional flood- ing; muddy and slippery when wet; may need surfac- ing.	Moderate: occasional flooding; turf easily damaged when wet.	Severe: occasional flooding; fluc- tuating water table restricts sanitary systems; subject to frost heave; liquefies easily.	Severe: occasional flooding; wet for short periods; sites need protection.
Hennepin: HeE	Severe: erosive on slopes; compact and sticky when wet.	Severe: erosive; compact and sticky when wet.	Severe: muddy and slippery when wet; erosive; may need surfacing.	Severe: erosive	Severe: erosive	Severe: wet and soft after rain; walks and roads need surfacing; compacts easily when wet.
Kokomo: Kk, Ko 8	Severe: seasonal high water table; occasional ponding; needs drainage; poor traf- ficability; sod easily damaged when wet; very sticky when wet.	Severe: seasonal high water table; occasional ponding; needs drainage; poor traf- ficability; sod easily damaged when wet; very sticky when wet.	Severe: wet for long periods; muddy and slippery when wet; needs surfacing and is difficult to maintain.	Severe: seasonal high water table; occasional ponding; needs drainage; poor traf- ficability; turf easily damaged when wet.	Severe: high water table; restricts sanitary systems; occasional pond- ing; needs drainage; subject to frost heave.	Severe: seasonal high water table; occasional ponding; needs drainage; sites remain wet for long periods; walks and roads need surfacing; very sticky when wet.

1972 Lake County

First in Indiana. Chapter on town and country planning for homes, industrial developments, highways, schools, parks, foundations for low buildings and septic tank disposal fields.

- Bearing capacity
- Percolation rate
- Slope
- Seasonal high water table

70 soil survey

Town and Country Planning 5

This section provides information about soil limitations that affect the selection of soils for town and country planning. This information will help planners in evaluating the suitability of soils as sites for homes, industrial developments, schools, and parks. The soils are rated according to limitations caused by bearing capacity, percolation rate, slope, and wetness resulting from a seasonal high water table. The ratings in table 6 express the degree of limitation as "slight," "moderate," or "severe."

Bearing capacity is the ability of a soil to adequately support structures. The ratings in table 6 specifically apply to the limitations of soils in the county if used to support foundations of buildings up to three stories high. These ratings are estimates based on the data given in table 4 for the engineering properties of the soils. No specific value should be assigned to the rating.

Percolation rate is a measurement of the movement of water through the soil profile and is expressed in minutes per inch of soil. The ratings of limitations caused by percolation rate given in table 6 are based on measurement in actual tests on some of the soils in Lake County and on interpolation of tests on similar soils that do not

Table 6.—Degree of limitation for town and country planning

[No evaluation is given for Borrow pits, Clay pits, Urban land, and Oakville-Tawas complex, 0 to 6 percent slopes, because the properties of these mapping units are so variable. Absence of a rating for a property indicates that the property is too variable for a rating of these mapping units are so variable.

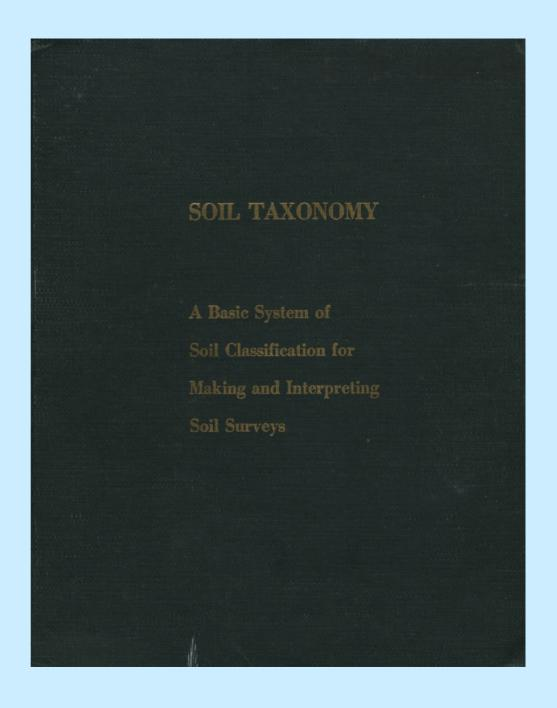
Soil series and map series	Bearing capacity	Percolation rate	Slope	Seasonal high wate table
Alida: Ad,Al	Moderate	Moderate	Slight	Moderate.
Blount: BIA	Moderate	Severe	Slight	
Bono: Bn	Moderate	Severe	Slight	Moderate.
Brady: Br	Moderate			Severe,
Brems: BsB		Slight	Slight	Moderate_
Joulistes C.	Slight	Slight	Slight	Moderate.
Zarlisle: Ca	Severe	Slight	Slight	Severe.
Darroch: Da	Moderate	Moderate	Slight	Moderate.
Del Ray: De, Dl	Moderate	Severe	Slight	Moderate.
Door loam: DoA, DoB, DrB	Moderate	Moderate	Slight	Slight.
Oune land: Du	Moderate	Slight	Severe	Slight.
Clliott: El	Moderate	Severe	Slight.	
ilford: Gd, Gf, Gm	Moderate		Slight	
ake beaches: Lb	Moderate	Slight		Severe.
inwood: Lm	0		Slight	
ydiek: LyA, LyB.	Severe	Moderate	Slight	Severe.
Forthern Ad DO	Moderate	Moderate	Slight	Slight.
Markham: MaB2	Moderate	Severe	Slight	Slight.
Marl beds: Mb	Severe	Severe	Slight	Severe.
Aarsh: Mh			Slight	Severe.
Maumee: Mm, Mn	Moderate	Slight	Slight	Severe.
Milford:		conguerrant	ougu	severe.
Mo, Mr, Ms	Moderate	Severe	Slight	
Mt		Severe		Severe.
Morley:			Slight	Severe.
	CONTROL CONTROL	Salarana and a salara		
MuB, MyB3	Moderate	Severe	Slight	Slight.
MuC2, MvC3	Moderate	Severe	Moderate	Slight.
MuD2, MuE, MvE3	Moderate	Severe	Severe	Slight.
Dakville: OaE	Slight	Slight	Severe	Slight.
Oshtemo:			Device-	Cugu.
OsA, OsB	Moderate	Slight	Slight	Slight.
OsC	Moderate	Slight		
ewamo: Pc, Pe	Moderate	Sugnt	Moderate	Slight.
Plainfield:	Moderate	Severe	Slight	Severe.
PIB	District Control	Part of the same o		
	Slight	Slight	Slight	Slight.
PIC	Slight	Slight	Moderate	Slight.
Rensselaer: Re, Rn, Rr, Rs	Moderate	Moderate	Slight	Severe.
parta:				
SpB	Slight	Slight	Slight	Slight.
SrB	Moderate	Moderate	Slight	
awas: Ta	Severe	Slight	Slight	Slight.
racy: TcA, TcB, TcC, TrB	Moderate			Severe.
yner: TyB		Moderate	Slight	Slight.
Vallkill: Wa	Slight	Slight	Slight	Slight.
	Severe	Slight	Slight	Severe.
Vatseka:	Severe	Severe	Slight	Severe.
Wk	Moderate	Slight	Slight	Madanat
WI	Moderate	Moderate		Moderate.
Vauseon: Wo	Moderate		Slight	Moderate.
Vhitaker: Wt		Moderate	Slight	Severe.
incomes, its	Moderate	Moderate	Slight	Moderate.

⁶ Kenneth A. Wenner, county extension agent in soils, Purdue University, assisted in the writing of this section.

Soil Taxonomy
A Basic System of Soil
Classification for Making
and Interpreting Soil
Surveys

First Indiana reference to Soil Taxonomy

Vermillion County **September 1978**



December 2, 1986

Indiana Accelerated Soil Survey Program completed

Indiana soil survey completed

Completion of Indiana's accelerated soil survey program was commemorated last week at Purdue University's Stewart Center as a part of the 44th annual conference of Indiana Soil and Water Conservation Districts.

The observance marked the completion of soil surveys for all of Indiana's 92 counties. Indiana is the first major agricultural state to accomplish this task for every county.

On hand to participate in the celebration and to speak to the conferees were Wilson Scaling, chief of the USDA's Soil Conservation Service and Indiana Lt. Gov. John Mutz, who also serves as the state's commissioner of agriculture.

Scaling praised the state's accomplishment and reviewed the federal government's role in the soil survey program. He said that the coordinated effort at local, state and federal levels was a major factor in the program's success.

Mutz paid tribute to the efforts of soil and water conservation district supervisors in obtaining local funding for soil surveys and for promoting their use at the county level. He also noted that the 12-year program was completed for \$3 million less than the amount projected in 1974.

Mutz said that the soil surveys will be very useful to Indiana's agricultural industry. Through effective use of soil resources in planning, locating and constructing of new residential commercial and industrial development, these surveys can enhance economic growth statewide.

Joe Rund, a Tippecanoe County farmer; John Bonsett, director of Environmental Health for Johnson County; and James Hawley, director of the Tippecanoe County Area Plan Commission, each discussed their use of soil survey information in carrying out their jobs.

Many of the more than 100 soil

scientists who worked on the project were present, and each received a certificate signed by Mutz.

At the conclusion of the ceremony, special plaques were presented to representatives of the four major partners in the soil survey program. The plaques contained a soil probe filled with a soil core representing the final acre of soil surveyed. Recipients were Lt. Gov. Mutz, for the citizens of Indiana; Robert Eddleman, state conservationist, for the USDA Soil Conservation Service; Earl Blank, as president of the Indiana Association of Soil and Water Conservation Districts; and

Donald Frazmeier, professor of agronomy, for Purdue University.

The State Legislature first appropriated money for the Accelerated Soil-Survey Program in 1974, and state-employed scientists were, hired to speed the work. By 1980, 31 Department of Natural Resource soil scientists and 26 Soil Conservation Service soil scientists were working on the project. At this time, Purdue researchers also started a program to computerize the surveys.

In the past 12 years, DNR soil scientists have mapped in 49 of the state's 92 counties. During this period, about 12 million of Indiana's 22.5 million acres were surveyed.

Soil scientists classify soils on the basis of their characteristics in much the same manner as insects and plants are classified.

In a typical Indiana county soil survey, there may be between 20 and 100 mapping units on the legend. The state has more than 350 different soil types which have been mapped.


A completed county soil survey is in the form of a booklet and contains a set of soil maps. The maps consist of aerial photos and overlays of soil lines and symbols. Symbols note soil types and various cultural symbols, such as roads, streams and towns.

Published soil surveys are currently available for 67 Indiana counties, and 23 counties are in the process of having their surveys published.

"The Lafayette Leader"
December 11, 1986

1992 Wells County

First survey in Indiana with color cover photograph



1998 **Tippecanoe County**


First soil survey in Indiana published on CD-ROM Soils Explorer



USDA Soils Explorer for Tippecanoe Coun **Tippecanoe County, Indiana**

United States Department of Agriculture

Natural Resources Conservation Service



CD-ROM includes SSURGO-certified data

92 counties in Indiana		
Times published	Counties	
1	24	
2	58	
3	10	

1998 Marion County
First Indiana digital soils data
(digitized in Fort Worth but never SSURGO certified)

6/1/1998 Wayne County
First Indiana SSURGO certified digital soils data

7/9/1998 Scott County

First Indiana updated soil survey with SSURGO certified digital soils data

County	Published
Elkhart	2002
Fountain	2003
Pulaski	2003
Delaware	2004
Owen	2004
Bartholomew	2004

Update Soil Surveys

County	Published
Boone	2004
St. Joseph	2004
Perry	2005
Scott	2006
Clark	2007
Floyd	2007

"...I cannot conceive of the time when knowledge of soils will be complete. Our expectation is that our successors will build on what has been done, as we are building on the work of our predecessors."

R.S. Smith, Director of the Illinois Soil Survey, 1928

Pre 1959 Soil Scientists

1 10 1000	
Soil Scientist	Early Surveys
Adams, H. R.	Putnam
Adams, J. E.	Dubois, Lawrence
Allison, L. E.	Morgan, St. Joseph
Bacon, S. R.	Blackford
Baldwin, Mark	Adams, Decatur
Barnes, F. E.	Randolph, Wayne
Barnes, T. E.	Bartholomew, Carroll, Franklin, Fulton, Johnson, Martin, Morgan, Newton, Tippecanoe
Barrett, Wendell	Lake, Porter, Starke
Bell, A. P.	Carroll, Fulton, Johnson, Morgan, Newton, St. Joseph
Bennett, Frank	Marshall
Beyer, H. R.	Kosciusko
Boatman, W. J.	Jennings, Randolph
Brill, J. Bayard	Adams, Benton
Brune, G. M.	Franklin
Buckannan, W. H.	Jennings, Randolph, Vermillion
Burke, Richard Thomas Avon	Dubois, Madison
Bushnell, T. M.	Adams, Clay, Dubois, Gibson, Jennings, Knox, Lake, Lawrence, Monroe, Newton, Ohio & Switzerland, Pike, Porter, Starke, Steuben, Wayne, White
Combs, John E.	Noble
Ellis, Robert W.	Clark Floyd and Harrison

Soil Scientist	Early Surveys
Ely, Charles W.	Marshall
Envision, T. E.	Johnson, Morgan
Erni, C. P.	White
Finley, R. R.	Jennings, Knox
Fitzpatrick, E. G.	Knox, Pike
Fowler, Earl D.	Kosciusko, Monroe, Putnam, Wayne
Geib, W. J.	Marion
Grimes, E. J.	Delaware, Hamilton, Starke, Tipton, Warren
Hendrickson, B. N.	Ohio and Switzerland
Hertenstein, Earl	Grant
Hessler, R. S.	Elkhart, Hamilton
Higbee, Howard Wm.	Washington
Hurst, Lewis A.	Delaware, Grant, Hamilton, Tipton
Jabine, Thomas	Adams
James, J. S.	Jennings, Knox, Vermillion
Jones, Grove B.	Adams, Allen, Benton, Clay, Elkhart, Montgomery
Jones, S. C.	Adams, Decatur
Krantz, B. A.	St. Joseph, Tippecanoe
Kunkel, D. R.	Cass, Jennings, Knox, Miami, Ohio & Switzerland, Pike, Rush
Leighty, Ralph G.	Brown, Martin
Leighty, W. J.	Cass, LaPorte
Magnum, A. W.	Booneville Area, Scott
Manifold, C. B.	Clay

Pre 1959 Soil Scientists (cont'd)

Soil Scientist	Early Surveys
Mann, Charles J.	Greene
Marean, Herbert W.	Posey
Middleton, Philip	Grant
Miller, John T.	Pike, Washington
Myers, Sutton	Bartholomew, Brown, Carroll, Fulton, Johnson, Martin, Morgan, Newton, Noble, St. Joseph, Vanderburgh
Neill, N. P.	Booneville Area, Newton, Scott, Tippecanoe
Orahood, C. H.	Montgomery
Peacock, R. H.	Clinton
Pylerm, R. P.	Clay
Quinn, E. J.	Boone, Hendricks
Robinson, Glen H.	Newton, Noble
Rogers, O. C.	Bartholomew, Brown, Franklin, Fulton, Newton, Noble
Rose, C. M.	Clinton
Ruhlen, La Mott	Madison
Schroeder, Frank C.	Marion
Sears, O. H.	Decatur
Shearn, A. E.	LaPorte
Simmons, C. S.	Dubois, Hancock, Rush
Slipher, J. A.	Decatur
Smith, L. R.	Cass, Steuben
Stevens, E. H.	Warren

Soil Scientist	Early Surveys
Tharp, W. E.	Blackford, Boone, Clinton, Gibson, Grant, Greene, Hancock, Hendricks, Kosciusko, Lawrence, Miami, Newton, Steuben, Tippecanoe, Wells
Thorp, James	Knox, Wayne
Troth, L. S.	Kosciusko
Ulrich, H. P.	Bartholomew, Brown, Carroll, Dubois, Jennings, Johnson, Knox, LaPorte, Martin, Morgan, Ohio & Switzerland, Pike, Rush, St. Joseph, Steuben, Tippecanoe
Van Duyne, Cornelius	Allen
Veale, P. T.	Johnson, Morgan, Newton, Noble, St. Joseph
Vessel, A. J.	Franklin, Vanderburgh
Wade, J. G.	Carroll, Tippecanoe, Vanderburgh
Waggoner, M. E.	Jennings, Randolph, Washington
Watkins, W. I.	Grant
Wiancko, A. T.	Bartholomew, Brown, Cass, Jennings, Washington
Wiley, W. E.	Wells
Young, H. G.	Hamilton

1959-1998 Soil Scientists - 1	Modern Soil Surveys
Alfred, S. D.	Fayette & Union, Parke
Anderson, J. U.	Allen
Anderson, Noel P.	Blackford and Jay, Randolph, Ripley & parts of Jennings, Wells, Whitley
Barnes, James R.	Benton, Newton, Starke, Warren
Barnes, T. E.	Allen, Fayette & Union, Parke
Bass, T. C.	Madison
Bauer, Thomas J.	Porter
Bell, A. P.	Parke
Bell, R.	Pulaski
Benton, Jr., Hezekiah	Hendricks, LaGrange, Marshall, St. Joseph
Bernard, John R.	Dubois
Bernard, John R.	Hamilton
Bernard, John R.	St. Joseph
Biberdorf, Gregory L.	Benton
Binnie, R.	Madison
Blank, James R.	Blackford & Jay, Morgan, Wayne, White
Boulding, J. Russell	Orange
Braun, Randy J.	Carroll, Grant, Tippecanoe
Brock, Rex A.	Hamilton, Kosciusko, LaPorte, Marion, Miami, Noble, Porter, Rush
Brownfield, Shelby H.	Bartholomew, Jennings, Johnson, Owen, Shelby, Steuben
Bryant, Ray B.	Montgomery
Buckelew, Hal C.	Shelby
Carmony, P.	Madison
Combs, John	Parke
Couch, William E.	Perry

1959-1998 Soil Scientists - 2	Modern Soil Surveys
Coulter, Jack W.	Dubois
Crafton, Curtis R.	Gibson, Pike
Cranor, Donald A.	Perry
Crooke, John D.	Marion, Porter
Dalton, Michael	Rush, Tipton
Deal, Jack M.	Fountain, Howard, Miami, St. Joseph
Dinaker, Robert C.	Porter
Donaldson, Daniel A.	Clark and Floyd, Harrison
Douglas, Walter W.	Cass
Eastman, Mark A.	Jackson, Lawrence
Ebinger, Michael H.	Tippecanoe
Edmonds, N. F.	Spencer
Edmonds, P.	Pulaski
Evans, Christine J.	Blackford and Jay
Farmer, Denver L.	Adams, Noble, Steuben
Fields, Robert	Owen
Fink, Brian L.	Clinton
Fischer, Susan E.	DeKalb
Forston, Dave	Jackson
Froedge, Ronald D.	Scott
Froehle, Charles E.	Clinton, Hamilton, Kosciusko, Morgan
Furr, Jr., G. Franklin	Bartholomew, Fulton, LaPorte, Newton, Porter
Gilbert, Richard H.	Bartholomew, Marion
Grunewald, Armin R.	Allen, Madison, Scott
Guernsey, Carl W.	Fountain, Vigo

1959-1998 Soil Scientists - 3	Modern Soil Surveys
Gundrum, Gary R.	Randolph
Guthrie, Robert S.	Orange
Hamilton, Gary	Jefferson
Harkenrider, Dan	Ripley and parts of Jennings
Hartman, Peter R.	Blackford and Jay
Heltsley, Jerry W.	Benton, Marshall, Starke
Henderson, Gregory L.	Decatur, Franklin, Ripley & parts of Jennings
Hill, S. Joshua	Greene
Hillis, John H.	Henry, LaGrange, Noble, Steuben, Warren
Hosteter, William D.	Clinton, Crawford, Hamilton, Harrison, Jennings, Montgomery
Houghtby, Bruce J.	Randolph
Howell, I. David	Bartholomew
Huber, Larry P.	LaPorte
Hudson, Gary L.	Dubois, Orange
Huffman, Kelso K.	Delaware, Fountain, Hamilton, Hancock, Pulaski
Hunt, Thomas C.	Jasper, Marshall
Hutchinson, N.	Madison
Jensen, Earnest L.	Carroll, DeKalb, Grant, Huntington, Steuben, Tippecanoe
Jones, Robert C.	Gibson, Henry, Wabash
Jones, Timothy S.	Jackson
Kelley, Leo A.	Clay, Daviess, Knox, Pike, Sullivan, Vanderburgh, Vigo, Warrick
Kempf, Phillip A.	Lawrence, Monroe
Kimball, Mary R.	Rush
Kimmell, Mary R.	Blackford and Jay
Kirkham, Wendall C.	Clark and Floyd, Madison

1959-1998 Soil Scientists - 4	Modern Soil Surveys
Kirschner, Frank R.	Allen, Elkhart, LaGrange, Noble, Steuben
Klika, Roxann C.	Henry, Warren, Wells
Kluess, Steven K.	Morgan, Blackford & Jay, White
Kolesar, Roger A.	Jefferson
Kronenberger, R.	Madison
Kyler, R.	Madison
Landrum, Richard W.	Wabash
Langer, Eric R.	Greene, Wabash, Whitley
Langlois, Jr., Karl H.	Boone, White
Latowski, Carol J.	Randolph
Lefforge, David K.	DeKalb, Greene, Wabash, Wells, Whitley
Lehman, Samuel	Elkhart, Owen
LeMasters, Gary S.	Henry
Lockridge, Earl D.	Huntington
MacDonald, R. Jeffery	Jackson
McCarter, Jr., Paul	Benton, Clay, Crawford, Delaware, Elkhart, Greene, LaGrange, Noble, Warren
McClain, Mark S.	Blackford & Jay, Brown & part of Bartholomew, Tippecanoe, Washington
McElrath, Jr., George	Benton, Greene, Knox, Martin, Montgomery, Putnam, Warrick
McGhee, Lawrence E.	Benton, Warren
McWilliams, Kendall M.	Gibson, Pike, Posey, Ripley & parts of Jennings, Tippecanoe
Meland, John R.	Wayne
Meyer, Virginia A.	Adams
Miles, Randall J.	Clinton
Modesitt, Robert E.	Harrison, Perry
Montgomery, Dallas D.	Clark and Floyd, Scott

1959-1998 Soil Scientists - 5	Modern Soil Surveys
Montgomery, Robert H.	Lake, LaPorte, Porter, Vigo
Moriarity, William J.	Madison, Perry
Murdock, Stanley H.	Daviess
Nagel, Byron G.	Benton, Dearborn and Ohio, Jackson, Newton, Warren
Neely, Travis	Clay, Henry, Knox, Putnam, Randolph, Tipton, Vermillion, Wells
Neyhouse, Steven W.	Pike, Putnam
Nickell, Allan K.	Clark & Floyd, Dearborn & Ohio, Jefferson, Jennings, Switzerland
Noble, Richard A.	Lawrence
Norton, Darrell L.	Clinton
Osterholtz, Larry C.	Jasper, Newton, Tippecanoe, White
Pearson, Ronald E.	Randolph
Persinger, Ival D.	Lake, St. Joseph
Peterson, Bruce K.	Marshall
Pilgrim, Sidney	Lake
Pirtle, Bobby L.	Blackford & Jay, Hancock, Henry, Marshall, St. Joseph
Plank, Mark S.	Benton, Warren, Wayne
Post, D. F.	Allen, Pulaski
Preston, C.	Pulaski
Preston, George	Lake
Rich, K. Susan	Grant
Rivera, Arturo	Harrison, Jennings, Vigo
Robards, Mac H.	Putnam, Vermillion, Washington, Wells
Robbins, Jr., John M.	Harrison, Hendricks, Perry, Putnam, Shelby, Vermillion
Robinson, Glen H.	Parke
Ruesch, Donald R.	Hancock, Hendricks, Wabash, Wells, Whitley

1959-1998 Soil Scientists - 6	Modern Soil Surveys
Sanders, Frank W.	Madison, Owen, Parke
Schermerhorn, Edward J.	Madison
Schumacher, William K.	Fulton, Wabash
Shadis, David	Ripley & parts of Jennings
Shipman, Daniel A.	Porter
Shively, Jerold L.	Decatur, Franklin, Newton, Shelby, Spencer, Vanderburgh, Warren, Warrick
Smallwood, Benjamin F.	Jasper, LaPorte, Marshall, Porter
Smith, James R.	Sullivan
Sobecki, Terrence M.	Randolph
Staley, Larry R.	Kosciusko, Miami, Wells
Stephenson, Terry L.	Morgan, Putnam, Ripley & parts of Jennings, Switzerland
Strenger, Steven H.	Cass
Strimbu, Robert T.	Jasper
Struben, Gary R.	Gibson, Jackson, Jefferson, Newton, Pike, Warren
Sturm, Ralph H.	Boone, Daviess, Fountain, Johnson, Marion, Morgan, Sullivan
Tanaka, Gordon K.	Delaware
Tardy, Steven W.	Grant, Huntington
Taylor, Edwin A.	Carroll, Tippecanoe
Thomas, Jerry A.	Jasper, LaPorte, Lawrence, Monroe, Newton, Porter, St. Joseph
Tuszynski, David A.	Cass, Martin, Newton
Ulrich, H. P.	Allen, Fayette & Union, Parke
Veale, P. T.	Parke
Villars, Thomas R.	Franklin, Jefferson
Voss, Earl E.	Hendricks, Johnson, Scott, Spencer, Vigo
Wade, Steven L.	Clinton, Washington

1959-1998 Soil Scientists - 7	Modern Soil Surveys
Walker, Carl F.	Grant, Huntington, Wabash
Weikert, G. Dean	Crawford
Weilbaker, James	Lake
Williamson, Herbert F.	Spencer, Sullivan
Wingard, Jr., Robert C.	Brown & part of Bartholomew, Clark & Floyd, Crawford, Dubois, Jackson, Lawrence, Monroe, Orange, Tippecanoe
Wolf, Douglas R.	Clinton, Montgomery, Tippecanoe
Zachary, Alvin L.	Allen, Fayette & Union, Lake, Parke, Pulaski
Ziegler, Thomas R.	Adams, Brown & part of Bartholomew, Dearborn & Ohio, Tippecanoe

Soil Scientists 1987-2007

Soil Scientist	Update Soil Surveys
Bott, Wade D.	Pulaski
Brock, Rex A.	Elkhart, Pulaski, St. Joseph
Chowdhery, Asghar A.	Elkhart
Clark, Bennie	Fountain
Donaldson, Daniel A.	Floyd
Furr, Jr., G. Franklin	Elkhart, Pulaski
Gehring, David A.	St. Joseph
Haley, Scot A.	Bartholomew, Boone, Delaware, Fountain
Hudson, Gary L.	Pulaski
Jenkinson, Byron	Pulaski
Kirkham, Wendall C.	Floyd
Marshall, Dena L.	Bartholomew, Clark, Delaware, Fountain
McBurnett, Shane L.	Delaware, Elkhart, Pulaski, St. Joseph
McCarter, Jr., Paul	Owen
McElrath, Jr., George	Bartholomew, Clark
McWilliams, Kendall M.	Perry
Montgomery, Dallas D.	Floyd
Nagel, Byron G.	Clark, Floyd, Owen, Perry, Scott
Neely, Travis	Delaware
Neilson, Richard W.	St. Joseph
Neyhouse, Steven W.	Bartholomew, Clark , Floyd, Fountain, Perry
Nickell, Allan K.	Clark, Floyd, Perry, Scott

Soil Scientist	Update Soil Surveys
Patterson, Neil T.	Delaware, Elkhart, Owen
Ross, Stephen S.	Elkhart
Ruesch, Donald R.	Delaware
Shively, Jerold L.	Bartholomew, Boone, Elkhart, Fountain, Owen
Stephens, Norm	Bartholomew, Boone
Struben, Gary R.	Delaware
Wigginton, Mike	Bartholomew, Boone, Fountain
Wingard, Jr., Robert C.	Floyd, Perry
Ziegler, Thomas R.	Elkhart

MLRA Soil Scientists (1/2007)	
Bender, Justin	
Chase, Patrick	
Helt, Genny	
Holmes, Kamara	
Marshall, Dena	
McBurnett, Shane	
Neyhouse, Steven W.	
Norwood, Kevin	
Stephens, Norm	