





For further information pertaining to ship recruitment please contact:

Gustavo Jorge Goni (Gustavo.Goni@noaa.gov)

For further information regarding each of the specific programs please contact:


Drifter Program	Rick Lumpkin	Rick.Lumpkin@noaa.gov
Argo Program	Claudia Schmid	Claudia.Schmid@noaa.gov
Thermosalinographs	Gustavo Goni	Gustavo.Goni@noaa.gov
Low Density XBTs	Gustavo Goni	Gustavo.Goni@noaa.gov
High Density XBTs	Molly Baringer	Molly.Baringer@noaa.gov
SEAS Program	Gustavo Goni	Gustavo.Goni@noaa.gov

For more information on the World Meteorological Organization's Ship Of Opportunity Program please refer to: http://www.jcommops.org/soopip/

National Oceanic and Atmospheric Administration Atlantic Oceanographic and Meteorological Laboratory Physical Oceanography Division 4301 Rickenbacker Causeway Miami, FL 33149 (305) 361-4340 National Oceanic and Atmospheric Administration Atlantic Oceanographic and Meteorological Laboratory Miami, Florida, USA.



The Ship Of Opportunity Program



http://www.aoml.noaa.gov/phod/goos





THE SHIP OF OPPORTUNITY PROGRAM

Ships at sea require up-to-date and accurate information, often in the form of forecasts describing marine weather, sea state, ice cover, and surface currents for safe and efficient operations. Surface marine weather and subsurface oceanographic observations collected by commercial mariners have long aided the National

Oceanographic and Atmospheric Administration's (NOAA) National Weather Service to produce forecasts of this vital information.



This partnership between NOAA

and the maritime industry has endured for more than 50 years. NOAA's efforts are a key component of the global Ship Of Opportunity Program administered by the United Nation's World Meteorological Organization (WMO) and the International Oceanographic Commission to collect marine observations.

The National Oceanic and Atmospheric Administration's Atlantic Oceanographic Laboratory (NOAA/AOML) manages this program. AOML continuously recruits ships to assist scientists in collecting oceanographic data from all world oceans. Once a vessel has been

recruited it is equipped with the instrumentation required for each cruise at no charge to the vessel or vessel owners. Some of the data collection operations are very simple, quick, and are easily

performed by the crew of the ship. Other operations are labor intensive and require an AOML scientific technician on board the ship.

There are currently about 400 ships aiding NOAA in the collection of meteorological observation and more than 50 ships dedicated to collecting oceanographic data. This brochure describes the different ways that ships can volunteer to participate in the Ship Of Opportunity Program.

PARTICIPATION

NOAA is constantly seeking new ships to aid in this program. We appreciate continued participation and would welcome participants in any of the elements mentioned in this brochure.

The following are just some of the more than 50 ships that are currently participating in the Ship Of Opportunity Program collecting oceanographic data:

Horizon Navigator Laurence M. Gould **Barcelona Express** Lykes Challenger Cap Van Diemen **Nvsted Maersk** MSC Didem Hansa Flensburg Rome Express **Ever Gaining** Norfolk Express Nathaniel B. Palmer Hansa Rendsburg Oleander Safmarine Ngami Cap Van Diemen **Horizon Tiger** S.F. Sederberg M/V Explorer **Explorer of the Seas** Cap Matatula **Horizon Hawk** The Bermuda Container Line Polvnesia

We would especially like to thank the following companies for allowing us the use of their vessels:

Hapag-Lloyd Horizon Lines, LLC Safmarine / Maersk Line Royal Caribbean Cruise Line Semester At Sea Program Polynesia Lines Maersk Sea Land Alpha Shipping P&O Nedllyod Rickmers Reederei Leonhardt & Bloomberg

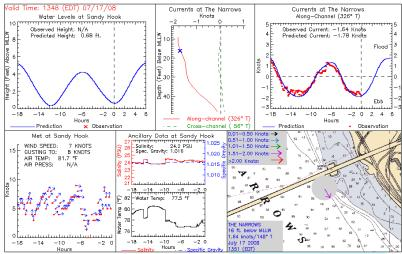


Hapag-Lloyd's Norlfolk Express. This cargo ship deploys XBT in high-density mode.

PORTS AND COASTAL NAVIGATION

The Center for Operational Oceanographic Products and Services (CO-OPS) provides accurate close-to-real-time forecasts/nowcasts of tides, operational water levels, salinity, astronomical data, benchmarks, currents and predictions for U.S. coastal regions and ports.

The Physical Oceanographic Real-Time System (PORTS®) integrates real-time environmental observations including those provided by ships of the SOOP, forecasts, and other geospatial information, available via web-based graphical interface or voice data response system.



Example of a PORTS summary of the Narrows, NewYork / New Jersey Harbor

Real-time PORTS® information: http://tidesandcurrents.noaa.gov/ports 1-866-21-PORTS (1-866-217-6787)

National Ocean Service http://www.nws.noaa.gov/

Center for Operationalceanographic Products and Services http://tidesandcurrents.noaa.gov/

AMVER/SEAS AND SEARCH AND RESCUE

http://seas.amverseas.noaa.gov/seas/

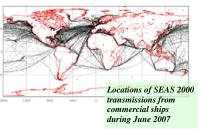
NOAA's primary means of coordinating and transmitting meteorological and oceanographic data through the ships of the SOOP is using the AMVER/SEAS software. During June 2007 more than 200,000 of these observations were collected and transmitted.

Read the AMVER bulletin at: www.amver.com



Crew of the M/V Cape Nelson and survivors from the fishing vessel Abound that sank 625 miles off the coast of San Francisco





Although the AMVER/SEAS software was originally developed for transmission of oceanographic and meteorological observations it has now evolved to include a safety at sea module. NOAA and the United States Coast Guard now cooperate allowing SEAS to transmit the Automated Mutual-Assistance Vessel Rescue system (AMVER) reports. The AMVER system allows ships to report their intended voyage track so that in the event of an emergency all available resources may be focused on aiding ships in distress. Both of these systems are intended to facilitate ship traffic on the high seas. All transmission costs are paid by NOAA.

More than 400 ships participate in the AMVER Program

Observations collected by the ship crew LOW-DENSITY AND FREQUENTLY REPEATED EXPENDABLE BATHYTHERMOGRAPH PROGRAM

http://www.aoml.noaa.gov/phod/xbt.php

XBT probe

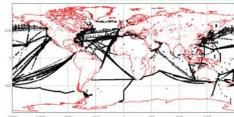


An eXpendable BathyThermograph (XBT) is a temperature probe that is launched from the bridge wing of a ship using a hand launcher. AOML operates a global XBT program that utilizes approximately 50 ships of the SOOP to monitor the upper ocean thermal structure along several transects in all ocean basins. The probes are launched by ship personnel 4 to 6 times per day. The data are logged to a computer provided by AOML, where it is processed and formatted for satellite transmission in real-time through the Global Telecommunications System (GTS). The data are then used by national and international organizations, universities and government laboratories for weather and climate forecasting and for climate research.

Why help NOAA deploy XBTs?

Because XBT provide vital observations to estimate the heat contained in the upper ocean and the surface currents which drive the sea surface temperatures, a critical ocean variable determining the locations of high and low atmospheric pressure systems. The understanding of the upper ocean temperatures provided by XBT observations is vital for better forecasts of marine weather.





Location of XBT observations received from ships of opportunity during 2006

Applications of Observations

WEATHER FORECASTING

Why help NOAA perform marine observations?

The National Weather Service (NWS) uses SOOP data and meteorological bulletins for publicly available free products including marine, aviation, fire weather, hydrologic, tropical, public and climate forecasting.



Of particular interest to mariners are the free monitoring and forecast products from the NWS Marine and Coastal Weather Services Branch covering areas such as the High Seas, Offshore, NAVTEK, Coastal Waters, Storm Surges, Tsunamis, Tides and Hurricanes.



NWS also provides text and graphicbased reports on Marine and Hazardous Weather, Surface Conditions, and Global Wind and Currents

North Pacific Surface Analysis from the NWS Marine Forecast Center

Ships can also become a NWS Voluntary Observing Ship
(VOS), recording meteorological data for real-time use by scientists and forecasters.
http://www.vos.noaa.gov/

National Weather Service http://www.nws.noaa.gov/


Marine and Coastal Weather Services Branch http://www.nws.noaa.gov/om/marine/marne.shtml

ARGO FLOATS

http://www.aoml.noaa.gov/phod/ARGO/HomePage/

Another program that the SOOP supports is the ARGO. A scientific technician, in addition to deploying XBTs, will occasionally deploy ARGO floats from the ship while on board.

ARGO is an international program that calls for the deployment of 3,000 autonomous floats distributed over the global oceans. These floats measure the temperature and salinity profiles from depths of as great as 2000 m to the surface by ascending to the surface for a few hours after having been submerged for 10 days. The ARGO array provides 100,000 profiles and reference velocity measurements per year.





Why help NOAA deploy ARGO floats?

This will allow continuous monitoring the state of the ocean climate. All data are made publicly available to data centers within hours of collection.

GLOBAL DRIFTER PROGRAM

http://www.aoml.noaa.gov/phod/dac/gdp.html

One of the programs that the SOOP supports is the Global Drifter Program, whereby the ships provide a platform for the deployment of satellite-tracked buoys ("drifters"). These worldwide array of

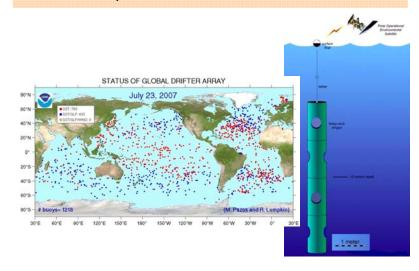
drifters measure sea surface temperature and near surface currents. Temperature is measured by a surface float, which also contains the satellite transmitter. Drifters have a large holey-sock drogue (sea anchor) that unfurls after deployment to follow currents at a depth of 15m. Some drifters can also include sea level pressure, wind speed and rain rate sensors.



Drifters are packaged in a tight

bundle for deployment, held together with paper tape. Each drifter is shrink-wrapped with plastic to protect the paper tape before deployment. Deployment is simple: remove the plastic wrap, wake up the drifter by removing a magnet, and throw the drifter over the side, paper tape and all. The paper tape dissolves, the drogue opens, and the drifter begins transmitting to passing satellites.

Drifter measurements are used in operational weather forecasts, seasonal to interannual climate predictions, and climate research



THERMOSALINOGRAPHS

http://www.aoml.noaa.gov/phod/tsg

ThermoSalinoGraphs (TSG) are instruments that measure salinity and sea surface temperature every 10 seconds, or approximately 100m along the ship track. TSGs are simple instruments; they can be automatically operated, are easy to maintain and calibrate, and their data can be transmitted in real-time. TSGs have been utilized for more than 30 years on research and cargo ships and have been the single largest contributor of sea surface salinity observations.



View of a TSG as installed in a ship

Why help NOAA operate a Thermosalinograph?

Because TSG observations are critical to validate weather and climate model results and satellite observations

M/V Oleander.
This cargo ship deploys XBT and has a TSG installed



AOML currently operates several TSG transects from six ships of opportunity in the Pacific and Atlantic oceans, including Royal Caribbean Cruise Line's Explorer of the Seas and the M/V Explorer of the Semester At Sea Program of the University of Virginia. Data from these transects are routinely quality controlled and provided to data distribution centers, to be used by weather forecasting offices.

Observations collected by a scientific technician

HIGH-DENSITY XBT PROGRAM

http://www.aoml.noaa.gov/phod/hdenxbt/high_density_home.html

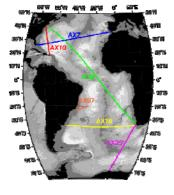
Some scientific studies require the collection of XBT observations more closely spaced than what can be feasibly collected by a crewmember. For this type of studies, XBTs need to

be deployed 20 to 30 times per day and hence a scientific technician is required to be on board. With the ship consent the technician will temporarily install an automatic launching system on a stern railing, which will never



Autolauncher installed on the Horizon Hawaii

interfere with normal ship operations.



These observations are collected and transmitted in real time and are available to data centers worldwide. AOML currently maintains 6 high-density lines in the

Atlantic Ocean.
Other institutions operate similar transects in the Pacific and Indian oceans with the support of AOML. The objectives of these lines are to measure the upper ocean thermal structure and to investigate the north-south and east-west mass and

heat transports associated with the ocean currents across these transects. For instance, this effort has been undertaken to improve our ability to monitor and predict important climatic fluctuations associated with major currents in the ocean.

Location of the 6 high-density transects in the Atlantic Ocean currently occupied by AOMI.