

Water Quality Evaluation of Aquatic Systems

April 1975

Approved for Public Release. Distribution Unlimited.

TP-38

REPORT DOCUMENTATION PAGE					Form Approved OMB No. 0704-0188	
The public reporting burden for this collection of information is estimated to average 1 hour per response, including the time for reviewing instructions, searching existing data sources, gathering and maintaining the data needed, and completing and reviewing the collection of information. Send comments regarding this burden estimate or any other aspect of this collection of information, including suggestions for reducing this burden, to the Department of Defense, Executive Services and Communications Directorate (0704-0188). Respondents should be aware that notwithstanding any other provision of law, no person shall be subject to any penalty for failing to comply with a collection of information if it does not display a currently valid OMB control number. PLEASE DO NOT RETURN YOUR FORM TO THE ABOVE ORGANIZATION.						
1. REPORT DATE (DD-	ММ-ҮҮҮҮ)	2. REPORT TYPE		3. DATES CO	OVERED (From - To)	
April 1975	_	Technical Paper				
4. TITLE AND SUBTIT Water Quality Eva	o Systems	5	5a. CONTRACT NUMBER 5b. GRANT NUMBER			
	c Systems	5				
				5c. PROGRAM ELEMENT NUMBER		
6. AUTHOR(S) R.G. Willey		5	5d. PROJECT NUMBER			
R.G. Whitey		5	5e. TASK NUMBER			
		5	5F. WORK UNIT NUMBER			
7. PERFORMING ORGANIZATION NAME(S) AND ADDRESS(ES) US Army Corps of Engineers Institute for Water Resources Hydrologic Engineering Center (HEC) 609 Second Street Davis, CA 95616-4687				8. PERFORM TP-38	IING ORGANIZATION REPORT NUMBER	
9. SPONSORING/MONITORING AGENCY NAME(S) AND ADDRESS(ES)				10. SPONSOR/ MONITOR'S ACRONYM(S)		
				11. SPONSC	PR/ MONITOR'S REPORT NUMBER(S)	
12. DISTRIBUTION / A Approved for publ	ic release; distrib					
13. SUPPLEMENTARY Presented at the A		f Civil Engineers	National Conference	ce, New Orlea	ns, LA, 14-18 April 1975.	
comprehensive ma exists for a river-re concepts. The "W	thematical model eservoir water qua ater Quality for R r (HEC) to meet t	capable of evalua lity model which iver-Reservoir Sy hese needs. The I	ting water quality of can be continuousl stems" (WQRRS) 1 HEC continuously	conditions in a y updated and nodel was dev	ground into the development of a iny river-reservoir system. A need maintained with the best available veloped by the Hydrologic 'QRRS based on the advantages of	
15. SUBJECT TERMS model studies, wat chemistry, river sy				lytical technic	ques, nutrients, benthos, water	
16. SECURITY CLASSIFICATION OF:			17. LIMITATION	18. NUMBER	19a. NAME OF RESPONSIBLE PERSON	
a. REPORT	b. ABSTRACT	c. THIS PAGE	OF ABSTRACT	OF PAGES		
U	U	U	UU	28	19b. TELEPHONE NUMBER	
L	1	1	1	1	Standard Form 298 (Rev. 8/98) Prescribed by ANSI Std. Z39-18	

Water Quality Evaluation of Aquatic Systems

April 1975

US Army Corps of Engineers Institute for Water Resources Hydrologic Engineering Center 609 Second Street Davis, CA 95616

(530) 756-1104 (530) 756-8250 FAX www.hec.usace.army.mil Papers in this series have resulted from technical activities of the Hydrologic Engineering Center. Versions of some of these have been published in technical journals or in conference proceedings. The purpose of this series is to make the information available for use in the Center's training program and for distribution with the Corps of Engineers.

The findings in this report are not to be construed as an official Department of the Army position unless so designated by other authorized documents.

The contents of this report are not to be used for advertising, publication, or promotional purposes. Citation of trade names does not constitute an official endorsement or approval of the use of such commercial products.

WATER QUALITY EVALUATION OF AQUATIC SYSTEMS R. G. WILLEY Member ASCE

INTRODUCTION

Environmental considerations have concerned water resource planners for many years. In the last 10 years, public interest has caused significantly increased effort towards development of numerical techniques for analysis of water quality conditions in water resource systems. Today, water resource planners in this country and abroad have recognized the need to analyze existing water quality conditions at a project site and evaluate how those conditions are expected to change as proposed projects are imposed on the existing environment. This type of comparison has often been accomplished by first examining observed water quality data (i.e., pre-project conditions) and then using judgment and intuition to evaluate the changes that are expected to occur under project conditions. In the past, this approach has generally provided planners with sufficient information for project evaluation. However, in more recent years, many planners have encountered opposition to the subjectivity of their evaluation of changes expected to occur under project conditions. Also, many planners have experienced the need to evaluate more water quality parameters than were evaluated in past studies. Many important water quality parameters have significant interrelationships which defy

^{1/} Presented at the American Society of Civil Engineers National Conference, New Orleans, Louisiana, April 14-18, 1975.

<u>2</u>/ Research Hydraulic Engineer, The Hydrologic Engineering Center, U.S. Army Corps of Engineers, Davis, California 95616.

evaluation by an intuitive process. Because of the need for a more comprehensive analysis and the need for less subjectivity, a number of mathematical computer program models have been recently developed and applied to numerous environmental conditions with varying degrees of success [1-18].

MODEL DEVELOPMENT

<u>Introduction</u>. Most of the individuals and groups developing water quality computer programs during the last few years have recognized their efforts as being only a first step in an evolutionary development of their respective models. For the evolution of comprehensive state-of-the-art models capable of analysis of water quality conditions in various types of water systems under various physical, hydrological, meteorological and hydraulic characteristics, these models must be continuously applied and modified.

Several example applications of two water quality models will be discussed with an attempt to provide background into the development of a comprehensive model capable of evaluating the water quality conditions in any river-reservoir system.

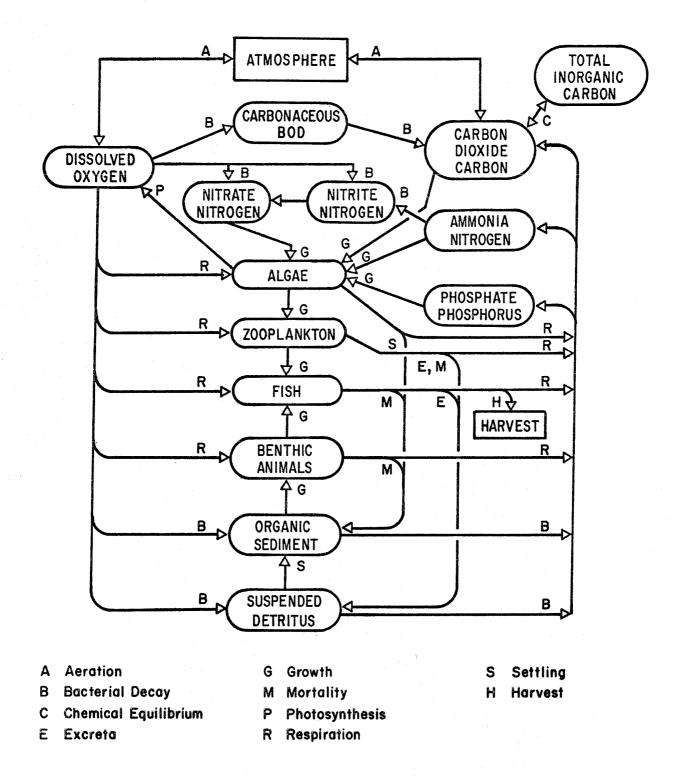
<u>Trinity River Study</u>. In mid-year 1972, there was an immediate need for a water quality evaluation of existing and proposed project conditions on the Trinity River in Texas. This study involved analysis of both existing and proposed reservoirs, and analysis of existing and modified stream channel conditions. While several river or reservoir water quality models were available, the Ecologic Simulation model for deep impoundments [19] that was developed by Drs. Chen and Orlob was selected. The selection of this model was based on technical critiques [20, 21, 22] and personal discussions with several research investigators in this field and based on a number of other considerations.

It is the opinion of the author and others [23, 24] that the Chen-Orlob reservoir ecologic model was and still is the most comprehensive single program available for analysis of reservoir water quality. Examples of its comprehensiveness are shown in figure 1 and table 1. The selection decision also included knowledge of the availability of an unreleased river ecologic model developed by Mr. William Norton of Water Resources Engineers, Inc., which was already somewhat compatible with the Chen-Orlob reservoir ecologic model.

Dr. Orlob's firm, at that time Water Resources Engineers, was contracted to connect the two existing models into one model capable of analysis of any river and reservoir system, and to calibrate and apply the resultant model to the Trinity River System [25]. An example of a typical type of system that can be analyzed is shown in figure 2.

During the interval when the Trinity River study was in progress and recently thereafter, several other investigators have obtained and used various versions of the Chen-Orlob reservoir ecologic model or the Norton river ecologic model.

<u>Tocks Island Lake Study</u>. The first such study involved a comparison of existing and project conditions at the proposed Tocks Island Lake [1] on the Delaware River. The proposed impoundment is 37 miles long and 155 feet deep at the dam. In this study, the original version of the reservoir model, with minor changes, was used for the analysis. Very little data existed for input and most of the required data was generated based on judgment. No calibration data existed for the region and the required system coefficients were derived from the literature [22]. The model input was changed to accept previously computed reservoir temperature profiles, using the water quality model in conjunction with an existing reservoir temperature model.





QUALITY AND ECOLOGIC RELATIONSHIPS

L
2
1.1
_
_
i
STITUEN
CONS
2
\circ
\sim
ОF
Ч
\mathbf{C}
111
щ
Ю
NCE
ENCE
DENCE
IDENCE
NDENCE
ENDENCE
PENDENCE
EPENDENCE
EPENDENCE
DEPENDENCE
RDEPENDENCE
ERDEPENDENCE
ERDEPENDENCE
TERDEPENDENCE
NTERDEPENDENCE
INTERDEPENDENCE

S

.....

TABLE

Affects rate of decay, respiration, growth and mortality By-product of decay, respiration, growth, mortality and settling of other constituents Consumed by decay, respiration and growth of other constituents Source of energy or nutrients required for growth or other changes

.

.

Affects saturation Limits growth or decay if out of acceptable range Affects inorganic chemical reaction Affects reaeration rates Decreases by shading

.

ABOFNJH40

5

Alkalinity 201 DS 1,S 2011forms u∍6√x0 -1 ----_ ___ Starte LL. STITTIN æ U sinomiA J u. ŝ [sto] nodrsj -Phosphate Sedimentc Jnemibe2 LL_ 22 **ش** c 8 8 0 Detritus J 2 8 B B а, С о**°**8 B, C 959 [A J റാ ц., 8 ß Zooplankton د ٥ œ 8 8 24 c 8 ⊃id⊅n98 zīsminA F, B J മ m 42i3 ပ ບບ æ æ 8 ¢, 2 Q 800 ß R, S, A A, S, I R,L R,L R,L æ H **Pruteraqma** ж ∝ ~ Light Penetration Organic Sediment Alkalinity & TDS Benthic Animals Carbon Dioxide DEPENDENT ON Total Carbon Zooplankton [emperature CONSTITUENT Phospha te Coliforms Detritus Nitrate Ammonia Nitrite 0xygen LEGEND: Algae Fish BOD H

Hq

14.

_

Dioxide Dioxide

Light Penetration

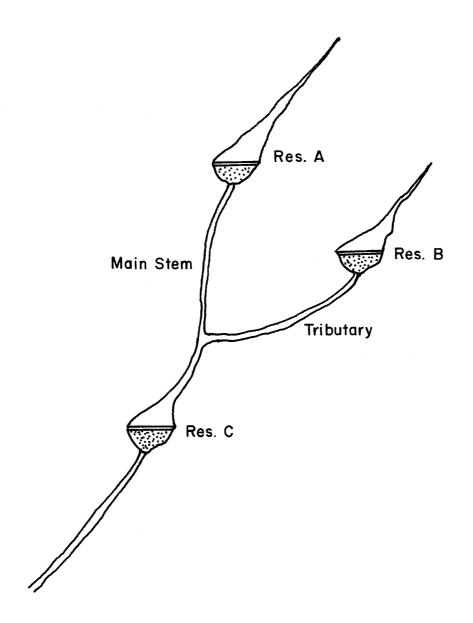


Figure 2 TYPICAL STREAM-RESERVOIR SYSTEM

The contractor's results included a sensitivity analysis of the model's predictive capability for evaluation of the resultant environmental impact under conditions due to several project alternatives.

Lake Koocanusa Study. Next the Lake Koocanusa (Libby Dam) study [2] began with the original version of the reservoir ecologic model, but major modifications were made to allow for evaluation of the best level for making reservoir releases when using the specific multilevel intake withdrawal design planned for Libby Dam. The best level for the reservoir release is defined as the withdrawal level which comes closest to meeting prespecified temperature and dissolved oxygen targets. Other modifications made to this model included calculating water density as a function of total dissolved solids and suspended sediment as well as temperature. Capability to estimate ice cover on the reservoir surface was required since the dam is located in the northern part of Montana. The project impounds a 100-mile long reservoir with a depth of 360 feet at the dam.

Because the study contract period overlapped the construction period, some data was obtained in the impoundment and was eventually used to test the contractor's judgment on calibration of the model. The data was also used for the eventual modification of the system coefficients. Input data on the tributaries to the reservoir was as good as can be expected on the average study.

The model was used to simulate various reservoir intake operational alternatives and constraints on inflow quality in order to evaluate the anticipated water quality condition in the reservoir and in the discharge.

<u>Boise River Study</u>. The Boise River near Boise, Idaho was studied [3] using a significantly modified version of the original river ecologic model.

Several water quality parameters (e.g., benthic algae, suspended sediment, aquatic insects, and toxicity) not included in the original model were added for this application and the model structure was modified to analyze a single-pass segmented branching system in contrast to linking each branch analyzed through tape or disk interface. This version uses an explicit finite difference solution technique. jî.

Results of this modeling effort were used to evaluate waste load allocations for local communities. Other anticipated uses include studying the water quality impact on the receiving water when changes in urban storm drainage, agricultural return flows, and upstream reservoir releases are considered.

Lincoln Lake Study. After several minor modifications were made, the original version of the reservoir model was used to study another proposed impoundment, Lincoln Lake in Illinois [4]. Lincoln Lake, only 90 feet deep, is one of the shallowest impoundments studied with this model. The modifica-tions included calculation of density as a function of the total dissolved solids as well as temperature.

A significant proportion of this study concentrated on sensitivity studies. Effects of changing nutrient concentrations in the inflow and depth of light penetration in the impoundment were evaluated, because of the limited input data available for these variables. Sensitivity studies also included evaluation of the impact of the magnitude of peak inflows, use of a flood control service gate instead of the multilevel intake structure for all downstream releases, decreased upstream phosphate concentrations due to improved waste treatment and analysis of the impact of algal photosynthesis and respiration.

The major objective of the contract was to determine probable biological conditions expected in Lincoln Lake under several alternative modes of operation.

<u>Mississippi River Study</u>. The Mississippi River near St. Louis was studied [5] using a significantly modified version of the original river ecologic model. The modifications included adding the same water quality parameters and segmented branching structure used in the Boise River model but maintaining the implicit solution technique used in the original model. Capability was added to allow the user to use natural channel geometry instead of the trapezoidal channel geometry used on previous studies.

The modified model will be used to evaluate the impact on water quality of various future water resource alternatives. One of the primary study objectives was to evaluate the resultant water quality impact on the receiving water due to urban storm drainage practices.

After calibrating the Mississippi River model, an actual interface was accomplished between the results of an urban storm model [26] and the results of the river ecologic model [5]. This study used a steady-flow modeling approach and the results show an upper envelope or maximum expected curve for river concentrations of specific parameters versus river mile.

RECENT ADVANCES

Reservoir Routines. The US Army Corps of Engineers' Waterways Experiment Station (WES) at Vicksburg, Mississippi has contributed significantly to the state-of-the-art in reservoir hydrodynamics through laboratory flume analysis and physical (hydraulic) modeling studies. WES research has led to the development of an empirical equation to predict the reservoir withdrawal

pattern as a function of the reservoir water density profile and the physical conditions of the reservoir and the release structure. This research has been documented periodically as improvements in the technique have been developed [27, 28, 29].

More recently WES researchers have been developing a comprehensive understanding of the hydrodynamics of inflow mixing at a tributary inflow point. They have also formulated an empirical method of accounting numerically for this internal mixing.

These two areas of research are presently being incorporated into the Chen-Orlob reservoir ecologic model and will soon be available for use in practical applications of the model.

<u>River Routines</u>. The original version of the river ecologic model was developed for steady-state flow analysis. The model can account for timevariant discharge but does not have capability to hydrologically or hydraulically route the streamflow. Water quality studies are often contemplated for areas where capability for analysis of the hydrodynamics of the actual changes in streamflow would be extremely beneficial. Examples of conditions that suggest the need for hydrodynamic routing occur below hydropower plants and in areas being studied for storm water pollution.

Recognizing an important use of the Norton river ecologic model for evaluation of the impact of urban storm runoff on receiving water quality, the US Army Corps of Engineers' Hydrologic Engineering Center (HEC) has contracted to have dynamic flow routing routines added to the model. The contractor is developing the program logic to provide the user with options for either St. Venant equations, kinematic wave, Muskingum, or Modified-Puls methods of flow routing. Other research is in progress to derive criteria to define

the conditions under which one of these methods should be selected over the other methods.

<u>River-Reservoir Systems</u>. The development of final documentation of the model used on the Trinity River study was postponed from the time of completion of the study (August 1973) until a later date to allow time for several model modifications to be made. While the study was in progress, it was obvious that the model input requirements needed to be simplified to accept as much or as little input data as is available. This modification required either a major restructuring of the model or development of a preprocessor to manipulate and in some cases generate the required input data. The latter method has the significant advantage of being used as a data editor.

The HEC has recently completed development of the pre-processor (data editor-generator) and the final program documentation. This documentation, "Water Quality for River-Reservoir Systems" (WQRRS) [30], combines a detailed description of the concepts of the river and reservoir water quality models, an example application problem including input and output, and the input description of the data editor-generator which in turn prepares the input data for both water quality models.

SPECIAL ADAPTATIONS

Lakeport Lake Study. Late in 1973 there was a need for a water quality study on the proposed Lakeport Lake in northern California [6]. This impoundment consisted of two independent inflow tributaries or branches as shown in figure 3. The impoundment will have no significant mixing pool. The intake structure is to be located on the north branch near the dam.

Since the water quality in each branch may be quite different, analysis required simultaneous solution of the two reservoirs. During the major runoff

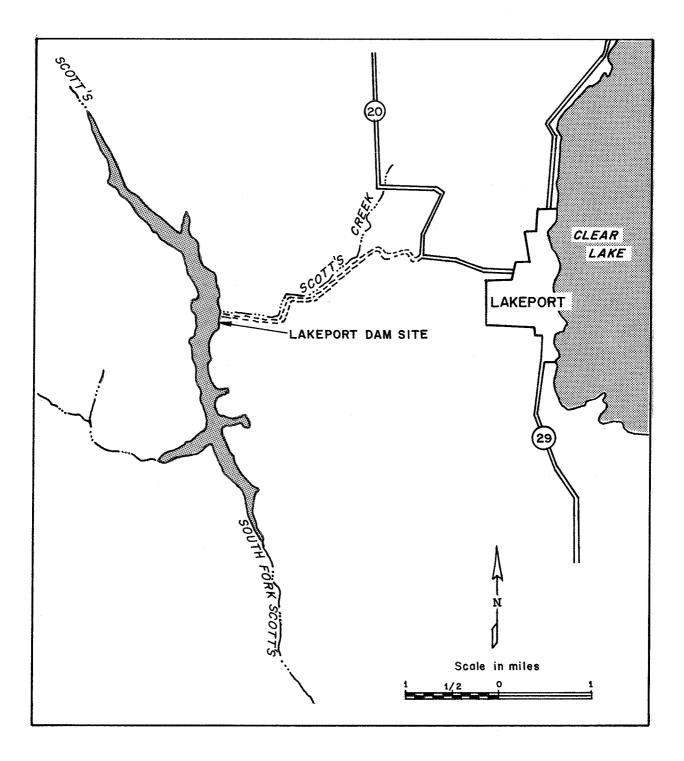


Figure 3 LOCATION OF THE PROPOSED LAKEPORT LAKE

season, the larger inflow in the smaller (based on volume) northern branch causes a resultant interflow to the south branch. The interflow causes water of differing quality at each level of the reservoir to mix. The quality of the mixture at each level can then generate an unstable density profile causing a vertical advective circulation near the intake structure in the north branch.

Another interesting aspect of this study was the need to evaluate the feasibility of using either destratification or reaeration equipment. The model was modified to evaluate the water quality impact of either pumping water from a specified depth to the surface to be aerated and returned to its original depth, or releasing a specified rate of air bubbles from a low level diffuser to either increase oxygen concentrations at the lower levels of the lake or actually causing overturn of the lake. Accounting for known pumping costs of either water or air, the water quality benefits can be examined and compared against the cost incurred.

<u>Optimized Intake Structure Operation</u>. An attempt was recently made to develop guidelines for operating a multilevel reservoir intake structure [31]. The contractor interfaced the Chen-Orlob reservoir ecologic model (i.e., the version used on the Tocks Island study) with a non-linear optimization routine developed at the University of Texas [32] and a water quality index criteria $(WQI)^{3/}$ developed by the National Sanitation Foundation [33, 34, 35].

The modified model evaluates various operation procedures, selected at random, in order to optimize the reservoir and the discharge water quality as defined by the NQI. The gate operation was only changed at one week

^{3/} WQI is a single index between zero and one hundred that defines water quality as an additive function of pH, dissolved oxygen, fecal coliform, nitrates, phosphates, temperature, turbidity, total dissolved solids, and five-day biochemical oxygen demand.

intervals, thereby allowing for realistic operation constraints.

The resulting model was tested using the data for the proposed Tocks Island Lake. Since there was no observed data, the model has yet to be verified. Verification should be completed at an existing reservoir where the management is willing to operate the project as suggested by the model and compare the results of the reservoir and discharge water quality against the predicted results from the model.

<u>Research in Progress</u>. Several additional major research efforts are presently either in progress or being considered for the WQRRS model. The most comprehensive research in progress with the WQRRS model includes a detailed evaluation of all chemical-biological interrelationships and major modification of the biological food web.

Other major research on the WQRRS model under consideration is the development of capability to analyze anaerobic conditions. While the present model is basically an aerobic model, it has previously been applied, with some minor modifications, to anaerobic reservoirs. These applications definitely demonstrated the need for a more refined analysis when anaerobic conditions are encountered.

GENERALIZED MODEL

Several versions of the Chen-Orlob reservoir ecologic model and the Norton river ecologic model have been previously discussed. While each version has slight differences, in general the models all use the same concepts to describe the reservoir or river hydrodynamics and the interrelationships between the various physical, chemical and biological water quality parameters.

A need exists for a river-reservoir water quality model which is continuously updated and maintained with the best available concepts. The

input to the pre-processor should be maintained as constant as possible even when the output from the pre-processor must be modified to interface with modified water quality routines. The documentation should be updated regularly (e.g., every 12 months).

The "Water Quality for River-Reservoir Systems" (WQRRS) model [30] is an initial attempt by HEC to meet these needs. The current program package being distributed includes both the pre-processor and the water quality model originally used on the Trinity River study. This WQRRS model has undergone extensive developmental work to update the program as better techniques have been advanced.

This generalized model includes most of the same concepts as the models used on the Tocks Island Lake [1], Lake Koocanusa [2] and Lincoln Lake [4] studies. The exceptions are basically of two types: (1) specific changes for a particular reservoir intake design, and (2) changes for calculating water density as a function of total dissolved solids and suspended sediment as well as temperature. The first exception cannot be generalized and may possibly require modifications for each specific design. The second exception is presently being added to the WQRRS model by the WES along with the inclusion of the WES withdrawal distribution and inflow mixing functions. These latter modifications will make the reservoir routines of the WQRRS model more advanced than the other versions.

The WQRRS model presently has a different structural concept than that used in the models on the Boise River [3] and Mississippi River [5] studies. The WQRRS package is presently being modified to include the concepts used in these studies with the unique addition of the hydrodynamic routing techniques previously discussed.

The present WQRRS model requires analysis of all 18 water quality parameters even when a particular study may involve fewer parameters. However, modifications are in progress to allow optional "groups of parameters" to be selected for analysis by the user.

The HEC has been distributing the WQRRS model on request and providing assistance to users trying to understand the models' concepts or required input. The program has been tested on UNIVAC 1108, CDC 7600, and Honeywell 600 equipment.

It is not intended to ever include in the WQRRS model, the capability of the models used for the Lakeport Lake Study [6] or the intake structure operation study [31]. These models can be obtained from the HEC if requested for a specific application or research study but will not be distributed in general.

CONCLUSION

The rapidly increasing need for comprehensive water quality computer models has become evident. These models must be capable of analysis of river basins including both river and reservoir elements. Advantages are apparent for system models which are compatible between the river and reservoir routines and capable of interfacing results from each other.

The WQRRS model or other versions also developed by Dr. Orlob, Dr. Chen, and Mr. Norton have been used under various geographical, hydrological, meteorological and physical conditions. The various applications discussed demonstrate the numerous types of potential uses for a generalized water quality model. The need exists for such a model to be readily available, and consistently and continuously maintained.

The ability to maintain a state-of-the-art generalized water quality model requires (1) communication of recent technical advances to model users, (2) application of the generalized model to various project sites and unique conditions, and (3) the willingness to provide assistance to potential users through individual or group training.

The HEC continuously updates the WQRRS generalized water quality model based on the advantages of water quality research work brought to their attention. The documentation for the generalized model is continuously updated and made available on request. Assistance in understanding the model's concepts and the required input data is provided individually and through annual training courses.

ACKNOWLEDGEMENTS

The author wants to express appreciation to all the individuals who have kept him informed about their specific applications in various regions of the country. Also special thanks are extended to Dr. Carl W. Chen of Tetra Tech, Lafayette, California, who has contributed many hours to discussing advantages and disadvantages of changes considered or proposed for incorporation into the WQRRS model. Finally, recognition is given for the never failing encouragement and support provided during the last three years by the author's supervisors, Messrs. Tony Thomas, Bill Eichert, Ed Story and Vern Hagen. Without the assistance of all the aforementioned the chance would not exist to document the interrelationship of past accomplishments of numerous individuals, the present research efforts in progress, and the future research anticipated.

APPENDIX I.--REFERENCES

- Glanz, D. J., G. T. Orlob, and G. K. Young, "Ecologic Simulation, Tocks Island Lake," Final Report to US Army Corps of Engineers, Philadelphia District, Water Resources Engineers, Springfield, Virginia, February 1973.
- Chen, Carl W. and G. T. Orlob, "Ecologic Study of Lake Koocanusa Libby Dam," Final Report to US Army Corps of Engineers, Seattle District, Water Resources Engineers, Walnut Creek, California, January 1973.
- 3. Chen, Carl W., and J. T. Wells, "Boise River Water Quality-Ecologic Model for Urban Planning Study," Tetra Tech, Lafayette, California, March 1974.
- Glanz, D. J., and G. T. Orlob, "Ecological Studies for Lincoln Lake, Illinois," Final Report to US Army Corps of Engineers, Louisville District, Water Resources Engineers, Springfield, Virginia, December 1973.
- 5. Chen, Carl W., Shohh S. Lee and John T. Wells, Jr., "Corps' Water Quality Model Modified for Application to the Mississippi River Near St. Louis," Presented at American Society of Civil Engineers Annual Conference, New Orleans, April 14-18, 1975.
- Chen, Carl M., Shonh S. Lee and Marc W. Lorenzen, "Water Quality Study for the Proposed Lakeport Lake," Final Report to US Army Corps of Engineers, Sacramento District, Tetra Tech, Lafayette, California, August 1974.
- 7. "Water Quality Study of the Trinity River," US Army Corps of Engineers, Fort Worth District, 1973.
- 8. Lorenzen, Marc W. and J. T. Wells, "Snake River Water Quality Simulation With Alternative Waste Discharges," in progress for National Commission on Water Quality.
- 9. Baca, R. G., et al., "Application of a Water Quality Simulation Model to American Falls Reservoir," Final Draft Report to Environmental Protection Agency, Seattle, Washington, 1974.
- Bloomfield, R. A., et al., "Aquatic Modeling in the Eastern Deciduous Forest Biome, U.S. International Biological Program," Workshop Proceedings of Modeling the Eutrophication Process, Utah State University and Environmental Protection Agency, November 1973, pp. 139-158.
- 11. Di Toro, D. M., D. J. O'Connor and R. V. Thomann, "A Dynamic Model of Phytoplankton Populations in Natural Waters," Environmental Engineering and Science Program, Manhatten College, Bronx, New York, June 1970.

- 12. Feigner, K. D. and N. A. Jaworski, "Mathematical Model Applications for Water Quality Management in the Potomac Estuary," in International Symposium on Mathematical Modeling Techniques in Water Resources Systems, ASIT, K. Biswas (ed.), Ottawa, May 1972, pp. 129-138.
- Harper, M. E., "Development and Application of a Multi-parametric Mathematical Model of Water Quality," Ph.D. Thesis, University of Washington, June 1972.
- Hydroscience, Inc., "Limnological Systems Analysis of Great Lakes, Phase I, Demonstration Model," Report to the Great Lakes Basin Commission, March 1973.
- 15. Lombardo, P. S. and D. D. Franz, "Mathematical Model of Water Quality in Rivers and Impoundments," Hydrocomp, Inc., Palo Alto, California, December 1972.
- Newbold, J. D. and J. A. Liggett, "Oxygen Depletion Model for Cayuga Lake," <u>Journal of the Environmental Engineering Division</u>, American Society of Civil Engineers, Vol. 100, EEI, February 1974, pp. 41-59.
- 17. Park, R. A., et al., "A Generalized Model for Simulating Lake Ecosystems," A preprint accepted for publication in Simulation, 1974.
- Thomann, R. A., <u>et al.</u>, "Mathematical Modeling of Eutrophication of Large Lakes," in First Annual Report of the Environmental Protection Agency IFYCL Projects on Lake Ontario, EPA 660/3-73-021, December 1973.
- Chen, Carl W. and Gerald T. Orlob, "Ecologic Simulation for Aquatic Environments," First Annual Report to Office of Water Resources Research, Water Resources Engineers, Walnut Creek, California, August 1971. (Final Report, December 1972).
- 20. "Mathematical Modeling of Natural Systems," Training course manual for Summer Institute in Water Pollution Control sponsored by EPA, Prepared by Manhattan College, New York, New York, May-June 1972.
- 21. "Stream and Estuarine Analysis," Training course manual for Summer Institute in Water Pollution Control sponsored by EPA, Prepared by Manhattan College, New York, New York, May-June, 1972.
- Chen, Carl W., "Concepts and Utilities of Ecologic Model," Journal of Sanitary Engineering Division, American Society of Civil Engineers, Vol. 96, No. SA5, October 1970.
- 23. Lombardo, Pio S., "Critical Review of Currently Available Mater Quality Models," Hydrocomp, Palo Alto, California, July 1973.
- 24. Waterways Experiment Station, Personal communication, Water Quality and Ecologic Modeling, WESYS, November 4, 1974.

- 25. King, Ian P., "A River Basin Ecologic Model," Final Report to US Army Corps of Engineers, Hydrologic Engineering Center, Water Resources Engineers, Walnut Creek, California, August 1973.
- Roesner, L. A., et al., "A Model for Evaluating Runoff-Quality in Metropolitan Master Planning," American Society of Civil Engineers Urban Water Resources Research Program, Technical Memorandum No. 23, April 1974.
- 27. Bohan, J. P. and J. L. Grace, Jr., "Mechanics of Flow from Stratified Reservoirs in the Interest of Water Quality," US Army Engineers Waterways Experiment Station Technical Report H-69-10, July 1969.
- 28. Bohan, J. P. and T. L. Gloriod, "Simultaneous, Multiple-Level Release from Stratified Reservoirs," US Army Engineers Waterways Experiment Station Technical Report H-72-3, December 1972.
- 29. Bohan, J. P. and J. L. Grace, Jr., "Selective Withdrawal from Man-Made Lakes," US Army Engineers Waterways Experiment Station Technical Report H-73-4, March 1973.
- "Water Quality for River-Reservoir Systems," Computer Program Documentation, US Army Corps of Engineers, Hydrologic Engineering Center, Davis, California, July 1974.
- 31. Kaplan, E. and J. E. Edinger, "Reservoir Optimization for Water Quality Control," University of Pennsylvania, 1974.
- 32. Staha, R. L., "Documentation for Program COMET, A Constrained Optimization Code," University of Texas, Austin, Texas, April 1973.
- 33. Brown, R. M., et al., "A Water Quality Index Do We Dare?," <u>Water</u> and <u>Sewage Works</u>, 1970.
- 34. Brown, R. M., et al., "A Water Quality Index Crashing the Psychological Barrier," <u>Indicators of Environmental Quality</u>, Plenum Press, New York, 1972.
- 35. Brown, R. M., <u>et al.</u>, "Validating the Water Quality Index," American Society of Civil Engineers National Water Resources Engineering Meeting, Washington, D.C., January 1973.

Technical Paper Series

- TP-1 Use of Interrelated Records to Simulate Streamflow TP-2 Optimization Techniques for Hydrologic Engineering TP-3 Methods of Determination of Safe Yield and Compensation Water from Storage Reservoirs TP-4 Functional Evaluation of a Water Resources System TP-5 Streamflow Synthesis for Ungaged Rivers TP-6 Simulation of Daily Streamflow TP-7 Pilot Study for Storage Requirements for Low Flow Augmentation TP-8 Worth of Streamflow Data for Project Design - A Pilot Study TP-9 Economic Evaluation of Reservoir System Accomplishments Hydrologic Simulation in Water-Yield Analysis **TP-10 TP-11** Survey of Programs for Water Surface Profiles **TP-12** Hypothetical Flood Computation for a Stream System **TP-13** Maximum Utilization of Scarce Data in Hydrologic Design **TP-14** Techniques for Evaluating Long-Tem Reservoir Yields **TP-15** Hydrostatistics - Principles of Application **TP-16** A Hydrologic Water Resource System Modeling Techniques Hydrologic Engineering Techniques for Regional **TP-17** Water Resources Planning **TP-18** Estimating Monthly Streamflows Within a Region **TP-19** Suspended Sediment Discharge in Streams **TP-20** Computer Determination of Flow Through Bridges TP-21 An Approach to Reservoir Temperature Analysis **TP-22** A Finite Difference Methods of Analyzing Liquid Flow in Variably Saturated Porous Media **TP-23** Uses of Simulation in River Basin Planning **TP-24** Hydroelectric Power Analysis in Reservoir Systems **TP-25** Status of Water Resource System Analysis **TP-26** System Relationships for Panama Canal Water Supply **TP-27** System Analysis of the Panama Canal Water Supply **TP-28** Digital Simulation of an Existing Water Resources System **TP-29** Computer Application in Continuing Education **TP-30** Drought Severity and Water Supply Dependability TP-31 Development of System Operation Rules for an Existing System by Simulation **TP-32** Alternative Approaches to Water Resources System Simulation **TP-33** System Simulation of Integrated Use of Hydroelectric and Thermal Power Generation **TP-34** Optimizing flood Control Allocation for a Multipurpose Reservoir **TP-35** Computer Models for Rainfall-Runoff and River Hydraulic Analysis **TP-36** Evaluation of Drought Effects at Lake Atitlan **TP-37** Downstream Effects of the Levee Overtopping at Wilkes-Barre, PA, During Tropical Storm Agnes **TP-38** Water Quality Evaluation of Aquatic Systems
- TP-39 A Method for Analyzing Effects of Dam Failures in Design Studies
- TP-40 Storm Drainage and Urban Region Flood Control Planning
- TP-41 HEC-5C, A Simulation Model for System Formulation and Evaluation
- TP-42 Optimal Sizing of Urban Flood Control Systems
- TP-43 Hydrologic and Economic Simulation of Flood Control Aspects of Water Resources Systems
- TP-44 Sizing Flood Control Reservoir Systems by System Analysis
- TP-45 Techniques for Real-Time Operation of Flood Control Reservoirs in the Merrimack River Basin
- TP-46 Spatial Data Analysis of Nonstructural Measures
- TP-47 Comprehensive Flood Plain Studies Using Spatial Data Management Techniques
- TP-48 Direct Runoff Hydrograph Parameters Versus Urbanization
- TP-49 Experience of HEC in Disseminating Information on Hydrological Models
- TP-50 Effects of Dam Removal: An Approach to Sedimentation
- TP-51 Design of Flood Control Improvements by Systems Analysis: A Case Study
- TP-52 Potential Use of Digital Computer Ground Water Models
- TP-53 Development of Generalized Free Surface Flow Models Using Finite Element Techniques
- TP-54 Adjustment of Peak Discharge Rates for Urbanization
- TP-55 The Development and Servicing of Spatial Data Management Techniques in the Corps of Engineers
- TP-56 Experiences of the Hydrologic Engineering Center in Maintaining Widely Used Hydrologic and Water Resource Computer Models
- TP-57 Flood Damage Assessments Using Spatial Data Management Techniques
- TP-58 A Model for Evaluating Runoff-Quality in Metropolitan Master Planning
- TP-59 Testing of Several Runoff Models on an Urban Watershed
- TP-60 Operational Simulation of a Reservoir System with Pumped Storage
- TP-61 Technical Factors in Small Hydropower Planning
- TP-62 Flood Hydrograph and Peak Flow Frequency Analysis
- TP-63 HEC Contribution to Reservoir System Operation
- TP-64 Determining Peak-Discharge Frequencies in an Urbanizing Watershed: A Case Study
- TP-65 Feasibility Analysis in Small Hydropower Planning
- TP-66 Reservoir Storage Determination by Computer Simulation of Flood Control and Conservation Systems
- TP-67 Hydrologic Land Use Classification Using LANDSAT
- TP-68 Interactive Nonstructural Flood-Control Planning
- TP-69 Critical Water Surface by Minimum Specific Energy Using the Parabolic Method

TP-70	Corps of Engineers Experience with Automatic Calibration of a Precipitation-Runoff Model		
TP-71	Determination of Land Use from Satellite Imagery		
	for Input to Hydrologic Models		
TP-72	Application of the Finite Element Method to Vertically Stratified Hydrodynamic Flow and Water Quality		
TP-73	Flood Mitigation Planning Using HEC-SAM		
TP-74	Hydrographs by Single Linear Reservoir Model		
TP-75	HEC Activities in Reservoir Analysis		
TP-76	Institutional Support of Water Resource Models		
TP-77	Investigation of Soil Conservation Service Urban Hydrology Techniques		
TP-78	Potential for Increasing the Output of Existing Hydroelectric Plants		
TP-79	Potential Energy and Capacity Gains from Flood		
11-7)	Control Storage Reallocation at Existing U.S.		
	Hydropower Reservoirs		
TP-80	Use of Non-Sequential Techniques in the Analysis		
11 00	of Power Potential at Storage Projects		
TP-81	Data Management Systems of Water Resources		
11-01	Planning		
TP-82	The New HEC-1 Flood Hydrograph Package		
TP-83	River and Reservoir Systems Water Quality		
11 00	Modeling Capability		
TP-84	Generalized Real-Time Flood Control System		
	Model		
TP-85	Operation Policy Analysis: Sam Rayburn		
	Reservoir		
TP-86	Training the Practitioner: The Hydrologic		
	Engineering Center Program		
TP-87	Documentation Needs for Water Resources Models		
TP-88	Reservoir System Regulation for Water Quality Control		
TP-89	A Software System to Aid in Making Real-Time		
TD 00	Water Control Decisions		
TP-90	Calibration, Verification and Application of a Two- Dimensional Flow Model		
TP-91	HEC Software Development and Support		
TP-91 TP-92	Hydrologic Engineering Center Planning Models		
TP-92 TP-93	Flood Routing Through a Flat, Complex Flood		
11-75	Plain Using a One-Dimensional Unsteady Flow		
TP-94	Computer Program Dredged-Material Disposal Management Model		
TP-95	Infiltration and Soil Moisture Redistribution in		
11-75	HEC-1		
TP-96	The Hydrologic Engineering Center Experience in		
11 90	Nonstructural Planning		
TP-97	Prediction of the Effects of a Flood Control Project on a Meandering Stream		
TP-98	Evolution in Computer Programs Causes Evolution		
11-90	in Training Needs: The Hydrologic Engineering		
	Center Experience		
TP-99	Reservoir System Analysis for Water Quality		
TP-100	Probable Maximum Flood Estimation - Eastern		
11 100	United States		
TP-101	Use of Computer Program HEC-5 for Water Supply Analysis		
TP-102	Role of Calibration in the Application of HEC-6		
TP-102	Engineering and Economic Considerations in		
100	Formulating		
TP-104	Modeling Water Resources Systems for Water		
	Quality		

- TP-105 Use of a Two-Dimensional Flow Model to Quantify Aquatic Habitat
- TP-106 Flood-Runoff Forecasting with HEC-1F
- TP-107 Dredged-Material Disposal System Capacity Expansion
- TP-108 Role of Small Computers in Two-Dimensional Flow Modeling
- TP-109 One-Dimensional Model for Mud Flows
- TP-110 Subdivision Froude Number
- TP-111 HEC-5Q: System Water Quality Modeling
- TP-112 New Developments in HEC Programs for Flood Control
- TP-113 Modeling and Managing Water Resource Systems for Water Quality
- TP-114 Accuracy of Computer Water Surface Profiles -Executive Summary
- TP-115 Application of Spatial-Data Management Techniques in Corps Planning
- TP-116 The HEC's Activities in Watershed Modeling
- TP-117 HEC-1 and HEC-2 Applications on the Microcomputer
- TP-118 Real-Time Snow Simulation Model for the Monongahela River Basin
- TP-119 Multi-Purpose, Multi-Reservoir Simulation on a PC
- TP-120 Technology Transfer of Corps' Hydrologic Models
- TP-121 Development, Calibration and Application of Runoff Forecasting Models for the Allegheny River Basin
- TP-122 The Estimation of Rainfall for Flood Forecasting Using Radar and Rain Gage Data
- TP-123 Developing and Managing a Comprehensive Reservoir Analysis Model
- TP-124 Review of U.S. Army corps of Engineering Involvement With Alluvial Fan Flooding Problems
- TP-125 An Integrated Software Package for Flood Damage Analysis
- TP-126 The Value and Depreciation of Existing Facilities: The Case of Reservoirs
- TP-127 Floodplain-Management Plan Enumeration
- TP-128 Two-Dimensional Floodplain Modeling
- TP-129 Status and New Capabilities of Computer Program HEC-6: "Scour and Deposition in Rivers and Reservoirs"
- TP-130 Estimating Sediment Delivery and Yield on Alluvial Fans
- TP-131 Hydrologic Aspects of Flood Warning -Preparedness Programs
- TP-132 Twenty-five Years of Developing, Distributing, and Supporting Hydrologic Engineering Computer Programs
- TP-133 Predicting Deposition Patterns in Small Basins
- TP-134 Annual Extreme Lake Elevations by Total Probability Theorem
- TP-135 A Muskingum-Cunge Channel Flow Routing Method for Drainage Networks
- TP-136 Prescriptive Reservoir System Analysis Model -Missouri River System Application
- TP-137 A Generalized Simulation Model for Reservoir System Analysis
- TP-138 The HEC NexGen Software Development Project
- TP-139 Issues for Applications Developers
- TP-140 HEC-2 Water Surface Profiles Program
- TP-141 HEC Models for Urban Hydrologic Analysis

- TP-142 Systems Analysis Applications at the Hydrologic Engineering Center
- TP-143 Runoff Prediction Uncertainty for Ungauged Agricultural Watersheds
- TP-144 Review of GIS Applications in Hydrologic Modeling
- TP-145 Application of Rainfall-Runoff Simulation for Flood Forecasting
- TP-146 Application of the HEC Prescriptive Reservoir Model in the Columbia River Systems
- TP-147 HEC River Analysis System (HEC-RAS)
- TP-148 HEC-6: Reservoir Sediment Control Applications
- TP-149 The Hydrologic Modeling System (HEC-HMS): Design and Development Issues
- TP-150 The HEC Hydrologic Modeling System
- TP-151 Bridge Hydraulic Analysis with HEC-RAS
- TP-152 Use of Land Surface Erosion Techniques with Stream Channel Sediment Models

- TP-153 Risk-Based Analysis for Corps Flood Project Studies - A Status Report
- TP-154 Modeling Water-Resource Systems for Water Quality Management
- TP-155 Runoff simulation Using Radar Rainfall Data
- TP-156 Status of HEC Next Generation Software Development
- TP-157 Unsteady Flow Model for Forecasting Missouri and Mississippi Rivers
- TP-158 Corps Water Management System (CWMS)
- TP-159 Some History and Hydrology of the Panama Canal
- TP-160 Application of Risk-Based Analysis to Planning Reservoir and Levee Flood Damage Reduction Systems
- TP-161 Corps Water Management System Capabilities and Implementation Status