

# Hydroelectric Power Analysis in Reservoir Systems

**August 1970** 

REPORT DOCUMENTATION PAGE  Form Approved OMB No. 0704-0188							
The public reporting burden for this collection of information is estimated to average 1 hour per response, including the time for reviewing instructions, searching existing data sources, gathering and maintaining the data needed, and completing and reviewing the collection of information. Send comments regarding this burden estimate or any other aspect of this collection of information, including suggestions for reducing this burden, to the Department of Defense, Executive Services and Communications Directorate (0704-0188). Respondents should be aware that notwithstanding any other provision of law, no person shall be subject to any penalty for failing to comply with a collection of information if it does not display a currently valid OMB control number.  PLEASE DO NOT RETURN YOUR FORM TO THE ABOVE ORGANIZATION.							
1. REPORT DATE (DD-1) August 1970	,	2. REPORT TYPE Technical Paper		3. DATES COV	ERED (From - To)		
4. TITLE AND SUBTITE	E	*	5a.	. CONTRACT NUMBER			
Hydroelectric Powe	er Analysis in Res	ervoir Systems	5b.	5b. GRANT NUMBER			
				5c. PROGRAM ELEMENT NUMBER			
6. AUTHOR(S) Augustine J. Fredri	ch			5d. PROJECT NUMBER			
				5e. TASK NUMBER			
			5F.	WORK UNIT NU	MBER		
7. PERFORMING ORGA US Army Corps of	Engineers	AND ADDRESS(ES)	1	8. PERFORMING ORGANIZATION REPORT NUMBER TP-24			
Institute for Water		7)					
Hydrologic Engine 609 Second Street	ering Center (HEC	~)					
Davis, CA 95616-	4687						
9. SPONSORING/MON	TORING AGENCY NA	ME(S) AND ADDRESS	G(ES)	10. SPONSOR/ MONITOR'S ACRONYM(S)			
				11. SPONSOR/ MONITOR'S REPORT NUMBER(S)			
12. DISTRIBUTION / AV Approved for public	_			1			
13. SUPPLEMENTARY Presented at the AS	NOTES		Conference, Minnea	polis, Minnes	ota.		
In recent years there has been an increasing need for analytical techniques for use in studies related to the planning, design, and operation of water resource multi-purpose systems. The inclusion of hydropower as a project purpose introduces special problems because of the non-linear relationship between water and power production and because of the marked disparity between project purposes.  A generalized digital simulation model (HEC-2) is proposed to be used in attempting to study water resource problems of this type. This model permits evaluation of reservoirs, power plant diversions and control points in any configuration desired. Although the model is designed for use in analysis of conservation purposes, some consideration is given to flood control constraints. Use of the model on the Arkansas-White-Red River System is presented and discussed by the author.							
reservoir systems simulation, multi-purpose operation, sequential routing, power systems, computer applications							
16. SECURITY CLASSI a. REPORT	FICATION OF: b. ABSTRACT	c. THIS PAGE	17. LIMITATION OF	18. NUMBER OF	19a. NAME OF RESPONSIBLE PERSON		
U U	U U		ABSTRACT UU	PAGES 22	19b. TELEPHONE NUMBER		

## Hydroelectric Power Analysis in Reservoir Systems

### **August 1970**

US Army Corps of Engineers Institute for Water Resources Hydrologic Engineering Center 609 Second Street Davis, CA 95616

(530) 756-1104 (530) 756-8250 FAX www.hec.usace.army.mil Papers in this series have resulted from technical activities of the Hydrologic Engineering Center. Versions of some of these have been published in technical journals or in conference proceedings. The purpose of this series is to make the information available for use in the Center's training program and for distribution with the Corps of Engineers.

The findings in this report are not to be construed as an official Department of the Army position unless so designated by other authorized documents.

The contents of this report are not to be used for advertising, publication, or promotional purposes. Citation of trade names does not constitute an official endorsement or approval of the use of such commercial products.

By

Augustine J. Fredrich, M. ASCE (2)

#### INTRODUCTION

Although the pace of development of conventional hydroelectric facilities in multiple-purpose projects has diminished somewhat in recent years, the operational requirements for existing systems and the requirements of comprehensive basin planning in basins where there are existing power facilities have caused a continuing need for analysis of hydropower potential and capability in reservoir systems. But the emphasis on multiple-purpose water resources development and use and the increasing awareness of water problems on the part of large segments of society have limited the usefulness of single-purpose operation and singlepurpose analysis. Consequently, in recent years there has been a growing need for analytical techniques for use in comprehensive studies related to the planning, design, and operation of water resource systems. The inclusion of hydroelectric power as one of the purposes in a system creates special problems because of the nonlinear relationship between water and power production and because of the frequency with which there is a marked disparity between the projects comprising a hydroelectric system and the projects comprising the hydraulic system in the same region.

Although mathematical methods such as linear and dynamic programming have been reported to be of significant value for use in some planning studies and are believed to be of value in some types of operation studies, it is doubtful that

Presented at the ASCE Hydraulics Division Specialty Conference, Minneapolis, Minnesota, August 1970.

Chief, Research Branch, The Hydrologic Engineering Center, 609 Second Street, Davis, California 95616.

any of these mathematical methods could form the core of an analysis of an existing system or of a proposed system where there are existing components. Because of the complex interactions among the various purposes and because of the numerous physical, legal, social, and institutional constraints inherent in most systems, it has been found that digital simulation is one of the most effective techniques for studying and evaluating system performance.

#### THE SIMULATION MODEL

A generalized digital simulation model for use in studying water resource systems has been developed by The Hydrologic Engineering Center and is in use in several Corps of Engineers offices. This generalized model permits evaluation of as many as 50 reservoirs, power plants, diversions and control points in any configuration. Any number of purposes can be studied in a sequential routing study with routing intervals as short as a week. Although the model was designed for use in analysis of conservation purposes in situations where the time variation of flow within the routing interval is unimportant, some consideration is given to flood control constraints. Multiple hydraulic systems can be accommodated in a single run as can multiple power systems. Also, the power systems are not required to coincide with any of the hydraulic systems.

By developing a system model through specification of reservoir and power plant characteristics, system configuration, and physical and hydrologic constraints, the system response under a variety of historical or synthetic conditions can readily be analyzed. For example, by supplying historical hydrologic data and alternative operating plans the response of the system to the various plans of operation could be determined. The response could be measured in terms of power production, reservoir storage fluctuation, water supplied for navigation, or any

other parameter chosen by the user. Similarly, with fixed operating criteria a user could supply several critical hydrologic data sequences to test the versatility of the operating criteria and the degree to which they provide adequate operation under critical conditions not experienced in the historical record. Other problems which usually require changes in operating rules and which could be readily studied with this model include: changes in physical conditions in the system such as changes in channel capacity or power transmission lines, addition of new components to the system, addition of new purposes, changes in criteria or priority of existing purposes, and alteration of legal or institutional requirements.

A relatively unique feature of the generalized model is that it is constructed in a way which permits the user to specify the relative response of each component in the system to a system demand which can physically be supplied by one or more components in the system. This allows the user to specify any type of "balance" that he wishes to see maintained in the system and to evaluate the effects of alternative operation objectives. Target storage levels for each reservoir are used to create the balance or imbalance desired by the user. There can be as many as eight of these levels for each reservoir in the system and the levels can be different for each routing interval if desired. Although monthly routing intervals are frequently used, the interval may be of any length, and it is not necessary for each interval to be of the same length. By using different target storage levels for each interval the seasonally varying rule curves which have been used for reservoir operation quite frequently in the past can be specified.

The general method of analysis used in the model is to consider each reservoir project in downstream order. At each reservoir the at-site demands are met, and the capability of the project to supply water for system demands is determined by an index which is based on water stored in the reservoir and on the physical and hydrologic constraints applicable to that project. After all projects have been studied in this manner the sums of the at-site productions are obtained for the

various water and power systems and these are compared with the system requirements. If the sums of the at-site productions exceed all of the pertinent requirements for the various systems the operation for that period is satisfactory and complete. If any system requirement exceeds the sum of the at-site productions for any water or power system, the amount of deficit is computed, the projects that are capable of supplying water or power to reduce the deficit are identified, and an allocation of the deficit is made among these projects. These allocated quantities are, in effect, added to the at-site demands to create new demands, and the entire evaluation begins again for the period. This process is continued until all system demands are satisfied or until there is no water available to supply the demands.

Initially it was decided that the computations for power and water demand should not be separate. The effect of this decision was to apply hydroelectric power constraints at the same time that other physical and hydrologic constraints were applied to estimate capability for meeting system demands. This proved to be infeasible because of the effect of estimating average head, the effect of tandem power projects, and the effects of multiple ownership projects on a single stream. The problem was resolved by providing separate computation sequences for calculating power potential for each power system in addition to the computation sequence of calculating water availability.

#### PROBLEMS IN IMPLEMENTATION OF THE MODEL

One problem encountered in using the model is the lack of information on maximum and minimum limitations for usable power generation. For example, it is known that usually some minimum generation is required to maintain streamflow below a project, and furthermore the minimum can usually be related to the load requirements for the power system, but definitive information on minimum generation

is not readily available. Likewise, there is a maximum amount of energy generation that is usable on a given load without special arrangements—particularly if a project is operated for peaking purposes. And, again, information as to the nature of this limitation has not been found to be easily obtainable.

In addition to the foregoing problem, a major factor which has impeded the application of this model has been an inability to quantify operational objectives for existing systems. Quite frequently the approach has been to obtain from the operating entity as much information as possible, simulate the operation for a recent historical period using that information, compare the results with the actual operation, question the operating entity about discrepancies, revise the operational criteria and resimulate the operation. The process must be repeated until a reasonable simulation is obtained. This is, however, a valuable part of the overall study because it forces the engineer to identify and quantify operation objectives. In cases where the current operating plan has evolved from piecemeal revisions of old policies this is a very valuable exercise.

Another major problem associated with simulation studies of reservoir systems is the tremendous volume of output generated in the study. With this model one can easily produce in a week or two far more output than can be intelligently analyzed by many people in a year or so. The roots of the problem and the key to its solution are in the presimulation planning. Carelessly thought-out, limited-objective studies with poorly documented criteria almost always result in studies of only limited utility. These studies frequently are not worth documenting and consequently a valuable link in a chain of studies can be lost—making it impossible to trace the logic of the sequence of studies after some time has passed. In early stages of a simulation study the proper answer to any question always seems to be "perform another simulation". However, as the unanalyzed or partially analyzed

studies pile up, it becomes evident that this is not only not the proper answer—
it is a very poor answer. There is no substitute for a well-planned, properly
executed, carefully documented simulation study. Resisting the temptation to
perform analyses as rapidly as possible leads to the discovery that a little
planning for a single simulation analysis can answer many questions and save
immeasurable time and manpower. Also, a little forethought in identifying output
parameters of value or of interest is well worthwhile. It is much easier and much
less costly to have the computer calculate and print out parameters of interest
than to have to develop them from the output by hand.

#### ARKANSAS-WHITE-RED RIVERS SYSTEM STUDY

One of the major studies on which the previously described model has been used is a study of system conservation operation in the Arkansas-White-Red River basins. In this study 23 existing or authorized reservoir projects located in three hydraulically independent but electrically interconnected river basins are being studied. The locations of the projects are shown in figure 1. The projects serve several different purposes: flood control, hydroelectric power, water supply, navigation, fish and wildlife, water quality, and recreation. Not all purposes are served by each project, but almost all of the projects serve at least two purposes.

Although the three basins are electrically interconnected so that system power demands could theoretically be met by any one of the 19 power projects in the three basins, there are legal and institutional constraints which create special marketing problems which in turn create special analysis problems. There are no physical facilities for diversion of water among basins so all demands for water for any purpose must be met by projects within the basin where the demand occurs. Again, legal and institutional constraints limit the services which can be provided from

some of the reservoirs so that it is not always possible for all projects which have the physical capability to supply water for a given demand to do so.

The reservoir projects range in size from 4,350,000 acre-feet of usable multiplepurpose storage to 19,000 acre-feet of power pondage. The total installed capacity of the hydroelectric projects is almost 2 million kilowatts. The projects are owned by the Federal Government (20 projects), state governmental agencies (2 projects) and a privately owned utility (1 project). The power projects are interconnected and their outputs marketed in a way which, for purposes of the study, creates three power subsystems which must be analyzed separately. As shown on figure 2, the Bull Shoals and Table Rock projects are interconnected and their output is marketed to an area which has a seasonally varying demand with a substantial peak demand during the winter. The non-Federal projects (Ozark Beach, Markham Ferry and Pensacola) are operated by their owners, and their output is not marketed by the Federal marketing agency. Consequently, they form a system with water outputs that contribute to the Federal power supply. The remaining 14 projects are interconnected and they comprise a third system. The output from these projects is marketed in an area with a seasonally varying demand with a substantial peak demand in the summer. Furthermore, a portion of the output of the Denison project is marketed to utilities in Texas which are not connected to the utilities in the major marketing area. Therefore, this output must be deducted from the total power output of Denison before calculating Denison's contribution to the main system.

The bulk of the power demand in the market area is met by thermal generation, and the hydroelectric generation is usually primarily to meet peaking demands. More than 400,000 kilowatts of the 1,112,000 kilowatts of installed capacity in the large Federal system is located at navigation lock and dam projects. The storage at these projects is only adequate to sustain peaking generation for daily or, at most, weekly

cycles. Since the storage volume upstream of these essentially "rum-of-river" projects is not large with respect to the water required to provide energy to support this installed capacity, and since there are no physical facilities for diversion of water from the large storage projects in the White and Red River basins, the power generation allocations among the basins must be carefully planned to fully utilize the available streamflow and meet the system power demands. The development of operation criteria to accomplish this allocation effectively is a major part of the problem of operating the hydroelectric system.

In arranging to market the hydroelectric power it is necessary to provide for the capability to purchase thermal energy to support the hydroelectric capacity during periods of deficient streamflow. Since the thermal purchases represent a cost which must be deducted from the revenues obtained from the sale of the hydroelectric energy, it is not sufficient to simply maximize the hydroelectric energy production. Instead, the hydroelectric generation must be integrated with the thermal purchases in a way which minimizes the thermal purchases without endangering the capability of the hydroelectric plants.

The operation of the system is studied by simulating its performance through 45 years of historical hydrologic data. The range of hydrologic events during this period is believed to be such that it includes representative critical conditions for evaluating alternative operating plans and gives a reasonable approximation of the long-term average output of the system. The volume of output data resulting from a single simulation study of this system is so large that major efforts have been made to produce graphical and tabular summaries to minimize the amount of data which must be reviewed upon completion of a simulation analysis.

Operation guides of the type shown in figure 3 are currently being considered for development and implementation. Guides of this type, based on performance

of the system during the historical hydrologic record would be very valuable in determining the timing and quantities of thermal purchases. System energy in storage, the parameter used on plate 3 to indicate the state of the system in making the decision to purchase energy, is believed to be a better indicator than, say, water in storage in the system. However, it is anticipated that problems may arise with respect to this parameter because of the run-of-river plants on the Arkansas River being unable to avail themselves of the benefits of storage on the White and Red rivers. It is anticipated that future studies may require modification of this parameter to reflect the consequences of the inequitable storage distributions. The application of weighting factors to the computed energy in storage in each basin before developing a system composite value for energy in storage would be one way of modifying the parameter.

Further plans for the model include provisions for more flexible output arrangements including better graphical and tabular summaries of study results. Also, it would be desirable for the model to have the capability for at least limited self-optimization. However, the feasibility of providing this capability is dependent on progress in quantifying the objectives of operation and on obtaining consistent and comparable measures of value for all project purposes.

#### SUMMARY

The need for comprehensive studies of multiple purpose operation in large water resources systems is increasing at a rapid pace because of the increasing interest in all facets of resources use and management. At the present time mathematical analysis do not appear to be amenable to these comprehensive studies because of the difficulties involved in complete representation of all pertinent factors that influence the operation of large systems. The use of digital simulation in the

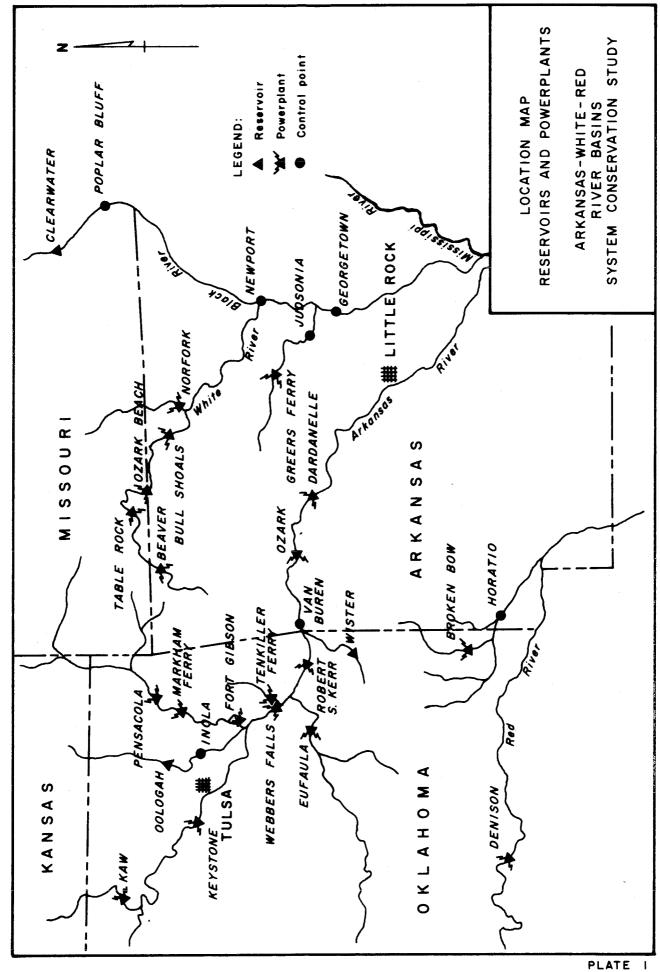
study of large, complex systems indicates that a relatively complete analysis and evaluation of multiple purpose operation can be achieved. In particular, the results obtained in the study of the Arkansas-White-Red Rivers system indicate that the primary constraints on further analyses are in the area of defining and quantifying operation objectives. Also, the present studies indicate the necessity for developing consistent measures of utility or worth for all water uses so that operation conflicts can be properly resolved.

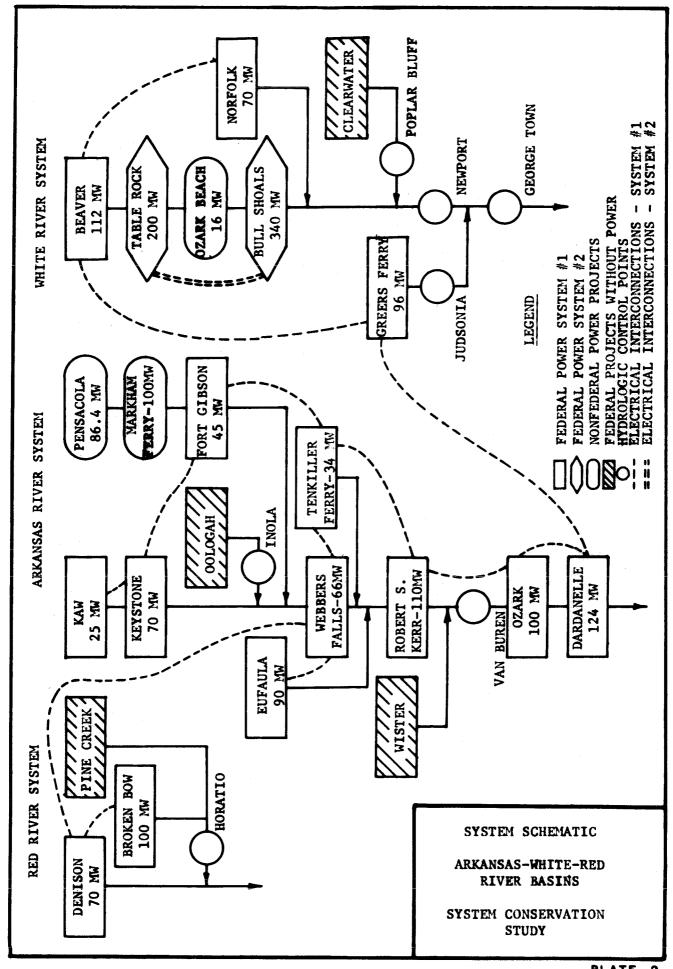
The digital simulation model described herein can be employed effectively in studies that require comprehensive analyses of hydroelectric power and other purposes in large systems. However, the need for better information concerning many operation constraints is apparent. Also, the necessity for developing better procedures to document the assumptions and criteria for simulation studies and the need for better methods of reviewing and analyzing the study results are evident.

#### ACKNOWLEDGEMENTS

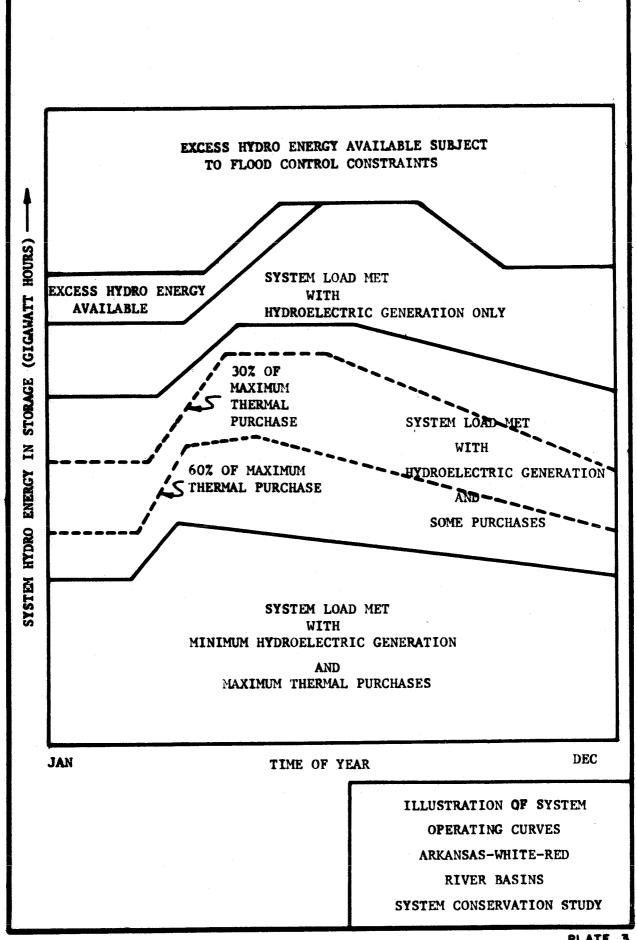
The digital simulation model described herein was developed by Mr. Leo R. Beard, Director of The Hydrologic Engineering Center. Mr. David C. Lewis of the HEC staff, Messrs. Pat Davis and Bill Swanson of the Southwestern Division office of the Corps of Engineers, and Messrs. Gerald E. Thomas and Jim Dalton of the Little Rock District office of the Corps have all participated actively in the Arkansas-White-Red Rivers system study described herein.

The views expressed herein are those of the author and do not necessarily reflect the policies of the Corps of Engineers.





b



### **Technical Paper Series**

TP-1	Use of Interrelated Records to Simulate Streamflow	TP-39	A Method for Analyzing Effects of Dam Failures in
TP-2	Optimization Techniques for Hydrologic		Design Studies
	Engineering	TP-40	Storm Drainage and Urban Region Flood Control
TP-3	Methods of Determination of Safe Yield and		Planning
	Compensation Water from Storage Reservoirs	TP-41	HEC-5C, A Simulation Model for System
TP-4	Functional Evaluation of a Water Resources System		Formulation and Evaluation
TP-5	Streamflow Synthesis for Ungaged Rivers	TP-42	Optimal Sizing of Urban Flood Control Systems
TP-6	Simulation of Daily Streamflow	TP-43	Hydrologic and Economic Simulation of Flood
TP-7	Pilot Study for Storage Requirements for Low Flow		Control Aspects of Water Resources Systems
	Augmentation	TP-44	Sizing Flood Control Reservoir Systems by System
TP-8	Worth of Streamflow Data for Project Design - A		Analysis
	Pilot Study	TP-45	Techniques for Real-Time Operation of Flood
TP-9	Economic Evaluation of Reservoir System		Control Reservoirs in the Merrimack River Basin
	Accomplishments	TP-46	Spatial Data Analysis of Nonstructural Measures
TP-10	Hydrologic Simulation in Water-Yield Analysis	TP-47	Comprehensive Flood Plain Studies Using Spatial
TP-11	Survey of Programs for Water Surface Profiles		Data Management Techniques
TP-12	Hypothetical Flood Computation for a Stream	TP-48	Direct Runoff Hydrograph Parameters Versus
	System		Urbanization
TP-13	Maximum Utilization of Scarce Data in Hydrologic	TP-49	Experience of HEC in Disseminating Information
	Design		on Hydrological Models
TP-14	Techniques for Evaluating Long-Tem Reservoir	TP-50	Effects of Dam Removal: An Approach to
	Yields		Sedimentation
TP-15	Hydrostatistics - Principles of Application	TP-51	Design of Flood Control Improvements by Systems
TP-16	A Hydrologic Water Resource System Modeling		Analysis: A Case Study
	Techniques	TP-52	Potential Use of Digital Computer Ground Water
TP-17	Hydrologic Engineering Techniques for Regional		Models
	Water Resources Planning	TP-53	Development of Generalized Free Surface Flow
TP-18	Estimating Monthly Streamflows Within a Region		Models Using Finite Element Techniques
TP-19	Suspended Sediment Discharge in Streams	TP-54	Adjustment of Peak Discharge Rates for
TP-20	Computer Determination of Flow Through Bridges		Urbanization
TP-21	An Approach to Reservoir Temperature Analysis	TP-55	The Development and Servicing of Spatial Data
TP-22	A Finite Difference Methods of Analyzing Liquid	11 00	Management Techniques in the Corps of Engineers
	Flow in Variably Saturated Porous Media	TP-56	Experiences of the Hydrologic Engineering Center
TP-23	Uses of Simulation in River Basin Planning		in Maintaining Widely Used Hydrologic and Water
TP-24	Hydroelectric Power Analysis in Reservoir Systems		Resource Computer Models
TP-25	Status of Water Resource System Analysis	TP-57	Flood Damage Assessments Using Spatial Data
TP-26	System Relationships for Panama Canal Water		Management Techniques
	Supply	TP-58	A Model for Evaluating Runoff-Quality in
TP-27	System Analysis of the Panama Canal Water	11 00	Metropolitan Master Planning
	Supply	TP-59	Testing of Several Runoff Models on an Urban
TP-28	Digital Simulation of an Existing Water Resources	11 07	Watershed
11 20	System	TP-60	Operational Simulation of a Reservoir System with
TP-29	Computer Application in Continuing Education		Pumped Storage
TP-30	Drought Severity and Water Supply Dependability	TP-61	Technical Factors in Small Hydropower Planning
TP-31	Development of System Operation Rules for an	TP-62	Flood Hydrograph and Peak Flow Frequency
11 01	Existing System by Simulation	11 02	Analysis
TP-32	Alternative Approaches to Water Resources System	TP-63	HEC Contribution to Reservoir System Operation
11 02	Simulation	TP-64	Determining Peak-Discharge Frequencies in an
TP-33	System Simulation of Integrated Use of		Urbanizing Watershed: A Case Study
11 55	Hydroelectric and Thermal Power Generation	TP-65	Feasibility Analysis in Small Hydropower Planning
TP-34	Optimizing flood Control Allocation for a	TP-66	Reservoir Storage Determination by Computer
11 5.	Multipurpose Reservoir	11 00	Simulation of Flood Control and Conservation
TP-35	Computer Models for Rainfall-Runoff and River		Systems
11 33	Hydraulic Analysis	TP-67	Hydrologic Land Use Classification Using
TP-36	Evaluation of Drought Effects at Lake Atitlan	11 07	LANDSAT
TP-37	Downstream Effects of the Levee Overtopping at	TP-68	Interactive Nonstructural Flood-Control Planning
11 31	Wilkes-Barre, PA, During Tropical Storm Agnes	TP-69	Critical Water Surface by Minimum Specific
TP-38	Water Quality Evaluation of Aquatic Systems	11-07	Energy Using the Parabolic Method
11 50	" ale Quality Dialitation of riquate bystems		Energy Come are randome Memod

TP-70	Corps of Engineers Experience with Automatic	TP-105	Use of a Two-Dimensional Flow Model to Quantify
	Calibration of a Precipitation-Runoff Model		Aquatic Habitat
TP-71	Determination of Land Use from Satellite Imagery	TP-106	Flood-Runoff Forecasting with HEC-1F
	for Input to Hydrologic Models	TP-107	Dredged-Material Disposal System Capacity
TP-72		11 107	
11-12	Application of the Finite Element Method to	TED 100	Expansion
	Vertically Stratified Hydrodynamic Flow and Water	TP-108	Role of Small Computers in Two-Dimensional
	Quality		Flow Modeling
TP-73	Flood Mitigation Planning Using HEC-SAM	TP-109	One-Dimensional Model for Mud Flows
TP-74	Hydrographs by Single Linear Reservoir Model	TP-110	Subdivision Froude Number
TP-75	HEC Activities in Reservoir Analysis	TP-111	HEC-5Q: System Water Quality Modeling
			The state of the s
TP-76	Institutional Support of Water Resource Models	TP-112	New Developments in HEC Programs for Flood
TP-77	Investigation of Soil Conservation Service Urban		Control
	Hydrology Techniques	TP-113	Modeling and Managing Water Resource Systems
TP-78	Potential for Increasing the Output of Existing		for Water Quality
	Hydroelectric Plants	TP-114	Accuracy of Computer Water Surface Profiles -
TP-79	Potential Energy and Capacity Gains from Flood		Executive Summary
11-77		TD 115	
	Control Storage Reallocation at Existing U.S.	TP-115	Application of Spatial-Data Management
	Hydropower Reservoirs		Techniques in Corps Planning
TP-80	Use of Non-Sequential Techniques in the Analysis	TP-116	The HEC's Activities in Watershed Modeling
	of Power Potential at Storage Projects	TP-117	HEC-1 and HEC-2 Applications on the
TP-81	Data Management Systems of Water Resources		Microcomputer
11 01	Planning	TP-118	Real-Time Snow Simulation Model for the
TD 92		11-110	
TP-82	The New HEC-1 Flood Hydrograph Package	FFD 110	Monongahela River Basin
TP-83	River and Reservoir Systems Water Quality	TP-119	Multi-Purpose, Multi-Reservoir Simulation on a PC
	Modeling Capability	TP-120	Technology Transfer of Corps' Hydrologic Models
TP-84	Generalized Real-Time Flood Control System	TP-121	Development, Calibration and Application of
	Model		Runoff Forecasting Models for the Allegheny River
TP-85	Operation Policy Analysis: Sam Rayburn		Basin
11 03	Reservoir	TP-122	
TD 06		11-122	The Estimation of Rainfall for Flood Forecasting
TP-86	Training the Practitioner: The Hydrologic		Using Radar and Rain Gage Data
	Engineering Center Program	TP-123	Developing and Managing a Comprehensive
TP-87	Documentation Needs for Water Resources Models		Reservoir Analysis Model
TP-88	Reservoir System Regulation for Water Quality	TP-124	Review of U.S. Army corps of Engineering
	Control		Involvement With Alluvial Fan Flooding Problems
TP-89	A Software System to Aid in Making Real-Time	TP-125	An Integrated Software Package for Flood Damage
11-09		11-123	
<b>TT</b> 00	Water Control Decisions		Analysis
TP-90	Calibration, Verification and Application of a Two-	TP-126	The Value and Depreciation of Existing Facilities:
	Dimensional Flow Model		The Case of Reservoirs
TP-91	HEC Software Development and Support	TP-127	Floodplain-Management Plan Enumeration
TP-92	Hydrologic Engineering Center Planning Models	TP-128	Two-Dimensional Floodplain Modeling
TP-93	Flood Routing Through a Flat, Complex Flood	TP-129	Status and New Capabilities of Computer Program
11-73	Plain Using a One-Dimensional Unsteady Flow	11-12)	
			HEC-6: "Scour and Deposition in Rivers and
	Computer Program		Reservoirs"
TP-94	Dredged-Material Disposal Management Model	TP-130	Estimating Sediment Delivery and Yield on
TP-95	Infiltration and Soil Moisture Redistribution in		Alluvial Fans
	HEC-1	TP-131	Hydrologic Aspects of Flood Warning -
TP-96	The Hydrologic Engineering Center Experience in		Preparedness Programs
11 /0	Nonstructural Planning	TP-132	Twenty-five Years of Developing, Distributing, and
TD 07		11-132	
TP-97	Prediction of the Effects of a Flood Control Project		Supporting Hydrologic Engineering Computer
	on a Meandering Stream		Programs
TP-98	Evolution in Computer Programs Causes Evolution	TP-133	Predicting Deposition Patterns in Small Basins
	in Training Needs: The Hydrologic Engineering	TP-134	Annual Extreme Lake Elevations by Total
	Center Experience		Probability Theorem
TP-99	Reservoir System Analysis for Water Quality	TP-135	A Muskingum-Cunge Channel Flow Routing
TP-100	Probable Maximum Flood Estimation - Eastern	11-133	
11-100		TD 126	Method for Drainage Networks
	United States	TP-136	Prescriptive Reservoir System Analysis Model -
TP-101	Use of Computer Program HEC-5 for Water Supply		Missouri River System Application
	Analysis	TP-137	A Generalized Simulation Model for Reservoir
TP-102	Role of Calibration in the Application of HEC-6		System Analysis
TP-103	Engineering and Economic Considerations in	TP-138	The HEC NexGen Software Development Project
11 103	Formulating	TP-139	Issues for Applications Developers
TD 104			
TP-104	Modeling Water Resources Systems for Water	TP-140	HEC-2 Water Surface Profiles Program
	Quality	TP-141	HEC Models for Urban Hydrologic Analysis

TP-142 Systems Analysis Applications at the Hydrologic TP-153 Risk-Based Analysis for Corps Flood Project **Engineering Center** Studies - A Status Report TP-143 Runoff Prediction Uncertainty for Ungauged TP-154 Modeling Water-Resource Systems for Water Agricultural Watersheds Quality Management TP-144 Review of GIS Applications in Hydrologic TP-155 Runoff simulation Using Radar Rainfall Data TP-156 Status of HEC Next Generation Software Modeling TP-145 Application of Rainfall-Runoff Simulation for Development Flood Forecasting TP-157 Unsteady Flow Model for Forecasting Missouri and TP-146 Application of the HEC Prescriptive Reservoir Mississippi Rivers Model in the Columbia River Systems TP-158 Corps Water Management System (CWMS) TP-147 HEC River Analysis System (HEC-RAS) TP-159 Some History and Hydrology of the Panama Canal TP-148 HEC-6: Reservoir Sediment Control Applications TP-160 Application of Risk-Based Analysis to Planning TP-149 The Hydrologic Modeling System (HEC-HMS): Reservoir and Levee Flood Damage Reduction Design and Development Issues Systems TP-150 The HEC Hydrologic Modeling System TP-161 Corps Water Management System - Capabilities TP-151 Bridge Hydraulic Analysis with HEC-RAS and Implementation Status TP-152 Use of Land Surface Erosion Techniques with

Stream Channel Sediment Models