

TSUNAMI EVACUATION MAP



NETARTS, OREGON



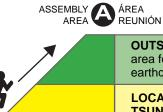
• Drop, cover, and hold

· Move immediately inland to higher ground

• Do not wait for an official warning

SI USTED SIENTE EL TEMBLOR:

- Tírese al suelo, cúbrase, y espere
- Diríjase de inmediato a un lugar más alto que el nivel del mar
- · No espere por un aviso oficial



OUTSIDE HAZARD AREA: Evacuate to this area for all tsunami warnings or if you feel an earthquake.

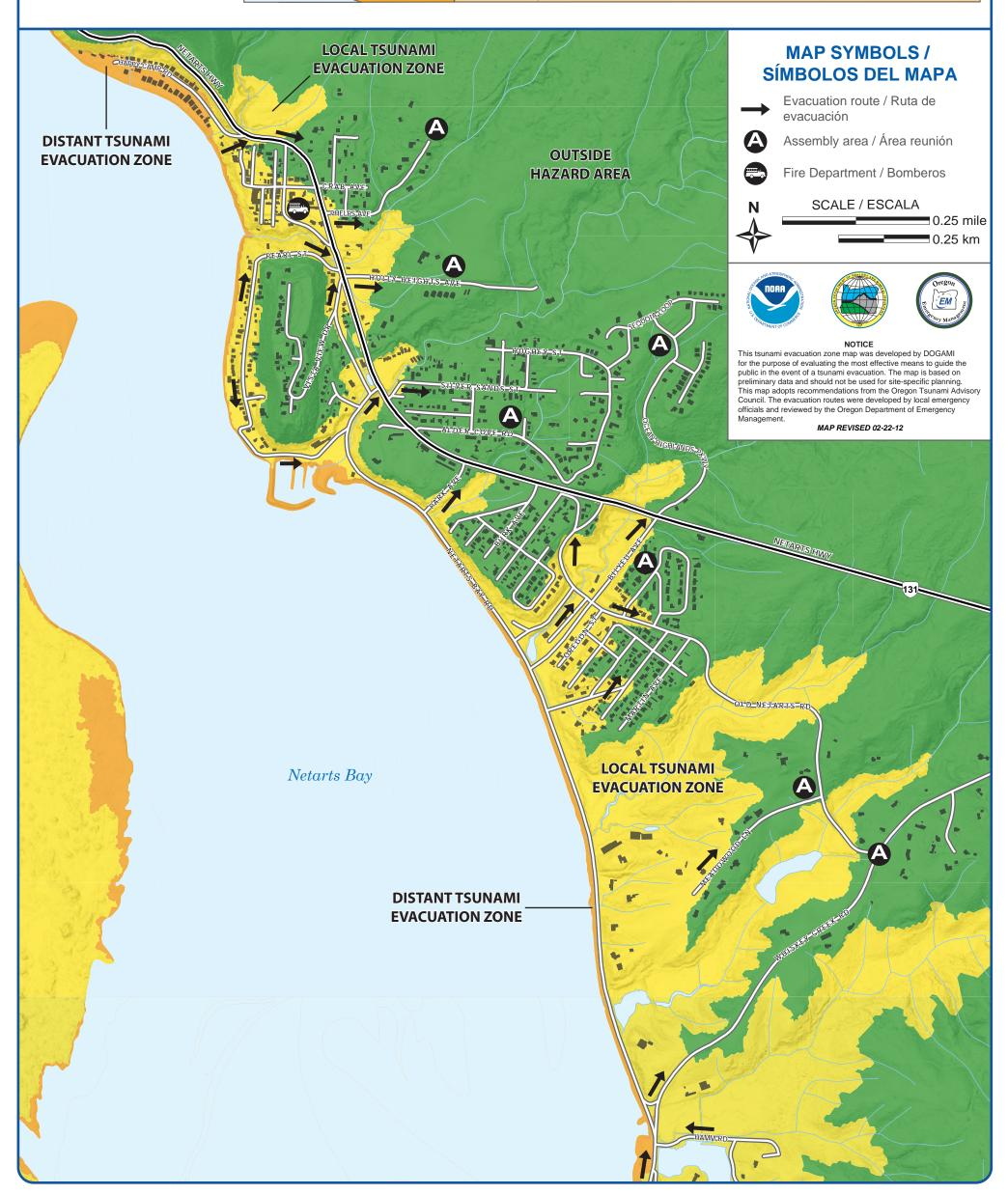
LOCAL CASCADIA EARTHQUAKE AND TSUNAMI: Evacuation zone for a local tsunami from an earthquake at the Oregon coast.

DISTANT TSUNAMI: Evacuation zone for a distant tsunami from an earthquake far away from the Oregon coast.

ZONA DE PELIGRO EXTERIOR: Evacue a esta área para todas las advertencias del maremoto o si usted siente un temblor.

MAREMOTO LOCAL (terremoto de Cascadia): Zona de evacuación para un tsunami local de un temblor cerca de la costa de Oregon.

MAREMOTO DISTANTE: Zona de evacuación para un tsunami distante de un temblor lejos de la costa de Oregon.



evacuate away from shoreline areas, then turn on your local broadcast media or AOON weather radio for more information. prompt you to move immediately to high ground. If you hear the 3-minute blast or see a sudden sea level change, first In isolated areas along beaches and bays you may not hear a warning siren. Here, a sudden change of sea level should an announcement over NADA weather radio that the local area bas been put into an official TADAN WARNING. Evacuation for a distant tsunami will generally be indicated by a 3-minute siren blast (if your area has sirens) and

be smaller than that from a local earthquake. Typically, there is time for an official warning and evacuation to safety. A distant tsunami will take 4 hours or more to come ashore. You will feel no earthquake, and the tsunami will generally

Evacuation Centers, which are short-term help centers set up after a disaster occurs. *Assembly areas A are shown on the map. Do not confuse Assembly Areas with

need assistance locating lost family members. you think you have special skills and can help, or if you 4. After evacuation, check with local emergency officials if

structures before anyone can go back into them. Local officials must inspect all flooded or earthquake-damaged channels, and dangerous waves can persist for several hours. an ALL CLEAR from local officals. Tsunamis often follow river 3. Stay away from potentially hazardous areas until you receive

and be prepared! tsunami, it is unlikely that anyone will help you, so make a plan distant tsunami, then help may arrive. In the event of a local enough to be visible from the street. If the emergency is a white (sheet or towel) to the front door knob. Make it large 2. If you need help evacuating, tie something



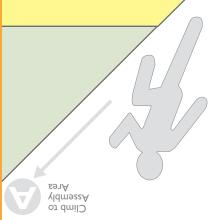
to an Assembly Area.* Follow evacuation signs and arrows 1. Evacuate on foot, if at all possible.

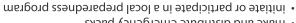
and distant tsunamis WHAT TO DO for both local



Evacuate quickly! be the only warning you have. shaking from the earthquake may national warning system. Ground for an official warning from the earthquake — before there is time within 15 to 20 minutes after the A local tsunami can come onshore

Local tsunamis





ėngis etuor noitsudsvė gniwollof

and be ready to leave the area by

Look for these hazard zone signs

HOS GRASAH IMANUET

- make and distribute emergency packs
 - start a tsunami buddy sytem

in your community

- duct tape, gloves, whistles, plastic bags
- Tools and supplies (pocket knife, shut-off wrench,

How to help with tsunami awareness

- Personal hygiene items (toilet paper, soap, toothbrush)
 - · Rain gear, sturdy footwear, extra clothing. and extra batteries.
 - Portable radio, NOAA weather radio, flashlight,
 - Shelter (tent), sleeping bags, blankets. · Matches in water-proof container or lighter.
 - or other heat source. • Cooking and eating utensils, can opener, Sterno®
 - canned food, baby food, energy bars). Alean tea-ot-teady-to-eat meals,
 - capable of providing 1 gallon per person per day.
 - Water bottle and filtration or treatment supplies medication.
- First-aid supplies, prescriptions and non-prescription
- Local map showing safe evacuation routes to high ground. for each family member:

Assemble emergency kits with at least a 3-day supply

BE PREPARED!

local tsunami) and an undersea earthquake far away from the coast (a distant tsunami). We distinguish between a tsunami caused by an undersea earthquake near the Oregon coast (a

a few waves may have been much higher — as much as 100 feet.

over the last 500 years have been 20-65 feet at the shoreline. However, because of local conditions occur any time, day or night. Typical wave heights from tsunamis occurring in the Pacific Ocean Recent research suggests that tsunamis have struck the Oregon coast on a regular basis. They can

cause great loss of life and property damage. undersea earthquake. As tsunamis enter shallow water near land, they increase in height and can A tsunami is a series of sea waves, usually caused by a displacement of the ocean floor by an

simenust tuode WONN OT TAHW

If you feel an earthquake, a tsunami may be coming...

WHAT TO DO:

- DROP, COVER, HOLD until the earthquake is over; protect yourself
- MOVE IMMEDIATELY INLAND to high ground and away from low-lying coastal areas
- FOLLOW EVACUATION ROUTE SIGNS
- DO NOT WAIT for an offical warning
- GO ON FOOT if at all possible
- DO NOT PACK or delay
- DO NOT RETURN to the beach large waves may continue to come onshore for several hours
- WAIT for an "all clear" from local emergency officials before returning to low-lying areas



CONTACTS

Oregon Emergency Management

3225 State Street, Salem, OR 97301 P.O. Box 14370, Salem, OR 97309-5062 (503) 378-2911

http://www.oregon.gov/OMD/OEM/

Tillamook County Sheriff's Office

5995 Long Prairie Road Tillamook, OR 97141 (503) 842-2561 http://www.tillamooksheriff.org

Netarts-Oceanside Fire District

1235 5th Street Loop Netarts, OR 97143 (503) 842-5900

Oregon Department of Geology and Mineral Industries

800 NE Oregon Street #28, Suite 965 Portland, OR 97232 (971) 673-1555 http://www.oregongeology.org

Nature of the Northwest Information Center

800 NE Oregon Street #28, Suite 177 Portland, OR 97232 (971) 673-2331 http://www.naturenw.org

International Tsunami Information Center

737 Bishop Street, Suite 2200 Honolulu, HI 96813 (808) 532-6422 http://itic.ioc-unesco.org









Funded by the National Oceanic and Atmospheric Administration under NTHMP contract award DG133W07CN0335 through the Oregon Department of Geology and Mineral Industries. Published by the Oregon Department of Geology and Mineral Industries in consultation with Tillamook County Emergency Services officials.



Netarts



This information could save your life –

Please read it and share it with your family and friends.

