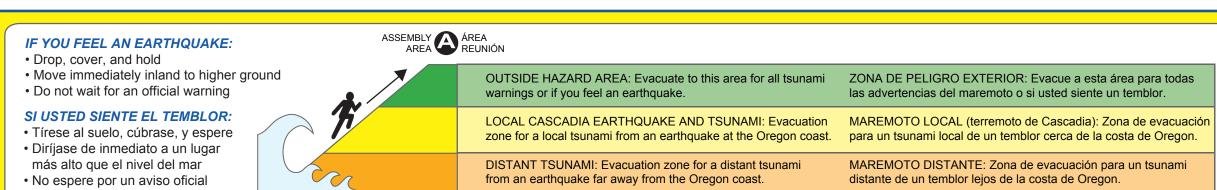
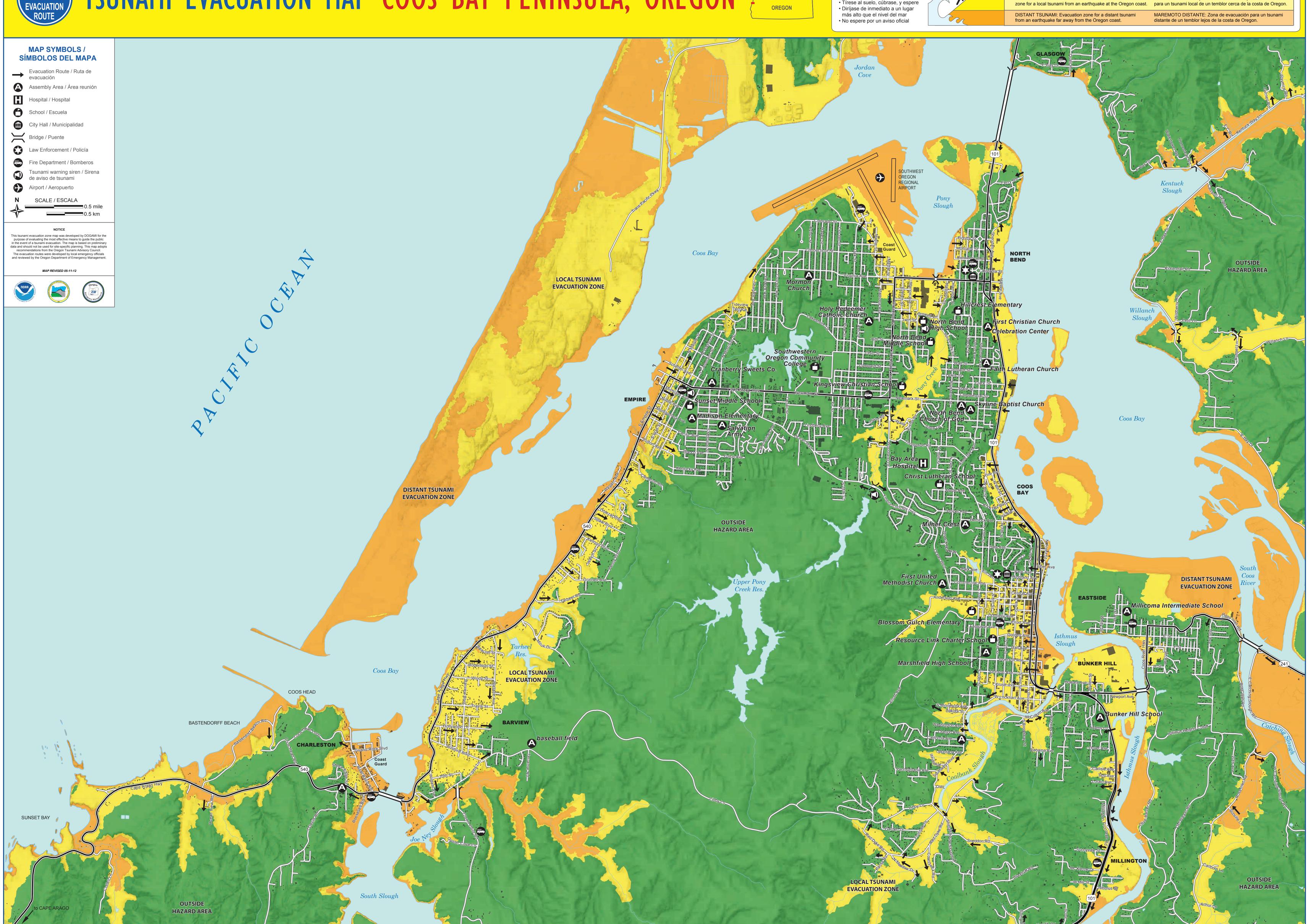


TSUNAMI EVACUATION MAP COOS BAY PENINSULA, OREGON







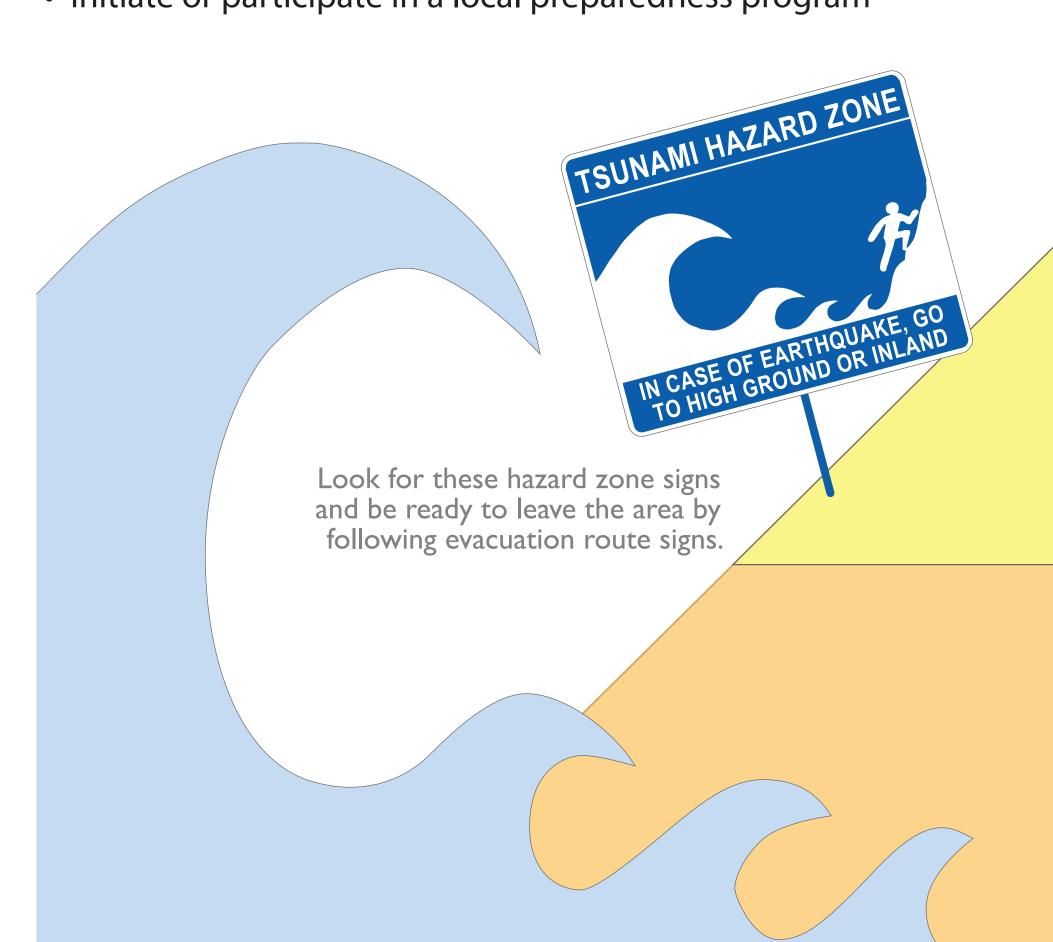
BE PREPARED!

Assemble emergency kits with at least a 3-day supply for each family member:

- Local map showing safe evacuation routes to high ground.
- First-aid supplies, prescriptions and non-prescription medication.
- Water bottle and filtration or treatment supplies capable of providing 1 gallon per person per day.
- Non-perishable food (ready-to-eat meals, canned food, baby food, energy bars).
- Cooking and eating utensils, can opener, Sterno® or other heat source.
- Matches in water-proof container or lighter.
- Shelter (tent), sleeping bags, blankets.
- Portable radio, NOAA weather radio, flashlight, and extra batteries.
- Rain gear, sturdy footwear, extra clothing.
- Personal hygiene items (toilet paper, soap, toothbrush)
- Tools and supplies (pocket knife, shut-off wrench, duct tape, gloves, whistles, plastic bags
- Cash

How to help with tsunami awareness in your community

- start a tsunami buddy sytem
- make and distribute emergency packs
- initiate or participate in a local preparedness program



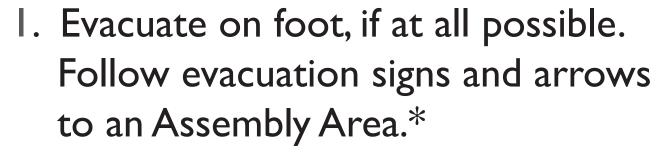
WHAT TO KNOW about tsunamis

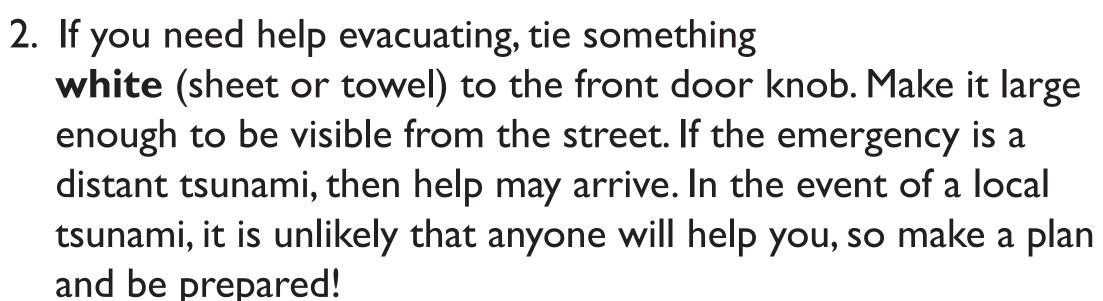
A *tsunami* is a series of sea waves, usually caused by a displacement of the ocean floor by an undersea earthquake. As tsunamis enter shallow water near land, they increase in height and can cause great loss of life and property damage.

Recent research suggests that tsunamis have struck the Oregon coast on a regular basis. They can occur any time, day or night. Typical wave heights from tsunamis occurring in the Pacific Ocean over the last 500 years have been 20–65 feet at the shoreline. However, because of local conditions a few waves may have been much higher — as much as 100 feet.

We distinguish between a tsunami caused by an undersea earthquake near the Oregon coast (a **local** tsunami) and an undersea earthquake far away from the coast (a **distant** tsunami).

WHAT TO DO for both local and distant tsunamis





ROUTE

- 3. Stay away from potentially hazardous areas until you receive an ALL CLEAR from local officals. Tsunamis often follow river channels, and dangerous waves can persist for several hours. Local officials must inspect all flooded or earthquake-damaged structures before anyone can go back into them.
- 4. After evacuation, check with local emergency officials if you think you have special skills and can help, or if you need assistance locating lost family members.

*Assembly areas A are shown on the map. Do not confuse Assembly Areas with Evacuation Centers, which are short-term help centers set up after a disaster occurs.

Local tsunamis

A *local tsunami* can come onshore within 15 to 20 minutes after the earthquake — before there is time for an official warning from the national warning system. Ground shaking from the earthquake may be the only warning you have. Evacuate quickly!

Distant tsunamis

A *distant tsunami* will take 4 hours or more to come ashore. You will feel no earthquake, and the tsunami will generally be smaller than that from a local earthquake. Typically, there is time for an official warning and evacuation to safety.

Evacuation for a distant tsunami will generally be indicated by a 3-minute siren blast (if your area has sirens) and an announcement over NOAA weather radio that the local area has been put into an official TSUNAMI WARNING. In isolated areas along beaches and bays you may not hear a warning siren. Here, a sudden change of sea level should prompt you to move immediately to high ground. If you hear the 3-minute blast or see a sudden sea level change, first evacuate away from shoreline areas, then turn on your local broadcast media or NOAA weather radio for more information.

Climb to

Assembly

Area

P.O. Box 14370, Salem, OR 97309-5062 http://www.oregon.gov/OMD/OEM

CONTACTS

Oregon Emergency Managemen 3225 State Street, Salem, OR 97301

Oregon Department of Geology and Mineral Industries 800 NE Oregon Street #28, Suite 965 Portland, OR 97232

http://www.oregongeology.org

http://www.oregontsunami.org **Nature of the Northwest Information Center** 300 NE Oregon Street #28, Suite 177 Portland, OR 97232

(971) 673-2331 http://www.naturenw.org

International Tsunami Information Center 737 Bishop Street, Suite 2200 Honolulu, HI 96813

> Coos Bay Police Department Coos Bay, OR 97420 (541) 269-8911 http://www.coosbay.org/police/

Coos Bay Fire and Rescue (541) 269-1191 tp://www.coosbay.org/cb/departments/FireRescue.htm

North Bend Police Departmen 835 California Ave North Bend, OR 97459

nttp://www.northbendcity.org/

North_Bend_Oregon_Police_Department.htm North Bend Fire and Rescue

North Bend, Oregon 97444 (541) 756-7757 nttp://www.northbendcity.org North_Bend_Oregon_Fire_Department.htm

Charleston Rural Fire District 92342 Cape Arago Hwy Coos Bay, OR 97423

http://www.charlestonfire.ne Coos County Emergency Managemen Coquille, OR 97423

> Coos County Sheriff's Office Coquille, OR 97423 (541) 396-2106 http://www.co.coos.or.us/sheriff/

(541) 756-8213

If you feel an earthquake, a tsunami may be coming...

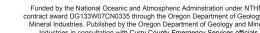
WHAT TO DO:

- DROP, COVER, HOLD until the
- high ground and away from low-lying
- FOLLOW EVACUATION ROUTE SIGNS DO NOT WAIT for an offical warning
- DO NOT PACK or delay
- **DO NOT RETURN** to the beach large waves may continue to come
- VAIT for an "all clear" from local emergency officials before returning to











Coos Bay

OREGON

This information could save your life – with your family and friends.

