




Performance Evaluation of New Orleans and Southeast Louisiana Hurricane Protection System

Data Collection, Management and Datum



Interagency Performance Evaluation Task Force (IPET)













Outline

- Data Collection
- Data Management
- Datum



Data Collection

 The data collection was the first and most important task for IPET to get underway after the hurricane.



Data Collection

- Performance Evaluation requires:
 - Pre-Katrina conditions of the Hurricane
 Protection system (HPS)
 - Events that occurred during Katrina
 - The effects of Katrina on the system.



Data Needed

- Design Documents
- Construction and as-built records
- Profile, topographic, and section surveys
- Inspection Reports
- Field Investigations and Inspections
- Public interviews, forums or meetings
- Levee design heights
- Levee properties
- Aerial Photos, Videos
- Data and analyses by other agencies, private firms
- Time history of surge heights, wind speed/direction, waves
- Photos, videos, measurements of erosion near breaches
- Wall deflections
- Evidence of wall yielding
- Pump Station data (locations, elevations, discharge pool locations, optional discharge directions, performance, operators)
- Sheet-pile tip elevations (design, as-built, measured) for all I-walls
- Pool-to-pool heads during storm
- Any other data and observations relevant to IPET



Data Collection

- Data collected on the system in these three areas will form the basis for the IPET performance evaluation
- Data Collection Plan components
 - Perishable data
 - Background/System data
 - New data



Perishable data

 Even before the IPET was fully formed, an initial team of engineers and scientists were deployed to the New Orleans area to identify and collect the critical data needed to accurately portray the performance of the system with a focus on capturing data that might otherwise be perishable.



Perishable data

- Breach Configurations:
 - locations, depth, width, descriptions, photos, erosion extents, date and time started and date and time fully developed
- Damage Survey Reports:
 - project/site, location, x,y,z, description, photos, date, time, reference point for survey





















London Avenue Canal North Near Robert E. Lee Bridge

Across from Breach



London Avenue Canal North Near Robert E. Lee Bridge

Across from Breach





US Army of Engine

London Avenue Canal North Near Robert E. Lee Bridge

Across from Breach









Breach on Inner Harbor Navigation Canal



1/24/2006



Overtopping along Gulf Intracoastal Waterways





Scour on Mississippi River Gulf Outlet





Scour on Mississippi River Gulf Outlet






Perishable data

- High Water Marks:
 - Observed high water levels, location, x,y,z, description, photos, date, time, reference point for survey
- Time history of events; Timeline of Katrina and Observed System Response
 - Temporal hurricane track, observations: surge, flooding, wave heights, currents (direction, magnitude), pump operation, levee damage, debris in canals (quantity, composition), barges, boats, etc.



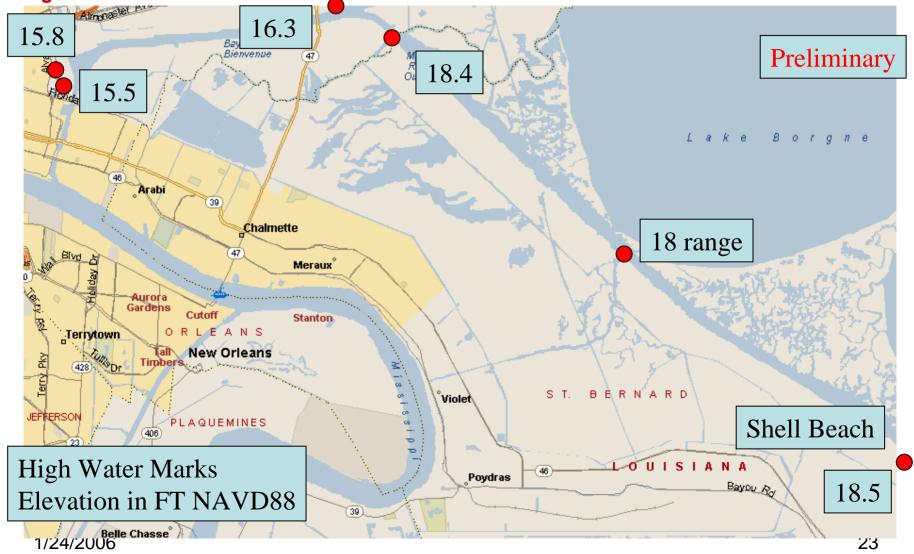
New Orleans



1/24/2006



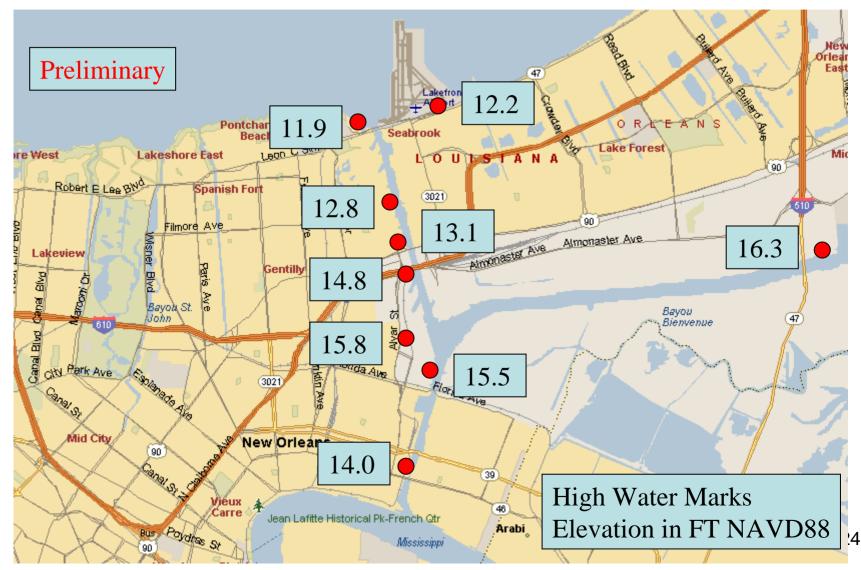
US Army Corps St Bernard and 9th Ward



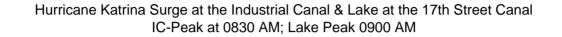


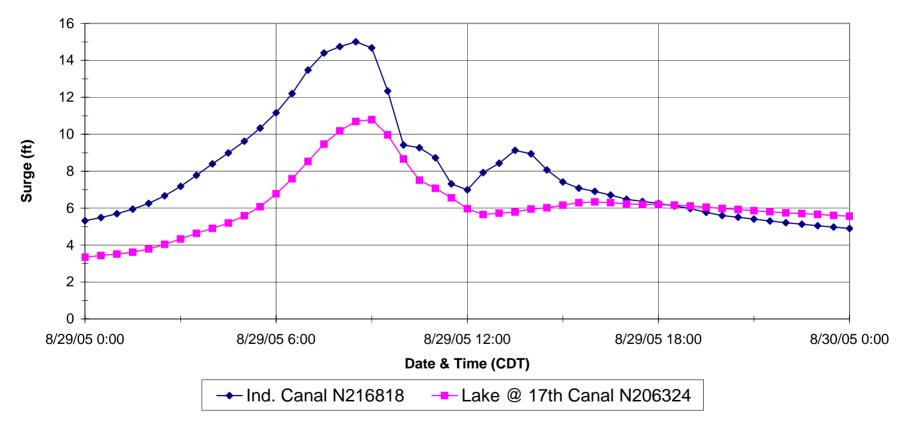
IHNC

US Army Corps of Engineers












Perishable data

- Bottom Profile of Canals (Scour Surveys):
 - Bathymetric surveys, Multi-beam sonar survey project/site, location, x,y,z, description, date, time, reference point for survey
- Eyewitness Accounts of the failures
 - Project/site, location, x,y,z, description, date, time, reference point for survey; Interviews with USACE operators and emergency ops personnel concerning system performance

17th Street - Multi-Beam Sonar Survey

US Army Corps of Engineers



1/24/2006



Background/System data

- Another team was deployed to collect background information:
 - Terrain and geology of the area and the corresponding topographical
 - Geological conditions along the system
 - Hydrological conditions of the area
 - Subsystem configuration (basins)
 - History of the construction, design criteria and approach, actual design documents, the as-built drawings for the system, and the inspection and maintenance records



New Data

- Data collection is a continuing activity:
 - Surveying to support the geodetic vertical datum assessment, the high water marks, and the elevations of specific system components
 - Interviews to support creation of the flooding timeline
 - Cone penetration tests, soil borings and soil laboratory testing to support the structural performance evaluation
 - Pump Station Characterization



Accomplishments to date

US Army Corps of Engineers

- Data Requirements
 Matrix
 - 89 Data items
 - 22 Perishable data items
 - 32 Background data items
 - 35 New data items
 - Source of data
 - Available date
 - Needed by date for each Task
 - Stored in Groove workspace
- Provided in Appendix H of IPET Report 1



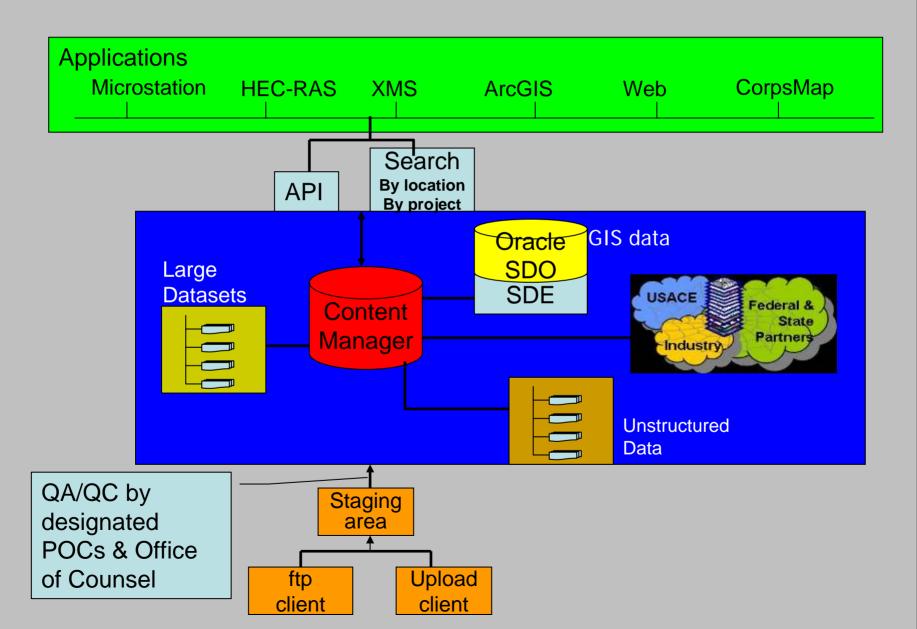
Microsoft Office Excel Worksheet



- Assemble a comprehensive set of data and information about the conditions before and after Hurricane Katrina as well as a complete history of the hurricane protection projects' construction and maintenance.
- This collection of data will serve as the repository for information and analytic results developed throughout the Performance Evaluation.



Data Storage and Management Architecture





Data Repository Taxonomy

US Army Corps of Engineers

Project Names

- Flood Control Mississippi River and Tributaries
- Grand Isle and Vicinity
- Inner Harbor Navigation Canal
- Lake Pontchartrain LA and Vicinity
- Mississippi River Gulf Outlet Channel
- New Orleans to Venice
- Pontchartrain Beach Floodwall-Levee Project
- Southeastern Louisiana Flood Control Project (SELA)
- Westbank in the Vicinity of New Orleans



Data Repository Taxonomy (continued)

- Basemap
- Climate
- Contracts
- Design Memos and Reports
- Field Investigations
- Geology
- Hydrology
- Laboratory Test Data
- Modeling and Assessment
- Periodic Inspections
- Soils
- Structures
- Transmissions



Accomplishments to date

• Public web site – https://ipet.wes.army.mil

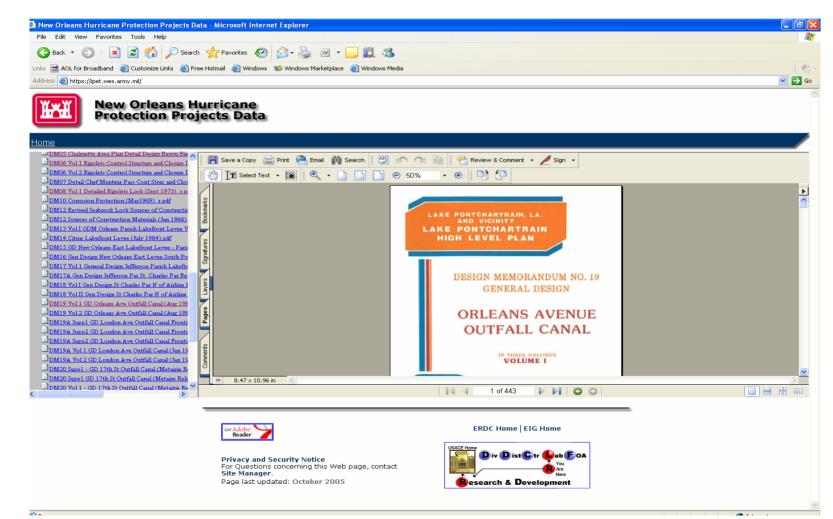
- Opened on Nov. 2, 2005
- Includes link to MVN Electronic Bid Solicitation website
- weekly metrics provided to IPET leadership
- 236 documents posted (as of 12/23/2005)
- Average daily # of hits = 99 (as of 12/23/2005)
- Average weekly number of hits = 635 (as of 12/23/2005)

• IPET Data Repository -https://erdcpw.erdc.usace.army.mil/wel

- access controlled all IPET members have access
- 930 documents posted (as of 12/28/2005)
- 3 primary components:
 - GIS data leverages the CorpsMap corporate database at USACE CPC
 - Unstructured data Microsoft SQL Server database managed by Bentley ProjectWise
 - Large data sets terabyte server connected to Oracle SDO database
- Bentley ProjectWise provides the overall metadata management for all 3 data components



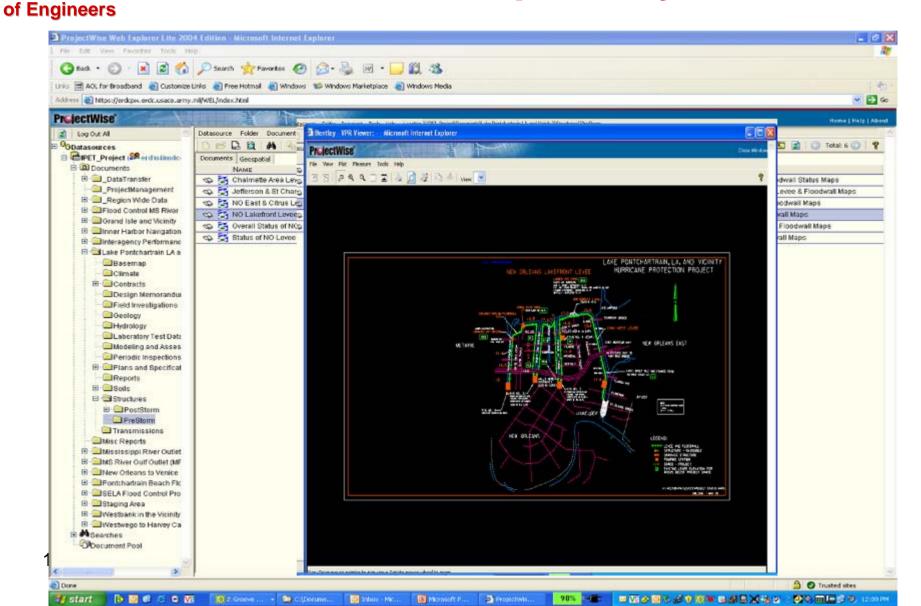
IPET Public Website





US Army Corps

IPET Data Repository





Questions

