



# Navy Proposed Plan for Parcel E-2 Hunters Point Naval Shipyard

City and County of San Francisco Board of Supervisors

Land Use and Economic Development Committee Public Hearing

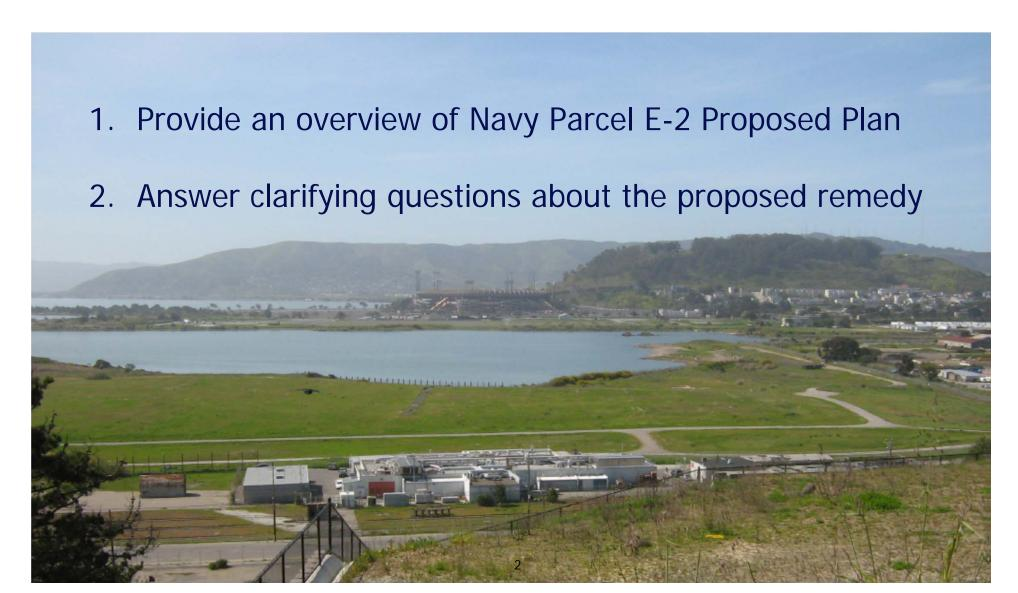
October 24, 2011

Lara Urizar, Navy Remedial Project Manager



#### **Purpose**

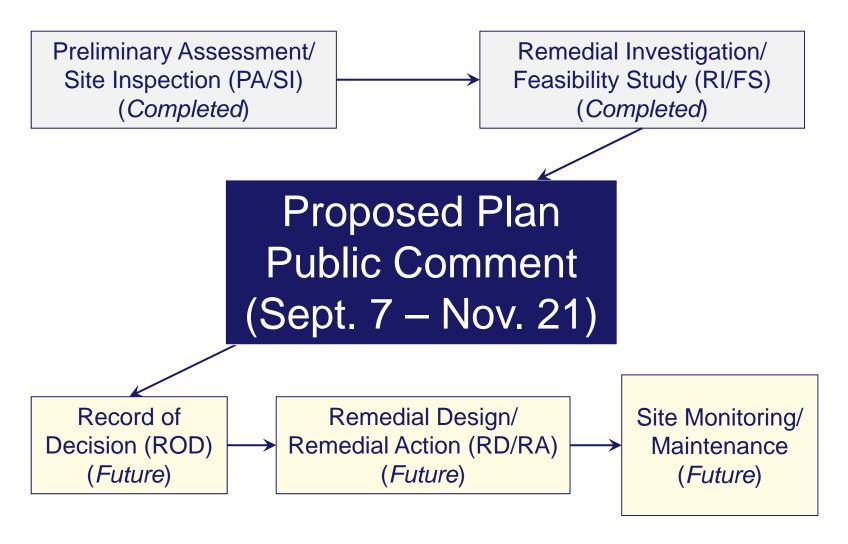






#### The Cleanup Process



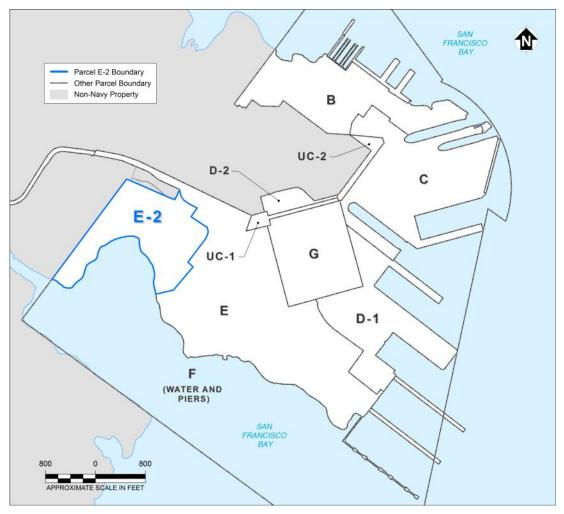




#### **Location of Parcel E-2**



Parcel E-2 is located in the southwest part of Hunters Point Naval Shipyard and includes about 48 acres of shoreline and lowland coastal area.





#### **History of Parcel E-2**




Parcel E-2 was created between the early 1940's and late 1960's by filling along the edges of the bay with various materials, including:

- Soil
- Crushed bedrock
- Dredged sediments
- Construction debris
- Trash and industrial wastes

The next series of slides shows the fill history at Parcel E-2 from 1946 through 1974.



































## What do we know about Parcel E-2?







#### **Previous Investigations at Parcel E-2**



The Navy performed environmental investigations from 1988 through 2008:

- 124 soil borings
- 40 investigation trenches
- 103 groundwater monitoring wells
- 32 soil gas monitoring probes

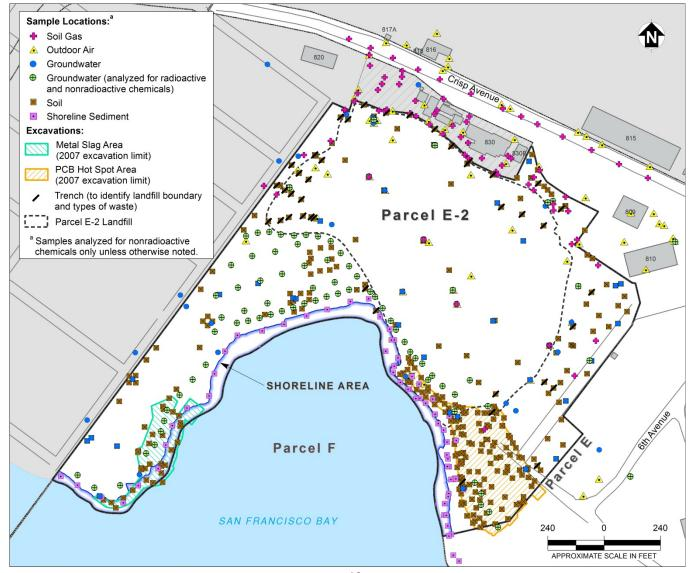
Environmental samples were collected from these borings, trenches, groundwater monitoring wells, and soil gas monitoring probes:

- 1,113 soil samples
- 754 groundwater samples
- 1,220 radiological soil and groundwater samples
- Over 3,000 soil gas samples
- Over 1,700 outdoor air samples



# Previous Investigations at Parcel E-2 (continued)







#### What do we know about the Landfill?




The Parcel E-2 Landfill was created by filling with a variety

of shipyard wastes:

 Construction debris - Wood, steel, concrete, and soil

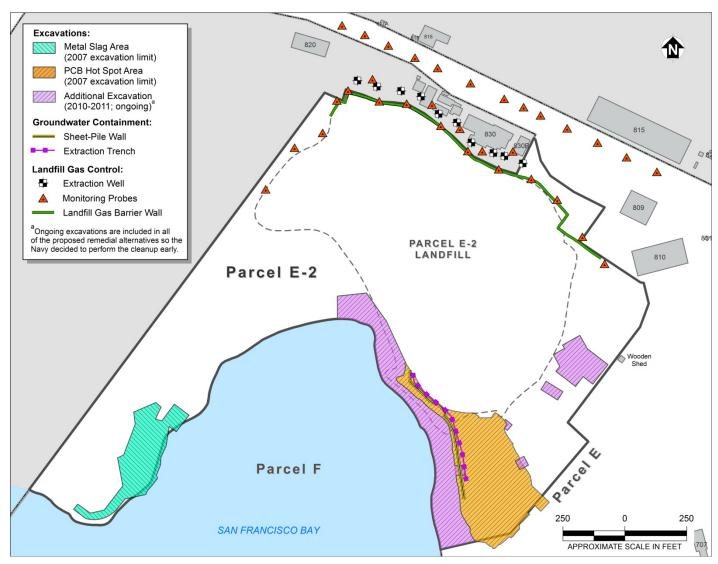
- Municipal-type trash Paper, plastic, glass, and metal
- Industrial waste Sandblast waste, low level radioactive material, paint sludge, solvents, and waste oils with polychlorinated biphenyls (PCBs)





## **Early Cleanup Actions**







## PCB Hot Spot Area – Before (looking northwest)







# PCB Hot Spot Area – After (looking northwest)







#### **Evaluation of Remedial Alternatives**



- Navy evaluated an array of alternatives ranging from full removal of the landfill to containment in place
- Navy prefers a hybrid approach that includes containment of the landfill and excavation of hot spots
- Navy is required to follow federal criteria when evaluating alternatives



#### Comparison Criteria for Alternatives





How the risks are eliminated, reduced, or controlled through treatment, engineering, or institutional controls.



#### Short-term Effectiveness

Protection of human health and the environment during construction and implementation period.



Compliance with Applicable or Relevant and Appropriate Requirements (ARARs)

Federal and state environmental statutes met or grounds for waiver provided.






Maintain reliable protection of human health and the environment over time, once deanup goals are met.



Estimated capital, operation, and maintenance costs of each alternative.





Ability of a remedy to reduce the toxicity, mobility, and volume of the hazardous contaminants present at the site.



#### State Acceptance

Implementability

needed to carry it out.

State concurs with, opposes, or has no comment on the preferred alternative.

Technical and administrative feasibility of a remedy,

including the availability of materials and services



#### Community Acceptance

Community concerns addressed; community preferences considered





#### **Preferred Alternative**



- Excavate and dispose of soil hot spot areas
- Install protective liner and soil cover over landfill and adjacent areas

Install underground barriers (slurry walls) to limit contaminated

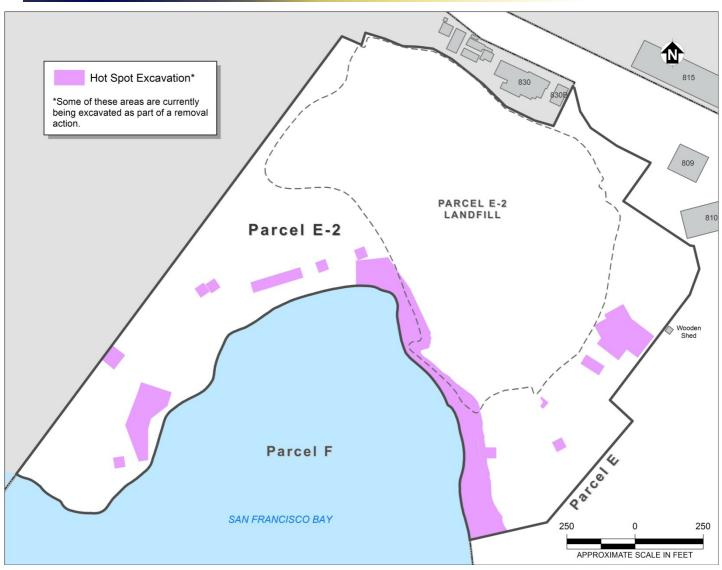
groundwater flow to the Bay

- Remove and treat landfill gas
- Build a shoreline revetment (rock wall)
- Build new wetlands
- Monitor and maintain the remedy
- Maintain the area as open space – the designated land use



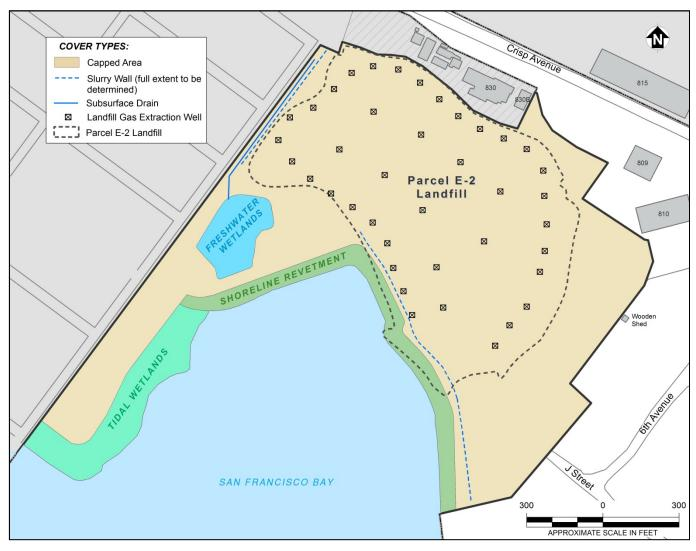










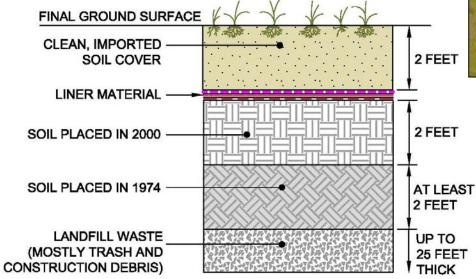






Existing Landfill Cap (surface of future cap will look similar)





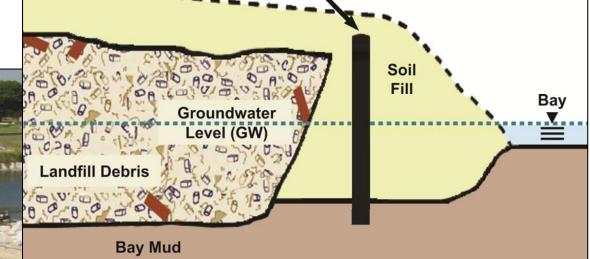
Schematic of Future Landfill Cap



**Landfill Cap** 



Cross-Section of Slurry Wall Between Landfill and Bay




Soil-Bentonite Slurry Wall


Landfill Debris
Bay Mud

Typical Bentonite Slurry Trench Prior to Backfill with Soil-Bentonite Mixture









**Tidal Wetlands** 

**Shoreline Revetment** 



#### Why is this the Preferred Alternative?



The landfill can be safely contained because the Navy's investigations show that:

- Landfill waste is similar to other closed military landfills around the Bay
- Buried dials with glow-in-the-dark radium paint can be safely managed in place
- Groundwater does not pose a major risk to humans or wildlife

Closure in place is consistent with EPA national policy for large landfills



# Why is this the Preferred Alternative? (continued)



The preferred alternative was identified instead of a full excavation alternative because it would:

- Reduce long-term risks sooner
- Remove soil hot spots that present the most risk
- Safely contain the landfill using proven technology
- Present fewer short-term risks to workers and local community



## Preferred Alternative Design Considerations



If the preferred alternative is selected, the Navy will design and build the final remedy to:

- Control potential liquefaction following an earthquake
- Treat landfill gas with the most appropriate technology
- Protect against flooding from a potential rise in sea level
- Provide pedestrian access



#### **Next Steps**



- Proposed Plan public comments due Nov 21, 2011
- Draft Record of Decision (ROD) document in early 2012
  - ROD will include responses to public comments
  - ROD will select the final remedy for Parcel E-2
- Design and build the final remedy for Parcel E-2 (Remedial Design/Remedial Action) starting in 2013



#### **How to Provide Comments**



#### Mail, e-mail, or fax comments to:

#### Mr. Keith Forman

**BRAC Environmental Coordinator** 

Department of the Navy

**BRAC Program Management Office West** 

1455 Frazee Road, Suite 900

San Diego, CA 92108-4310

Phone: (619) 532-0913

Fax: (619) 532-0995

Email: keith.s.forman@navy.mil

#### Provide comments no later than Nov 21, 2011



#### **Project Contacts**



#### Contacts for Hunters Point Naval Shipyard

#### Mr. Keith Forman

BRAC Environmental Coordinator
Department of the Navy
BRAC Program Management Office West
1455 Frazee Road, Suite 900
San Diego, CA 92108-4310
(619) 532-0913
keith.s.forman@navy.mil

#### Mr. Craig Cooper

Project Manager
U.S. EPA, Region 9
75 Hawthorne Street
San Francisco, CA 94105
(415) 947-4148
cooper.craig@epa.gov

#### Dr. Ryan Miya

Project Manager
Department of Toxic Substances Control
700 Heinz Avenue, Suite 200
Berkeley, CA 94710
(510) 540-3775
RMiya@dtsc.gov

#### Mr. Ross Steenson/Ms. Tina Low

Project Managers
San Francisco Bay
Regional Water Quality Control Board
1515 Clay Street, Suite 1400
Oakland, CA 94612
(510) 622-2258/5682
rsteenson@waterboards.ca.gov
tlow@waterboards.ca.gov



#### **Additional Information**



 Information Repositories contain the Proposed Plan and the supporting project documents:

San Francisco Main Library 100 Larkin Street, Government Information Center, 5<sup>th</sup> Floor San Francisco, CA 94102 (415) 557-4500

Hunters Point Naval Shipyard Office Trailer 690 Hudson Street San Francisco, CA 94124

The Proposed Plan can also be found at: www.bracpmo.navy.mil