Prepared for National Marine Fisheries Service Office of Protected Resources Prepared by Department of the Navy

# Southern California Range Complex Monitoring Plan

FINAL

09 January 2009

This Monitoring Plan is submitted to NMFS in support of the Taking and Importing Marine Mammals; U.S. Navy Training in the Southern California Range Complex; Final Rule

AND

Biological Opinion on the U.S. Navy's Training in the Southern California Range Complex



[THIS PAGE INTENTIONAL BLANK]

Front page photo: Blue whale observed in offshore waters of Southern California

Photo By: Office of Protected Resources, Southwest Fisheries Science Center, National Marine Fisheries Service

#### **EXECUTIVE SUMMARY**

The SOCAL Range Complex Monitoring Plan proposes monitoring goals for marine mammals and sea turtles that are unique with regard to their breadth as well as their focus on potential impacts of MFAS and underwater explosions on marine mammals and sea turtles.

To accomplish these goals, the Navy will use similar methods of implementation and data analysis which have demonstrated success in comparable monitoring programs studying the effects of anthropogenic sound on marine animals.

The SOCAL Range Complex Monitoring Plan has been designed as a collection of focused "studies" to gather data that will allow NMFS to attempt to address the following questions which are described fully in the following sections:

Question 1. Are marine mammals and sea turtles exposed to mid-frequency active sonar (MFAS), especially at levels associated with adverse effects (i.e., based on NMFS' criteria for behavioral harassment, TTS, or PTS)? If so, at what levels are they exposed?

Question 2. If marine mammals and sea turtles are exposed to MFAS in SOCAL, do they redistribute geographically as a result of continued exposure? If so, how long does the redistribution last?

Question 3. If marine mammals and sea turtles are exposed to MFAS, what are their behavioral responses to various levels?

Question 4. What are the behavioral responses of marine mammals and sea turtles that are exposed to explosives at specific levels?

Question 5. Is the Navy's suite of mitigation measures for MFAS and explosives (e.g., PMAP, major exercise measures agreed to by the Navy through permitting) effective at avoiding TTS, injury, and mortality of marine mammals and sea turtles?

Monitoring methods proposed for the SOCAL Range Complex include a combination of research elements designed to support both Range Complex specific monitoring, and contribute information to a larger Navy-wide program. These research elements include visual surveys from vessel or airplanes, passive acoustic monitoring (PAM), marine mammal observers (MMO), and marine mammal tagging.

In addition to the U.S. Pacific Fleet funded initiative, the Chief of Naval Operations (CNO) Environmental Readiness Division and the Office of Naval Research (ONR) have developed a coordinated Science & Technology and Research & Development program focused on marine mammals and sound. Total investment in this program for FY08 was \$26 million and FY09 funding forecast to be \$22 million. Continued funding at levels greater than \$14 million is foreseen in subsequent years. Several significant projects relative to Navy operational impact or lack of impact to marine mammals are currently funded and ongoing within SOCAL. The SOCAL Monitoring Plan will integrate elements and data from these region specific studies into this Plan as appropriate.

#### FINAL 09 January 2009

## Table ES-1. Summary of proposed monitoring studies and level of effort in support of the SOCAL Monitoring Plan.

STUDY 1,3, 4 (exposures and behavioral responses)											
	FY09		FY10		FY11		FY12		FY13		
Aerial Surveys	Award monitoring contract, develop standard operating procedures (SOP), obtain permits; Portions of major, intermediate level, or Unit Level Training (ULT) mid-frequency active sonar (MFAS) exercises, and offshore detonation events	iement (AMR)	Portions of major, intermediate level, or ULT MFAS exercises, and offshore detonation events		Portions of major, intermediate level, or ULT MFAS exercises, and offshore detonation events	AMR	Portions of major, intermediate level, or ULT MFAS exercises, and offshore detonation events		Portions of major, intermediate level, or ULT MFAS exercises, and offshore detonation events		
Marine Mammal Observers (MMO)	Opportunistic as staff and SOP developed; minimum intermediate level or ULT MFAS exercises	E MANAG SSMENT	Intermediate level or ULT MFAS exercises	AMR	Intermediate level or ULT MFAS exercises		Intermediate level or ULT MFAS exercises		Intermediate level or ULT MFAS exercises		
Vessel surveys (study 3, 4 only)	Award monitoring contract, develop SOP, obtain permits; Portions of major or intermediate level MFAS exercises including offshore detonation events	ADAPTIVE MANAGEMENT REASSESSMENT (AMR)	Portions of major or intermediate level MFAS exercises including offshore detonation events		Portions of major or intermediate level MFAS exercises including offshore detonation events		Portions of major or intermediate level MFAS exercises including offshore detonation events		Portions of major or intermediate level MFAS exercises including offshore detonation events		
Marine Mammal Tagging (1, 3)	Award monitoring contract, develop SOP (Studies 1,2,3)		Conduct opportunistic marine mammal tagging		Conduct opportunistic marine mammal tagging		Conduct opportunistic marine mammal tagging		Complete tag analysis and reporting		
	ohic redistribution)										
Aerial Surveys Before And After Training	Award monitoring contract, develop SOP, obtain permits; Portions of major, intermediate level, or ULT MFAS exercises		Portions of major, intermediate level, or ULT MFAS exercises		Portions of major, intermediate level, or ULT MFAS exercises		Portions of major, intermediate level, or ULT MFAS exercises		Portions of major, intermediate level, or ULT MFAS exercises		
Passive Acoustics Monitoring (PAM)	Award monitoring contract, develop SOP, obtain permits; Order devices and determine best location; integrate SOAR M3R classification data for beaked whales (BW)	AMR	Install minimum 2 autonomous devices in the SOCAL study area and begin recording; integrate SOAR M3R classification data (BW)	AMR	Continue recording from devices; Begin data analysis; integrate SOAR M3R classification data (BW and other species if available)	AMR	Continue recording from devices and data analysis; integrate SOAR M3R classification data (BW and other species if available)	AMR	Data Analysis and continue recording from devices and data analysis; integrate SOAR M3R classification data (BW and other species if available)		
Marine Mammal Tagging	Award monitoring contract, develop SOP, obtain permits		Conduct opportunistic marine mammal tagging		Conduct opportunistic marine mammal tagging		Conduct opportunistic marine mammal tagging		Complete tag analysis and reporting		
STUDY 5 (mitigati	on effectiveness)										
MMO/ Lookout Comparison	Opportunistic as staff and SOP developed; minimum intermediate or ULT	2	Intermediate or ULT MFAS exercises	~	Intermediate level or ULT MFAS exercises	2	Intermediate level or ULT MFAS exercises	2	Intermediate level or ULT MFAS exercises		
Aerial Surveys Before And After Training	Portions of major or intermediate MFAS exercises	ΑM			Portions of major or intermediate MFAS exercises	AM	Portions of major or intermediate MFAS exercises	ΑM	Portions of major or intermediate MFAS exercises		
FY Commitment:	FY09 -120 hrs aerial survey (approx. 20 aerial survey days at 6 hrs/day) -60 hours vessel survey (approx. 5 days at 12 hrs/day) -36 hrs MMO (approx. 3 days at 12 hrs/day) - integrate existing PAM	-120 days -72 days -72 -use min	FY10 -120 hrs aerial survey (20 days) -72 hrs vessel survey (6 days) -72 hours MMO (6 days) -use existing PAM; deploy min. 2 PAM buoys -tagging		hrs aerial survey (20 -120 hrs aerial survey -72 hrs vessel survey -72 hours MMO -use existing PAM; deploy existing PAM; deploy 2 PAM buoys -72 hours MMO -use existing PAM; deploy -tagging		FY12 -120 hrs aerial survey -72 hrs vessel survey -72 hours MMO -use existing PAM; deploy min. 2 PAM bottom buoys -tagging		-1 -7 -7	FY13 -120 hrs aerial survey -72 hrs vessel survey -72 hours MMO -use existing PAM; deploy min. 2 PAM bottom buoys	

#### FINAL 09 January 2009

	NMFS research objectives					
Monitoring element	Q1 MFAS	Q2	Q3 MFAS	Q4 Explosive	Q5 Mitigation	
	exposure assessment	Geographical redistribution	behavioral response	exposure assessment	effectiveness	
Aerial Survey				$\checkmark$		
Marine Mammal Observers (MMO)						
Vessel Survey	$\checkmark$					
Tagging- Satellite Tags	$\checkmark$				С	
Tagging- Acoustic Tags					С	
Passive Acoustics Monitoring (PAM)	С		С	С	С	
Other Technology / Technique	TBD	TBD	TBD	TBD	TBD	

#### Table ES-2. Breakdown of monitoring elements by NMFS research objectives.

 $\sqrt{}$  = primary Plan support

C = contributory support

(possibly unique to SOCAL with M3R and other CNO N45 funded marine mammal research ongoing in this area)

TBD = to be determined in future iterations of the Plan

**Q1 = Question 1 MFAS exposure assessment**: Are marine mammals and sea turtles exposed to midfrequency active sonar (MFAS), especially at levels associated with adverse effects (i.e., based on NMFS' criteria for behavioral harassment, TTS, or PTS)? If so, at what levels are they exposed?

**Q2 = Question 2 Geographical redistribution**: If marine mammals and sea turtles are exposed to MFAS in SOCAL, do they redistribute geographically as a result of continued exposure? If so, how long does the redistribution last?

**Q3 = Question 3 MFAS behavioral response**: If marine mammals and sea turtles are exposed to MFAS, what are their behavioral responses to various levels?

**Q4 = Question 4 Explosive exposure assessment**: What are the behavioral responses of marine mammals and sea turtles that are exposed to explosives at specific levels?

**Q5 = Question 5 Mitigation effectiveness**: Is the Navy's suite of mitigation measures for MFAS and explosives (e.g., PMAP, major exercise measures agreed to by the Navy through permitting) effective at avoiding TTS, injury, and mortality of marine mammals and sea turtles?

# TABLE OF CONTENTS

EXECUTIVE SUMMARYii
INTRODUCTION1
NAVY-WIDE INTEGRATED COMPREHENSIVE MONITORING PROGRAM (ICMP)
SOCAL IMPLEMENTATION PLAN
SOCAL RANGE COMPLEX MONITORING PLAN6
MONITORING PLAN OBJECTIVES
Marine Species Under Consideration
Monitoring Plan Research Elements 10
Visual Surveys- Vessel, Aerial, Or Shore-Based 10
Passive Acoustic Monitoring (PAM)
Marine Mammal Monitoring On Navy Ranges (M3R)
Other PAM
Marine Mammal Observer On Navy Ships14
Marine Mammal Tagging
OTHER POTENTIAL MONITORING ELEMENTS FOR FUTURE CONSIDERATION
MONITORING PLAN STUDY DESCRIPTIONS
STUDY 1: ARE MARINE MAMMALS AND SEA TURTLES EXPOSED TO MID-FREQUENCY ACTIVE SONAR (MFAS)?
IF SO, AT WHAT LEVELS ARE THEY EXPOSED?
STUDY 2: IF MARINE MAMMALS AND SEA TURTLES ARE EXPOSED TO MFAS IN THE SOCAL RANGE COMPLEX,
DO THEY REDISTRIBUTE GEOGRAPHICALLY AS A RESULT OF CONTINUED EXPOSURE? IF SO, HOW LONG DOES THE
REDISTRIBUTION LAST?
STUDY 3: IF MARINE MAMMALS AND SEA TURTLES ARE EXPOSED TO MFAS, WHAT ARE THEIR BEHAVIORAL
RESPONSES TO VARIOUS LEVELS?
STUDY 4: What are the behavioral responses of marine mammals and sea turtles that are
EXPOSED TO EXPLOSIVES?
STUDY 5: IS THE NAVY'S SUITE OF MITIGATION MEASURES EFFECTIVE AT AVOIDING INJURY AND MORTALITY OF
MARINE MAMMALS AND SEA TURTLES?
IMPLEMENTATION – ANALYSIS – REPORTING
SOCAL RANGE COMPLEX MONITORING PLAN IMPLEMENTATION AND ANALYSIS
ICMP AND RELATIONSHIP TO SOCAL RANGE COMPLEX MONITORING PROGRAM
Analysis And Reporting
ADAPTIVE MANAGEMENT
Background
Adaptive Management Implementation
APPENDIX A- ADDITIONAL NAVY RESEARCH AND OTHER STUDIES
NAVY FUNDED MARINE MAMMAL RESEARCH PROGRAM
NAVY FUNDED (CNO N45/ONR R&D S&T) SCIENCE PROJECTS WITHIN SOUTHERN CALIFORNIA . 36
LITERATURE CITED

FINAL 09 January 2009

# LIST OF FIGURES

Figure 1. Southern California (SOCAL) Range Complex and major underwater geographical features (From DoN, 2008)
Figure 2. Integrated Comprehensive Monitoring Plan – Navy-wide Map of Ranges where data collection is expected to occur
Figure 3. Southern California Anti-submarine Warfare Range (SOAR) and associated underwater tracking hydrophones
Figure 4. Proposed offshore regions within Southern California proposed as initial focus areas for the SOCAL Range Complex Monitoring Plan

# LIST OF TABLES

Table ES-1. Summary of proposed monitoring studies and level of effort in support of the SOCAI
Monitoring Planii
Table ES-2. Breakdown of monitoring elements by NMFS research objectivesiv
Table 1. Summary of Marine Mammal Species in Southern California

# LIST OF ACRONYMNS

AMR ARP ASW ATOC BOMBEX CalCOFI CNES CNO DoD DEIS DOEIS DON	Adaptive Management Review acoustic recording package anti-submarine warfare Acoustic Thermometry of Ocean Climate Bombing Exercise California Cooperative Oceanic Fisheries Investigation Centre National d'Etudes Spatiales Chief of Naval Operations Department of Defense Draft Environmental Impact Statement Draft Overseas Environmental Impact Statement Department of the Navy
DTAG	digital acoustic recording tag
ESA	Endangered Species Act
FLIP	Floating Instrument Platform
FY	fiscal year
GAM	Generalized Additive Models
GPS	global positioning system
GUNEX HARP	Gunnery Exercise, Surface-to-Surface high-frequency acoustic recording package
HQ	headquarters
ICMP	Integrated Comprehensive Monitoring Program
ITA	Incidental Take Authorization
LOA	Letter of Authorization
M3R	Marine Mammal Monitoring on Navy Ranges
MFAS	mid-frequency active sonar
MISSILEX	Missile Exercise, Surface-to-Surface
MMO	marine mammal observer
MMPA	Marine Mammal Protection Act
NMFS	National Marine Fisheries Service
NOAA	National Oceanographic and Atmospheric Administration
NUWC	Naval Undersea Warfare Center
ONR	Office of Naval Research
PAM	passive acoustic monitoring
PMAP	Protective Measures Assessment Protocol
POES PTS	Polar-orbiting Operational Environmental Satellites
R&D	permanent threshold shift
SCORE	research and development Southern California Offshore Range
SERDP	Strategic Environmental Research and Development Program
SINKEX	Sinking Exercise
SIO	Scripps Institute of Oceanography
SOAR	Southern California Offshore ASW Range
SOCAL	Southern California
SPORTS	Sonar Positional Reporting System
SPOT	Smart Position or Temperature Transmitting Tag
	Surveillance Towed Array Sensor System Low Frequency Active
SWFSC	Southwest Fisheries Science Center
TTS	temporary threshold shift

#### INTRODUCTION

The U.S. Navy has developed this Southern California (SOCAL) Range Complex (**Figure 1**) Monitoring Plan to provide marine mammal and sea turtle monitoring as required under the Marine Mammal Protection Act (MMPA) of 1972 and the Endangered Species Act (ESA) of 1973.

In order to issue an Incidental Take Authorization (ITA) for an activity, Section 101(a) (5) (a) of the MMPA states that National Marine Fisheries Service (NOAA/NMFS) must set forth *"requirements pertaining to the monitoring and reporting of such taking"*. The MMPA implementing regulations at 50 CFR Section 216.104 (a) (13) note that requests for Letters of Authorization (LOAs) must include the suggested means of accomplishing the necessary monitoring and reporting that will result in increased knowledge of the species and of the level of taking or impacts on populations of marine mammals that are expected to be present (NOAA/NMFS, 2005).

While the Endangered Species Act (ESA) does not have specific monitoring requirements, recent Biological Opinions issued by National Marine Fisheries Service (NMFS) have included terms and conditions requiring the Navy to develop a monitoring program.

Additional Navy funded research and development (R&D) studies and ancillary research collaborations with academia and other institutions will be integrated as possible to enhance the available data, and will be used in part to address objectives of a larger Navy-wide initiative discussed in this Plan. Lastly, as an adaptive management strategy, the SOCAL Range Complex Monitoring Plan will integrate elements from Navy-wide marine mammal research into the regional monitoring and data analysis proposed in this Plan when new technologies and techniques become available.

FINAL 09 January 2009

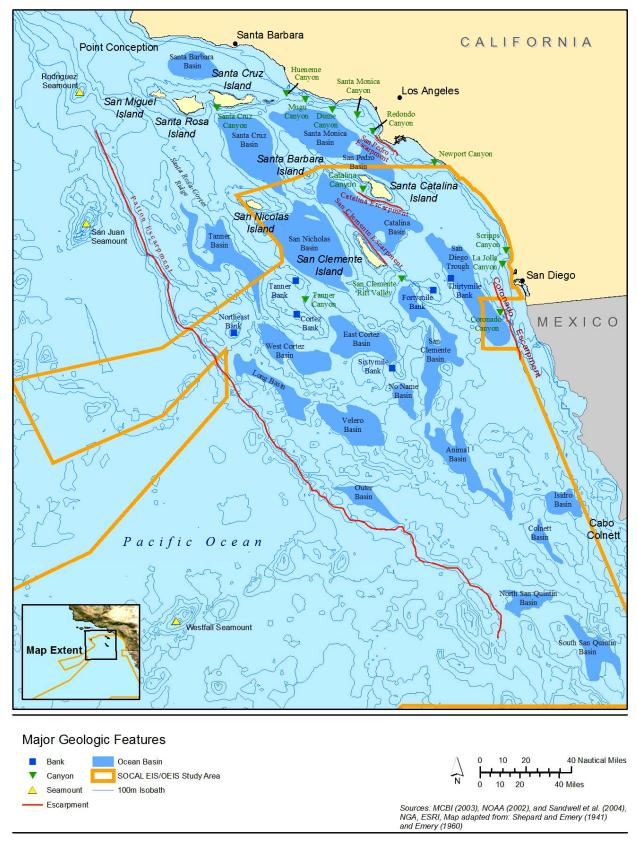


Figure 1. Southern California (SOCAL) Range Complex and major underwater geographical features (From DoN, 2008).

#### NAVY-WIDE INTEGRATED COMPREHENSIVE MONITORING PROGRAM (ICMP)

The Integrated Comprehensive Monitoring Program (ICMP) is Navy-wide and will provide an overarching structure and coordination that compiles data from all Navy range specific monitoring plans (**Figure 2**).

In addition to the SOCAL Range Complex monitoring plan, a number of other Navy range complex monitoring plans are being developed for protected marine species, primarily marine mammals and sea turtles, as part of the environmental planning and regulatory compliance process associated with a variety of training actions in those regions. Goals of these monitoring plans are to assess the impacts of training activities on marine species and effectiveness of the Navy's current mitigation practices. Ranges with the largest amount of operations will be prioritized for monitoring based on availability of both funding and scientific resources. These include the Atlantic Fleet Active Sonar Training Range (AFAST), Hawaii Range Complex (HRC), and SOCAL Range Complex.

The SOCAL Range Complex plan is one component of the ICMP and the studies outlined here will also be implemented in various combinations within other range complexes (**Figure 2**). The overall objective of the ICMP is to assimilate relevant data collected across Navy range complexes in order to answer questions pertaining to the impact of mid-frequency active sonar (MFAS) and underwater explosive detonation on marine mammals and sea turtles.

The primary objectives of the ICMP are to:

- Monitor and assess the effects of Navy activities on protected marine species;
- Ensure that data collected at multiple locations is collected in a manner that allows comparison between and among different geographical locations;
- Assess the efficacy and practicality of monitoring and mitigation techniques;
- Add to the overall knowledgebase of marine species, and the effects or lack of effects of Navy activities on marine species.

Operational components of the ICMP are still in development and will be finalized after February 2009. These include defining organizational responsibilities including flow diagrams of Navy funding, program coordination, and oversight responsibilities; identifying optimum monitoring strategies; identifying region specific monitoring that has applicability for all Navy ranges; seeking collaboration with non-Navy government and academic scientists in monitoring review via an "expert team" concept; and defining appropriate level of statistical analysis and data set management leveraged across multiple Range Complex Monitoring Plans. Working toward an approach that allows data to be compared across Range Complex and identifying the appropriate level of statistical power required to address basic monitoring plan research objects, along with selecting the best analysis strategy, is a critical short term task of the ICMP.

Given the relatively new direction and design of the Navy-wide ICMP, specific details of the ICMP will be promulgated as they are finalized in a separate report from the current range complex monitoring plans. During the Adaptive Management Reassessment of the SOCAL Range Complex Monitoring Plan (discussed later in this report), Plan monitoring elements may be adjusted based on direction of the ICMP and with concurrence of NMFS.

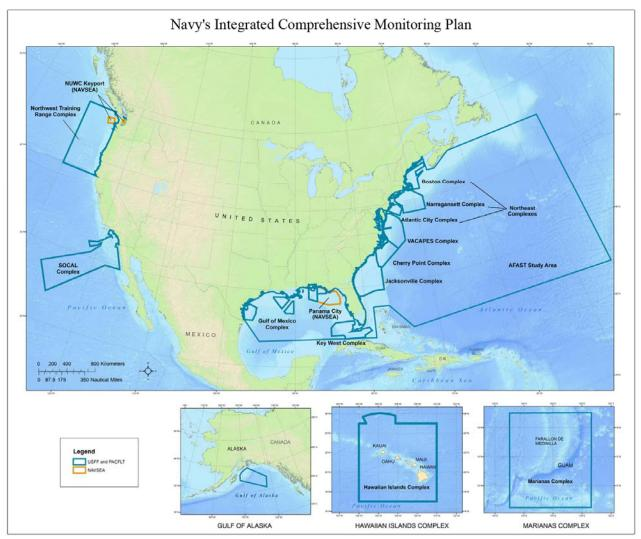


Figure 2. Integrated Comprehensive Monitoring Plan – Navy-wide Map of Ranges where data collection is expected to occur.

Details to be determined as compliance documents are finalized

#### SOCAL IMPLEMENTATION PLAN

Design of the SOCAL Monitoring Plan represents part of a new Navy-wide and SOCAL regional assessment. As with any new program, there are many coordination, logistic, and technical details that continue to be refined. The scope of this Monitoring Plan is to layout the background for SOCAL monitoring, as well as define initial procedures to be used in meeting certain study objectives derived from NMFS-Navy negotiations.

As a compliment to this Plan, a more detailed SOCAL Implementation Plan will be drafted prior to March 2009 to incorporate all the various technical details required to begin monitoring. This Implementation Plan will initially describe all of the procedures, protocols, and standard operating procedures germane to each particular monitoring element selected for use within SOCAL.

The first iteration of the SOCAL Implementation Plan will cover the period from 01 February 2009 until 30 September 2009 (the end of FY 2009). The goal is to make the Implementation Plan a living document with frequent revisions during this time period to incorporate new procedures as identified, or correct previous assumptions if a better technical approach is recommended. Eventually, through the ICMP process, a more comprehensive Navy-wide Implementation Plan will either be derived, or used to standardize Range Complex specific Implementation Plans for FY10 to FY13. Information from the SOCAL Implementation Plan, as updated through the end of FY09 can be used to provide feedback on potential procedures to implement within the ICMP in terms of practicality, feasibility, logistics, and cost-benefit analysis. A review of the Implementation Plan will also be incorporated into the proposed annual reassessment of the entire SOCAL Monitoring Plan described later.

# SOCAL RANGE COMPLEX MONITORING PLAN

# MONITORING PLAN OBJECTIVES

The SOCAL Range Complex Monitoring Plan has been designed as a collection of focused *"studies"* to gather data that will allow us to attempt to address the following questions which are described fully in the following sections:

- 1. Are marine mammals and sea turtles exposed to mid-frequency active sonar (MFAS), especially at levels associated with adverse effects (i.e., based on NMFS' criteria for behavioral harassment, TTS, or PTS)? If so, at what levels are they exposed?
- 2. If marine mammals and sea turtles are exposed to MFAS in SOCAL, do they redistribute geographically as a result of continued exposure? If so, how long does the redistribution last?
- 3. If marine mammals and sea turtles are exposed to MFAS, what are their behavioral responses to various levels?
- 4. What are the behavioral responses of marine mammals and sea turtles that are exposed to explosives at specific levels?
- 5. Is the Navy's suite of mitigation measures for MFAS and explosives (e.g., Protective Measures Assessment Protocol (PMAP), major exercise measures agreed to by the Navy through permitting) effective at avoiding TTS, injury, and mortality of marine mammals and sea turtles?

# MARINE SPECIES UNDER CONSIDERATION

There are 41 potential marine mammal species or separate stocks with possible or confirmed occurrence in the marine waters off Southern California and within the SOCAL Range Complex. There are 34 cetacean species (whales, dolphins, and porpoises), six pinnipeds (sea lions, fur seals and true seals) and one sea otter species (**Table 1**).

There are several sources of information on Southern California marine mammals and sea turtles, including the NMFS Stock Assessment Reports for marine mammals, and the Navy's Southern California Range Complex Range Complex FINAL Environmental Impact Statement (EIS)\ Overseas Environmental Impact Statement (OEIS).

The NMFS U.S. Pacific Stock Assessment Reports are prepared annually and available at:

# http://www.nmfs.noaa.gov/pr/sars/

The SOCAL Range Complex DEIS\ DOEIS also contains a summary of the scientific literature on animal distribution and likely occurrence within Southern California marine waters (DoN, 2008).

#### http://www.socalrangecomplexeis.com

In addition, Barlow and Forney (2007) contains the latest cetacean density estimates for multiple species within California based on NMFS ship surveys through 2005. Not all species are regularly observed within Southern California and may represent rare, infrequent or extralimital occurrences (Forney and Barlow, 1998). **Table 1** presents a generalized discussion of likely occurrence within Southern California.

This SOCAL Range Complex Monitoring Plan has been designed to attempt gathering data on all species of marine mammals and sea turtles observed in the SOCAL study area. However, the Navy will prioritize monitoring efforts for species based on regulatory requirement due to ESA-listing, and on beaked whale species where MFAS use and strandings have been linked in certain circumstances. Of note, all of the beaked whale strandings and association with MFAS have been in specific geographic locations of the Atlantic Ocean (Bahamas, Canary Islands) and Mediterranean Sea (Greece). There have been no beaked whale atypical mass strandings associated with MFAS use on U.S. Navy Range Complexes within the Atlantic or Pacific. A detailed discussion on marine mammal stranding is contained in the SOCAL DEIS\DOEIS (DoN, 2008).

Therefore, based on the requirements listed above, species for study within the SOCAL Range Complex Monitoring Plan that regularly occur within SOCAL will be prioritized for research as follows:

- **Beaked whale species** (Cuvier's beaked whale, Baird's beaked whale, other Mesoplodon species)
- **ESA-listed species** (blue whale, fin whale, humpback whale, sei whale, sperm whale, and Guadalupe fur seal)
- Other deep diving toothed whale species (as possible surrogate for beaked whaled based on similar foraging patterns. For example, this could include but is not limited to short-finned pilot whales, Risso's dolphins, or other species identified by regional scientists as appropriate )

The Plan recognizes that deep diving and cryptic species of marine mammals such as beaked whales, and sperm whales, may have low probability of visual detection (Barlow and Gisiner, 2006). Therefore, methods will be utilized to attempt to address this issue (e.g., passive acoustic monitoring, animal tagging). Beaked whales will be given particular attention during monitoring in the SOCAL study area in the form of focal follows when observed and passive acoustic monitoring when possible; although monitoring methods could be similar for any species under study.

Common Name	NMFS Stock Designation	Annual Population Trend; And Approximate Occurrence	Warm Season May-Oct	Cold Season Nov-Apr			
ESA-listed Species				· · · · ·			
Blue whale	Eastern North Pacific	May be increasing ; Seasonal; Arrive Apr-May; more common late summer to fall, although some individuals may arrive/depart earlier or later	YES	NO			
Fin whale	California, Oregon, & Washington	May be increasing ; Year round species; small population	YES MORE	YES LESS			
Humpback whale	California, Oregon, & Washington	Increasing 6-7%: Seasonal; More sightings around the northern Channel Islands	YES	NO			
North Pacific right whale	Eastern North Pacific	Unknown; Very rare: Rare throughout the Pacific; only 12 sightings in California since 1900	RARE	RARE			
Sei whale	Eastern North Pacific	May be increasing ; Rarely documented; Less than three sightings within the last 30 years	UNK	UNK			
Sperm whale	California, Oregon, & Washington	Unknown; Common year round; More likely in waters > 1000 m, most often > 2000 m	YES MORE	YES LESS			
Guadalupe fur seal	Mexico	Increasing 13.7%; Rare; Occasional visitor to northern Channel Islands; mainly breeds on	UNK	UNK			
Steller sea lion	California, Oregon, & Washington	Decreasing; Very rare; Summer distribution north of 36°N; last seen in northern Channel Islands in 1998	NO	NO			
Southern Sea Otter	California	Increasing ; Main distribution just north of the SOCAL OPAREAs; translocated population of approximately 29 animals at San Nicolas Island is an experimental population and is not considered endangered	YES	YES			
Mysticetes (non-ESA listed Baleen whales)							
Bryde's whale	Eastern Tropical Pacific	Unknown ; Rarely documented; Only one confirmed sighting in California in 1993 and several unpublished sighting reports from 2007 and 2008	UNK	UNK			
Gray whale	Eastern North Pacific	Increasing ~ 2.5%; Transient during seasonal migrations	NO	TRANSIENT			

# Table 1. Summary of Marine Mammal Species in Southern California.

# FINAL 09 January 2009

Common Name	NMFS Stock Designation	Annual Population Trend; And Approximate Occurrence	Warm Season May-Oct	Cold Season Nov-Apr					
Minke whale	California, Oregon, & Washington	No Trends ; Less common in summer; small numbers around northern Channel Islands	NO	YES					
Odontocetes (non-ESA listed toothed whales and dolphins)									
Baird's beaked whale	California, Oregon, & Washington	Unknown ; Rare	UNK	UNK					
Bottlenose dolphin coastal stock	California Coastal	Stable ; Limited, small population within one km of shore	YES	YES					
Bottlenose dolphin offshore stock	California Offshore	No Trend ; Common	YES	YES					
Cuvier's beaked whale	California, Oregon, & Washington	Unknown; Uncommon; seaward of 1000 m; only limited sightings in winter	YES	UNK					
Dall's porpoise	California, Oregon, & Washington	Unknown; Common; year round cool water species; more abundant Nov-Apr	NO	YES					
Dwarf sperm whale	California, Oregon, & Washington	Unknown; Possible visitor; seaward of 500- 1000 m; limited sightings over entire SCB	UNK	YES LESS					
False killer whale	Eastern Tropical Pacific	Unknown; Uncommon; warm water species; although stranding records from the Channel Islands	UNK	UNK					
Killer whale offshore stock	Eastern North Pacific	Unknown; Uncommon; occurs infrequently; more likely in winter	NO	YES					
Killer whale transient stock	Eastern North Pacific	Unknown; Uncommon; occurs infrequently; more likely in winter	NO	YES					
Long-beaked common dolphin	California	Varies by oceanographic conditions ; Common; more inshore distribution	YES	YES					
Mesoplodont beaked whales	California, Oregon, & Washington	Unknown ; Rare; seaward of 500-1000 m; limited sightings	UNK	UNK					
Northern right whale dolphin	California, Oregon, & Washington	No Trend ; Common; cool water species; more abundant Nov-Apr	NO	YES					
Pacific white-sided dolphin	California, Oregon, & Washington	No Trend ; Common; year round cool water species; more abundant Nov-Apr	YES LESS	YES MORE					
Pantropical spotted dolphin	Eastern Tropical Pacific	Unknown ; Rare	UNK	UNK					
Pygmy sperm whale	California, Oregon, & Washington	Unknown ; Rare; seaward of 500-1000 m; limited sightings over entire SCB	UNK	UNK					
Risso's Dolphin	California, Oregon, & Washington	No Trend ; Common; present in summer, but higher densities Nov-Apr	YES LESS	YES MORE					
Rough-toothed dolphin	Tropical and warm temperate	Unknown ; Rare; more tropical offshore species	RARE	RARE					
Short-beaked common dolphin	California, Oregon, & Washington	Varies by oceanographic conditions; Common; one of the most abundant SOCAL dolphins; higher summer densities	YES MORE	YES LESS					
Short-finned pilot whale	California, Oregon, & Washington	Unknown ; Uncommon; more common before 1982	UNK	UNK					

# FINAL 09 January 2009

Common Name	NMFS Stock Designation	Annual Population Trend; And Approximate Occurrence	Warm Season May-Oct	Cold Season Nov-Apr
Spinner dolphin Tropical and warm temperate		Unknown ; Rare	RARE	RARE
Striped dolphin	California, Oregon, & Washington	No Trend ; Occasional visitor; cool water oceanic species	NO	RARE
Pinniped (Seals and Sea Lion	is)			
Harbor seal	California	Stabilizing ; Common; Channel Islands haul- outs including San Clemente Island	YES	YES
Northern elephant seal	California Breeding	Increasing < 8%; Common; Channel Island haul-outs of different age classes; including SCI Dec-Mar and Apr-Aug; spend 8-10 months at sea	YES	YES
California sea lion	U.S. Stock	Increasing 6%; Common; most common pinniped, Channel Islands breeding sites in summer	YES	YES
Northern fur seal	San Miguel Island	Increasing >8%; Common; small population that breeds on San Miguel Is. May-Oct	YES MORE	YES LESS

# MONITORING PLAN RESEARCH ELEMENTS

Each monitoring technique has advantages and disadvantages that vary temporally and spatially, as well as support one particular study objective better than another (Table ES-2). The Navy intends to use a combination of techniques so that detection and observation of marine animals is maximized, and meaningful information can be derived to answer the research objectives described previously.

Monitoring methods initially proposed for the SOCAL Range Complex starting in February of 2009 include a combination of the following research elements designed to support both Range Complex specific monitoring, and contribute information to the ICMP. These research elements include:

- Visual Surveys- Vessel and aerial
- Passive Acoustic Monitoring (PAM)
- Marine Mammal Observers (MMO) on Navy ships
- Marine mammal tagging (opportunistically as available)

## Visual Surveys- Vessel, Aerial, Or Shore-Based

Visual surveys of marine animals can provide detailed information about behavior, distribution, and abundance. Baseline measurements and data for comparison can be obtained before, during, and after training exercises. In accordance with all safety considerations, observations will be maximized by working from all available platforms: vessels, aircraft, land and/or in combination. Vessel and aerial surveys will be conducted on commercial vessels and aircraft. Visual surveys will be conducted during a variety of Navy at-sea training events that have been identified as providing the greatest likelihood of successful sightings in relationship to the Plan's overall research objectives.

Vessel surveys are often preferred by researchers because of their slow speed, offshore survey ability, duration, and ability to more closely approach animals under observation. They also result in higher rate of species identification, the opportunity to combine line-transect and mark-recapture methods of estimating abundance, tag deployment and retrieval, and collection of oceanographic and other relevant data. Vessels can be less expensive per unit of time, but because of the length of time to cover a given survey area, may actually be more expensive in the long run compared to aerial surveys (Dawson et al., 2008). Changes in behavior and geographical distribution may be used to infer if and how animals are impacted by sound. However, it should be noted that animal reaction (reactive movement) to the survey vessel itself are possible (Dawson et al., 2008). Vessel surveys may not allow for observation of animals below the ocean surface (e.g., in the water column) as compared to aerial surveys, and are not always logistically feasible due to resource constraints (time, personnel, ship availability).

Visual survey teams will collect: 1) location of sighting; 2) species; 3) number of individuals; 4) number of calves present; 5) duration of sighting; 6) behavior of marine animals sighted; 7) direction of travel; 8) environmental information associated with sighting event including beaufort sea state, wave height, swell direction, wind direction, wind speed, glare, percentage of glare, percentage of cloud cover; and 9) when in relation to Navy exercises did the sighting occur (before, during or after detonations/exercise.

Aerial surveys offer an excellent opportunity for detailed behavioral focal observations using established protocol (Richardson et al., 1985, 1986, 1990; Würsig et al., 1985, 1989; Smultea and Würsig, 1995; Patenaude et al., 2002). Aerial surveys also allow observation of marine mammals that are below the surface (0-30+ feet depending on water clarity) and are able to cover a given search area in a shorter time (Slooten et al., 2004; Dawson et al., 2008). Aerial survey observations facilitate the collection of detailed quantifiable behavioral and distribution data (e.g., respiration rates, interindividual dispersal, orientation, distance to sound source) that have been previously shown to be useful indices of reactions to underwater anthropogenic sounds (reviewed in Richardson et al. 1995). Aircraft are able to routinely cover a larger area in a shorter time as compared to vessels, and are less prone to causing reactions from the animals under observation given the altitude of most surveys (800-1,000 ft; 244-305 m) (Dawson et al., 2008). Due to limited aircraft seating, the number of

observers carried by aircraft is less than vessel surveys and the opportunity to rotate observers to avoid observer fatigue is reduced (Dawson et al., 2008).

When possible, every attempt will be made to opportunistically collect concurrent digital video and digital photographs of animals under observation by both vessels and aircraft. Direct experience with aerial monitoring within Hawaii and SOCAL in 2008 revealed the value of these techniques for on-site and off-site species identification or confirmation, and for assistance in reviewing a given animal's behavioral state after the survey<sup>1</sup>.

# Passive Acoustic Monitoring (PAM)

There are both benefits and limitations to passive acoustic monitoring as discussed in Mellinger and Barlow (2003) and Mellinger et al. (2007). PAM allows detection of marine mammals that may not be seen during a visual survey, and monitoring of vocalization/echolocation rates before, during, and after Navy training events. When interpreting data collected from PAM, it should be noted that species specific results must be viewed with caution because not all animals within a given population may be vocalizing, or may only vocalize only under certain conditions (Mellinger et al., 2007; Oleson et al., 2007; ONR, 2007).

PAM from the existing Navy fixed underwater range at the Southern California Offshore ASW Range (SOAR) west of San Clemente Island (**Figure 3**), and deployable acoustic recording packages (ARP) may offer the first immediately available tools. Other acoustic monitoring buoy types will also be considered for deployment as well (Lammers et al., 2005). The entire suite of PAM tools, both fixed bottom-mounted ARPs, stationary surface sonobuoys, towed passive acoustic arrays, and other technology if available, will be investigated for applicability and affordability within the SOCAL Monitoring Plan.

At this preliminary stage, no particular technique is immediately preferred, but rather a flexible multitool approach is initially envisioned. As the Plan progresses within the first year and experience gained within SOCAL, either through direct measurement of results, review of technical PAM specifications, and from guidance of subject matter experts within the field, future SOCAL monitoring may include a smaller sub-set of PAM devices.

# Marine Mammal Monitoring On Navy Ranges (M3R)

The Navy already has an existing fixed passive acoustic array at SOAR mounted on the bottom of San Nicholas basin west of San Clemente Island, as well as a proposal for extending this array as part of the SOCAL DEIS/DOEIS (DoN, 2008). This system was originally designed to record underwater sounds and provide tracking capability for Navy training events. The hydrophones on this fixed system are not currently capable of recording vocalization from all marine mammal species, especially low frequency specialist such as some baleen whales (in particular, blue and fin whales). The existing hydrophones on SOAR are bandwidth limited to 8 - 40 kHz. Planned updates and refurbishment of this passive array are funded and design work in progress which will allow for greater frequency range once newer hydrophones are installed in summer 2009. After this refurbishment, hydrophone bandwidth will be increased to ~50 Hz – 40 kHz.

The Navy also plans on future integration of the Marine Mammal Monitoring on Navy Ranges (M3R) project within the SOAR underwater range (Tiemann et al., 2006)(**Figure 3**). The main objective of the M3R project is to develop a toolset for passive detection, localization, and tracking of marine mammals using existing Navy undersea range infrastructure. The project by the Naval Undersea Warfare Center (NUWC) was originally funded by the Office of Naval Research (ONR) and now continuous under Chief of Naval Operations (CNO N45). A necessary first step in this effort is the creation of a baseline of acoustic classification and behavior that requires long-term monitoring of marine mammals. As part of an overall comprehensive compliance program, M3R is working to develop new tools for tracking marine mammals. There has been recent success in particular with

<sup>&</sup>lt;sup>1</sup> (unpublished data and pers. obs., M. Smultea; also Smultea and Mobley 2008a, b in prep for aerial monitoring reports for Navy funded monitoring conducted off Kauai Hawaii August 2008, and aerial surveys conducted off SOCAL October 2008)

#### FINAL 09 January 2009

detection, real-time classification, and localization of Cuvier's beaked whales within SOAR during October 2007, August 2008, and October 2008 testing (D. Moretti, NUWC personal communication). Prototype real-time classifiers for beaked whales are tentatively scheduled for deployment at SOAR by spring of 2009.

M3R has been funded by CNO N45 in Fiscal Year (FY) 08 for a 3-year marine mammal monitoring program within the SOCAL Range Complex. The major program objectives are to:

1. Measure the effect of active sonar on marine mammal populations with an emphasis on Cuvier's beaked whales.

2. Assess population size and structure of beaked whales and other species in relation to potential impacts using passive acoustic methods, tagging, and photo-identification.

3. Develop the algorithms and infrastructure required for long-term monitoring

To meet these objectives for the M3R program, the following tasks will be incorporated:

1. Collect SOAR hydrophone and visual/acoustic survey data in the range both in the presence and absence of active sonar exercises

2. Place satellite tags on marine mammals in and near the range to document the effect of sonar usage on their spatial and temporal distribution

3. Determine the abundance, residency patterns, and movements of marine mammals, including beaked whales, in the SOAR range through analysis of passive acoustic and photo-identification data

4. Collect verified species vocalization data for marine mammals found on the SOAR range

5. Develop detection, classification, and localization algorithms for as many marine mammal species as feasible

6. Develop and implement prototype classifiers for Cuvier's and Blainville's beaked whales

7. Upgrade the M3R processor for SOAR refurbishment hydrophone upgrades

8. Monitor environmental changes and effects on marine mammals

The M3R system is still in development and undergoing periodic field tests to both refine and validate marine mammal species identification based on passive detections within SOAR. It should be noted, however, that M3R passive acoustics, especially real-time detection, is an emerging field that does need continued research especially as applied to classification, localization, and density estimation. Data from the M3R system tests on the fixed passive acoustic range at SOAR will be used opportunistically as available.

FINAL 09 January 2009

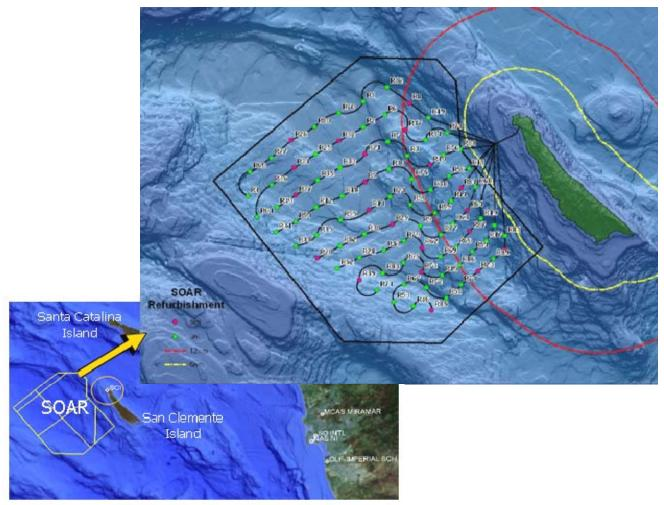


Figure 3. Southern California Anti-submarine Warfare Range (SOAR) and associated underwater tracking hydrophones.

These and future hydrophones are undergoing testing using the M3R system for marine mammal detection.

### Other PAM

In addition to working with the passive acoustic detection capabilities of the Navy's SOCAL fixed range, the Navy also commits to deploying at least two autonomous acoustic recording buoys such as a High-frequency Acoustic Recording Package (HARP) (Appendix A) or similar buoy (see Newcomb et al., 2002; Wiggins and Hildebrand, 2007; Lammers et al., 2008). These buoys will be used for PAM in the SOCAL Range Complex in order to detect, locate, and potentially track vocalizing marine mammals. The exact number of buoys above two needed to adequately characterize an area is under review and will be promulgated as a separate study plan. Buoys will be set on a duty cycle that maximizes battery power, data storage space and provides adequate sampling. If Navy funding is available and additional buoys deemed necessary after consultation with NMFS and regional scientists, then potentially additional buoys may be considered. Another PAM buoy under consideration are pop-up buoys (or similar buoys) to be used to monitor specific areas for periods of time before, during, and after training events in conjunction with other monitoring efforts when possible. The buoys will be distributed in an array to facilitate data collection on geographical movements; however, the exact placement of the buoys each year will be determined using operational guidance to maximize the likelihood of capturing data during training events. These buoys will be left in place for a long enough duration that data are collected both during and outside of training events. All passive acoustic recording packages will be set on a duty cycle to provide appropriate sampling coverage and maximize battery power and data storage space. Buoys will be retrieved as required for maintenance and downloading of data. Autonomous acoustic recording buoys will provide long term, daily information on the presence and absence of marine mammals in each area and their movements through the area. These systems will also provide information on the species present and their movements when an exercise occurs in that area (Mellinger and Barlow, 2003; Oswald et al., 2003; Melliger et al., 2007). Acoustic data will be collected according to standard and accepted passive acoustic monitoring protocols (NMFS 2008 Passive Acoustic guidelines).

#### Marine Mammal Observer On Navy Ships

Marine Mammal Observers (MMOs) aboard Navy vessels will be used to research the effectiveness of Navy lookouts, as well as for data collection during other monitoring surveys.

MMOs will be field-experienced observers that are either Navy biologists or contracted marine biologists. These civilian MMOs will be placed alongside existing Navy lookouts during a sub-set of training events. This can only be done on certain vessels and observers may be required to have security clearance. Use of MMOs will verify Navy lookout sighting efficiency, offer an opportunity for more detailed species identification, and provide an opportunity to bring animal protection awareness to the ships crew, and provide the opportunity for an experienced biologist to collect data on marine mammal behavior. Data collected by the MMOs is anticipated to assist the Navy with potential improvements to lookout training as well as providing the lookouts with a chance to gain additional knowledge on marine mammal sighting. Events selected for MMO participation will be an appropriate fit in terms of security, safety, logistics, and compatibility with Navy training. MMOs will monitor for marine mammals from the same height above water as Navy lookouts (e.g., bridge wings or slightly higher if space limited). As all visual survey teams, MMOs will collect the same data collected by Navy watchstanders, including but not limited to: 1) location of sighting; 2) species; 3) number of individuals; 4) number of calves present; 5) duration of sighting; 6) behavior of marine animals sighted; 7) direction of travel; 8) environmental information associated with sighting event including beaufort sea state, wave height, swell direction, wind direction, wind speed, glare, percentage of glare, percentage of cloud cover; and 9) when in relation to Navy exercises did the sighting occur (before, during or after detonations/exercise).

The MMOs will not be part of the Navy's formal reporting chain of command during their data collection efforts and Navy lookouts will follow their chain of command in reporting marine mammal sightings. Exceptions will be made if an animal is observed by the MMO within the

shutdown zone was not seen by the lookout. The MMO will inform the lookout of the sighting so that appropriate action may be taken by the ship. For less biased data, it is recommended that MMOs schedule their daily observation schedule to duplicate the lookout schedule. A more complete description of MMO procedures is described in the individual Study methods.

## Marine Mammal Tagging

Technological advancements in recent years now provide opportunity for data collection by deploying tags on individual marine mammals (Mate et al., 1999; Baird et al., 2006; Tyack, 2007; Baird, et al., 2008; Calambokidis et al., 2008). Individuals can be tracked using VHF radio or satellite tags. These types of tags, as well as acoustic recording tags that provide more discreet information about pitch, roll, vertical and horizontal movement, can provide significant new information about animal movement and habitat use. This tool is especially useful when deployed on medium-sized, difficult-to-observe and deep-diving target species such as beaked whales (Zimmer et al., 2005; Tyack, 2007, Johnson et al., 2008). To date, some tag attachments are lasting in excess of 60 days (Baird, pers. comm. 2008). A variety of long and short term tags will be used to obtain a broad-scale data set. Effort will also be given to coordinate with ongoing marine mammal tagging efforts in the SOCAL study area for baleen whale species (i.e., Tagging of Pacific Predators available at:http://www.topp.org). Tagging of Pacific Predators began in 2000 as one of 17 projects of the Census of Marine Life, a 10-year, 80-nation endeavor to assess and explain the diversity and abundance of life in the oceans, NOAA's Pacific Fisheries Ecosystems Lab, Stanford's Hopkins Marine Lab, and University of California, Santa Cruz's Long Marine Laboratory manage the program. The Navy's ONR already provides funding for marine mammal tag development and improvement. If an opportunity arises, Navy is open to providing further assistance to SOCAL efforts that attempt to tag baleen whale species in and around SOCAL training areas in context of the TOPP program.

In addition to baleen whale tagging, the Navy will directly fund academic researchers in a program to tag beaked whales and certain substitute deep diving surrogate species recommended by these researchers within SOCAL. This program is in an initial planning phase and will be integrated as the SOCAL monitoring plan matures. Depending on results and timing for NMFS permitting require prior to conducting marine mammal tagging research, one of the goals of the SOCAL tagging program will be to place one of two types of tags on beaked whales or surrogate species: a retrievable Digital Acoustic Recording Tag (DTAG) which is a short-term tag (hours-to-days) that can record short term animal movement (diving profiles, swimming speed, depth), exposure to underwater sound, and potential behavioral reactions; or one of a series of satellite position tags that can provide longer term indication of animal movement. Another tag successfully used in SOCAL by academic and Navv researchers has been satellite Argos tags. The Argos program is administered under a joint agreement between NOAA and the French space agency, Centre National d'Etudes Spatiales (CNES). The system consists of in-situ data collection platforms equipped with sensors and transmitters and the Argos instrument aboard the NOAA Polar-orbiting Operational Environmental Satellites (POES) (http://noaasis.noaa.gov/ARGOS/). Argos tags can be attached by a dorsal fin dart and can remain attached for over 30 days (Schorr et al., 2007). These tags provide a direct measure of the animals' movements, and have already been used in 2007 on fin and Cuvier's beaked whales sighted during a Navy PAM field test west of San Clemente Island (SOAR).

Another example of a long term tags, discussed on the TOPP web site, is the Smart Position or Temperature Transmitting Tag (SPOT) which has a potential lifespan of two years. Species will be tagged opportunistically; however the focus will be on cryptic and deep diving species such as beaked, or sperm whales that have the lowest rates of detectability in visual surveys (Barlow and Gisiner, 2006). Other tag types will be considered as more information becomes available.

Results from tagging will be examined annually to assess the effectiveness of this technique.

# **OTHER POTENTIAL MONITORING ELEMENTS FOR FUTURE CONSIDERATION**

There may be a number of potential additional marine mammal monitoring techniques, or variations of those already described, that could be attempted under this Plan. Future modifications to the SOCAL Range Complex Monitoring Plan may include integration of additional marine mammal monitoring techniques and research as either new technology or new information becomes available. The previously discussed list of elements is based on initial identification of the research questions promulgated by NMFS and subsequent dialog on best immediate techniques to attempt at the outset of this Plan (> Feb 2009) based on past non-integrated monitoring, and regional availability.

As part of future dialog to begin in December 2008 with Southern California based NMFS marine mammal scientists, academic scientists, and other subject matter experts with extensive field monitoring experience, the Navy will continually solicit input and recommendations to this Plan. An annual formal review with NMFS is being proposed at the end of each year's monitoring to capture lessons learned, and seek concurrence as to the best mix of monitoring techniques to employ in the next year's sampling based on scientific merit, applicability to the direct research questions posed in this Plan, and logistic and economic feasibility (Table ES-1). As additional recommendations are made from the Navy's ICMP as it develops, these too will be integrated into future SOCAL Range Complex monitoring.

#### MONITORING PLAN STUDY DESCRIPTIONS

The implementation of various SOCAL Range Complex specific studies and proposed hour goal for conducting these monitoring studies are shown in **Table ES-1**. The hours shown are actual study hours.

In order to effectively meet the objectives outlined in this Plan, it was determined that training events recommended for monitoring should contain: 1) one or more surface combatants conducting ASW or explosive use during a regularly scheduled training event; 2) training events that occur close enough to shore that re-fueling does not become an issue with the aerial survey team; 3) for some studies, the ability to conduct aerial surveys in close proximity to Navy assets, and 4) for some studies, the ability to employ multiple research elements before, during, or after a given Navy training event within the same geographic area. An example of this might be aerial survey coupled with MMO while a ship(s) is/are training within SOAR with concurrent passive acoustic detection of marine mammals.

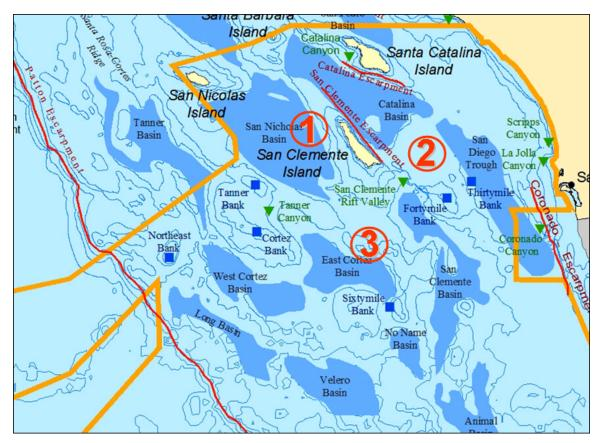
Specific areas within SOCAL have been deemed focus areas based on either past marine mammal surveys within that area, or lack of marine mammal survey information. **Figure 4** shows the preliminary areas of monitoring interest within the SOCAL Range Complex and represent areas accessible enough for the various research elements discussed in this Plan. These nominated research areas, however, do not preclude monitoring in other areas of the SOCAL Range Complex, but are intended to designation sub-regions within SOCAL that will have initial prioritization. The designation of the most appropriate monitoring sub-areas will be reviewed at the end of each monitoring year as part of an adaptive management approach based on results for that year's monitoring. As stated previously, survey locations and protocols will be coordinated with NMFS scientists at Southwest Fisheries Science Center (SWFSC) in La Jolla, California.

Total hours summarized at the bottom of **Table ES-1** are tied to practical timelines for each survey type. In this case, nominal 12-hr per day for visual vessel survey, 6-hr per day for visual aerial survey, 12-hr per day for MMO. Major Navy exercises within SOCAL can last from one to three weeks, while intermediate exercises last are typically two to four days. Unit level training (ULT) occurs in terms of hours or less than one day.

The monitoring hours shown in **Table ES-1** represent the minimum number of hours available per year. If additional funding and survey hours become available, they will be used as available, allowing for collection of more statistically significant sample sizes. Additionally, to best utilize resources, opportunities and adaptive management recommendations, hours may vary slightly between years within a survey type, or even between survey types, but overall effort will not fall below the minimum amount indicated in the table.

As described later in this Plan, at the end of each monitoring and reporting year, a review of monitoring results, expectations, and fit in answering the Plan's overall objectives will be conducted, termed an Adaptive Management Review (AMR).

FINAL 09 January 2009



# Figure 4. Proposed offshore regions within Southern California proposed as initial focus areas for the SOCAL Range Complex Monitoring Plan.

Area(s) actually monitored depends on individual survey design, and safety of flight determinations for visual aerial surveys. Monitoring could occur in any particular combination of areas.

# STUDY 1: ARE MARINE MAMMALS AND SEA TURTLES EXPOSED TO MID-FREQUENCY ACTIVE SONAR (MFAS)? IF SO, AT WHAT LEVELS ARE THEY EXPOSED?

In order to address this question, there is a need to detect marine mammals and sea turtles not only at the surface, but to the extent possible in the water column.

# Methods

*Visual Survey: Shipboard*- Shipboard surveys, either from Navy vessels or contracted research vessels, will not enable the observers to always see animals much below the surface. While shipboard surveys are preferable in many ways (slow speed, offshore survey ability and duration, close approaches), they do not allow for observation of animals that are below the ocean surface as do aerial surveys. Therefore, for this study, a combination of aerial surveys and MMOs aboard Navy vessels will be used. Tagging, if possible given resource and animal availability, will provide complimentary information on the movements of submerged animals. MMOs will assist with species identification aboard the Navy ships and coordination.

**Visual Survey: Aerial -** An aerial survey team will fly pre-determined zigzag transects relative to a Navy surface combatant which is transmitting MFAS. The Navy will collect detailed ship track, speed and sonar use data for comparison with the survey data. The aerial survey team will collect both visual sightings and behavioral observations. These transects will allow for the gathering of movement relative to ship and behavioral responses of marine mammals at different received levels. The same altitude above water will be used for all aerial surveys. The surveys will be conducted both during and outside of sonar transmissions to allow for comparative data of densities and behaviors. Due to the large amount of air traffic off of Southern California, controlled airspace may prove to be a challenge with this type of survey. However, Navy will make every effort to coordinate and schedule this proposed monitoring.

The survey will be flown at a speed of 100 knots and an altitude of 800-1,000 ft (244-305 m). During an aerial survey, two observers will spot marine mammals and report data to a recorder. Information recorded will include species sighted, numbers of individuals, presence, or absence of a calf, behavior, angle to the sighting and any apparent reaction to the aircraft. It is important to note any unusual behavior or species associations. Additionally, GPS locations and altitude will be automatically recorded at 30-sec intervals, as well as manually whenever a sighting is made. Environmental data (sea-state, glare and visibility) will be manually recorded at the start of each transect leg and whenever conditions change.

The aerial survey team will attempt to collect data and photographs/digital video of: 1) species identification and group size; 2) location and relative distance from the Navy ship(s); 3) the behavior of marine mammals and sea turtles including date; 4) time and visual conditions associated; 5) direction of travel relative to Navy vessel; and 6) duration of the observation. Animal sightings and relative distance from the ship will be used post-survey to estimate received levels for active transmission periods. This data will be used, post-survey, to estimate the number of marine mammals and sea turtles exposed to different received levels and their corresponding behavior.

**MMOs on Navy vessels-** When available and consistent with scheduled Navy training, field experienced MMOs will be placed alongside existing Navy ship lookouts aboard select platforms and for a certain sub-set of training events. Presence of MMOs allows for verification of Navy lookout sighting efficiency, allows for more detailed species identification of marine mammal sightings, and provides an opportunity for an experienced biologist to make qualified observations on potential marine mammal behavior at the time of sighting.

Navy biologists and contracted biologists will be used; contracted MMOs must have appropriate security clearance to board Navy vessels and cannot have a conflict of interest in working for the Navy. MMOs will not be placed aboard Navy vessels for every Navy training event or major exercise, but during specifically identified opportunities deemed appropriate for data collection efforts. The events selected for MMO participation will take into account safety, logistics, and operational concerns.

MMOs will observe from the same height above water as the lookouts. As discussed previously, MMOs will collect the same information on a given sighting that Navy lookout report. Because of their relative marine mammal experience, MMOs will also attempt species identification to the lowest taxon possible, more detailed information on marine mammal behavior if warranted. All MMO sighting and associated data collection will be conducted according to a standard operating procedure (SOP), and will be integrated into the ICMP data set.

The types of exercises and level of effort proposed for this type of monitoring are outlined in Table 2.

**Marine mammal tagging (Beaked whale or surrogate species animal tagging)-** Attempts to tag suitable animals will be conducted prior to a given Navy event, allowing animals the opportunity to distribute naturally prior to any potential immediate exposure to training activities. Tags shall be applied in a geographical area within SOCAL that is likely to be transited by Navy vessels during the training event. If DTAGs are deployed, then direct measures of potential acoustic exposures by individual animals can be determined along with any behavioral reactions, or lack of reactions. It should be cautioned that finding, approaching, and tagging these rather cryptic species is a very difficult process, and successful tag attachment can not be guaranteed.

To some extent a previously funded effort on SOAR (discussed more fully under Study 2) has already been implemented to tag beaked whale species in Southern California.

# STUDY 2: IF MARINE MAMMALS AND SEA TURTLES ARE EXPOSED TO MFAS IN THE SOCAL RANGE COMPLEX, DO THEY REDISTRIBUTE GEOGRAPHICALLY AS A RESULT OF CONTINUED EXPOSURE? IF SO, HOW LONG DOES THE REDISTRIBUTION LAST?

Line-transect shipboard surveys are regularly conducted by National Oceanographic and Atmospheric Administration (NOAA) NMFS in the SOCAL study area to assess long-term trends in abundance (e.g., Forney, 2007; NMFS, 2008). While funding dependent, it is assumed this NOAA data collection will continue. Numerous NMFS surveys have had augmented Navy funding in the past in part to address questions on occurrence within a given area, or longer term trends in abundance. Unfortunately, these surveys, which are typically conducted approximately every 3 years, are not designed to detect short term shifts in animal distribution based on natural or anthropogenic factors. Therefore, detection of marine mammal redistribution on the order of hours to days will be addressed by Study 2.

When feasible, marine mammal densities will be calculated from aerial survey data conducted immediately before and after training events. Additionally, autonomous recording packages (ARP) will be used to gather additional data on movements of animals through the SOCAL study area, providing a baseline and data on animals not detected by the aerial survey. Surveys will be conducted before and after training events, hence it is feasible for this type of survey to be conducted during major and intermediate-level exercises. The SOCAL DEIS\DOEIS provides a complete description of SOCAL Range Complex exercise types (DoN, 2008). Major and intermediate-level exercises typically involve more than three ships using MFAS as well as submarines and aircraft, which will provide data on behavioral responses or lack of responses to larger scale training events.

Methods- A combination of visual survey and PAM will be used for Study 2.

*Visual Survey: Aerial-* Systematic line-transect aerial surveys will be conducted approximately two days before and a variation of 1-5 days after a Navy training exercise to collect relative marine mammal density data in the exercise area. Attempts will be made to survey during an exercise, but safety of navigation for the survey vessel may preclude conducting this kind of survey during certain Fleet events. The variation in the number of days after allows for the detection of animals that gradually return to an area, if they indeed do change their distribution in response to active sonar. When monitoring is associated with training that takes place near the San Clemente Island, one survey day after the training event will be devoted to flying the coastline of the island to look for potential strandings. If any distressed, injured or stranded animals are observed, an assessment of the animal's disposition (alive, injured, dead, and decayed) will be immediately reported for appropriate action (e.g., notification of the NMFS Regional Stranding Coordinator).

Standard distance sampling and marine mammals survey methodology will be used (Buckland et al., 2001, 2004; Kinsey et al., 2002; Strindberg et al., 2004; Thomas et al., 2007; Dawson et al., 2008). Surveys will be conducted from a twin-engine aircraft, with a minimum of two experienced NOAA trained or certified observers. Dawson et al. (2008) contains a thorough review of numerous considerations in marine mammal survey design, and information from this reference combined with direct consultation with SWFSC will be integrated into this Plan's aerial survey design.

The survey will be flown at a speed of 100 knots and an altitude of 800-1,000 ft (244-305 m). Two observers will spot marine mammals during the surveys and report data to a recorder. Information recorded will include species sighted, numbers of individuals, presence, or absence of a calf, behavior, angle to the sighting and any apparent reaction to the aircraft. It is important to note any unusual behavior or species associations. Additionally, global positioning system (GPS) locations and altitude will be automatically recorded at 30-sec intervals, as well as manually whenever a sighting is made. Environmental data (sea-state, glare and visibility) will be manually recorded at the start of each transect leg and whenever conditions change. When needed, the aircraft will go off effort (off the trackline) for behavioral observations or to confirm species identification. Digital photographs or possible video may be taken as conditions permit. In the event that a given flight

date is canceled, due to weather conditions, safety concerns, or mechanical problems, the survey will be flown when the safety or mechanical issue is resolve, next available good weather date, or if prolonged next available training event. The types of exercises and level of effort that are proposed for this type of monitoring are outlined in **Table ES-1**. In the event of monitoring delay and conflicting exercise schedules, NMFS has agreed that efforts missed in one given year can be made up in the subsequent year.

**Passive Acoustic Monitoring (PAM)-** In addition to working with the passive acoustic detection capabilities of the Navy's SOCAL fixed range (as discussed in the "Monitoring Plan Research Elements" section previously), the Navy also commits to deploying at least two autonomous acoustic recording buoys such as a High-frequency Acoustic Recording Package (HARP) (Appendix A) or similar buoy (see Newcomb et al., 2002; Wiggins and Hildebrand, 2007; Lammers et al., 2008). These buoys will be used for PAM in the SOCAL Range Complex in order to detect, locate, and potentially track vocalizing marine mammals. The exact number of buoys above two needed to adequately characterize an area is under review and will be promulgated as a separate study plan.

One goal for deployment of these temporary buoys is to select potential sub-area or areas used for Navy training events not previously covered by either fixed arrays (i.e., SOAR in San Nicolas Basin, Figures 1 and 3) or at areas near Tanner Bank which has had numerous deployments of HARP buys by Scripps Institute of Oceanography (SIO) (**Appendix A**). For instance, select sub-areas south of San Clemente Island are promising sites given lack of previous PAM in those regions (Area 1 in Figure 4).

Alternatively, larger buoys such as HARP may be used to adjacent to the existing underwater fixed range at SOAR to complement PAM in that area until range hydrophone refurbishments are complete.

**Beaked whale or surrogate species animal tagging-** Attempts to tag suitable animals will be conducted prior to a given Navy event, allowing animals the opportunity to distribute naturally prior to any potential immediate exposure to training activities. Tags shall be applied in a geographical area within SOCAL that is likely to be transited by Navy vessels during the training event. The goal of the tagging effort is to examine spatial distribution of animals before, during and after a training event; as well as potential long-term habitat associations and distributions independent of Navy training events. It should be cautioned that finding, approaching, and tagging these rather cryptic species is a very difficult process, and successful tag attachment can not be guaranteed.

# STUDY 3: IF MARINE MAMMALS AND SEA TURTLES ARE EXPOSED TO MFAS, WHAT ARE THEIR BEHAVIORAL RESPONSES TO VARIOUS LEVELS?

Note: the methods used in Study 3 are the same as those used for Study 1, with the addition of vessel surveys. Vessel surveys are used here specifically for their ability to collect behavioral data and focal follows.

Documenting known at-sea behavioral reactions of marine mammal to military sonar is complicated by lack of information and direct observations of cause-and-effects. Any particular reaction is likely to be conditional on the species in question, and a host of other factors such as feeding status, breeding status, time of day, overall health, and other issues. In order to address this question, there is a need to assess whether marine mammals and sea turtles are not only at the surface, but in the water column where they could be potentially exposed to sonar. If animals are not present, then there would be no exposure and no possibility of behavioral reaction, or lack of reaction. Observers aboard either Navy vessels or contracted research vessels will have difficulty observing animals below the surface. While shipboard surveys are preferable in many ways (slow speed, offshore survey ability and duration, close approaches), they do not allow for observation of animals that are below the surface as do aerial surveys. Therefore, a combination of aerial surveys, vessel surveys, MMOs aboard Navy vessels, and opportunistic passive acoustic monitoring within SOAR (M3R) will be used for this study.

**Methods-** A combination of aerial surveys, vessel surveys, and MMOs will be used in conjunction with training events. Aerial surveys are preferred for this type of monitoring as they provide the ability to observe animals that are below the surface. Since this study uses many of the same methods as Study 1, data will likely be collected simultaneously for both studies

*Visual Survey: Aerial-* During specified training events, an aerial survey team will fly predetermined zigzag transects relative to a Navy warship which is transmitting sonar. The aerial survey team will collect both visual sightings (to be used for densities) and behavioral observations from observed animals. These transects will allow for gathering information regarding movement of a species relative to the ship and behavioral responses of marine mammals at different received levels. The same altitude above water will be used for all surveys. The surveys will be conducted both during and outside of sonar transmissions to allow for comparative densities and behaviors.

The aerial survey team will collect: 1) species identification and group size; 2) location and relative distance from the Navy ship(s); 3) the behavior of marine mammals and sea turtles including date; 4) time and associated sighting conditions; 5) direction of travel relative to Navy vessel (s); and, 6) duration of the observation. Behavioral observation methods will involve 3 professionally trained marine mammal observers and a pilot. Two observers will observe behaviors, one with hand-held binoculars and one with the naked eye per Würsig et al. (1985) and Richardson et al. (1986). If there is >1 whale, each observer will record respirations of different animals, ideally from the same animal. In the case of large groups, e.g., of delphinids, group behavior, speed, orientation, etc., will be recorded as described in Smultea and Würsig (1995). An observer will use a video camera to record behaviors in real time. Two external microphones will be input and attached to the video camera to record vocal behavioral descriptions on two different channels of the video camera. The videotape will be time-stamped and observers will also call out times. The third observer will record notes, environmental data, and operate a laptop connected to a GPS and the plane's altimeter.

Detailed behavioral focal observations of cetaceans will be recorded the following variables as possible: species, group size and composition (number of calves, etc.), latitude/longitude, surface and dive durations and times, number and spacing/times of respirations, conspicuous behaviors (e.g., breach, tail slap, etc.), behavioral states, orientation and changes in orientation, estimated group travel speed, inter-individual distances, defecations, social interactions, aircraft speed, aircraft altitude, distance to focal group (using the plane's radar) and any unusual behaviors or apparent reactions following previously established protocol (Richardson et al. 1985, 1986, 1990; Würsig et al. 1985, 1989; Smultea and Würsig 1995; Patenaude et al. 2002).

Animal sightings and relative distance from the ship will be used post-survey to determine receive levels for active transmission periods. This data will be used, post-survey, to estimate the number of marine mammals and sea turtles exposed to different received levels and their corresponding behavior. The types of exercises and level of effort that are proposed for this type of monitoring are outlined in **Table ES-1**.

# Visual Survey- Vessel surveys

The primary purpose of the survey will be to document and monitor potential behavioral effects of the planned exercise on marine mammals and sea turtles. As such, parameters to be monitored for potential effects are changes in the occurrence, distribution, numbers, surface behavior, and/or disposition (injured or dead) of marine mammal and sea turtle species before, during and after the training event. While challenging, the vessel surveys will attempt to conduct focal follows on animals with Navy vessels in view. Particular attention will be given to obtaining focal follows on beaked whales.

Specifically, the survey should deviate from a transect protocol to collect behavioral data if a Navy vessel is visible on the horizon or closer. At this point, they will approach within three nautical miles of the vessel(s), if weather and conditions allow, and will work in "Focal Follow Mode" (e.g., collect behavioral data using the big eyes, and observe the behavior of any animals that are seen). The team will go off effort for photo-id, video and close approach "Focal Animal Follows" as feasible, and when marine animal encounters occur in proximity to the vessel. While in Focal Follow Mode, observers will gather detailed behavioral data from the animals, for as long as the animal allows. Analysis of behavioral observations will be made after the exercise or training activity (Altmann, 1974; Martin and Bateson, 1993). While the Navy vessels are within view, attempts will be made to position the dedicated survey vessel in the best possible way to obtain focal follow data in the presence of the Navy exercise. If Navy vessels are not in view, then the vessel will begin a systematic line transect surveys within the area to assess marine mammal occurrence and observe behavior. The goal of this part of the survey is to observe marine mammals that may not have been exposed to MFAS or explosions. Data will be logged using software specifically designed to facilitate collection of behavioral data. This program will be specifically tailored to the needs of the SOCAL Range Complex Monitoring Plan and the ICMP.

The types of exercises and level of effort that are proposed for this type of monitoring are outlined in **Table ES-1**.

**Marine mammal observers on Navy vessels-** When available and consistent with scheduled Navy training field experienced MMOs will be placed alongside existing Navy ship lookouts aboard select platforms and for a certain sub-set of training events. MMO qualifications must include expertise in species identification of regional marine mammal and sea turtle species and conducting behavioral observations. Presence of MMOs allows for verification of Navy lookout sighting efficiency, allows for more detailed species identification of marine mammal sightings, and provides an opportunity for an experienced biologist to make qualified observations on potential marine mammal behavior at the time of sighting.

Navy biologists and contracted biologists will be used; contracted MMOs must have appropriate security clearance to board Navy vessels and cannot have a conflict of interest in working for the Navy. MMOs will not be placed aboard Navy vessels for every Navy training event or major exercise, but during specifically identified opportunities deemed appropriate for data collection efforts. The events selected for MMO participation will take into account safety, logistics, and operational concerns.

MMOs will observe from the same height above water as the lookouts. Of note, these MMOs will not be part of the Navy's formal reporting chain of command during their data collection efforts; Navy lookouts will continue to serve as the primary reporting means within the Navy chain of command for marine mammal sightings. The only exception is that if an animal is observed within the shutdown zone that has not been observed by the lookout, the MMO will inform the lookout of the sighting for the lookout to take the appropriate action through the chain of command.

MMOs will observe from the same height above water as the lookouts. MMOs will collect the same information on a given sighting that Navy lookout report. Because of their relative marine mammal experience, MMOs will also attempt species identification to the lowest taxon possible, more detailed information on marine mammal behavior if warranted. All MMO sighting and associated data collection will be conducted according to a standard operating procedure (SOP), and will be integrated into the ICMP data set.

The types of exercises and level of effort that are proposed for this type of monitoring are outlined in **Table ES-1**.

**Passive Acoustic Monitoring-** Opportunistic data collected as part of the M3R effort at SOAR (described in Study 2) may offer insights to animal vocalization rates, potential dive pattern, and possible movement in relation to exercise events. This field is relatively new and the M3R technology still being developed. When available, information derived from M3R monitoring in relation to animal behavior response, or lack of response may be incorporated.

Marine Mammal Tagging- Beaked whale or surrogate species animal tagging- Attempts to tag suitable animals will be conducted prior to a given Navy event, allowing animals the opportunity to distribute naturally prior to any potential immediate exposure to training activities. Tags shall be applied in a geographical area within SOCAL that is likely to be transited by Navy vessels during the training event. As part of the Monitoring Plan implementation, specific tagging SOPs and protocols will be developed. Various categories of tags will be reviewed for ease of use, data quality, longevity, and availability. A benefit to a mix of tag types is the maximization of data collections. Some tags have longer durations over days-week-months (e.g., satellite), while others provide more discreet data on vertical and horizontal movements as well as pitch, roll and acoustics (hours-days). Tagging will be conducted during the week prior to a specified Navy training event. However, depending on the species, not all tagged animals may remain in a given area as part of their normal foraging and movement patterns. For instance, blue whales tagged in Southern California can travel up to 25-40 nm (46-74 km) per day (Mate et al., 1999; B. Mate, unpublished data). If DTAGs are deployed and an animal remains in an exercise area, then direct measures of potential acoustic exposures by individual animals can be determined along with any behavioral reactions, or lack of reactions. It should be cautioned that finding, approaching, and tagging these rather cryptic species such as beaked whales is a very difficult process, and successful tag attachment can not be guaranteed.

# STUDY 4: WHAT ARE THE BEHAVIORAL RESPONSES OF MARINE MAMMALS AND SEA TURTLES THAT ARE EXPOSED TO EXPLOSIVES?

Documenting known at-sea behavioral reactions of marine mammal to underwater explosion that occur on relatively short time scales is complicated by lack of information and direct observations of cause-and-effects. Any particular reaction is likely to be conditional on the species in question, and a host of other factors such as feeding status, breeding status, time of day, overall health, and other issues. In order to address this question, there is a need to assess whether marine mammals and sea turtles are not only at the surface, but in the water column where they could be potentially exposed to underwater explosions. If animals are not present, then there would be no exposure and no possibility of behavioral reaction, or lack of reaction. In order to address this question, there is a need to observe marine mammals and sea turtles not only at the surface, but to the extent possible in the water column. While shipboard surveys are preferable in many ways (slow speed, offshore survey ability and duration, close approaches), they do not allow for observation of animals that are below the ocean surface as do aerial surveys. Therefore, for this study, a combination of aerial and vessel surveys may be used. Current mitigation measures by Navy exercise participants include monitoring the exclusion zone (size depends on the type and size of the explosives being used) beginning 30 minutes prior to detonation and for 30 minutes post detonation.

**Methods-** For specified training events, aerial or vessel surveys will be used 1-2 days prior to, during if safely possible, and 1-5 days post detonation. The variation in the number of days after allows for the detection of animals that gradually return to an area, if they indeed do change their distribution in response to underwater detonation events.

Surveys will include any specified exclusion zone around a particular detonation point plus 2,000 yards (1,829 m) beyond the exclusion zone but in no circumstances will aerial and vessels enter the safety designated for participants, which may exceed the exclusion zone and additional 2,000 yard (1,829 m) buffer. Safety of personnel is paramount at all times. For vessel based surveys a passive acoustic system, hydrophone or towed array if available, could be used to determine if marine mammals are in the area before and after a detonation event. Depending on animals sighted, it may be possible to conduct focal surveys of animals outside of the exclusion zone (detonations could be delayed if marine mammals or sea turtles are observed within the exclusion zone) to record behavioral responses to the detonations

The primary goal will be to survey detonation events with multiple detonations and larger live ordnance (5/54 guns shells, SM-2 missiles, MK80 series aerial bombs). This includes Sinking Exercise (SINKEX), Surface-to-Surface Gunnery Exercise (GUNEX specifically with platforms using 5/54 shells), Surface-to-Surface Missile Exercise (MISSILEX), or Bombing Exercise (BOMBEX). Given there may significant annual variability in which events occur more frequently within SOCAL, the Navy will not agree to survey a minimum number of events per year.

Brief aerial or vessel based surveys of the detonation area taking into account local oceanographic currents will be conducted for stranded animals over a two day period post detonation event. If any distressed, injured or stranded animals are observed, an assessment of the animal's disposition (alive, injured, dead, or degree of decomposition) will be reported immediately for appropriate action (notification to NMFS Regional Stranding Coordinator). When conducting a particular survey, the survey team will collect: 1) species identification and group size; 2) location and relative distance from the detonation site; 3) the behavior of marine mammals and sea turtles including standard environmental and oceanographic parameters; 4) date, time and visual conditions associated with each observation; 5) direction of travel relative to the detonation site; and 6) duration of the observation. For safety considerations aerial surveys will only be conducted before and after detonation events. Animal sightings and relative distance from a particular detonation site will be used post-survey to determine potential received energy and pressure. This data will be used, post-survey, to estimate the number of marine mammals and sea turtles exposed to different received levels (energy and pressure based on distance to the source, bathymetry, oceanographic conditions and the type and size of detonation) and their corresponding behavior.

*Visual Surveys - Shore-based (for nearshore events)-* Following near shore underwater detonation events, primarily around certain portions of San Clemente Island as described in the SOCAL DEIS\DOEIS (DoN, 2008), aerial, vessel, or land-based surveys of beaches will be conducted for stranded marine animals following nearshore underwater detonation events. If any distressed, injured or stranded animals are observed, an assessment of the animal's condition (alive, injured, dead, or degree of decomposition) will be reported immediately to the Navy and NMFS Regional Stranding Coordinator for appropriate action.

# STUDY 5: IS THE NAVY'S SUITE OF MITIGATION MEASURES EFFECTIVE AT AVOIDING INJURY AND MORTALITY OF MARINE MAMMALS AND SEA TURTLES?

It is the Navy's position that the suites of mitigation measures for sonar and explosives are effective at avoiding exposures of marine mammals to levels of energy or pressure from sonar or explosives that would result in harm or mortality of marine mammals. Through several methods, this study will provide the scientific data needed to support that position. The Navy will: 1) conduct aerial surveys before and after two major exercises per year (at least one of which includes multiple explosive detonations) to determine whether animals have been injured in the exercise area; and 2) conduct a comparison of professional marine mammal observers and Navy lookouts.

**Methods-** For this study a combination of MMO/lookout comparison and aerial visual surveys is proposed.

**MMO/Lookout comparison-** Navy lookouts are provided with extensive training to detect anything in the water 360 degrees around Navy vessels. This includes marine mammals. The Navy feels strongly that despite the fact that lookouts are not biologists trained to identify marine animals to species, that Navy lookouts have the skills to reasonably detect all marine mammals and sea turtles that are visible at the surface. In order to provide the scientific data to support this position, the Navy will initiate a side-by-side comparison of Navy lookouts ability to detect marine mammals at sea with sightings made by professional marine mammal observers. It is assumed that the abilities of Navy lookouts and professional marine mammal observers will vary; therefore, it is important that data be collected from many locations, in many environmental conditions, with many different lookouts and MMOs. Therefore, as part of the overall Navy ICMP, some of the data will be collected within the SOCAL Range Complex.

MMOs will be placed on Navy vessels during regularly scheduled training events in the SOCAL Range Complex. MMOs qualifications must include expertise in species identification of regional marine mammal and sea turtle species and experience collecting behavioral data. Experience as a NMFS marine mammal observer is preferred, but not required. Navy biologists and contracted biologists will be used; contracted MMOs must have appropriate security clearance to board Navy vessels. As noted above, MMOs will not be placed aboard Navy vessels for every Navy training event or major exercise, but during specifically identified opportunities deemed appropriate for data collection efforts. Additionally, the events selected for MMO participation will take into account safety, logistics, and operational concerns associated with such an endeavor. Navy lookouts will not be specially chosen.

Marine mammal observers will observe from the same height above water as the lookouts. Navy lookouts will officially be on duty and have the same responsibilities that they always do on duty (no more, no less). MMOs will not be part of the Navy's formal reporting chain of command during their data collection efforts; Navy lookouts will continue to serve as the primary reporting means within the Navy chain of command for marine mammal sightings. The only exception is that if an animal is observed within the shutdown zone that has not been observed by the lookout, the MMO will inform the lookout of the sighting for the lookout to take the appropriate action through the chain of command.

To the extent practicable, the MMO and lookouts will try to avoid cueing each other when they observe a marine mammal. Depending on ship configuration, the MMOs and lookout may be on the same bridge wing, or the MMO may be at a position above the bridge (about 15 ft or 4.5 m on most MFAS equipped ships). Because of their relative marine mammal experience, MMOs will also attempt species identification to the lowest taxon possible, more detailed information on marine mammal behavior if warranted. All MMO sighting and associated data collection will be conducted according to a standard operating procedure (SOP), and will be integrated into the ICMP data set.

Comparisons of the following will be made between experienced observers and the lookouts 1) Rate of detection: Comparison of the number of animals sighted per hour (or other appropriate sighting period), 2) Distance of sighting: Comparison of the distance where the sighting was first made, 3) Distance estimation: Consistency of sighting distance estimates, 4) Animal size

estimation: Comparison of animal size estimation (either by actual length, estimated length, or by grouping -small or dolphin size, medium, and large (definition of appropriate size categories will be determined prior to these studies), 5) Direction of travel relative to the ship or by compass bearing, 6) Behavior categorization: Comparison of the categorized behaviors.

The types of exercises and level of effort that are proposed for this type of monitoring are outlined in **Table ES-1**.

*Visual survey: Aerial-* A contracted team will conduct pre and post aerial surveys, taking local oceanographic currents into account, of the exercise area as well as a shoreline survey of San Clemente Island and possibly San Nicolas Island. Species composition of at sea and on land marine animals will be reported. If any distressed, injured or stranded animals are observed, an assessment of the animal's disposition (alive, injured, dead, or degree of decomposition) will be reported immediately as per the SOCAL Marine Mammal Stranding Plan to CPF and Commander, Third Fleet for appropriate action (notification to NMFS Regional Stranding Coordinator).

These aerial surveys will be the same as those conducted for other SOCAL monitoring studies. However, for this study in particular, survey data will include identification of any distressed, injured or stranded animals both in the training event area and adjacent island coastlines. The types of exercises and level of effort that are proposed for this type of monitoring are outlined in **Table 2**.

## **IMPLEMENTATION – ANALYSIS – REPORTING**

Worldwide, a suite of visual and acoustic monitoring techniques has been used to assess the effects of anthropogenic sound on marine mammals (Barlow and Gisiner, 2006). The SOCAL Range Complex Monitoring Plan proposes monitoring goals that are unique with regard to their breadth as well as their focus on potential impacts of MFAS and underwater explosions on marine mammals and sea turtles. To accomplish these goals, the Navy will use similar methods of implementation and data analysis which have demonstrated success in comparable monitoring programs studying the effects of anthropogenic sound on marine animals.

# SOCAL RANGE COMPLEX MONITORING PLAN IMPLEMENTATION AND ANALYSIS

Based upon the Sonar Positional Reporting System (SPORTS) and knowledge of training events in the SOCAL Range Complex, Navy operators determined that several categories of training events are appropriate for marine mammal monitoring within the SOCAL Range Complex. These include major exercise, intermediate-level exercises and when appropriate, unit level training (ULT). ULT offers the best opportunity for multiple study collaboration without significant impacts to larger scale events, as well as easier schedule adjustments. The goal of this monitoring plan is to select from the best representative exercise in which to schedule the most appropriate monitoring, with the understanding that major exercise undergo significant schedule changes base on real-world commitments which may or may not therefore limit the availability of monitoring within these major exercises.

Contracted third party data collection will be collected by qualified, professional marine mammal and sea turtle biologists that are experts in their field. Researchers will provide annual reports to the Navy, however, this is expected to be an ongoing process with data collected, analyzed and interpreted over many years. It is not likely that firm conclusions can be drawn on most questions within a single year of monitoring effort due to the difficulty in achieving sufficient sample sizes for statistical analysis. The Navy will provide annual reports to NMFS headquarters (HQ) in fulfillment of the MMPA LOA requirements. The report will provide information on the amount and spatial/temporal distribution of monitoring effort as well as summaries of data collected and any preliminary results that may be available from analysis.

While the monitoring described in this plan represent the best estimate of availability, there may be instances within any given year where exercise schedules shift, survey crew availability becomes limited, or extreme weather precludes effective sampling. In case of monitoring delay based on these conditions, monitoring effort will be re-scheduled at the next available opportunity. In the event that a particular target exercise is not available within the remainder of a particular year, monitoring may have to be made up in a following year.

**Table ES-1** provides detail about how the SOCAL Range Complex Monitoring Plan will be implemented from 2009 to 2013. After the issuance of the LOA, implementation of this monitoring plan will commence in 2009 at which time monitoring will begin gradually and then ramp up in 2010. Many of the study hours may overlap when implemented, allowing for data to be collected for more than one study simultaneously.

The Navy will be investing significant funding and personnel towards this monitoring program and intends to conduct the research in a scientifically sound and robust manner. The Navy is committed to conducting research until the original program objectives have been answered to the satisfaction of both NMFS and Navy. Therefore, it is in the best interest of the Navy to choose studies wisely in each range complex that are the most likely to collect large data sets, and will enable the Navy and NMFS to answer required questions. Some field methods may be applied throughout Navy ranges, while other methodologies may be specially selected for one or two ranges that are most likely to produce the best quality data.

The four research projects summarized in **Appendix A** suggest that the sample size required for statistically significant results varies between species, season and project. For the SOCAL Monitoring Plan, therefore, it is premature to dictate before data collection begins what sample size will be required from each species in each study. This is particularly true given that research will be conducted on a diversity of species. The SOCAL Plan, as written, covers research on the effects from MFAS and explosives on a diversity of mysticete and odonotocete species found in the SOCAL. This range of species will make each study unique in the sense of knowing when enough data have been collected. As

#### FINAL 09 January 2009

a result, it may be prudent to initially focus some of the studies on prioritized species that are likely to provide more data collection opportunities and use those as representative species.

Using the Acoustic Thermometry of Ocean Climate (ATOC) and SURTASS Low-Frequency Active Sonar monitoring programs as a guideline for success (**Appendix A**), one thing becomes clear - the key to the success of the plan's execution and analysis is using scientific professionals that are the top of their field (Aburto et al., 1997; Au et al., 1997; Frankel and Clark, 1998 and 2000; NRC, 2000, 2003, 2005; Croll et al., 2001; ONR, 2001; Costa et al., 2003; Fristrup et al., 2003; Clark and Altman, 2006; Mobley, 2001, 2006). It's the Navy's intention that the SOCAL Monitoring Plan be implemented by a team of qualified, professional marine mammal and sea turtle biologists that are experts in their field. This team of experts will include statistical analysts to analyze data and make recommendations as to when they are beginning to see a pattern in the data and/or when the study designs need to be slightly altered for more robust data collection. This adaptive management process will provide a critical feedback loop to allow for adapting to new methods and evolving methodology. The process will be transparent to the public in the sense of yearly reporting to NMFS under the MMPA permit as well as encouraging the scientific team to publish results as they become available.

Although it is not typically considered valid to combine data sets from various platforms, (e.g., shipboard and aerial surveys) this will need to occur in order to provide the best possible data coverage. Issues related to data compatibility will be confronted, given that the use of scientifically acceptable combinations of methods will be critical to accomplishing goals and objectives. Data collection methods will also be standardized to allow for comparison from ranges in different geographic locations. For example, as with the research programs described in **Appendix A**, it is suggested that data collected for the range complex plans will be assessed using a software program that can be custom designed (e.g., Noldus products, Cornell's Aardvark) to provide the framework for standardization of data collection and analysis between the different geographical regions. A data management system will be developed to assure standardized, quality data are collected towards meeting of the goals.

New technology and techniques will be incorporated as part of the Navy's adaptive management strategy. Adaptive measures and feedback from the experts will allow flexibility within a given year and/or within years so as to best achieve monitoring plan goals and take into consideration shifting demands, inclement weather and other unforeseen events. For example, flexibility is built in to monitor an alternate but equal training exercise within the year and/or in a following year in the instance an operational schedule changes, is delayed or cancelled. This flexibility ensures monitoring will occur under the best of circumstances and conditions.

In addition to the studies conducted under the SOCAL Range Complex Monitoring Plan, the Navy intends to collaborate with other researchers in California that are conducting complimentary research on this topic. Those studies will not replace the Navy's obligation under the NMFS LOA requirements, but will augment the resources provided to the Plan's specific questions.

# ICMP AND RELATIONSHIP TO SOCAL RANGE COMPLEX MONITORING PROGRAM

The ICMP is currently in development by the Navy. The program does not duplicate the SOCAL Range Complex Monitoring Plan, instead it's intended to provide the overarching coordination that will support compilation of data from range-specific monitoring plans (e.g., SOCAL Range Complex plan) as well as Navy funded R&D studies. The ICMP will coordinate the monitoring programs progress towards meeting its goals and develop a data management plan. A program review board is also being considered to provide additional guidance. The ICMP will be evaluated annually to provide a matrix for progress and goals for the following year, and will make recommendations on adaptive management for refinement and analysis of the monitoring methods.

Due to the complexity of the ICMP and large number of U.S. Navy Range Complexes and training events, the Navy is considering the dedication of a Program Manager to oversee the ICMP. Specific qualifications, roles and responsibilities are yet to be determined but may include the oversight and coordination of all range-complex monitoring plans.

FINAL 09 January 2009

### **ANALYSIS AND REPORTING**

The Navy is currently working on the overarching structure and coordination (ICMP) that will, over time, compile data from both range-specific monitoring plans (e.g., SOCAL monitoring plan) as well as Navy funded research and development (R&D) studies. The analysis protocols are still in development phase at this time. However, data collection methods will be standardized to allow for comparison from ranges in different geographic locations. The sampling scheme for the program will be developed so that the results are scientifically defensible. For example, since all data will be collected using a behavioral program like Noldus, data collection will be standardized between the different geographical regions. A data management system will be developed to assure standardized, quality data are collected towards meeting of the goals. The data management plan shall provide standard marine species sighting forms for Navy lookouts and biologists to use to standardize data collection. Annual reports summarizing effort, analysis and results will be compiled and submitted to NMFS. These reports will allow the Navy and NMFS to assess and adaptively manage the Navy's monitoring effort to more effectively answer the questions outlined above.

Data collection will begin after February 2009, when the SOCAL LOA is issued and the monitoring plan finalized (See **Table ES-1** for year by year implementation schedule). Data collected from the SOCAL monitoring plan will be added to a Navy wide analysis of monitoring from other permitted Navy range complexes via the ICMP. All available data will be included in Navy's annual report and individual exercise reports for the SOCAL Range Complex as detailed in the requirements specified in the NMFS MMPA LOA. The Navy's reports will provide information on the amount and spatial/temporal distribution of monitoring effort as well as summaries of data collected and any preliminary results that may be available from analysis. This also includes an evaluation of the effectiveness of any given element within the SOCAL Range Complex monitoring program. All subsequent analysis shall be completed in time for Navy's five year report to NMFS.

All data will be considered Navy and NMFS proprietary at least throughout the five year period of the LOA. Annual Reports, associated data, and any conclusions based on data from this Monitoring Plan cannot be published or used by non-Navy or non-NMFS individuals or organizations without the written consent of both the Director of NOAA and the Secretary of the Navy or their designee.

#### ADAPTIVE MANAGEMENT

# BACKGROUND

NMFS acknowledges that the SOCAL Range Complex Monitoring Plan plan will enhance the understanding of how MFAS/HFAS or underwater detonations (as well as other environmental conditions) may, or may not, be associated with marine mammal injury or strandings. Additionally, NMFS also points out that information gained from the investigations associated with this Plan may be used in the adaptive management of mitigation or monitoring measures in subsequent LOAs, if appropriate.

Adaptive management is an iterative process of optimal decision making in the face of uncertainty, with an aim to reducing uncertainty over time via system monitoring. Within the natural resource management community, adaptive management involves ongoing, real-time learning and knowledge creation, both in a substantive sense and in terms of the adaptive process itself. Adaptive management focuses on learning and adapting, through partnerships of managers, scientists, and other stakeholders who learn together how to create and maintain sustainable ecosystems (Williams el at., 2007). Adaptive management helps science managers maintain FLEXIBILTY in their decisions, knowing that uncertainties exist and provides managers the latitude to change direction; will improve UNDERSTANDING of ecological systems to achieve management objectives; and is about taking ACTION to improve progress towards desired outcomes (Williams et al., 2008). Further discussion of adaptive management in the natural resource community is available from the U.S. Department of Interior's Adaptive Management Guidelines: http://www.doi.gov/initiatives/AdaptiveManagement/index.html

The Navy's adative management of the SOCAL Range Complex Monitoring Plan involves close coordination with NMFS to align marine mammal monitoring with the Plan's overall objectives as stated within earlier sections of the Plan. To recap, the objectives of the Navy's SOCAL Range Complex Monitoring Plan are to determine:

1. Are marine mammals and sea turtles exposed to mid-frequency active sonar (MFAS), especially at levels associated with adverse effects (i.e., based on NMFS' criteria for behavioral harassment, TTS, or PTS)? If so, at what levels are they exposed?

2. If marine mammals and sea turtles are exposed to MFAS in SOCAL, do they redistribute geographically as a result of continued exposure? If so, how long does the redistribution last?

3. If marine mammals and sea turtles are exposed to MFAS, what are their behavioral responses to various levels?

4. What are the behavioral responses of marine mammals and sea turtles that are exposed to explosives at specific levels?

5. Is the Navy's suite of mitigation measures for MFAS and explosives (e.g., PMAP, major exercise measures agreed to by the Navy through permitting) effective at avoiding TTS, injury, and mortality of marine mammals and sea turtles?

## **ADAPTIVE MANAGEMENT IMPLEMENTATION**

There are periodic exercise and annual reporting requirements contained in NMFS MMPA authorization associated with the SOCAL Range Complex EIS\OEIS. Following the Navy's Annual Report to NMFS, the Navy will request specific written discussion from NMFS of NMFS's assessment of the Plan's past year results. The goal of this consultation and collaboration would be to determine if these research elements and associated results continue to meet the overall objectives of the Plan specific to the SOCAL Range Complex. For instance, if one particilar research element does not provide direct or indirect support to one of the objectives listed above, then resources for future instances of that element could be re-directed to other research elements that do provide more support.

The actual Adaptive Management Reassessment (AMR) will be a multipart review. Initial accomplishments will be tabulated by Navy subject matter experts familiar with marine mammal monitoring. If available, collaberation with regional Southern California NMFS scientists, academic scientists, and other non-Navy subject matter experts will be informally sought. As of this time, there is no formal mechanism in which to compensate a non-Navy "expert team", but this is one goal for the ICMP to designated, structure, and potentially fund. The Navy will then consult with the NMFS Office of Protected Resources in discussion of lessons learned and recommended way forward for the next year's sampling effort.

Until at least one or two years worth of monitoring data are collected and analyzed both within the SOCAL Range Complex and in context of the ICMP, it is premature to guess which, if any of the proposed elements contained in this Plan will provide the most scientifically valid information to address the objectives. Most likely it will be a combination of elements that will provide the best data in addressing MFAS and explosive effects or lack of effects on the marine mammals within the SOCAL Range Complex. The original intent of this Monitoring Plan is to integrated into both the text discussions on research elements, and Table ES-1 allocation of effort, what is anticipated as being the best allocation of resources to address the Plan's objectives.

Proper application of the adaptive management concept will allow future adjustments to be made to the SOCAL Range Complex Monitoring Plan that will enhance overall scientific conclusions, lead to better statistical approaches, integrate new technologices in marine mammal monitoring and detection, and provide a stronger foundation upon which to base mitigation and policy decisions. In addition, as part of the annual review, a more complete cost-benefit analysis can be presented based on actual monitoring cost by research element within SOCAL.

# APPENDIX A- ADDITIONAL NAVY RESEARCH AND OTHER STUDIES

### NAVY FUNDED MARINE MAMMAL RESEARCH PROGRAM

In August 2008, a new Navy oversight committee for Navy funded marine mammal research was formed by the Assistant Secretary of the Navy (Installations and Environment) and CNO N4. This oversight committee is call the Sonar and Living Marine Resources Research Oversight Group (SLMRROG). The goal of the SLMRROG is to identify Navy funded marine species research requirements, ensure research meets science and environmental reporting needs, solicit input from the greater marine mammal science community, and establish a consensus on prioritized research requirements. An existing CNO N45 and ONR coordinated Science & Technology and Research & Development program focused on marine mammals and sound for the past twenty years will fall under the SLMRROG umbrella.

Total investment in this program via CNO N45 and ONR for FY07-FY09 is \$26 million, and continued funding at levels greater than \$14 million is foreseen in subsequent years. The CNO N45 and ONR coordinated Science & Technology and Research & Development (S&T R&D) program currently is focused in the following areas through the end of FY09

- Comprises four interrelated areas: determining marine mammal demographics; establishing accepted criteria and thresholds to measure the effects of naval activities; developing effective protective methods to lessen those effects; and further understanding the effects of man-made sound fields on marine life.
- Provides better biological data and tools to enable the Fleet to train prior to deployments at a minimal risk to marine mammals.
- Seeks to make monitoring and mitigation as compatible as possible with Fleet sensors, data displays and personnel training.

The SOCAL DEIS/DOEIS summarized some of the general science on past studies of anthropogenic (i.e., human generated) noise on marine mammals (DoN, 2008). Other related references also include Cox et al., 2006; Deeck, 2006; Nowacek et al., 2007; and Southall et al., 2008). In light of continued discoveries and identification of knowledge gaps from scientific references cite above, continuing adjustments and prioritization to the R&D S&T program will be achieved via consensus with the SLMRROG in order to advance the knowledge of marine mammal science.

It should be noted, the N45 and ONR marine mammal S&T R&D program is a separately funded and administered program from the proposed SOCAL Range Complex Monitoring Plan to be funded by U.S. Pacific Fleet. Both programs (S&T R&D and Range Complex monitoring) can be complementary in many instances and data from one can be leveraged and used within the other.

In support of this complementary nature, several significant projects funded by the Navy S&T R&D program are funded through FY11 and currently ongoing within SOCAL. The SOCAL Monitoring Plan will integrate elements and data from these region specific studies into this Plan as appropriate.

# NAVY FUNDED (CNO N45/ONR R&D S&T) SCIENCE PROJECTS WITHIN SOUTHERN CALIFORNIA

While not being proposed for funding under the U.S. Pacific Fleet SOCAL Range Complex Monitoring Plan, basic biological information from the CNO N45/ONR S&T R&D will contribute to the understanding of regional SOCAL marine mammal populations, as well as contribute to the research of impacts or lack of impacts from Navy operations within SOCAL.

For FY09-11, several comprehensive marine mammal monitoring projects are currently funded within Southern California. These include:

- Marine Mammal Vocalization Characterization
- SCORE Marine Mammal Monitoring
- California Cooperative Oceanic Fisheries Investigation (CalCOFI)
- Cetacean Trends In The California Current
- Southern California Offshore Range<sup>2</sup> (SCORE) Marine Mammal Response to Naval Operations

Details of these particular Navy funded S&T R&D programs are provided below and some preliminary date contained in Hildebrand (2005, 2007).

# Marine Mammal Vocalization Characterization

Complete an assessment of the probability of detection of several species of marine mammals from various passive acoustic sensors in the SCORE range. Provide information on the initial scope of using broadband energy as a suggestion of behavior of a large group of marine mammals, similar species, or guild of marine mammals with similar behavior. Continue the physical characterization of the ocean environment in SCORE region of interest to provide base information related to marine mammal behavioral ecology. Continue to take HARP measurement data in the Pt. Sur region to provide data and insight as to flow of marine mammals into and out of the Southern California region. Complete the study of long-term ambient noise trends in the Southern California region. Performing Agency: Scripps Institute of Oceanography

# SCORE Passive Acoustic and Visual Marine Mammal Monitoring

Complete evaluation of range hydrophones to detect various species of marine mammals under various environmental conditions; specifically, conduct visual verification via aircraft surveys; deploy HARP buoys for long-term data collection; conduct long-term visual/acoustic detection comparisons with FLIP; place emphasis on beaked whale detection and tracking; and develop acoustic classification algorithms. Performing Agency: Scripps Institute of Oceanography

<sup>&</sup>lt;sup>2</sup> SCORE is older acronym for the area now contained within the smaller Southern California Offshore ASW Range (SOAR) as a sub-set of the larger Southern California Range Complex (SOCAL Range Complex)

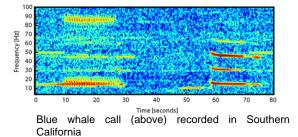
FINAL 09 January 2009





Recent FLIP (above) and Acoustic Recording Packages (below) for PAM deployments in SOCAL west of San Clemente Island





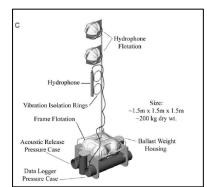
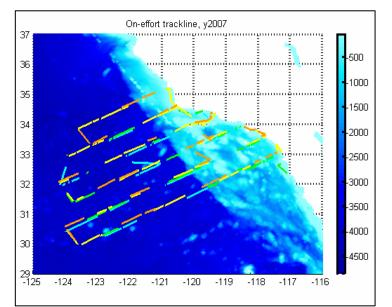


Diagram of SIO High-frequency Recording Package

# California Cooperative Oceanic Fisheries Investigation (CalCOFI)

Develop predictive modeling of marine mammal presence/abundance in the Southern California Region, specifically, collaborate with California Cooperative Oceanic Fisheries Investigation (CalCOFI) for environmental data analysis; conduct visual survey support for verification; conduct HARP (a passive acoustic monitoring buoy) and other ancillary sensor deployment, retrieval, and data analysis; continue development of marine mammal density model for use in specialized, defined areas of interest; and continue development of predictive model for estimates of beaked whale abundance. Cetacean survey data from CalCOFI cruises conducted in southern California has been funded by the Navy R&D program. These cruises have been conducted consistently on the same transect lines over the past 60 years and provide one of the longest and most extensive time series of physical and biological oceanographic data in the world. Approximately four years ago, Scripps Institution of Oceanography was awarded a contract to add visual and acoustic surveys of cetaceans to the CalCOFI cruises. Four seasonal cruises were conducted annually. A towed hydrophone is used to detect vocalizing cetaceans. Sonobuoys were deployed and acoustic signals recorded when the ship was stopped for oceanographic observations. The goals of the cetacean surveys are to determine the temporal and spatial patterns of cetacean distribution, to compare visual and acoustic survey methods and results, to quantify differences in vocalizations between cetacean species, and to make seasonal estimates of cetacean density and abundance within the study area. The surveys have been successful in achieving broad coverage. The greatest strength of this survey is its broad seasonal and geographic coverage within southern California. Sample sizes (numbers of sightings) are comparable or greater than the total number of SWFSC sightings from the same area. The weakness of the CalCOFI surveys are that, due to time constraints, the vessel cannot alter course during the survey to estimate group sizes or determine species identifications. A comparison of visual and acoustic detections has shown that most groups are detected by both methods. CalCOFI cetacean surveys are planned to continue for at least the next two years. To date, no estimates of cetacean density or abundance have been made from the CalCOFI surveys, but both are planned in the future. Plans also exist to model cetacean density as a function of habitat models using these survey data. Performing Agency: Scripps Institute of Oceanography



CalCOFI cetacean survey transects completed in 2007. Different colors represent cruises in 4 different seasons. Shading indicates water depth (graphic from Scripps Institute of Oceanography, Dr. John Hildebrand).

# Cetacean Trends In The California Current

Cetacean trends in the California current Determine trends in cetacean abundance in the California Current from 1991 to 2008 taking into consideration ecosystem variability.

# SCORE Marine Mammal Response to Naval Operations

Plan, coordinate, and participate in efforts to acquire information of marine mammal locations, movements, and behavior within the undersea SCORE range off southern California, during all seasons and with known variations in the physical ocean environment. Determine the normal animal behavior and the changes that can be correlated with naval training operations. Performing Agency: Scripps Institute of Oceanography

# Marine Mammal Monitoring on Navy Ranges (M3R)

The Navy already has an existing fixed passive acoustic array at SOAR mounted on the bottom of San Nicholas basin west of San Clemente Island, as well as a proposal for extending this array as part of the SOCAL DEIS/DOEIS (DoN, 2008). This system was originally designed to record underwater sounds and provide tracking capability for Navy training events. The hydrophones on this fixed system are not currently capable of recording vocalization from all marine mammal species, especially low frequency specialist such as some baleen whales (in particular, blue and fin whales). The existing hydrophones on SOAR are bandwidth limited to 8 - 40 kHz. Planned updates and refurbishment of this passive array are funded and design work in progress which will allow for greater frequency range once newer hydrophones are installed in summer 2009. After this refurbishment, hydrophone bandwidth will be increased to ~50 Hz – 40 kHz.

The Navy also plans on future integration of the Marine Mammal Monitoring on Navy Ranges (M3R) project within the SOAR underwater range (Tiemann et al., 2006). The main objective of the M3R project is to develop a toolset for passive detection, localization, and tracking of marine mammals using existing Navy undersea range infrastructure. The project by the Naval Undersea Warfare Center (NUWC) was originally funded by the Office of Naval Research (ONR) and now continuous under Chief of Naval Operations (CNO N45) funding. A necessary first step in this effort is the creation of a baseline of acoustic classification and behavior that requires long-term monitoring of marine mammals. As part of an overall comprehensive compliance program, M3R is working to develop new tools for tracking marine mammals. It should be noted, however, that M3R passive acoustics, especially real-time detection, is an emerging field that does need continued research especially as applied to classification, localization, and density estimation. Data from the M3R system tests on the fixed passive acoustic range at SOAR will be used opportunistically as available. The system is still in development and undergoing periodic field tests of marine mammal species identification based on passive detections. There has been recent success in particular with detection and classification of Cuvier's beaked whales. Prototype real-time classifiers for beaked whales are tentatively scheduled for deployment at SOAR by spring of 2009.

M3R has been funded by CNO N45 in FY08 for a 3-year marine mammal monitoring program within the SOCAL Range Complex. The major program objectives are to:

1. Measure the effect of active sonar on marine mammal populations with an emphasis on Cuvier's beaked whales.

2. Assess population size and structure of beaked whales and other species in relation to potential impacts using passive acoustic methods, tagging, and photo-identification.

3. Develop the algorithms and infrastructure required for long-term monitoring

To meet these objectives for the M3R program, the following tasks will be incorporated:

1. Collect SOAR hydrophone and visual/acoustic survey data in the range both in the presence and absence of active sonar exercises

2. Place satellite tags on marine mammals in and near the range to document the effect of sonar usage on their spatial and temporal distribution

#### FINAL 09 January 2009

3. Determine the abundance, residency patterns, and movements of marine mammals, including beaked whales, in the SOAR range through analysis of passive acoustic and photo-identification data

4. Collect verified species vocalization data for marine mammals found on the SOAR range

5. Develop detection, classification, and localization algorithms for as many marine mammal species as feasible

6. Develop and implement prototype classifiers for Cuvier's and Blainville's beaked whales

7. Upgrade the M3R processor for SOAR refurbishment hydrophone upgrades

8. Monitor environmental changes and effects on marine mammals

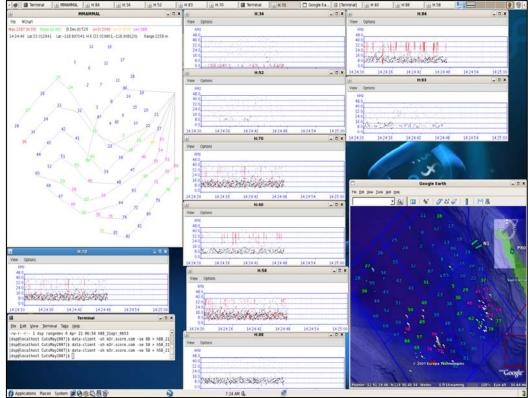
Performing Agency: Naval Undersea Warfare Command, Newport Rhode Island

# ADDITIONAL NON-NAVY FUNDED SOCAL REGIONAL MONITORING

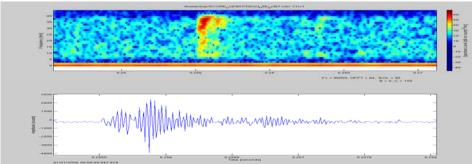
Where possible, collaboration will be sought with SOCAL academic researchers, scientists at Southwest Fisheries Science Center (SWFSC NMFS), and other regional science efforts to contribute additional broad area information on marine mammal distributions within SOCAL. A detailed description of all marine mammal scientific projects within Southern California is not currently available at the time of this Plan's submission deadline. However, it is the goal of the U.S. Navy Pacific Fleet SOCAL Monitoring Plan to solicit continued input and seek collaboration with these programs as they are identified.

Collaboration via leveraged funding, data sharing, and formal and informal meetings is being contemplated. A review of available non-Navy marine mammal projects within Southern California will be attempted by the end of FY09 and factored into the planned FY10 Adaptive Management Review discussed previously within the SOCAL Monitoring Plan.


#### FINAL 09 January 2009



Real-time M3R monitoring displays: Range display with activity shown by colored hydrophone numbers (upper left). Detection displays with common dolphin clicks and whistles (middle). Localization display (lower right).



Frequency (upper) and time (lower) plot of a Cuvier's beaked whale call on a SOAR hydrophone.



Identification photographs of Cuvier's beaked whale in SCORE. The same animal is shown in these two photographs taken on (a) October 24, 2007 and (b) October 26, 2007 (photos from Cascadia Research)

# DOD FUNDED MARINE MAMMAL RESEARCH

There is a U.S. Department of Defense environmental research program that also funds marine mammal research of interest to the Navy. These projects while often complementary, are separate for the Navy's (CNO N45/ONR) S&T R&D program and the Navy's U.S. Pacific Fleet SOCAL Monitoring Plan.

The Strategic Environmental Research and Development Program (SERDP) (<u>http://www.serdp.org</u>) is the Department of Defense's (DoD) environmental science and technology program, planned and executed in full partnership with the Department of Energy and the U.S. Environmental Protection Agency, with participation by numerous other federal and non-federal organizations.

Specific ongoing projects with future potential relevancy to the SOCAL Range Complex Monitoring Plan include:

# Predictive Spatial Analysis of Marine Mammal Habitats (SI-1390)/ Predictive Modeling of Marine Mammal Density from Existing Survey Data and Model Validation Using Upcoming Surveys (SI-1391)

The objectives of this project are to: (1) develop and test the robustness of existing and novel spatio-temporal models of marine mammal distribution, as predicted by physical conditions of the marine environment; (2) design a novel, hierarchical framework for analyzing marine mammal distributions across annual, seasonal and synoptic timeframes; and (3) assemble a spatial decision support system that allows Navy users to analyze model outputs and ancillary oceanographic data across multiple forecasting timescales. (performed by Duke University and Southwest Fisheries Science Center, NMFS)

One goal of this model based project is to allow estimation of dolphin and whale abundance in smaller geographical areas than the large sampling strata in current NMFS visual surveys. Survey and environmental data from 1986 to 2002 will be used to build spatially explicit models that predict cetacean density in the eastern North Pacific based on geographically fixed factors and environmental variables. Fundamentally, habitat modeling allows cetacean density to be interpolated between transect lines and between the relatively rare sightings of each species. Generalized Additive Models (GAM) will be used to define habitat relationships for cetaceans seen on past surveys in the eastern Pacific. The spatially explicit models will be validated using new survey and environmental data to be collected along the west coast of the U.S. and in the eastern tropical Pacific. The predictive power of these models will be evaluated across seasons using aerial survey data collected in the California Current region. It is anticipated that this research will develop and validate density models for approximately 20 species of toothed whales and 4 species of baleen whales. Further environmental variables will be added that trophically are closer to cetaceans by analysis of existing net-tow samples and acoustic backscatter data. Finally, a software interface will be written for the spatially explicit models and made accessible to the Navy.

# Acoustic Response and Detection of Marine Mammals on Navy Ranges Using a Digital Acoustic Recording Tag (SI-1539)

The objectives of this project are to: (1) ground truth acoustic monitoring on Navy ranges using boat-based observations and digital acoustic recording tags (DTAG); (2) develop tagging techniques and field efforts that use the DTAG to observe and monitor reactions of marine mammals to exposures of anthropogenic noise; (3) explore potential controlled exposure and opportunistic observation methods to evaluate safety zones based on beaked whale responses to sound; and (4) use results from (3) to prepare a detailed plan for a research program to study the effects of multiple stimuli including experimental controls.

#### LITERATURE CITED

- Alburto, A., D.J. Rountry, and J.L. Danzer. 1997. Behavioral Response of Blue Whales to Active Signals. Naval Command, Control, and Ocean Surveillance Center, San Diego, CA. Technical Report 1746. 102 p.
- Altmann, J. 1974. Observational studies of behaviour: sampling methods. Behaviour. 49:227-265.
- Au, W.W. L., P.E. Nachtigall, and J.L. Pawloski. 1997. Acoustic effects of the ATOC signal (75 Hz, 195 dB) on dolphins and whales. Journal of the Acoustical Society of America 101: 2973-2977.
- Baird, R.W., G.S. Schorr, D.L. Webster, D.J. McSweeney, and S.D. Mahaffy. 2006. Studies of beaked whale diving behavior and odontocete stock structure in Hawai'i in March/April 2006. Report prepared under contract No. AB133F-06-CN-0053 to Cascadia Research from the Southwest Fisheries Science Center, NMFS, La Jolla, CA.
- Baird, R.W., D.L. Webster, G.S. Schorr, D.J. McSweeney, and J. Barlow. 2008. Diel variation in beaked whale diving behavior. Marine Mammal Science. 24(3):630-642.
- Barlow, J. and R. Gisiner. 2006. Mitigating, monitoring and assessing the effects of anthropogenic sound on beaked whales. Journal of Cetacean Research and Management. 7:239-249.
- Barlow, J. and K. Forney. 2007. Abundance and population density of cetaceans in the California Current ecosystem. Fishery Bulletin 105:509–526.
- Bejder, L., A. Samuels, H. Whitehead and N. Gales. 2006. Interpreting short-term behavioural responses to disturbance within a longitudinal perspective. Animal Behavior, 72: pp. 1149-1158.
- Buckland, S.T., D.R. Anderson, K.P. Burnham, J.L. Laake, D.L. Borchers and L. Thomas. 2001. Introduction to distance sampling: Estimating abundance of biological populations. Oxford University Press, Oxford, UK.
- Buckland, S.T., D.R. Anderson, K.P. Burnham, J.L. Laake, D.L. Borchers, and L. Thomas, eds. 2004. Advanced Distance Sampling. Oxford University Press, Oxford, UK.
- Calambokidis, J., G.S. Schorr, G.H. Steiger, J. Francis, M. Bakhtiari, G. Marshall, E.M. Oleson, D. Gendron, and K. Robertson. 2008. Insights into the Underwater Diving, Feeding, and Calling Behavior of Blue Whales from a Suction-Cup- Attached Video-Imaging Tag (CRITTERCAM). Marine Technology Society Journal 41(4):19-29.
- Clark C.W. and N.S. Altman 2006. Acoustic Detections of blue whale (*Balaenoptera musculus*) and fin whale (*Balaenoptera physalus*) sounds during a SURTASS LFA exercise. IEEE Journal of Oceanic Engineering, 311(1): pp 120-128.
- Costa, D.P., D.E. Crocker, J. Gedamke, P.M. Webb, D.S. Houser, S.B. Blackwell, D. Waples, S.A. Hayes, and B.J. Le Boeuf. 2003. The effect of a low-frequency sound source (acoustic thermometry of the ocean climate) on the diving behavior of juvenile northern elephant seals, *Mirounga angustirostirs*. Journal of the Acoustical Society of America 113(2):1155-1165.
- Cox T.M., T.J. Ragen, A.J. Read, E. Vos, R.W. Baird, K. Balcomb, J. Barlow, J. Caldwell, T. Ranford, L. Crum, A. D'amico, G. D'spain, A. Fernández, J. Finneran, R. Gentry, W. Gerth, F. Gulland, J. Hildebrand, D. Houser, T. Hullar, P.D. Jepson, D. Ketten, C.D. Macleod, P. Miller, S. Moore, D.C. Mountain., D. Palka:, P. Ponganis, S. Rommel, T. Rowles, B. Taylor, P. Tyack, D. Wartzok, R. Gisiner, J. Meads, L. Benner. 2006. Understanding the impacts of anthropogenic sound on beaked whales. Journal of Cetacean Research and Management. 7:177–187.
- Croll, D.A., C.W. Clark, J. Calambokidis, W.T. Ellison and B.R. Tershy. 2001. Effect Of Anthropogenic Low-Frequency Noise On The foraging ecology of Balaenoptera whales. Animal Conservation 4: 13-27.

- Dawson, S., P. Wade, E. Slooten, and J. Barlow. 2008. Design and field methods for sighting surveys of cetaceans in coastal and riverine habitats. Mammal Review 38(1):19-49.
- Deeck, V.B. 2006. Studying marine mammal cognition in the wild: a review of four decades of playback experiments. Aquatic Mammals 32(4):461-482.
- DoN. 2005. Marine Resources Assessment for the Southern California Operating Area. Department of the Navy, Commander, U.S. Pacific Fleet.
- DoN. 2008. Southern California Range Complex: Draft Environmental Impact Statement\Draft Overseas Environmental Impact Statement-April 2008. Department of the Navy.
- Forney, K.A. 2007. Preliminary estimates of cetacean abundance along the U.S. west coast and within four National Marine Sanctuaries during 2005. U.S. Department of Commerce, NOAA Technical Memorandum, NMFS-SWFSC-406. 27 p.
- Forney, K.A., and J. Barlow. 1998. Seasonal patterns in the abundance and distribution of California cetaceans, 1991-1992. Marine Mammal Science 14(3):460-489.
- Frankel, A.S. and C.W. Clark. 1998. Results of low-frequency playback of M-sequence noise to humpback whales, *Megaptera novaeangliae*, in Hawaii. Canadian Journal of Zoology 76:521-535.
- Frankel, A.S. and C.W. Clark. 2000. Behavioral responses of humpback whales (*Megaptera novaeangliae*) to full-scale ATOC signals. Journal of the Acoustic Society of America 108(4):1930-1937.
- Hildebrand, J. 2005. Marine Mammal acoustic monitoring and habitat investigation, Southern California Channel Island region- Final Report for ONR # N00014-01-D-0043 D12- July 2005. Prepared by: Marine Physical Laboratory, Scripps Institute of Oceanography. Prepared for: Office of Naval Research, Washington, D.C. 166 pp.
- Hildebrand, J. 2007. Marine Mammal Acoustic Monitoring and Habitat Investigation, Southern California Offshore Region- Technical Report July 2006 - June 2007. Prepared by: Marine Physical Laboratory, Scripps Institute of Oceanography. Prepared: for Chief of Naval Operations, N45, Washington D.C. and Naval Post-Graduate School, Monterey, CA. NPS-OC-08-002. 42 pp.
- Johnson, M., L.S. Hickmott, N. A. Soto, and P.T. Madsen. 2008. Echolocation behaviour adapted to prey in foraging Blainville's beaked whale (*Mesoplodon densirostris*). Proceedings of Royal Society London 275(1631):133-139.
- Kinsey, D., P. Olson and T. Gerrodette. 2000. Marine mammal data collection procedures on research ship line-transect surveys by the Southwest Fisheries Science Center. SWFSC Administrative Report. LJ-00-08. 32p.
- Lammers, M.O., R.E. Brainard, W.W.L. Au, T.A. Mooney, and K. Wong. 2007. An ecological acoustic recorder (EAR) for long-term monitoring of biological and anthropogenic sounds on coral reefs and in nearby waters. Journal of the Acoustical Society of America. 123:1720-1728.
- Martin, P. and P. Bateson. 1993. Measuring behaviour an introductory guide. Second edition. Cambridge University Press, Cambridge, UK.
- Mate, B.R., B.A. Lagerquist, and J. Calambokidis. 1999. Movements of North Pacific blue whales during the feeding season off Southern California and their southern fall migration. Marine Mammal Science 15(4):1246-1257.
- Mellinger, D.K. and J. Barlow. 2003. Future directions for acoustic marine mammal surveys: stock assessment and habitat use. NOAA OAR Special Report, NOAA/PMEL Contribution 2557. 37 pp.
- Mellinger, D.K., K.M. Stafford, S.E. Moore, R.P. Dziak, and H. Matsumoto. 2007. An Overview of fixed passive acoustic observation methods for cetaceans. Oceanography 20(4):36-45.

- Mobley, J.R., S.S. Spitz, and R. Grotefendt. 2001. Abundance of humpback whales in Hawaiian waters: Results of 1993-2000 aerial surveys. Report prepared for the Hawaii Department of Land and Natural Resources and the Hawaiian Islands Humpback Whale National Marine Sanctuary, NOAA, U.S. Department of Commerce. 26 pp.
- Newcomb, J., R. Fisher, R. Field, G. Rayborn, S. Kuczaj, G. Ioup, J. Ioup, and A. Turgut. 2002. Measurements of Ambient Noise and Sperm Whale Vocalizations in the Northern Gulf of Mexico Using Near Bottom Hydrophones. IEEE Journal Of Oceanic Engineering:1365-1371.
- Nowacek, D.P., L.H. Thorne, D.W. Johnston, and P.L. Tyack. 2007. Responses of cetaceans to anthropogenic noise. Mammal Review 37(2):81-115.
- NRC. 2000. Marine mammals and low-frequency sound: Progress since 1994. National Research Council, National Academy Press, Washington, D.C.
- NRC. 2003. Ocean noise and marine mammals. National Research Council, National Academies Press, Washington, D.C.
- NRC. 2005. Marine Mammal Populations and Ocean Noise-Determining When Noise Causes Biologically Significant Effects. National Research Council, National Academies Press, Washington, D.C.
- Oleson, E.M., J. Calambokidis, J. Barlow, J.A. Hildebrand. 2007. Blue whale visual and acoustic encounter rates in the Southern California Bight. Marine Mammal Science 23(3): 574–597.
- Oleson, E.M., J. Calambokidis, W.C. Burgess, M.A. McDonald, C.A. LeDuc, J.A. Hildebrand. 2007. Behavioral context of call production by eastern North Pacific blue whales. Marine Ecology Progress Series 330: 269–284.
- ONR. 2001. Final environmental impact statement for the North Pacific Acoustic Laboratory, Volumes I and II. Office of Naval Research, Washington, DC.
- ONR. 2007. 3rd International Workshop on the Detection and Classification of Marine Mammals Using Passive Acoustics 24 - 26 July 2007. Boston, MA. Office of Naval Research. 28 pp.
- NMFS. 2008. Oregon, California and Washington Line-Transect Expedition (ORCAWALE)-NOAA marine mammal survey expedition scheduled to take place from 28 July – 01 Dec of

http://swfsc.noaa.gov/textblock.aspx?Division=PRD&ParentMenuId=562&id=12718

- Patenaude, N. J., W.J. Richardson, M.A. Smultea, W.R. Koski, and G.W. Miller. 2002. Aircraft sound and disturbance to bowhead and beluga whales during spring in the Alaskan Bering Sea. Marine Mammal Science 18: 309-335.
- Oswald, J.N., J. Barlow, and T.F. Norris. 2003. Acoustic identification of nine delphinid species in the eastern tropical Pacific Ocean. Marine Mammal Science. 19:20-37.
- Richardson, W.J., M.A. Fraker; B. Würsig, and R.S. Wells. 1985. Behavior of bowhead whales *Balaena mysticetus* summering in the Beaufort Sea: Reactions to industrial activities. Biological Conservation 32(3):195-230.
- Richardson, W.J., C.R. Greene, and B. Würsig. 1985. Behavior, disturbance responses and distribution of bowhead whales (*Balaena mysticetus*) in the eastern Beaufort Sea, 1980-84: A summary. OCS Study MMS 85-0034.
- Richardson, W.J., B. Würsig, and C.R. Greene, Jr. 1986. Reactions of bowhead whales, *Balaena mysticetus*, to seismic exploration in the Canadian Beaufort Sea. Journal Of The Acoustical Society Of America 79(4):1117-1128.
- Richardson, W.J., B. Würsig, and C.R. Greene, Jr. 1990. Reactions of bowhead whales, *Balaena mysticetus*, to drilling and dredging noise in the Canadian Beaufort Sea. Marine Environmental Research 29(2):135-160.
- Richardson, W.J., C.R. Green Jr., C.I Malme, and D.H Thmson. 1995. Marine Mammals And Noise. Academic Press, San Diego, CA. 576 p.

- Slooten, E., S.M. Dawson, W.J. Rayment. 2004. Aerial surveys for coastal dolphins: Abundance of Hector's dolphins off the South Island west coast, New Zealand. Marine Mammal Science. 20:477-490.
- Smultea, M.A. and B. Würsig. 1995. Behavioral reactions of bottlenose dolphins to the Mega Borg oil spill, Gulf of Mexico 1990. Aquatic Mammals 21: 171-181.
- Schorr, G.S., R.W. Baird, D.L. Webster, D.J. McSweeney, M.B. Hanson, R.D. Andrews and J. Barlow. 2007. Spatial distribution of Blainville's beaked whales, Cuvier's beaked whales, and short-finned pilot whales in Hawai'i using dorsal fin-attached satellite and VHF tags: Implications for management and conservation. Presented at the 17th Biennial Conference on the Biology of Marine Mammals, Cape Town, South Africa, 2007 (unpublished).
- Soldevilla, M.S., S.M. Wiggins, J. Calambokidis, A. Douglas, E.M. Oleson, J.A. Hildebrand. 2006. Marine Mammal Monitoring and Habitat Investigations During CALCOFI Surveys. In: California Cooperative Oceanic Fisheries Investigations Reports. Volume 47, January 1 to December 31, 2006. pp. 79-91.
- Southall, B. L. 2008. Marine Mammal Noise Exposure Criteria: Initial Scientific Recommendations. Aquatic Mammals 33(4): 411-521.
- Strindberg, S. and Buckland, S.T. 2004. Zigzag survey designs in line transect sampling. Journal of Agricultural, Biological, and Environmental Statistics 9:443–461.
- Tiemann, C.O., S.W. Martin, and J.R. Mobley, Jr. 2006. Aerial and Acoustic Marine Mammal Detection and Localization on Navy Ranges. IEEE Journal Of Oceanic Engineering 31(1):107-119.
- Thomas, L., D. Sandilands, and R. Williams. 2007. Designing line transect surveys for complex survey regions. Journal of Cetacean Research and Management 9:1–11.
- Tyack, P. 2007. Acoustic Response and Detection of Marine Mammals Using an Advanced Digital Acoustic Recording Tag. Prepared by: Woods Hole Oceanographic Institute, Woods Hole, MA. Prepared for: Strategic Environmental Research and Development Program (SERDP), Washington, D.C. Final Technical Report March 2007. SERDP SI-1188. DACA72-01-C-0011.
- Wiggins, S.M. and J.A. Hildebrand. 2007. High-frequency Acoustic Recording Package (HARP) for broad-band, long-term marine mammal monitoring. IEEE Symposium on Underwater Technology, Workshop on Scientific Use of Submarine Cables and Related Technologies. Pp. 551-557.
- Williams, B.K., R.C. Szaro, and C.D. Shapiro. 2007. Adaptive Management: The U.S. Department of the Interior Technical Guide. Adaptive Management Working Group, U.S. Department of the Interior, Washington, DC.
- Würsig, B., E.M. Dorsey, M.A. Fraker, R.S. Payne, and W.J. Richardson. 1985. Behavior of bowhead whales, *Balaena mysticetus*, summering in the Beaufort Sea: A description. Fishery Bulletin 83: 357-377.
- Würsig, B., E.M. Dorsey, W.J. Richardson, and R.S. Wells. 1989. Feeding, aerial and play behavior of the bowhead whale, *Balaena mysticetus*, summering in the Beaufort Sea. Aquatic Mammals 15: 27-37.
- Zimmer, W.M.X., M.P. Johnson, P.T. Madsen, and P.L Tyack. 2005. Echolocation clicks of freeranging Cuvier's beaked whales (*Ziphius cavirostris*). Journal of the Acoustic Society of America 117(6): 3919-3927.