#### U.S. Coral Reef Task Force



Watershed Partnership Initiative Ka'anapli, West Maui Kathy Chaston, NOAA, Feb 23 2012

### Partnership Agencies











Hawaii



DOI-USGS



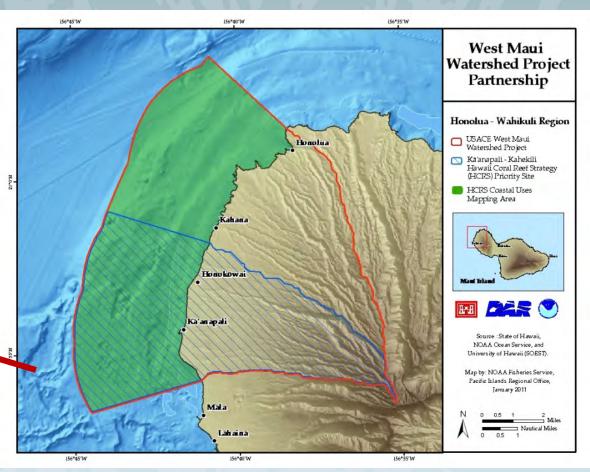
**USDA-NRCS** 



Wildlife Foundation

### Ka'anapali, West Maui







## Watershed Priority Needs



- Integrated reef to ridge planning
- Source and fate of pollutants
- 3. Coordination & community engagement
- 4. Project implementation

West Maui Watershed Plan: comprehensive, integrated & collaborative planning process sponsored by DLNR and USACE, Honolulu District; supported by DOH, NOAA, & EPA

#### West Maui Watershed Plan

Status: Pending Agreement ~ Mar 2012 Risk Decision Framework Underway Complete by ~ 2015

DLNR: - Lisa Ferentinos/Risa Minato

USACE - Cindy Barger

2 Kahekili Watershed

Watershed Coordinator (Tova Callendar)

Ka'anapali-Kahekili Watershed Management Plan

Status: Underway

Complete by ~ Dec 2012

SRGII - Andy Hood NDAA - Kathy Chaston

Coral Program & Local Action Strategies

DLNR

NRCS Restoration Grant Outreach

Status: Proposed NRCS

West Maui Mountains Watershed Management Plan

Status: Revision underway West Maui Mountains Watershed Partnership Conservation Action Plan (CAP)

Status: Underway;

Complete

by Apr 12 NDAA / The Nature Conservancy Maui Coral Reef Recovery Plan

Status: Underway Maui Nui Marine Resource Council

#### **Projects and Studies**

**Maui County General Plan** 

Status: Draft Under Consideration
Maoui County Dept Planning

West Maui Watershed Owners Manual

Status: Completed 1997
West Maui Advisory Committee

Lahaina WWTF Tracer Study

Status: Underway Complete

by Aug 12. UH, DOH, EPA, & USACE

Other Previous & Ongoing Academic Research

UH, DAR, SID, USGS, CZM, SeaGrant etc

Maui Coastal Use Mapping Project

Status: Underway
Complete Sep 12
DAR & NOAA

**Grooundwater Tracer Study** 

Status: Completed 2009

Low Flow Stream Analysis

Status: Underway
Complete 2014
CWRM & USGS

West Maui Reconnaissance Study

Status: Completed 2010

OLNR & USACE

Update to Groundwater Recharge Studies

Status: Underway
Complete 2014
CWRM & USGS

Groundwater Recharge & Availability Studies

Status: Completed

NITED STATES CORA

REEF TASK FORCE

#### West Maui Watershed Vision:

Improve the overall quality of the West Maui Watershed, from the summit of Pu`u Kukui to the outer reef, incorporating holistic management aspects of traditional Hawaiian land and natural resource management (such as ahupua'a principles) at the watershed level within a modern context.



#### West Maui Watershed Plan Goals

Project will be driven by stakeholder participation and will:

- Build of existing & ongoing activities
- Identify critical threats to reefs and watershed health
- Evaluate solutions to these threats from ridge to reef
- Prioritize actions, and implement restoration or remedial actions thru multiple partners







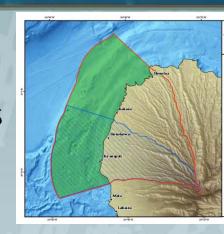
#### West Maui Watershed Plan

- Sponsors USACE and State of Hawai'i
- Status Pending execution of Cost Share Agreement
- Sandy States

- Scope Ka'anapali to Honolua
- Current Actions Under USACE Response to Climate
  Change program, developing a risk informed decision
  and planning framework to guide the Plan. Framework
  considers all threats, including climate change.
- Coastal use mapping (NOAA/DLNR)

## Ka'anapali Watershed Plan

- Lead: NOAA, SRGII
- Scope: Ka'anapali's 2 coastal watersheds (Honokowai and Wahikuli)

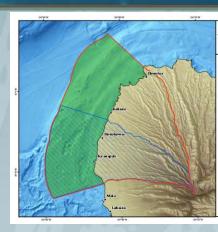


- Current Actions:
  - Draft watershed characterization end of Feb
  - Plan completed by October 2012
  - Watershed Coordinator hired (NFWF, DLNR, NOAA)

Web-site: <a href="http://www.kaanapaliwmp.com">http://www.kaanapaliwmp.com</a>

## Conservation Action plan

- Lead: DLNR, TNC
- Sponsor: NOAA
- Scope: Ka'anapali's 2 coastal watersheds (Honokowai and Wahikuli)



- Goal: Healthy coral reef ecosystem (>50% coral cover, good fish species diversity & abundance, appropriate levels of nutrients and sediments)
- Current Actions:
  - Draft CAP complete

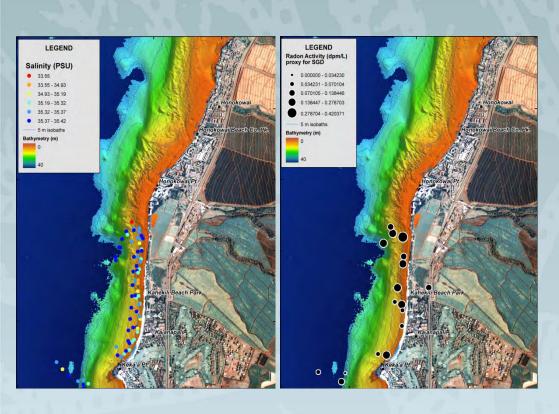
# Water Quality Monitoring

- Wastewater plume tracer study (EPA, USACE, HI DOH, UH): Determine time of travel between injection well & ocean seeps, and measure groundwater flux and nutrient flux
- 2. Submarine groundwater discharges, ambient marine water and groundwater wells (EPA):

  Measure nutrient and contaminant levels



# Integrated Geologic & Oceanographic studies



- Baseline high resolution benthic habitat mapping
- Physical Oceanography
- 3. Submarine groundwater discharge studies





Pacific Coral Reef Project

# Community Engagement

- Watershed Coordinator hired thru NFWF starts March 5<sup>th</sup> (Co-managed by DLNR, NOAA and NFWF)
- 2. Small grants program Fall 2012



## Project Implementation

#### Agriculture Best Management Practices


- USDA-NRCS offering cost-share incentives thru volunteer land conservation programs
- \$1.2 million in priority funding thru farm-bill costshare funds in FY12 -14 (outreach late March)
- Technical assistance in identifying & evaluating conservation practice & land management alternatives

# Project Implementation

- Rain garden installation workshop (NOAA, Horsley Witten, Center for Watershed Protection)
- Placeholder for Ka'anapli Watershed Management Plan (DLNR/NOAA)



## Next Steps & Opportunities



- Implement low hanging fruit
- Implement Ka'anapali WMP
- 3. Small grants program
- Replicate model to rest of West Maui

#### Questions?

#### Contacts:

- Kathy Chaston (NOAA): kathy.chaston@noaa.gov
- Cindy.Barger (USACE): cindy.s.barger@usace.army.mil
   Wendy Wiltse (EPA): wiltse.wendy@epamail.epa.gov
- Sharon Sawdey (NRCS) sharon.sawdey@hi.usda.gov
- Curt Storlazzi (USGS):cstorlazzi@usgs.gov
- Luna Kekoa ((HI DLNR): Edward.L.Kekoa@hawaii.gov
- Tova Calender (NFWF)

