2010 Census Redistricting Data

A Portrait of America for Local Areas

January 31, 2011

Access the Audio:

Toll free number: 888-324-9312

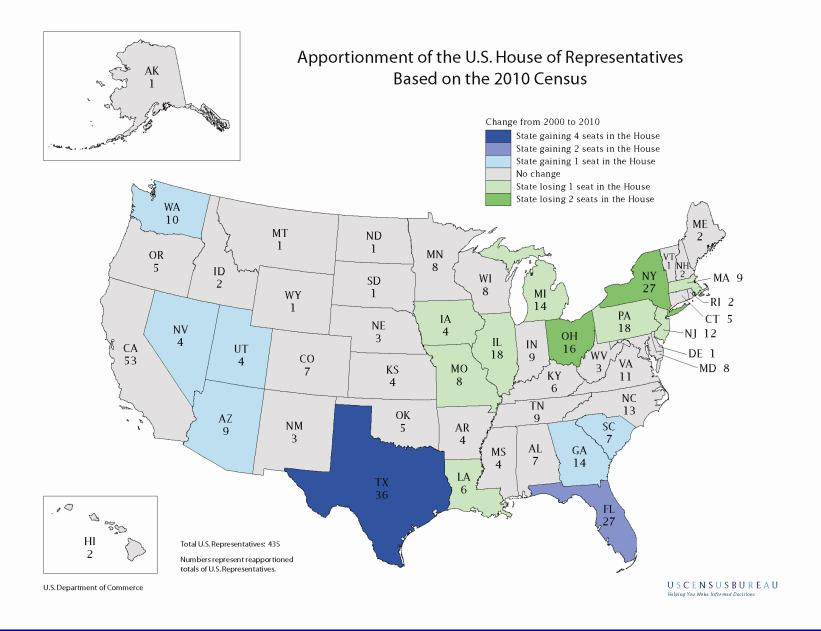
Participant passcode: CENSUS

Speakers

- Stacy Vidal, Public Information Office
- Cathy McCully, Chief, Census Redistricting Data Office

2010 RESIDENT POPULATION





The 2010 Census A Portrait of America

- Required by the U.S. Constitution
 - Article 1, Section 2
 - Decennial Census every 10 years
- On December 21, 2010, the first results of the 2010 Census were released providing each state with their resident population and number of representatives

- Redistricting data are used to redraw congressional and legislative boundaries
- County and city governments use census data to redraw the boundaries of local political subdivisions such as city councils, city wards, school assignment areas and even voting districts, to name a few

- TIGER/Line geographic shape files were shipped on a state-by-state basis to officials through the end of January 2011.
- The P.L. 94-171 redistricting data files will begin flowing on a state-by-state basis in early February 2011.

- P.L. 94-171 redistricting data files are delivered to all states no later than March 31, 2011.
- Data include five simple tables:

Total Population

Total Population by Race

Ethnicity (Hispanic/Latino origin)

Voting Age (18 and over)

Housing unit status (vacant and occupied)

- States
- American Indian Areas
- Counties & County Subdivisions
- Congressional Districts
- Townships
- Incorporated Places
- Census Designated Places
- School Districts-Unified/Secondary/Elementary
- Census Tracts/Block Groups/Blocks

2010 Census Data A Portrait of America Process for Data Delivery

The law requires the data to be delivered in a non-partisan manner:

The Census Bureau ships to governors, majority and minority leaders of both political parties, as well as commission directors (when we know who they are), and redistricting committees (when we know who they are) at the same time.

2010 Census Data A Portrait of America Data For American Indian Areas

As we ship data to each state we will simultaneously issue an alert to:

- All land-based American Indian Reservations
- Alaska Native Village Statistical Areas
- Alaska Native Regional Corporations
- Oklahoma Tribal Statistical Areas

2010 Census Data A Portrait of America Process for Delivery

- Census Bureau will ship Monday thru Thursday to state leadership.
- Census Bureau will confirm bi-partisan receipt Tuesday thru Friday.
- Census Bureau will deploy data to the American Fact Finder for public access following confirmation and within 24 hours Wednesday through Saturday.

2010 Census Data: A Portrait of America Process for Delivery of Geographic Products

- Delivery of TIGER Shapefiles November 2010-January 2011
- First peek at 2010 tabulation blocks/census tracts and block groups
- Shapefiles will be posted on GEO homepage
- RDO homepage will post links to all redistricting data including the geo products
- One stop shopping: www.census.gov/rdo

2010 Census Data A Portrait of America will continue thru 2013.

Demographic Profiles - May 2011

Summary File 1 – June-August 2011

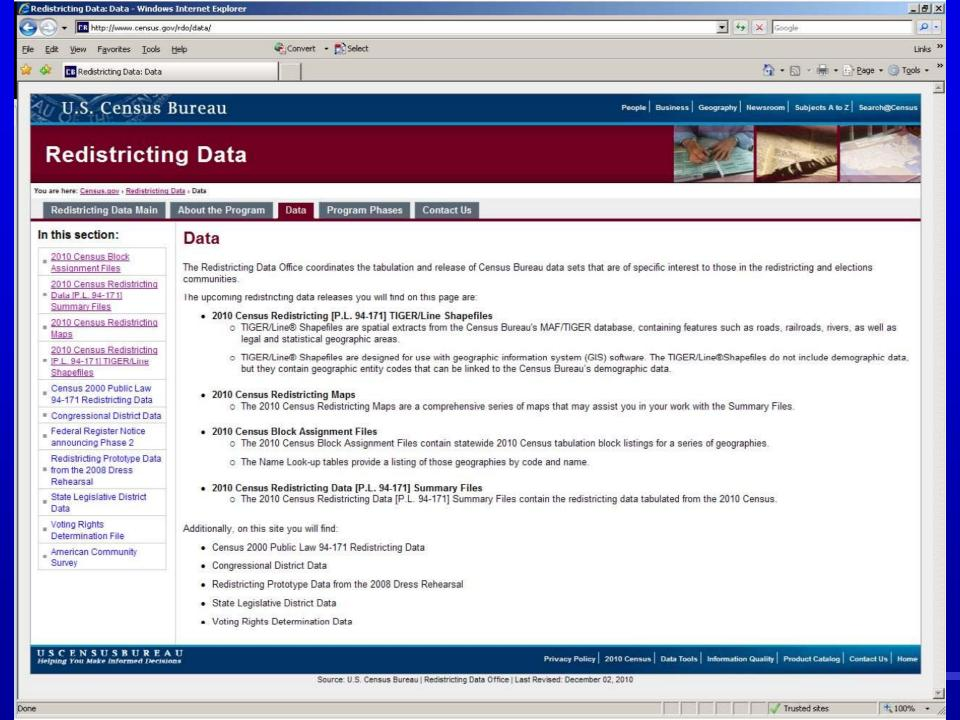
Summary File 2 – December 2011-April 2012

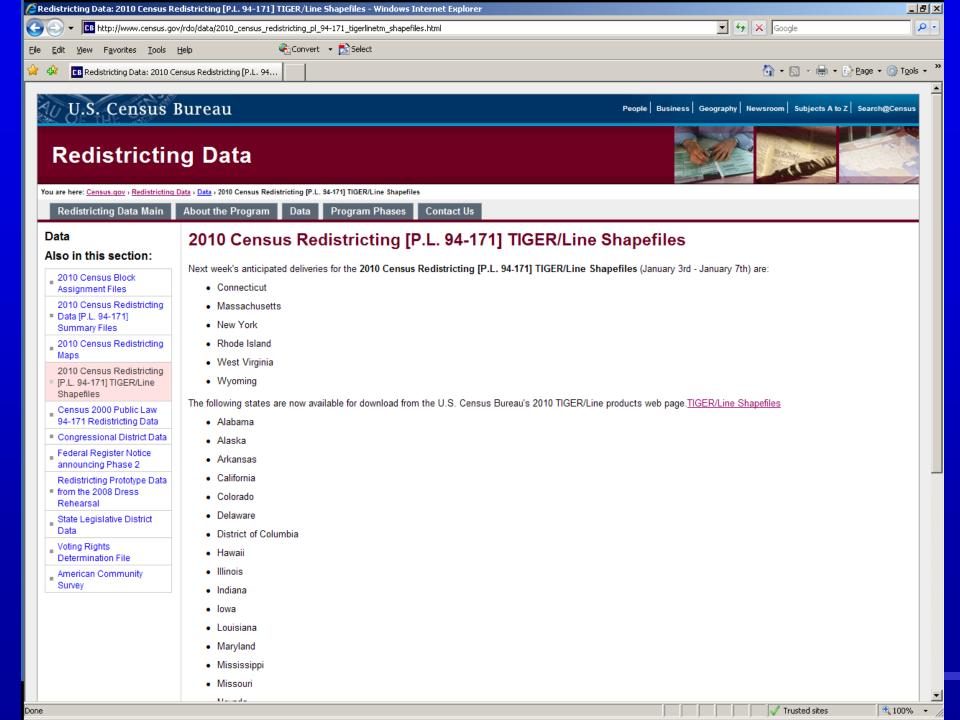
Congressional District Summary File for the 113th Congress January 2013

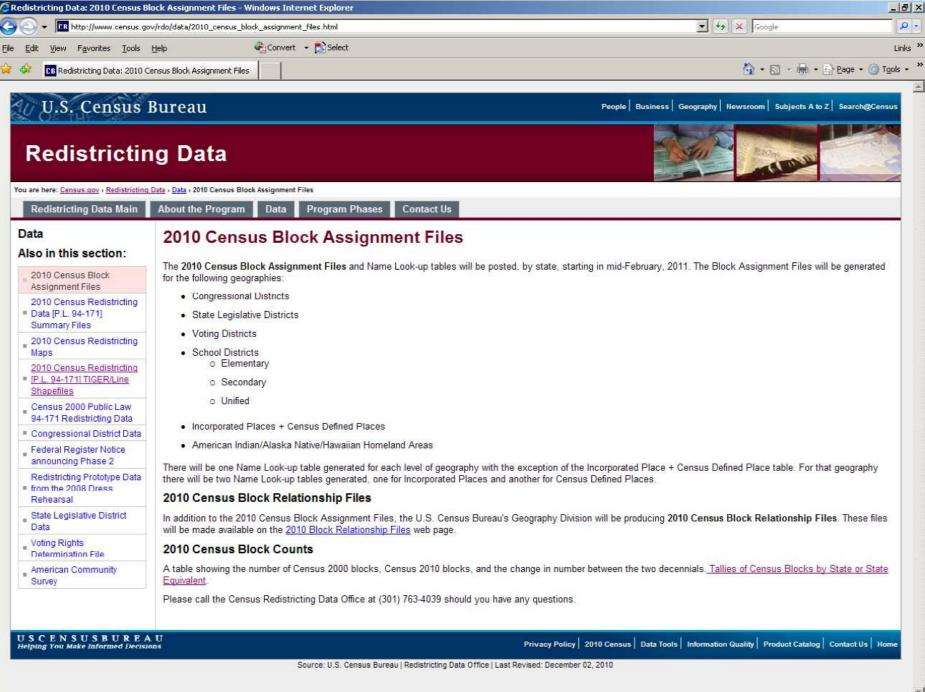
Legislative Districts June 2013

For More Information on the Redistricting Data Program www.census.gov/rdo Follow this site for breaking news as we proceed



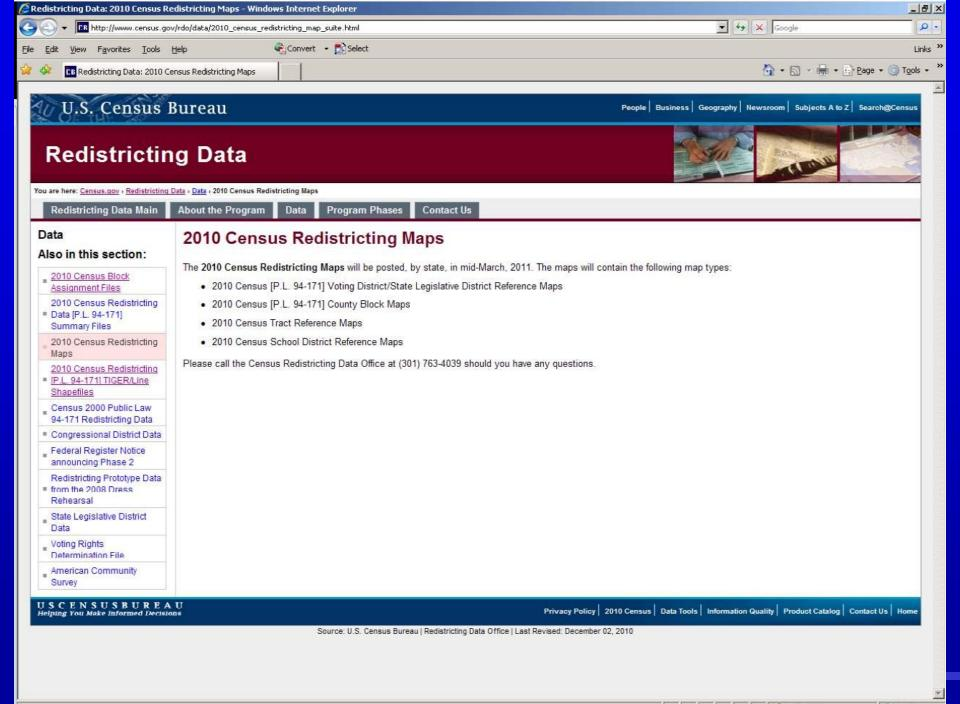






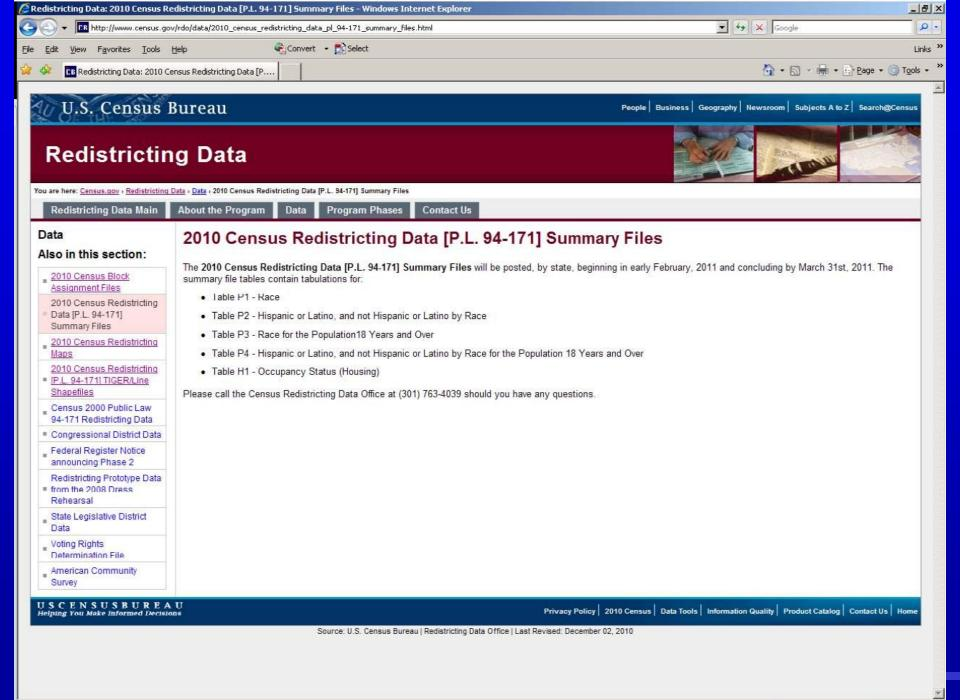
✓ Trusted sites

100%



√ Trusted sites

100%



▼ Trusted sites

100%

Linking the Summary Files to the TIGER/Line Shapefiles

 Special instructions for linking the data downloaded from AFF with the TIGER/Line Shapefiles will be available online.

4		А	В	С	D	E	
1	Id		Geography	Total:	Total:	Total:	Total:
2					Population of one race:	Population of one race:	Populati
3						White alone	Black or
4	•						
5	1000000US010010201001000		Block 1000, Block Gr	16	16	13	
6	1000000US010010201001001		Block 1001, Block Gr	40	40	40	
7	1000000US010010201001002		Block 1002, Block Gr	284	281	278	
8	1000000US010010201001003		Block 1003, Block Gr	47	47	46	
9	1000000US010010201001004		Block 1004, Block Gr	18	18	18	
10	1000000US010010201001005		Block 1005, Block Gr	73	73	63	
11	1000000US010010201001006		Block 1006, Block Gr	44	44	40	
12	1000000US010010201001007		Block 1007, Block Gr	157	157	133	
13	1000000US010010201001008		Block 1008, Block Gr	14	11	11	
14	1000000US010010201001009		Block 1009, Block Gr	0	0	0	

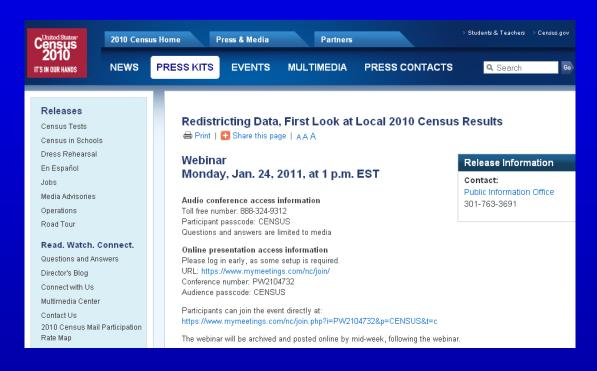
What follows next: Phase 4 - Collection of post-2010 Census Redistricting Plans

- 2012-2013
- Collection of newly drawn congressional and legislative district boundaries
- Tabulation of 2010 Census data to those new districts
- Release of data via DVD and AFF

Data Release Process

- 1. Pre-release Announcement
- 2. Shipment to State Leadership
- 3. Confirmation and News Release
- 4. Full Data Set in American FactFinder within 24 Hours

Online Press Kit



- Process schedule
- Table shells
- Background
- Soundbites

Public Information Office 301-763-3030 pio@census.gov

Census Redistricting Data Office 301-763-4039

www.census.gov/rdo/data