


# Pennsylvania: 2000

Issued September 2003

## *Population and Housing Unit Counts*

PHC-3-40

### 2000 Census of Population and Housing



U S C E N S U S B U R E A U

*Helping You Make Informed Decisions*

U.S. Department of Commerce  
Economics and Statistics Administration  
U.S. CENSUS BUREAU

United States  
**Census**  
**2000**


# Pennsylvania: 2000

Issued September 2003

## *Population and Housing Unit Counts*

PHC-3-40

### **2000 Census of Population and Housing**



**U.S. Department of Commerce**

**Donald L. Evans,**

Secretary

**Samuel W. Bodman,**

Deputy Secretary

**Economics and Statistics Administration**

**Kathleen B. Cooper,**

Under Secretary for

Economic Affairs

**U.S. CENSUS BUREAU**

**Charles Louis Kincannon,**

Director

SUGGESTED CITATION

U.S. Census Bureau,  
2000 Census of  
Population and Housing,  
*Population and Housing Unit Counts*  
PHC-3-40, Pennsylvania  
Washington, DC,  
2003



**Economics  
and Statistics  
Administration**

**Kathleen B. Cooper,**  
Under Secretary  
for Economic Affairs



**U.S. CENSUS BUREAU**  
**Charles Louis Kincannon,**  
Director

**Hermann Habermann,**  
Deputy Director and  
Chief Operating Officer

**Vacant,**  
Principal Associate Director  
and Chief Financial Officer

**Vacant,**  
Principal Associate  
Director for Programs

**Preston Jay Waite,**  
Associate Director  
for Decennial Census

**Nancy M. Gordon,**  
Associate Director  
for Demographic Programs

**Cynthia Z.F. Clark,**  
Associate Director  
for Methodology and  
Standards

**Marvin D. Raines,**  
Associate Director  
for Field Operations

**Arnold A. Jackson,**  
Assistant Director  
for Decennial Census

CONTENTS

List of Statistical Tables . . . . .	v
How to Use This Census Report . . . . .	I-1
Table Finding Guide . . . . .	II-1
User Notes . . . . .	III-1
Statistical Tables (For a detailed list of statistical tables, see page v) . . . . .	1
Appendixes	
A Geographic Terms and Concepts . . . . .	*
B Definitions of Subject Characteristics . . . . .	*
C Data Collection and Processing Procedures . . . . .	*
D Questionnaire . . . . .	*
E Data Products and User Assistance . . . . .	*
F Maps . . . . .	F-1
G Accuracy of the Data . . . . .	*
H Acknowledgments . . . . .	*

\* Appendix may be found in the separate volume, PHC-3-A, *Population and Housing Unit Counts, Selected Appendixes*, in print and on the Internet at <http://www.census.gov/prod/cen2000/phc-3-a.pdf>.

LIST OF  
STATISTICAL  
TABLES

Table no.	Title	Page
<b>1.</b>	<b>Population: Earliest Census to 2000; and Housing Units: 1950 to 2000</b> . . . . . State, Urban and Rural	<b>1</b>
<b>2.</b>	<b>Population and Housing Units: 1960 to 2000</b> . . . . . State, County	<b>2</b>
<b>3.</b>	<b>Population, Housing Units, Land Area, and Density: 2000; and Percent Change: 1970 to 2000</b> . . . . . State, County	<b>3</b>
<b>4.</b>	<b>Population by Urban and Rural: 2000; and Population by Urban: 1990</b> . . . . . State, County	<b>4</b>
<b>5.</b>	<b>Population and Housing Units: 1980 to 2000; and Area Measurements and Density: 2000</b> . . . . . State, County, County Subdivision, Place	<b>5</b>
<b>6.</b>	<b>Population and Housing Units: 1980 to 2000; and Area Measurements and Density: 2000</b> . . . . . State, Place and [In Selected States] County Subdivision	<b>37</b>
<b>7.</b>	<b>Rank by 2000 Population and Housing Units: 1990 and 2000</b> . . . . . State, Place [2,500 or More Population]	<b>118</b>
<b>7a.</b>	<b>Rank by 2000 Population and Housing Units: 1990 and 2000</b> . . . . . State, Minor Civil Division [2,500 or More Population]	<b>124</b>
<b>8.</b>	<b>Population by Urban and Rural and Size of Place: 2000</b> . . . . . State, Size of Place [Population]	<b>136</b>
<b>9.</b>	<b>Population, Housing Units, and Land Area by Urban and Rural and Size of Urban Area: 2000</b> . . . . . State, Urban and Rural, Size of Urban Area [Population]	<b>138</b>

# How to Use This Census Report

---

## CONTENTS

	Page
Introduction .....	I-1
How to Find Geographic Areas and Subject Matter Data.....	I-2
How to Use the Statistical Tables .....	I-2
Graphics .....	I-5
User Notes .....	I-5
Appendixes .....	I-5

## INTRODUCTION

Data from Census 2000 are presented in three printed report series:

1. PHC-1, *Summary Population and Housing Characteristics*
2. PHC-2, *Summary Social, Economic, and Housing Characteristics*
3. PHC-3, *Population and Housing Unit Counts*

The data from Census 2000 were derived from a limited number of basic questions asked of the entire population and about every housing unit (referred to as the 100-percent questions, found on the “short form”), and from additional questions asked of a sample of the population and housing units (referred to as the sample questions, found on the “long form”).

The PHC-1, *Summary Population and Housing Characteristics*, report series provides data based on the 100-percent questions. The subjects are age, Hispanic or Latino origin, household relationship, race, sex, tenure (owner- or renter-occupied), and vacancy characteristics. Land area measurements and population density also are provided. This series is similar to the 1990 census CPH-1 series.

The PHC-2, *Summary Social, Economic, and Housing Characteristics*, report series provides sample data based on both the 100-percent and the sample questions. Sample subjects include place of birth; residence in 1995; language; educational attainment and school enrollment; veteran status; disability status; employment status; journey to work; work status, earnings, income, and poverty status in 1999; physical housing characteristics; units in structure; fuel and equipment characteristics; owner and renter household characteristics, such as year owner moved into unit; home value; contract and gross rent; and mortgage and rental cost characteristics. This series is similar to the 1990 census CPH-5 series.

The PHC-3, *Population and Housing Unit Counts*, report series provides Census 2000 and historical comparisons of the 100-percent population and housing unit counts. It provides land and water area measurements, and population density. The user notes section documents geographic changes over the past decade. This series is similar to the 1990 census CPH-2 series.

In each series, there is one report for each state, the District of Columbia, and Puerto Rico, plus a United States summary report. Many tables in the United States summary reports include data for Puerto Rico.

## HOW TO FIND GEOGRAPHIC AREAS AND SUBJECT MATTER DATA

This report includes a table finding guide to assist the user in locating those statistical tables that contain the desired data. The table finding guide lists alphabetically, by geographic area, the subjects shown in this report. To determine which tables in this report show data for a particular topic, find the subject in the lefthand column of the table finding guide and then look across the columns using the headings at the top for the desired type of geographic area. Figure I-1 is an example of a table finding guide.

The table finding guide does not include cross-classifications of subject-matter items. Additional information to locate data within specific reports is provided in the headnote at the top of the table finding guide and in the footnotes at the bottom of the guide.

## HOW TO USE THE STATISTICAL TABLES

### Parts of a Statistical Table

The census data included in printed reports are arranged in tables. Each table includes four major parts: (1) heading, (2) boxhead, (3) stub, and (4) data field. A typical census report table is illustrated in Figure I-2.

The heading consists of the table number, title, and headnote. The table number indicates the position of the table within the report, while the title is a brief statement indicating the subjects and time reference of the data presented in the table. The headnote is enclosed in brackets and is located under the title. It contains statements that qualify, explain, or provide information pertaining to the entire table.

The boxhead is under the heading. This portion of the table, which contains the individual column heads or captions, describes the data in each vertical column. In the boxhead of many tables, a spanner appears across and above two or more column heads or across two or more lower spanners. The purpose of a spanner is to classify or qualify items below it or separate the table into identifiable blocks in terms of major aspects of the data.

Figure I-1.

## Table Finding Guide

### SUBJECTS BY TYPE OF GEOGRAPHIC AREA AND TABLE NUMBER

The types of geographic areas covered in this report are shown on the side, and subjects are shown at the top. See PHC-3-A, *Population and Housing Unit Counts, Selected Appendixes*, for a description of area classifications (Appendix A) and for definitions and explanations of subject characteristics (Appendix B).

Geographic area	Population		Housing units		Area measurement		Average per square mile		Number of places
	Census 2000	Previous censuses	Census 2000	Previous censuses	Total area	Land area	Population	Housing units	
<b>THE STATE<sup>1</sup></b>									
Total .....	1,2,3,4,5,6, 7,7a,8,9	1,2,4,5,6, 7,7a	1,2,3,5,6, 7,7a,9	1,2,5,6, 7,7a	5,6	3,5,6,9	3,5,6	3,5,6	1,8
Urban and rural .....	1,4,8,9	1,4	1,9	1	—	9	—	—	1,8
Current urban definition ..	1,4,8,9	1,4	1,9	1	—	9	—	—	1,8
1950-90 urban definition ..	1,4	1,4	1	1	—	—	—	—	1
Urban and rural by size of place .....	8	—	—	—	—	—	—	—	8
In urbanized area and in urban cluster .....	4,9	—	9	—	—	9	—	—	—
Size of urbanized area and urban cluster .....	9	—	9	—	—	9	—	—	—
In place and not in place ..	4,8	—	—	—	—	—	—	—	8
<b>COUNTY<sup>2</sup></b>									
Total .....	2,3,4,5	2,4,5	2,3,5	2,5	5	3,5	3,5	3,5	—
Urban and rural .....	4	4	—	—	—	—	—	—	—
<b>COUNTY SUBDIVISION<sup>3</sup></b>									
By county .....	5	5	5	5	5	5	5	5	—
Alphabetically by state ...	6	6	6	6	6	6	6	6	—
By urban and rural parts ..	6	—	6	—	6	6	6	6	—
By 2000 rank .....	7a	7a	7a	7a	—	—	—	—	—
<b>PLACE</b>									
By county and county subdivision .....	5	5	5	5	5	5	5	5	—
Alphabetically by state ...	6	6	6	6	6	6	6	6	—
By urban and rural parts ..	6	—	6	—	6	6	6	6	—
By 2000 rank .....	7	7	7	7	—	—	—	—	—

<sup>1</sup>State, District of Columbia, or Puerto Rico.  
<sup>2</sup>Parish in Louisiana; city and borough, municipality, borough, or census area in Alaska; and municipio in Puerto Rico; in Maryland, Missouri, Nevada, and Virginia, one or more cities are independent of counties and are treated as statistical equivalents of counties; the entire District of Columbia, which has no counties, is treated as a county equivalent.  
<sup>3</sup>County subdivisions within the state are shown alphabetically with places for the following 12 states: Connecticut, Maine, Massachusetts, Michigan, Minnesota, New Hampshire, New Jersey, New York, Pennsylvania, Rhode Island, Vermont, and Wisconsin.

Figure I-2.

**PARTS OF A STATISTICAL TABLE**

Table 6. Population for Selected Categories of Race: 2000

(For information on confidentiality protection, nonsampling error, and definitions, see text.)

Selected combinations of two races

Race alone or in combination with one or more other races

State Place and (in Selected States) County Subdivision	White (Black or American)		White, American Indian and Alaska Native		Black or American Indian and Alaska Native		American Indian (and) Alaska Native		Asian		Native Hawaiian and Other Pacific Islander		Some other race	
	White (Black or American)	White, American Indian and Alaska Native	White, American Indian and Alaska Native	Black or American Indian and Alaska Native	American Indian (and) Alaska Native	Asian	Native Hawaiian and Other Pacific Islander	Some other race						
<b>THE STATE</b>	4 356	17 566	4 712	2 326	3 189 853	1 166 988	45 440	39 458	4 388	38 281				
<b>COUNTY</b>														
Adair County	61	188	77	13	35 588	7 549	410	297	32	223				
Adams County	160	739	161	37	123 789	14 222	4 614	756	80	1 686				
Adelphi County	34	56	15	19	15 026	13 550	271	143	41	313				
Adkins County	10	55	5	5	16 564	4 951	1 152	22	4	76				
Adrian County	34	273	41	10	49 993	864	580	132	24	1 166				
Adrian County	10	27	11	1	1 006	8 213	40	49	5	54				
Adrian County	21	23	23	10	12 006	8 711	88	47	5	28				
Adrian County	195	410	131	40	89 475	21 142	639	685	101	887				
Adrian County	16	70	25	10	22 432	14 202	251	102	16	371				
Adrian County	34	65	17	5	22 401	1 381	176	47	22	113				
Adrian County	34	137	21	9	24 276	4 259	269	113	10	687				
Adrian County	19	23	2	3	8 832	7 066	53	11	7	28				
Adrian County	11	60	10	1	11 884	2 288	122	23	8	79				
Adrian County	14	72	5	1	13 465	2 586	131	32	3	47				
Adrian County	108	200	106	45	34 239	8 214	737	975	100	524				
Adrian County	89	233	25	23	62 228	9 212	479	288	188	254				
Adrian County	13	42	1	5	7 863	6 360	79	31	11	20				
Adrian County	5	48	13	10	7 893	4 187	100	13	4	111				
Adrian County	37	139	20	5	33 566	4 686	322	36	17	39				
Adrian County	25	47	4	2	10 189	3 424	105	24	5	39				
Adrian County	80	442	55	1	79 742	829	899	224	51	871				
Adrian County	165	217	116	31	37 484	10 209	722	803	803	968				
Adrian County	86	287	3	25	18 800	21 477	58	59	2 282	2 088				
Adrian County	48	635	35	7	60 833	1 154	1 208	179	28	2 282				
Adrian County	102	295	60	36	51 330	13 614	1 022	302	52	413				
Adrian County	48	205	32	19	25 143	11 822	1 441	140	25	219				
Adrian County	172	294	201	20	89 264	6 964	626	569	86	964				
Adrian County	29	129	14	2	16 100	2 227	85	37	5	14				
Adrian County	13	113	15	4	22 611	2 773	249	53	16	281				
Adrian County	7	5	-	-	1 918	8 032	18	17	8	16				
Adrian County	21	16	14	13	6 910	10 333	95	47	24	72				
Adrian County	40	40	40	40	10 813	2 208	25	24	24	24				
Adrian County	145	261	82	84	65 168	21 719	25	169	41	521				
Adrian County	79	654	34	18	50 591	2 135	1 535	178	28	287				
Adrian County	61	1 452	420	419	309 597	302 026	3 225	2 091	401	5 340				
Adrian County	22	35	2	4	13 887	1 924	64	14	3	89				
Adrian County	120	322	160	19	79 300	8 462	651	266	40	460				
Adrian County	53	831	10	25	28 102	4 726	2 820	61	6	340				
Adrian County	180	186	29	86	19 172	20 368	720	2 165	119	719				
Adrian County	112	285	48	16	58 579	8 900	622	302	29	855				
Adrian County	9	4	3	11	3 516	9 929	42	31	13	19				
Adrian County	38	116	5	51	3 440	20 500	118	129	28	327				
Adrian County	786	1 978	748	324	323 723	84 628	4 989	4 282	2 084	2 850				
Adrian County	16	34	16	16	10 720	11 713	29	35	10	72				
Adrian County	32	131	20	6	29 279	1 130	211	101	181	160				
Adrian County	130	450	67	6	77 650	1 271	879	306	76	2 881				
Adrian County	597	1 262	510	320	255 215	134 861	4 973	6 526	398	2 800				
Adrian County	47	62	14	14	9 919	3 291	320	81	9	93				
Adrian County	307	375	411	156	110 664	109 936	1 228	2 031	331	1 243				
Adrian County	226	685	79	27	96 896	12 813	1 543	368	116	1 763				
Adrian County	9	9	2	2	3 894	8 127	24	30	30	27				
Adrian County	27	47	9	9	4 820	9 664	82	28	26	40				
Adrian County	41	162	21	69	19 287	10 889	450	165	34	140				
Adrian County	29	64	29	64	17 223	12 117	112	64	64	64				
Adrian County	78	14	63	27	26 810	20 257	35	315	110	423				
Adrian County	12	343	49	5	58 816	5 264	627	172	32	327				
Adrian County	137	281	217	15	129 820	10 768	968	1 707	40	1 263				
Adrian County	18	9	43	22	3 873	10 887	45	29	17	39				
Adrian County	149	148	49	31	84 317	20 278	427	247	49	324				
Adrian County	51	86	6	11	30 854	10 610	223	103	24	108				
Adrian County	289	424	163	71	113 443	40 789	957	1 004	172	1 368				
Adrian County	13	239	47	10	65 756	4 487	462	206	28	438				
Adrian County	17	89	11	3	11 665	6 956	1 269	37	16	19				
Adrian County	4	8	13	6	3 838	9 464	34	23	6	16				
Adrian County	11	108	13	9	24 096	1 10	243	53	17	281				
<b>PLACE</b>														
Adrian City, Henry County	6	2	2	-	1 703	1 203	2	4	-	50				
Adrian City, Jefferson County	8	13	-	-	3 790	1 447	-	-	-	-				
Adrian town, Winston County	-	1	-	-	720	416	7	3	2	-				
Adrian town, York County	26	42	37	3	18 485	2 287	441	167	17	157				
Adrian vtd, Merkle County	21	64	9	2	15 046	406	143	62	45	1 793				
Adrian vtd, Tennessee County	14	17	1	1	10 637	4 286	78	61	9	50				
Adrian CDP, Calhoun County	9	5	5	-	3 284	371	17	28	5	11				
Adrian vtd, Pickens County	7	4	-	-	840	1 723	11	-	-	94				
Algodon town, Blount County	-	2	-	-	548	2	5	-	-	-				
Algodon town, Blount County	-	9	-	-	649	35	10	-	-	9				
Blount County (part)	-	1	-	-	15	-	10	-	-	-				
Blount County (part)	-	9	-	-	954	25	10	-	-	-				

The stub is located at the left edge of the table. It includes a listing of line or row captions or descriptions. At the top of the stub is the stubhead. The stubhead is considered to be an extension of the table title and usually shows generic geographic area designations and restrictions.

In the stub, several features are used to help the user better understand the contents of the table. Usually, a block of data lines is preceded by a sidehead. The sidehead, similar to a spanner, describes and classifies the stub entries following it. The use of indentation in a stub indicates the relationship of one data line to another. Indented data lines represent sub-categories that, in most instances, sum to a total. Occasionally

in tables, it is desirable to show one or more single-line subcategories that do not sum to the total.

The data field is that part of the statistical table that contains the data. It extends from the bottom of the boxhead to the bottom of the table and from the right of the stub to the right edge of the page.

Both geographic and subject-matter terms appear in tables. It is important to read the definitions of the terms used in the tables because census terms often are defined in special ways that reflect the manner in which the questions were asked and the data were tabulated. Definitions of geographic terms are provided in PHC-3-A, *Population and Housing Unit Counts, Selected Appendixes*, Appendix A. Census tables often include derived measures such as medians, means, percentages, and ratios. These and other subject-matter terms are defined in Appendix B of the same report.

**Symbols and Geographic Abbreviations**

The following symbols are used in the tables and explanations of subjects covered in Census 2000 reports:

- A dash “-” represents zero or a derived measure that rounds to less than 0.1.
- (X) means not applicable. In the 1990 and earlier decennial census reports, three dots “...” meant not applicable.
- (NA) means not available.

**How to Use This Census Report**



- 
- The superscript prefix “r” indicates that the count has been revised since the publication of the 1990 census reports, or that the area was erroneously omitted or not shown in the correct geographic relationship in the 1990 census reports. This symbol appears only in the Census 2000 PHC-3, *Population and Housing Unit Counts*, report series.
  - A dagger “†” next to the name of a geographic area indicates that there has been a geographic change (for example, an annexation or detachment, a new incorporation, or a name change) since the information was published for the 1990 census for that area. This symbol appears only in the Census 2000 PHC-3, *Population and Housing Unit Counts*, report series. The geographic change information for the entities in a state is shown in the “User Notes” section of the Census 2000 PHC-3 report for that state.
  - A plus sign “+” is appended to the lower bound of the highest interval when the median falls in the upper interval of an open-ended distribution. A minus sign “-” is appended to the upper bound of the lowest interval when the median falls in the lowest interval of an open-ended distribution. For more information on medians, see the section on “Derived Measures” in Appendix B.
  - A minus sign “-” preceding a figure denotes decrease. The minus sign appears only in the Census 2000 PHC-3, *Population and Housing Unit Counts*, report series.
  - (U) means the place or place part is composed entirely of urban land area. The (U) appears only in the Census 2000 PHC-3, *Population and Housing Unit Counts*, report series.
  - (R) means the place or place part is composed entirely of rural land area. The (R) appears only in the Census 2000 PHC-3, *Population and Housing Unit Counts*, report series.
  - (U/R) means the place or place part is composed of both urban land area and rural land area. The (U/R) appears only in the Census 2000 PHC-3, *Population and Housing Unit Counts*, report series.

The following geographic abbreviations and terms may be used in the tables in this report:

- A “(part)” next to the name of a geographic area in a hierarchical presentation indicates that the geographic entity is located only partially in the superior geographic entity. For example, a “(part)” next to a place name in a county subdivision-place hierarchy indicates that the place is located in more than one county subdivision. (Places also may be “split” by county, congressional district, urban/rural, metropolitan area, voting district, and other geographic boundaries, depending on the presentation.) Other geographic entities also can be “split” by a higher level entity. The exception is a tabulation block, which is unique within all geographic entities in census products.
- ANVSA is Alaska Native village statistical area.
- ANRC is Alaska Native Regional Corporation.
- CCD is census county division.
- CDP is census designated place.
- CMSA is consolidated metropolitan statistical area.
- MA is metropolitan area.
- MSA is metropolitan statistical area.
- OTSA is Oklahoma tribal statistical area.
- PMSA is primary metropolitan statistical area.
- SDAISA is state designated American Indian statistical area.
- TDSA is tribal designated statistical area.
- UT is unorganized territory.

---

## GRAPHICS

Charts, statistical maps, and other graphic summaries are included in some Census 2000 reports.

## USER NOTES

User notes include corrections, errata, and related explanatory information. This section appears directly before the statistical tables in census reports. It presents information about unique characteristics of the report and changes or corrections made too late to be reflected in the text or tables themselves. However, sometimes this information becomes available too late to be reflected even in the user notes. Census 2000 user updates are available on the Census Bureau's Internet site at [www.census.gov/main/www/cen2000.html](http://www.census.gov/main/www/cen2000.html). To receive notification of user notes, subscribe to the Census Product Update (<http://www.census.gov/mp/www/cpu.html>), a biweekly e-mail newsletter available from the Customer Services Center of the Marketing Services Office at the U.S. Census Bureau, or contact the Customer Services Center directly on 301-763-INFO (4636) or at [webmaster@census.gov](mailto:webmaster@census.gov).

## APPENDIXES

Appendixes A through E, G, and H, described below, are found in the separate printed volume, PHC-3-A, *Population and Housing Unit Counts, Selected Appendixes*, or on the Internet at <http://www.census.gov/prod/cen2000/phc-3-a.pdf>. Appendix F is included in this report.

**Appendix A, Geographic Terms and Concepts.** Provides definitions of the types of geographic areas and related information used in census products.

**Appendix B, Definitions of Subject Characteristics.** Contains definitions for the subject-matter terms used in census products, including explanations of derived measures, limitations of the data, and comparability with previous censuses. The subjects are listed alphabetically. Population characteristics are defined first, followed by the definitions of the housing subjects.

**Appendix C, Data Collection and Processing Procedures.** Explains the enumeration and residence rules used in counting the population and housing units in the United States and Puerto Rico. It also describes the major components of the operational plan for Census 2000, and includes a glossary of terms.

**Appendix D, Questionnaire Facsimile.** Presents a facsimile of the Census 2000 questionnaire used to collect the data in this report.

**Appendix E, Data Products and User Assistance.** Summarizes the Census 2000 data products by describing the information available in printed reports and through electronic media such as CD-ROM, DVD, and the Internet. It also describes Census 2000 maps and other geographic products, reference materials, and sources of assistance.

**Appendix F, Maps.** Contains maps depicting the geographic areas shown in this report.

**Appendix G, Accuracy of the Data.** Provides information on confidentiality of the data, imputation of housing unit status and population counts, sources of errors in the data, and editing of unacceptable data.

**Appendix H, Acknowledgments.** Lists many of the U.S. Census Bureau staff who participated in the various activities of Census 2000.

# Table Finding Guide

## SUBJECTS BY TYPE OF GEOGRAPHIC AREA AND TABLE NUMBER

The types of geographic areas covered in this report are shown on the side, and subjects are shown at the top. See PHC-3-A, *Population and Housing Unit Counts, Selected Appendixes*, for a description of area classifications (Appendix A) and for definitions and explanations of subject characteristics (Appendix B).

Geographic area	Population		Housing units		Area measurement		Average per square mile		Number of places
	Census 2000	Previous censuses	Census 2000	Previous censuses	Total area	Land area	Population	Housing units	
<b>THE STATE<sup>1</sup></b>									
Total .....	1,2,3,4,5,6,7,7a,8,9	1,2,4,5,6,7,7a	1,2,3,5,6,7,7a,9	1,2,5,6,7,7a	5,6	3,5,6,9	3,5,6	3,5,6	1,8
Urban and rural .....	1,4,8,9	1,4	1,9	1	—	9	—	—	1,8
Current urban definition ..	1,4,8,9	1,4	1,9	1	—	9	—	—	1,8
1950-90 urban definition .	1,4	1,4	1	1	—	—	—	—	1
Urban and rural by size of place .....	8	—	—	—	—	—	—	—	8
In urbanized area and in urban cluster .....	4,9	—	9	—	—	9	—	—	—
Size of urbanized area and urban cluster .....	9	—	9	—	—	9	—	—	—
In place and not in place .	4,8	—	—	—	—	—	—	—	8
<b>COUNTY<sup>2</sup></b>									
Total .....	2,3,4,5	2,4,5	2,3,5	2,5	5	3,5	3,5	3,5	—
Urban and rural .....	4	4	—	—	—	—	—	—	—
<b>COUNTY SUBDIVISION<sup>3</sup></b>									
By county .....	5	5	5	5	5	5	5	5	—
Alphabetically by state ...	6	6	6	6	6	6	6	6	—
By urban and rural parts .	6	—	6	—	6	6	6	6	—
By 2000 rank .....	7a	7a	7a	7a	—	—	—	—	—
<b>PLACE</b>									
By county and county subdivision .....	5	5	5	5	5	5	5	5	—
Alphabetically by state ...	6	6	6	6	6	6	6	6	—
By urban and rural parts .	6	—	6	—	6	6	6	6	—
By 2000 rank .....	7	7	7	7	—	—	—	—	—

<sup>1</sup>State, District of Columbia, or Puerto Rico.

<sup>2</sup>Parish in Louisiana; city and borough, municipality, borough, or census area in Alaska; and municipio in Puerto Rico; in Maryland, Missouri, Nevada, and Virginia, one or more cities are independent of counties and are treated as statistical equivalents of counties; the entire District of Columbia, which has no counties, is treated as a county equivalent.

<sup>3</sup>County subdivisions within the state are shown alphabetically with places for the following 12 states: Connecticut, Maine, Massachusetts, Michigan, Minnesota, New Hampshire, New Jersey, New York, Pennsylvania, Rhode Island, Vermont, and Wisconsin.

# User Notes

---

Additional information concerning this Census 2000 product may become available after this report is published. This information, called Notes and Errata, is available in portable document format (PDF) on the U.S. Census Bureau's Internet site at <http://www.census.gov/main/www/cen2000.html>. To receive notification of user notes, subscribe to the Census Product Update (<http://www.census.gov/mp/www/cpu.html>), a biweekly e-mail newsletter available from the Customer Service Center of the Marketing Services Office at the U.S. Census Bureau, or contact the Customer Services Center directly on 301-763-INFO (4636) or at [webmaster@census.gov](mailto:webmaster@census.gov).

## GENERAL NOTES

### User Note 1

The user should be aware that there are limitations to many of these data. Please refer to the text provided with this report for further explanation of the limitations of the data. The population and other data shown for Census 2000 in this report is as of April 1, 2000; the boundaries used for all geographic entities are as of January 1, 2000. All boundaries are intended for Census Bureau statistical data collection and presentation only; their depiction and designation for statistical purposes do not constitute a determination of jurisdictional authority or entitlement. Corrections to the Census 2000 data as a result of certified Count Question Review changes are available from the Census Bureau's Internet site at: [www.census.gov/prod/cen2000/notes/errata.pdf](http://www.census.gov/prod/cen2000/notes/errata.pdf).

### User Note 2

Data comparability for county subdivisions is shown only when the county subdivision contains substantially the same territory as reported for the 1990 census (generally defined as at least 80 percent of the previous territory) unless the county subdivision is also a place. There is no comparability provided for county subdivisions that have been extensively revised. Revised entities are noted by and within county. Changes to a geographic entity can be the result of legal change actions, statistical redefinition, correction of previous boundary or drafting errors, or new erroneous information.

Incorporated place and census designated place (CDP) comparability is provided for all places that retained their name or general area without regard to the amount of territorial change between censuses. Place comparability is not shown if the entity is new for Census 2000 (including changes from a CDP to a legally incorporated place and vice versa) or is the result of a merger that created an entirely new entity, or if a Census 2000 CDP contains less than 50 percent of the territory of a 1990 census CDP.

## HISTORICAL NOTES

The area of Pennsylvania was part of the original territory of the United States. It was chartered in 1681, although New York did not relinquish its claim to the area until the following year. The southern boundary was resolved with the survey of the Mason and Dixon Line in the 1760s. Connecticut had claims to Pennsylvania territory resolved by award of the Continental Congress in 1782. Pennsylvania ratified the U.S. Constitution on December 12, 1787; it was the second of the original 13 states to join the Union. Pennsylvania assumed generally the same boundary as the present state with the acquisition of the Erie Triangle from New York in 1792. Pennsylvania is one of four states that are legally described as a commonwealth.

---

Census data for Pennsylvania are available beginning with the 1790 census. Any population that was enumerated in the Erie Triangle was included in Pennsylvania, although this area was not legally part of the state until 1792.

### **GEOGRAPHIC NOTES**

Pennsylvania is divided into 67 counties. The 2,579 county subdivisions in the state include 1,547 townships and one road district; all of which are functioning governmental units. All incorporated places are independent of any county subdivision, creating 1,031 entities that the Census Bureau treats as equivalent to county subdivisions. The Census Bureau identifies one area in Lake Erie as not within a county subdivision; this area is not assigned to any county subdivision and is not counted in the number of county subdivisions.

There are 1,019 incorporated places and 382 CDPs in Pennsylvania. Incorporated places in the state are legally described as boroughs, cities, and one town, and all are independent of any county subdivision. The Census Bureau treats all CDPs as dependent within townships.

### **GEOGRAPHIC CHANGE NOTES**

The Geographic Change Notes listed below document high-level geographic entities—counties, county subdivisions, and places—that are different from the information reported in the 1990 census. The notes identify geographic entities whose name and/or boundary have changed, entities that no longer exist, newly established entities (both legal and statistical), and changes in geographic relationships, such as places that exist in one county and have expanded into or withdrawn from another county (the notes do not identify the other county(ies) in which the entity exists; this can be determined from the Table listing all places in this publication) and places that have become independent of or dependent within one or more county subdivisions. The changes are reported by and within county. A few of the reported changes in name, legal status, or legal relationship may be incorrect; if so, the correct version is shown in any Correction Notes section above. Some changes are the result of legal actions that took place prior to the 1990 census, but were not reported in that census.

The change notes for previous censuses reported only changes that occurred primarily as the result of specific legal actions, as well as identifiable revisions to statistical entities (primarily county subdivisions). For Census 2000, the notes reflect any boundary change that affects a geographic entity, regardless of whether it is the result of legal action, redefinition of a statistical entity, correction of a previous boundary-reporting or -drafting error, or new erroneous information. For example, the county-level text “all districts revised” may reflect a legal redistricting of all county subdivisions in the county, a major or minor relocation of county subdivision boundaries due to more accurate mapping or more accurate boundary information, or a combination of these that, in one way or another, affect every county subdivision in a county. In states whose legal entities rarely undergo a legal boundary change, such as the New England states, most of the entities reported to have exchanged, gained, or lost territory did so as the result of mapping changes, not legal actions. The extent and location of the boundary changes affecting any particular entity can be determined by comparing the TIGER/Line® Files, Cartographic Boundary Files, or a comparable set of maps for the 1990 and 2000 censuses.

#### **Adams County, Pennsylvania**

- Bendersville Station-Aspers CDP ..... new CDP.
- Butler township..... exchanged territory with Cumberland township; gained territory from Franklin township.
- Carroll Valley borough ..... exchanged territory with Hamiltonban and Liberty townships.
- Cashtown-McKnightstown CDP ..... new CDP.
- Cumberland township..... exchanged territory with Butler township; gained territory from Franklin township.

---

Adams County, Pennsylvania—Con.

Fairfield borough .....	lost territory to Hamiltonban township.
Franklin township .....	lost territory to Butler, Cumberland, Hamiltonban, and Highland townships.
Germany township .....	gained territory from Union township; lost territory to Mount Pleasant township.
Hamiltonban township .....	exchanged territory with Carroll Valley borough; gained territory from Fairfield borough and Franklin township.
Hampton CDP.....	new CDP.
Highland township .....	gained territory from Franklin township.
Huntington township.....	exchanged territory with Latimore township; lost territory to York Springs borough.
Lake Heritage CDP.....	new CDP.
Lake Meade CDP.....	new CDP.
Latimore township .....	exchanged territory with Huntington township; gained territory from York Springs borough.
Liberty township .....	exchanged territory with Carroll Valley borough.
Mount Joy township.....	gained territory from Mount Pleasant township.
Mount Pleasant township .....	gained territory from Germany township; lost territory to Mount Joy and Oxford townships.
Orrtanna CDP.....	new CDP.
Oxford township .....	gained territory from Mount Pleasant township.
Union township.....	lost territory to Germany township.
York Springs borough .....	gained territory from Huntington township; lost territory to Latimore township.

Allegheny County, Pennsylvania

Avalon borough .....	gained territory from Bellevue borough.
Bellevue borough.....	lost territory to Avalon borough.
Ben Avon borough.....	lost territory to Kilbuck township.
Bradfordwoods borough .....	exchanged territory with Marshall township.
Carnegie borough .....	lost territory to Scott township.
Carnot-Moon CDP .....	gained territory.
Collier township.....	lost territory to Robinson township.
Crescent township .....	exchanged territory with Moon township.
Dormont borough .....	gained territory from Mount Lebanon township.
Elizabeth township .....	gained territory from Lincoln borough.
Findlay township .....	lost territory to Moon township.
Fox Chapel borough.....	lost territory to Indiana and O'Hara townships.
Franklin Park borough.....	gained territory from Ohio township.
Green Tree borough .....	exchanged territory with Pittsburgh city.
Hampton Township CDP .....	gained territory.
Hampton township.....	gained territory from Shaler township.
Haysville borough .....	gained territory from Osborne borough.
Imperial-Enlow CDP .....	gained and lost territory.
Indiana township .....	gained territory from Fox Chapel borough and Shaler township.
Jefferson Hills borough.....	name changed from Jefferson.
Jefferson borough .....	name changed to Jefferson Hills.
Kennedy Township CDP.....	gained territory.
Kilbuck township.....	gained territory from Ben Avon borough.
Lincoln borough .....	lost territory to Elizabeth township.
Marshall township.....	exchanged territory with Bradfordwoods borough.

---

Allegheny County, Pennsylvania—Con.

McCandless Township CDP.....	gained and lost territory.
Millvale borough.....	exchanged territory with Shaler township; lost territory to Reserve township.
Moon township.....	exchanged territory with Crescent township; gained territory from Findlay township.
Mount Lebanon CDP.....	gained and lost territory.
Mount Lebanon township.....	exchanged territory with Scott township; gained territory from Upper St. Clair township; lost territory to Dormont borough.
Municipality of Monroeville borough ..	gained territory from North Versailles township and Wilmerding borough.
North Versailles CDP.....	lost territory.
North Versailles township.....	lost territory to Municipality of Monroeville and White Oak boroughs.
O'Hara Township CDP.....	gained territory.
O'Hara township.....	gained territory from Fox Chapel borough and Shaler township.
Ohio township.....	exchanged territory with Sewickley Hills borough; lost territory to Franklin Park borough.
Osborne borough.....	lost territory to Haysville borough.
Penn Hills CDP.....	gained territory.
Pittsburgh city.....	exchanged territory with Green Tree borough; lost territory to Scott township.
Reserve Township CDP.....	gained territory.
Reserve township.....	gained territory from Millvale borough.
Robinson Township CDP.....	gained and lost territory.
Robinson township.....	exchanged territory with Thornburg borough; gained territory from Collier township.
Ross Township CDP.....	gained and lost territory.
Ross township.....	gained territory from Shaler township.
Scott Township CDP.....	gained and lost territory.
Scott township.....	exchanged territory with Mount Lebanon township; gained territory from Carnegie borough and Pittsburgh city.
Sewickley Hills borough.....	exchanged territory with Ohio township.
Shaler Township CDP.....	gained and lost territory.
Shaler township.....	exchanged territory with Millvale borough; lost territory to Hampton, Indiana, O'Hara, and Ross townships.
Sturgeon-Noblestown CDP.....	gained and lost territory.
Thornburg borough.....	exchanged territory with Robinson township.
Upper St. Clair township.....	lost territory to Mount Lebanon township.
White Oak borough.....	gained territory from North Versailles township.
Wilkins Township CDP.....	gained territory.
Wilmerding borough.....	lost territory to Municipality of Monroeville borough.

Armstrong County, Pennsylvania

Applewold borough.....	gained territory from East Franklin township.
Atwood borough.....	exchanged territory with Cowanshannock township; lost territory to Plumcreek township.
Cowanshannock township.....	exchanged territory with Atwood borough; gained territory from Plumcreek township.
East Franklin township.....	lost territory to Applewold borough.
Ford City borough.....	gained territory from Manor township.

---

Armstrong County, Pennsylvania—Con.

Gilpin township..... lost territory to South Buffalo township.  
Kittanning township..... gained territory from Manor township.  
Lenape Heights CDP..... gained and lost territory.  
Manor township ..... lost territory to Ford City borough and Kittanning township.  
North Vandergrift-Pleasant View CDP.. gained and lost territory.  
Orchard Hills CDP ..... gained and lost territory.  
Plumcreek township..... gained territory from Atwood borough; lost territory to Cowanshannock township.  
South Buffalo township ..... gained territory from Gilpin township.  
West Hills CDP ..... gained and lost territory.

Beaver County, Pennsylvania

Ambridge borough ..... gained territory from Harmony township.  
Brighton township..... gained territory from South Beaver township; lost territory to Industry borough.  
Chippewa township ..... exchanged territory with South Beaver township; gained territory from Patterson township.  
Ellwood City borough ..... exchanged territory with North Sewickley township; lost territory to Franklin township.  
Franklin township ..... gained territory from Ellwood City borough.  
Georgetown borough..... lost territory to Greene township.  
Greene township ..... gained territory from Georgetown and Shippingport boroughs.  
Hanover township..... lost territory to Independence township.  
Harmony Township CDP ..... lost territory.  
Harmony township ..... lost territory to Ambridge borough.  
Independence township..... gained territory from Hanover township.  
Industry borough..... exchanged territory with Ohioville borough; gained territory from Brighton township and Midland borough.  
Midland borough ..... lost territory to Industry borough.  
North Sewickley township ..... exchanged territory with Ellwood City borough.  
Ohioville borough ..... exchanged territory with Industry borough and South Beaver township.  
Patterson Township CDP ..... gained territory.  
Patterson township..... lost territory to Chippewa township.  
Shippingport borough..... lost territory to Greene township.  
South Beaver township..... exchanged territory with Chippewa township and Ohioville borough; lost territory to Brighton township.

Bedford County, Pennsylvania

Bedford borough ..... exchanged territory with Bedford township.  
Bedford township..... exchanged territory with Bedford borough.  
Harrison township..... gained territory from Manns Choice borough.  
Hyndman borough ..... gained territory from Londonderry township.  
Liberty township ..... gained territory from Saxton borough.  
Londonderry township ..... lost territory to Hyndman borough.  
Manns Choice borough..... lost territory to Harrison township.  
Pavia township ..... name changed from Union.  
Saxton borough ..... lost territory to Liberty township.  
Union township..... name changed to Pavia.



---

Berks County, Pennsylvania .....	gained territory from Lehigh County.
Alsace township .....	gained territory from Muhlenberg township.
Bally borough .....	gained territory from Washington township.
Caernarvon township .....	lost territory to New Morgan borough.
Cumru township .....	exchanged territory with Spring township; gained territory from Mohnton, Shillington, and Wyomissing boroughs; lost territory to Reading city and West Reading borough.
Exeter township .....	lost territory to Lower Alsace township.
Flying Hills CDP .....	lost territory.
Jefferson township .....	lost territory to Upper Tulpehocken township.
Kutztown borough .....	exchanged territory with Maxatawny township.
Longswamp township .....	gained territory from Lower Macungie and Upper Macungie townships, Lehigh County.
Lorane CDP .....	gained and lost territory.
Lower Alsace township .....	gained territory from Exeter township.
Maidencreek township .....	gained territory from Ontelaunee township.
Maxatawny township .....	exchanged territory with Kutztown borough.
Mohnton borough .....	lost territory to Cumru township.
Muhlenberg township .....	includes former Temple borough; lost territory to Alsace township.
New Morgan borough .....	new incorporated place; created from part of Caernarvon and Robeson townships.
Ontelaunee township .....	lost territory to Maidencreek township.
Reading city .....	exchanged territory with Wyomissing borough; gained territory from Cumru township.
Reiffton CDP .....	gained territory.
Robeson township .....	lost territory to New Morgan borough.
Shillington borough .....	gained territory from Wyomissing borough; lost territory to Cumru township.
South Heidelberg township .....	lost territory to Spring township.
Spring Ridge CDP .....	new CDP.
Spring township .....	exchanged territory with Cumru township; gained territory from South Heidelberg township.
Temple borough .....	disincorporated; now in Muhlenberg township.
Upper Tulpehocken township .....	gained territory from Jefferson township.
Washington township .....	lost territory to Bally borough.
West Reading borough .....	gained territory from Cumru township.
West Wyomissing CDP .....	gained territory.
Whitfield CDP .....	gained territory.
Wyomissing borough .....	exchanged territory with Reading city; lost territory to Cumru township and Shillington borough.
 Blair County, Pennsylvania	
Allegheny township .....	exchanged territory with Tunnelhill borough; gained territory from Frankstown township; lost territory to Altoona city.
Altoona city .....	gained territory from Allegheny and Logan townships.
Blair township .....	exchanged territory with Hollidaysburg borough.
Catharine township .....	gained territory from Frankstown township.
Claysburg CDP .....	gained territory.
Frankstown township .....	gained territory from Hollidaysburg borough; lost territory to Allegheny and Catharine townships.
Hollidaysburg borough .....	exchanged territory with Blair township; lost territory to Frankstown township.

---

Blair County, Pennsylvania—Con.

Logan township ..... lost territory to Altoona city.  
Martinsburg borough..... lost territory to North Woodbury township.  
North Woodbury township ..... gained territory from Martinsburg borough.  
Roaring Spring borough..... gained territory from Taylor township.  
Taylor township ..... lost territory to Roaring Spring borough.  
Tipton CDP..... lost territory.  
Tunnelhill borough ..... exchanged territory with Allegheny township.

Bradford County, Pennsylvania

Canton borough ..... gained territory from Canton township.  
Canton township ..... lost territory to Canton borough.  
Terry township ..... gained territory from Wilmot township.  
Troy borough ..... gained territory from Troy township.  
Troy township ..... lost territory to Troy borough.  
Wilmot township ..... lost territory to Terry township.

Bucks County, Pennsylvania..... gained territory from Northampton County.

Bedminster township..... lost territory to Plumstead township.  
Bridgeton township ..... exchanged territory with Nockamixon township.  
Bristol borough ..... lost territory to Bristol township.  
Bristol township ..... gained territory from Bristol borough.  
Chalfont borough..... exchanged territory with New Britain township.  
Croydon CDP ..... gained territory.  
Doylestown borough..... lost territory to Doylestown township.  
Doylestown township ..... gained territory from Doylestown and New Britain boroughs.  
Durham township ..... gained territory from Williams township, Northampton County.  
Falls township ..... exchanged territory with Tullytown borough; gained territory from Morrisville borough.  
Haycock township..... gained territory from Richland township.  
Ivyland borough ..... lost territory to Warminster township.  
Levittown CDP..... gained territory.  
Lower Makefield township ..... gained territory from Yardley borough.  
Middletown township ..... lost territory to Pennel borough.  
Milford township ..... lost territory to West Rockhill township.  
Morrisville borough ..... lost territory to Falls township.  
New Britain borough ..... lost territory to Doylestown township.  
New Britain township ..... exchanged territory with Chalfont borough.  
Newtown borough..... exchanged territory with Newtown township.  
Newtown township..... exchanged territory with Newtown borough.  
Nockamixon township ..... exchanged territory with Bridgeton township.  
Pennel borough ..... gained territory from Middletown township.  
Plumstead township..... gained territory from Bedminster township.  
Richboro CDP ..... gained territory.  
Richland township..... lost territory to Haycock township.  
Springfield township ..... gained territory from Lower Saucon township.  
Tullytown borough ..... exchanged territory with Falls township.  
Warminster township..... gained territory from Ivyland borough.  
West Rockhill township..... gained territory from Milford township.  
Yardley borough ..... lost territory to Lower Makefield township.

---

Butler County, Pennsylvania

Brady township..... lost territory to Slippery Rock township.  
Butler township..... lost territory to Center township.  
Center township..... gained territory from Butler township.  
Chicora borough..... lost territory to Donegal township.  
Cranberry township..... exchanged territory with Seven Fields borough.  
Donegal township..... gained territory from Chicora borough.  
Fairview borough..... gained territory from Fairview township.  
Fairview township..... lost territory to Fairview borough.  
Fox Run CDP..... gained and lost territory.  
Harmony borough..... gained territory from Jackson township.  
Homeacre-Lyndora CDP..... gained and lost territory.  
Jackson township..... lost territory to Harmony borough.  
Jefferson township..... lost territory to Saxonburg borough.  
Nixon CDP..... gained territory.  
Saxonburg borough..... gained territory from Jefferson township.  
Seven Fields borough..... exchanged territory with Cranberry township.  
Slippery Rock township..... gained territory from Brady township.

Cambria County, Pennsylvania

Adams township..... lost territory to Richland and Summerhill townships.  
Barnesboro borough..... disincorporated; now in Northern Cambria borough.  
Beaverdale-Lloydell CDP..... gained territory.  
Belmont CDP..... gained and lost territory.  
Cambria township..... exchanged territory with Ebensburg borough.  
Clearfield township..... lost territory to Patton borough.  
Colver CDP..... gained territory.  
Conemaugh township..... gained territory from Stonycreek township.  
Croyle township..... gained territory from South Fork borough.  
Dean township..... gained territory from Gallitzin township.  
East Carroll township..... exchanged territory with Patton borough.  
Ebensburg borough..... exchanged territory with Cambria township.  
Elim CDP..... gained territory.  
Gallitzin township..... lost territory to Dean township.  
Geistown borough..... exchanged territory with Stonycreek township.  
Lorain borough..... exchanged territory with Stonycreek township.  
Lower Yoder township..... exchanged territory with Upper Yoder township.  
Northern Cambria borough..... new incorporated place; created from merger of former  
Barnesboro and Spangler boroughs.  
Patton borough..... exchanged territory with East Carroll township; gained  
territory from Clearfield township.  
Richland township..... gained territory from Adams township.  
Salix-Beauty Line Park CDP..... gained territory.  
South Fork borough..... lost territory to Croyle township.  
Spangler borough..... disincorporated; now in Northern Cambria borough.  
Stonycreek township..... exchanged territory with Geistown and Lorain boroughs;  
lost territory to Conemaugh township.  
Summerhill township..... gained territory from Adams township.  
Upper Yoder township..... exchanged territory with Lower Yoder township; gained  
territory from Westmont borough.  
Vinco CDP..... gained territory.  
Westmont borough..... lost territory to Upper Yoder township.

---

Carbon County, Pennsylvania .....	exchanged territory with Monroe County; lost territory to Lehigh County.
East Penn township.....	lost territory to Heidelberg township, Lehigh County.
Lansford borough .....	gained territory from Summit Hill borough.
Lower Towamensing township.....	exchanged territory with Palmerton borough.
Palmerton borough .....	exchanged territory with Lower Towamensing township.
Penn Forest township .....	exchanged territory with Polk township, Monroe County; lost territory to Chestnuthill township, Monroe County.
Summit Hill borough .....	lost territory to Lansford borough.
Towamensing township .....	exchanged territory with Eldred township, Monroe County; lost territory to Polk township, Monroe County.
Tresckow CDP .....	gained and lost territory.
Centre County, Pennsylvania	
Aaronsburg CDP .....	new CDP.
Benner township .....	exchanged territory with Patton and Spring townships.
Blanchard CDP .....	new CDP.
Boalsburg CDP .....	gained territory.
Boggs township .....	lost territory to Howard township and Milesburg borough.
Clarence CDP .....	new CDP.
Coburn CDP.....	new CDP.
College township.....	exchanged territory with State College borough.
Ferguson township.....	exchanged territory with State College borough.
Houserville CDP .....	new CDP.
Howard township.....	gained territory from Boggs township.
Huston township .....	exchanged territory with Patton township.
Julian CDP.....	new CDP.
Lemont CDP .....	new CDP.
Madisonburg CDP .....	new CDP.
Milesburg borough .....	gained territory from Boggs township.
Monument CDP.....	new CDP.
North Philipsburg CDP .....	new CDP.
Park Forest Village CDP .....	gained and lost territory.
Patton township .....	exchanged territory with Benner and Huston townships.
Philipsburg borough.....	exchanged territory with Rush township; lost territory to South Philipsburg borough.
Pine Glen CDP .....	new CDP.
Pine Grove Mills CDP .....	gained territory.
Rebersburg CDP .....	new CDP.
Rush township.....	exchanged territory with Philipsburg borough.
Sandy Ridge CDP .....	new CDP.
South Philipsburg borough.....	gained territory from Philipsburg borough.
Spring Mills CDP.....	new CDP.
Spring township .....	exchanged territory with Benner township.
State College borough.....	exchanged territory with College and Ferguson townships.
Stormstown CDP .....	new CDP.
Woodward CDP .....	new CDP.
Chester County, Pennsylvania.....	lost territory to Delaware County.
Charlestown township .....	lost territory to Schuylkill township.
Chesterbrook CDP.....	lost territory.

---

Chester County, Pennsylvania—Con.

East Bradford township ..... gained territory from East Goshen township.  
East Fallowfield township ..... gained territory from South Coatesville borough.  
East Goshen township..... exchanged territory with Willistown township; gained territory from Westtown township; lost territory to East Bradford township.  
East Nottingham township ..... lost territory to Lower Oxford township.  
Kenilworth CDP..... lost territory.  
Lionville-Marchwood CDP ..... gained and lost territory.  
Lower Oxford township ..... exchanged territory with West Nottingham township; gained territory from East Nottingham township.  
North Coventry township ..... gained territory from South Coventry township.  
Phoenixville borough..... gained territory from Schuylkill township.  
Sadsbury township ..... gained territory from Valley township.  
Schuylkill township..... gained territory from Charlestown township; lost territory to Phoenixville borough.  
South Coatesville borough ..... lost territory to East Fallowfield township.  
South Coventry township ..... lost territory to North Coventry township.  
South Pottstown CDP..... gained territory.  
Thorndale CDP..... gained and lost territory.  
Tredyffrin township ..... lost territory to Radnor township, Delaware County.  
Valley township..... lost territory to Sadsbury township.  
West Goshen CDP..... gained and lost territory.  
West Goshen township ..... gained territory from Westtown township.  
West Nottingham township ..... exchanged territory with Lower Oxford township.  
Westtown township ..... lost territory to East Goshen and West Goshen townships.  
Willistown township..... exchanged territory with East Goshen township.

Clarion County, Pennsylvania

Clarion township ..... lost territory to Strattanville borough.  
Farmington township ..... gained territory from Highland and Knox townships.  
Highland township ..... lost territory to Farmington township.  
Knox township ..... lost territory to Farmington township.  
Richland township..... lost territory to St. Petersburg borough.  
St. Petersburg borough..... gained territory from Richland township.  
Strattanville borough..... gained territory from Clarion township.

Clearfield County, Pennsylvania

Beccaria township ..... exchanged territory with Coalport borough; lost territory to Irvona borough.  
Bell township ..... lost territory to Greenwood township.  
Bloom township ..... gained territory from Penn township; lost territory to Brady and Pike townships.  
Brady township..... gained territory from Bloom township; lost territory to Union township.  
Coalport borough ..... exchanged territory with Beccaria township.  
Decatur township ..... lost territory to Morris township.  
DuBois city..... lost territory to Sandy township.  
Falls Creek borough ..... gained territory from Sandy township.  
Ferguson township ..... gained territory from Greenwood township.  
Goshen township..... gained territory from Lawrence township.  
Graham township ..... lost territory to Morris township.

---

Clearfield County, Pennsylvania—Con.

Grampian borough ..... gained territory from Penn township.  
Greenwood township ..... gained territory from Bell township; lost territory to  
Ferguson township.  
Houtzdale borough ..... lost territory to Woodward township.  
Hyde CDP ..... gained and lost territory.  
Irvona borough ..... gained territory from Beccaria township.  
Lawrence township ..... lost territory to Goshen township.  
Morris township ..... gained territory from Decatur and Graham townships.  
Penn township ..... lost territory to Bloom and Pike townships and Grampian  
borough.  
Pike township ..... gained territory from Bloom and Penn townships.  
Sandy CDP ..... gained and lost territory.  
Sandy township ..... gained territory from DuBois city; lost territory to Falls  
Creek borough.  
Treasure Lake CDP ..... gained territory.  
Union township ..... gained territory from Brady township.  
Woodward township ..... gained territory from Houtzdale borough.

Clinton County, Pennsylvania

Allison township ..... lost territory to Castanea township and Lock Haven city.  
Bald Eagle township ..... lost territory to Mill Hall borough.  
Castanea township ..... gained territory from Allison township and Lock Haven  
city; lost territory to Flemington borough.  
Chapman township ..... lost territory to Noyes township.  
Flemington borough ..... gained territory from Castanea township.  
Lock Haven city ..... gained territory from Allison township; lost territory to  
Castanea township.  
Logan township ..... gained territory from Porter township.  
Mill Hall borough ..... gained territory from Bald Eagle township.  
Noyes township ..... gained territory from Chapman township.  
Porter township ..... lost territory to Logan township.

Columbia County, Pennsylvania

Almedia CDP ..... gained and lost territory.  
Aristes CDP ..... new CDP.  
Buckhorn CDP ..... new CDP.  
Eyers Grove CDP ..... new CDP.  
Fernville CDP ..... new CDP.  
Fishing Creek township ..... gained territory from Orange township.  
Foundryville CDP ..... new CDP.  
Hemlock township ..... lost territory to Madison township.  
Iola CDP ..... new CDP.  
Jamison City CDP ..... new CDP.  
Jerseytown CDP ..... new CDP.  
Jonestown CDP ..... new CDP.  
Lightstreet CDP ..... new CDP.  
Lime Ridge CDP ..... gained and lost territory.  
Locustdale CDP ..... new CDP.  
Madison township ..... gained territory from Hemlock township.  
Mainville CDP ..... new CDP.  
North Centre township ..... lost territory to Orange township.

---

Columbia County, Pennsylvania—Con.

Numidia CDP ..... new CDP.  
Orange township ..... gained territory from North Centre and Scott townships;  
lost territory to Fishing Creek township.  
Rohrsburg CDP ..... new CDP.  
Rupert CDP ..... new CDP.  
Scott township..... lost territory to Orange township.  
Slabtown CDP..... new CDP.  
Waller CDP ..... new CDP.  
Wilburton Number One CDP ..... new CDP.  
Wilburton Number Two CDP ..... new CDP.

Crawford County, Pennsylvania ..... exchanged territory with Warren County; lost territory to  
Erie County.

Adamsville CDP..... new CDP.  
Atlantic CDP ..... new CDP.  
Beaver township..... lost territory to Conneaut township, Erie County.  
Cambridge Springs borough ..... exchanged territory with Cambridge township.  
Cambridge township ..... exchanged territory with Cambridge Springs borough.  
Canadohta Lake CDP ..... new CDP.  
Conneaut Lake borough..... lost territory to Sadsbury township.  
Conneaut Lakeshore CDP ..... gained and lost territory.  
Cussewago township..... gained territory from Hayfield township.  
Fredericksburg CDP ..... gained and lost territory.  
Geneva CDP..... new CDP.  
Guys Mills CDP ..... new CDP.  
Harmonsbury CDP..... new CDP.  
Hartstown CDP ..... new CDP.  
Hayfield township..... lost territory to Cussewago township.  
Lincolnton CDP ..... new CDP.  
Meadville city ..... lost territory to West Mead township.  
Oil Creek township ..... exchanged territory with Titusville city, and with  
Southwest township, Warren County.  
Pymatuning Central CDP ..... new CDP.  
Pymatuning North CDP..... new CDP.  
Pymatuning South CDP..... new CDP.  
Randolph township..... lost territory to Richmond township.  
Riceville CDP..... new CDP.  
Richmond township ..... gained territory from Randolph township; lost territory  
to Rockdale township.  
Rockdale township ..... gained territory from Richmond township.  
Sadsbury township ..... gained territory from Conneaut Lake borough; lost  
territory to Summit township.  
Summerhill township..... gained territory from Summit township.  
Summit township..... gained territory from Sadsbury township; lost territory  
to Summerhill township.  
Titusville city ..... exchanged territory with Oil Creek township.  
West Mead township ..... gained territory from Meadville city.

---

Cumberland County, Pennsylvania

Boiling Springs CDP .....	gained territory.
Carlisle borough .....	gained territory from North Middleton township.
East Pennsboro township .....	includes former West Fairview borough.
Enola CDP .....	gained territory.
Hopewell township .....	gained territory from Newburg borough.
Middlesex township .....	lost territory to North Middleton and Silver Spring townships.
Monroe township .....	gained territory from South Middleton township; lost territory to Upper Allen township.
New Kingstown CDP .....	new CDP.
Newburg borough .....	lost territory to Hopewell township.
Newville borough .....	gained territory from West Pennsboro township.
North Middleton township .....	gained territory from Middlesex township; lost territory to Carlisle borough.
Penn township .....	lost territory to South Newton township.
Plainfield CDP .....	new CDP.
Schlusser CDP .....	gained and lost territory.
Silver Spring township .....	gained territory from Middlesex township.
South Middleton township .....	lost territory to Monroe township.
South Newton township .....	gained territory from Penn township.
Upper Allen township .....	gained territory from Monroe township.
West Fairview borough .....	disincorporated; now in East Pennsboro township.
West Pennsboro township .....	lost territory to Newville borough.

Dauphin County, Pennsylvania

Colonial Park CDP .....	gained and lost territory.
Derry township .....	lost territory to Hummelstown borough.
East Hanover township .....	lost territory to South Hanover township.
Elizabethville borough .....	lost territory to Washington township.
Gratz borough .....	gained territory from Lykens township.
Hershey CDP .....	lost territory.
Hummelstown borough .....	gained territory from Derry township.
Lawnton CDP .....	lost territory.
Lower Paxton township .....	exchanged territory with Swatara township.
Lykens township .....	lost territory to Gratz borough.
Middle Paxton township .....	lost territory to West Hanover township.
Mifflin township .....	lost territory to Pillow borough.
Millersburg borough .....	exchanged territory with Upper Paxton township.
Paxtang borough .....	exchanged territory with Swatara township.
Paxtonia CDP .....	gained and lost territory.
Penbrook borough .....	lost territory to Susquehanna township.
Pillow borough .....	gained territory from Mifflin township.
Progress CDP .....	gained territory.
Rutherford CDP .....	gained and lost territory.
South Hanover township .....	exchanged territory with West Hanover township; gained territory from East Hanover township.
Susquehanna township .....	gained territory from Penbrook borough.
Swatara township .....	exchanged territory with Lower Paxton township and Paxtang borough.



---

Dauphin County, Pennsylvania—Con.

Upper Paxton township ..... exchanged territory with Millersburg borough.  
Washington township ..... gained territory from Elizabethville borough.  
West Hanover township ..... exchanged territory with South Hanover township;  
gained territory from Middle Paxton township.

Delaware County, Pennsylvania ..... gained territory from Chester County.

Aston township ..... exchanged territory with Chester township; gained  
territory from Brookhaven borough.  
Birmingham township ..... name changed to Chadds Ford.  
Boothwyn CDP ..... lost territory.  
Brookhaven borough ..... lost territory to Aston township.  
Chadds Ford township ..... name changed from Birmingham.  
Chester Heights borough ..... gained territory from Middletown township.  
Chester Township CDP ..... gained and lost territory.  
Chester city ..... exchanged territory with Trainer borough.  
Chester township ..... exchanged territory with Aston township.  
Concord township ..... lost territory to Thornbury township.  
East Lansdowne borough ..... lost territory to Upper Darby township.  
Marple township ..... lost territory to Springfield township.  
Middletown township ..... lost territory to Chester Heights borough.  
Nether Providence Township CDP ..... lost territory.  
Nether Providence township ..... lost territory to Rose Valley borough.  
Radnor Township CDP ..... gained and lost territory.  
Radnor township ..... gained territory from Tredyffrin township, Chester  
County.  
Ridley Park borough ..... lost territory to Ridley township.  
Ridley township ..... gained territory from Ridley Park borough.  
Rose Valley borough ..... gained territory from Nether Providence township.  
Springfield CDP ..... gained territory.  
Springfield township ..... gained territory from Marple township.  
Thornbury township ..... gained territory from Concord township.  
Trainer borough ..... exchanged territory with Chester city.  
Upper Darby township ..... gained territory from East Lansdowne borough.  
Woodlyn CDP ..... gained territory.

Elk County, Pennsylvania

Benzinger township ..... disorganized; now in St. Marys city.  
Grandview Park CDP ..... deleted; now in St. Marys city.  
St. Marys city ..... changed legal description from borough to city; includes  
former Benzinger township and deleted Grandview  
Park CDP.

Erie County, Pennsylvania ..... gained territory from Crawford County, and from  
Chautauqua County, New York.

Avonia CDP ..... gained territory.  
Conneaut township ..... gained territory from Beaver township, Crawford  
County; lost territory to Elk Creek township.  
Edinboro borough ..... exchanged territory with Washington township.  
Elk Creek township ..... gained territory from Conneaut township.  
Fairview borough ..... disincorporated; now in Fairview township.  
Fairview township ..... includes former Fairview borough.  
Girard township ..... gained territory from Springfield township; lost territory  
to Lake City borough.

---

Erie County, Pennsylvania—Con.

Greene township ..... gained territory from Millcreek township.  
Lake City borough..... gained territory from Girard township.  
Lawrence Park CDP..... gained territory.  
LeBoeuf township ..... name changed from Le Boeuf.  
McKean township..... lost territory to Summit township.  
Millcreek township ..... lost territory to Greene township.  
Northwest Harborcreek CDP ..... gained territory.  
Springfield township ..... lost territory to Girard township.  
Summit township..... gained territory from McKean township.  
Venango township..... lost territory to Wattsburg borough.  
Washington township ..... exchanged territory with Edinboro borough; gained  
territory from Waterford township.  
Waterford township ..... lost territory to Washington township.  
Wattsburg borough..... gained territory from Venango township.  
Wayne township ..... gained territory from Clymer town, Chautauqua County,  
New York.

Fayette County, Pennsylvania ..... gained territory from Westmoreland County.

Dunbar borough..... lost territory to Dunbar township.  
Dunbar township ..... gained territory from Dunbar borough.  
East Uniontown CDP..... gained and lost territory.  
Fairchance borough ..... exchanged territory with Georges township.  
Franklin township ..... gained territory from Menallen township.  
Georges township ..... exchanged territory with Fairchance borough.  
Grindstone-Rowes Run CDP..... gained and lost territory.  
Hiller CDP..... gained and lost territory.  
Hopwood CDP ..... gained and lost territory.  
Leith-Hatfield CDP ..... gained and lost territory.  
Menallen township ..... lost territory to Franklin township.  
New Salem-Buffington CDP..... gained and lost territory.  
Oliver CDP ..... gained and lost territory.  
Republic CDP ..... lost territory.  
Upper Tyrone township ..... gained territory from East Huntingdon township,  
Westmoreland County.

Franklin County, Pennsylvania

Chambersburg borough..... exchanged territory with Greene township.  
Fayetteville CDP ..... gained and lost territory.  
Greene township ..... exchanged territory with Chambersburg borough;  
gained territory from Guilford township.  
Guilford CDP..... lost territory.  
Guilford township ..... gained territory from Hamilton township; lost territory  
to Greene township.  
Hamilton township ..... lost territory to Guilford township.  
Rouzerville CDP ..... lost territory.  
Washington township ..... exchanged territory with Waynesboro borough.  
Waynesboro borough..... exchanged territory with Washington township.

Fulton County, Pennsylvania

Bethel township ..... gained territory from Brush Creek township.  
Brush Creek township..... lost territory to Bethel township.

---

Greene County, Pennsylvania

Cumberland township..... lost territory to Greene township.  
Franklin township ..... lost territory to Whiteley township.  
Greene township ..... gained territory from Cumberland township.  
Morrisville CDP ..... gained territory.  
Nemacolin CDP ..... gained territory.  
Wayne township ..... lost territory to Whiteley township.  
Whiteley township..... gained territory from Franklin and Wayne townships.

Huntingdon County, Pennsylvania ..... exchanged territory with Mifflin County.

Birmingham borough..... gained territory from Warriors Mark township.  
Brady township..... exchanged territory with Wayne township, Mifflin County; gained territory from Shirley and Union townships.  
Cass township ..... exchanged territory with Cassville borough.  
Cassville borough ..... exchanged territory with Cass township.  
Clay township ..... exchanged territory with Three Springs borough.  
Cromwell township..... exchanged territory with Rockhill Furnace borough; gained territory from Orbisonia borough.  
Orbisonia borough ..... lost territory to Cromwell township.  
Rockhill Furnace borough ..... exchanged territory with Cromwell township.  
Shirley township..... lost territory to Brady and Union townships.  
Three Springs borough..... exchanged territory with Clay township.  
Union township..... gained territory from Shirley township; lost territory to Brady township.  
Warriors Mark township..... lost territory to Birmingham borough.

Indiana County, Pennsylvania

Black Lick CDP ..... gained territory.  
Black Lick township ..... includes former Jacksonville borough; gained territory from Young township.  
Brush Valley township..... lost territory to Buffington township.  
Buffington township..... gained territory from Brush Valley township.  
Center township..... lost territory to Homer City borough.  
Commodore CDP ..... new CDP.  
Conemaugh township..... exchanged territory with Saltsburg borough.  
Dicksonville CDP ..... new CDP.  
Heilwood CDP ..... new CDP.  
Homer City borough ..... gained territory from Center township.  
Jacksonville CDP..... new CDP; approximates area of former Jacksonville borough.  
Jacksonville borough ..... disincorporated; now in Black Lick township; area approximated by Jacksonville CDP.  
Lucerne Mines CDP ..... gained territory.  
Rossiter CDP..... new CDP.  
Saltsburg borough..... exchanged territory with Conemaugh township.  
Young township ..... lost territory to Black Lick township.

Jefferson County, Pennsylvania

Brockway borough ..... gained territory from Snyder township.  
Brookville borough ..... exchanged territory with Rose township.  
Gaskill township..... lost territory to Henderson township.  
Henderson township ..... gained territory from Gaskill township.

---

Jefferson County, Pennsylvania—Con.

Punxsutawney borough ..... lost territory to Young township.  
Rose township..... exchanged territory with Brookville borough.  
Snyder township ..... lost territory to Brockway borough.  
Young township ..... gained territory from Punxsutawney borough.

Juniata County, Pennsylvania

East Rutherford CDP..... new CDP.  
McAlisterville CDP ..... new CDP.  
Mexico CDP ..... new CDP.  
Richfield CDP ..... new CDP.

Lackawanna County, Pennsylvania..... exchanged territory with Luzerne and Wyoming Counties.

Carbondale city..... exchanged territory with Fell township.  
Clarks Green borough ..... lost territory to South Abington township.  
Dalton borough..... gained territory from Glenburn and La Plume townships.  
Dickson City borough ..... gained territory from Throop borough.  
Fell township ..... exchanged territory with Carbondale city; gained territory from Vandling borough.  
Glenburn CDP..... lost territory.  
Glenburn township ..... lost territory to Dalton borough.  
Jefferson township ..... gained territory from Roaring Brook township.  
La Plume township ..... exchanged territory with Factoryville borough, Wyoming County; gained territory from West Abington township; lost territory to Dalton borough, and to Clinton township, Wyoming County.  
Lehigh township..... name changed to Thornhurst.  
Moosic borough ..... lost territory to Old Forge borough, and to Avoca and Duryea boroughs and Pittstown township, Luzerne County.  
Mount Cobb CDP ..... gained and lost territory.  
Old Forge borough ..... gained territory from Moosic borough.  
Roaring Brook township..... lost territory to Jefferson township.  
South Abington township ..... gained territory from Clarks Green borough.  
Spring Brook township ..... exchanged territory with Pittston township, Luzerne County; lost territory to Thornhurst township.  
Thornhurst township..... name changed from Lehigh; gained territory from Spring Brook township.  
Throop borough ..... lost territory to Dickson City borough.  
Vandling borough ..... lost territory to Fell township.  
West Abington township ..... gained territory from Factoryville borough, Wyoming County; lost territory to La Plume township.

Lancaster County, Pennsylvania

Akron borough ..... exchanged territory with Ephrata township.  
Bart township..... gained territory from Paradise and Sadsbury townships.  
Brecknock township..... lost territory to East Earl township.  
Clay township ..... gained territory from Elizabeth township.  
Columbia borough ..... exchanged territory with West Hempfield township; lost territory to Manor township.  
Conestoga township ..... exchanged territory with Pequea township.  
Denver borough ..... exchanged territory with East Cocalico township; lost territory to West Cocalico township.

---

Lancaster County, Pennsylvania—Con.

Earl township	exchanged territory with New Holland borough.
East Cocalico township	exchanged territory with Denver borough; gained territory from Ephrata township.
East Donegal township	exchanged territory with Mount Joy borough; gained territory from West Donegal township.
East Earl township	gained territory from Brecknock township.
East Hempfield township	exchanged territory with East Petersburg borough; gained territory from Manheim and West Hempfield townships.
East Lampeter township	gained territory from Lancaster city and West Lampeter township.
East Petersburg borough	exchanged territory with East Hempfield township; gained territory from Manheim township.
Elizabeth township	lost territory to Clay township.
Elizabethtown borough	exchanged territory with Mount Joy township.
Ephrata borough	exchanged territory with Ephrata township.
Ephrata township	exchanged territory with Akron and Ephrata boroughs; gained territory from West Cocalico township; lost territory to East Cocalico township.
Gap CDP	gained and lost territory.
Lancaster city	exchanged territory with Lancaster, Manheim, and West Lampeter townships; lost territory to East Lampeter township.
Lancaster township	exchanged territory with Lancaster city; lost territory to Manheim township and Millersville borough.
Leacock-Leola-Bareville CDP	gained territory.
Manheim borough	exchanged territory with Penn and Rapho townships.
Manheim township	exchanged territory with Lancaster city; gained territory from Lancaster, Penn, and Warwick townships; lost territory to East Hempfield township and East Petersburg borough.
Manor township	gained territory from Columbia borough.
Millersville borough	gained territory from Lancaster township.
Mount Joy borough	exchanged territory with East Donegal township; lost territory to Mount Joy township.
Mount Joy township	exchanged territory with Elizabethtown borough; gained territory from Mount Joy borough.
New Holland borough	exchanged territory with Earl township.
Paradise township	lost territory to Bart township.
Penn township	exchanged territory with Manheim borough; gained territory from Warwick township; lost territory to Manheim township.
Pequea township	exchanged territory with Conestoga township.
Rapho township	exchanged territory with Manheim borough.
Rothsville CDP	gained and lost territory.
Sadsbury township	lost territory to Bart township.
Strasburg borough	gained territory from Strasburg township.
Strasburg township	lost territory to Strasburg borough.
Warwick township	lost territory to Manheim and Penn townships.
West Cocalico township	gained territory from Denver borough; lost territory to Ephrata township.
West Donegal township	lost territory to East Donegal township.

---

Lancaster County, Pennsylvania—Con.

- West Hempfield township ..... exchanged territory with Columbia borough; lost territory to East Hempfield township.
- West Lampeter township ..... exchanged territory with Lancaster city; lost territory to East Lampeter township.
- Willow Street CDP ..... lost territory.

Lawrence County, Pennsylvania

- Bessemer borough ..... gained territory from North Beaver township.
- Ellwood City borough ..... exchanged territory with Wayne township.
- North Beaver township ..... lost territory to Bessemer borough.
- Shenango township ..... gained territory from Slippery Rock township.
- Slippery Rock township ..... lost territory to Shenango township.
- Wayne township ..... exchanged territory with Ellwood City borough.

Lebanon County, Pennsylvania

- Annaville CDP ..... gained and lost territory.
- Annaville township ..... exchanged territory with North Annville township.
- Avon CDP ..... name changed from Avon Heights; gained territory.
- Avon Heights CDP ..... name changed to Avon.
- Campbelltown CDP ..... lost territory.
- Cold Spring township ..... gained territory from East Hanover and Union townships.
- Cornwall borough ..... lost territory to West Cornwall township.
- East Hanover township ..... gained territory from Union township; lost territory to Cold Spring township.
- Fort Indiantown Gap CDP ..... new CDP.
- Fredericksburg CDP ..... lost territory.
- Lebanon South CDP ..... gained and lost territory.
- Lebanon city ..... lost territory to North Cornwall township.
- Mount Gretna Heights CDP ..... new CDP.
- Mount Gretna borough ..... lost territory to South Londonderry township.
- North Annville township ..... exchanged territory with Annville township.
- North Cornwall township ..... gained territory from Lebanon city and West Cornwall township.
- North Londonderry township ..... gained territory from South Annville and South Londonderry townships.
- Quentin CDP ..... new CDP.
- Sand Hill CDP ..... lost territory.
- Schaefferstown CDP ..... new CDP.
- South Annville township ..... lost territory to North Londonderry township.
- South Londonderry township ..... gained territory from Mount Gretna borough; lost territory to North Londonderry township.
- Timber Hills CDP ..... new CDP.
- Union township ..... lost territory to Cold Spring and East Hanover townships.
- West Cornwall township ..... gained territory from Cornwall borough; lost territory to North Cornwall township.

Lehigh County, Pennsylvania..... exchanged territory with Northampton County; gained territory from Carbon County; lost territory to Berks County.

- Allentown city ..... exchanged territory with South Whitehall township; gained territory from Emmaus borough; lost territory to Salisbury and Whitehall townships.

Lehigh County, Pennsylvania—Con.

Bethlehem city.....	exchanged territory with Fountain Hill borough, and with Hanover township, Northampton County.
Coopersburg borough.....	lost territory to Upper Saucon township.
Emmaus borough.....	gained territory from Lower Macungie and Upper Milford township; lost territory to Allentown city and Salisbury township.
Fountain Hill borough .....	exchanged territory with Bethlehem city; gained territory from Lower Saucon township, Northampton County.
Fullerton CDP.....	gained territory.
Hanover township.....	exchanged territory with Hanover township, Northampton County.
Heidelberg township .....	gained territory from Lowhill township, and from East Penn township, Carbon County.
Lower Macungie township .....	lost territory to Emmaus borough, and to Longswamp township, Berks County.
Lower Milford township.....	exchanged territory with Upper Saucon township; lost territory to Upper Milford township.
Lowhill township .....	lost territory to Heidelberg and Weisenberg townships.
North Whitehall township .....	lost territory to Washington and Whitehall townships.
Salisbury township .....	exchanged territory with Upper Saucon township; gained territory from Allentown city and Emmaus borough.
Schnecksville CDP .....	gained and lost territory.
South Whitehall township .....	exchanged territory with Allentown city; gained territory from Upper Macungie township.
Upper Macungie township .....	lost territory to South Whitehall and Weisenberg townships, and to Longswamp township, Berks County.
Upper Milford township.....	gained territory from Lower Milford township; lost territory to Emmaus borough.
Upper Saucon township.....	exchanged territory with Lower Milford and Salisbury townships; gained territory from Coopersburg borough.
Washington township .....	gained territory from North Whitehall township.
Weisenberg township .....	gained territory from Lowhill and Upper Macungie townships.
Whitehall township .....	gained territory from Allentown city and North Whitehall township.

Luzerne County, Pennsylvania .....	exchanged territory with Lackawanna County; gained territory from Wyoming County.
Avoca borough .....	gained territory from Moosic borough, Lackawanna County; lost territory to Dupont borough and Pittston township.
Back Mountain CDP.....	new CDP.
Bear Creek Village borough .....	new incorporated place; created from part of Bear Creek township.
Bear Creek township .....	exchanged territory with Buck township; lost territory to Bear Creek Village borough.
Black Creek township .....	exchanged territory with Sugarloaf township.
Buck township.....	exchanged territory with Bear Creek township.
Butler township.....	gained territory from Sugarloaf township.
Conyngham township.....	lost territory to Hollenback township.

---

Luzerne County, Pennsylvania—Con.

Dallas borough .....	exchanged territory with Dallas township.
Dallas township .....	exchanged territory with Dallas borough; gained territory from Franklin township, and from Monroe township, Wyoming County.
Dennison township.....	gained territory from Wright township; lost territory to Foster township.
Dorrance township .....	lost territory to Rice township.
Dupont borough.....	gained territory from Avoca borough.
Duryea borough .....	gained territory from Moosic borough, Lackawanna County.
Exeter township .....	gained territory from Franklin township.
Fairmount township.....	gained territory from Ross township.
Foster township .....	gained territory from Dennison township and White Haven borough.
Franklin township .....	gained territory from Monroe township, Wyoming County; lost territory to Dallas and Exeter townships.
Glen Lyon CDP.....	gained and lost territory.
Hanover township.....	exchanged territory with Sugar Notch borough.
Harveys Lake borough .....	gained territory from Lake township.
Hazle township.....	exchanged territory with West Hazleton borough.
Hazleton city .....	gained territory from West Hazleton borough.
Hollenback township.....	gained territory from Conyngham township.
Hunlock township .....	gained territory from Union township.
Jackson township.....	exchanged territory with Plymouth township; gained territory from Larksville borough.
Jenkins township .....	lost territory to Plains township.
Lake township .....	gained territory from Ross township; lost territory to Harveys Lake borough.
Larksville borough.....	lost territory to Jackson township.
Mountain Top CDP.....	new CDP.
Pittston township.....	exchanged territory with Spring Brook township, Lackawanna County; gained territory from Avoca borough, and from Moosic borough, Lackawanna County.
Plains CDP .....	deleted.
Plains township.....	gained territory from Wilkes-Barre city and Jenkins and Wilkes-Barre townships.
Plymouth township.....	exchanged territory with Jackson township.
Rice township .....	gained territory from Dorrance township.
Ross township.....	gained territory from Union township; lost territory to Fairmount and Lake townships.
Salem township.....	gained territory from Shickshinny borough.
Shickshinny borough.....	exchanged territory with Union township; lost territory to Salem township.
Sugar Notch borough.....	exchanged territory with Hanover township; gained territory from Warrior Run borough.
Sugarloaf township.....	exchanged territory with Black Creek township; lost territory to Butler township and West Hazleton borough.
Union township.....	exchanged territory with Shickshinny borough; lost territory to Hunlock and Ross townships.
Warrior Run borough .....	lost territory to Sugar Notch borough.



---

Luzerne County, Pennsylvania—Con.

West Hazleton borough ..... exchanged territory with Hazle township; gained territory from Sugarloaf township; lost territory to Hazleton city.

White Haven borough ..... lost territory to Foster township.

Wilkes-Barre Township CDP ..... lost territory.

Wilkes-Barre city ..... lost territory to Plains township.

Wilkes-Barre township ..... lost territory to Plains township.

Wright township ..... lost territory to Dennison township.

Lycoming County, Pennsylvania

Armstrong township ..... gained territory from Duboistown borough.

Duboistown borough ..... lost territory to Armstrong township.

Franklin township ..... lost territory to Moreland township.

Garden View CDP ..... lost territory.

Lycoming township ..... exchanged territory with Old Lycoming township.

Moreland township ..... gained territory from Franklin township.

Muncy township ..... exchanged territory with Wolf township.

Old Lycoming township ..... exchanged territory with Lycoming township.

Wolf township ..... exchanged territory with Muncy township.

McKean County, Pennsylvania ..... name changed from Mc Kean County.

Bradford city ..... exchanged territory with Foster township.

Foster township ..... exchanged territory with Bradford city.

Mercer County, Pennsylvania

East Lackawannock township ..... gained territory from Mercer borough.

Farrell city ..... exchanged territory with Wheatland borough; gained territory from Hermitage city.

Greenville East CDP ..... deleted.

Hermitage city ..... exchanged territory with Sharon city and Wheatland borough; lost territory to Farrell city and Jefferson and Lackawannock townships.

Jefferson township ..... gained territory from Hermitage city.

Lackawannock township ..... gained territory from Hermitage city.

Mercer borough ..... lost territory to East Lackawannock township.

Sandy Creek township ..... gained territory from Sheakleyville borough.

Sandy Lake borough ..... lost territory to Sandy Lake township.

Sandy Lake township ..... gained territory from Sandy Lake borough.

Sharon city ..... exchanged territory with Hermitage city.

Sheakleyville borough ..... lost territory to Sandy Creek township.

Wheatland borough ..... exchanged territory with Farrell and Hermitage cities.

Mifflin County, Pennsylvania ..... exchanged territory with Huntingdon County.

Belleville CDP ..... gained and lost territory.

Decatur township ..... gained territory from Derry township.

Derry township ..... lost territory to Decatur township.

Granville township ..... gained territory from Oliver township.

Highland Park CDP ..... lost territory.

McVeytown borough ..... exchanged territory with Oliver township.

Oliver township ..... exchanged territory with McVeytown borough; lost territory to Granville township.

Reedsville CDP ..... gained and lost territory.

Wayne township ..... exchanged territory with Brady township, Huntingdon County.

Yeagertown CDP ..... gained territory.

---

Monroe County, Pennsylvania .....	exchanged territory with Carbon County; lost territory to Northampton and Pike Counties.
Arlington Heights CDP .....	gained and lost territory.
Barrett township.....	exchanged territory with Price township.
Chestnuthill township.....	gained territory from Polk township, and from Penn Forest township, Carbon County; lost territory to Tunkhannock township.
Coolbaugh township .....	exchanged territory with Tobyhanna township.
East Stroudsburg borough .....	exchanged territory with Smithfield township; lost territory to Stroud township.
Eldred township .....	exchanged territory with Towamensing township, Carbon County.
Hamilton township .....	lost territory to Stroud township, and to Upper Mount Bethel township, Northampton County.
Middle Smithfield township .....	gained territory from Price township; lost territory to Lehman township, Pike County.
Mount Pocono borough .....	exchanged territory with Pocono township.
Mountainhome CDP .....	gained territory.
Paradise township.....	gained territory from Price township; lost territory to Pocono township.
Pocono Pines CDP .....	lost territory.
Pocono township .....	exchanged territory with Mount Pocono borough; gained territory from Paradise township; lost territory to Tobyhanna township.
Polk township .....	exchanged territory with Penn Forest township, Carbon County; gained territory from Towamensing township, Carbon County; lost territory to Chestnuthill township.
Price township.....	exchanged territory with Barrett township; lost territory to Middle Smithfield and Paradise townships.
Smithfield township .....	exchanged territory with East Stroudsburg borough and Stroud township.
Stroud township.....	exchanged territory with Smithfield township; gained territory from East Stroudsburg borough and Hamilton township.
Tobyhanna township .....	exchanged territory with Coolbaugh township; gained territory from Pocono township.
Tunkhannock township .....	gained territory from Chestnuthill township.
Montgomery County, Pennsylvania	
Ardmore CDP .....	lost territory.
Audubon CDP.....	gained and lost territory.
Bridgeport borough .....	lost territory to Upper Merion township.
Flourtown CDP.....	gained and lost territory.
Franconia township .....	gained territory from Lower Salford township.
Green Lane borough.....	lost territory to Marlborough township.
Halfway House CDP .....	lost territory.
Harleysville CDP.....	gained territory.
Hatboro borough .....	exchanged territory with Upper Moreland township.
Horsham CDP.....	gained and lost territory.
Horsham township .....	gained territory from Montgomery township.
King of Prussia CDP .....	gained territory.
Kulpsville CDP .....	gained territory.
Lower Frederick township.....	gained territory from Perkiomen township.
Lower Salford township .....	lost territory to Franconia township.

---

Montgomery County, Pennsylvania—Con.

Marlborough township ..... gained territory from Green Lane borough.  
Montgomery township ..... lost territory to Horsham township.  
Oreland CDP ..... gained territory.  
Perkiomen township ..... exchanged territory with Skippack township; lost territory to Lower Frederick and Upper Providence townships and Schwenksville borough.  
Pottsgrove CDP ..... lost territory.  
Sanatoga CDP ..... gained territory.  
Schwenksville borough ..... gained territory from Perkiomen township.  
Skippack township ..... exchanged territory with Perkiomen township.  
Spring Mount CDP ..... lost territory.  
Trooper CDP ..... gained territory.  
Upper Merion township ..... gained territory from Bridgeport borough.  
Upper Moreland township ..... exchanged territory with Hatboro borough.  
Upper Providence township ..... gained territory from Perkiomen township.

Montour County, Pennsylvania

Derry township ..... lost territory to West Hemlock township.  
Liberty township ..... gained territory from Mahoning township.  
Mahoning township ..... lost territory to Liberty township.  
Mechanicsville CDP ..... gained territory.  
West Hemlock township ..... gained territory from Derry township.

Northampton County, Pennsylvania..... exchanged territory with Lehigh County; gained territory from Monroe County; lost territory to Bucks County.

Bangor borough ..... gained territory from Washington township.  
Bethlehem city ..... exchanged territory with Hanover township; lost territory to Fountain Hill borough, Lehigh County.  
Bushkill township ..... gained territory from Upper Nazareth township; lost territory to Moore township.  
East Bangor borough ..... exchanged territory with Upper Mount Bethel and Washington townships.  
Eastlawn Gardens CDP ..... gained and lost territory.  
Glendon borough ..... gained territory from Williams township.  
Hanover township ..... exchanged territory with Bethlehem city, and with Hanover township, Lehigh County.  
Hellertown borough ..... lost territory to Lower Saucon township.  
Lehigh township ..... lost territory to Walnutport borough.  
Lower Saucon township ..... gained territory from Hellertown borough; lost territory to Springfield township, Bucks County and Fountain Hill borough, Lehigh County.  
Middletown CDP ..... gained and lost territory.  
Moore township ..... gained territory from Bushkill township.  
Palmer township ..... lost territory to West Easton and Wilson boroughs.  
Upper Mount Bethel township ..... exchanged territory with East Bangor borough; gained territory from Hamilton township, Monroe County.  
Upper Nazareth township ..... lost territory to Bushkill township.  
Walnutport borough ..... gained territory from Lehigh township.  
Washington township ..... exchanged territory with East Bangor borough; lost territory to Bangor borough.  
West Easton borough ..... gained territory from Palmer township.  
Williams township ..... lost territory to Glendon borough, and to Durham township, Bucks County.  
Wilson borough ..... gained territory from Palmer township.

---

Northumberland County, Pennsylvania

Edgewood CDP ..... gained and lost territory.  
Fairview-Ferndale CDP ..... gained and lost territory.  
Jackson township..... gained territory from Lower Mahanoy township.  
Lower Mahanoy township..... lost territory to Jackson township.  
Marion Heights borough ..... gained territory from Mount Carmel township.  
Milton borough ..... exchanged territory with Turbot and West Chillisquaque townships.  
Mount Carmel township..... lost territory to Marion Heights borough.  
Trevorton CDP ..... gained territory.  
Turbot township ..... exchanged territory with Milton borough.  
West Chillisquaque township ..... exchanged territory with Milton borough.

Perry County, Pennsylvania

Bloomfield borough ..... lost territory to Centre township.  
Carroll township..... gained territory from Spring township.  
Centre township..... gained territory from Bloomfield borough.  
Duncannon borough ..... gained territory from Penn township.  
Penn township..... lost territory to Duncannon borough.  
Spring township ..... lost territory to Carroll township.

Pike County, Pennsylvania.....

Lehman township ..... gained territory from Monroe County.  
Milford township ..... gained territory from Westfall township.  
Westfall township..... lost territory to Milford township.

Schuylkill County, Pennsylvania

Altamont CDP..... new CDP.  
Ashland borough ..... gained territory from Butler township.  
Auburn borough..... lost territory to South Manheim township.  
Beurys Lake CDP..... new CDP.  
Branchdale CDP..... new CDP.  
Brandonville CDP ..... new CDP.  
Buck Run CDP..... new CDP.  
Butler township..... gained territory from Girardville borough; lost territory to Ashland borough and Cass township.  
Cass township ..... gained territory from Butler township.  
Delano CDP ..... new CDP.  
Delano township ..... gained territory from Ryan township; lost territory to Rush township.  
Donaldson CDP ..... new CDP.  
Englewood CDP..... new CDP.  
Forrestville CDP ..... new CDP.  
Fountain Springs CDP ..... new CDP.  
Friedensburg CDP ..... new CDP.  
Girardville borough..... lost territory to Butler township.  
Grier City-Park Crest CDP ..... new CDP.  
Heckscherville CDP..... new CDP.  
Hometown CDP..... gained and lost territory.  
Klingerstown CDP ..... new CDP.  
Lake Wynonah CDP..... gained and lost territory.  
Lavelle-Locustdale CDP..... new CDP.

---

Schuylkill County, Pennsylvania—Con.

Marlin CDP .....	new CDP.
McKeansburg CDP .....	new CDP.
New Boston-Morea CDP .....	new CDP.
Newtown CDP .....	new CDP.
Nuremberg CDP .....	new CDP.
Oneida CDP .....	new CDP.
Orwigsburg borough .....	gained territory from West Brunswick township.
Porter township .....	exchanged territory with Tower City borough.
Ravine CDP .....	new CDP.
Reinerton-Orwin-Muir CDP .....	gained territory.
Renningers CDP .....	new CDP.
Rush township.....	exchanged territory with Ryan township; gained territory from Delano township.
Ryan township.....	exchanged territory with Rush township; lost territory to Delano township.
Schuylkill township.....	gained territory from Walker township.
Seltzer CDP .....	new CDP.
Sheppton CDP .....	new CDP.
South Manheim township .....	gained territory from Auburn borough; lost territory to West Brunswick township.
Summit Station CDP .....	new CDP.
Tower City borough .....	exchanged territory with Porter township.
Tuscarora CDP .....	gained and lost territory.
Valley View CDP .....	gained territory.
Walker township.....	lost territory to Schuylkill township.
West Brunswick township .....	gained territory from South Manheim township; lost territory to Orwigsburg borough.

Snyder County, Pennsylvania

Beaver Springs CDP .....	new CDP.
Center township.....	name changed from Centre.
Centre township.....	name changed to Center.
Chapman township.....	gained territory from Washington township.
Hummels Wharf CDP .....	gained and lost territory.
Kratzerville CDP .....	new CDP.
Kreamer CDP .....	new CDP.
Mount Pleasant Mills CDP .....	new CDP.
Paxtonville CDP.....	new CDP.
Penns Creek CDP .....	new CDP.
Port Trevorton CDP .....	new CDP.
Troxelville CDP .....	new CDP.
Washington township .....	lost territory to Chapman township.

Somerset County, Pennsylvania

Addison borough.....	gained territory from Addison township.
Addison township .....	lost territory to Addison borough.
Allegheny township .....	exchanged territory with New Baltimore borough.
Callimont borough .....	lost territory to Larimer township.
Davidsville CDP.....	gained and lost territory.
Elk Lick township.....	exchanged territory with Salisbury borough.
Jerome CDP .....	lost territory.
Larimer township.....	gained territory from Callimont borough.
Milford township .....	gained territory from Rockwood borough.

---

Somerset County, Pennsylvania—Con.

New Baltimore borough ..... exchanged territory with Allegheny township.  
Paint borough ..... exchanged territory with Paint township.  
Paint township..... exchanged territory with Paint and Windber boroughs.  
Quemahoning township..... gained territory from Shade township.  
Rockwood borough ..... lost territory to Milford township.  
Salisbury borough ..... exchanged territory with Elk Lick township.  
Shade township ..... lost territory to Quemahoning township.  
Somerset borough..... gained territory from Somerset township.  
Somerset township ..... lost territory to Somerset borough.  
Windber borough ..... exchanged territory with Paint township.

Sullivan County, Pennsylvania

Davidson township..... lost territory to Laporte township.  
Laporte township..... gained territory from Davidson township.

Susquehanna County, Pennsylvania

Ararat township ..... gained territory from Jackson township.  
Brooklyn township ..... lost territory to Harford township.  
Great Bend township ..... gained territory from Hallstead borough.  
Hallstead borough..... lost territory to Great Bend township.  
Harford township..... gained territory from Brooklyn township.  
Jackson township..... lost territory to Ararat township.  
New Milford borough..... lost territory to New Milford township.  
New Milford township..... gained territory from New Milford borough.

Tioga County, Pennsylvania

Elkland borough ..... gained territory from Nelson township.  
Elkland township ..... disorganized; now in Nelson township.  
Nelson township ..... includes former Elkland township; lost territory to  
Elkland borough and Osceola township.  
Osceola township ..... gained territory from Nelson township.

Union County, Pennsylvania

Limestone township..... gained territory from Mifflinburg and New Berlin  
boroughs.  
Mifflinburg borough ..... lost territory to Limestone township.  
New Berlin borough ..... lost territory to Limestone township.

Venango County, Pennsylvania

Cooperstown borough ..... gained territory from Jackson township.  
Franklin city ..... gained territory from Sugarcreek borough; lost territory  
to Frenchcreek township.  
Frenchcreek township..... gained territory from Franklin city.  
Hasson Heights CDP..... lost territory.  
Jackson township..... lost territory to Cooperstown borough.  
Seneca CDP ..... lost territory.  
Sugarcreek borough ..... lost territory to Franklin city.

Warren County, Pennsylvania..... exchanged territory with Crawford County; gained  
territory from Chautauqua County, New York.

Columbus township ..... gained territory from Clymer town, Chautauqua County,  
New York.

---

Warren County, Pennsylvania—Con.

Farmington township .....	gained territory from Kiantone town, Chautauqua County, New York.
Pine Grove township .....	gained territory from Kiantone town, Chautauqua County, New York.
Southwest township.....	exchanged territory with Oil Creek township, Crawford County; lost territory to Triumph township.
Tidioute borough .....	gained territory from Triumph township.
Triumph township .....	gained territory from Southwest township; lost territory to Tidioute borough.

Washington County, Pennsylvania

Allenport borough.....	lost territory to Long Branch borough.
Cecil township.....	lost territory to Mount Pleasant township.
Cokeburg borough .....	gained territory from North Bethlehem township.
Cross Creek township.....	lost territory to Jefferson township.
Donegal township.....	gained territory from West Alexander borough.
East Washington borough .....	gained territory from Washington city.
Elco borough .....	lost territory to Long Branch borough.
Gastonville CDP .....	gained territory.
Jefferson township .....	gained territory from Cross Creek township.
Long Branch borough .....	gained territory from Allenport and Elco boroughs.
McGovern CDP.....	gained territory.
Monongahela city .....	gained territory from New Eagle borough.
Mount Pleasant township .....	gained territory from Cecil township.
New Eagle borough.....	lost territory to Monongahela city.
North Bethlehem township.....	exchanged territory with West Bethlehem township; lost territory to Cokeburg borough.
North Strabane township.....	lost territory to Peters township.
Nottingham township .....	lost territory to Peters township.
Peters township .....	gained territory from North Strabane and Nottingham townships.
Washington city .....	lost territory to East Washington borough.
West Alexander borough .....	lost territory to Donegal township.
West Bethlehem township.....	exchanged territory with North Bethlehem township.
Wolfdale CDP .....	gained and lost territory.

Wayne County, Pennsylvania

Berlin township.....	exchanged territory with Damascus township; gained territory from Honesdale borough; lost territory to Texas township.
Bethany borough .....	gained territory from Dyberry township.
Canaan township.....	gained territory from Clinton township and Waymart borough.
Cherry Ridge township.....	gained territory from Lake and Paupack townships; lost territory to Palmyra township.
Clinton township .....	lost territory to Canaan, Dyberry, and Prompton boroughs.
Damascus township.....	exchanged territory with Berlin township; gained territory from Manchester township.
Dreher township.....	exchanged territory with Lehigh township; lost territory to Sterling township.

Wayne County, Pennsylvania—Con.

Dyberry township .....	exchanged territory with Prompton borough; gained territory from Clinton township; lost territory to Bethany and Honesdale boroughs and Texas township.
Honesdale borough .....	gained territory from Dyberry and Texas township; lost territory to Berlin township.
Lake township .....	exchanged territory with South Canaan township; lost territory to Cherry Ridge and Salem townships.
Lebanon township.....	lost territory to Oregon township.
Lehigh township.....	exchanged territory with Dreher and Sterling townships.
Manchester township .....	lost territory to Damascus township.
Mount Pleasant township .....	gained territory from Preston township.
Oregon township .....	gained territory from Lebanon township.
Palmyra township .....	gained territory from Cherry Ridge and Texas townships.
Paupack township.....	lost territory to Cherry Ridge township.
Preston township.....	exchanged territory with Scott township; lost territory to Mount Pleasant township and Starrucca borough.
Prompton borough .....	exchanged territory with Dyberry township; gained territory from Clinton township.
Salem township.....	gained territory from Lake township.
Scott township.....	exchanged territory with Preston township; lost territory to Starrucca borough.
South Canaan township .....	exchanged territory with Lake township.
Starrucca borough.....	gained territory from Preston and Scott townships.
Sterling township.....	exchanged territory with Lehigh township; gained territory from Dreher township.
Texas township.....	gained territory from Berlin and Dyberry townships; lost territory to Honesdale borough and Palmyra township.
Waymart borough .....	lost territory to Canaan township.
Westmoreland County, Pennsylvania.....	lost territory to Fayette County.
Allegheny township .....	exchanged territory with Vandergrift borough.
Arnold city.....	lost territory to New Kensington city.
Bell township .....	gained territory from Salem township.
Calumet-Norvelt CDP.....	lost territory.
Cook township .....	gained territory from Donegal and Unity townships.
Crabtree CDP .....	new CDP.
Donegal borough.....	lost territory to Donegal township.
Donegal township.....	gained territory from Donegal borough; lost territory to Cook and Mount Pleasant townships.
East Huntingdon township.....	exchanged territory with Scottdale borough; lost territory to Upper Tyrone township, Fayette County.
Export borough.....	lost territory to Municipality of Murrysville borough.
Grapeville CDP.....	new CDP.
Harrison City CDP .....	new CDP.
Hempfield township.....	exchanged territory with Jeannette city; gained territory from Penn, South Greensburg, and Youngwood boroughs.
Herminie CDP.....	new CDP.
Irwin borough .....	lost territory to North Huntingdon township.
Jeannette city .....	exchanged territory with Hempfield township; gained territory from Penn township.
Latrobe city .....	changed legal description from borough to city.



---

Westmoreland County, Pennsylvania—Con.

Lawson Heights CDP ..... gained territory.  
Mount Pleasant borough ..... lost territory to Mount Pleasant township.  
Mount Pleasant township ..... gained territory from Donegal township and Mount Pleasant borough.  
Municipality of Murrysville borough ... gained territory from Export borough.  
New Kensington city ..... gained territory from Arnold city.  
North Huntingdon township ..... gained territory from Irwin borough; lost territory to Penn township.  
Penn borough..... lost territory to Hempfield township.  
Penn township..... gained territory from North Huntingdon and Salem townships and Trafford borough; lost territory to Jeannette city.  
Salem township..... lost territory to Bell and Penn townships.  
Scottdale borough..... exchanged territory with East Huntingdon township.  
Slickville CDP ..... new CDP.  
Smithton borough ..... exchanged territory with South Huntingdon township.  
South Greensburg borough ..... lost territory to Hempfield township.  
South Huntingdon township ..... exchanged territory with Smithton borough.  
Trafford borough ..... lost territory to Penn township.  
Unity township ..... lost territory to Cook township.  
Upper Burrell township..... gained territory from Washington township.  
Vandergrift borough..... exchanged territory with Allegheny township.  
Washington township ..... lost territory to Upper Burrell township.  
Youngwood borough ..... lost territory to Hempfield township.

Wyoming County, Pennsylvania ..... exchanged territory with Lackawanna County; lost territory to Luzerne County.  
Clinton township ..... gained territory from La Plume township, Lackawanna County.  
Eaton township..... exchanged territory with Northmoreland township.  
Factoryville borough ..... exchanged territory with La Plume township, Lackawanna County; lost territory to West Abington township, Lackawanna County.  
Lemon township..... exchanged territory with Nicholson township.  
Monroe township..... lost territory to Dallas and Franklin townships, Luzerne County.  
Nicholson township ..... exchanged territory with Lemon township.  
Northmoreland township ..... exchanged territory with Eaton township; lost territory to Franklin township, Luzerne County.

York County, Pennsylvania

Carroll township..... lost territory to Dillsburg borough.  
Chanceford township ..... gained territory from Windsor township.  
Codorus township..... lost territory to Manheim township.  
Conewago township ..... lost territory to East Manchester township.  
Cross Roads borough ..... gained territory from East Hopewell township.  
Dallastown borough..... gained territory from York township.  
Dillsburg borough ..... gained territory from Carroll township.  
Dover township ..... exchanged territory with Jackson township.  
East Hopewell township..... lost territory to Cross Roads borough.  
East Manchester township ..... gained territory from Conewago township; lost territory to Manchester borough.  
East Prospect borough ..... gained territory from Lower Windsor township.

---

York County, Pennsylvania—Con.

Emigsville CDP.....	lost territory.
Goldsboro borough.....	lost territory to Newberry township.
Grantley CDP .....	lost territory.
Hellam township .....	exchanged territory with Lower Windsor township; gained territory from Springettsbury township.
Hopewell township.....	exchanged territory with Stewartstown borough.
Jackson township.....	exchanged territory with Dover and Paradise townships; gained territory from West Manchester township.
Lewisberry borough.....	lost territory to Newberry township.
Lower Windsor township.....	exchanged territory with Hellam township and Yorkana borough; lost territory to East Prospect borough and Windsor township.
Manchester borough .....	gained territory from East Manchester township.
Manchester township .....	lost territory to York city.
Manheim township .....	gained territory from Codorus township.
Newberry township .....	gained territory from Goldsboro and Lewisberry boroughs.
Paradise township.....	exchanged territory with Jackson township.
Spring Garden township .....	lost territory to York city and York township.
Springettsbury township.....	lost territory to Hellam and York townships.
Stewartstown borough .....	exchanged territory with Hopewell township.
Susquehanna Trails CDP.....	gained territory.
Tyler Run-Queens Gate CDP.....	gained and lost territory.
Valley View CDP .....	lost territory.
Weigelstown CDP.....	gained territory.
West Manchester township.....	gained territory from York city; lost territory to Jackson township.
Windsor township .....	gained territory from Lower Windsor township; lost territory to Chanceford township.
Yoe borough .....	gained territory from York township.
York city .....	gained territory from Manchester and Spring Garden townships; lost territory to West Manchester township.
York township .....	gained territory from Springettsbury and Spring Garden townships; lost territory to Dallastown and Yoe boroughs.
Yorkana borough .....	exchanged territory with Lower Windsor township.

**Table 1. Population: Earliest Census to 2000; and Housing Units: 1950 to 2000**

[For information concerning historical counts, see "User Notes." For information on nonsampling error and definitions, see text]

State Urban and Rural	The State			Number of places of 2,500 or more	Urban			Rural			Percent of total	
	Total number	Change from preceding census			Number	Change from preceding census		Number	Change from preceding census		Urban	Rural
		Number	Percent			Number	Percent		Number	Percent		
<b>POPULATION</b>												
<b>Current urban definition:</b>												
2000 (Apr. 1) .....	12 281 054	398 212	3.4	535	9 464 101	338 077	3.7	2 816 953	61 334	2.2	77.1	22.9
1990 (Apr. 1) .....	r 11 882 842	(X)	(X)	527	9 126 024	(X)	(X)	2 755 619	(X)	(X)	76.8	23.2
<b>1950-90 urban definition:</b>												
1990 (Apr. 1) .....	r 11 882 842	18 122	0.2	527	8 188 295	-32 556	-0.4	3 693 348	50 304	1.4	68.9	31.1
1980 (Apr. 1) .....	11 864 720	63 954	0.5	483	8 220 851	-215 546	-2.6	3 643 044	285 532	8.5	69.3	30.7
1970 (Apr. 1) .....	11 800 766	481 400	4.3	449	8 436 397	334 346	4.1	3 357 512	140 197	4.4	71.5	28.5
1960 (Apr. 1) .....	11 319 366	821 354	7.8	442	8 102 051	699 015	9.4	3 217 315	122 339	4.0	71.6	28.4
1950 (Apr. 1) .....	10 498 012	(X)	(X)	383	7 403 036	(X)	(X)	3 094 976	(X)	(X)	70.5	29.5
<b>Pre-1950 urban definition:</b>												
1960 (Apr. 1) .....	11 319 366	821 354	7.8	412	7 419 910	434 501	6.2	3 899 456	386 853	11.0	65.6	34.4
1950 (Apr. 1) .....	10 498 012	597 832	6.0	378	6 985 409	398 532	6.1	3 512 603	199 300	6.0	66.5	33.5
1940 (Apr. 1) .....	9 900 180	268 830	2.8	355	6 586 877	53 366	0.8	3 313 303	215 464	7.0	66.5	33.5
1930 (Apr. 1) .....	9 631 350	911 333	10.5	354	6 533 511	861 058	15.2	3 097 839	50 275	1.6	67.8	32.2
1920 (Jan. 1) .....	8 720 017	1 054 906	13.8	319	5 672 453	1 041 784	22.5	3 047 564	13 122	0.4	65.1	34.9
1910 (Apr. 15) .....	7 665 111	1 362 996	21.6	263	4 630 669	1 182 059	34.3	3 034 442	180 937	6.3	60.4	39.6
1900 (June 1) .....	6 302 115	1 044 002	19.9	190	3 448 610	891 213	34.8	2 853 505	152 789	5.7	54.7	45.3
1890 (June 1) .....	5 258 113	975 222	22.8	142	2 557 397	774 019	43.4	2 700 716	201 203	8.0	48.6	51.4
1880 (June 1) .....	4 282 891	760 940	21.6	96	1 783 378	470 545	35.8	2 499 513	290 395	13.1	41.6	58.4
1870 (June 1) .....	3 521 951	615 736	21.2	75	1 312 833	418 127	46.7	2 209 118	197 609	9.8	37.3	62.7
1860 (June 1) .....	2 906 215	594 429	25.7	46	894 706	350 052	64.3	2 011 509	244 377	13.8	30.8	69.2
1850 (June 1) .....	2 311 786	587 753	34.1	35	544 654	236 677	76.8	1 767 132	351 076	24.8	23.6	76.4
1840 (June 1) .....	1 724 033	375 800	27.9	20	307 977	102 013	49.5	1 416 056	273 787	24.0	17.9	82.1
1830 (June 1) .....	1 348 233	298 775	28.5	14	205 964	69 499	50.9	1 142 269	229 276	25.1	15.3	84.7
1820 (Aug. 7) .....	1 049 458	239 367	29.5	11	136 465	32 680	31.5	912 993	206 687	29.3	13.0	87.0
1810 (Aug. 6) .....	810 091	207 726	34.5	7	103 785	35 431	51.8	706 306	172 295	32.3	12.8	87.2
1800 (Aug. 4) .....	602 365	167 992	38.7	5	68 354	24 258	55.0	534 011	143 734	36.8	11.3	88.7
1790 (Aug. 2) .....	434 373	(X)	(X)	3	44 096	(X)	(X)	390 277	(X)	(X)	10.2	89.8
<b>HOUSING UNITS</b>												
<b>Current urban definition:</b>												
2000 (Apr. 1) .....	5 249 750	311 524	6.3	(X)	4 012 828	247 678	6.6	1 236 922	63 932	5.5	76.4	23.6
1990 (Apr. 1) .....	r 4 938 226	(X)	(X)	(X)	3 765 150	(X)	(X)	1 172 990	(X)	(X)	76.2	23.8
<b>1950-90 urban definition:</b>												
1990 (Apr. 1) .....	r 4 938 226	341 483	7.4	(X)	3 407 287	200 746	6.3	1 530 853	140 963	10.1	69.0	31.0
1980 (Apr. 1) .....	4 596 743	669 537	17.0	(X)	3 206 541	382 847	13.6	1 389 890	288 827	26.2	69.8	30.2
1970 (Apr. 1) .....	3 927 206	345 329	9.6	(X)	2 823 694	252 025	9.8	1 101 063	90 855	9.0	71.9	28.1
1960 (Apr. 1) .....	3 581 877	545 383	18.0	(X)	2 571 669	425 701	19.8	1 010 208	119 682	13.4	71.8	28.2
1950 (Apr. 1) .....	3 036 494	(X)	(X)	(X)	2 145 968	(X)	(X)	890 526	(X)	(X)	70.7	29.3

**Table 2. Population and Housing Units: 1960 to 2000**

[For information concerning historical counts, see "User Notes." For information on nonsampling error and definitions, see text]

State County	Population					Housing units				
	2000	1990	1980	1970	1960	2000	1990	1980	1970	1960
<b>The State</b> .....	<b>12 281 054</b>	<b>11 882 842</b>	<b>11 864 720</b>	<b>11 800 766</b>	<b>11 319 366</b>	<b>5 249 750</b>	<b>4 938 226</b>	<b>4 596 743</b>	<b>3 927 206</b>	<b>3 581 877</b>
<b>COUNTY</b>										
Adams County .....	91 292	78 274	68 231	56 937	51 906	35 831	30 141	24 495	18 571	15 966
Allegheny County .....	1 281 666	1 336 449	1 450 195	1 605 133	1 628 587	583 646	580 738	571 003	533 554	503 006
Armstrong County .....	72 392	73 478	77 768	75 590	79 524	32 387	31 757	31 040	26 264	25 851
Beaver County .....	181 412	186 093	204 441	208 418	206 948	77 765	76 336	75 033	66 146	61 755
Bedford County .....	49 984	47 919	46 784	42 353	42 451	23 529	21 738	19 815	15 525	13 951
Berks County .....	373 638	336 523	312 509	296 382	275 414	150 222	134 482	119 937	101 027	91 895
Blair County .....	129 144	130 542	136 621	135 356	137 270	55 061	54 349	52 050	45 122	43 561
Bradford County .....	62 761	60 967	62 919	57 962	54 925	28 664	27 058	25 186	19 517	17 617
Bucks County .....	597 635	541 174	479 180	416 728	308 567	225 498	199 934	165 429	122 220	89 483
Butler County .....	174 083	152 013	147 912	127 941	114 639	69 868	59 061	53 024	40 299	35 263
Cambria County .....	152 598	163 062	183 263	186 785	203 283	65 796	67 388	67 135	58 701	60 772
Cameron County .....	5 974	5 913	6 674	7 096	7 586	4 592	4 399	4 430	3 491	2 704
Carbon County .....	58 802	56 846	53 285	50 573	52 889	30 492	27 380	23 190	19 199	17 794
Centre County .....	135 758	124 812	112 760	99 267	78 580	53 161	46 195	39 564	29 800	22 022
Chester County .....	433 501	376 396	316 660	277 746	210 608	163 773	139 597	110 183	80 473	58 974
Clarion County .....	41 765	41 699	43 362	38 414	37 408	19 426	18 022	17 200	13 260	12 319
Clearfield County .....	83 382	78 097	83 578	74 619	81 534	37 855	34 300	33 209	26 496	26 111
Clinton County .....	37 914	37 182	38 971	37 721	37 619	18 166	16 478	16 049	13 190	12 000
Columbia County .....	64 151	63 202	61 967	55 114	53 489	27 733	25 598	23 889	19 136	17 936
Crawford County .....	90 366	86 170	88 869	81 342	77 956	42 416	40 463	39 394	30 850	28 103
Cumberland County .....	213 674	195 257	179 625	158 177	124 816	86 951	77 108	66 012	49 656	39 088
Dauphin County .....	251 798	237 813	232 317	223 713	220 255	111 133	102 684	95 728	78 971	72 281
Delaware County .....	550 864	547 651	555 029	603 456	553 154	216 978	211 024	201 479	185 366	162 030
Elk County .....	35 112	34 878	38 338	37 770	37 328	18 115	17 249	16 347	13 708	11 945
Erie County .....	280 843	275 572	279 780	263 654	250 682	114 322	108 585	103 738	83 898	78 926
Fayette County .....	148 644	145 351	159 417	154 667	169 340	66 490	61 406	61 047	52 523	53 739
Forest County .....	4 946	4 802	5 072	4 926	4 485	8 701	8 445	8 638	6 201	4 618
Franklin County .....	129 313	121 082	113 629	100 833	88 172	53 803	48 629	42 624	33 310	28 073
Fulton County .....	14 261	13 837	12 842	10 776	10 597	6 790	6 184	5 301	3 911	3 281
Greene County .....	40 672	39 550	40 476	36 090	39 424	16 678	15 982	15 057	12 546	12 842
Huntingdon County .....	45 586	44 164	42 253	39 108	39 457	21 058	19 286	16 901	13 985	13 712
Indiana County .....	89 605	89 994	92 281	79 451	75 366	37 150	34 770	32 460	24 539	22 953
Jefferson County .....	45 932	46 083	48 303	43 695	46 792	22 104	21 242	20 661	16 291	15 939
Juniata County .....	22 821	20 625	19 188	16 712	15 874	10 031	8 505	7 786	5 825	5 216
Lackawanna County .....	213 295	219 097	227 908	234 504	234 531	95 362	91 738	89 572	79 291	74 721
Lancaster County .....	470 658	422 822	362 346	320 079	278 359	179 990	156 462	129 368	100 771	84 104
Lawrence County .....	94 643	96 244	107 150	107 374	112 965	39 635	38 844	39 586	34 615	34 607
Lebanon County .....	120 327	113 746	108 582	99 665	90 853	49 320	44 634	40 090	32 264	28 445
Lehigh County .....	312 090	291 130	272 349	255 304	227 536	128 910	118 335	106 005	85 809	72 614
Luzerne County .....	319 250	328 149	343 079	341 956	346 972	144 686	138 724	136 201	116 843	113 505
Lycoming County .....	120 044	118 710	118 416	113 296	109 367	52 464	49 580	47 534	38 763	36 586
McKean County .....	45 936	47 131	50 635	51 915	54 517	21 644	21 454	21 566	18 961	18 652
Mercer County .....	120 293	121 003	128 299	127 225	127 519	49 859	48 689	47 660	40 300	39 078
Mifflin County .....	46 486	46 197	46 908	45 268	44 348	20 745	19 641	18 566	15 806	14 532
Monroe County .....	138 687	95 709	69 409	45 422	39 567	67 581	54 823	37 222	21 047	19 150
Montgomery County .....	750 097	678 193	643 371	624 080	516 682	297 434	265 897	232 570	193 679	153 085
Montour County .....	18 236	17 735	16 675	16 508	16 730	7 627	6 885	5 978	4 676	4 419
Northampton County .....	267 066	247 105	225 418	214 545	201 412	106 710	95 345	84 265	70 548	64 028
Northumberland County .....	94 556	96 771	100 381	99 190	104 138	43 164	41 900	40 888	36 245	34 926
Perry County .....	43 602	41 172	35 718	28 615	26 582	18 941	17 063	14 784	9 313	8 454
Philadelphia County .....	1 517 550	1 585 577	1 688 210	1 949 996	2 002 512	661 958	674 899	685 629	674 223	649 033
Pike County .....	46 302	27 966	18 271	11 818	9 158	34 681	30 852	17 727	10 139	9 612
Potter County .....	18 080	16 717	17 726	16 395	16 483	12 159	11 334	10 859	7 911	6 829
Schuylkill County .....	150 336	152 585	160 630	160 089	173 027	67 806	66 457	64 825	57 880	58 039
Snyder County .....	37 546	36 680	33 584	29 269	25 922	14 890	13 629	11 683	8 819	7 528
Somerset County .....	80 023	78 218	81 243	76 037	77 450	37 163	35 713	33 409	26 055	24 640
Sullivan County .....	6 556	6 104	6 349	5 961	6 251	6 017	5 458	4 857	3 538	3 055
Susquehanna County .....	42 238	40 380	37 876	34 344	33 137	21 829	20 308	17 202	13 196	11 429
Tioga County .....	41 373	41 126	40 973	39 691	36 614	19 893	18 202	16 997	13 357	11 535
Union County .....	41 624	36 176	32 870	28 603	25 646	14 684	12 886	11 195	8 712	7 131
Venango County .....	57 565	59 381	64 444	62 353	65 295	26 904	26 961	26 650	21 457	21 521
Warren County .....	43 863	45 049	47 449	47 682	45 582	23 058	22 235	21 896	18 423	16 298
Washington County .....	202 897	204 584	217 074	210 876	217 271	87 267	84 113	81 098	69 153	67 447
Wayne County .....	47 722	39 944	35 237	29 581	28 237	30 593	28 480	19 598	12 580	12 011
Westmoreland County .....	369 993	370 321	392 184	376 935	352 629	161 058	153 554	148 002	120 952	108 630
Wyoming County .....	28 080	28 076	26 433	19 082	16 813	12 713	11 857	10 666	7 801	6 859
York County .....	381 751	339 574	313 024	272 603	238 336	156 720	134 761	117 561	90 508	77 648

**Table 3. Population, Housing Units, Land Area, and Density: 2000; and Percent Change: 1970 to 2000**

[For information concerning historical counts, see "User Notes." Density computed using land area. For information on nonsampling error and definitions, see text]

State County				Average per square mile		Percent change					
	Population	Housing units	Land area in square miles	Population	Housing units	Population			Housing units		
						1990 to 2000	1980 to 1990	1970 to 1980	1990 to 2000	1980 to 1990	1970 to 1980
<b>The State</b>	<b>12 281 054</b>	<b>5 249 750</b>	<b>44 816.61</b>	<b>274.0</b>	<b>117.1</b>	<b>3.4</b>	<b>0.2</b>	<b>0.5</b>	<b>6.3</b>	<b>7.4</b>	<b>17.0</b>
<b>COUNTY</b>											
Adams County	91 292	35 831	520.01	175.6	68.9	16.6	14.7	19.8	18.9	23.0	31.9
Allegheny County	1 281 666	583 646	730.17	1755.3	799.3	-4.1	-7.8	-9.7	0.5	1.7	7.0
Armstrong County	72 392	32 387	653.93	110.7	49.5	-1.5	-5.5	2.9	2.0	2.3	18.2
Beaver County	181 412	77 765	434.21	417.8	179.1	-2.5	-9.0	-1.9	1.9	1.7	13.4
Bedford County	49 984	23 529	1 014.51	49.3	23.2	4.3	2.4	10.5	8.2	9.7	27.6
Berks County	373 638	150 222	858.88	435.0	174.9	11.0	7.7	5.4	11.7	12.1	18.7
Blair County	129 144	55 061	525.80	245.6	104.7	-1.1	-4.4	0.9	1.3	4.4	15.4
Bradford County	62 761	28 664	1 150.67	54.5	24.9	2.9	-3.1	8.6	5.9	7.4	29.0
Bucks County	597 635	225 498	607.38	984.0	371.3	10.4	12.9	15.0	12.8	20.9	35.4
Butler County	174 083	69 868	788.53	220.8	88.6	14.5	2.8	15.6	18.3	11.4	31.6
Cambria County	152 598	65 796	688.02	221.8	95.6	-6.4	-11.0	-1.9	-2.4	0.4	14.4
Cameron County	5 974	4 592	397.16	15.0	11.6	1.0	-11.4	-5.9	4.4	-0.7	26.9
Carbon County	58 802	30 492	381.04	154.3	80.0	3.4	6.7	5.4	11.4	18.1	20.8
Centre County	135 758	53 161	1 107.53	122.6	48.0	8.8	10.7	13.6	10.1	16.8	32.8
Chester County	433 501	163 773	755.97	573.4	216.6	15.2	18.9	14.0	17.3	26.7	36.9
Clarion County	41 765	19 426	602.44	69.3	32.2	0.2	-3.8	12.9	7.8	4.8	29.7
Clearfield County	83 382	37 855	1 147.32	72.7	33.0	6.8	-6.6	12.0	10.4	3.3	25.3
Clinton County	37 914	18 166	890.87	42.6	20.4	2.0	-4.6	3.3	10.2	2.7	21.7
Columbia County	64 151	27 733	485.55	132.1	57.1	1.5	2.0	12.4	8.3	7.2	24.8
Crawford County	90 366	42 416	1 012.72	89.2	41.9	4.9	-3.0	9.3	4.8	2.7	27.7
Cumberland County	213 674	86 951	550.17	388.4	158.0	9.4	8.7	13.6	12.8	16.8	32.9
Dauphin County	251 798	111 133	525.29	479.4	211.6	5.9	2.4	3.8	8.2	7.3	21.2
Delaware County	550 864	216 978	184.21	2 990.4	1 177.9	0.6	-1.3	-8.0	2.8	4.7	8.7
Elk County	35 112	18 115	828.65	42.4	21.9	0.7	-9.0	1.5	5.0	5.5	19.3
Erie County	280 843	114 322	801.95	350.2	142.6	1.9	-1.5	6.1	5.3	4.7	23.6
Fayette County	148 644	66 490	790.14	188.1	84.1	2.3	-8.8	3.1	8.3	0.6	16.2
Forest County	4 946	8 701	428.12	11.6	20.3	3.0	-5.3	3.0	3.0	-2.2	39.3
Franklin County	129 313	53 803	771.92	167.5	69.7	6.8	6.6	12.7	10.6	14.1	28.0
Fulton County	14 261	6 790	437.57	32.6	15.5	3.1	7.7	19.2	9.8	16.7	35.5
Greene County	40 672	16 678	575.86	70.6	29.0	2.8	-2.3	12.2	4.4	6.1	20.0
Huntingdon County	45 586	21 058	874.05	52.2	24.1	3.2	4.5	8.0	9.2	14.1	20.9
Indiana County	89 605	37 250	829.27	108.1	44.9	-0.4	-2.5	16.1	7.1	7.1	32.3
Jefferson County	45 932	22 104	655.48	70.1	33.7	-0.3	-4.6	10.5	4.1	2.8	26.8
Juniata County	22 821	10 031	391.59	58.3	25.6	10.6	7.5	14.8	17.9	9.2	33.7
Lackawanna County	213 295	95 362	458.63	465.1	207.9	-2.6	-3.9	-2.8	4.0	2.4	13.0
Lancaster County	470 658	179 990	949.06	495.9	189.7	11.3	16.7	13.2	15.0	20.9	28.4
Lawrence County	94 643	39 635	360.46	262.6	110.0	-1.7	-10.2	-0.2	2.0	-1.9	14.4
Lebanon County	120 327	49 320	361.86	332.5	136.3	5.8	4.8	8.9	10.5	11.3	24.3
Lehigh County	312 090	128 910	346.66	900.3	371.9	7.2	6.9	6.7	8.9	11.6	23.5
Luzerne County	319 250	144 686	890.81	358.4	162.4	-2.7	-4.4	0.3	4.3	1.9	16.6
Lycoming County	120 044	52 464	1 234.85	97.2	42.5	1.1	0.2	4.5	5.8	4.3	22.6
McKean County	45 936	21 644	981.57	46.8	22.1	-2.5	-6.9	-2.5	0.9	-0.5	13.7
Mercer County	120 293	49 859	671.82	179.1	74.2	-0.6	-5.7	0.8	2.4	2.2	18.3
Mifflin County	46 486	20 745	411.86	112.9	50.4	0.6	-1.5	3.6	5.6	5.8	17.5
Monroe County	138 687	67 581	608.50	227.9	111.1	44.9	37.9	52.8	23.3	47.3	76.9
Montgomery County	750 097	297 434	483.12	1 552.6	615.7	10.6	5.4	3.1	11.9	14.3	20.1
Montour County	18 236	7 627	130.75	139.5	58.3	2.8	6.4	1.0	10.8	15.2	27.8
Northampton County	267 066	106 710	373.80	714.5	285.5	8.1	9.6	5.1	11.9	13.1	19.4
Northumberland County	94 556	43 164	459.91	205.6	93.9	-2.3	-3.6	1.2	3.0	2.5	12.8
Perry County	43 602	18 941	553.52	78.8	34.2	5.9	15.3	24.8	11.0	15.4	58.7
Philadelphia County	1 517 550	661 958	135.09	11 233.6	4 900.1	-4.3	-6.1	-13.4	-1.9	-1.6	1.7
Pike County	46 302	34 681	546.81	84.7	63.4	65.6	53.1	54.6	12.4	74.0	74.8
Potter County	18 080	12 159	1 081.17	16.7	11.2	8.2	-5.7	8.1	7.3	4.4	37.3
Schuylkill County	150 336	67 806	778.36	193.1	87.1	-1.5	-5.0	0.3	2.0	2.5	12.0
Snyder County	37 546	14 890	331.20	113.4	45.0	2.4	9.2	14.7	9.3	16.7	32.5
Somerset County	80 023	37 163	1 074.66	74.5	34.6	2.3	-3.7	6.8	4.1	6.9	28.2
Sullivan County	6 556	6 017	449.94	14.6	13.4	7.4	-3.9	6.5	10.2	12.4	37.3
Susquehanna County	42 238	21 829	822.86	51.3	26.5	4.6	6.6	10.3	7.5	18.1	30.4
Tioga County	41 373	19 893	1 133.73	36.5	17.5	0.6	0.4	3.2	9.3	7.1	27.3
Union County	41 624	14 684	316.73	131.4	46.4	15.1	10.1	14.9	14.0	15.1	28.5
Venango County	57 565	26 904	675.04	85.3	39.9	-3.1	-7.9	3.4	-0.2	1.2	24.2
Warren County	43 863	23 058	883.45	49.6	26.1	-2.6	-5.1	-0.5	3.7	1.5	18.9
Washington County	202 897	87 267	857.09	236.7	101.8	-0.8	-5.8	2.9	3.7	3.7	17.3
Wayne County	47 722	30 593	729.22	65.4	42.0	19.5	13.4	19.1	7.4	45.3	55.8
Westmoreland County	369 993	161 058	1 025.48	360.8	157.1	-0.1	-5.6	4.0	4.9	3.8	22.4
Wyoming County	28 080	12 713	397.20	70.7	32.0	-	6.2	38.5	7.2	11.2	36.7
York County	381 751	156 720	904.45	422.1	173.3	12.4	8.5	14.8	16.3	14.6	29.9

**Table 4. Population by Urban and Rural: 2000; and Population by Urban: 1990**

[For information concerning historical counts, see "User Notes." For information on nonsampling error and definitions, see text]

State County	2000									1990		
	Total population	Urban			Rural			Percent of total population		Total population	Urban	
		Total	In urbanized area	In urban cluster	Total	In place	Not in place	Urban	Rural		Current urban definition	1950-90 urban definition
<b>The State</b> .....	<b>12 281 054</b>	<b>9 464 101</b>	<b>8 210 985</b>	<b>1 253 116</b>	<b>2 816 953</b>	<b>365 932</b>	<b>2 451 021</b>	<b>77.1</b>	<b>22.9</b>	<b>11 882 842</b>	<b>9 126 024</b>	<b>8 188 295</b>
<b>COUNTY</b>												
Adams County .....	91 292	36 177	—	36 177	55 115	11 390	43 725	39.6	60.4	78 274	27 661	12 768
Allegheny County .....	1 281 666	1 247 095	1 247 095	—	34 571	8 689	25 882	97.3	2.7	1 336 449	1 296 617	1 281 492
Armstrong County .....	72 392	26 725	1 986	24 739	45 667	5 166	40 501	36.9	63.1	73 478	29 882	11 037
Beaver County .....	181 412	133 120	129 881	3 239	48 292	10 636	37 656	73.4	26.6	186 093	138 860	139 583
Bedford County .....	49 984	7 871	—	7 871	42 113	3 709	38 404	15.7	84.3	47 919	7 356	3 137
Berks County .....	373 638	272 203	251 202	21 001	101 435	1 867	99 568	72.9	27.1	336 523	246 689	208 662
Blair County .....	129 144	95 559	82 520	13 039	33 585	3 084	30 501	74.0	26.0	130 542	97 614	84 909
Bradford County .....	62 761	17 499	—	17 499	45 262	5 498	39 764	27.9	72.1	60 967	17 473	12 501
Bucks County .....	597 635	537 817	531 910	5 907	59 818	2 146	57 672	90.0	10.0	541 174	467 925	440 427
Butler County .....	174 083	92 707	33 466	59 241	81 376	7 288	74 088	53.3	46.7	152 013	71 796	49 464
Cambria County .....	152 598	103 188	69 184	34 004	49 410	9 069	40 341	67.6	32.4	163 062	116 935	84 269
Cameron County .....	5 974	3 397	—	3 397	2 577	103	2 474	56.9	43.1	5 913	3 059	2 513
Carbon County .....	58 802	29 212	18 196	11 016	29 590	8 607	20 983	49.7	50.3	56 846	35 123	29 713
Centre County .....	135 758	87 322	71 301	16 021	48 436	14 457	33 979	64.3	35.7	124 812	75 530	70 645
Chester County .....	433 501	350 945	337 454	13 491	82 556	2 490	80 066	81.0	19.0	376 396	287 036	229 779
Clarion County .....	41 765	9 001	—	9 001	32 764	7 122	25 642	21.6	78.4	41 699	9 648	6 457
Clearfield County .....	83 382	38 298	—	38 298	45 084	5 362	39 722	45.9	54.1	78 097	30 537	17 843
Clinton County .....	37 914	18 760	—	18 760	19 154	3 615	15 539	49.5	50.5	37 182	17 232	9 230
Columbia County .....	64 151	35 716	—	35 716	28 435	4 493	23 942	55.7	44.3	63 202	35 753	23 418
Crawford County .....	90 366	31 079	—	31 079	59 287	13 456	45 831	34.4	65.6	86 170	27 675	20 752
Cumberland County .....	213 674	160 727	113 072	47 655	52 947	2 535	50 412	75.2	24.8	195 257	149 483	124 283
Dauphin County .....	251 798	214 900	204 643	10 257	36 898	4 890	32 008	85.3	14.7	237 813	197 631	178 590
Delaware County .....	550 864	544 895	544 895	—	5 969	—	5 969	98.9	1.1	547 651	539 321	536 895
Elk County .....	35 112	18 415	—	18 415	16 697	3 889	12 808	52.4	47.6	34 878	19 572	13 654
Erie County .....	280 843	226 173	194 804	31 369	54 670	4 076	50 594	80.5	19.5	275 572	220 793	206 172
Fayette County .....	148 644	79 450	66 539	12 911	69 194	6 850	62 344	53.4	46.6	145 351	81 257	42 385
Forest County .....	4 946	—	—	—	4 946	615	4 331	—	100.0	4 802	—	—
Franklin County .....	129 313	68 079	1 518	66 561	61 234	2 319	58 915	52.6	47.4	121 082	61 718	35 073
Fulton County .....	14 261	—	—	—	14 261	1 093	13 168	—	100.0	13 837	—	—
Greene County .....	40 672	12 939	—	12 939	27 733	1 563	26 170	31.8	68.2	39 550	10 904	4 270
Huntingdon County .....	45 586	14 027	—	14 027	31 559	4 616	26 943	30.8	69.2	44 164	14 120	9 721
Indiana County .....	89 605	34 062	—	34 062	55 543	8 327	47 216	38.0	62.0	89 994	34 224	18 769
Jefferson County .....	45 932	15 542	—	15 542	30 390	5 229	25 161	33.8	66.2	46 083	18 590	13 784
Juniata County .....	22 821	3 437	—	3 437	19 384	2 400	16 984	15.1	84.9	20 625	3 106	—
Lackawanna County .....	213 295	176 092	176 092	—	37 203	8 728	28 475	82.6	17.4	219 097	184 668	182 134
Lancaster County .....	470 658	354 467	323 033	31 434	116 191	3 099	113 092	75.3	24.7	422 822	301 959	243 167
Lawrence County .....	94 643	55 960	10 219	45 741	38 683	4 203	34 480	59.1	40.9	96 246	59 887	44 137
Lebanon County .....	120 327	83 087	79 788	3 299	37 240	5 273	31 967	69.1	30.9	113 744	76 152	48 060
Lehigh County .....	312 090	282 237	282 237	—	29 853	2	29 851	90.4	9.6	291 130	256 855	237 122
Luzerne County .....	319 250	254 368	250 825	3 543	64 882	26 846	38 036	79.7	20.3	328 149	266 224	238 866
Lycoming County .....	120 044	76 911	58 693	18 218	43 133	493	42 640	64.1	35.9	118 710	75 092	64 480
McKean County .....	45 936	16 801	—	16 801	29 135	6 573	22 562	36.6	63.4	47 131	17 518	14 215
Mercer County .....	120 293	62 469	39 888	22 581	57 824	9 550	48 274	51.9	48.1	121 003	65 042	61 561
Mifflin County .....	46 486	20 493	—	20 493	25 993	2 006	23 987	44.1	55.9	46 197	21 580	9 341
Monroe County .....	138 687	71 719	—	71 719	66 968	2 976	63 992	51.7	48.3	95 709	31 475	18 861
Montgomery County .....	750 097	724 321	724 321	—	25 776	784	24 992	96.6	3.4	678 193	641 952	611 726
Montour County .....	18 236	8 324	—	8 324	9 912	359	9 553	45.6	54.4	17 735	8 511	7 968
Northampton County .....	267 066	226 155	226 122	33	40 911	1 175	39 736	84.7	15.3	247 105	206 924	173 103
Northumberland County .....	94 556	59 174	—	59 174	35 382	6 703	28 679	62.6	37.4	96 771	64 973	47 424
Perry County .....	43 602	5 998	3 065	2 933	37 604	4 710	32 894	13.8	86.2	41 172	6 083	2 425
Philadelphia County .....	1 517 550	1 517 550	1 517 550	—	—	—	—	100.0	0.0	1 585 577	1 585 577	1 585 577
Pike County .....	46 302	5 087	—	5 087	41 215	1 104	40 111	11.0	89.0	27 966	3 139	—
Potter County .....	18 080	—	—	—	18 080	6 691	11 389	—	100.0	16 717	—	2 854
Schuylkill County .....	150 336	95 056	3 414	91 642	55 280	16 511	38 769	63.2	36.8	152 585	99 697	63 493
Snyder County .....	37 546	10 835	—	10 835	26 711	7 483	19 228	28.9	71.1	36 680	10 665	5 384
Somerset County .....	80 023	20 187	6 929	13 258	59 836	14 583	45 253	25.2	74.8	78 218	21 846	15 241
Sullivan County .....	6 556	—	—	—	6 556	1 253	5 303	—	100.0	6 104	—	—
Susquehanna County .....	42 238	7 799	5 128	2 671	34 439	3 395	31 044	18.5	81.5	40 380	7 587	—
Tioga County .....	41 373	6 497	—	6 497	34 876	7 743	27 133	15.7	84.3	41 126	7 668	6 968
Union County .....	41 624	23 264	—	23 264	18 360	1 098	17 262	55.9	44.1	36 176	18 829	9 265
Venango County .....	57 565	26 378	—	26 378	31 187	7 248	23 939	45.8	54.2	59 381	27 445	23 537
Warren County .....	43 863	19 759	—	19 759	24 104	2 866	21 238	45.0	55.0	45 049	19 788	11 122
Washington County .....	202 897	128 462	122 235	6 227	74 435	12 748	61 687	63.3	36.7	204 584	135 252	118 860
Wayne County .....	47 722	7 727	1 593	6 134	39 995	3 548	36 447	16.2	83.8	39 944	8 003	4 972
Westmoreland County .....	369 993	274 045	257 007	17 038	95 948	11 415	84 533	74.1	25.9	370 321	266 117	231 396
Wyoming County .....	28 080	4 227	1 185	3 042	23 853	1 568	22 285	15.1	84.9	28 076	5 369	—
York County .....	381 751	272 315	221 995	50 320	109 436	6 549	102 887	71.3	28.7	339 574	227 947	182 841

**Table 5. Population and Housing Units: 1980 to 2000; and Area Measurements and Density: 2000**

[For information concerning historical counts, see "User Notes." Density computed using land area. For information on nonsampling error and definitions, see text]

State County County Subdivision Place	Population			Housing units			2000 area measurements in square miles		2000 average per square mile	
	2000	1990	1980	2000	1990	1980	Total area	Land area	Population	Housing units
<b>The State</b> .....	<b>12 281 054</b>	<b>11 882 842</b>	<b>11 864 720</b>	<b>5 249 750</b>	<b>4 938 226</b>	<b>4 596 743</b>	<b>46 055.24</b>	<b>44 816.61</b>	<b>274.0</b>	<b>117.1</b>
Adams County .....	91 292	78 274	68 231	35 831	30 141	24 495	521.52	520.01	175.6	68.9
Abbottstown borough .....	905	539	558	346	230	215	0.57	0.57	1 592.2	608.7
Arendtsville borough .....	848	693	600	340	305	233	0.69	0.69	1 221.0	489.5
Bendersville borough .....	576	560	533	222	221	219	0.41	0.41	1 391.9	536.5
Berwick township .....	1 818	1 831	1 562	715	688	519	7.72	7.72	235.6	92.7
Biglerville borough .....	1 101	993	991	460	420	432	0.64	0.64	1 725.3	720.8
Bonneauville borough .....	1 378	1 282	920	514	447	320	0.99	0.99	1 387.8	517.6
Butler township † .....	2 678	2 514	2 166	1 024	918	755	24.01	24.01	111.5	42.6
Carroll Valley borough † .....	3 291	1 457	817	1 261	642	417	5.46	5.39	610.4	233.9
Conewago township .....	5 709	4 532	3 405	2 189	1 657	1 085	10.50	10.47	545.4	209.1
Midway CDP .....	2 323	2 254	1 599	923	882	548	0.68	0.68	3 421.6	1 359.5
Cumberland township † .....	5 718	5 431	4 637	2 365	2 034	1 652	33.52	33.45	171.0	70.7
East Berlin borough .....	1 365	1 175	1 054	588	487	430	0.70	0.70	1 962.1	845.2
Fairfield borough † .....	486	524	591	245	226	234	0.69	0.69	708.2	357.0
Franklin township † .....	4 590	4 086	3 692	1 824	1 790	1 542	68.78	68.42	67.1	26.7
Cashtown-McKnightstown CDP † .....	753	(X)	(X)	300	(X)	(X)	2.38	2.38	315.9	125.9
Freedom township .....	844	692	650	376	276	251	13.92	13.90	60.7	27.0
Germany township † .....	2 269	1 949	1 652	788	681	527	10.92	10.92	207.8	72.2
Gettysburg borough .....	7 490	7 025	7 194	2 759	2 812	2 633	1.65	1.64	4 562.3	1 680.6
Hamilton township .....	2 044	1 760	1 692	764	632	546	13.71	13.71	149.1	55.7
Hamiltonban township † .....	2 216	1 906	1 835	898	772	668	39.25	39.18	56.6	22.9
Orrtanna CDP (part) † .....	148	(X)	(X)	64	(X)	(X)	0.14	0.14	1 023.9	442.8
Highland township † .....	825	821	717	330	304	260	12.14	12.14	68.0	27.2
Orrtanna CDP (part) † .....	21	(X)	(X)	7	(X)	(X)	0.04	0.04	541.3	180.4
Huntington township † .....	2 233	1 989	1 557	881	727	538	25.14	25.13	88.9	35.1
Latimore township † .....	2 528	2 209	1 369	973	792	485	21.44	21.22	119.1	45.9
Lake Meade CDP (part) † .....	385	(X)	(X)	161	(X)	(X)	0.46	0.27	1 430.8	598.3
Liberty township † .....	1 063	938	823	433	338	267	16.18	16.17	65.7	26.8
Littlestown borough .....	3 947	2 974	2 870	1 692	1 265	1 211	1.57	1.57	2 517.0	1 079.0
McSherrystown borough .....	2 691	2 769	2 764	1 231	1 136	981	0.52	0.52	5 138.7	2 350.7
Menallen township .....	2 974	2 700	2 354	1 229	1 195	883	42.82	42.77	69.5	28.7
Bendersville Station-Aspers CDP † .....	324	(X)	(X)	113	(X)	(X)	0.52	0.50	643.3	224.4
Mount Joy township † .....	3 232	2 848	2 564	1 267	1 039	869	26.12	25.90	124.8	48.9
Lake Heritage CDP (part) † .....	611	(X)	(X)	287	(X)	(X)	0.55	0.36	1 716.5	806.3
Mount Pleasant township † .....	4 420	4 076	3 473	1 681	1 463	1 157	30.70	30.63	144.3	54.9
Lake Heritage CDP (part) † .....	330	(X)	(X)	140	(X)	(X)	0.24	0.21	1 583.5	671.8
New Oxford borough .....	1 696	1 617	1 921	725	662	639	0.63	0.63	2 700.7	1 154.5
Oxford township † .....	4 876	3 437	2 302	1 753	1 144	683	9.75	9.74	500.7	180.0
Reading township .....	5 106	3 828	2 660	1 982	1 495	1 010	26.79	26.56	192.3	74.6
Hampton CDP † .....	633	(X)	(X)	238	(X)	(X)	0.63	0.63	1 010.2	379.8
Lake Meade CDP (part) † .....	1 447	(X)	(X)	599	(X)	(X)	0.98	0.75	1 933.2	800.3
Strabon township .....	4 539	4 565	4 240	1 816	1 727	1 446	34.44	34.40	131.9	52.8
Lake Heritage CDP (part) † .....	195	(X)	(X)	81	(X)	(X)	0.12	0.09	2 061.9	856.5
Tyrone township .....	2 273	1 829	1 534	835	617	525	21.48	21.47	105.9	38.9
Union township † .....	2 989	2 178	1 978	1 112	780	663	17.49	17.46	171.2	63.7
York Springs borough † .....	574	547	556	213	219	200	0.20	0.20	2 836.0	1 052.4
<b>Allegheny County</b> .....	<b>1 281 666</b>	<b>1 336 449</b>	<b>1 450 195</b>	<b>583 646</b>	<b>580 738</b>	<b>571 003</b>	<b>744.71</b>	<b>730.17</b>	<b>1 755.3</b>	<b>799.3</b>
Aleppo township .....	1 039	1 246	1 134	509	515	467	1.81	1.81	573.5	281.0
Aspinwall borough .....	2 960	2 880	3 284	1 584	1 532	1 530	0.37	0.33	8 904.9	4 765.3
Avalon borough † .....	5 294	5 784	6 240	2 845	2 869	2 838	0.69	0.63	8 409.2	4 519.1
Baldwin borough .....	19 999	21 923	24 714	8 883	8 917	8 644	5.92	5.77	3 465.5	1 539.3
Baldwin township .....	2 244	2 479	2 680	880	923	916	0.54	0.54	4 148.9	1 627.0
Bell Acres borough .....	1 382	1 436	1 307	540	543	459	5.21	5.21	265.3	103.6
Bellevue borough † .....	8 770	9 126	10 128	4 770	4 779	4 965	1.10	1.00	8 768.1	4 769.0
Ben Avon borough † .....	1 917	2 096	2 314	825	850	863	0.47	0.40	4 805.1	2 067.9
Ben Avon Heights borough .....	392	373	398	144	150	143	0.17	0.17	2 328.8	855.5
Bethel Park borough .....	33 556	33 823	34 755	13 871	12 997	11 994	11.69	11.69	2 869.8	1 186.3
Blawnox borough .....	1 550	1 626	1 653	931	913	737	0.43	0.32	4 771.6	2 866.0
Brackenridge borough .....	3 543	3 784	4 297	1 700	1 756	1 820	0.55	0.51	6 924.2	3 322.4
Braddock borough .....	2 912	4 682	5 634	1 624	2 641	2 816	0.65	0.56	5 159.9	2 877.6
Braddock Hills borough .....	1 998	2 026	2 556	1 077	1 071	1 138	0.97	0.97	2 060.4	1 110.6
Bradfordwoods borough † .....	1 149	1 329	1 264	478	476	419	0.90	0.90	1 283.2	533.8
Brentwood borough .....	10 466	10 823	11 859	4 895	4 775	4 843	1.45	1.45	7 237.2	3 384.9
Bridgeville borough .....	5 341	5 445	6 154	2 656	2 617	2 605	1.08	1.08	4 938.5	2 455.9
Carnegie borough † .....	8 389	9 278	10 099	4 249	4 478	4 448	1.65	1.65	5 076.7	2 571.3
Castle Shannon borough .....	8 556	9 135	10 164	4 037	4 066	3 972	1.63	1.63	5 259.8	2 481.8
Chalfant borough .....	870	959	1 119	449	450	466	0.16	0.16	5 498.6	2 837.8
Cheswick borough .....	1 899	1 971	2 336	887	867	893	0.57	0.48	3 962.5	1 850.8
Churchill borough .....	3 566	3 883	4 285	1 567	1 567	1 472	2.20	2.20	1 624.3	713.8
Clairton city .....	8 491	9 656	12 188	4 350	4 676	5 074	3.01	2.76	3 072.3	1 573.9
Collier township † .....	5 265	4 841	5 063	2 358	1 785	1 533	14.23	14.19	371.0	166.2
Coraopolis borough .....	6 131	6 747	7 308	3 119	3 263	3 322	1.48	1.34	4 582.3	2 331.1
Crafton borough .....	6 706	7 188	7 623	3 344	3 384	3 202	1.13	1.13	5 916.0	2 950.1
Crescent township † .....	2 314	2 490	2 862	920	972	968	2.32	2.07	1 115.8	443.6
Dormont borough † .....	9 305	9 772	11 275	4 287	4 321	4 578	0.74	0.74	12 563.3	5 788.2
Dravosburg borough .....	2 015	2 377	2 511	1 021	1 114	1 080	1.13	1.02	1 981.8	1 004.2
Duquesne city .....	7 332	8 525	10 094	3 768	4 106	4 326	2.03	1.82	4 035.0	2 073.7
East Deer township .....	1 362	1 558	1 658	682	734	721	2.62	2.31	590.3	295.6
East McKeesport borough .....	2 343	2 678	2 940	1 154	1 256	1 244	0.39	0.39	5 947.9	2 929.5
East Pittsburgh borough .....	2 017	2 160	2 493	1 107	1 090	1 135	0.39	0.39	5 163.5	2 833.9
Edgewood borough .....	3 311	3 581	4 382	1 730	1 725	1 735	0.59	0.59	5 600.2	2 926.1
Edgeworth borough .....	1 730	1 670	1 738	671	645	645	1.70	1.53	1 133.6	439.7
Elizabeth borough .....	1 609	1 610	1 892	758	773	811	0.41	0.35	4 544.8	2 141.1
Elizabeth township † .....	13 839	14 712	16 269	5 678	5 673	5 553	23.01	22.55	613.6	251.7
Emsworth borough .....	2 598	2 892	3 074	1 228	1 279	1 279	0.68	0.57	4 519.1	2 136.0
Etna borough .....	3 924	4 200	4 534	1 934	1 867	1 926	0.75	0.75	5 254.8	2 589.9
Fawn township .....	2 504	2 712	2 899	1 031	1 080	993	12.92	12.92	193.8	79.8
Findlay township † .....	5 145	4 500	4 573	2 128	1 872	1 600	32.59	32.59	157.9	65.3
Imperial-Enlow CDP (part) † .....	2 051	1 712	1 587	840	728	563	2.54	2.54	807.9	330.9
Forest Hills borough .....	6 831	7 335	8 198	3 203	3 159	3 090	1.56	1.56	4 381.3	2 054.4
Forward township .....	3 771	3 877	4 335	1 616	1 561	1 553	19.91	18.93	199.3	85.4
Fox Chapel borough † .....	5 436	5 319	5 049	1 942	1 887	1 630	7.84	7.83	693.9	247.9
Franklin Park borough † .....	11 364	10 109	6 135	3 973	3 420	1 972	13.59	13.58	836.5	292.5
Frazer township .....	1 286	1 388	1 509	569	576	536	9.37	9.37	137.2	60.7
Glassport borough .....	4 993	5 582	6 242	2 405	2 508	2 448	1.90	1.68	2 968.	

**Table 5. Population and Housing Units: 1980 to 2000; and Area Measurements and Density: 2000—Con.**

[For information concerning historical counts, see "User Notes." Density computed using land area. For information on nonsampling error and definitions, see text]

State County County Subdivision Place	Population			Housing units			2000 area measurements in square miles		2000 average per square mile	
	2000	1990	1980	2000	1990	1980	Total area	Land area	Population	Housing units
<b>The State—Con.</b>										
<b>Allegheny County—Con.</b>										
Harrison township	10 934	11 763	13 252	5 246	5 300	5 306	7.73	7.27	1 503.6	721.4
Harrison Township CDP	10 934	11 763	(X)	5 246	5 300	(X)	7.73	7.27	1 503.6	721.4
Haysville borough	78	100	117	38	45	41	0.26	0.20	389.0	189.5
Heidelberg borough	1 225	1 238	1 606	606	600	692	0.26	0.26	4 654.3	2 302.5
Homestead borough	3 569	4 179	5 092	2 071	2 370	2 692	0.63	0.57	6 281.6	3 645.0
Indiana township	6 809	6 024	6 080	2 457	2 208	2 034	17.72	17.72	384.2	138.6
Ingram borough	3 712	3 901	4 346	1 650	1 679	1 794	0.44	0.44	8 525.1	3 789.4
Jefferson Hills borough	9 666	9 533	8 643	3 954	3 752	3 082	16.61	16.57	583.5	238.7
Kennedy township	7 504	7 265	7 159	2 980	2 726	2 456	5.50	5.44	1 378.3	547.3
Kennedy Township CDP	7 504	7 152	7 159	2 980	2 683	2 456	5.50	5.44	1 378.3	547.3
Kilbuck township	723	890	1 219	318	370	321	2.58	2.54	284.2	125.0
Leet township	1 568	1 731	1 854	599	617	595	1.59	1.59	983.9	375.9
Leetsdale borough	1 232	1 387	1 604	653	682	626	1.15	0.99	1 246.0	660.4
Liberty borough	2 670	2 744	3 112	1 162	1 144	1 168	1.50	1.44	1 856.7	808.1
Lincoln borough	1 218	1 187	1 428	506	459	486	5.03	4.80	253.9	105.5
McCandless township	29 022	28 781	26 191	11 697	10 933	9 078	16.65	16.54	1 754.4	707.1
McCandless Township CDP	29 022	28 781	26 191	11 697	10 933	9 078	16.65	16.54	1 754.4	707.1
McDonald borough (part)	415	443	539	180	188	202	0.20	0.20	2 034.8	882.5
McKeesport city	24 040	26 016	31 012	11 124	12 535	13 195	5.38	5.00	4 806.9	2 224.3
McKees Rocks borough	6 622	7 091	8 742	3 402	3 676	3 858	1.11	1.04	6 377.5	3 276.4
Marshall township	5 996	4 010	2 594	2 018	1 382	900	15.60	15.60	384.4	129.4
Millvale borough	4 028	4 341	4 772	2 085	2 078	2 149	0.72	0.65	6 187.1	3 202.6
Moon township	22 290	19 631	20 935	9 200	7 857	7 406	24.08	23.74	939.1	387.6
Carnot-Moon CDP	10 637	10 187	11 102	4 943	4 256	3 932	5.97	5.97	1 781.9	828.0
Mount Lebanon township	33 017	33 362	34 414	14 089	14 159	13 356	6.05	6.05	5 457.2	2 328.7
Mount Lebanon CDP	33 017	33 362	34 414	14 089	14 159	13 356	6.05	6.05	5 457.2	2 328.7
Mount Oliver borough	3 970	4 160	4 576	1 864	1 893	1 935	0.34	0.34	11 720.0	5 502.8
Munhall borough	12 264	13 158	14 535	5 780	5 835	5 798	2.42	2.31	5 311.2	2 503.2
Municipality of Monroeville borough	29 349	29 169	30 977	13 159	12 644	11 359	19.80	19.79	1 483.0	664.9
Neville township	1 232	1 273	1 416	676	689	699	2.23	1.33	929.4	510.0
North Braddock borough	6 410	7 036	8 711	3 250	3 347	3 705	1.60	1.54	4 155.5	2 106.9
North Fayette township	12 254	9 537	7 351	5 293	4 037	2 624	25.08	25.08	488.6	211.0
Imperial-Enlow CDP (part)	1 463	1 737	1 620	652	763	643	1.50	1.50	974.0	434.1
Sturgeon-Noblestown CDP (part)	1 217	888	760	488	355	294	1.83	1.83	666.0	267.1
North Versailles township	11 125	12 302	13 294	5 227	5 328	5 249	8.27	8.11	1 371.9	644.6
North Versailles CDP	11 125	12 302	13 294	5 227	5 328	5 249	8.27	8.11	1 371.9	644.6
Oakdale borough	1 551	1 752	1 955	640	665	663	0.52	0.52	2 956.0	1 219.8
Oakmont borough	6 911	6 961	7 039	3 269	3 177	2 836	1.78	1.63	4 250.0	2 010.3
O'Hara township	8 856	9 096	9 233	3 381	3 377	3 004	7.34	7.03	1 259.1	480.7
O'Hara Township CDP	8 856	9 096	(X)	3 381	3 377	(X)	7.34	7.03	1 259.1	480.7
Ohio township	3 086	2 459	2 072	1 177	850	723	6.86	6.86	449.9	171.6
Osborne borough	566	565	529	222	200	194	0.57	0.45	1 262.9	495.3
Penn Hills township	46 809	51 479	57 632	20 355	20 467	20 081	19.30	19.03	2 460.1	1 069.8
Penn Hills CDP	46 809	51 430	57 632	20 355	20 439	20 081	19.30	19.03	2 460.1	1 069.8
Pennsbury Village borough	738	774	798	500	501	499	0.06	0.06	12 710.3	8 611.3
Pine township	7 683	4 048	3 908	2 500	1 514	1 248	16.80	16.79	457.7	148.9
Pitcairn borough	3 689	4 087	4 175	1 901	1 917	1 833	0.54	0.54	6 892.2	3 551.7
Pittsburgh city	334 563	369 879	423 959	163 366	170 159	179 198	58.35	55.58	6 019.0	2 939.1
Pleasant Hills borough	8 397	8 884	9 604	3 572	3 515	3 466	2.72	2.72	3 084.8	1 312.2
Plum borough	26 940	25 609	25 390	10 624	9 289	8 323	29.01	28.63	941.0	371.1
Port Vue borough	4 228	4 641	5 316	1 940	1 957	1 922	1.13	1.10	3 858.4	1 770.4
Rankin borough	2 315	2 503	2 892	1 126	1 186	1 200	0.50	0.44	5 299.5	2 577.6
Reserve township	3 856	3 866	4 306	1 605	1 489	1 503	1.99	1.99	1 934.3	805.1
Reserve Township CDP	3 856	3 866	4 306	1 605	1 489	1 503	1.99	1.99	1 934.3	805.1
Richland township	9 231	8 600	7 749	3 508	3 201	2 887	14.55	14.55	634.3	241.0
Robinson township	12 289	10 830	9 416	5 158	4 498	3 179	14.93	14.75	833.2	349.7
Robinson Township CDP	12 289	10 830	(X)	5 158	4 498	(X)	14.93	14.75	833.2	349.7
Ross township	32 551	33 482	35 102	14 422	14 124	13 386	14.43	14.43	2 255.3	999.2
Ross Township CDP	32 551	33 482	35 102	14 422	14 124	13 386	14.43	14.43	2 255.3	999.2
Roslyn Farms borough	464	483	521	193	194	189	0.60	0.60	767.6	319.3
Scott township	17 288	17 118	20 413	8 163	7 797	7 832	3.97	3.97	4 350.8	2 054.3
Scott Township CDP	17 288	17 118	20 413	8 163	7 797	7 832	3.97	3.97	4 350.8	2 054.3
Sewickley borough	3 902	4 134	4 778	2 037	2 116	2 198	1.08	0.96	4 071.2	1 253.3
Sewickley Heights borough	981	984	899	355	406	330	7.33	7.33	133.9	48.5
Sewickley Hills borough	652	622	419	231	222	143	2.49	2.49	261.8	92.8
Shaler township	29 757	30 533	33 694	12 334	11 830	11 530	11.19	11.01	2 703.6	1 120.6
Shaler Township CDP	29 757	30 533	33 694	12 334	11 830	11 530	11.19	11.01	2 703.6	1 120.6
Sharpsburg borough	3 594	3 781	4 351	1 911	1 864	2 039	0.65	0.49	7 393.8	3 931.4
South Fayette township	12 271	10 329	9 707	4 924	3 775	3 210	20.35	20.34	603.2	242.1
Sturgeon-Noblestown CDP (part)	547	462	552	227	178	199	1.04	1.04	526.6	218.5
South Park township	14 340	14 292	13 535	5 616	5 368	4 752	9.17	9.17	1 563.6	612.4
South Park Township CDP	14 340	14 292	(X)	5 616	5 368	(X)	9.17	9.17	1 563.6	612.4
South Versailles township	351	515	425	162	206	155	0.98	0.86	407.6	188.1
Springdale borough	3 828	3 992	4 418	1 802	1 846	1 779	1.09	0.93	4 104.2	1 932.0
Springdale township	1 802	1 777	1 918	838	740	730	2.39	2.24	804.9	374.3
Stowe township	6 706	7 681	9 202	3 556	3 674	3 761	2.34	1.98	3 391.4	1 798.3
Stowe Township CDP	6 706	7 681	9 202	3 556	3 674	3 761	2.34	1.98	3 391.4	1 798.3
Swissvale borough	9 653	10 637	11 345	5 097	5 284	4 839	1.26	1.20	8 052.0	4 251.6
Tarentum borough	4 993	5 674	6 419	2 556	2 649	2 787	1.41	1.24	4 011.0	2 053.3
Thornburg borough	468	461	526	182	177	164	0.44	0.44	1 060.8	412.5
Trafford borough (part)	31	90	110	10	30	33	0.18	0.18	172.4	55.6
Turtle Creek borough	6 076	6 556	6 959	2 969	3 067	2 974	0.98	0.98	6 205.2	3 032.1
Upper St. Clair township	20 053	19 692	19 023	7 091	6 806	5 879	9.76	9.76	2 055.7	726.9
Upper St. Clair CDP	20 053	19 692	19 023	7 091	6 806	5 879	9.76	9.76	2 055.7	726.9
Verona borough	3 124	3 260	3 179	1 480	1 404	1 296	0.63	0.53	5 841.0	2 767.2
Versailles borough	1 724	1 821	2 150	937	928	925	0.54	0.49	3 511.1	1 908.3
Wall borough	727	853	989	363	368	405	0.44	0.44	1 641.0	819.4
West Deer township	11 563	11 371	10 897	4 584	4 304	3 825	28.98	28.98	399.0	158.2
Curtisville CDP	1 173	1 285	1 404	528	544	548	1.43	1.43	822.5	370.2
Russellton CDP	1 530	1 691	1 878	645	659	651	1.44	1.44	1 065.3	449.1
West Elizabeth borough	565	634	808	279	271	312	0.29	0.20	2 764.6	1 365.2
West Homestead borough	2 197	2 495	3 128	1 106	1 218	1 273	1.01	0.91	2 408.9	1 212.7
West Mifflin borough	22 464	23 644	26 322	9 966	9 948	9 636	14.42	14.16	1 586.2	703.7
West View borough	7 277	7 734	7 648	3 304	3 352	3 031	1.01	1.01	7 210.8	3 273.9
Whitaker borough	1 338	1 416	1 615	620	617	622	0.30	0.30	4 427.0	2 051.4
Whitehall										



**Table 5. Population and Housing Units: 1980 to 2000; and Area Measurements and Density: 2000—Con.**

[For information concerning historical counts, see "User Notes." Density computed using land area. For information on nonsampling error and definitions, see text]

State County County Subdivision Place	Population			Housing units			2000 area measurements in square miles		2000 average per square mile	
	2000	1990	1980	2000	1990	1980	Total area	Land area	Population	Housing units
<b>The State—Con.</b>										
Allegheny County—Con.										
Wilmerding borough †	2 145	2 222	2 421	1 199	1 165	1 154	0.45	0.45	4 789.7	2 677.3
Armstrong County	72 392	73 478	77 768	32 387	31 757	31 040	664.44	653.93	110.7	49.5
Apollo borough	1 765	1 895	2 212	856	863	948	0.35	0.32	5 577.1	2 704.8
Applewold borough †	356	388	395	160	168	170	0.05	0.05	7 302.3	3 281.9
Atwood borough †	112	128	107	43	49	43	2.11	2.10	53.4	20.5
Bethel township	1 290	1 261	1 349	656	616	644	15.85	15.28	84.4	42.9
Boggs township	979	981	953	486	461	400	24.38	24.10	40.6	20.2
Bradys Bend township	939	963	1 124	582	592	626	12.70	12.70	73.9	45.8
Burrell township	749	728	766	346	286	291	21.87	21.32	35.1	16.2
Cadogan township	390	427	459	181	180	190	1.10	0.94	415.1	192.6
Cowanshannock township †	3 006	2 813	3 178	1 210	1 145	1 146	46.34	45.63	65.9	26.5
Dayton borough	543	572	648	254	258	265	0.45	0.45	1 208.1	565.1
East Franklin township †	3 900	3 923	3 716	1 656	1 530	1 349	31.54	30.86	126.4	53.7
West Hills CDP †	1 229	1 240	(X)	517	473	(X)	3.52	3.31	371.8	156.4
Elderton borough	358	371	420	156	157	188	0.28	0.28	1 293.0	563.4
Ford City borough †	3 451	3 413	3 923	1 713	1 701	1 727	0.79	0.79	4 864.8	2 414.8
Ford Cliff borough	412	450	516	184	184	186	0.07	0.07	5 967.3	2 665.0
Freeport borough	1 962	1 983	2 381	944	925	1 009	1.18	1.16	1 697.9	816.9
Gilpin township †	2 587	2 804	2 967	1 114	1 245	1 138	17.14	16.48	157.0	67.6
Hovey township	93	99	103	97	111	87	2.05	2.05	45.3	47.3
Kiskiminetas township	4 950	5 456	5 875	2 074	2 201	2 130	41.03	40.74	121.5	50.9
Orchard Hills CDP †	2 152	2 019	1 415	901	883	530	3.94	3.92	549.0	229.9
Kittanning borough	4 787	5 120	5 432	2 251	2 391	2 439	1.04	1.04	4 615.2	2 170.2
Kittanning township †	2 359	2 310	2 160	915	804	785	30.80	30.71	76.8	29.8
Leechburg borough	2 386	2 504	2 682	1 193	1 243	1 272	0.49	0.45	5 320.9	2 660.5
Madison township	943	941	1 030	566	548	522	31.19	30.32	31.1	18.7
Mahoning township	1 502	1 504	1 649	667	647	629	25.33	24.84	60.5	26.8
Manor township †	4 231	4 482	4 819	1 879	1 901	1 812	17.17	16.61	254.7	113.1
Lenape Heights CDP †	1 212	1 355	1 548	543	568	574	0.73	0.73	1 670.9	748.6
Manorville borough	401	418	409	191	188	188	0.10	0.10	4 058.8	1 933.2
North Apollo borough	1 426	1 391	1 487	626	614	596	0.58	0.54	2 662.3	1 168.7
North Buffalo township	2 942	2 827	2 827	1 203	1 111	998	25.16	24.68	119.2	48.8
Parker city	799	853	808	356	349	357	1.10	1.10	728.6	324.6
Parks township	2 754	2 739	3 123	1 186	1 146	1 199	14.21	14.09	195.4	84.2
North Vandergrift-Pleasant View CDP †	1 355	1 431	1 625	604	619	635	1.88	1.81	746.7	332.8
Perry township	404	322	396	263	258	257	15.04	15.04	26.9	17.5
Pine township	499	534	656	284	286	287	5.15	4.91	101.6	57.8
Plumcreek township †	2 304	2 400	2 303	935	867	793	42.97	42.31	54.5	22.1
Rayburn township	1 811	1 823	1 971	737	723	698	12.35	11.89	152.4	62.0
Redbank township	1 296	1 058	1 161	510	468	408	32.62	32.36	40.1	15.8
Rural Valley borough	922	957	1 033	414	411	395	2.10	2.10	438.3	196.8
South Bend township	1 259	1 304	1 237	523	470	410	22.75	22.66	55.6	23.1
South Bethlehem borough	444	479	476	208	206	222	0.16	0.16	2 746.6	1 286.7
South Buffalo township †	2 785	2 687	2 636	1 048	1 009	946	28.00	27.10	102.8	38.7
Sugarcreek township	1 557	1 496	1 511	570	544	527	27.05	27.05	57.6	21.1
Valley township	681	709	628	298	256	217	14.73	14.73	46.2	20.2
Washington township	1 029	984	1 008	695	606	543	22.95	22.00	46.8	31.6
Wayne township	1 117	937	1 020	462	423	382	44.87	44.66	25.0	10.3
West Franklin township	1 935	2 008	1 863	804	758	677	26.28	26.28	73.6	30.6
West Kittanning borough	1 199	1 253	1 591	572	569	651	0.40	0.40	3 029.6	1 445.3
Worthington borough	778	713	760	319	289	293	0.56	0.56	1 380.4	566.0
Beaver County	181 412	186 093	204 441	77 765	76 336	75 033	443.90	434.21	417.8	179.1
Aliquippa city	11 734	13 374	17 094	5 843	6 118	6 646	4.48	4.09	2 867.7	1 428.0
Ambridge borough †	7 769	8 133	9 575	4 099	4 078	4 328	1.71	1.48	5 232.8	2 760.9
Baden borough	4 377	5 074	5 318	1 986	2 181	2 013	2.29	2.29	1 913.8	868.4
Beaver borough	4 775	5 028	5 441	2 297	2 365	2 466	1.08	0.93	5 119.3	2 462.6
Beaver Falls city	9 920	10 687	12 525	4 380	4 667	5 000	2.28	2.12	4 681.6	2 067.1
Big Beaver borough	2 186	2 298	2 815	905	889	961	18.00	17.82	122.7	50.8
Bridgewater borough	739	751	879	361	351	369	0.77	0.69	1 068.5	522.0
Brighton township †	8 024	7 489	7 858	2 875	2 544	2 339	19.05	19.01	422.1	151.2
Center township	11 492	10 742	10 733	4 438	3 997	3 477	15.66	15.40	746.5	288.3
Chippewa township †	7 021	6 988	7 245	2 933	2 780	2 546	15.88	15.88	442.0	184.7
Conway borough	2 290	2 424	2 747	1 026	1 004	938	1.46	1.25	1 825.3	817.8
Darlington borough	299	311	377	130	132	145	0.09	0.09	3 217.7	1 399.0
Darlington township	1 974	2 040	2 090	847	836	802	22.11	22.04	89.6	38.4
Daugherty township	3 441	3 433	3 605	1 317	1 256	1 189	10.00	9.98	344.9	132.0
East Rochester borough	623	672	789	293	294	286	0.47	0.40	1 568.3	737.6
Eastvale borough	293	328	379	133	149	145	0.12	0.09	3 424.8	1 554.6
Economy borough	9 363	9 305	9 538	3 629	3 268	3 093	17.77	17.70	529.0	205.0
Ellwood City borough (part) †	732	850	795	327	360	312	0.33	0.32	2 283.8	1 020.2
Fallston borough	307	392	312	136	175	124	0.50	0.45	678.7	300.7
Frankfort Springs borough	130	134	187	51	49	59	0.25	0.25	520.4	204.1
Franklin township †	4 307	3 821	3 772	1 715	1 570	1 460	17.82	17.62	244.5	97.3
Freedom borough	1 763	1 897	2 272	731	774	849	0.72	0.59	2 984.4	1 237.4
Georgetown borough †	182	194	231	70	75	76	0.27	0.18	1 010.6	388.7
Glasgow borough	63	74	106	28	30	38	0.13	0.08	778.4	345.9
Greene township †	2 705	2 573	2 422	1 002	897	773	26.27	24.90	108.6	40.2
Hanover township †	3 529	3 470	3 443	1 413	1 255	1 073	45.01	44.86	78.7	31.5
Harmony township †	3 373	3 694	3 977	1 509	1 534	1 471	3.03	2.87	1 176.3	526.2
Harmony Township CDP †	3 373	3 694	3 977	1 509	1 534	1 471	3.03	2.87	1 176.3	526.2
Homewood borough	147	162	188	62	64	78	0.17	0.17	855.1	360.7
Hookstown borough	152	169	228	72	72	77	0.12	0.12	1 279.5	606.1
Hopewell township	13 254	13 274	14 662	5 636	5 459	4 996	17.12	16.91	783.7	333.2
Independence township †	2 802	2 563	2 534	1 069	951	834	23.27	22.87	122.5	46.7
Industry borough †	1 921	2 124	2 417	816	792	827	10.56	9.84	195.2	82.9
Koppel borough	856	1 024	1 146	409	438	452	0.53	0.53	1 619.0	773.6
Marion township	940	909	941	388	386	370	10.53	10.27	91.5	37.8
Midland borough †	3 137	3 321	4 310	1 651	1 688	1 875	2.21	2.04	1 537.1	809.0
Monaca borough	6 286	6 739	7 661	2 892	2 772	2 856	2.50	2.09	3 004.0	1 382.1
New Brighton borough	6 641	6 854	7 364	2 999	3 116	3 056	1.12	1.03	6 450.1	2 912.8
New Galilee borough	424	500	596	189	208	221	0.28	0.28	1 522.5	678.6
New Sewickley township	7 076	7 075	7 340	2 879	2 628	2 479	32.67	32.67	216.6	88.1
North Sewickley township †	6 120	6 178	6 758	2 326	2 248	2 199	21.17	20.77	294.7	112.0
Ohioville borough †	3 759	3 865	4 217	1 439	1 396	1 339	23.70	23.36	160.9	61.6
Patterson township †	3 197	3 074	3 288	1 332	1 331	1 257	1.69	1.68	1 903.1	792.9
Patterson Township CDP †	3 197	3 074	3 288	1 332	1 331	1 257	1.69	1.68	1 903.1	792.9
Patterson Heights borough	670	576	797	268	234	294	0.25	0.24	2 757.4	1 103.0
Potter township	580	546	605	222	206	223	6.73	6.13	94.6	36.2

**Table 5. Population and Housing Units: 1980 to 2000; and Area Measurements and Density: 2000—Con.**

[For information concerning historical counts, see "User Notes." Density computed using land area. For information on nonsampling error and definitions, see text]

State County County Subdivision Place	Population			Housing units			2000 area measurements in square miles		2000 average per square mile	
	2000	1990	1980	2000	1990	1980	Total area	Land area	Population	Housing units
<b>The State—Con.</b>										
Beaver County—Con.										
Pulaski township	1 674	1 697	1 998	764	743	772	0.82	0.82	2 032.0	927.4
Raccoon township	3 397	3 426	3 133	1 227	1 177	1 062	19.27	18.53	183.3	66.2
Rochester borough	4 014	4 156	4 759	1 900	1 952	2 041	0.70	0.59	6 861.5	3 247.8
Rochester township	3 129	3 247	3 427	1 268	1 246	1 178	3.87	3.82	819.9	332.3
Shippingport borough †	237	227	255	95	91	102	3.64	3.28	72.2	29.0
South Beaver township †	2 974	2 942	2 932	1 139	1 065	989	30.10	30.00	99.1	38.0
South Heights borough	542	647	765	256	269	275	0.44	0.35	1 556.5	735.2
Vanport township	1 451	1 700	2 013	827	848	817	1.19	0.94	1 551.2	884.1
West Mayfield borough	1 187	1 312	1 712	499	625	641	0.78	0.78	1 514.8	636.8
White township	1 434	1 610	1 870	667	703	745	0.72	0.72	1 978.1	920.1
Bedford County										
Bedford borough	49 984	47 919	46 784	23 529	21 738	19 815	1 017.40	1 014.51	49.3	23.2
Bedford township †	3 141	3 137	3 326	1 640	1 579	1 563	1.11	1.11	2 830.8	1 478.0
Bloomfield township	5 417	4 945	4 692	2 403	2 292	2 023	68.62	68.59	79.0	35.0
Broad Top township	973	766	631	356	296	223	19.45	19.45	50.0	18.3
Coal Dale borough	1 827	1 918	1 837	888	867	783	48.47	48.18	37.9	18.4
Colerain township	146	143	233	70	70	94	0.05	0.05	2 960.0	1 419.2
Cumberland Valley township	1 147	1 058	1 015	483	419	359	41.99	41.98	27.3	11.5
East Providence township	1 494	1 473	1 494	710	630	591	59.99	59.42	25.1	11.9
East St. Clair township	1 858	1 785	1 808	879	778	675	50.72	50.48	36.8	17.4
Everett borough	3 123	2 765	2 492	1 406	1 256	1 027	33.86	33.85	92.3	41.5
Harrison township †	1 905	1 777	1 828	967	904	836	1.07	1.07	1 773.4	900.2
Hopewell borough	1 007	967	951	600	560	633	37.70	37.68	26.7	15.9
Hopewell township	222	194	256	111	93	99	0.12	0.12	1 836.9	918.4
Hyndman borough †	1 894	1 928	1 926	866	835	760	34.37	34.18	55.4	25.3
Juniata township	1 005	1 019	1 106	448	445	435	0.54	0.54	1 849.6	824.5
Kimmel township	1 016	865	799	585	522	422	47.38	47.38	21.4	12.3
King township	1 609	1 605	1 492	852	749	524	20.43	20.43	78.7	41.7
King township †	1 264	1 226	1 154	514	466	447	15.45	15.45	81.8	33.3
Liberty township †	1 477	1 478	1 534	693	652	634	26.64	26.29	56.2	26.4
Lincoln township	380	394	349	177	142	123	16.23	16.23	23.4	10.9
Londonderry township †	1 760	1 893	1 899	799	786	758	54.68	54.68	32.2	14.6
Mann township	481	481	455	385	305	241	35.86	35.86	13.4	10.7
Manns Choice borough †	291	249	286	124	117	107	0.47	0.47	620.0	264.2
Monroe township	1 372	1 305	1 202	672	597	515	88.05	88.04	15.6	7.6
Napier township	2 145	2 054	1 977	1 156	985	1 155	58.59	57.90	37.0	20.0
New Paris borough	214	223	199	84	85	82	0.05	0.05	4 158.3	1 632.2
Pavia township †	325	296	215	191	159	105	22.00	22.00	14.8	8.7
Pleasantville borough	211	215	275	87	85	91	0.07	0.07	3 057.8	1 260.8
Rainsburg borough	146	175	201	66	64	71	0.16	0.16	915.8	414.0
St. Clairsville borough	86	88	90	38	41	37	0.03	0.03	2 692.7	1 189.8
Saxton borough †	803	838	814	397	403	359	0.41	0.41	1 949.9	964.0
Schellsburg borough	316	245	325	148	132	148	0.40	0.40	793.6	371.7
Snake Spring township	1 482	1 511	1 498	652	630	571	25.76	25.76	57.5	25.3
Southampton township	1 010	920	825	526	484	372	79.85	79.85	12.6	6.6
South Woodbury township	2 000	1 839	1 755	762	691	618	34.13	34.13	58.6	22.3
West Providence township	3 323	3 233	3 361	1 590	1 514	1 426	38.91	38.48	86.4	41.3
West St. Clair township	1 647	1 543	1 251	681	622	472	29.96	29.96	55.0	22.7
Woodbury borough	269	239	267	114	95	124	0.11	0.11	2 518.5	1 067.3
Woodbury township	1 198	1 129	966	409	388	312	23.71	23.69	50.6	17.3
Berkshire County †										
Adamstown borough (part)	373 638	336 523	312 509	150 222	134 482	119 937	865.67	858.88	435.0	174.9
Albany township	2	—	12	1	—	3	0.01	0.01	379.1	189.6
Alsace township †	1 662	1 547	1 381	686	622	523	40.21	40.20	41.3	17.1
Amity township	3 689	3 459	3 456	1 503	1 377	1 243	12.20	12.20	302.3	123.2
Amity Gardens CDP	8 867	6 434	5 883	3 323	2 422	2 093	18.41	18.30	484.5	181.6
Bally borough †	3 370	2 714	(X)	1 269	968	(X)	0.95	0.95	3 543.8	1 334.4
Bechtelsville borough	1 062	973	1 051	426	370	359	0.52	0.52	2 030.4	814.5
Bern township	931	884	832	366	318	287	0.53	0.53	1 741.6	684.7
Bernville borough	6 758	5 748	5 097	1 964	1 719	1 530	19.97	19.15	352.8	102.5
Bethel township	865	789	798	372	340	305	0.41	0.41	2 121.8	912.5
Birdsboro borough	4 166	3 676	3 312	1 551	1 373	1 093	42.23	42.21	98.7	36.7
Boyertown borough	5 064	4 222	3 481	1 927	1 634	1 330	1.43	1.39	3 646.2	1 387.5
Brecknock township	3 940	3 759	3 979	1 885	1 713	1 728	0.80	0.80	4 941.7	2 364.2
Caernarvon township †	4 459	3 770	2 641	1 611	1 332	919	17.84	17.84	250.0	90.3
Centerport borough	2 312	1 933	1 710	925	766	600	8.89	8.88	260.3	104.1
Centre township	327	284	246	138	117	95	0.19	0.19	1 714.4	723.5
Colebrookdale township	3 631	3 154	2 329	1 399	1 137	832	21.57	21.41	169.6	65.3
Cumru township †	5 270	5 469	4 748	2 030	1 943	1 630	8.37	8.37	629.3	242.4
Flying Hills CDP †	13 816	13 142	11 474	6 127	5 697	4 558	20.92	20.68	668.0	296.3
District township	1 191	1 526	(X)	610	872	(X)	0.31	0.31	3 887.3	1 991.0
Douglas township	1 449	1 211	1 094	548	461	400	11.65	11.65	124.4	47.0
Earl township	3 327	3 570	3 128	1 239	1 228	1 062	12.76	12.72	261.6	97.4
Exeter township †	3 050	3 016	2 607	1 202	1 108	922	13.85	13.79	221.1	87.1
Fleetwood borough	21 161	17 260	14 419	8 208	6 780	5 166	24.58	24.39	867.6	336.5
Lorane CDP †	2 994	2 580	(X)	1 206	967	(X)	1.58	1.58	1 899.6	765.2
Reiffton CDP †	2 888	2 522	(X)	1 099	996	(X)	1.62	1.62	1 780.2	677.5
Greenwood township	4 018	3 478	3 422	1 623	1 412	1 280	1.04	1.04	3 859.7	1 559.1
Hamburg borough	3 386	2 977	2 432	1 330	1 078	895	31.26	31.26	108.3	42.5
Heidelberg township	4 114	3 987	4 011	1 932	1 801	1 743	2.00	1.86	2 212.2	1 038.9
Hereford township	1 636	1 513	1 561	613	524	481	14.34	14.34	114.1	42.8
Jefferson township †	3 174	3 026	2 837	1 271	1 106	1 014	15.43	15.43	205.7	82.4
Kenhorst borough	1 604	1 410	1 310	602	551	438	16.10	16.05	99.9	37.5
Kutztown borough †	2 679	2 918	3 187	1 254	1 286	1 257	0.59	0.59	4 551.8	2 130.6
Laureldale borough	5 067	4 704	4 040	1 940	1 805	1 650	1.59	1.59	3 191.4	1 221.9
Leesport borough	3 759	3 726	4 047	1 685	1 643	1 615	0.81	0.81	4 618.7	2 070.4
Lehigh township	1 805	1 825	1 258	718	729	532	0.75	0.75	2 507.9	997.6
Lehighville borough	173	195	200	82	85	74	0.13	0.13	1 296.6	614.6
Longwamp township †	5 608	5 387	4 627	2 097	1 925	1 619	22.81	22.79	246.1	92.0
Lower Alsace township †	4 478	4 627	4 906	1 956	1 984	1 917	4.73	4.71	950.9	415.4
Lower Heidelberg township	4 150	2 209	1 819	1 578	870	668	15.49	14.94	277.7	105.6
Lyons borough	504	499	579	216	220	212	0.39	0.39	1 278.8	548.1
Maidencreek township †	6 553	3 397	2 377	2 357	1 259	862	14.35	13.25	494.5	177.9
Marion township	1 573	1 415	1 341	551	496	464	15.33	15.32	102.6	36.0
Maxatawny township †	5 982	5 274	5 269	1 384	1 270	1 139	26.27	26.24	228.0	52.8
Mohnton borough †	2 963	2 484	2 156	1 259	1 044	858	0.87	0.87	3 396.0	1 443.0
Mount Penn borough	3 016	2 883	3 025	1 335	1 303	1 314	0.43	0.43	7 076.8	3 132.5
Muhlenberg township †	16 305	12 636	13 031	6 897	5 159	4 985	12.19	12.02	1 357.0	574.0
New Morgan borough †	35	36	(X)	12	14	(X)	5.78	5.56	6.3	2.2
North Heidelberg township	1 325	1 288	953	488	468	323	13.89	13.48	98.3	36.2

**Table 5. Population and Housing Units: 1980 to 2000; and Area Measurements and Density: 2000—Con.**

[For information concerning historical counts, see "User Notes." Density computed using land area. For information on nonsampling error and definitions, see text]

State County County Subdivision Place	Population			Housing units			2000 area measurements in square miles		2000 average per square mile	
	2000	1990	1980	2000	1990	1980	Total area	Land area	Population	Housing units
<b>The State—Con.</b>										
Berks County †—Con.										
Oley township .....	3 583	3 362	3 024	1 425	1 281	1 076	24.19	24.19	148.1	58.9
Ontalunee township † .....	1 217	1 359	1 408	555	627	559	9.20	8.59	141.7	64.6
Penn township .....	1 993	1 831	1 254	744	642	414	19.07	18.58	107.3	40.0
Perry township .....	2 517	2 516	2 420	1 017	934	845	18.43	18.28	137.7	55.6
Pike township .....	1 677	1 359	1 056	627	516	379	13.93	13.93	120.4	45.0
Reading city † .....	81 207	78 380	78 686	34 314	34 276	34 142	10.06	9.82	8 270.2	3 494.6
Richmond township .....	3 500	3 439	3 204	1 484	1 343	1 177	23.66	23.62	148.2	62.8
Robeson township † .....	6 869	5 954	4 729	2 568	2 181	1 714	34.11	33.90	202.6	75.8
Robesonia borough .....	2 036	1 944	1 748	858	772	662	0.89	0.89	2 293.6	966.6
Rockland township .....	3 765	2 675	1 911	1 368	989	704	17.06	17.06	220.7	80.2
Ruscombmanor township .....	3 776	3 129	2 546	1 421	1 163	919	13.92	13.92	271.3	102.1
St. Lawrence borough .....	1 812	1 542	1 376	781	622	546	0.91	0.91	1 996.8	860.7
Shillington borough † .....	5 059	5 062	5 601	2 321	2 256	2 267	1.02	1.02	4 964.4	2 277.6
Shoemakersville borough .....	2 124	1 443	1 391	638	594	562	0.50	0.50	4 272.8	1 283.5
Sinking Spring borough .....	2 639	2 467	2 617	1 269	1 198	1 123	1.35	1.35	1 960.7	942.8
South Heidelberg township † .....	5 491	4 382	3 355	2 027	1 475	1 027	13.76	13.76	399.1	147.3
Spring township † .....	21 805	18 899	17 193	8 995	7 437	6 197	18.26	18.22	1 196.9	493.7
Spring Ridge CDP † .....	786	(X)	(X)	397	(X)	(X)	0.89	0.89	882.1	445.5
West Wyomissing CDP † .....	3 016	3 097	(X)	1 411	1 331	(X)	0.66	0.66	4 565.0	2 135.7
Whitfield CDP † .....	2 952	2 585	(X)	1 102	911	(X)	0.67	0.67	4 395.1	1 640.7
Strausstown borough .....	339	353	377	146	155	148	0.18	0.18	1 919.6	826.7
Tilden township .....	3 553	2 622	2 247	1 357	887	739	19.00	18.93	187.7	71.7
Topton borough .....	1 948	1 987	1 818	842	779	693	0.68	0.68	2 844.0	1 229.3
Tulpehocken township .....	3 290	2 843	2 569	1 052	875	787	23.30	23.30	141.2	45.1
Union township .....	3 453	3 440	2 815	1 370	1 244	968	23.49	23.19	148.9	59.1
Upper Bern township .....	1 479	1 458	1 159	611	577	431	18.25	18.25	81.0	33.5
Upper Tulpehocken township † .....	1 495	1 289	1 154	587	466	384	22.90	22.87	65.4	25.7
Washington township † .....	3 354	2 799	2 568	1 250	969	848	14.02	14.02	239.2	89.2
Wernersville borough .....	2 150	1 934	1 811	870	770	703	0.80	0.80	2 690.3	1 088.6
West Lawn borough .....	1 597	1 606	1 686	730	729	733	0.21	0.21	7 428.8	3 395.8
West Reading borough † .....	4 049	4 142	4 507	1 783	1 778	1 747	0.57	0.57	7 079.6	3 117.5
Windsor township .....	2 392	2 101	2 199	939	690	587	22.59	22.46	106.5	41.8
Womelsdorf borough .....	2 599	2 270	1 827	1 112	948	768	0.87	0.87	2 995.8	1 281.8
Wyomissing borough † .....	8 587	7 332	6 551	3 539	3 196	2 712	3.84	3.82	2 246.0	925.7
Wyomissing Hills borough .....	2 568	2 469	2 150	1 011	916	726	0.71	0.71	3 606.6	1 419.9
Blair County .....	129 144	130 542	136 621	55 061	54 349	52 050	527.11	525.80	245.6	104.7
Allegheny township † .....	6 965	7 023	7 463	2 847	2 832	2 632	29.44	29.44	236.6	96.7
Altoona city † .....	49 523	51 881	57 078	21 681	22 698	22 502	9.77	9.77	5 069.7	2 219.5
Antis township .....	6 328	6 176	6 524	2 661	2 440	2 351	61.01	60.77	104.1	43.8
Tipton CDP † .....	1 225	1 194	1 348	478	466	507	1.85	1.85	663.9	259.1
Bellwood borough .....	2 016	1 976	2 114	822	809	796	0.46	0.46	4 361.8	1 778.5
Blair township † .....	4 587	3 994	3 937	1 846	1 577	1 402	13.70	13.60	337.3	135.7
Catharine township † .....	758	738	691	311	306	260	30.96	30.94	24.5	10.1
Duncansville borough .....	1 238	1 309	1 355	610	599	541	0.54	0.54	2 312.5	1 139.4
Frankstown township † .....	7 694	7 243	6 363	3 036	2 807	2 380	49.12	48.67	158.1	62.4
Freedom township .....	3 261	2 959	3 060	1 324	1 162	1 023	17.39	17.39	187.6	76.2
Greenfield township .....	3 904	3 802	3 758	1 697	1 604	1 366	35.91	35.91	108.7	47.3
Claysburg CDP † .....	1 503	1 399	1 346	653	602	531	2.56	2.56	586.7	254.9
Holidaysburg borough † .....	5 368	5 624	5 892	2 392	2 395	2 305	2.37	2.37	2 261.0	1 007.5
Huston township .....	1 262	1 189	1 049	476	426	339	35.09	35.07	36.0	13.6
Juniata township .....	1 115	1 116	1 129	471	444	435	26.66	26.61	41.9	17.7
Logan township † .....	11 925	12 381	12 183	4 975	4 770	4 572	46.96	46.62	255.8	106.7
Martinsburg borough † .....	2 236	2 119	2 231	924	938	874	0.63	0.63	3 544.3	1 464.6
Newry borough .....	245	288	353	116	129	146	0.10	0.10	2 550.2	1 207.4
North Woodbury township † .....	2 276	2 219	1 851	919	771	608	20.80	20.80	109.4	44.2
Roaring Spring borough † .....	2 418	2 615	2 962	1 087	1 089	1 181	0.80	0.80	3 020.5	1 357.8
Snyder township .....	3 358	3 163	3 454	1 430	1 285	1 276	45.24	45.19	74.3	31.6
Taylor township † .....	2 239	2 327	2 108	909	864	707	23.12	23.12	96.8	39.3
Tunnelhill borough (part) † .....	118	106	154	44	46	58	0.26	0.26	446.7	166.6
Tyrone borough .....	5 528	5 743	6 346	2 567	2 524	2 579	2.02	2.02	2 736.6	1 270.8
Tyrone township .....	1 800	1 677	1 647	719	676	610	41.85	41.80	43.1	17.2
Williamsburg borough .....	1 345	1 456	1 400	583	614	591	0.37	0.37	3 599.7	1 560.3
Woodbury township .....	1 637	1 418	1 519	614	544	516	32.55	32.55	50.3	18.9
Bradford County .....	62 761	60 967	62 919	28 664	27 058	25 186	1 161.03	1 150.67	54.5	24.9
Alba borough .....	186	170	222	75	65	73	0.68	0.68	274.1	110.5
Albany township .....	927	927	853	495	481	391	32.28	32.22	28.8	15.4
Armenia township .....	166	134	191	155	171	146	18.17	18.07	9.2	8.6
Asylum township .....	1 097	981	1 027	501	451	425	26.59	25.61	42.8	19.6
Athens borough .....	3 415	3 468	3 622	1 500	1 515	1 505	1.83	1.76	1 934.9	849.9
Athens township .....	5 058	4 755	4 994	2 189	1 996	1 865	45.07	43.78	115.5	50.0
Burlington borough .....	182	172	162	64	73	64	0.60	0.60	302.8	106.5
Burlington township .....	799	705	765	385	343	321	25.16	25.09	31.8	15.3
Canton borough † .....	1 807	1 966	1 959	824	837	864	1.14	1.14	1 580.1	720.5
Canton township † .....	2 084	2 099	1 898	858	824	724	37.01	36.88	56.5	23.3
Columbia township .....	1 162	1 077	1 119	474	426	375	41.49	41.46	28.0	11.4
Franklin township .....	698	557	559	378	331	276	33.70	33.57	20.8	11.3
Granville township .....	873	837	903	363	331	331	24.75	24.72	35.3	14.7
Herrick township .....	676	647	601	309	290	244	22.67	22.54	30.0	13.7
Le Raysville borough .....	318	336	356	120	124	129	0.80	0.80	400.0	150.9
Leroy township .....	627	610	639	320	286	231	44.98	44.78	14.0	7.1
Litchfield township .....	1 307	1 296	1 203	546	499	426	30.27	30.12	43.4	18.1
Monroe borough .....	514	540	627	224	233	226	0.65	0.65	789.6	344.1
Monroe township .....	1 271	1 235	1 214	586	545	449	36.50	36.50	34.8	16.1
New Albany borough .....	306	306	336	147	138	145	0.48	0.48	642.3	308.6
North Towanda township .....	927	909	1 003	431	415	416	9.09	8.85	104.7	48.7
Orwell township .....	1 097	1 107	1 020	462	439	385	32.13	31.93	34.4	14.5
Overton township .....	187	157	239	266	249	187	47.15	46.99	4.0	5.7
Pike township .....	657	684	598	305	331	209	28.84	28.67	22.9	10.6
Ridgebury township .....	1 982	2 026	2 102	954	874	755	38.40	38.30	51.8	24.9
Rome borough .....	382	475	426	176	191	176	0.62	0.62	617.3	284.4
Rome township .....	1 221	1 043	938	529	438	413	30.03	29.93	40.8	17.7
Sayre borough .....	5 813	5 791	6 951	2 722	2 602	2 738	2.03	2.03	2 866.8	1 342.4
Sheshequin township .....	1 300	1 211	1 141	563	534	457	36.07	35.32	36.8	15.9
Smithfield township .....	1 538	1 520	1 536	649	620	575	41.71	41.63	36.9	15.6
South Creek township .....	1 261	1 229	1 345	559	492	501	28.06	28.04	45.0	19.9
South Waverly borough .....	987	1 049	1 176	431	417	417	0.88	0.88	1 124.6	491.1
Springfield township .....	1 167	1 118	1 121	557	516	472	41.98	41.85	27.9	13.3
Standing Stone township .....	596	436	419	268	228	197	16.28	15.83	37.6	16.9

**Table 5. Population and Housing Units: 1980 to 2000; and Area Measurements and Density: 2000—Con.**

[For information concerning historical counts, see "User Notes." Density computed using land area. For information on nonsampling error and definitions, see text]

State County County Subdivision Place	Population			Housing units			2000 area measurements in square miles		2000 average per square mile	
	2000	1990	1980	2000	1990	1980	Total area	Land area	Population	Housing units
<b>The State—Con.</b>										
<b>Bradford County—Con.</b>										
Stevens township.....	414	401	412	225	256	158	15.51	15.43	26.8	14.6
Sylvania borough.....	200	203	236	85	84	94	0.62	0.62	322.5	137.1
Terry township †.....	942	871	823	534	476	458	33.42	32.72	28.8	16.3
Towanda borough.....	3 024	3 242	3 526	1 459	1 464	1 456	1.13	1.13	2 674.2	1 290.2
Towanda township.....	1 131	1 133	1 269	467	464	448	15.38	15.19	74.5	30.7
Troy borough †.....	1 508	1 262	1 381	617	583	561	0.78	0.78	1 923.2	786.9
Troy township †.....	1 645	1 797	1 666	702	672	594	36.57	36.54	45.0	19.2
Tuscarora township.....	1 072	996	930	473	426	359	29.59	29.30	36.6	16.1
Ulster township.....	1 340	1 295	1 321	573	531	520	19.47	18.97	70.6	30.2
Warren township.....	1 025	927	874	576	557	425	42.17	42.00	24.4	13.7
Wells township.....	1 278	1 018	1 080	538	399	427	33.95	33.92	37.7	15.9
West Burlington township.....	782	724	637	214	184	153	24.14	24.07	32.5	8.9
Wilmot township †.....	1 177	1 057	995	723	642	489	44.79	43.93	26.8	16.5
Windham township.....	967	862	800	442	389	323	32.61	32.40	29.8	13.6
Wyalusing borough.....	564	686	716	280	313	310	0.85	0.80	706.0	350.5
Wyalusing township.....	1 341	1 235	1 192	573	552	530	28.74	28.07	47.8	20.4
Wysox township.....	1 763	1 685	1 796	798	761	773	23.22	22.49	78.4	35.5
<b>Bucks County †.....</b>	<b>597 635</b>	<b>541 174</b>	<b>479 180</b>	<b>225 498</b>	<b>199 934</b>	<b>165 429</b>	<b>622.11</b>	<b>607.38</b>	<b>984.0</b>	<b>371.3</b>
Bedminster township †.....	4 804	4 602	3 611	1 868	1 733	1 265	31.15	30.16	159.3	61.9
Bensalem township.....	58 434	56 788	52 368	23 535	22 713	20 757	20.96	19.97	2 926.7	1 178.8
Cornwells Heights-Eddington CDP.....	3 406	3 621	(X)	1 239	1 225	(X)	1.02	1.02	3 332.5	1 212.3
Bridgeton township †.....	1 408	1 378	1 242	612	573	516	6.71	6.47	217.5	94.6
Bristol borough †.....	9 923	10 405	10 867	4 207	4 137	4 300	1.85	1.65	6 016.5	2 550.8
Bristol township †.....	55 521	57 129	58 733	20 486	20 073	18 994	17.23	16.14	3 439.4	1 269.1
Croydon CDP †.....	9 993	9 967	(X)	3 875	3 738	(X)	2.48	2.48	4 029.9	1 562.7
Fairless Hills CDP (part).....	—	—	(X)	—	—	(X)	0.02	0.02	—	—
Levittown CDP (part) †.....	27 705	29 303	(X)	9 926	9 916	(X)	4.77	4.77	5 811.3	2 082.0
Buckingham township.....	16 442	9 364	8 839	5 861	3 283	2 849	33.11	33.08	497.0	177.2
Chalfont borough †.....	3 900	3 069	2 802	1 404	1 144	903	1.65	1.65	2 365.8	851.7
Doylestown borough †.....	8 227	8 575	8 717	4 055	4 100	3 633	2.15	2.15	3 822.5	1 884.1
Doylestown township †.....	17 619	14 510	11 824	6 200	4 857	3 652	15.58	15.50	1 136.7	400.0
Dublin borough.....	2 083	1 985	1 565	869	840	710	0.54	0.54	3 825.7	1 596.0
Durham township †.....	1 313	1 209	915	525	485	355	9.37	9.21	142.6	57.0
East Rockhill township.....	5 199	3 753	2 971	1 883	1 359	1 073	13.10	12.95	401.5	145.4
Falls township †.....	34 865	35 047	36 083	13 528	13 322	12 453	26.56	22.28	1 565.0	607.2
Fairless Hills CDP (part).....	8 365	9 026	(X)	3 298	3 487	(X)	1.91	1.90	4 403.0	1 735.9
Levittown CDP (part) †.....	12 918	12 548	(X)	4 601	4 192	(X)	2.40	2.33	5 537.2	1 972.2
Haycock township †.....	2 191	2 165	1 750	841	791	599	21.25	20.07	109.2	41.9
Hilltown township.....	12 102	10 582	9 326	4 370	3 659	3 099	26.91	26.91	449.7	162.4
Hulmeville borough.....	893	916	1 014	356	333	348	0.39	0.39	2 319.3	924.6
Ivyland borough †.....	492	490	661	199	192	203	0.31	0.31	1 600.3	647.3
Langhorne borough.....	1 981	1 361	1 697	649	545	559	0.49	0.49	4 016.3	1 315.8
Langhorne Manor borough.....	927	807	1 103	336	304	360	0.59	0.59	1 559.7	565.3
Lower Makefield township †.....	32 681	25 083	17 351	11 931	8 861	5 542	18.30	17.94	1 821.8	665.1
Woodside CDP.....	2 575	2 947	(X)	799	802	(X)	1.02	1.02	2 518.7	781.5
Lower Southampton township.....	19 276	19 860	18 305	7 333	7 263	6 185	6.68	6.68	2 887.7	1 098.6
Feasterville-Trevose CDP.....	6 525	6 696	(X)	2 650	2 690	(X)	1.33	1.33	4 909.4	1 993.8
Middletown township †.....	44 141	43 063	34 246	15 713	14 942	11 652	19.38	19.11	2 309.5	822.1
Levittown CDP (part) †.....	13 343	13 511	(X)	4 517	4 360	(X)	3.06	3.06	4 355.4	1 474.4
Woodbourne CDP.....	3 512	2 953	(X)	1 008	829	(X)	1.22	1.22	2 882.1	827.2
Millford township †.....	8 810	7 360	6 053	3 161	2 525	2 105	28.09	28.06	314.0	112.7
Morrisville borough †.....	10 023	9 765	9 845	4 313	4 185	3 919	1.97	1.77	5 659.0	2 435.1
New Britain borough †.....	3 125	2 174	2 519	930	828	711	1.27	1.27	2 454.1	730.3
New Britain township.....	10 698	9 099	7 415	3 969	3 284	2 394	15.25	14.70	727.6	270.0
Brittany Farms-Highlands CDP.....	3 268	2 747	(X)	1 441	1 146	(X)	1.20	1.20	2 729.6	1 203.6
New Hope borough.....	2 252	1 400	1 473	1 251	1 007	911	1.43	1.27	1 770.9	983.8
Newtown borough †.....	2 312	2 565	2 519	936	1 104	966	0.55	0.55	4 201.6	1 701.0
Newtown township †.....	18 206	13 685	4 527	6 848	5 329	1 564	11.96	11.96	1 522.6	572.7
Newtown Grant CDP.....	3 887	2 141	(X)	1 545	932	(X)	0.77	0.77	5 062.5	2 012.2
Nockamixon township †.....	3 517	3 229	2 787	1 411	1 260	1 042	22.59	22.19	158.5	63.6
Northampton township.....	39 384	35 406	27 392	13 138	11 486	7 333	26.11	25.83	1 524.7	508.6
Churchville CDP.....	4 469	4 255	(X)	1 375	1 180	(X)	2.04	2.02	2 215.2	681.6
Richboro CDP †.....	6 678	5 332	5 141	2 072	1 548	1 354	4.38	4.38	1 524.5	473.0
Village Shires CDP.....	4 137	4 364	(X)	1 751	1 770	(X)	1.19	1.19	3 477.5	1 471.9
Penndel borough †.....	2 420	2 703	2 703	927	988	996	0.44	0.44	5 541.5	2 122.7
Perkasie borough.....	8 828	7 878	5 241	3 378	3 089	2 084	2.60	2.59	3 408.9	1 304.4
Plumstead township †.....	11 409	6 289	5 153	4 103	2 295	1 907	27.21	27.16	420.1	151.1
Quakertown borough.....	8 931	8 982	8 867	3 631	3 625	3 596	2.02	2.02	4 424.7	1 798.9
Richland township †.....	9 920	8 560	6 286	3 877	3 344	2 531	20.51	20.47	484.7	189.4
Richlandtown borough.....	1 283	1 195	1 180	451	379	381	0.25	0.25	5 034.2	1 769.6
Riegelsville borough.....	863	912	993	403	404	393	1.05	0.99	867.8	405.3
Sellersville borough.....	4 564	4 479	3 143	1 827	1 703	1 153	1.18	1.16	3 934.1	1 574.8
Silverdale borough.....	1 001	881	499	329	309	177	0.45	0.45	2 220.0	729.7
Solebury township.....	7 743	5 998	4 827	3 207	2 503	1 917	27.24	26.64	290.6	120.4
Springfield township †.....	4 963	5 177	4 817	1 972	1 938	1 635	30.78	30.78	161.2	64.1
Telford borough (part).....	2 211	1 673	987	1 015	761	431	0.53	0.53	4 171.0	1 914.8
Tinicum township.....	4 206	4 167	3 533	1 834	1 709	1 371	31.18	30.20	139.3	60.7
Trumbauersville borough.....	1 059	894	781	382	292	261	0.43	0.43	2 475.2	892.8
Tullytown borough †.....	2 031	2 289	2 277	819	858	791	2.09	1.58	1 289.2	519.9
Upper Makefield township.....	7 180	5 949	4 577	2 598	2 024	1 478	21.55	20.93	343.1	124.1
Upper Southampton township.....	15 764	16 076	15 806	6 123	5 918	5 062	6.61	6.61	2 384.5	926.2
Warminster township †.....	31 383	32 832	35 463	11 644	11 207	10 655	10.25	10.25	3 061.0	1 135.7
Warminster Heights CDP.....	4 191	4 310	(X)	1 647	1 701	(X)	0.62	0.62	6 802.0	2 673.1
Warrington township.....	17 580	12 169	10 704	6 314	4 458	3 639	13.77	13.77	1 276.8	458.6
Warwick township.....	11 977	5 915	2 307	4 050	1 981	797	11.14	11.14	1 075.3	363.6
West Rockhill township †.....	4 233	4 518	3 776	1 701	1 684	1 328	16.38	16.30	259.7	104.4
Wrightstown township.....	2 839	2 426	2 207	986	863	780	9.96	9.93	286.0	99.3
Yardley borough †.....	2 498	2 288	2 533	1 209	1 085	1 114	1.01	0.92	2 729.0	1 320.8
<b>Butler County.....</b>	<b>174 083</b>	<b>152 013</b>	<b>147 912</b>	<b>69 868</b>	<b>59 061</b>	<b>53 024</b>	<b>794.79</b>	<b>788.53</b>	<b>220.8</b>	<b>88.6</b>
Adams township.....	6 774	3 911	3 816	2 544	1 418	1 251	22.65	22.63	299.3	112.4
Allegheny township.....	555	504	565	373	292	265	24.21	24.21	22.9	15.4
Brady township †.....	1 452	834	684	600	390	314	17.18	16.88	86.0	35.6
Bruin borough.....	534	646	722	228	262	269	1.73	1.73	308.8	131.8
Buffalo township.....	6 827	6 317	6 371	2 612	2 321	2 168	24.21	24.15	282.7	108.2
Butler city.....	15 121	15 714	17 026	7 402	7 414	7 490	2.69	2.69	5 611.	

**Table 5. Population and Housing Units: 1980 to 2000; and Area Measurements and Density: 2000—Con.**

[For information concerning historical counts, see "User Notes." Density computed using land area. For information on nonsampling error and definitions, see text]

State County County Subdivision Place	Population			Housing units			2000 area measurements in square miles		2000 average per square mile	
	2000	1990	1980	2000	1990	1980	Total area	Land area	Population	Housing units
<b>The State—Con.</b>										
Butler County—Con.										
Butler township †—Con.										
Meridian CDP .....	3 794	3 473	2 513	1 524	1 287	813	2.84	2.84	1 337.7	537.3
Oak Hills CDP .....	2 335	2 245	(X)	973	867	(X)	3.23	3.23	723.4	301.5
Callery borough .....	444	420	415	164	150	133	0.53	0.53	838.1	309.6
Center township † .....	8 182	6 239	6 224	3 482	2 436	2 227	24.48	24.45	334.7	142.4
Shanor-Northvue CDP .....	4 825	3 517	(X)	2 093	1 364	(X)	6.74	6.72	718.1	311.5
Cherry township .....	1 053	814	778	412	383	311	26.13	25.87	40.7	15.9
Cherry Valley borough .....	72	96	91	31	39	30	2.86	2.86	25.1	10.8
Chicora borough † .....	1 021	1 058	1 192	463	434	452	0.56	0.55	1 841.9	835.3
Clay township .....	2 628	2 360	2 102	1 036	898	792	25.16	25.16	104.5	41.2
Clearfield township .....	2 705	2 635	2 308	958	844	741	23.36	23.36	115.8	41.0
Clinton township .....	2 779	2 556	2 432	1 075	962	852	23.82	23.82	116.7	45.1
Concord township .....	1 493	1 336	1 367	602	549	464	24.90	24.88	60.0	24.2
Connoquenessing borough .....	564	507	539	204	191	190	1.43	1.43	395.4	143.0
Connoquenessing township .....	3 653	3 093	2 840	1 458	1 247	1 008	22.46	22.46	162.7	64.9
Cranberry township † .....	23 625	14 816	11 066	8 724	5 449	3 509	22.80	22.79	1 036.5	382.8
Ferriway CDP .....	12 188	9 072	3 843	4 338	3 130	1 137	5.33	5.33	2 286.9	814.0
Fox Run CDP † .....	3 044	2 384	(X)	1 057	768	(X)	2.40	2.40	1 266.5	439.8
Donegal township † .....	1 722	1 563	1 540	623	534	485	23.01	22.99	74.9	27.1
East Butler borough .....	679	725	799	302	286	289	1.04	1.04	650.4	289.3
Eau Claire borough .....	355	371	420	143	154	159	1.37	1.37	258.4	104.1
Evans City borough .....	2 009	2 054	2 299	850	861	875	0.81	0.81	2 476.1	1 047.6
Fairview borough † .....	220	224	226	79	81	81	0.14	0.14	1 613.5	579.4
Fairview township † .....	2 061	2 009	1 934	775	742	684	24.08	24.07	85.6	32.2
Forward township .....	2 687	2 339	2 146	1 089	1 013	797	23.45	23.33	115.2	46.7
Franklin township .....	2 292	2 156	2 254	912	806	754	22.40	20.77	110.3	43.9
Harmony borough † .....	937	1 054	1 334	434	432	505	0.38	0.38	2 468.0	1 143.1
Harrisville borough .....	883	862	1 033	346	315	355	0.82	0.82	1 079.5	423.0
Jackson township † .....	3 645	3 078	2 441	1 439	1 242	1 067	21.20	21.16	172.2	68.0
Jefferson township † .....	5 690	4 812	3 777	1 970	1 682	1 284	23.41	23.39	243.3	84.2
Karns City borough .....	244	226	354	96	83	128	0.38	0.38	645.8	254.1
Lancaster township .....	2 511	2 268	2 300	932	830	783	23.38	23.38	107.4	39.9
Marion township .....	1 330	1 113	1 204	550	473	441	25.47	25.47	52.2	21.6
Mars borough .....	1 746	1 713	1 803	715	672	659	0.45	0.45	3 906.5	1 599.7
Mercer township .....	1 183	1 110	1 103	503	443	408	12.74	12.73	92.9	39.5
Middlesex township .....	5 586	5 578	5 480	2 105	1 990	1 861	23.04	22.97	243.2	91.7
Muddy Creek township .....	2 267	2 139	1 832	941	827	643	23.83	23.83	103.9	43.1
Oakland township .....	3 074	2 820	2 767	1 168	973	878	23.23	22.93	134.1	50.9
Parker township .....	700	601	614	297	267	244	23.55	23.55	29.7	12.6
Penn township .....	5 210	5 080	5 219	1 980	1 829	1 726	24.16	24.15	215.8	82.0
Nixon CDP † .....	1 404	1 342	1 196	529	463	405	2.68	2.67	526.7	198.4
Petrolia borough .....	218	292	472	99	133	179	0.40	0.40	543.7	246.9
Portersville borough .....	268	307	320	109	115	117	0.82	0.82	328.4	133.6
Prospect borough .....	1 234	1 122	1 016	518	461	405	4.78	4.78	258.4	108.5
Saxonburg borough † .....	1 629	1 345	1 336	713	580	549	0.88	0.88	1 852.8	811.0
Seven Fields borough † .....	1 986	556	(X)	827	274	(X)	0.84	0.84	2 374.8	988.9
Slippery Rock borough .....	3 068	3 008	3 047	1 039	887	780	1.69	1.69	1 820.4	616.5
Slippery Rock township † .....	5 251	4 638	4 607	1 470	1 260	1 305	25.90	25.85	203.1	56.9
Summit township .....	4 728	4 284	4 628	1 755	1 557	1 509	22.34	22.29	212.1	78.7
Valencia borough .....	384	364	340	106	104	101	0.39	0.39	996.2	275.0
Venango township .....	732	707	667	348	308	242	20.75	20.75	35.3	16.8
Washington township .....	1 419	1 280	1 287	560	508	463	25.04	25.02	56.7	22.4
West Liberty borough .....	325	282	301	123	122	131	3.95	3.91	83.1	31.4
West Sunbury borough .....	104	177	203	47	73	84	0.10	0.10	1 021.8	461.8
Winfield township .....	3 585	3 162	3 278	1 381	1 141	1 110	24.42	24.42	146.8	56.6
Worth township .....	1 331	955	840	543	435	400	25.21	24.25	54.9	22.4
Zelienople borough .....	4 123	4 158	3 502	2 113	1 838	1 406	2.17	2.13	1 938.1	993.3
<b>Cambria County .....</b>	<b>152 598</b>	<b>163 062</b>	<b>183 263</b>	<b>65 796</b>	<b>67 388</b>	<b>67 135</b>	<b>693.43</b>	<b>688.02</b>	<b>221.8</b>	<b>95.6</b>
Adams township † .....	6 495	6 820	7 532	2 642	2 602	2 583	46.67	46.52	139.6	56.8
St. Michael-Sidman CDP .....	973	1 189	1 445	417	463	533	2.04	2.03	480.3	205.8
Salix-Beauty Line Park CDP † .....	1 259	1 257	(X)	483	443	(X)	0.97	0.97	1 298.3	498.1
Allegheny township .....	2 498	2 075	1 607	574	537	479	29.58	29.53	84.6	19.4
Ashville borough .....	279	306	383	122	122	137	0.18	0.18	1 585.4	693.3
Barr township .....	2 175	2 260	2 318	803	791	734	31.61	31.55	68.9	25.5
Blacklick township .....	2 200	2 206	2 364	897	805	766	31.17	31.12	70.7	28.8
Brownstown borough .....	883	937	1 077	372	393	385	0.25	0.25	3 467.6	1 460.9
Cambria township † .....	6 323	6 357	7 254	2 105	2 050	2 042	49.58	49.26	128.4	42.7
Colver CDP † .....	1 035	1 024	1 165	445	432	451	1.24	1.24	837.3	360.0
Carrolltown borough .....	1 049	1 286	1 395	440	478	482	0.66	0.66	1 583.8	664.3
Cassandra borough .....	136	192	238	57	74	104	0.08	0.08	1 812.3	759.6
Chest township .....	346	312	295	144	105	115	29.35	29.30	11.8	4.9
Chest Springs borough .....	110	166	198	50	68	70	0.23	0.23	476.9	216.8
Clearfield township † .....	1 680	1 749	1 649	627	608	517	30.94	30.94	54.3	20.3
Conemaugh township † .....	2 145	2 399	2 690	889	927	907	11.42	11.30	189.8	78.7
Cresson borough .....	1 631	1 784	2 184	786	779	857	0.49	0.49	3 297.7	1 589.2
Cresson township .....	4 055	3 284	2 739	1 129	917	816	11.85	11.83	342.8	95.5
Croyle township † .....	2 233	2 451	2 550	862	871	801	18.32	18.27	122.2	47.2
Daisytown borough .....	356	367	421	145	144	132	0.28	0.28	1 280.6	521.6
Dale borough .....	1 503	1 642	1 906	745	799	794	0.18	0.18	8 516.1	4 221.2
Dean township † .....	408	398	480	186	186	189	20.66	20.66	19.7	9.0
East Carroll township † .....	1 798	1 951	2 089	664	690	675	25.30	25.29	71.1	26.3
East Conemaugh borough .....	1 291	1 470	2 128	679	723	826	0.29	0.28	4 588.9	2 413.5
East Taylor township .....	2 726	3 073	3 276	1 128	1 201	1 144	9.25	8.96	304.1	125.9
Ebensburg borough † .....	3 091	3 872	4 096	1 474	1 643	1 620	1.74	1.70	1 816.0	866.0
Ehrenfeld borough .....	234	307	360	97	108	125	0.41	0.39	600.5	248.9
Elder township .....	990	1 185	1 272	397	403	417	12.99	12.99	76.2	30.6
Ferndale borough .....	1 834	2 020	2 204	849	883	887	0.39	0.35	5 198.2	2 406.3
Franklin borough .....	442	565	559	228	263	236	0.57	0.55	798.7	412.0
Gallitzin borough .....	1 756	2 003	2 315	763	845	870	0.73	0.73	2 396.0	1 041.1
Gallitzin township † .....	1 310	1 289	1 250	471	445	409	16.97	16.97	77.2	27.8
Geistown borough † .....	2 555	2 750	3 304	1 160	1 135	1 257	1.08	1.08	2 364.1	1 073.3
Hastings borough .....	1 398	1 431	1 574	603	587	588	0.56	0.56	2 484.1	1 071.5
Jackson township .....	4 925	5 213	5 477	2 025	1 996	1 849	48.38	48.33	101.9	41.9
Vinco CDP † .....	1 429	1 586	(X)	611	613	(X)	4.00	4.00	357.4	152.8
Johnstown city .....	23 906	28 124	35 496	12 802	14 663	15 171	6.08	5.83	4 097.0	2 194.0
Lilly borough .....	948	1 162	1 462	439	452	496	0.49	0.49	1 952.4	904.1
Lorain borough † .....	747	823	989	365	360	400	0.33	0.33	2 244.7	1 096.8
Loretto borough .....	1 190	1 072	1 395	153	168	192	1.02	1.02	1 167.3	150.1
Lower Yoder township † .....	3 029	3 339	4 026	1 508	1 543	1 517				

**Table 5. Population and Housing Units: 1980 to 2000; and Area Measurements and Density: 2000—Con.**

[For information concerning historical counts, see "User Notes." Density computed using land area. For information on nonsampling error and definitions, see text]

State County County Subdivision Place	Population			Housing units			2000 area measurements in square miles		2000 average per square mile	
	2000	1990	1980	2000	1990	1980	Total area	Land area	Population	Housing units
<b>The State—Con.</b>										
<b>Cambria County—Con.</b>										
Middle Taylor township .....	792	802	1 019	331	305	359	4.93	4.81	164.6	68.8
Munster township .....	675	688	675	240	216	197	14.19	14.13	47.8	17.0
Nanty-Glo borough .....	3 054	3 190	3 936	1 362	1 296	1 389	1.84	1.83	1 670.1	744.8
Northern Cambria borough † .....	4 199	(X)	(X)	1 954	(X)	(X)	3.00	3.00	1 401.9	652.4
Patton borough † .....	2 023	2 206	2 441	980	961	954	0.99	0.99	2 033.3	985.0
Portage borough .....	2 837	3 105	3 510	1 367	1 380	1 374	0.67	0.67	4 262.7	2 054.0
Portage township .....	3 906	4 089	4 507	1 552	1 546	1 547	24.43	24.32	160.6	63.8
Spring Hill CDP .....	970	1 014	1 278	408	406	432	1.02	1.02	951.1	400.0
Reade township .....	1 764	1 716	1 895	726	767	787	39.01	38.99	45.2	18.6
Richland township † .....	12 598	12 731	12 899	4 994	4 743	4 299	20.00	19.96	631.2	250.2
Belmont CDP (part) † .....	2 020	2 247	2 296	876	900	823	1.18	1.17	1 729.2	749.9
Sankertown borough .....	680	770	804	265	281	276	0.28	0.28	2 434.4	948.7
Scalp Level borough .....	851	1 158	1 186	375	476	423	0.62	0.62	1 368.5	603.0
South Fork borough † .....	1 138	1 197	1 401	484	500	522	0.55	0.52	2 208.1	939.1
Southmont borough .....	2 262	2 415	2 683	1 021	1 072	1 027	1.05	1.05	2 151.1	970.9
Stonycreek township † .....	3 204	3 654	4 430	1 599	1 629	1 646	3.43	3.38	947.6	472.9
Belmont CDP (part) † .....	826	937	1 146	474	460	428	0.64	0.64	1 291.2	740.9
Summerhill borough .....	521	614	725	227	251	252	0.32	0.32	1 647.5	717.8
Summerhill township † .....	2 724	2 847	2 762	1 097	1 086	970	29.54	28.87	94.3	38.0
Beaverdale-Lloydell CDP † .....	1 230	1 278	1 187	541	537	483	1.35	1.35	912.7	401.4
Susquehanna township .....	2 198	2 299	2 672	898	915	938	27.68	27.68	79.4	32.4
Tunnelhill borough (part) .....	291	259	359	144	112	142	0.22	0.22	1 321.5	654.0
Upper Yoder township † .....	5 862	5 435	6 138	2 275	2 187	2 097	11.92	11.88	493.6	191.6
Elim CDP † .....	4 175	3 861	4 669	1 669	1 641	1 603	2.05	2.00	2 082.5	832.5
Vintondale borough .....	528	582	697	231	248	269	0.50	0.46	1 143.7	500.4
Washington township .....	921	929	901	370	349	306	12.95	12.93	71.2	28.6
West Carroll township .....	1 445	1 524	1 834	570	575	592	10.67	10.67	135.5	53.4
Westmont borough † .....	5 523	5 789	6 113	2 376	2 413	2 342	2.37	2.37	2 330.0	1 002.4
West Taylor township .....	862	995	1 150	392	407	406	5.99	5.87	146.9	66.8
White township .....	813	553	535	490	266	314	22.61	20.19	40.3	24.3
Wilmore borough .....	252	277	299	96	104	107	0.34	0.34	745.7	284.1
<b>Cameron County</b>										
Driftwood borough .....	103	116	163	88	89	93	1.88	1.79	57.5	49.1
Emporium borough .....	2 526	2 511	2 837	1 215	1 220	1 282	0.73	0.73	3 460.2	1 664.4
Gibson township .....	222	215	214	578	526	487	95.25	94.50	2.3	6.1
Grove township .....	129	168	177	749	685	725	73.96	73.49	1.8	10.2
Lumber township .....	241	195	216	368	299	291	51.50	51.39	4.7	7.2
Portage township .....	258	211	304	136	128	145	18.13	18.11	14.2	7.5
Shippertown borough .....	2 495	2 495	2 763	1 458	1 452	1 407	157.15	157.15	15.9	9.3
<b>Carbon County †</b>										
Banks township .....	58 802	56 846	53 285	30 492	27 380	23 190	387.23	381.04	154.3	80.0
Tresckow CDP † .....	1 359	1 485	1 696	620	619	648	10.99	10.99	123.6	56.4
Beaver Meadows borough .....	964	1 033	1 128	415	419	425	1.82	1.82	530.3	228.3
Bowmanstown borough .....	968	985	1 078	458	427	462	0.26	0.26	3 746.4	1 772.6
East Penn township † .....	895	888	1 078	417	371	432	0.81	0.77	1 156.2	538.7
East Side borough .....	2 461	2 091	1 874	996	775	672	22.55	22.42	109.8	44.4
Franklin township .....	290	330	302	146	149	141	1.20	1.19	242.7	122.2
Weissport East CDP .....	4 243	3 706	3 402	1 819	1 442	1 250	15.10	14.56	291.4	124.9
Jim Thorpe borough .....	1 936	1 843	1 909	860	750	717	2.09	2.09	927.4	412.0
Kidder township .....	4 804	5 048	5 263	2 193	2 098	2 015	14.77	14.47	332.1	151.6
Lansford borough † .....	1 185	1 319	946	2 197	2 045	1 252	69.78	69.00	17.2	31.8
Lausanne township .....	4 230	4 583	4 466	2 228	2 215	2 099	1.56	1.56	2 710.0	1 427.4
Lehigh township .....	218	237	196	109	101	88	5.78	5.78	37.7	16.9
Lehighon township .....	527	500	458	237	216	197	26.57	26.25	20.1	9.0
Lower Towamensing township † .....	5 537	5 914	5 826	2 546	2 469	2 270	1.75	1.71	3 230.8	1 485.6
Mahoning township .....	3 173	2 948	2 669	1 296	1 123	975	21.16	21.10	150.4	61.4
Nesquehoning borough .....	3 978	4 198	3 853	1 693	1 617	1 453	23.69	23.61	168.5	71.7
Packer township .....	3 288	3 364	3 346	1 599	1 527	1 436	21.58	21.16	155.4	75.6
Palmerton borough † .....	986	918	813	407	356	279	28.79	28.79	34.2	14.1
Parryville borough .....	5 248	5 394	5 455	2 365	2 254	2 218	2.52	2.49	2 109.1	950.5
Penn Forest township † .....	478	488	481	222	202	199	1.65	1.63	293.2	136.2
Summit Hill borough † .....	5 439	2 895	1 368	4 806	3 484	1 722	75.38	74.20	73.3	64.8
Towamensing township † .....	2 974	3 332	3 418	1 451	1 431	1 358	9.41	8.91	333.7	162.8
Weatherly borough .....	3 475	3 111	1 920	1 458	1 272	732	28.76	27.02	128.6	54.0
Weissport borough .....	2 612	2 640	2 891	1 033	994	1 077	3.01	3.01	866.8	342.8
Centre County	135 758	124 812	112 760	53 161	46 195	39 564	1 111.85	1 107.53	122.6	48.0
Bellefonte borough .....	6 395	6 358	6 300	2 953	2 772	2 571	1.82	1.82	3 510.1	1 620.8
Benner township † .....	5 217	5 111	3 464	1 386	1 307	968	28.51	28.51	183.0	48.6
Pleasant Gap CDP (part) .....	7	11	39	3	4	13	0.07	0.07	96.6	41.4
Boggs township † .....	2 834	2 686	2 246	1 162	998	807	55.34	55.20	51.3	21.1
Burnside township .....	410	390	471	325	243	280	86.13	85.23	4.8	3.8
Pine Glen CDP † .....	210	(X)	(X)	105	(X)	(X)	1.53	1.53	137.0	68.5
Centre Hall borough .....	1 079	1 203	1 233	514	497	471	0.62	0.62	1 752.2	834.7
College township † .....	8 489	7 677	6 239	3 213	2 689	2 011	18.31	18.31	463.6	175.5
Boalsburg CDP (part) † .....	—	(X)	(X)	—	2	(X)	0.03	0.03	—	—
Houserville CDP † .....	1 809	(X)	(X)	708	(X)	(X)	1.09	1.09	1 655.0	647.7
Lemont CDP † .....	2 116	(X)	(X)	867	(X)	(X)	1.24	1.24	1 703.1	697.8
Curtin township .....	551	516	533	339	309	208	44.21	44.21	12.5	7.7
Ferguson township † .....	14 063	9 368	8 105	5 699	3 789	3 125	48.07	48.07	292.6	118.6
Park Forest Village CDP (part) † .....	4 880	2 476	(X)	1 920	1 016	(X)	1.05	1.05	4 636.5	1 824.2
Pine Grove Mills CDP † .....	1 141	1 129	1 030	489	431	395	4.35	4.35	262.6	112.5
Ramblewood CDP .....	1 054	1 104	(X)	385	367	(X)	6.64	6.64	158.8	58.0
Gregg township .....	2 119	1 805	1 778	927	776	671	45.50	45.49	46.6	20.4
Spring Mills CDP † .....	289	(X)	(X)	110	(X)	(X)	0.46	0.46	622.2	236.8
Haines township .....	1 479	1 315	1 217	669	573	547	57.78	57.78	25.6	11.6
Aaronsburg CDP † .....	485	(X)	(X)	209	(X)	(X)	0.52	0.52	931.1	401.2
Woodward CDP † .....	126	(X)	(X)	69	(X)	(X)	0.90	0.90	140.4	76.9
Halfmoon township .....	2 357	1 469	717	802	503	268	22.64	22.64	104.1	35.4
Stormstown CDP † .....	1 602	(X)	(X)	528	(X)	(X)	3.52	3.52	455.2	150.0
Harris township .....	4 657	4 167	3 415	1 855	1 654	1 298	31.93	31.93	145.9	58.1
Boalsburg CDP (part) † .....	3 578	2 201	2 295	1 382	851	858	6.14	6.14	582.8	225.1
Howard borough .....	699	749	838	295	287	296	0.35	0.35	2 022.3	853.5
Howard township † .....	924	1 004	931	375	360	322	20.02	18.38	50.3	20.4
Huston township † .....	1 311	1 282	1 222	547	532	422	26.01	26.01	50.4	21.0
Julian CDP † .....	152	(X)	(X)	61	(X)	(X)	0.14	0.14	1 057.4	424.4
Liberty township .....	1 830	1 747	1 618	825	695	601	22.86	21.81	83.9	37.8
Blanchard CDP † .....	621	(X)	(X)	255	(X)	(X)	1.20	1.20	517.7	212.6
Monument CDP † .....	133	(X)	(X)	55	(X)	(X)	0.19	0.19	697.5	288.4

**Table 5. Population and Housing Units: 1980 to 2000; and Area Measurements and Density: 2000—Con.**

[For information concerning historical counts, see "User Notes." Density computed using land area. For information on nonsampling error and definitions, see text]

State County County Subdivision Place	Population			Housing units			2000 area measurements in square miles		2000 average per square mile	
	2000	1990	1980	2000	1990	1980	Total area	Land area	Population	Housing units
<b>The State—Con.</b>										
Centre County—Con.										
Marion township	978	730	661	339	247	216	21.94	21.94	44.6	15.5
Miles township	1 573	1 494	1 375	693	621	555	62.74	62.74	25.1	11.0
Madisonburg CDP †	135	(X)	(X)	56	(X)	(X)	0.12	0.12	1 085.2	450.2
Rebersburg CDP †	492	(X)	(X)	190	(X)	(X)	1.51	1.51	325.3	125.6
Milesburg borough †	1 187	1 144	1 309	482	464	478	0.45	0.45	2 646.1	1 074.5
Millheim borough	749	847	800	333	357	339	1.31	1.31	572.6	254.6
Patton township †	11 420	9 971	7 409	4 974	4 335	3 124	24.84	24.82	460.1	200.4
Park Forest Village CDP (part) †	3 950	4 227	(X)	1 553	1 640	(X)	1.33	1.33	2 977.4	1 170.6
Penn township	1 044	935	853	533	445	505	28.21	28.17	37.1	18.9
Coburn CDP †	145	(X)	(X)	62	(X)	(X)	0.22	0.22	665.8	284.7
Philipsburg borough †	3 056	† 3 035	3 533	1 527	† 1 523	1 578	0.82	0.82	3 727.0	1 862.3
Port Matilda borough	638	669	647	274	269	251	0.55	0.55	1 169.4	502.2
Potter township	3 339	3 020	2 643	1 467	1 331	1 107	58.24	58.10	57.5	25.2
Rush township †	3 466	† 3 424	3 434	1 687	† 1 585	1 464	149.01	148.65	23.3	11.3
North Philipsburg CDP †	697	(X)	(X)	285	(X)	(X)	0.74	0.74	945.6	386.6
Sandy Ridge CDP †	340	(X)	(X)	140	(X)	(X)	0.64	0.64	533.9	219.8
Snow Shoe borough	771	800	852	305	301	299	0.59	0.59	1 297.0	513.1
Snow Shoe township	1 760	1 756	1 878	858	785	707	83.08	83.07	21.2	10.3
Clarence CDP †	577	(X)	(X)	246	(X)	(X)	1.65	1.65	350.6	149.5
South Philipsburg borough †	438	438	523	183	171	179	0.26	0.26	1 675.1	699.9
Spring township †	6 117	† 5 318	5 006	2 559	† 2 101	1 843	25.85	25.85	236.6	99.0
Pleasant Gap CDP (part) †	1 604	1 688	1 820	746	720	694	1.51	1.51	1 064.6	495.1
State College borough †	38 420	† 38 981	36 130	12 488	11 623	10 135	4.54	4.54	8 459.3	2 749.6
Taylor township	741	714	657	333	277	262	30.42	30.42	24.4	10.9
Union township	1 200	895	1 139	506	345	432	46.45	46.45	25.8	10.9
Unionville borough	313	284	361	127	124	123	0.26	0.26	1 182.4	479.8
Walker township	3 299	2 801	2 655	1 257	1 028	888	40.52	40.52	81.4	31.0
Zion CDP	2 054	1 573	(X)	759	544	(X)	13.09	13.09	156.9	58.0
Worth township	835	709	568	350	279	213	21.68	21.68	38.5	16.1
Chester County †	433 501	376 396	316 660	163 773	139 597	110 183	759.81	755.97	573.4	216.6
Atglen borough	1 217	825	669	429	301	262	0.88	0.88	1 377.2	485.5
Avondale borough	1 108	954	891	361	347	324	0.49	0.49	2 248.7	732.7
Birmingham township	4 221	2 636	1 584	1 413	866	492	6.48	6.40	659.3	220.7
Caln township	11 916	11 997	9 639	4 535	4 268	3 234	8.77	8.76	1 360.6	517.8
Thorndale CDP †	3 561	3 518	(X)	1 418	1 321	(X)	1.83	1.82	1 953.2	777.8
Charlestown township †	4 051	2 754	2 770	1 397	876	806	12.55	12.53	323.3	111.5
Coatesville city	10 838	11 038	10 698	4 360	4 391	4 182	1.87	1.85	5 848.8	2 352.9
Downingtown borough	7 589	7 749	7 650	3 197	3 157	3 043	2.19	2.19	3 473.2	1 463.2
East Bradford township †	9 405	6 440	3 219	3 150	2 267	1 108	15.05	15.03	625.6	209.5
East Brandywine township	5 822	5 179	4 690	2 035	1 749	1 482	11.39	11.39	511.3	178.7
East Caln township	2 857	2 619	2 187	1 276	1 082	803	3.69	3.63	786.6	351.3
East Coventry township	4 566	4 500	4 085	1 684	1 559	1 347	10.96	10.78	423.4	156.2
East Fallowfield township †	5 157	4 433	3 962	1 860	1 531	1 361	15.68	15.68	328.9	118.6
East Goshen township †	16 824	15 138	10 021	7 496	6 535	3 945	10.16	10.13	1 660.5	739.8
East Marlborough township	6 317	4 781	3 953	2 188	1 682	1 247	15.62	15.62	109.5	140.1
East Nantmeal township	1 787	1 448	1 222	587	514	363	16.40	16.39	104.1	35.8
East Nottingham township †	5 516	3 841	3 111	1 837	1 288	1 063	20.06	20.03	275.3	91.7
East Pikeland township	6 551	5 825	4 410	2 604	2 014	1 465	8.91	8.79	745.1	296.2
Easttown township	10 270	9 570	9 064	3 862	3 491	2 937	8.23	8.22	1 248.8	469.6
Devon-Berwyn CDP	5 067	5 019	5 246	2 035	1 935	1 746	2.50	2.50	2 028.1	814.5
East Vincent township	5 493	4 161	4 739	1 960	1 550	1 360	13.69	13.53	405.9	144.8
East Whiteland township	9 333	8 398	8 468	3 460	3 001	2 732	11.03	11.00	848.6	314.6
Elk township	1 485	1 129	750	527	399	270	10.23	10.23	145.2	51.5
Elverson borough	959	470	530	460	180	193	1.00	1.00	961.2	461.1
Franklin township	3 850	2 779	1 920	1 237	942	649	13.25	13.25	290.7	93.4
Highland township	1 125	1 199	1 244	459	442	414	17.22	17.22	65.3	26.7
Honey Brook borough	1 287	1 184	1 164	500	486	454	0.49	0.49	2 616.7	1 016.6
Honey Brook township	6 278	5 449	4 128	2 134	1 802	1 264	25.40	25.11	250.0	85.0
Kennett township	6 451	4 624	4 201	2 526	1 835	1 516	15.57	15.55	414.9	162.5
Kennett Square borough	5 273	5 218	4 715	1 967	1 984	1 824	1.13	1.13	4 679.2	1 745.5
London Britain township	2 797	2 671	1 546	979	901	501	9.87	9.87	283.4	99.2
Londonderry township	1 632	1 243	1 293	539	448	386	11.34	11.33	144.0	47.6
London Grove township	5 265	3 922	3 531	1 698	1 310	1 115	17.22	17.21	305.9	98.7
Lower Oxford township †	4 319	3 264	2 836	1 018	809	715	18.55	18.21	237.2	55.9
Malvern borough	3 059	2 944	2 999	1 419	1 319	1 228	1.25	1.25	2 444.6	1 134.0
Modena borough	610	563	672	211	206	215	0.33	0.33	1 847.4	639.0
New Garden township	9 083	5 430	4 790	2 831	1 778	1 549	16.19	16.14	562.9	175.5
Toughkenamon CDP	1 375	1 273	1 111	384	366	344	2.09	2.08	660.3	184.4
Newlin township	1 150	1 092	725	446	411	242	12.00	11.98	96.0	37.2
New London township	4 583	2 721	1 312	1 390	922	448	11.86	11.86	386.5	117.2
North Coventry township †	7 381	7 506	7 164	3 114	2 896	2 671	13.57	13.40	550.7	232.4
Kenilworth CDP †	1 576	1 890	1 686	711	733	643	1.72	1.70	924.4	417.0
South Pottstown CDP †	2 135	1 966	2 120	1 046	932	937	1.62	1.55	1 373.0	672.7
Oxford borough	4 315	3 769	3 633	1 825	1 613	1 512	1.91	1.91	2 254.6	953.6
Parkesburg borough	3 373	2 981	2 578	1 321	1 155	1 025	1.25	1.25	2 706.8	1 060.1
Penn township	2 812	2 257	1 888	1 093	848	671	9.59	9.59	293.2	114.0
Pennsbury township	3 500	3 326	2 604	1 438	1 141	928	10.02	9.91	353.0	145.0
Phoenixville borough †	14 788	15 066	14 165	6 793	6 623	5 718	3.75	3.75	4 120.0	1 892.6
Pocopson township	3 350	3 266	2 331	890	830	579	8.40	8.28	404.4	107.4
Sadsbury township †	2 582	2 510	2 398	1 025	915	881	6.25	6.25	413.3	164.1
Schuylkill township †	6 960	5 538	5 993	2 652	2 115	2 024	8.89	8.57	812.2	309.5
South Coatesville borough †	997	1 026	1 359	419	411	489	1.70	1.70	586.2	246.3
South Coventry township †	1 895	1 682	1 556	721	662	534	7.47	7.47	253.6	96.5
Spring City borough	3 305	3 433	3 389	1 508	1 474	1 424	0.82	0.82	4 321.9	1 972.0
Thornbury township	2 678	1 131	1 323	1 095	388	335	3.91	3.91	684.8	280.0
Tredyffrin township †	29 062	28 028	23 019	12 551	11 924	8 845	19.86	19.84	1 464.9	632.6
Chesterbrook CDP †	4 625	4 561	(X)	2 413	2 396	(X)	1.61	1.61	2 871.7	1 498.3
Paoli CDP (part)	2 545	2 355	2 253	1 212	1 046	866	0.82	0.82	3 109.3	1 480.7
Upper Oxford township	2 095	1 615	1 332	743	552	420	16.79	16.79	124.8	44.3
Upper Uwchlan township	6 850	4 396	1 805	2 167	1 390	584	11.60	10.75	637.2	201.6
Uwchlan township	16 576	12 999	8 364	6 030	4 743	2 744	10.45	10.44	1 587.1	577.4
Lionville-Marchwood CDP †	6 298	6 468	(X)	2 645	2 548	(X)	2.48	2.48	2 542.9	1 068.0
Valley township †	5 116	4 007	3 598	1 974	1 509	1 258	5.97	5.97	857.1	330.7
Wallace township	3 240	2 541	1 881	1 045	780	568	12.08	12.03	269.3	86.9
Warwick township	2 556	2 575	2 350	1 033	976	841	19.18	19.18	133.2	53.8
West Bradford township	10 775	10 406	7 343	3 464	3 217	2 201	18.62	18.56	580.5	186.6
West Brandywine township	7 153	5 984	4 068	2 610	2 062	1 388	13.41	13.38	534.5	195.0
West Caln township	7 054	6 143	4 958	2 458	2 075	1 622	21.84	21.75	324.3	113.0
West Chester borough	17 861	18 041	17 435	6 541	6 457	6 070	1.84	1.84	9 703.3	3 553.5

**Table 5. Population and Housing Units: 1980 to 2000; and Area Measurements and Density: 2000—Con.**

[For information concerning historical counts, see "User Notes." Density computed using land area. For information on nonsampling error and definitions, see text]

State County County Subdivision Place	Population			Housing units			2000 area measurements in square miles		2000 average per square mile	
	2000	1990	1980	2000	1990	1980	Total area	Land area	Population	Housing units
<b>The State—Con.</b>										
Chester County †—Con.										
West Fallowfield township .....	2 485	2 342	2 122	858	792	682	18.07	18.07	137.5	47.5
West Goshen township † .....	20 495	18 082	16 164	7 703	6 802	5 719	12.03	11.92	1 719.6	646.3
West Goshen CDP † .....	8 472	8 948	7 998	3 376	3 431	2 932	3.18	3.18	2 663.7	1 061.5
West Grove borough .....	2 652	2 128	1 820	889	780	667	0.63	0.63	4 177.6	1 400.4
West Marlborough township .....	859	874	941	375	374	355	17.13	17.13	50.1	21.9
West Nantmeal township .....	2 031	1 958	1 766	745	659	521	13.47	13.42	151.4	55.5
West Nottingham township † .....	2 634	2 183	2 030	1 007	805	674	13.91	13.87	189.9	72.6
West Pikeland township .....	3 551	2 323	1 536	1 240	837	545	9.99	9.97	356.3	124.4
West Sadsbury township .....	2 444	2 160	1 728	818	690	532	10.67	10.67	229.1	76.7
Westtown township † .....	10 352	9 937	6 774	3 795	3 279	2 028	8.75	8.73	1 185.5	434.6
West Vincent township .....	3 170	2 262	1 992	1 121	846	686	17.78	17.75	178.6	63.2
West Whiteland township .....	16 499	12 403	9 581	6 748	4 900	3 158	12.98	12.96	1 273.0	520.7
Exton CDP .....	4 267	2 550	1 853	2 128	1 277	747	3.18	3.18	1 341.6	669.1
Willistown township † .....	10 011	9 380	8 284	3 932	3 434	2 745	18.23	18.23	549.0	215.6
Paoli CDP (part) .....	2 880	3 248	3 024	1 256	1 183	1 085	1.18	1.18	2 434.1	1 061.5
Clarion County .....	41 765	41 699	43 362	19 426	18 022	17 200	608.95	602.44	69.3	32.2
Ashland township .....	1 081	1 019	1 048	434	398	377	22.57	22.55	47.9	19.2
Beaver township .....	1 753	1 840	1 900	793	747	689	33.88	33.70	52.0	23.5
Brady township .....	62	78	94	29	38	47	2.19	1.66	37.4	17.5
Callensburg borough .....	224	205	248	100	91	101	0.15	0.15	1 489.9	665.1
Clarion borough .....	6 185	6 457	6 198	2 192	1 917	1 676	1.52	1.49	4 142.8	1 468.2
Clarion township † .....	3 273	3 306	3 313	1 599	1 357	1 133	31.67	31.48	104.0	50.8
East Brady borough .....	1 038	1 047	1 153	542	524	498	1.14	0.84	1 233.6	644.1
Elk township .....	1 519	1 526	1 615	627	611	553	31.33	31.33	48.5	20.0
Emlenton borough (part) .....	10	10	13	4	3	4	0.09	0.09	110.4	44.2
Farmington township † .....	1 986	1 927	1 914	1 750	1 590	1 582	62.57	62.40	31.8	28.0
Foxburg borough .....	275	262	289	116	119	124	0.44	0.32	859.3	362.5
Hawthorn borough .....	587	528	547	220	216	218	1.11	1.11	529.9	198.6
Highland township † .....	633	573	551	365	361	309	19.31	18.95	33.4	19.3
Knox borough .....	1 176	1 182	1 364	570	538	526	0.57	0.57	2 056.0	996.5
Knox township † .....	1 045	1 281	1 244	443	442	394	17.19	17.19	60.8	25.8
Licking township .....	479	483	585	235	210	215	17.84	17.45	27.5	13.5
Limestone township .....	1 773	1 686	1 558	725	647	581	37.65	37.65	47.1	19.3
Madison township .....	1 442	1 423	1 524	628	598	593	27.93	27.13	53.1	23.1
Millcreek township .....	415	407	371	496	455	470	29.25	28.94	14.3	17.1
Monroe township .....	1 587	1 314	1 247	648	527	461	29.73	29.47	53.9	22.0
New Bethlehem borough .....	1 057	1 151	1 441	575	590	651	0.48	0.48	2 217.9	1 206.5
Paint township .....	1 778	1 730	1 681	758	702	704	20.81	20.47	86.8	37.0
Perry township .....	1 064	1 076	1 295	539	517	505	30.27	28.97	36.7	18.6
Piney township .....	516	515	479	162	155	152	17.92	17.81	29.0	9.1
Porter township .....	1 466	1 564	1 657	603	599	587	44.49	44.47	33.0	13.6
Redbank township .....	1 502	1 576	1 735	615	612	622	30.12	30.12	49.9	20.4
Richland township † .....	553	490	541	279	246	226	15.74	15.09	36.6	18.5
Rimersburg borough .....	1 051	1 053	1 096	472	468	464	0.35	0.35	2 961.0	1 329.8
St. Petersburg borough † .....	405	349	452	168	163	178	0.34	0.34	1 189.8	493.6
Salem township .....	852	893	906	349	345	349	16.27	16.08	53.0	21.7
Shippensburg borough .....	505	474	558	226	212	213	0.41	0.41	1 241.8	555.7
Sligo borough .....	728	706	798	300	294	314	1.43	1.43	509.9	210.1
Strattanville borough † .....	542	490	555	254	233	222	0.53	0.53	1 013.6	475.0
Toby township .....	1 166	1 153	1 314	501	471	499	29.12	28.91	40.3	17.3
Washington township .....	2 037	1 925	2 078	1 109	1 026	963	32.52	32.51	62.6	34.1
Clearfield County .....	83 382	78 097	83 578	37 855	34 300	33 209	1 153.80	1 147.32	72.7	33.0
Beccaria township † .....	1 835	1 917	2 102	811	832	832	36.31	36.31	50.5	24.0
Bell township † .....	825	924	889	452	440	306	56.94	56.80	14.5	8.0
Bigler township .....	1 368	1 391	1 604	647	653	665	24.79	24.79	55.2	26.1
Bloom township † .....	412	454	500	220	191	193	18.91	18.89	21.8	11.6
Boggs township .....	1 837	1 907	1 924	791	730	680	36.36	36.27	50.7	21.8
Bradford township .....	3 314	2 504	3 374	1 296	945	1 134	38.77	38.27	86.6	33.9
Brady township † .....	2 010	2 023	1 998	825	764	746	37.46	37.44	53.7	22.0
Brisbin borough .....	413	369	387	181	152	156	0.63	0.63	655.2	287.1
Burnside borough .....	283	350	347	115	122	138	1.68	1.68	168.8	68.6
Burnside township .....	1 128	1 137	1 246	530	476	449	44.27	44.27	25.5	12.0
Chest township .....	547	565	611	252	241	239	35.77	35.76	15.3	7.0
Chester Hill borough .....	918	945	1 054	434	407	397	0.50	0.50	1 852.6	875.9
Clearfield borough .....	6 631	6 633	7 580	3 326	3 233	3 314	1.89	1.82	3 649.7	1 830.6
Coalport borough † .....	490	578	739	260	270	308	0.38	0.38	1 273.9	675.9
Cooper township .....	2 731	2 590	2 819	1 211	1 109	1 089	40.86	40.62	67.2	29.8
Covington township .....	621	648	669	431	297	323	52.52	52.37	11.9	8.2
Curwensville borough .....	2 650	2 924	3 116	1 254	1 263	1 247	2.34	2.25	1 178.4	557.7
Decatur township † .....	2 974	3 004	3 395	1 316	1 220	1 214	38.14	38.14	78.0	34.5
DuBois city † .....	8 123	8 286	9 290	3 856	3 858	3 856	3.35	3.34	4 429.8	1 183.4
Falls Creek borough (part) † .....	44	54	50	18	22	20	0.04	0.04	1 096.6	448.6
Ferguson township † .....	410	437	411	200	188	162	23.75	23.59	17.4	8.5
Girard township .....	674	630	691	496	397	375	63.63	63.36	10.6	7.8
Glen Hope borough .....	149	187	206	59	63	64	2.07	2.07	72.0	28.5
Goshen township † .....	496	346	492	331	261	280	49.42	49.22	10.1	6.7
Graham township † .....	1 236	1 231	1 211	549	447	393	30.42	30.18	40.9	18.2
Grampian borough † .....	441	395	464	177	175	177	0.30	0.30	1 486.0	596.4
Greenwood township † .....	424	416	424	174	197	174	20.07	19.81	21.4	10.8
Gulich township .....	1 275	1 192	1 291	616	570	559	20.07	20.06	63.6	30.7
Houtzdale borough † .....	941	1 204	1 222	432	579	510	0.35	0.35	2 682.2	1 231.4
Huston township .....	1 468	1 352	1 390	985	874	830	63.65	63.62	23.1	15.5
Irvona borough † .....	680	666	644	258	262	232	0.64	0.64	1 069.2	405.7
Jordan township .....	543	533	580	259	218	225	24.21	24.20	22.4	10.7
Karhausen township .....	811	547	631	359	329	352	36.24	35.64	22.8	10.1
Knox township .....	705	704	784	356	311	310	25.28	25.28	27.9	14.1
Lawrence township † .....	7 712	8 000	8 563	3 401	3 204	3 195	83.11	83.11	92.8	40.9
Hyde CDP † .....	1 491	1 643	1 791	697	666	618	1.66	1.66	900.7	421.0
Plymptonville CDP .....	1 040	1 074	1 225	495	483	498	1.31	1.31	796.4	379.1
Lumber City borough .....	86	83	117	40	41	41	2.72	2.72	31.6	14.7
Mahaffey borough .....	402	341	513	157	145	188	0.38	0.37	1 085.5	423.9
Morris township † .....	3 063	2 680	3 006	1 296	1 104	1 136	19.76	19.74	155.1	65.6
Newburg borough .....	81	117	132	52	47	54	1.72	1.72	47.0	30.2
New Washington borough .....	89	78	103	43	39	36	2.16	2.16	41.2	19.9
Osceola Mills borough .....	1 249	1 310	1 466	581	539	591	0.34	0.34	3 717.8	1 729.4
Penn township † .....	1 326	1 372	1 378	568	548	481	25.33	25.30	52.4	22.5
Pike township † .....	2 309	2 044	2 195	930	769	754	42.09	40.69	56.7	22.9
Pine township .....	77	43	29	117	99	72	32.03	32.03	2.4	3.7



**Table 5. Population and Housing Units: 1980 to 2000; and Area Measurements and Density: 2000—Con.**

[For information concerning historical counts, see "User Notes." Density computed using land area. For information on nonsampling error and definitions, see text]

State County County Subdivision Place	Population			Housing units			2000 area measurements in square miles		2000 average per square mile	
	2000	1990	1980	2000	1990	1980	Total area	Land area	Population	Housing units
<b>The State—Con.</b>										
<b>Clearfield County—Con.</b>										
Ramey borough	525	536	568	222	228	212	0.90	0.90	584.8	247.3
Sandy township †	11 556	9 005	7 600	5 028	3 946	3 009	52.78	51.78	223.2	97.1
Sandy CDP †	1 687	1 795	1 835	687	733	721	1.40	1.40	1 203.5	490.1
Treasure Lake CDP †	4 507	2 185	(X)	2 178	1 254	(X)	11.52	10.72	420.5	203.2
Troutville borough	224	226	204	86	78	73	0.78	0.78	286.1	109.8
Union township †	918	833	807	476	427	369	31.47	31.14	29.5	15.3
Wallaceton borough	350	319	393	134	117	123	0.70	0.70	500.1	191.5
Westover borough	458	446	517	182	182	196	2.75	2.75	166.7	66.3
Woodward township †	3 550	1 621	1 852	863	712	730	22.20	22.20	159.9	38.9
<b>Clinton County</b>										
Allison township †	198	191	237	81	72	85	1.99	1.87	105.8	43.3
Avis borough	1 492	1 506	1 718	652	620	604	0.49	0.49	3 040.4	1 328.7
Bald Eagle township †	1 898	1 809	1 680	870	754	654	41.58	41.18	46.1	21.1
Beech Creek borough	717	716	760	315	298	283	0.55	0.55	1 295.9	569.3
Beech Creek township	1 010	1 007	951	653	519	446	96.25	96.22	10.5	6.8
Castanea township †	1 233	1 188	1 204	531	481	459	5.86	5.57	221.6	95.4
Castanea CDP	1 189	1 123	1 148	512	457	437	1.37	1.34	887.4	382.1
Chapman township †	993	978	1 240	774	759	688	99.90	99.13	10.0	7.8
Colebrook township	179	180	244	92	87	128	18.68	18.23	9.8	5.0
Crawford township	848	665	682	365	295	266	22.07	22.06	38.4	16.5
Dunnstable township	945	846	982	381	327	327	9.56	9.33	101.3	40.8
East Keating township	24	22	33	145	159	185	51.38	50.79	0.5	2.9
Flemington borough †	1 319	1 321	1 416	609	586	563	0.45	0.45	2 951.0	1 362.5
Gallagher township	340	213	194	328	194	205	53.57	53.57	6.3	6.1
Greene township	1 464	1 153	1 002	647	486	407	46.90	46.73	31.3	13.8
Grugan township	52	52	46	144	133	135	69.29	68.26	0.8	2.1
Lamar township	2 450	2 345	2 384	967	898	846	41.00	40.97	59.8	23.6
Leidy township	229	214	263	759	609	540	97.14	96.97	2.4	7.8
Lock Haven city †	9 149	9 230	9 617	3 565	3 302	3 452	2.66	2.51	3 643.9	1 419.9
Logan township †	773	730	737	338	297	292	24.01	24.01	32.2	14.1
Loganton borough	435	443	474	176	173	182	1.06	1.06	411.7	166.6
Mill Hall borough †	1 568	1 702	1 744	710	723	692	1.01	1.01	1 554.8	704.0
Noyes township †	419	463	631	368	366	330	91.03	90.02	4.7	4.1
Pine Creek township	3 184	3 188	3 100	1 379	1 251	1 118	14.89	14.39	221.3	95.9
Porter township †	1 419	1 437	1 492	615	543	554	25.70	25.68	55.3	23.9
Renovo borough	1 318	1 526	1 812	727	785	817	1.16	1.16	1 136.0	626.6
South Renovo borough	557	579	663	261	252	273	0.24	0.20	2 824.2	1 323.4
Wayne township	1 363	782	728	496	297	275	22.84	22.32	61.1	22.2
West Keating township	42	34	43	168	107	130	38.56	38.23	1.1	4.4
Woodward township	2 296	2 662	2 894	1 050	1 105	1 113	18.26	17.92	128.1	58.6
Dunnstown CDP	1 365	1 486	1 486	595	611	562	0.84	0.84	1 626.9	709.2
<b>Columbia County</b>										
Ashland borough (part)	—	—	9	—	—	6	0.01	0.01	—	—
Beaver township	885	928	718	437	411	282	35.79	35.68	24.8	12.2
Benton borough	955	958	981	436	415	401	0.64	0.64	1 503.6	686.5
Benton township	1 216	1 094	1 109	547	450	426	20.07	20.06	60.6	27.3
Berwick borough	10 774	10 976	11 850	4 992	4 890	4 940	3.25	3.10	3 477.0	1 611.0
Bloomsburg town	12 375	12 439	11 717	4 399	4 192	3 896	4.62	4.39	2 818.1	1 001.8
Briar Creek borough	651	616	637	280	252	276	1.59	1.59	408.2	175.6
Briar Creek township	3 061	3 010	3 088	1 351	1 182	1 229	21.19	21.08	145.2	64.1
Foundryville CDP †	265	(X)	(X)	107	(X)	(X)	0.71	0.71	373.9	151.0
Catawissa borough	1 589	1 683	1 568	762	768	641	0.54	0.54	2 964.1	1 421.4
Catawissa township	944	1 037	914	402	393	319	12.88	12.46	75.8	32.3
Centralia borough	21	63	1 017	16	36	447	0.24	0.24	87.5	66.7
Cleveland township	1 004	997	912	477	444	390	23.43	23.33	43.0	20.4
Conyngham township	792	1 041	1 195	377	439	493	20.33	20.16	39.3	18.7
Aristes CDP †	230	(X)	(X)	118	(X)	(X)	0.20	0.20	1 172.5	601.5
Locustdale CDP †	70	(X)	(X)	32	(X)	(X)	0.01	0.01	7 463.3	3 411.8
Wilburton Number One CDP †	248	(X)	(X)	116	(X)	(X)	0.10	0.10	2 389.3	1 117.6
Wilburton Number Two CDP †	77	(X)	(X)	42	(X)	(X)	0.72	0.72	106.9	58.3
Fishing Creek township †	1 393	1 378	1 287	711	641	592	28.53	28.52	48.8	24.9
Jonestown CDP †	34	(X)	(X)	47	(X)	(X)	0.31	0.31	109.3	151.1
Franklin township	597	624	541	267	258	233	13.48	13.17	45.3	20.3
Greenwood township	1 932	1 972	1 885	783	743	693	27.91	27.90	69.3	28.1
Eyers Grove CDP †	86	(X)	(X)	34	(X)	(X)	0.21	0.21	400.1	158.2
Iola CDP †	129	(X)	(X)	66	(X)	(X)	0.27	0.27	484.1	247.7
Rohrsburg CDP †	164	(X)	(X)	59	(X)	(X)	0.74	0.74	221.3	79.6
Hemlock township †	1 874	1 546	1 579	747	619	594	17.59	17.59	106.5	42.5
Buckhorn CDP †	176	(X)	(X)	63	(X)	(X)	0.61	0.61	288.8	103.4
Fernville CDP †	488	(X)	(X)	209	(X)	(X)	0.81	0.81	599.6	256.8
Jackson township	598	508	459	309	244	200	18.58	18.58	32.2	16.6
Waller CDP †	55	(X)	(X)	33	(X)	(X)	1.26	1.26	43.7	26.2
Locust township	1 410	1 308	1 152	698	569	538	17.97	17.96	78.5	38.9
Numidia CDP †	254	(X)	(X)	113	(X)	(X)	1.06	1.06	240.0	106.8
Slabtown CDP †	105	(X)	(X)	65	(X)	(X)	0.36	0.36	288.3	178.5
Madison township †	1 590	1 565	1 373	644	555	470	35.33	35.29	45.1	18.3
Jerseytown CDP †	150	(X)	(X)	55	(X)	(X)	1.17	1.17	127.9	46.9
Main township	1 289	1 241	1 096	490	448	359	16.67	16.20	79.6	30.2
Mainville CDP †	83	(X)	(X)	38	(X)	(X)	0.48	0.48	172.4	78.9
Mifflin township	2 251	2 305	2 192	953	875	777	20.00	19.18	117.4	49.7
Mifflinville CDP †	1 213	1 329	1 341	534	498	485	1.38	1.38	876.0	385.7
Millville borough	991	969	975	408	392	346	0.95	0.95	1 039.7	428.0
Montour township	1 437	1 419	1 580	612	580	569	9.63	9.22	155.9	66.4
Rupert CDP †	174	(X)	(X)	77	(X)	(X)	0.91	0.91	192.0	85.0
Mount Pleasant township	1 459	1 383	1 276	561	495	417	17.45	17.45	83.6	32.1
North Centre township †	2 009	1 860	1 523	792	688	513	15.37	15.37	130.7	51.5
Orange township †	1 148	1 043	730	532	395	254	13.05	13.05	87.9	40.8
Orangeville borough	500	504	507	158	153	162	0.43	0.43	1 164.4	368.0
Pine township	1 092	990	955	483	420	368	26.57	26.57	41.1	18.2
Roaring Creek township	495	478	469	279	311	198	23.52	23.51	21.1	11.9
Scott township †	4 768	4 423	3 951	2 090	1 866	1 522	7.43	7.10	671.8	294.5
Almedia CDP (part) †	760	805	711	346	338	260	0.55	0.43	1 776.7	808.9
Espy CDP	1 428	1 430	1 571	690	655	655	1.09	0.92	1 547.8	747.9
Lightstreet CDP †	881	(X)	(X)	430	(X)	(X)	0.80	0.80	1 098.5	536.2
South Centre township	1 972	1 891	1 907	865	773	761	5.79	5.32	370.7	162.6
Almedia CDP (part) †	296	311	480	134	121	187	0.24	0.20	1 471.7	666.2
Lime Ridge CDP †	951	1 051	(X)	431	439	(X)	1.53	1.27	747.5	338.8
Stillwater borough	194	223	201	96	87	80	3.07	3.07	63.1	31.2

**Table 5. Population and Housing Units: 1980 to 2000; and Area Measurements and Density: 2000—Con.**

[For information concerning historical counts, see "User Notes." Density computed using land area. For information on nonsampling error and definitions, see text]

State County County Subdivision Place	Population			Housing units			2000 area measurements in square miles		2000 average per square mile	
	2000	1990	1980	2000	1990	1980	Total area	Land area	Population	Housing units
<b>The State—Con.</b>										
<b>Columbia County—Con.</b>										
Sugarloaf township .....	885	730	614	779	614	497	25.87	25.85	34.2	30.1
Jamison City CDP † .....	102	(X)	(X)	96	(X)	(X)	0.24	0.24	417.1	392.6
<b>Crawford County † .....</b>	<b>90 366</b>	<b>† 86 170</b>	<b>88 869</b>	<b>42 416</b>	<b>† 40 463</b>	<b>39 394</b>	<b>1 037.74</b>	<b>1 012.72</b>	<b>89.2</b>	<b>41.9</b>
Athens township .....	775	699	696	326	286	263	28.32	28.28	27.4	11.5
Beaver township † .....	903	831	827	376	337	331	36.71	36.71	24.6	10.2
Bloomfield township .....	2 051	1 839	1 714	1 467	1 329	1 404	38.30	37.99	54.0	38.6
Canadaota Lake CDP † .....	572	(X)	(X)	882	(X)	(X)	1.48	1.22	466.9	720.0
Lincolnton CDP † .....	112	(X)	(X)	40	(X)	(X)	0.29	0.29	381.4	136.2
Riceville CDP † .....	82	(X)	(X)	32	(X)	(X)	0.43	0.43	192.7	75.2
Blooming Valley borough .....	378	391	374	156	149	133	1.96	1.94	194.5	80.3
Cambridge township † .....	1 486	1 496	1 389	701	634	590	21.65	21.51	69.1	32.6
Cambridge Springs borough † .....	2 363	1 837	2 102	761	778	769	0.87	0.87	2 724.3	877.4
Centerville borough .....	247	249	245	109	102	99	1.79	1.79	138.3	61.0
Cochranon borough .....	1 148	1 174	1 240	506	495	501	1.20	1.20	953.8	420.4
Conneaut township .....	1 550	1 399	1 388	791	828	713	41.65	40.90	37.9	19.3
Pymatuning North CDP (part) † .....	176	(X)	(X)	189	(X)	(X)	0.84	0.84	210.2	225.7
Conneaut Lake borough † .....	708	699	767	370	330	345	0.37	0.37	1 927.9	1 007.5
Conneautville borough .....	848	822	971	377	366	377	1.09	1.09	778.7	346.2
Cusawago township † .....	1 597	1 409	1 279	644	562	495	41.20	41.10	38.9	15.7
East Fairfield township .....	848	890	932	418	404	344	12.82	12.82	66.2	32.6
East Fallowfield township .....	1 434	1 280	1 259	467	428	409	28.09	28.04	51.1	16.7
Atlantic CDP † .....	43	(X)	(X)	15	(X)	(X)	0.15	0.15	294.7	102.8
East Mead township .....	1 485	1 441	1 553	608	534	561	23.43	22.85	65.0	26.6
Fairfield township .....	1 104	997	1 099	570	542	521	19.44	19.42	56.8	29.4
Greenwood township .....	1 487	1 361	1 499	609	561	540	36.45	36.21	41.1	16.8
Geneva CDP † .....	115	(X)	(X)	50	(X)	(X)	0.22	0.22	529.2	230.1
Hayfield township † .....	3 092	2 937	2 969	1 249	1 155	1 042	38.93	38.87	79.6	32.1
Hydetown borough .....	605	681	760	264	279	264	2.17	2.17	279.0	121.7
Linesville borough .....	1 155	1 166	1 198	501	514	504	0.76	0.76	1 510.4	655.2
Meadville city † .....	13 685	14 318	15 544	5 985	6 150	6 496	4.36	4.35	3 145.2	1 375.5
North Shenango township .....	1 387	902	816	1 728	1 722	1 558	26.22	18.84	73.6	91.7
Pymatuning Central CDP (part) † .....	1 120	(X)	(X)	1 502	(X)	(X)	9.94	9.94	112.7	151.1
Oil Creek township † .....	1 880	† 2 070	2 035	844	† 853	820	32.30	32.30	58.2	26.1
Pine township .....	531	455	435	397	387	345	12.58	6.60	80.5	60.2
Pymatuning North CDP (part) † .....	149	(X)	(X)	205	(X)	(X)	1.06	1.06	140.4	193.2
Randolph township † .....	1 838	1 661	1 589	720	667	615	43.44	43.11	42.6	16.7
Guys Mills CDP † .....	133	(X)	(X)	34	(X)	(X)	0.15	0.15	858.3	219.4
Richmond township † .....	1 379	1 370	1 228	577	550	493	36.65	36.58	37.7	15.8
Rockdale township † .....	1 343	1 045	1 060	576	481	518	36.19	35.99	37.3	16.0
Rome township .....	1 745	1 491	1 304	618	510	444	41.23	41.23	42.3	15.0
Sadsbury township † .....	2 941	2 575	2 702	2 177	2 031	1 875	25.08	23.71	124.0	91.8
Conneaut Lakeshore CDP (part) † .....	1 784	1 379	(X)	1 669	1 516	(X)	4.65	3.38	528.0	493.9
Saegertown borough .....	1 071	1 066	942	378	364	376	1.44	1.44	743.5	262.4
South Shenango township .....	2 047	1 560	1 479	1 709	1 562	1 464	30.02	26.59	77.0	64.3
Pymatuning Central CDP (part) † .....	1 096	(X)	(X)	1 211	(X)	(X)	6.50	6.44	170.2	188.0
Pymatuning South CDP (part) † .....	205	(X)	(X)	181	(X)	(X)	0.89	0.89	230.5	203.5
Sparta township .....	1 740	1 554	1 405	559	515	444	42.13	41.95	41.5	13.3
Spartansburg borough .....	333	403	403	140	145	157	0.69	0.67	499.1	209.8
Spring township .....	1 571	1 561	1 500	657	623	562	45.62	45.60	34.4	14.4
Springboro borough .....	491	471	557	208	190	202	0.85	0.85	577.5	244.6
Steuben township .....	908	820	819	413	369	318	24.56	24.54	37.0	16.8
Summerhill township † .....	1 350	1 264	1 196	518	458	405	25.44	25.44	53.1	20.4
Summit township † .....	2 172	1 890	1 992	1 333	1 231	1 179	25.96	25.76	84.3	51.8
Conneaut Lakeshore CDP (part) † .....	718	473	(X)	656	584	(X)	1.99	1.82	394.1	360.1
Harmansburg CDP † .....	356	(X)	(X)	157	(X)	(X)	1.37	1.37	259.9	114.6
Titusville city † .....	6 146	6 434	6 884	2 742	2 746	2 691	2.91	2.91	2 115.2	943.7
Townville borough .....	306	358	364	125	141	142	0.57	0.57	535.3	218.7
Troy township .....	1 339	1 235	1 276	559	496	442	31.65	31.60	42.4	17.7
Union township .....	1 049	895	884	454	391	369	15.91	15.83	66.3	28.7
Venango borough .....	288	289	298	112	112	116	0.26	0.26	1 089.7	423.8
Venango township .....	956	729	693	407	329	304	16.94	16.90	56.6	24.1
Vernon township .....	5 499	5 605	6 348	2 599	2 397	2 507	29.56	29.55	186.1	87.9
Fredericksburg CDP † .....	1 140	1 269	1 202	553	584	469	3.90	3.90	292.3	141.8
Wayne township .....	1 558	1 401	1 335	664	593	556	35.24	34.98	44.5	19.0
West Fallowfield township .....	659	693	650	311	299	271	11.67	11.54	57.1	26.9
Adamsville CDP † .....	117	(X)	(X)	54	(X)	(X)	0.17	0.17	698.4	322.4
Hartstown CDP † .....	246	(X)	(X)	111	(X)	(X)	0.88	0.87	284.1	128.2
West Mead township † .....	5 227	5 401	5 590	2 184	2 132	2 105	18.56	18.22	286.9	119.9
West Shenango township .....	541	496	474	288	362	420	8.88	6.81	79.5	42.3
Pymatuning South CDP (part) † .....	262	(X)	(X)	161	(X)	(X)	1.67	1.66	157.7	96.9
Woodcock borough .....	146	148	126	57	56	52	0.56	0.56	260.2	101.6
Woodcock township .....	2 976	2 412	2 680	1 107	988	943	33.09	32.55	91.4	34.0
<b>Cumberland County .....</b>	<b>213 674</b>	<b>195 257</b>	<b>179 625</b>	<b>86 951</b>	<b>77 108</b>	<b>66 012</b>	<b>551.14</b>	<b>550.17</b>	<b>388.4</b>	<b>158.0</b>
Camp Hill borough .....	7 636	7 831	8 422	3 529	3 589	3 577	2.15	2.15	3 552.0	1 641.5
Carlisle borough † .....	17 970	18 419	18 314	8 032	7 690	7 286	5.43	5.43	3 308.9	1 479.0
Cooke township .....	117	90	197	67	289	334	19.91	19.88	5.9	3.4
Dickinson township .....	4 702	3 870	3 037	1 834	1 498	1 152	45.62	45.62	103.1	40.2
East Pennsboro township † .....	18 254	15 185	13 931	7 804	6 118	5 396	10.91	10.91	1 673.9	715.6
Enola CDP † .....	5 627	5 961	(X)	2 514	2 419	(X)	1.86	1.86	3 018.9	1 348.8
Hampden township .....	24 135	20 384	17 732	9 990	7 885	6 210	17.95	17.77	1 358.1	562.2
Hopewell township † .....	2 096	1 913	1 411	706	682	459	28.09	28.09	74.6	25.1
Lemoyne borough .....	3 995	3 959	4 178	2 027	1 953	1 955	1.56	1.56	2 565.8	1 301.9
Lower Allen township .....	17 437	15 254	14 077	6 520	6 117	4 870	10.29	10.29	1 695.1	633.8
Lower Allen CDP .....	6 619	6 329	(X)	3 131	2 921	(X)	2.34	2.34	2 827.7	1 337.6
Lower Frankford township .....	1 823	1 491	1 261	707	568	409	15.06	14.96	121.9	47.3
Lower Mifflin township .....	1 620	1 700	1 122	616	622	397	24.01	23.99	67.5	25.7
Mechanicsburg borough .....	9 042	9 452	9 487	4 169	4 067	3 706	2.59	2.59	3 494.6	1 611.3
Middlesex township † .....	6 669	5 780	4 506	2 392	2 017	1 637	26.03	25.92	257.2	92.3
Schlusser CDP (part) † .....	219	264	(X)	91	97	(X)	0.67	0.67	324.9	135.0
Monroe township † .....	5 530	5 468	4 836	2 165	2 004	1 693	26.14	26.14	211.5	82.8
Mount Holly Springs borough .....	1 925	1 925	2 068	926	838	795	1.56	1.51	1 276.8	614.2
Newburg borough † .....	372	312	303	148	123	123	0.26	0.26	1 458.1	580.1
New Cumberland borough .....	7 349	7 665	8 051	3 417	3 410	3 278	1.67	1.67	4 389.7	2 041.0
Newville borough † .....	1 367	1 349	1 370	620	610	593	0.44	0.44	3 084.2	1 398.8
North Middleton township † .....	10 197	9 833	9 785	4 213	3 755	3 214	23.53	23.53	433.3	179.0
Schlusser CDP (part) † .....	4 531	4 464	(X)	1 948	1 762	(X)	2.26	2.26	2 000.7	860.2
North Newton township .....	2 169	1 779	1 697	784	622	545	22.51	22.51	96.4	34.8
Penn township † .....	2 807	2 425	1 944	996	848	680	29.22	29.21	96.1	34.1

**Table 5. Population and Housing Units: 1980 to 2000; and Area Measurements and Density: 2000—Con.**

[For information concerning historical counts, see "User Notes." Density computed using land area. For information on nonsampling error and definitions, see text]

State County County Subdivision Place	Population			Housing units			2000 area measurements in square miles		2000 average per square mile	
	2000	1990	1980	2000	1990	1980	Total area	Land area	Population	Housing units
<b>The State—Con.</b>										
<b>Cumberland County—Con.</b>										
Shippensburg borough (part) .....	4 467	4 328	4 376	2 093	1 903	1 894	1.32	1.32	3 388.5	1 587.7
Shippensburg township .....	4 504	4 606	4 136	938	864	719	2.52	2.52	1 786.2	372.0
Shiremanstown borough .....	1 521	1 567	1 719	742	752	701	0.30	0.30	5 105.8	2 490.8
Silver Spring township † .....	10 592	8 369	7 148	4 185	3 254	2 528	32.89	32.51	325.8	128.7
New Kingstown CDP † .....	539	(X)	(X)	243	(X)	(X)	1.59	1.59	339.2	152.9
Southampton township .....	4 787	3 552	3 004	1 748	1 253	988	52.45	52.45	91.3	33.3
South Middleton township † .....	12 939	10 340	8 941	5 302	3 939	3 169	49.52	49.47	261.6	107.2
Boiling Springs CDP † .....	2 769	1 978	2 323	1 070	720	794	2.51	2.50	1 108.0	428.2
South Newton township .....	1 290	1 153	972	480	427	345	11.10	11.10	116.3	43.3
Upper Allen township † .....	15 338	13 347	10 533	5 198	4 539	3 337	13.26	13.26	1 156.5	391.9
Upper Frankford township .....	1 807	1 703	1 552	719	649	513	19.55	19.54	92.5	36.8
Upper Mifflin township .....	1 347	1 013	964	469	400	294	21.86	21.86	61.6	21.5
West Pennsboro township † .....	5 263	4 945	4 329	2 016	1 802	1 424	30.49	30.49	172.6	66.1
Plainfield CDP † .....	376	(X)	(X)	162	(X)	(X)	0.63	0.63	594.3	256.1
Wormleysburg borough .....	2 607	2 847	2 796	1 399	1 437	1 240	0.93	0.93	2 794.1	1 499.4
<b>Dauphin County .....</b>	<b>251 798</b>	<b>237 813</b>	<b>232 317</b>	<b>111 133</b>	<b>102 684</b>	<b>95 728</b>	<b>557.53</b>	<b>525.29</b>	<b>479.4</b>	<b>211.6</b>
Berrysburg borough .....	354	376	447	152	153	156	0.68	0.68	519.5	223.0
Conewago township .....	2 847	2 832	2 471	1 069	1 012	817	16.73	16.73	170.1	63.9
Dauphin borough .....	773	845	901	337	345	335	0.45	0.44	1 747.9	762.0
Derry township † .....	21 273	18 408	18 115	9 481	8 164	6 714	27.31	27.13	784.0	349.4
Hershey CDP † .....	12 771	11 860	13 249	5 887	5 490	5 006	14.45	14.41	886.5	408.7
East Hanover township † .....	5 322	4 569	3 574	2 043	1 736	1 344	39.91	39.89	133.4	51.2
Elizabethville borough † .....	1 344	1 467	1 531	617	616	616	0.54	0.54	2 476.2	1 136.8
Gratz borough † .....	676	696	678	331	317	270	3.00	3.00	225.2	110.3
Halifax borough .....	875	911	909	419	396	369	0.34	0.34	2 578.4	1 234.7
Halifax township .....	3 329	3 449	2 943	1 327	1 411	1 081	32.11	27.91	119.3	47.5
Harrisburg city .....	48 950	52 376	53 264	24 314	24 590	26 034	11.44	8.11	6 035.6	2 997.9
Highspire borough .....	2 720	2 668	2 959	1 373	1 253	1 265	0.74	0.72	3 762.6	1 899.3
Hummelstown borough † .....	4 360	3 981	4 267	1 953	1 838	1 753	1.40	1.35	3 233.6	1 448.4
Jackson township .....	1 728	1 797	1 568	679	666	500	38.93	38.93	44.4	17.4
Jefferson township .....	327	385	340	146	228	182	24.21	24.21	13.5	6.0
Londonderry township .....	5 224	4 926	5 138	2 095	2 240	2 092	26.86	22.77	229.4	92.0
Lower Paxton township † .....	44 424	39 162	34 830	19 606	16 895	14 221	28.10	28.10	1 580.9	697.7
Colonial Park CDP † .....	13 259	13 777	(X)	6 484	6 546	(X)	4.69	4.69	2 825.6	1 381.8
Linglestown CDP .....	6 414	5 862	(X)	2 587	2 156	(X)	3.74	3.74	1 713.1	691.0
Paxtonia CDP † .....	5 254	4 862	(X)	2 188	2 032	(X)	2.32	2.32	2 267.8	944.4
Progress CDP (part) † .....	2 102	2 352	(X)	1 023	1 089	(X)	0.55	0.55	3 810.6	1 854.5
Lower Swatara township .....	8 149	7 072	6 772	3 124	2 683	2 361	14.80	12.12	672.3	257.7
Lykens borough .....	1 937	1 986	2 181	925	919	972	1.34	1.34	1 450.5	692.7
Lykens township † .....	1 095	1 238	1 138	371	435	398	26.41	26.40	41.5	14.1
Middle Paxton township † .....	4 823	5 129	4 745	1 988	1 984	1 737	59.20	54.56	88.4	36.4
Middletown borough .....	9 242	9 254	10 122	4 387	4 201	4 236	2.09	2.04	4 536.5	2 153.4
Mifflin township † .....	662	676	553	231	235	190	15.35	15.35	43.1	15.0
Millersburg borough † .....	2 562	2 729	2 770	1 315	1 294	1 235	0.78	0.78	3 290.2	1 688.7
Paxtang borough † .....	1 570	1 599	1 649	703	706	715	0.42	0.42	3 753.6	1 680.8
Penbrook borough † .....	3 044	2 791	3 006	1 398	1 305	1 352	0.46	0.46	6 636.1	3 047.7
Pillow borough † .....	304	341	359	139	137	140	0.48	0.48	634.6	290.1
Reed township .....	182	259	289	79	115	116	8.46	5.95	30.6	13.3
Royalton borough .....	963	1 120	981	415	456	362	0.36	0.35	2 774.8	1 195.8
Rush township .....	180	201	212	75	104	117	24.38	23.42	7.7	3.2
South Hanover township † .....	4 793	4 626	4 046	1 772	1 630	1 368	11.39	11.26	425.8	157.4
Steelton borough .....	5 858	5 152	6 484	2 533	2 302	2 639	1.82	1.82	3 215.6	1 390.4
Susquehanna township † .....	21 895	18 636	18 034	9 593	8 090	7 363	15.19	13.41	1 632.9	715.4
Progress CDP (part) † .....	7 545	7 302	(X)	3 546	3 435	(X)	2.21	2.21	3 420.3	1 607.5
Swatara township † .....	22 611	19 661	18 796	9 068	7 900	6 975	15.75	13.23	1 708.4	685.2
Bressler-Enhaut-Oberlin CDP .....	2 809	2 660	(X)	1 206	1 084	(X)	0.58	0.58	4 802.6	2 061.9
Lawnton CDP † .....	3 787	3 221	(X)	1 630	1 373	(X)	1.13	1.13	3 342.3	1 438.6
Rutherford CDP † .....	3 859	3 481	(X)	1 675	1 404	(X)	1.23	1.23	3 143.7	1 364.5
Upper Paxton township † .....	3 930	3 680	3 435	1 528	1 355	1 168	31.06	25.98	151.3	58.8
Washington township † .....	2 047	1 816	1 734	787	672	597	18.60	18.60	110.0	42.3
Wayne township .....	1 184	847	698	426	303	229	13.95	13.95	84.9	30.5
West Hanover township † .....	6 505	6 125	6 115	2 584	2 250	2 011	23.39	23.39	278.1	110.5
Skyline View CDP .....	2 307	2 370	2 218	890	815	674	2.66	2.66	867.7	334.8
Wiconisco township .....	1 168	1 372	1 566	530	554	576	10.08	10.08	115.9	52.6
Williams township .....	1 135	1 146	1 033	504	489	401	8.78	8.78	129.3	57.4
Williamstown borough .....	1 433	1 509	1 664	716	705	721	0.25	0.25	5 692.2	2 844.1
<b>Delaware County † .....</b>	<b>550 864</b>	<b>547 651</b>	<b>555 029</b>	<b>216 978</b>	<b>211 024</b>	<b>201 479</b>	<b>190.74</b>	<b>184.21</b>	<b>2 990.4</b>	<b>1 177.9</b>
Aldan borough .....	4 313	4 549	4 671	1 817	1 816	1 768	0.60	0.60	7 235.4	3 048.1
Aston township † .....	16 203	15 088	14 530	5 978	5 264	4 543	5.74	5.73	2 825.8	1 042.6
Village Green-Green Ridge CDP .....	8 279	9 026	(X)	3 218	3 276	(X)	1.83	1.83	4 527.7	1 759.9
Bethel township .....	6 421	3 330	2 438	2 017	1 148	753	5.67	5.67	1 132.3	355.7
Brookhaven borough † .....	7 985	8 570	7 912	3 595	3 596	2 983	1.70	1.70	4 705.3	2 118.4
Chadds Ford township † .....	3 170	3 118	2 057	1 338	1 288	798	8.78	8.70	364.2	153.7
Chester city † .....	36 854	41 856	45 794	14 976	16 512	17 829	6.01	4.85	7 605.4	3 090.5
Chester township † .....	4 604	5 388	5 687	1 754	1 876	1 842	1.39	1.39	3 301.7	1 257.8
Chester Township CDP † .....	4 604	5 399	5 687	1 754	1 879	1 842	1.39	1.39	3 301.7	1 257.8
Chester Heights borough † .....	2 481	2 273	1 302	1 117	1 016	509	2.09	2.09	1 184.8	533.4
Clifton Heights borough .....	6 779	7 111	7 320	2 883	2 836	2 821	0.62	0.62	10 882.5	4 628.2
Collingdale borough .....	8 664	9 175	9 539	3 404	3 483	3 429	0.87	0.87	9 995.9	3 927.3
Colwyn borough .....	2 453	2 613	2 851	954	970	1 004	0.26	0.26	9 600.3	3 733.7
Concord township † .....	9 933	7 261	6 437	3 551	2 297	1 906	13.70	13.67	726.4	259.7
Darby borough .....	10 299	11 140	11 513	3 999	4 042	4 207	0.82	0.82	12 624.5	4 902.0
Darby township .....	9 622	10 955	12 264	3 868	3 941	3 909	1.43	1.43	6 739.2	2 709.1
Darby Township CDP .....	9 622	10 955	12 264	3 868	3 941	3 909	1.43	1.43	6 739.2	2 709.1
East Lansdowne borough † .....	2 586	2 691	2 806	1 012	999	1 031	0.21	0.21	12 517.6	4 898.6
Eddystone borough .....	2 442	2 446	2 555	1 035	1 020	1 044	1.50	1.04	2 352.6	997.1
Edgmont township .....	3 918	2 735	1 410	1 515	1 265	464	9.77	9.75	401.7	155.3
Folcroft borough .....	6 978	7 506	8 231	2 629	2 623	2 575	1.41	1.35	5 151.6	1 940.9
Glenolden borough .....	7 476	7 260	7 633	3 198	3 055	3 038	0.97	0.97	7 673.6	3 282.5
Haverford township .....	48 498	49 848	52 371	18 378	18 210	17 488	10.01	10.01	4 844.6	1 835.8
Ardmore CDP (part) .....	5 221	5 321	(X)	2 105	2 090	(X)	0.77	0.77	6 816.8	2 748.4
Lansdowne borough .....	11 044	11 712	11 891	4 999	5 115	4 973	1.18	1.18	9 382.0	4 246.7
Lower Chester township .....	3 591	3 660	3 874	1 356	1 335	1 305	1.11	1.11	3 224.5	1 217.6

**Table 5. Population and Housing Units: 1980 to 2000; and Area Measurements and Density: 2000—Con.**

[For information concerning historical counts, see "User Notes." Density computed using land area. For information on nonsampling error and definitions, see text]

State County County Subdivision Place	Population			Housing units			2000 area measurements in square miles		2000 average per square mile	
	2000	1990	1980	2000	1990	1980	Total area	Land area	Population	Housing units
<b>The State—Con.</b>										
Delaware County †—Con.										
Middletown township †	16 064	14 130	12 463	5 641	4 482	4 025	13.47	13.47	1 192.6	418.8
Lima CDP	3 225	2 670	(X)	1 003	599	(X)	1.45	1.45	2 221.7	691.0
Millbourne borough	943	831	652	420	418	415	0.07	0.07	13 749.1	6 123.7
Morton borough	2 715	2 851	2 412	1 209	1 219	975	0.36	0.36	7 502.4	3 340.8
Nether Providence township †	13 456	13 229	12 730	5 125	5 045	4 354	4.72	4.72	2 857.7	1 088.4
Nether Providence Township CDP †	13 456	13 229	12 730	5 125	5 045	4 354	4.72	4.72	2 857.7	1 088.4
Newtown township	11 700	11 366	11 775	4 690	4 433	3 993	10.10	10.03	1 166.0	467.4
Norwood borough	5 985	6 162	6 647	2 363	2 267	2 269	0.83	0.80	7 484.3	2 955.0
Parkside borough	2 267	2 369	2 464	918	956	940	0.21	0.21	10 897.8	4 413.0
Prospect Park borough	6 594	6 764	6 593	2 683	2 712	2 682	0.75	0.74	8 859.7	3 604.9
Radnor township †	30 878	28 703	27 676	10 731	10 580	9 481	13.77	13.76	2 244.3	779.9
Radnor Township CDP †	30 878	28 689	27 676	10 731	10 575	9 481	13.77	13.76	2 244.3	779.9
Ridley township †	30 791	31 169	33 771	12 544	12 276	12 179	5.27	5.07	6 075.9	2 475.3
Folsom CDP	8 072	8 173	(X)	3 235	3 156	(X)	1.25	1.25	6 455.1	2 587.0
Woodlyn CDP †	10 036	10 151	(X)	4 132	4 048	(X)	1.65	1.65	6 100.8	2 511.8
Ridley Park borough †	7 196	7 592	7 889	3 167	3 152	3 062	1.07	1.07	6 749.6	2 970.5
Rose Valley borough †	944	982	1 038	351	341	336	0.71	0.71	1 332.8	495.6
Rutledge borough	860	843	934	305	326	318	0.13	0.13	6 410.8	2 273.6
Sharon Hill borough	5 468	5 771	6 221	2 246	2 251	2 193	0.76	0.76	7 191.7	2 954.0
Springfield township †	23 677	24 160	25 326	8 800	8 604	8 367	6.37	6.36	3 723.0	1 383.7
Springfield CDP †	23 677	24 160	25 326	8 800	8 604	8 367	6.37	6.36	3 723.0	1 383.7
Swarthmore borough	6 170	6 157	5 950	2 064	2 115	2 021	1.38	1.38	4 460.4	1 492.1
Thornbury township †	7 093	4 728	3 653	1 387	1 021	812	9.26	9.22	769.1	150.4
Tinicum township	4 353	4 440	4 291	1 876	1 796	1 643	8.71	5.74	758.5	326.9
Tinicum Township CDP	4 353	4 440	4 291	1 876	1 796	1 643	8.71	5.74	758.5	326.9
Trainer borough †	1 901	2 271	2 056	797	912	772	1.34	1.06	1 801.3	755.2
Upland borough	2 977	3 334	3 458	1 216	1 224	1 214	0.67	0.67	4 439.0	1 813.2
Upper Chichester township	16 842	15 004	14 377	6 705	5 749	5 071	6.73	6.71	2 508.2	998.5
Boothwyn CDP †	5 206	5 069	(X)	2 126	2 099	(X)	1.23	1.23	4 236.1	1 729.9
Upper Darby township †	81 821	81 177	84 054	34 322	34 115	33 882	7.87	7.87	10 397.7	4 361.6
Drexel Hill CDP	29 364	29 744	(X)	12 328	12 257	(X)	3.22	3.22	9 113.9	3 826.3
Upper Providence township	10 509	9 727	9 477	4 299	3 861	3 535	5.84	5.59	1 879.6	768.9
Upper Providence Township CDP	10 509	9 727	9 477	4 299	3 861	3 535	5.84	5.59	1 879.6	768.9
Yeadon borough	11 762	11 980	11 727	4 958	5 019	4 783	1.61	1.61	7 297.1	3 075.9
Elk County	35 112	34 878	38 338	18 115	17 249	16 347	832.23	828.65	42.4	21.9
Benezette township	227	243	310	867	861	704	107.17	106.79	2.1	8.1
Fox township	3 734	3 392	3 723	1 569	1 438	1 270	67.30	67.28	55.5	23.3
Highland township	509	559	672	651	676	638	86.97	86.90	5.9	7.5
Horton township	1 574	1 655	1 577	768	740	670	57.02	56.97	27.6	13.5
Jay township	2 094	2 087	2 166	1 195	1 177	1 020	67.82	67.80	30.9	17.6
Johnsonburg borough	3 003	3 350	3 938	1 435	1 440	1 467	3.03	3.03	989.6	472.9
Jones township	1 721	1 870	1 959	1 175	1 153	1 134	147.11	145.43	11.8	8.1
Millstone township	95	85	121	403	381	375	41.65	41.57	2.3	9.7
Ridgway borough	4 591	4 793	5 604	2 089	2 141	2 204	2.67	2.67	1 722.7	783.8
Ridgway township	2 802	2 617	2 777	1 237	1 127	1 035	87.78	87.28	32.1	14.2
St. Marys city †	14 502	5 111	6 417	6 092	2 436	2 398	99.48	99.32	146.0	61.3
Spring Creek township	260	215	266	634	594	659	64.24	63.60	4.1	10.0
Erie County †	280 843	275 572	279 780	114 322	108 585	103 738	1 558.40	801.95	350.2	142.6
Albion borough	1 607	1 575	1 818	695	642	774	1.07	1.06	1 510.7	653.4
Amity township	1 140	1 034	1 098	408	354	341	28.27	28.27	40.3	14.4
Concord township	1 361	1 384	1 434	536	490	467	33.03	33.02	41.2	16.2
Conneaut township †	3 908	1 938	1 893	771	739	669	43.32	43.31	90.2	17.8
Corry city	6 834	7 216	7 149	2 868	2 941	2 889	6.10	6.10	1 120.5	470.2
Cranesville borough	600	598	703	221	215	234	0.92	0.92	648.7	238.9
Edinboro borough †	6 950	7 736	6 324	2 242	2 030	1 957	2.43	2.32	3 000.6	968.0
Elgin borough	236	229	235	88	81	84	1.56	1.56	150.9	56.3
Elk Creek township †	1 800	1 738	1 775	700	635	609	34.77	34.73	51.8	20.2
Erie city	103 717	108 718	119 123	44 971	45 424	46 851	27.99	27.99	4 722.9	2 047.8
Fairview township †	10 140	7 839	7 518	3 711	2 674	2 405	29.21	29.16	347.7	127.3
Avonia CDP †	1 331	1 336	1 365	540	512	508	2.61	2.61	509.0	206.5
Franklin township	1 609	1 429	1 301	569	513	441	28.82	28.79	55.9	19.8
Girard borough †	3 164	2 879	2 615	1 269	1 162	1 045	2.35	2.35	1 345.0	539.4
Girard township	5 133	4 722	4 306	2 073	1 896	1 609	31.82	31.77	161.6	65.2
Greene township	4 768	4 959	5 238	1 784	1 676	1 579	37.64	37.53	127.0	47.5
Greenfield township	1 909	1 770	1 677	699	624	554	34.09	33.82	56.4	20.7
Harborcreek township	15 178	15 108	14 644	5 645	5 158	4 742	34.25	34.25	443.2	164.8
Northwest Harborcreek CDP †	8 658	6 662	7 485	3 294	2 283	2 465	5.03	5.03	1 722.3	655.3
Lake City borough †	2 811	2 519	2 384	1 076	921	803	1.80	1.80	1 564.7	598.9
Lawrence Park township	4 048	4 310	4 584	1 626	1 631	1 627	1.86	1.86	2 176.8	874.4
Lawrence Park CDP †	4 048	4 310	4 584	1 626	1 631	1 627	1.86	1.86	2 176.8	874.4
LeBoeuf township †	1 680	1 521	1 500	630	557	488	33.73	33.71	49.8	18.7
McKean borough	389	418	465	161	163	154	0.58	0.58	673.6	278.8
McKean township †	4 619	4 503	4 047	1 714	1 578	1 347	36.69	36.61	126.2	46.8
Millcreek township †	52 129	46 820	44 303	22 369	19 285	16 273	29.48	29.48	1 768.5	758.9
Mill Village borough	412	429	427	162	154	148	0.91	0.91	452.6	177.9
North East borough	4 601	4 617	4 568	1 795	1 835	1 702	1.31	1.31	3 515.4	1 371.5
North East township	7 702	6 283	5 750	2 691	2 516	2 247	42.49	42.36	181.8	63.5
Platea borough	474	467	492	184	164	162	3.29	3.29	144.0	55.9
Springfield township †	3 378	3 218	3 395	1 462	1 338	1 288	37.78	37.69	89.6	38.8
Summit township †	5 529	5 284	5 381	2 212	1 977	1 838	23.88	23.88	231.6	92.6
Union township	1 663	1 735	1 779	631	628	569	36.56	36.50	45.6	17.3
Union City borough	3 463	3 537	3 623	1 422	1 477	1 387	1.87	1.87	1 848.6	759.1
Venango township †	2 277	2 235	2 089	821	766	695	43.67	43.58	52.3	18.8
Washington township †	4 526	4 102	3 567	1 720	1 500	1 302	45.52	45.19	100.1	38.1
Waterford borough	1 449	1 492	1 568	590	618	582	1.23	1.22	1 189.3	484.3
Waterford township †	3 878	3 402	2 874	1 447	1 173	935	50.33	50.02	77.5	28.9
Wattsburg borough †	378	486	513	166	178	188	0.33	0.33	1 160.8	509.8
Wayne township †	1 766	1 679	1 767	681	611	578	38.32	38.29	46.1	17.8
Wesleyville borough	3 617	3 655	3 998	1 512	1 538	1 547	0.53	0.53	6 765.4	2 828.1
Fayette County †	148 644	145 351	159 417	66 490	61 406	61 047	798.00	790.14	188.1	84.1
Belle Vernon borough	1 211	1 213	1 489	716	648	720	0.31	0.26	4 647.4	2 747.7
Brownsville borough	2 804	3 164	4 043	1 550	1 541	1 807	1.11	1.00	2 796.6	1 545.9
Brownsville township	769	847	936	362	396	405	1.68	1.63	470.7	221.6
Bullskin township	7 782	7 323	7 008	3 206	2 809	2 530	43.50	43.39	179.4	73.9
Connellsville city	9 146	9 229	10 319	4 434	4 210	4 031	2.36	2.26	4 053.5	1 965.2
Connellsville township	2 483	2 553	2 761	1 093	1 026	1 059				

**Table 5. Population and Housing Units: 1980 to 2000; and Area Measurements and Density: 2000—Con.**

[For information concerning historical counts, see "User Notes." Density computed using land area. For information on nonsampling error and definitions, see text]

State County County Subdivision Place	Population			Housing units			2000 area measurements in square miles		2000 average per square mile	
	2000	1990	1980	2000	1990	1980	Total area	Land area	Population	Housing units
<b>The State—Con.</b>										
Fayette County †—Con.										
Dunbar township †	7 562	7 460	7 605	3 152	2 912	2 688	59.53	59.08	128.0	53.3
Everson borough	842	939	1 032	385	432	404	0.22	0.22	3 869.6	1 769.4
Fairchance borough †	2 174	1 918	2 106	932	776	796	1.21	1.21	1 797.1	770.4
Fayette City borough	714	713	788	321	340	343	0.31	0.26	2 769.2	1 245.0
Franklin township †	2 628	2 640	2 756	1 072	1 047	1 011	29.84	29.63	88.7	36.2
Georges township †	6 752	6 525	7 138	2 749	2 522	2 454	47.96	47.93	140.9	57.4
German township	5 595	5 596	5 900	2 333	2 211	2 066	33.72	33.33	167.9	70.0
Henry Clay township	1 984	1 860	1 663	1 306	1 057	1 083	53.02	51.28	38.7	25.5
Jefferson township	2 259	2 047	2 265	900	790	801	20.49	20.19	111.9	44.6
Grindstone-Rowes Run CDP (part) †	334	349	(X)	148	166	(X)	0.83	0.83	402.5	178.3
Lower Tyrone township	1 171	1 138	1 089	480	422	375	16.13	15.84	73.9	30.3
Luzerne township	4 683	4 909	5 549	2 043	2 029	2 107	30.75	29.59	158.3	69.0
Hiller CDP †	1 234	1 401	1 577	567	594	607	1.57	1.52	813.4	373.8
Markleysburg borough	282	320	356	105	105	106	0.29	0.29	989.3	368.3
Mason town borough	3 611	3 759	4 909	1 701	1 646	1 879	1.52	1.52	2 376.6	1 119.5
Menallen township †	4 644	4 739	5 201	1 964	1 893	1 867	21.29	21.25	218.6	92.4
New Salem-Buffington CDP †	808	1 169	1 628	362	475	597	1.18	1.18	685.8	307.3
Newell borough	551	518	629	232	217	246	0.77	0.62	892.6	375.8
Nicholson township	1 989	1 995	2 143	777	738	719	22.03	21.88	90.9	35.5
North Union township	14 140	13 910	15 340	6 234	5 761	5 694	38.71	38.70	365.4	161.1
East Uniontown CDP (part) †	2 463	2 490	2 492	1 119	1 041	949	1.79	1.79	1 372.3	623.5
Hopwood CDP (part) †	651	685	897	312	317	375	0.88	0.88	736.0	352.7
Oliver CDP †	2 925	3 271	3 777	1 375	1 416	1 432	2.21	2.21	1 324.1	622.4
Ohiopyle borough	77	81	124	44	50	64	0.49	0.41	185.9	106.2
Perry township	2 786	2 817	3 119	1 245	1 117	1 148	20.25	19.76	141.0	63.0
Perryopolis borough	1 764	1 833	2 139	831	797	810	1.78	1.78	989.6	466.2
Point Marion borough	1 333	1 344	1 642	682	609	640	0.42	0.42	3 141.9	1 607.5
Redstone township	6 397	6 454	7 681	2 943	2 822	2 958	22.65	22.60	283.1	130.2
Grindstone-Rowes Run CDP (part) †	807	892	(X)	382	290	(X)	1.32	1.32	613.2	290.3
Republic CDP †	1 396	1 603	2 220	714	734	877	0.74	0.74	1 887.4	965.3
Saltlick township	3 715	3 253	3 241	1 743	1 368	1 298	37.66	37.65	98.7	46.3
Seven Springs borough (part)	1	—	—	2	—	1	0.11	0.11	9.0	18.1
Smithfield borough	854	1 000	1 084	384	397	432	0.71	0.71	1 196.5	538.0
South Connellsville borough	2 281	2 204	2 296	948	899	843	1.74	1.68	1 355.1	563.2
South Union township	11 337	10 223	10 992	4 795	4 190	4 147	16.77	16.74	677.4	286.5
East Uniontown CDP (part) †	297	332	382	152	152	167	0.21	0.21	1 404.2	718.6
Hopwood CDP (part) †	1 355	1 336	1 523	620	584	588	0.99	0.99	1 370.4	627.0
Leith-Hatfield CDP †	2 820	2 437	2 297	1 143	983	884	1.87	1.87	1 506.8	610.7
Springfield township	3 111	2 968	2 865	1 283	1 137	935	60.04	59.83	52.0	21.4
Springhill township	2 974	2 800	2 906	1 270	1 112	980	34.06	33.49	88.8	37.9
Stewart township	743	734	787	338	331	331	51.11	50.64	14.7	6.7
Uniontown city	12 422	12 034	14 510	6 320	5 881	6 283	2.04	2.04	6 098.9	3 103.0
Upper Tyrone township †	2 244	1 995	1 913	902	762	691	7.81	7.78	288.4	115.9
Vanderbilt borough	553	545	689	234	237	267	0.18	0.18	2 995.9	1 267.7
Washington township	4 461	4 613	5 069	1 948	1 919	1 886	9.73	9.58	465.6	203.3
Lynnwood-Pricedale CDP (part)	967	1 066	1 178	435	473	453	0.49	0.49	1 972.7	887.4
Wharton township	4 145	3 390	3 305	1 750	1 507	1 392	92.05	91.89	45.1	19.0
Forest County	4 946	4 802	5 072	8 701	8 445	8 638	431.40	428.12	11.6	20.3
Barnett township	349	400	333	780	779	715	34.35	34.34	10.2	22.7
Green township	397	335	400	1 183	1 092	1 180	42.10	42.17	9.4	28.0
Harmony township	511	499	575	892	855	855	34.61	34.13	15.0	26.1
Hickory township	525	513	560	1 017	1 010	1 046	37.85	37.48	14.0	27.1
Howe township	417	300	302	677	692	741	87.82	87.82	4.7	7.7
Jenks township	1 261	1 321	1 375	1 623	1 542	1 553	84.66	84.50	14.9	19.2
Kingsley township	261	218	252	1 294	1 204	1 321	61.89	61.43	4.2	21.1
Tionesta borough	615	634	659	337	351	322	1.34	1.34	457.5	250.7
Tionesta township	610	582	616	898	920	905	46.36	44.90	13.6	20.0
Franklin County	129 313	121 082	113 629	53 803	48 629	42 624	772.63	771.92	167.5	69.7
Antrim township	12 504	10 107	9 326	4 598	3 652	3 050	70.19	70.05	178.5	65.6
Chambersburg borough †	17 862	16 647	16 174	8 305	7 618	6 939	6.87	6.87	2 601.3	1 209.5
Fannett township	2 370	2 309	2 016	1 045	1 005	857	68.43	68.42	34.6	15.3
Greencastle borough	3 722	3 600	3 679	1 748	1 614	1 528	1.57	1.57	2 371.0	1 113.5
Greene township	12 284	11 930	11 470	5 309	4 897	4 427	56.76	56.75	216.4	93.5
Fayetteville CDP (part) †	893	1 146	1 565	381	458	579	1.38	1.38	647.8	276.4
Guilford CDP (part) †	115	103	92	45	43	33	0.02	0.02	5 967.5	2 335.1
Guilford township	13 100	11 893	10 567	5 130	4 372	3 466	52.58	52.56	249.2	97.6
Fayetteville CDP (part) †	1 881	1 887	1 637	766	720	651	1.88	1.88	1 000.3	407.3
Guilford CDP (part) †	1 720	1 515	1 540	706	614	543	1.23	1.23	1 396.6	573.3
Hamilton township †	8 949	7 745	6 504	3 612	2 980	2 266	35.68	35.68	250.8	101.2
Letterkenny township	2 074	2 251	1 960	829	999	751	70.43	70.29	29.5	11.8
Lurgan township	2 014	2 026	1 986	749	739	662	32.91	32.79	61.4	22.8
Mercersburg borough	1 540	1 640	1 617	770	727	687	0.97	0.97	1 581.0	790.5
Metal township	1 721	1 612	1 576	782	910	871	44.54	44.48	38.7	17.6
Mont Alto borough	1 357	1 395	1 592	576	455	437	0.58	0.58	2 339.5	993.1
Montgomery township	4 949	4 558	4 252	1 849	1 610	1 406	67.11	67.10	73.8	27.6
Orrstown borough	231	220	247	85	86	91	0.06	0.06	3 714.2	1 366.7
Peters township	4 251	4 090	4 060	1 718	1 628	1 524	56.03	55.89	76.1	30.7
Quincy township	5 846	5 704	5 792	1 917	1 739	1 683	44.66	44.65	130.9	42.9
St. Thomas township	5 775	5 861	5 711	2 292	2 181	2 010	51.73	51.71	111.7	44.3
Shippensburg borough (part)	1 119	1 003	885	509	463	383	0.70	0.70	1 605.7	730.4
Southampton township	6 138	5 484	4 604	2 359	2 107	1 627	38.02	38.01	161.5	62.1
Warren township	334	310	269	148	138	117	30.54	30.54	10.9	4.8
Washington township †	11 559	11 119	9 616	4 840	4 355	3 520	38.90	38.89	297.2	124.4
Fouzeville CDP †	862	1 188	1 371	388	462	506	0.65	0.65	1 321.5	594.8
Wayne Heights CDP	1 805	1 683	1 384	801	684	504	2.13	2.13	847.5	376.1
Waynesboro borough †	9 614	9 578	9 726	4 633	4 354	4 142	3.36	3.36	2 864.0	1 380.1
Fulton County	14 261	13 837	12 842	6 790	6 184	5 301	438.03	437.57	32.6	15.5
Ayr township	1 982	2 167	1 833	911	881	670	46.53	46.23	42.9	19.7
Belfast township	1 341	1 208	1 151	600	515	426	50.15	50.15	26.7	12.0
Bethel township †	1 420	1 317	1 292	644	585	513	37.08	37.08	38.3	17.4
Brush Creek township †	730	643	548	394	369	279	54.29	54.29	13.4	7.3
Dublin township	1 277	1 146	1 140	592	459	458	36.94	36.92	34.6	16.0
Licking Creek township	1 532	1 410	1 231	724	626	566	44.66	44.66	34.3	16.2
McConnellsburg borough	1 073	1 106	1 178	551	547	562	0.36	0.36	2 998.2	1 539.6
Taylor township	1 237	1 172	1 148	568	533	454	32.65	32.65	37.9	17.4
Thompson township	998	1 048	913	441	440	362	37.95	37.94	26.3	11.6
Todd township	1 488	1 434	1 281	735	644	503	28.97	28.91	51.5	25.4
Union township	634	623	571	326	306	242	30.50	30.50	20.8	10.7

**Table 5. Population and Housing Units: 1980 to 2000; and Area Measurements and Density: 2000—Con.**

[For information concerning historical counts, see "User Notes." Density computed using land area. For information on nonsampling error and definitions, see text]

State County County Subdivision Place	Population			Housing units			2000 area measurements in square miles		2000 average per square mile	
	2000	1990	1980	2000	1990	1980	Total area	Land area	Population	Housing units
<b>The State—Con.</b>										
Fulton County—Con.										
Valley-Hi borough .....	20	19	8	29	26	20	0.57	0.50	39.7	57.5
Wells township .....	529	544	548	275	253	246	37.38	37.38	14.2	7.4
Greene County .....	40 672	39 550	40 476	16 678	15 982	15 057	577.95	575.86	70.6	29.0
Aleppo township .....	597	656	721	282	272	261	27.27	27.27	21.9	10.3
Carmichaels borough .....	556	532	630	255	255	281	0.19	0.18	3 021.2	1 385.6
Center township .....	1 393	1 460	1 354	566	536	490	48.65	48.64	28.6	11.6
Clarksville borough .....	234	211	251	90	83	101	0.10	0.10	2 387.1	918.1
Cumberland township † .....	6 564	6 742	7 053	2 836	2 836	2 679	38.92	38.23	171.7	75.7
Fairdale CDP .....	1 955	2 049	2 046	926	913	865	1.42	1.42	1 378.2	652.8
Nemacolin CDP † .....	1 034	1 097	1 235	451	450	462	1.56	1.41	732.0	319.3
Dunkard township .....	2 358	2 386	2 647	1 073	972	982	31.96	31.66	74.5	33.9
Franklin township † .....	7 694	5 562	4 901	2 291	2 149	1 774	40.92	40.89	188.2	56.0
Morrisville CDP † .....	1 443	1 365	1 518	680	622	633	1.52	1.52	947.7	446.6
Freeport township .....	302	302	405	142	144	150	8.66	8.66	34.9	16.4
Gilmore township .....	295	365	356	153	162	149	21.69	21.69	13.6	7.1
Gray township .....	236	220	232	105	97	85	3.30	3.30	71.5	31.8
Greene township † .....	445	494	508	203	196	182	18.62	18.62	23.9	10.9
Greensboro borough .....	295	307	377	140	147	160	0.15	0.11	2 699.1	1 280.9
Jackson township .....	516	546	539	228	229	205	29.43	29.42	17.5	7.7
Jefferson borough .....	337	355	413	147	137	159	0.19	0.19	1 801.8	786.0
Jefferson township .....	2 528	2 536	2 671	1 087	1 033	986	21.76	21.64	116.8	50.2
Monongahela township .....	1 714	1 858	1 920	726	734	714	17.83	17.27	99.2	42.0
Morgan township .....	2 600	2 887	2 955	1 117	1 037	999	24.55	24.53	106.0	45.5
Morris township .....	1 040	898	870	375	333	301	35.82	35.80	29.0	10.5
Perry township .....	1 720	1 719	1 734	771	723	621	30.29	30.28	56.8	25.5
Rices Landing borough .....	443	457	516	190	186	210	0.89	0.77	574.8	246.5
Richhill township .....	1 062	1 102	1 183	518	485	459	56.07	56.00	19.0	9.3
Springhill township .....	476	504	504	224	215	183	22.10	22.10	21.5	10.1
Washington township .....	1 106	1 071	1 035	435	393	322	27.02	27.00	41.0	16.1
Wayne township † .....	1 223	1 317	1 493	536	538	506	39.48	39.44	31.0	13.6
Waynesburg borough .....	4 184	4 270	4 482	1 811	1 805	1 846	0.83	0.83	5 038.6	2 180.9
Whiteley township † .....	754	766	726	320	285	252	31.26	31.25	24.1	10.2
Huntingdon County † .....	45 586	44 164	42 253	21 058	19 286	16 901	889.03	874.05	52.2	24.1
Alexandria borough .....	401	411	435	160	158	182	0.11	0.11	3 503.4	1 397.9
Barree township .....	460	450	331	247	218	179	24.06	23.93	19.2	10.3
Birmingham borough † .....	91	109	121	44	54	53	0.06	0.06	1 454.2	703.1
Brady township † .....	1 035	1 053	967	440	399	337	31.58	31.43	32.9	14.0
Broad Top City borough .....	384	331	340	178	150	135	0.64	0.64	600.8	278.5
Carbon township .....	428	438	458	201	198	185	18.62	18.62	23.0	10.8
Cass township † .....	1 062	998	892	622	517	388	32.62	32.62	32.6	19.1
Cassville borough † .....	152	183	183	69	83	78	0.57	0.57	266.6	121.0
Clay township † .....	920	921	903	494	471	365	28.24	28.24	32.6	17.5
Coalmont borough .....	128	109	128	55	56	60	0.12	0.12	1 108.2	476.2
Cromwell township † .....	1 632	1 500	1 221	873	581	513	50.85	50.85	32.1	17.2
Dublin township .....	1 280	1 119	1 017	607	515	438	36.73	36.73	34.9	16.5
Dudley borough .....	192	232	282	89	94	102	0.38	0.38	509.8	236.3
Franklin township .....	447	466	464	238	231	202	31.70	31.70	14.1	7.5
Henderson township .....	972	933	854	562	563	408	25.99	25.87	37.6	21.7
Hopewell township .....	587	540	560	384	339	227	16.57	15.13	38.8	25.4
Huntingdon borough .....	6 918	6 843	7 042	2 817	2 715	2 698	3.53	3.45	2 006.2	816.9
Jackson township .....	882	816	743	675	585	479	72.52	72.46	12.2	9.3
Junata township .....	553	429	411	351	264	228	20.06	16.48	33.6	21.3
Lincoln township .....	319	320	340	265	238	164	21.11	18.94	16.8	14.0
Logan township .....	703	684	678	315	291	238	22.84	22.70	31.0	13.9
Mapleton borough .....	473	529	591	201	206	215	0.24	0.22	2 173.1	923.5
Marklesburg borough .....	216	165	188	138	114	88	0.89	0.89	243.5	155.6
Mill Creek borough .....	351	392	367	139	167	148	0.37	0.37	945.6	374.5
Miller township .....	514	474	404	239	220	179	22.43	22.43	22.9	10.7
Morris township .....	416	415	342	158	161	117	12.09	12.09	34.4	13.1
Mount Union borough .....	2 504	2 878	3 101	1 288	1 373	1 354	1.16	1.13	2 221.6	1 142.8
Oneida township .....	1 129	1 085	1 085	511	502	438	17.65	17.62	64.1	29.0
Orbisonia borough † .....	425	447	506	217	204	231	0.09	0.09	4 790.2	2 445.8
Penn township .....	1 054	956	933	666	638	391	34.27	28.22	37.3	23.6
Petersburg borough .....	455	469	543	193	186	189	0.38	0.38	1 182.1	501.4
Porter township .....	1 917	1 942	1 778	870	813	673	35.62	35.38	54.2	24.6
Rockhill Furnace borough † .....	414	421	472	186	185	181	0.31	0.31	1 323.8	594.7
Saltlick borough .....	343	347	373	152	147	147	0.31	0.31	1 112.6	493.1
Shade Gap borough .....	97	113	141	43	50	56	0.05	0.05	2 103.7	932.6
Shirley township † .....	2 526	2 494	2 387	1 272	1 126	970	58.54	58.22	43.4	21.8
Shirleysburg borough .....	140	140	147	64	69	62	0.16	0.16	878.5	401.6
Smithfield township .....	4 466	4 181	2 495	637	624	621	5.77	5.64	791.7	112.9
Springfield township .....	612	507	498	413	326	248	27.86	27.86	22.0	14.8
Spruce Creek township .....	263	281	366	146	145	149	8.25	8.20	32.1	17.8
Tell township .....	648	551	604	343	294	263	42.55	42.55	15.2	8.1
Three Springs borough † .....	445	422	501	217	194	193	1.24	1.24	357.7	174.4
Todd township .....	1 004	889	870	572	477	332	44.80	44.79	22.4	12.8
Union township † .....	1 005	992	1 065	638	521	428	39.39	39.22	25.6	16.3
Walker township .....	1 747	1 515	1 390	735	631	522	18.78	18.78	93.0	39.1
Warriors Mark township † .....	1 635	1 375	1 377	664	545	497	29.50	29.50	55.4	22.5
West township .....	528	572	519	287	270	217	31.00	30.99	17.0	9.3
Wood township .....	713	727	840	383	378	333	16.43	16.43	43.4	23.3
Indiana County .....	89 605	89 994	92 281	37 250	34 770	32 460	834.29	829.27	108.1	44.9
Armagh borough .....	131	104	133	59	48	59	0.06	0.06	2 301.9	1 036.7
Armstrong township .....	3 090	3 048	2 786	1 232	1 125	966	37.73	37.70	82.0	32.7
Jacksonville CDP (part) † .....	34	(X)	(X)	15	(X)	(X)	2.16	2.15	15.8	7.0
Banks township .....	997	995	1 084	456	426	421	31.84	31.84	31.3	14.3
Black Lick township † .....	1 317	1 225	1 164	540	460	398	27.94	27.44	48.0	19.7
Jacksonville CDP (part) † .....	82	(X)	(X)	46	(X)	(X)	0.29	0.29	283.6	159.1
Blairsville borough .....	3 607	3 595	4 166	1 830	1 780	1 765	1.39	1.39	2 591.3	1 314.7
Brush Valley township † .....	1 881	1 811	1 815	801	769	723	42.47	41.51	45.3	19.3
Buffington township † .....	1 275	1 217	1 261	517	466	435	30.66	30.48	41.8	17.0
Burrell township .....	3 746	3 669	4 152	1 632	1 501	1 452	24.47	23.72	157.9	68.8
Black Lick CDP † .....	1 438	1 100	1 313	597	436	430	2.58	2.56	562.4	233.5
Canoe township .....	1 670	1 915	1 788	690	717	662	27.14	27.14	61.5	25.4
Rossiter CDP † .....	790	(X)	(X)	282	(X)	(X)	1.86	1.86	424.3	151.4
Center township † .....	4 876	5 257	5 475	2 132	2 080	1 933	40.48	40.38	120.8	52.8
Lucerne Mines CDP † .....	951	1 074	1 195	427	444	441	0.86	0.86	1 105.8	496.5
Cherryhill township .....	2 842	2 764	2 540	1 099	978	869	49.52	48.81	58.2	22.5

**Table 5. Population and Housing Units: 1980 to 2000; and Area Measurements and Density: 2000—Con.**

[For information concerning historical counts, see "User Notes." Density computed using land area. For information on nonsampling error and definitions, see text]

State County County Subdivision Place	Population			Housing units			2000 area measurements in square miles		2000 average per square mile	
	2000	1990	1980	2000	1990	1980	Total area	Land area	Population	Housing units
<b>The State—Con.</b>										
Indiana County—Con.										
Cherry Tree borough	443	431	520	157	151	177	0.53	0.53	833.4	295.3
Clymer borough	1 547	1 499	1 761	734	647	681	0.59	0.59	2 606.6	1 236.8
Conemaugh township †	2 437	2 448	2 559	1 023	966	881	34.44	33.82	72.1	30.3
Creekside borough	323	337	383	153	149	147	0.22	0.22	1 455.0	689.2
East Mahoning township	1 196	1 140	977	473	430	365	31.38	31.38	38.1	15.1
East Wheatfield township	2 607	2 735	2 844	1 115	1 081	972	27.23	26.87	97.0	41.5
Ernest borough	501	492	584	221	216	221	0.23	0.23	2 134.6	941.6
Glen Campbell borough	306	313	352	125	129	135	0.93	0.93	327.8	133.9
Grant township	696	729	770	347	318	312	26.99	26.99	25.8	12.9
Green township	3 995	4 095	4 338	1 577	1 531	1 465	52.77	52.76	75.7	29.9
Commodore CDP †	337	(X)	(X)	147	(X)	(X)	0.77	0.77	438.7	191.3
Dicksonville CDP (part) †	431	(X)	(X)	186	(X)	(X)	0.80	0.80	537.1	231.8
Homer City borough †	1 844	1 809	2 248	869	845	921	0.56	0.56	3 298.3	1 554.4
Indiana borough	14 895	15 174	16 051	5 096	4 803	4 734	1.76	1.76	8 440.0	2 887.6
Marion Center borough	451	476	494	191	198	195	0.75	0.75	605.3	256.4
Montgomery township	1 706	1 729	1 813	701	671	641	28.70	28.66	59.5	24.5
North Mahoning township	1 383	1 254	1 174	522	475	436	28.31	28.31	48.8	18.4
Pine township	2 140	2 172	2 152	894	878	796	31.03	31.03	69.0	28.8
Heilwood CDP †	786	(X)	(X)	326	(X)	(X)	3.85	3.85	204.0	84.6
Plumville borough	342	390	431	145	150	151	0.51	0.51	673.3	285.4
Rayne township	3 292	3 339	3 207	1 318	1 196	1 115	47.26	47.21	69.7	27.9
Dicksonville CDP (part) †	19	(X)	(X)	9	(X)	(X)	0.08	0.08	234.7	111.2
Saltsburg borough †	955	990	964	445	432	423	0.24	0.21	4 628.9	2 156.9
Shelocta borough	127	108	139	55	51	55	0.10	0.10	1 231.5	533.3
Smicksburg borough	49	76	82	28	35	37	0.14	0.14	362.5	207.1
South Mahoning township	1 852	1 713	1 608	677	609	540	28.59	28.59	64.8	23.7
Washington township	1 805	1 861	1 602	714	652	526	38.26	38.26	47.2	18.7
West Mahoning township	1 128	1 032	824	357	315	268	29.37	29.37	38.4	12.2
West Wheatfield township	2 375	2 370	2 699	967	913	924	31.96	31.61	75.1	30.6
White township	14 034	13 788	13 177	6 553	5 777	4 840	42.87	42.57	329.6	153.9
Chevy Chase Heights CDP	1 511	1 535	1 824	805	708	688	1.28	1.28	1 181.3	629.3
Young township †	1 744	1 805	2 043	805	754	770	34.85	34.84	50.1	23.1
Jacksonville CDP (part) †	559	(X)	(X)	270	(X)	(X)	4.31	4.31	129.7	62.7
Jefferson County	45 932	46 083	48 303	22 104	21 242	20 661	656.87	655.48	70.1	33.7
Barnett township	272	269	262	378	395	362	15.11	14.54	18.7	26.0
Beaver township	544	551	524	234	232	219	21.55	21.55	25.2	10.9
Bell township	2 029	2 055	2 144	874	848	796	18.76	18.72	108.4	46.7
Big Run borough	686	699	822	307	326	339	0.71	0.71	965.9	432.3
Brockway borough †	2 182	2 207	2 376	994	999	953	1.16	1.16	1 879.5	856.2
Brookville borough †	4 230	4 184	4 568	1 976	1 910	1 893	3.23	3.22	1 312.6	613.2
Clover township	474	523	500	216	221	195	16.17	16.17	29.3	13.4
Corsica borough	354	337	381	157	156	160	0.47	0.47	758.9	336.6
Eldred township	1 277	1 197	1 111	873	811	769	46.56	46.56	27.4	18.7
Falls Creek borough (part)	939	1 033	1 158	427	434	447	0.91	0.91	1 027.4	467.2
Gaskill township †	671	674	671	327	289	284	21.53	21.52	31.2	15.2
Heath township	160	109	138	707	570	554	29.00	28.64	5.6	24.7
Henderson township †	1 727	1 377	1 287	604	515	478	21.98	21.96	78.6	27.5
Knox township	1 056	1 014	1 072	501	445	411	31.23	31.23	33.8	16.0
McCalmont township	1 068	1 006	1 089	462	442	434	26.33	26.33	40.6	17.5
Oliver township	1 129	1 119	1 199	518	476	463	30.39	30.39	37.1	17.0
Perry township	1 289	1 293	1 257	557	525	470	28.73	28.70	44.9	19.4
Pine Creek township	1 369	1 413	1 407	477	473	468	28.54	28.53	48.0	16.7
Polk township	294	305	216	389	366	322	30.69	30.66	9.6	12.7
Porter township	282	310	313	137	133	127	17.71	17.71	15.9	7.7
Punxsutawney borough †	6 271	6 782	7 479	3 042	3 111	3 241	3.42	3.42	1 836.2	890.7
Reynoldsville borough	2 710	2 818	3 016	1 233	1 258	1 286	1.45	1.45	1 874.2	852.7
Ringgold township	764	705	883	330	308	311	19.19	19.15	39.9	17.2
Rose township †	1 232	1 198	1 157	529	485	455	19.14	19.13	64.4	27.7
Snyder township †	2 432	2 535	2 626	1 063	1 041	966	41.75	41.74	58.3	25.5
Summersville borough	525	675	830	241	290	318	0.62	0.62	843.6	387.2
Sykesville borough	1 246	1 387	1 537	604	605	598	1.59	1.59	784.7	380.4
Timblin borough	151	165	197	72	73	85	0.91	0.91	166.4	79.4
Union township	816	733	721	401	355	291	17.77	17.77	45.9	22.6
Warsaw township	1 346	1 213	1 169	746	649	623	51.32	51.32	26.2	14.5
Washington township	1 931	1 939	1 943	823	777	719	47.76	47.52	40.6	17.3
Winslow township	2 591	2 526	2 586	1 114	993	959	45.50	45.47	57.0	24.5
Worthville borough	85	65	87	35	32	37	0.18	0.18	463.6	190.9
Young township †	1 800	1 667	1 577	756	699	628	15.53	15.53	115.9	48.7
Juniata County	22 821	20 625	19 188	10 031	8 505	7 786	393.57	391.59	58.3	25.6
Beale township	726	629	578	328	266	233	21.84	21.84	33.2	15.0
Delaware township	1 464	1 440	1 408	642	559	505	29.94	29.40	49.8	21.8
Fayette township	3 252	3 002	2 679	1 372	1 192	1 040	39.75	39.75	81.8	34.5
McAlisterville CDP †	765	(X)	(X)	366	(X)	(X)	0.94	0.94	818.2	391.4
Fermanagh township	2 544	2 249	2 097	1 098	915	882	32.48	32.10	79.2	34.2
Greenwood township	548	493	486	223	200	191	19.67	19.67	27.9	11.3
Lack township	750	714	616	570	455	409	56.90	56.90	13.2	10.0
East Rutherford CDP (part) †	23	(X)	(X)	9	(X)	(X)	0.08	0.08	299.5	117.2
Mifflin borough	627	660	648	260	266	270	0.18	0.18	3 506.9	1 454.2
Mifflintown borough	861	866	783	395	393	357	0.14	0.14	6 184.9	2 837.4
Milford township	1 758	1 429	1 452	747	593	547	40.43	40.01	43.9	18.7
Monroe township	2 042	1 800	1 651	765	661	607	19.63	19.63	104.0	39.0
Richfield CDP †	459	(X)	(X)	177	(X)	(X)	0.84	0.84	548.1	211.3
Port Royal borough	977	836	835	434	389	348	0.69	0.66	1 471.9	653.9
Spruce Hill township	724	694	618	335	254	240	21.66	21.66	33.4	15.5
Susquehanna township	1 261	1 022	823	444	380	299	16.49	16.49	76.5	26.9
Thompsontown borough	711	582	593	371	302	237	0.32	0.32	2 193.1	1 144.4
Turbett township	819	779	793	403	297	329	16.55	16.42	49.9	24.5
Tuscarora township	1 159	1 099	1 004	647	519	500	47.40	47.40	24.5	13.7
East Rutherford CDP (part) †	162	(X)	(X)	79	(X)	(X)	0.15	0.15	1 072.1	522.8
Walker township	2 598	2 331	2 124	997	864	768	29.50	29.02	89.5	34.4
Mexico CDP †	279	(X)	(X)	116	(X)	(X)	0.74	0.74	375.7	156.2
Lackawanna County †	213 295	219 097	227 908	95 362	91 738	89 572	464.51	458.63	465.1	207.9
Abington township	1 616	1 533	1 487	625	565	534	4.61	4.60	351.0	135.7
Archbald borough	6 220	6 291	6 295	2 594	2 458	2 261	16.84	16.82	369.9	154.2
Benton township	1 881	1 837	1 670	1 035	992	981	25.10	24.56	76.6	42.2
Blakely borough	7 027	7 222	7 438	3 010	2 928	2 748	3.86	3.86	1 818.3	778.8
Carbondale city †	9 804	10 664	11 255	4 527	4 489	4 495	3.24	3.24	3 027.5	1 398.0
Carbondale township	1 008	907	1 032	433	348	395	13.93	13.70	73.6	31.6

**Table 5. Population and Housing Units: 1980 to 2000; and Area Measurements and Density: 2000—Con.**

[For information concerning historical counts, see "User Notes." Density computed using land area. For information on nonsampling error and definitions, see text]

State County County Subdivision Place	Population			Housing units			2000 area measurements in square miles		2000 average per square mile	
	2000	1990	1980	2000	1990	1980	Total area	Land area	Population	Housing units
<b>The State—Con.</b>										
Lackawanna County †—Con.										
Clarks Green borough †	1 630	1 603	1 862	629	606	594	0.57	0.57	2 868.2	1 106.8
Clarks Summit borough	5 126	5 433	5 272	2 273	2 201	1 834	1.60	1.60	3 206.7	1 421.9
Clifton township	1 139	1 041	855	1 047	966	602	19.78	19.34	58.9	54.2
Covington township	1 994	2 055	1 858	838	814	689	23.63	23.51	84.8	35.7
Dalton borough †	1 294	1 369	1 383	519	497	490	3.16	3.10	417.4	167.4
Dickson City borough †	6 205	6 276	6 699	2 913	2 795	2 757	4.71	4.71	1 317.4	618.5
Dunmore borough	14 018	15 403	16 781	6 528	6 307	6 194	8.74	8.74	1 603.7	746.8
Elmhurst township	838	834	953	274	261	266	1.89	1.81	462.5	151.2
Fell township †	2 331	2 426	2 817	1 031	1 111	1 157	15.36	15.28	152.5	67.5
Glenburn township †	1 212	1 242	1 257	503	473	472	4.90	4.74	255.7	106.1
Glenburn CDP †	1 212	1 242	(X)	503	473	(X)	4.90	4.74	255.7	106.1
Greenfield township	1 990	1 743	1 524	983	866	863	21.44	20.82	95.6	47.2
Jefferson township †	3 592	3 438	3 132	1 529	1 446	1 301	34.05	33.51	107.2	45.6
Mount Cobb CDP (part) †	2 116	2 014	(X)	884	833	(X)	16.70	16.52	128.1	53.5
Jermyn borough	2 287	2 263	2 411	1 012	957	940	0.78	0.78	2 931.3	1 297.1
Jessup borough	4 718	4 605	4 974	2 073	1 913	1 937	6.73	6.69	704.9	309.7
La Plume township †	603	647	1 001	264	251	266	2.41	2.40	251.0	109.9
Madison township	2 542	2 207	1 659	985	802	651	17.10	16.98	149.7	58.0
Mount Cobb CDP (part) †	24	29	(X)	9	10	(X)	0.10	0.10	239.7	89.9
Mayfield borough	1 756	1 890	1 812	795	762	670	2.44	2.44	718.6	325.3
Moosic borough †	5 575	5 397	6 068	2 206	2 157	2 190	6.52	6.46	863.4	341.6
Moscow borough	1 883	1 527	1 536	714	578	525	2.75	2.75	684.3	259.5
Newton township	2 699	2 843	2 521	961	828	742	22.69	22.42	120.4	42.9
North Abington township	782	691	619	275	238	225	9.48	9.47	82.6	29.0
Old Forge borough †	8 798	8 834	9 304	3 981	3 798	3 740	3.45	3.45	2 546.9	1 152.4
Olyphant borough	4 978	5 222	5 204	2 381	2 229	2 096	5.44	5.38	925.3	442.6
Ransom township	1 429	1 608	1 506	579	584	468	17.96	17.63	81.0	32.8
Roaring Brook township †	1 637	1 966	1 895	656	695	608	22.12	21.66	75.6	30.3
Scott township	4 931	5 350	4 624	2 123	2 020	1 864	27.67	27.33	180.4	77.7
Scranton city	76 415	81 805	88 117	35 336	35 357	36 159	25.44	25.23	3 029.2	1 400.8
South Abington township †	8 638	6 377	6 353	3 062	2 225	2 057	9.11	8.97	963.3	341.5
Spring Brook township †	2 367	2 097	2 144	985	855	791	34.69	34.09	69.4	28.9
Taylor borough	6 475	6 941	7 246	2 872	2 828	2 819	5.22	5.22	1 240.0	550.0
Thornhurst township †	798	486	326	561	442	263	23.23	23.00	34.7	24.4
Throop borough †	4 010	4 070	4 166	1 813	1 688	1 584	5.04	5.04	796.3	360.0
Vandling borough †	738	660	557	315	296	244	1.30	1.30	566.1	241.6
West Abington township †	311	294	295	122	112	100	5.46	5.44	57.2	22.4
Lancaster County	470 658	422 822	362 346	179 990	156 462	129 368	983.81	949.06	495.9	189.7
Adamstown borough (part)	1 201	1 108	1 107	532	457	429	1.36	1.36	882.6	391.0
Akron borough †	4 046	3 869	3 471	1 687	1 593	1 279	1.26	1.26	3 199.8	1 334.2
Bart township †	3 003	2 774	2 235	836	791	632	16.21	16.21	185.3	51.6
Brecknock township †	6 699	5 197	4 088	2 161	1 662	1 215	24.93	24.92	268.8	86.7
Caernarvon township	4 278	3 946	3 392	1 303	1 155	988	22.98	22.98	186.2	56.7
Christiana borough	1 124	1 045	1 183	391	401	395	0.53	0.53	2 121.6	738.0
Clay township †	5 173	5 050	3 718	1 801	1 669	1 202	22.77	22.23	232.7	81.0
Colerain township	3 261	2 867	2 118	989	835	645	29.40	28.79	113.3	34.3
Columbia borough †	10 311	10 701	10 466	4 595	4 452	4 092	2.67	2.44	4 227.8	1 884.1
Conestoga township †	3 749	3 470	3 032	1 409	1 289	1 085	16.43	14.62	256.3	96.3
Conoy township	3 067	2 687	2 309	1 130	953	792	18.56	14.84	206.6	76.1
Denver borough †	3 332	2 861	2 018	1 298	1 091	780	1.31	1.31	2 550.8	993.7
Drumore township	2 243	2 114	1 682	819	790	590	28.92	23.90	93.8	34.3
Earl township †	6 183	5 515	5 125	2 126	1 656	1 461	21.98	21.95	281.7	96.9
East Cocalico township †	9 954	7 809	6 354	3 557	2 824	2 086	20.61	20.61	482.9	172.6
Reamstown CDP	3 498	2 649	1 308	1 194	954	465	2.27	2.27	1 542.0	526.3
East Donegal township †	5 405	4 484	4 063	2 010	1 563	1 399	24.10	21.82	247.7	92.1
Maytown CDP	2 604	1 720	1 479	962	577	481	3.67	3.67	709.4	262.1
East Drumore township	3 535	3 225	2 496	1 079	968	734	23.22	23.22	152.2	46.5
East Earl township †	5 723	5 491	4 872	1 795	1 710	1 463	24.66	24.61	232.6	73.0
East Hempfield township †	21 399	18 597	15 152	8 761	7 446	5 882	21.15	21.15	1 011.6	414.2
Salunga-Landisville CDP (part)	2 969	2 703	(X)	1 160	1 025	(X)	1.84	1.84	1 616.2	631.5
East Lampeter township †	13 556	11 999	9 760	5 611	4 794	3 749	20.01	19.95	679.5	281.2
Leacock-Leola-Bareville CDP (part) †	—	—	(X)	—	—	(X)	—	—	—	—
East Petersburg borough †	4 450	4 197	3 600	1 766	1 601	1 251	1.21	1.21	3 688.6	1 463.8
Eden township	1 856	1 857	1 498	606	555	466	12.42	12.42	149.4	48.8
Elizabeth township †	3 833	3 691	2 379	1 334	1 269	792	17.77	17.58	218.0	75.9
Brickerville CDP	1 287	1 268	(X)	438	410	(X)	2.22	2.22	580.0	197.4
Elizabethtown borough †	11 887	9 952	8 233	4 483	3 785	3 040	2.61	2.60	4 567.4	1 722.5
Ephrata borough †	13 213	12 133	11 095	5 672	5 047	4 403	3.61	3.60	3 672.7	1 576.6
Ephrata township †	8 026	7 116	4 789	2 747	2 322	1 501	16.23	16.23	494.5	169.2
Fulton township	2 826	2 688	2 229	1 043	1 006	826	29.31	25.91	109.1	40.3
Lancaster city †	56 348	55 551	54 725	23 024	22 468	21 959	7.40	7.40	7 616.5	3 112.1
Lancaster township †	13 944	13 187	10 833	6 094	5 534	4 341	6.02	6.02	2 314.9	1 011.7
Leacock township	4 878	4 668	4 119	1 476	1 375	1 219	20.69	20.67	236.0	71.4
Litz borough	9 029	8 280	7 590	3 827	3 217	2 866	2.32	2.32	3 884.0	1 646.2
Little Britain township	3 514	2 701	2 131	1 156	855	699	27.54	27.39	128.3	42.2
Manheim borough †	4 784	5 011	5 015	2 075	2 104	1 978	1.40	1.40	3 416.7	1 481.9
Manheim township †	33 697	28 880	26 042	13 434	11 009	9 390	24.30	24.21	1 391.6	554.8
Manor township †	16 498	14 130	11 474	6 710	5 431	4 174	48.61	38.55	427.9	174.0
Marietta borough	2 689	2 778	2 740	1 168	1 144	1 059	0.75	0.75	3 587.0	1 558.1
Martic township	4 990	4 362	3 286	1 789	1 524	1 154	32.71	29.02	172.0	61.7
Millersville borough †	7 774	8 099	7 668	2 469	2 324	2 027	2.04	2.04	3 811.4	1 210.5
Mount Joy borough †	6 765	6 398	5 680	2 957	2 628	2 284	2.35	2.35	2 884.7	1 260.9
Mount Joy township †	7 944	6 227	5 128	2 947	2 213	1 640	27.96	27.96	284.1	105.4
Rheems CDP (part)	53	43	162	23	19	70	0.03	0.03	1 546.5	671.1
Mountville borough	2 444	1 977	1 505	1 041	791	585	0.86	0.86	2 856.8	1 216.8
New Holland borough †	5 092	4 484	4 147	2 159	1 885	1 589	2.08	2.08	2 444.2	1 036.3
Paradise township †	4 698	4 430	4 084	1 600	1 436	1 330	18.67	18.62	252.4	85.9
Paradise CDP	1 028	1 043	1 107	386	374	407	1.16	1.13	907.4	340.7
Penn township †	7 312	6 760	5 865	2 671	2 335	1 972	29.64	29.63	246.8	90.2
Pequea township †	4 358	4 512	3 557	1 626	1 600	1 184	13.61	13.61	320.3	119.5
Willow Street CDP (part) †	1 102	1 192	(X)	423	444	(X)	0.71	0.71	1 553.3	596.2
Providence township	6 651	6 071	4 781	2 486	2 181	1 667	20.14	20.14	330.3	123.4
Quarryville borough	1 994	1 642	1 558	864	724	659	1.31	1.31	1 520.9	659.0
Rapho township †	8 578	8 211	7 157	3 185	2 916	2 490	47.54	47.54	180.5	67.0
Sadsbury township †	3 025	2 712	2 048	899	803	603	19.72	19.72	153.4	45.6
Salisbury township	10 012	8 527	7 126	3 112	2 704	2 194	41.86	41.86	239.2	74.4
Gap CDP †	1 611	1 226	(X)	597	490	(X)	2.79	2.79	576.5	213.6
Strasburg borough †	2 800	2 568	1 999	1 135	1 032	786	1.03	1.03	2 714.1	1 106.2
Strasburg township †	4 021	3 688	3 188	1 295	1 192	967	20.04	20.00	201.1	64.8



**Table 5. Population and Housing Units: 1980 to 2000; and Area Measurements and Density: 2000—Con.**

[For information concerning historical counts, see "User Notes." Density computed using land area. For information on nonsampling error and definitions, see text]

State County County Subdivision Place	Population			Housing units			2000 area measurements in square miles		2000 average per square mile	
	2000	1990	1980	2000	1990	1980	Total area	Land area	Population	Housing units
<b>The State—Con.</b>										
<b>Lancaster County—Con.</b>										
Terre Hill borough	1 237	1 282	1 217	454	446	423	0.46	0.46	2 710.3	994.7
Upper Leacock township	8 229	7 254	6 569	2 854	2 528	2 185	18.09	18.00	457.1	158.5
Leacock-Leola-Bareville CDP (part) †	5 661	4 772	(X)	2 132	1 839	(X)	4.49	4.49	1 260.0	474.5
Warwick township †	15 475	11 622	8 213	5 707	4 077	2 766	19.87	19.79	782.0	288.4
Rothsville CDP †	3 017	2 097	1 263	1 060	765	493	2.47	2.47	1 221.0	429.0
West Cocalico township †	6 967	5 521	4 948	2 383	1 890	1 582	27.63	27.58	252.6	86.4
West Donegal township †	6 539	5 605	4 862	2 560	1 631	1 332	15.57	15.57	420.1	164.5
Rheems CDP (part)	1 504	1 001	1 105	498	349	348	1.14	1.14	1 314.9	435.4
West Earl township	6 766	6 434	5 552	2 283	2 033	1 679	18.00	17.64	383.5	129.4
Leacock-Leola-Bareville CDP (part) †	964	913	(X)	374	303	(X)	1.54	1.54	627.3	243.4
West Hempfield township †	15 128	12 942	8 239	5 542	4 339	2 869	20.93	18.86	802.3	293.9
Salunga-Landisville CDP (part)	1 802	1 536	(X)	620	555	(X)	1.21	1.21	1 492.6	513.5
West Lampeter township †	13 145	9 865	6 836	5 467	4 109	2 539	16.43	16.43	800.0	332.7
Willow Street CDP (part) †	6 156	4 625	(X)	2 900	2 184	(X)	4.70	4.70	1 308.8	616.6
<b>Lawrence County</b>										
Bessemer borough †	1 172	1 196	1 293	496	500	488	1.73	1.67	701.1	296.7
Ellport borough	1 148	1 243	1 290	501	487	474	0.46	0.43	2 642.4	1 153.2
Ellwood City borough (part) †	7 956	8 044	9 203	3 679	3 639	3 765	2.06	2.02	3 944.3	1 823.9
Enon Valley borough	387	355	408	149	133	144	0.52	0.52	746.5	287.4
Hickory township	2 356	2 317	2 456	982	947	870	16.09	16.08	146.5	61.1
Little Beaver township	1 310	1 251	1 060	502	435	335	20.55	20.42	64.1	24.6
Mahoning township	3 447	3 560	3 686	1 436	1 405	1 369	25.00	24.55	140.4	58.5
Neshannock township	9 216	8 373	8 662	3 978	3 436	3 190	17.39	17.33	531.9	229.6
New Castle Northwest CDP	1 535	1 515	1 685	731	686	698	0.86	0.86	1 791.8	853.3
New Beaver borough	1 677	1 736	1 885	696	662	671	14.51	14.47	115.9	48.1
New Castle city	26 309	28 334	33 621	11 709	12 463	13 325	8.58	8.54	3 082.0	1 371.6
New Wilmington borough	2 452	2 706	2 774	611	612	624	1.08	1.06	2 313.2	576.4
North Beaver township †	4 022	3 982	4 367	1 580	1 473	1 527	43.25	43.06	93.4	36.7
Perry township	1 930	1 841	2 057	772	700	727	18.46	18.39	104.9	42.0
Plain Grove township	854	791	754	351	347	298	17.97	17.97	47.7	19.6
Pulaski township	3 658	3 469	4 189	1 358	1 261	1 440	30.54	30.47	120.0	44.6
Scott township	2 235	2 200	1 821	895	816	689	19.72	19.67	113.6	45.5
Shenango township †	7 633	7 187	7 937	2 996	2 667	2 660	24.43	24.42	312.6	122.7
Slippery Rock township †	3 179	3 196	3 234	1 285	1 199	1 105	30.20	30.13	105.5	42.7
S.N.P.J. borough	—	12	16	—	6	12	0.70	0.70	—	—
South New Castle borough	808	805	879	326	322	327	0.34	0.34	2 380.0	960.2
Taylor township	1 198	1 326	1 519	506	490	517	5.35	5.10	234.9	99.2
Union township	5 103	5 581	6 544	2 227	2 223	2 323	9.66	9.62	530.3	231.4
Oakland CDP	1 516	1 766	1 935	656	685	706	0.92	0.92	1 653.3	715.4
Oakwood CDP	2 249	2 541	3 090	978	1 026	1 085	2.56	2.56	877.0	381.4
Volant borough	113	152	203	64	71	78	0.11	0.11	991.3	561.5
Wampum borough	678	666	851	310	308	346	0.96	0.92	736.1	336.6
Washington township	714	671	750	289	275	288	16.62	16.40	43.5	17.6
Wayne township †	2 328	2 785	3 130	946	1 094	1 145	16.42	16.12	144.4	58.7
Wilmington township	2 760	2 467	2 561	991	873	849	20.05	20.03	137.8	49.5
<b>Lebanon County</b>										
Annvile township †	120 327	113 744	108 582	49 320	44 634	40 090	362.60	361.86	332.5	136.3
Annvile CDP †	4 518	4 294	4 493	1 556	1 442	1 436	1.59	1.58	2 864.6	986.6
Bethel township	4 518	4 294	4 493	1 556	1 442	1 436	1.59	1.58	2 864.6	986.6
Fredericksburg CDP †	4 526	4 343	4 042	1 710	1 575	1 423	34.75	34.72	130.3	49.2
Cleona borough	987	2 338	(X)	407	880	(X)	1.97	1.97	501.5	206.8
Cold Spring township †	2 148	2 322	2 003	913	915	750	0.87	0.87	2 464.9	1 047.7
Fort Indiantown Gap CDP (part) †	49	r 13	89	25	r 10	31	24.34	24.33	2.0	1.0
Cornwall borough	3 486	3 231	2 653	1 261	1 211	838	9.87	9.76	357.2	129.2
East Hanover township †	2 858	3 058	2 952	1 091	1 105	1 063	32.79	32.64	87.6	33.4
Fort Indiantown Gap CDP (part) †	27	(X)	(X)	12	(X)	(X)	8.52	8.38	3.2	1.4
Heidelberg township	3 832	3 797	3 583	1 389	1 304	1 180	24.19	24.18	158.5	57.4
Schaefferstown CDP †	984	(X)	(X)	386	(X)	(X)	2.69	2.69	365.8	143.5
Jackson township	6 338	5 732	5 028	2 478	2 010	1 661	23.93	23.79	266.4	104.1
Jonestown borough	1 028	931	814	418	380	315	0.64	0.64	1 597.0	649.4
Lebanon city †	24 461	24 800	25 711	11 220	10 996	10 732	4.19	4.19	5 844.8	2 681.0
Millcreek township	2 921	2 687	2 564	1 090	968	912	20.37	20.36	143.5	53.5
Newmanstown CDP	1 536	1 410	1 417	635	554	562	2.19	2.19	702.3	290.3
Mount Gretna borough †	242	303	280	205	186	191	0.16	0.16	1 557.5	1 319.4
Myerstown borough	3 171	3 236	3 131	1 339	1 232	1 164	0.89	0.89	3 559.1	1 502.9
North Annville township †	2 279	2 441	2 421	861	889	833	17.45	17.42	130.9	49.4
North Cornwall township †	6 403	4 886	4 401	2 604	2 024	1 660	9.52	9.52	672.8	273.6
Pleasant Hill CDP (part)	2 245	1 594	1 099	955	679	416	0.43	0.43	5 184.6	2 205.5
North Lebanon township	10 629	9 741	8 343	4 234	3 695	2 997	17.01	16.90	629.0	250.6
Avon CDP (part) †	237	259	240	118	121	108	0.14	0.14	1 644.9	819.0
Pleasant Hill CDP (part)	8	6	17	6	4	9	0.12	0.12	65.1	48.8
Sand Hill CDP †	2 345	2 307	1 837	917	833	646	1.01	1.01	2 312.5	904.3
North Londonderry township †	6 771	5 630	4 749	2 782	2 173	1 525	10.81	10.81	626.5	257.4
Palmyra borough	7 096	6 910	7 228	3 363	3 120	3 028	1.86	1.86	3 814.3	1 807.7
Richland borough	1 508	1 457	1 470	602	557	526	1.56	1.56	965.7	385.5
South Annville township †	2 946	3 008	2 792	1 129	1 098	972	19.65	19.65	149.9	57.5
Timber Hills CDP (part) †	—	(X)	(X)	—	(X)	(X)	0.01	0.01	—	—
South Lebanon township	8 383	7 491	7 431	3 030	2 465	2 261	21.84	21.77	385.1	139.2
Avon CDP (part) †	2 619	2 455	1 119	798	682	406	1.47	1.47	1 782.0	543.0
Lebanon South CDP †	2 145	1 764	1 865	974	773	757	0.79	0.79	2 711.6	1 231.3
South Londonderry township †	5 458	4 502	3 777	2 138	1 679	1 362	24.08	24.06	226.8	88.9
Campbelltown CDP †	2 415	1 609	1 250	939	637	484	2.89	2.89	836.2	325.1
Timber Hills CDP (part) †	329	(X)	(X)	166	(X)	(X)	0.69	0.69	479.6	242.0
Swatara township	3 941	3 318	3 443	1 487	1 231	1 170	21.18	21.17	186.1	70.2
Union township †	2 590	r 2 745	2 700	1 105	r 1 097	1 001	29.94	29.92	86.6	36.9
Fort Indiantown Gap CDP (part) †	58	(X)	(X)	25	(X)	(X)	9.76	9.75	5.9	2.6
West Cornwall township †	1 909	1 996	1 597	944	925	716	8.73	8.72	218.9	108.2
Mount Gretna Heights CDP †	360	(X)	(X)	292	(X)	(X)	0.13	0.13	2 815.5	2 283.7
Quentin CDP †	529	(X)	(X)	235	(X)	(X)	0.62	0.62	850.6	377.9
Timber Hills CDP (part) †	—	(X)	(X)	—	(X)	(X)	0.06	0.06	—	—
West Lebanon township	836	872	887	346	347	343	0.41	0.40	2 079.5	860.7
Pleasant Hill CDP (part)	48	59	(X)	21	21	(X)	0.18	0.17	276.1	120.8
<b>Lehigh County †</b>										
Alburtis borough	312 090	291 130	272 349	128 910	118 335	106 005	348.34	346.66	900.3	371.9
Allentown city †	2 117	1 415	1 428	799	502	502	0.71	0.71	2 993.2	1 129.7
Bethlehem city (part) †	106 632	r 105 301	103 758	45 960	r 45 793	43 763	17.97	17.74	6 011.5	2 591.1
Catasauqua borough	19 029	r 18 866	19 865	8 542	r 8 252	8 079	4.46	4.39	4 339.2	1 947.9
Coopersburg borough †	6 588	6 662	6 711	2 747	2 625	2 548	1.30	1.27	5 205.7	2 170.6
Coopersburg borough †	2 582	2 599	2 595	1 050	958	899	0.93	0.93	2 780.7	1 130.8

**Table 5. Population and Housing Units: 1980 to 2000; and Area Measurements and Density: 2000—Con.**

[For information concerning historical counts, see "User Notes." Density computed using land area. For information on nonsampling error and definitions, see text]

State County County Subdivision Place	Population			Housing units			2000 area measurements in square miles		2000 average per square mile	
	2000	1990	1980	2000	1990	1980	Total area	Land area	Population	Housing units
<b>The State—Con.</b>										
Lehigh County †—Con.										
Coplay borough	3 387	3 267	3 130	1 484	1 350	1 177	0.65	0.63	5 373.1	2 354.2
Emmaus borough †	11 313	11 157	11 001	5 186	4 870	4 359	2.89	2.89	3 918.8	1 796.4
Fountain Hill borough †	4 614	4 637	4 805	2 029	1 936	1 789	0.71	0.71	6 542.8	2 877.2
Hanover township †	1 913	† 2 033	2 223	937	† 889	949	4.23	4.21	454.6	222.7
Heidelberg township †	3 279	3 250	2 691	1 234	1 089	900	24.70	24.70	132.7	50.0
Lower Macungie township †	19 220	16 871	12 958	7 405	6 171	4 529	22.57	22.57	851.5	328.1
Ancient Oaks CDP	3 161	2 663	(X)	1 125	857	(X)	2.20	2.20	1 440.0	512.5
Lower Milford township †	3 617	3 269	2 865	1 308	1 151	921	19.65	19.65	184.1	66.6
Lowhill township †	1 869	1 602	1 356	703	578	474	13.99	13.99	133.6	50.2
Lynn township	3 849	3 220	2 733	1 453	1 210	978	41.65	41.44	92.9	35.1
Macungie borough	3 039	2 597	1 899	1 418	1 147	778	0.99	0.99	3 057.0	1 426.4
North Whitehall township †	14 731	10 827	8 820	5 473	4 059	3 216	28.87	28.52	516.5	191.9
Schnecksville CDP †	1 989	1 780	(X)	738	634	(X)	1.26	1.26	1 572.5	583.5
Salisbury township †	13 498	13 401	12 259	5 281	5 071	4 325	11.14	11.02	1 224.9	479.2
Slatington borough	4 434	4 678	4 277	1 867	1 849	1 669	1.38	1.32	3 354.6	1 412.5
South Whitehall township †	18 028	18 261	15 919	7 154	6 689	5 650	17.21	17.12	1 052.8	417.8
Upper Macungie township †	13 895	8 757	7 446	5 335	3 343	2 602	26.34	26.24	529.5	203.3
Upper Milford township †	6 889	6 304	5 013	2 576	2 222	1 698	17.91	17.91	384.7	143.9
Upper Saucon township †	11 939	9 775	9 635	4 117	3 360	3 024	24.70	24.67	483.9	166.9
Washington township †	6 588	6 356	5 152	2 594	2 340	1 849	23.78	23.66	278.4	109.6
Weisenberg township †	4 144	3 246	2 272	1 514	1 119	814	26.82	26.82	154.5	56.5
Whitehall township †	24 896	22 779	21 538	10 744	9 762	8 513	12.79	12.57	1 981.1	855.0
Fullerton CDP †	14 268	13 127	8 055	6 484	6 054	3 291	3.74	3.74	3 815.5	1 733.9
Hokendauqua CDP	3 411	3 413	(X)	1 444	1 379	(X)	1.10	1.10	3 095.5	1 310.4
Luzerne County †										
Ashley borough	319 250	328 149	343 079	144 686	138 724	136 201	907.13	890.81	358.4	162.4
Avoca borough †	2 866	3 291	3 512	1 386	1 433	1 387	0.92	0.92	3 105.2	1 501.7
Bear Creek township †	2 851	2 897	3 536	1 267	1 131	1 323	0.89	0.89	3 186.0	1 415.9
Bear Creek Village borough †	2 580	† 2 725	3 076	1 216	† 1 300	1 342	67.83	66.19	39.0	18.4
Black Creek township †	284	(X)	(X)	134	(X)	(X)	1.97	1.85	153.3	72.3
Buck township †	2 132	1 937	1 927	965	786	720	24.56	24.45	87.2	39.5
Butler township †	396	† 371	397	252	† 248	222	16.98	16.93	23.4	14.9
Conyngham borough	7 166	† 6 023	5 537	2 747	† 2 146	1 868	33.58	33.29	215.2	82.5
Conyngham township †	1 958	2 060	2 242	817	846	845	1.07	1.07	1 834.8	765.6
Courtale borough	1 385	† 1 505	1 663	691	† 720	730	16.71	15.84	87.4	43.6
Dallas borough †	791	784	844	328	309	299	1.03	1.03	771.5	319.9
Dallas township †	2 557	2 567	2 679	1 094	1 058	979	2.38	2.29	1 116.9	477.8
Back Mountain CDP (part) †	8 179	7 625	7 287	3 125	2 813	2 417	18.93	18.73	436.7	166.9
Dennison township †	8 179	(X)	(X)	3 125	(X)	(X)	18.93	18.73	436.7	166.9
Dorrance township †	908	† 805	753	492	† 462	402	34.83	34.68	26.2	14.2
Mountain Top CDP (part) †	2 109	1 778	1 815	816	675	595	24.31	24.14	87.4	33.8
Dupont borough †	2 109	(X)	(X)	816	(X)	(X)	24.31	24.14	87.4	33.8
Duryea borough †	2 719	2 984	3 460	1 354	1 316	1 338	1.52	1.52	1 790.9	891.8
Edwardsville borough	4 634	4 869	5 415	2 151	2 089	2 132	5.73	5.51	841.0	390.4
Exeter borough	4 984	5 399	5 729	2 587	2 553	2 526	1.22	1.18	4 233.5	2 197.4
Exeter township †	5 955	5 691	5 493	2 641	2 255	2 041	4.96	4.66	1 278.4	567.0
Back Mountain CDP (part) †	2 557	2 457	2 355	1 038	864	780	13.37	12.88	198.5	80.6
Fairmount township †	—	(X)	(X)	—	(X)	(X)	0.01	0.01	—	—
Fairview township	1 226	1 211	1 167	598	493	499	46.29	45.60	26.9	13.1
Mountain Top CDP (part) †	3 995	3 014	2 908	1 502	1 133	998	9.75	9.74	410.2	154.2
Forty Fort borough	3 995	(X)	(X)	1 502	(X)	(X)	9.75	9.74	410.2	154.2
Foster township †	4 579	5 049	5 590	2 098	2 126	2 237	1.54	1.34	3 418.3	1 566.2
Franklin township †	3 323	† 3 376	3 961	1 657	† 1 617	1 489	45.12	44.83	74.1	37.0
Back Mountain CDP (part) †	1 601	1 414	1 473	679	541	520	13.05	12.72	125.9	53.4
Freeland borough	1 601	(X)	(X)	679	(X)	(X)	13.05	12.71	126.0	53.4
Hanover township †	3 643	3 909	4 285	1 847	1 754	1 805	0.70	0.70	5 230.0	2 651.6
Harveys Lake borough †	11 488	12 050	12 601	5 338	5 106	4 987	19.15	18.82	610.5	283.7
Hazle township †	2 888	2 746	2 318	1 735	1 685	1 677	6.37	5.35	540.1	324.5
Hazleton city †	9 000	9 323	9 495	4 002	3 836	3 634	45.16	44.92	200.3	89.1
Hollenback township †	23 329	24 730	27 318	11 556	11 343	11 471	5.97	5.97	3 904.6	1 934.1
Hughestown borough	1 243	† 1 202	1 006	466	† 407	331	15.58	15.58	79.8	29.9
Hunlock township †	1 541	1 734	1 783	659	644	613	0.89	0.89	1 734.6	741.8
Huntington township	2 568	2 496	2 419	988	936	859	21.57	21.29	120.6	46.4
Jackson township †	2 104	1 905	1 943	893	752	736	28.65	28.42	74.0	31.4
Back Mountain CDP (part) †	4 453	5 336	2 941	1 004	907	709	13.37	13.28	335.4	75.6
Jeddo borough	4 453	(X)	(X)	1 004	(X)	(X)	13.37	13.28	335.4	75.6
Jenkins township †	144	124	128	66	53	56	0.30	0.30	474.9	217.7
Kingston borough	4 584	† 4 729	4 508	1 843	† 1 902	1 622	13.85	13.59	337.4	135.7
Kingston township	13 855	14 507	15 681	6 555	6 570	6 616	2.21	2.14	6 461.6	3 057.1
Back Mountain CDP (part) †	7 145	6 763	6 535	2 923	2 573	2 269	13.88	13.58	526.2	215.3
Laffin borough	7 145	(X)	(X)	2 923	(X)	(X)	13.88	13.58	526.2	215.3
Lake township †	1 502	1 498	1 650	632	548	550	1.35	1.35	1 111.0	467.5
Larksville borough †	2 110	1 924	1 783	865	† 786	673	27.03	26.98	78.2	32.1
Lehman township	2 106	(X)	(X)	863	(X)	(X)	27.02	26.98	78.0	32.0
Back Mountain CDP (part) †	4 694	4 700	4 410	1 939	1 808	1 705	4.92	4.76	986.0	407.3
Laurel Run borough	723	708	725	292	265	250	5.13	5.13	140.9	56.9
Lehman township	3 206	3 076	3 030	1 403	1 361	1 265	22.93	21.67	148.0	64.8
Back Mountain CDP (part) †	3 206	(X)	(X)	1 403	(X)	(X)	22.93	21.67	148.0	64.8
Luzerne borough	2 952	3 206	3 703	1 520	1 521	1 552	0.69	0.69	4 299.3	2 213.7
Nanticoke city	10 955	12 267	13 044	5 487	5 635	5 699	3.61	3.51	3 124.0	1 564.7
Nescopeck borough	1 528	1 651	1 768	729	735	758	1.00	1.00	1 534.8	732.3
Nescopeck township	1 096	1 072	833	459	394	324	18.75	18.08	60.6	25.4
New Columbus borough	215	228	214	96	91	74	3.16	3.16	68.1	30.4
Newport township	5 006	4 593	4 989	2 166	2 082	2 109	16.80	16.36	306.1	132.4
Glen Lyon CDP †	1 881	2 082	2 352	1 089	1 041	1 053	3.41	3.34	563.5	326.3
Nuangola borough	671	701	726	370	389	393	1.28	1.13	594.7	327.9
Penn Lake Park borough	269	242	217	222	206	195	2.05	1.96	137.5	113.5
Pittston city	8 104	9 389	9 930	3 902	4 029	3 862	1.73	1.60	5 072.6	2 442.4
Pittston township †	3 450	2 725	3 611	1 437	1 022	1 190	14.38	14.36	240.2	100.1
Plains township †	10 906	† 10 999	11 338	5 007	† 4 382	4 218	13.56	13.27	822.1	377.4
Plymouth borough	6 507	7 134	7 605	3 260	3 318	3 291	1.19	1.10	5 924.2	2 968.0
Plymouth township †	2 097	1 773	2 437	899	717	966	15.99	15.51	135.2	58.0
Back Mountain CDP (part) †	—	(X)	(X)	—	(X)	(X)	0.01	—	—	—
Pringle borough	991	1 161	1 221	459	465	453	0.47	0.47	2 130.5	986.8
Rice township †	2 460	1 907	1 921	950	686	616	11.33	11.08	222.0	85.7
Mountain Top CDP (part) †	2 460	(X)	(X)	950	(X)	(X)	11.33	11.08	222.0	85.7
Ross township †	2 742	2 634	2 32							

**Table 5. Population and Housing Units: 1980 to 2000; and Area Measurements and Density: 2000—Con.**

[For information concerning historical counts, see "User Notes." Density computed using land area. For information on nonsampling error and definitions, see text]

State County County Subdivision Place	Population			Housing units			2000 area measurements in square miles		2000 average per square mile	
	2000	1990	1980	2000	1990	1980	Total area	Land area	Population	Housing units
<b>The State—Con.</b>										
Luzerne County †—Con.										
Slocum township .....	1 112	1 159	1 015	435	429	360	10.57	10.16	109.5	42.8
Mountain Top CDP (part) † .....	1 112	(X)	(X)	435	(X)	(X)	10.57	10.16	109.5	42.8
Sugarloaf township † .....	3 652	3 531	3 202	1 302	1 186	1 061	21.93	21.91	166.6	59.4
Sugar Notch borough † .....	1 023	1 044	1 191	459	455	465	1.02	1.02	1 002.8	449.9
Swoyersville borough .....	5 157	5 630	5 795	2 356	2 334	2 135	2.16	2.16	2 386.4	1 090.3
Union township † .....	2 100	2 028	1 828	857	772	721	20.35	19.90	105.5	43.1
Warrior Run borough † .....	624	656	784	285	290	312	0.77	0.77	806.2	368.2
West Hazleton borough † .....	3 542	4 136	4 871	1 834	1 999	2 139	1.55	1.55	2 281.0	1 181.1
West Pittston borough .....	5 072	5 590	5 980	2 381	2 411	2 347	0.95	0.95	6 199.1	2 910.1
West Wyoming borough .....	2 833	3 117	3 288	1 240	1 262	1 176	3.63	3.63	780.2	341.5
White Haven borough † .....	1 182	1 132	1 218	515	505	513	1.22	1.20	982.1	427.9
Wilkes-Barre city † .....	43 123	47 523	51 551	20 294	20 734	21 395	7.18	6.85	6 296.3	2 963.1
Wilkes-Barre township † .....	3 235	3 572	4 244	1 572	1 685	1 745	2.96	2.96	1 093.2	531.2
Wilkes-Barre Township CDP † .....	3 235	3 572	4 244	1 572	1 685	1 745	2.96	2.96	1 093.2	531.2
Wright township † .....	5 593	4 685	4 825	2 071	1 612	1 501	13.06	13.05	428.4	158.6
Mountain Top CDP (part) † .....	5 593	(X)	(X)	2 071	(X)	(X)	13.06	13.05	428.4	158.6
Wyoming borough .....	3 221	3 255	3 655	1 580	1 564	1 577	1.56	1.42	2 271.6	1 114.3
Yatesville borough .....	649	506	555	241	179	175	0.55	0.55	1 171.1	434.9
Lycoming County .....										
Anthony township .....	120 044	118 710	118 416	52 464	49 580	47 534	1 243.77	1 234.85	97.2	42.5
Armstrong township † .....	904	727	730	319	263	245	15.87	15.86	57.0	20.1
Bastress township .....	717	676	724	334	284	276	25.57	25.03	28.6	13.3
Brady township .....	574	513	500	201	178	154	8.65	8.65	66.3	23.2
Brown township .....	494	822	804	186	179	179	8.63	8.63	57.2	21.6
Cascade township .....	111	102	84	353	334	353	73.66	73.26	1.5	4.8
Clinton township .....	419	382	364	245	237	216	40.90	40.89	10.2	6.0
Cogan House township .....	3 947	3 086	2 467	948	872	821	28.78	27.96	141.2	33.9
Cummings township .....	974	807	819	451	360	348	69.92	69.92	13.9	6.5
Dubois township .....	355	334	369	400	403	393	69.40	68.92	5.2	5.8
Dubois township borough † .....	1 280	1 201	1 218	558	503	466	0.65	0.56	2 293.5	999.8
Eldred township .....	2 178	2 055	1 771	798	703	584	14.32	14.32	152.1	55.7
Fairfield township .....	2 659	2 580	2 291	1 100	972	855	11.74	11.62	228.8	94.7
Franklin township † .....	915	914	819	396	352	321	24.46	24.46	37.4	16.2
Gamble township .....	854	744	676	382	339	311	16.15	16.64	18.8	8.4
Hepburn township .....	2 836	2 834	2 534	1 138	1 050	988	46.64	46.64	170.4	68.4
Hughesville borough .....	2 220	2 049	2 174	1 029	923	893	0.65	0.65	3 420.6	1 585.5
Jackson township .....	414	421	449	192	181	189	35.61	35.61	11.6	5.4
Jersey Shore borough .....	4 482	4 353	4 631	1 904	1 816	1 785	1.23	1.23	3 655.1	1 552.7
Jordan township .....	878	871	822	407	374	345	20.70	20.70	42.4	19.7
Lewis township .....	1 139	1 194	1 149	572	544	482	37.85	37.85	30.1	15.1
Limestone township .....	2 136	1 893	1 839	732	634	592	34.17	34.08	62.7	21.5
Loyalsock township .....	10 876	10 644	10 763	4 687	4 381	4 011	21.25	21.01	517.6	223.1
Lycoming township † .....	1 606	1 748	1 902	658	641	739	15.35	15.25	105.3	43.2
McHenry township .....	145	246	204	514	522	533	76.50	76.03	1.9	6.8
McIntyre township .....	539	588	698	278	279	349	47.24	47.15	11.4	5.9
McNett township .....	211	200	235	191	183	161	33.77	33.77	6.2	5.7
Mifflin township .....	1 145	1 110	985	470	428	362	27.89	27.87	41.1	16.9
Mill Creek township .....	572	477	417	238	206	151	11.40	11.40	50.2	20.9
Montgomery borough .....	1 695	1 631	1 653	680	649	659	0.58	0.54	3 117.2	1 250.6
Montoursville borough .....	4 777	4 983	5 403	2 169	2 098	2 061	4.17	4.04	1 181.0	536.3
Moreland township † .....	1 036	984	868	391	348	303	23.94	23.94	43.3	16.3
Muncy borough .....	2 663	2 702	2 700	1 233	1 150	1 114	0.84	0.84	3 174.3	1 469.7
Muncy township † .....	1 059	1 036	1 051	437	422	378	15.76	15.62	67.8	28.0
Muncy Creek township .....	3 487	3 401	3 427	1 453	1 353	1 226	20.74	20.15	173.1	72.1
Nippenose township .....	729	742	714	296	285	255	11.23	10.69	68.2	27.7
Old Lycoming township † .....	5 508	5 526	5 220	2 369	2 250	1 939	9.51	9.44	583.4	250.9
Garden View CDP † .....	2 679	2 687	2 777	1 269	1 159	1 100	1.03	1.03	2 602.1	1 232.6
Penn township .....	900	788	739	420	345	325	26.72	26.58	33.9	15.8
Piatt township .....	1 259	1 097	1 059	511	459	396	10.14	9.85	127.8	51.9
Picture Rocks borough .....	693	660	615	288	259	209	0.94	0.94	740.3	307.7
Pine township .....	329	290	312	397	359	363	75.79	75.78	4.3	5.2
Plunketts Creek township .....	771	905	710	501	547	491	55.25	55.23	14.0	9.1
Porter township .....	1 633	1 441	1 541	662	570	548	7.95	7.64	213.6	86.6
Salladasburg borough .....	260	301	273	113	118	103	0.78	0.78	333.7	145.0
Shrewsbury township .....	433	402	436	252	221	252	17.50	17.49	24.8	14.4
South Williamsport borough .....	6 412	6 496	6 581	2 884	2 732	2 623	2.11	1.88	3 414.0	1 535.5
Susquehanna township .....	993	1 046	1 099	431	448	386	7.80	7.12	139.5	60.5
Upper Fairfield township .....	1 854	1 774	1 761	736	689	595	18.23	18.11	102.4	40.6
Washington township .....	1 613	1 552	1 368	639	582	559	48.55	48.55	33.2	13.2
Watson township .....	550	565	530	285	273	274	23.55	23.19	23.7	12.3
Williamsport city .....	30 706	31 933	33 401	13 524	13 326	13 689	9.54	8.88	3 456.3	1 522.3
Wolf township † .....	2 707	2 617	2 147	1 102	1 013	799	19.57	19.57	138.3	56.3
Woodward township .....	2 397	2 267	2 370	1 010	943	885	13.63	13.16	182.2	76.8
McKean County † .....										
Annin township .....	45 936	47 131	50 635	21 644	21 454	21 566	984.17	981.57	46.8	22.1
Bradford city † .....	835	805	853	399	347	326	33.56	33.55	24.9	11.9
Bradford township .....	9 175	9 625	11 211	4 371	4 477	4 875	3.45	3.45	2 659.7	1 267.1
Ceres township .....	4 816	5 065	5 294	1 851	1 852	1 782	55.81	55.56	86.7	33.3
Corydon township .....	1 003	981	1 164	475	442	447	40.70	40.70	24.6	11.7
Eldred borough .....	301	319	302	242	289	290	73.65	73.20	4.1	3.3
Eldred township .....	858	869	965	405	380	396	0.88	0.88	979.3	462.3
Foster township .....	1 696	1 768	2 146	783	745	784	39.37	39.37	43.1	19.9
Foster township † .....	4 566	4 691	5 106	1 947	1 925	1 858	46.41	46.41	98.4	41.9
Hamilton township .....	637	612	707	623	605	587	73.80	71.99	8.8	8.7
Hamiln township .....	819	822	892	617	594	600	64.58	64.55	12.7	9.6
Kane borough .....	4 126	4 590	4 916	1 993	2 018	2 072	1.56	1.56	2 643.8	1 277.0
Keating township .....	3 087	3 070	3 366	1 293	1 277	1 172	98.15	98.15	31.5	13.2
Lafayette township .....	2 337	2 106	1 056	673	693	551	71.17	71.16	32.8	9.5
Lewis Run borough .....	577	578	677	287	255	263	1.94	1.94	297.7	148.1
Liberty township .....	1 726	1 764	1 881	898	839	832	83.52	83.51	20.7	10.8
Mount Jewett borough .....	1 070	1 029	1 053	504	477	465	2.38	2.38	449.1	211.5
Norwich township .....	633	593	599	587	562	540	95.62	95.62	6.6	6.1
Otto township .....	1 738	1 820	1 962	742	759	730	34.80	34.80	49.9	21.3
Port Allegany borough .....	2 355	2 391	2 593	992	1 023	1 071	1.83	1.83	1 286.0	541.7
Sergeant township .....	176	154	171	329	278	286	80.32	80.28	2.2	4.1
Smethport borough .....	1 684	1 734	1 797	739	767	757	1.68	1.67	1 009.5	443.0
Wetmore township .....	1 721	1 745	1 924	894	850	882	79.00	79.00	21.8	11.3
Mercer County .....										
Clark borough .....	120 293	121 003	128 299	49 859	48 689	47 660	682.57	671.82	179.1	74.2
Coolspring township .....	633	610	667	233	207	204	3.78	3.05	207.9	76.5
Coolspring township .....	2 287	2 140	1 984	927	838	686	19.58	19.18	119.2	48.3

**Table 5. Population and Housing Units: 1980 to 2000; and Area Measurements and Density: 2000—Con.**

[For information concerning historical counts, see "User Notes." Density computed using land area. For information on nonsampling error and definitions, see text]

State County County Subdivision Place	Population			Housing units			2000 area measurements in square miles		2000 average per square mile	
	2000	1990	1980	2000	1990	1980	Total area	Land area	Population	Housing units
<b>The State—Con.</b>										
Mercer County—Con.										
Deer Creek township .....	465	513	496	177	202	187	14.81	14.52	32.0	12.2
Delaware township .....	2 159	2 064	2 205	842	797	763	32.81	32.49	66.5	25.9
East Lackawannock township † .....	1 701	1 606	1 709	599	581	571	21.24	21.22	80.2	28.2
Fairview township .....	1 036	910	965	354	324	296	18.69	18.67	55.5	19.0
Farrell city † .....	6 050	6 835	8 645	2 752	3 027	3 418	2.34	2.34	2 589.1	1 177.7
Findley township .....	2 305	2 284	1 651	564	565	535	21.18	21.13	109.1	26.7
Fredonia borough .....	652	683	712	272	269	259	0.40	0.40	1 641.3	684.7
French Creek township .....	764	749	765	309	378	346	20.84	20.72	36.9	14.9
Greene township .....	1 153	1 247	1 292	484	486	479	21.95	21.94	52.6	22.1
Greenville borough .....	6 380	6 734	7 730	2 723	2 859	2 973	1.95	1.95	3 276.7	1 398.5
Grove City borough .....	8 024	8 240	8 162	2 745	2 762	2 721	2.67	2.65	3 025.7	1 035.1
Hempfield township .....	4 004	3 826	4 078	1 646	1 503	1 485	14.19	14.15	283.0	116.3
Hermitage city † .....	16 157	15 260	(X)	7 104	6 336	(X)	29.58	29.47	548.3	241.1
Jackson township .....	1 206	1 089	1 045	514	439	454	17.31	17.13	70.4	30.0
Jackson Center borough .....	221	244	265	85	102	107	1.14	1.14	193.3	74.4
Jamestown borough .....	636	761	854	297	340	352	0.79	0.78	819.5	382.7
Jefferson township † .....	2 416	1 998	2 007	993	763	743	25.31	24.53	98.5	40.5
Lackawannock township † .....	2 561	2 677	2 814	952	937	913	20.76	20.76	123.4	45.9
Lake township .....	706	651	598	246	272	212	16.00	15.85	44.5	15.5
Liberty township .....	1 276	1 223	1 199	514	486	417	14.68	14.56	87.6	35.3
Mercer borough † .....	2 391	2 444	2 532	1 086	1 043	1 013	1.24	1.24	1 930.3	876.7
Mill Creek township .....	639	604	587	265	276	257	19.34	18.93	33.7	14.0
New Lebanon borough .....	205	209	197	94	101	84	1.29	1.28	160.0	73.4
New Vernon township .....	524	493	476	218	209	189	16.49	15.07	34.8	14.5
Otter Creek township .....	611	583	605	246	232	224	11.81	11.80	51.8	20.8
Perry township .....	1 471	1 468	1 597	627	593	548	18.04	18.02	81.6	34.8
Pine township .....	4 493	4 193	3 762	1 619	1 509	1 251	26.01	25.72	174.7	62.9
Pymatuning township .....	3 782	3 736	3 880	1 632	1 496	1 404	18.07	16.50	229.3	98.9
Salem township .....	769	678	695	313	270	241	13.36	13.33	57.7	23.5
Sandy Creek township † .....	848	806	847	350	323	310	16.23	15.94	53.2	22.0
Sandy Lake borough † .....	743	722	779	330	344	339	0.83	0.83	896.4	398.1
Sandy Lake township † .....	1 248	1 161	1 163	515	480	448	24.75	24.47	51.0	21.0
Sharon city † .....	16 328	17 533	19 057	7 388	7 693	7 745	3.76	3.76	4 342.6	1 964.9
Sharpsville borough .....	4 500	4 729	5 375	2 016	2 041	2 088	1.41	1.39	3 244.3	1 453.4
Sheakyleville borough † .....	164	145	155	71	61	66	0.16	0.16	1 023.0	442.9
Shenango township .....	4 037	4 339	4 399	1 693	1 709	1 522	29.92	29.87	135.1	56.7
South Pymatuning township .....	2 857	2 775	3 016	1 168	1 076	1 054	21.47	19.33	147.8	60.4
Springfield township .....	1 972	1 892	1 904	771	725	691	27.43	27.19	72.5	28.4
Stoneboro borough .....	1 104	1 091	1 177	517	528	489	2.90	2.79	395.4	185.1
Sugar Grove township .....	909	987	1 153	377	398	419	12.30	12.29	74.0	30.7
West Middlesex borough .....	929	982	1 064	398	410	440	0.95	0.95	981.8	420.6
West Salem township .....	3 565	3 547	3 862	1 441	1 330	1 262	37.01	37.00	96.3	38.9
Wheatland borough † .....	748	766	1 132	379	376	458	0.88	0.88	847.8	429.6
Wilmington township .....	1 105	1 177	1 073	392	382	323	13.09	13.08	84.5	30.0
Wolf Creek township .....	729	653	711	292	260	247	16.62	16.62	43.9	17.6
Worth township .....	830	906	893	329	351	333	25.02	24.77	33.5	13.3
Mifflin County † .....										
Armagh township .....	46 486	46 197	46 908	20 745	19 641	18 566	414.60	411.86	112.9	50.4
Bratton township .....	3 988	3 627	3 710	1 956	1 836	1 695	92.91	92.77	43.0	21.1
Millroy CDP .....	1 386	1 456	1 594	614	600	621	0.67	0.67	2 072.0	917.9
Bratton township .....	1 259	1 427	1 426	605	680	590	33.33	32.81	38.4	18.4
Brown township .....	3 852	3 320	3 003	1 523	1 326	1 126	33.16	33.16	116.2	45.9
Reedsville CDP † .....	858	1 030	1 023	346	425	420	2.74	2.74	313.2	126.3
Burnham borough .....	2 144	2 197	2 457	983	955	973	1.07	1.07	2 012.4	922.7
Decatur township † .....	3 021	2 735	2 513	1 237	1 046	881	45.19	45.19	66.8	27.4
Derry township † .....	7 256	7 650	8 108	3 161	3 055	2 902	31.20	31.10	233.3	101.6
Highland Park CDP † .....	1 446	1 583	1 879	624	642	665	0.74	0.74	1 958.7	845.3
Yeagertown CDP † .....	1 035	1 150	1 305	449	455	483	0.47	0.47	2 221.0	963.5
Granville township † .....	4 895	5 090	5 116	2 110	2 069	1 871	40.90	40.16	121.9	52.5
Juniata Terrace borough .....	502	556	631	233	250	251	0.13	0.13	3 939.8	1 828.6
Kistler borough .....	344	314	364	141	149	145	0.28	0.26	1 341.1	549.7
Lewistown borough .....	8 998	9 341	9 830	4 515	4 476	4 576	2.01	2.01	4 466.3	2 241.1
McVeytown borough † .....	405	408	447	182	179	183	0.10	0.09	4 379.9	1 968.2
Menno township .....	1 763	1 637	1 590	551	516	488	23.83	23.83	74.0	23.1
Newton Hamilton borough .....	272	287	317	114	114	114	0.19	0.17	1 624.1	680.7
Oliver township † .....	2 060	1 822	1 774	962	760	720	34.97	34.53	59.7	27.9
Union township .....	3 313	3 265	3 131	1 242	1 175	1 082	25.53	25.53	129.8	48.7
Belleville CDP † .....	1 386	1 589	1 689	589	596	630	2.08	2.08	667.4	283.6
Wayne township † .....	2 414	2 521	2 491	1 230	1 055	969	49.81	49.06	49.2	25.1
Monroe County † .....										
Barrett township † .....	138 687	95 709	69 409	67 581	54 823	37 222	617.42	608.50	227.9	111.1
Barrett township † .....	3 880	3 216	3 273	2 164	1 902	1 703	53.23	52.58	73.8	41.2
Mountainhome CDP † .....	1 169	1 042	(X)	566	489	(X)	1.89	1.89	619.0	299.7
Chestnut Hill township † .....	14 418	8 798	4 324	5 593	3 984	2 100	37.58	37.45	384.9	149.3
Brodheadsville CDP .....	1 637	1 389	(X)	667	578	(X)	4.32	4.28	382.8	156.0
Coolbaugh township † .....	15 205	6 756	3 993	9 376	7 057	3 561	87.65	85.74	177.3	109.4
Delaware Water Gap borough .....	744	733	597	362	328	330	1.74	1.74	427.4	207.9
East Stroudsburg borough † .....	9 888	8 781	8 039	3 331	2 993	2 590	2.87	2.87	3 445.6	1 160.7
Eldred township † .....	2 665	2 202	1 518	1 069	884	2 874	24.32	24.31	109.6	44.0
Hamilton township † .....	8 235	6 681	5 138	3 299	2 771	2 205	38.46	38.30	215.0	86.1
Jackson township .....	5 979	3 757	2 315	2 744	1 970	1 143	29.83	29.39	203.4	93.4
Middle Smithfield township † .....	11 495	6 382	3 497	6 021	4 526	2 489	54.15	53.13	126.3	113.3
Mount Pocono borough † .....	2 742	1 795	1 237	1 239	1 119	578	3.47	3.46	792.2	358.0
Paradise township † .....	2 671	2 251	1 983	1 306	1 317	1 155	21.53	21.43	124.6	60.9
Pocono township † .....	9 607	7 529	5 233	4 250	3 557	2 653	34.41	34.21	280.8	124.2
Polk township † .....	6 533	4 517	3 265	2 824	2 246	1 762	31.44	31.03	210.5	91.0
Price township † .....	2 649	1 633	684	1 270	1 060	554	25.19	25.03	105.8	50.7
Ross township .....	5 435	3 696	2 267	1 974	1 416	859	22.66	22.62	240.3	87.3
Smithfield township † .....	5 672	4 692	3 466	3 028	2 382	1 670	23.88	23.18	244.7	130.6
Stroud township .....	13 978	10 600	9 150	5 935	4 894	3 655	31.45	31.19	448.2	190.3
Arlington Heights CDP † .....	5 132	4 768	1 198	2 131	2 015	1 467	5.30	5.28	972.3	403.7
Stroudsburg borough .....	5 756	5 312	5 148	2 630	2 550	2 490	1.80	1.77	3 245.1	1 482.7
Tobychanna township † .....	6 152	4 318	3 302	6 199	5 671	3 980	52.82	50.42	122.0	122.9
Pocono Pines CDP † .....	1 013	824	(X)	1 864	1 776	(X)	4.42	3.98	254.5	468.4
Tunkhannock township † .....	4 983	2 060	980	2 967	2 196	1 071	38.94	38.63	129.0	76.8
Montgomery County .....										
Abington township .....	750 097	678 193	643 371	297 434	265 897	232 570	487.45	483.12	1 552.6	615.7
Glenside CDP (part) .....	56 103	56 358	58 836	22 367	22 129	20 983	15.46	15.45	3 630.3	1 447.3
Willow Grove CDP (part) .....	4 821	5 082	(X)	1 833	1 878	(X)	0.81	0.81	5 928.0	2 253.9
Ambler borough .....	3 278	3 364	(X)	1 257	1 265	(X)	0.73	0.73	4 504.3	1 727.2

**Table 5. Population and Housing Units: 1980 to 2000; and Area Measurements and Density: 2000—Con.**

[For information concerning historical counts, see "User Notes." Density computed using land area. For information on nonsampling error and definitions, see text]

State County County Subdivision Place	Population			Housing units			2000 area measurements in square miles		2000 average per square mile	
	2000	1990	1980	2000	1990	1980	Total area	Land area	Population	Housing units
<b>The State—Con.</b>										
<b>Montgomery County—Con.</b>										
Bridgeport borough †	4 371	r 4 287	4 843	2 088	r 1 894	2 022	0.75	0.65	6 679.9	3 190.9
Bryn Athyn borough	1 351	1 081	947	381	336	280	1.91	1.91	706.5	199.3
Cheltenham township	36 875	r 34 900	35 509	14 897	r 14 459	14 262	9.03	9.03	4 083.1	1 649.5
Glenside CDP (part)	3 093	3 622	(X)	1 348	1 326	(X)	0.46	0.46	6 729.6	2 932.9
Wyncote CDP	3 046	2 960	(X)	1 069	1 121	(X)	0.82	0.82	3 732.5	1 309.9
Collegeville borough	8 032	4 227	3 406	1 438	1 312	955	1.62	1.56	5 150.7	922.1
Conshohocken borough	7 589	8 064	8 591	3 518	3 397	3 249	1.01	0.98	7 720.4	3 578.9
Douglas township	9 104	7 048	5 833	3 292	2 559	1 981	15.35	15.34	5 934.2	2 146.6
Gilbertsville CDP	4 242	3 994	3 160	1 668	1 519	1 131	3.37	3.37	1 258.7	494.9
East Greenville borough	3 103	3 117	2 456	1 173	1 135	954	0.52	0.52	5 978.9	2 260.1
East Norriton township	13 211	13 324	12 711	5 310	5 201	4 443	6.09	6.08	2 172.7	873.3
East Norriton CDP	13 211	13 324	12 711	5 310	5 201	4 443	6.09	6.08	2 172.7	873.3
Franconia township †	11 523	r 7 236	6 545	4 236	r 2 394	2 031	13.85	13.83	833.1	306.2
Harleysville CDP (part) †	614	292	510	284	92	93	0.33	0.33	1 888.9	873.7
Green Lane borough †	584	r 438	542	235	r 169	202	0.33	0.32	1 797.3	723.2
Hatboro borough †	7 393	7 382	7 579	3 121	3 061	2 922	1.42	1.42	5 217.5	2 202.6
Hatfield borough	2 605	2 650	2 533	1 139	1 172	1 029	0.63	0.63	4 102.7	1 793.9
Hatfield township	16 712	r 15 439	13 411	6 592	r 6 128	5 028	9.96	9.96	1 677.6	661.7
Horsham township †	24 232	21 896	15 959	9 269	8 599	5 769	17.33	17.33	1 398.6	535.0
Horsham CDP †	14 779	15 051	9 900	5 917	6 045	3 493	5.46	5.46	2 704.6	1 082.8
Maple Glen CDP (part)	3 938	3 196	(X)	1 244	1 051	(X)	1.47	1.47	2 672.0	844.1
Jenkintown borough	4 478	4 574	4 942	2 085	2 072	2 108	0.57	0.57	7 844.0	3 652.2
Lansdale borough	16 071	16 362	16 526	6 893	7 009	6 476	3.06	3.06	5 245.8	2 250.0
Limerick township	13 534	6 691	5 298	5 442	2 520	1 831	22.78	22.57	599.6	241.1
Lower Frederick township †	4 795	3 396	2 379	1 806	1 268	890	8.13	8.00	599.6	225.8
Spring Mount CDP †	2 205	1 365	(X)	830	534	(X)	0.66	0.65	3 395.2	1 278.0
Lower Gwynedd township	10 422	9 958	6 902	4 360	3 820	2 008	9.35	9.34	1 115.9	466.8
Spring House CDP	3 290	2 782	(X)	1 396	1 026	(X)	2.58	2.58	1 275.1	541.0
Lower Merion township	59 850	58 003	59 629	23 699	23 868	22 326	23.85	23.69	2 526.1	1 000.3
Ardmore CDP (part) †	7 395	7 325	(X)	3 606	3 606	(X)	1.15	1.15	6 436.4	3 138.6
Bryn Mawr CDP	4 382	3 271	(X)	1 481	1 498	(X)	0.62	0.62	7 033.7	2 377.2
Penn Wynne CDP	5 382	5 801	(X)	2 113	2 289	(X)	1.04	1.04	5 158.1	2 025.1
Lower Moreland township	11 281	11 768	12 472	4 209	4 243	3 964	7.29	7.29	1 548.3	577.7
Lower Pottsgrove township	11 213	8 808	7 319	4 127	3 175	2 544	8.02	7.90	1 420.2	522.7
Pottsgrove CDP †	3 266	3 122	3 199	1 237	1 103	1 045	2.74	2.74	1 191.7	451.4
Sanatoga CDP †	7 734	5 534	3 723	2 811	2 013	1 355	3.42	3.41	2 265.7	823.5
Lower Providence township	22 390	19 351	18 945	7 690	6 826	6 315	15.55	15.35	1 458.8	501.0
Audubon CDP †	6 549	6 328	(X)	2 457	2 459	(X)	4.50	4.48	1 461.1	548.1
Eagleville CDP	4 458	3 637	(X)	1 136	1 069	(X)	1.60	1.60	2 787.8	710.4
Evansburg CDP (part)	1 191	605	605	476	233	211	0.83	0.83	1 432.0	572.3
Trooper CDP †	6 061	5 137	7 370	2 107	1 777	2 495	2.38	2.38	2 546.9	885.4
Lower Salford township †	12 893	r 10 723	6 156	4 531	r 3 828	2 151	14.48	14.42	894.0	314.2
Harleysville CDP (part) †	8 181	7 113	3 163	2 912	2 533	1 233	3.84	3.84	2 130.4	758.3
Marlborough township †	3 104	r 3 104	2 849	1 222	r 1 142	978	12.70	12.53	247.6	97.5
Montgomery township †	22 025	12 179	5 718	8 053	4 825	2 024	10.66	10.66	2 067.1	755.8
Montgomeryville CDP	12 031	9 114	(X)	4 158	3 322	(X)	4.77	4.77	2 521.8	871.5
Narberth borough	4 233	4 278	4 496	1 981	2 044	1 948	0.49	0.49	8 571.7	4 011.5
New Hanover township	7 369	5 956	4 623	2 615	2 076	1 550	21.60	21.59	341.3	121.1
Norristown borough	31 282	r 30 754	34 684	13 531	r 13 081	13 233	3.53	3.53	8 871.6	3 837.4
North Wales borough	3 342	3 802	3 391	1 330	1 515	1 283	0.57	0.57	5 848.7	2 327.6
Pennsburg borough	2 732	2 460	2 339	1 078	912	891	0.77	0.77	3 567.8	1 407.8
Perkiomen township †	7 093	3 200	3 265	2 556	1 240	1 100	4.93	4.83	1 467.5	528.8
Plymouth township	16 045	15 958	17 168	6 703	6 392	6 037	8.53	8.41	1 907.3	796.8
Plymouth Meeting CDP (part)	3 883	4 507	(X)	1 660	2 000	(X)	2.81	2.81	1 383.0	591.2
Pottstown borough	21 859	21 831	22 729	9 973	9 700	9 433	4.92	4.83	4 526.3	2 065.1
Red Hill borough	2 196	1 794	1 727	944	715	548	0.72	0.72	3 046.0	1 309.4
Rockledge borough	2 577	2 679	2 538	1 091	1 119	1 103	0.35	0.35	7 428.9	3 145.1
Royersford borough	4 246	4 458	4 243	2 039	1 942	1 786	0.82	0.79	5 400.8	2 593.5
Salford township	2 363	2 216	1 995	821	732	644	9.55	9.54	247.8	86.1
Schwenksville borough †	1 693	1 326	1 041	662	543	459	0.42	0.40	4 198.5	1 641.7
Skippack township †	6 516	8 790	5 784	2 477	1 784	1 382	13.99	13.83	471.0	179.0
Evansburg CDP (part)	345	410	422	139	157	145	0.66	0.66	520.1	209.5
Skippack CDP	2 889	2 042	(X)	1 152	815	(X)	2.56	2.55	1 134.0	452.2
Souderton borough	6 730	5 957	6 657	2 720	2 423	2 499	1.12	1.12	6 015.7	2 431.3
Springfield township	19 533	r 19 599	20 344	7 631	r 7 189	6 817	6.80	6.79	2 875.4	1 123.3
Flourtown CDP (part) †	4 245	4 311	(X)	1 597	1 592	(X)	1.27	1.27	3 343.0	1 257.6
Oreland CDP (part) †	3 878	3 982	(X)	1 533	1 520	(X)	0.97	0.97	4 010.8	1 585.5
Wyndmoor CDP	5 601	5 682	(X)	2 191	2 082	(X)	1.65	1.65	3 392.0	1 326.9
Telford borough (part)	2 469	2 565	2 520	962	1 007	907	0.48	0.48	5 108.6	1 990.5
Towamencin township	17 597	14 167	11 112	7 035	5 389	3 966	9.69	9.69	1 815.6	725.9
Kulpville CDP †	8 005	5 183	(X)	3 250	2 047	(X)	3.44	3.44	2 329.0	945.6
Trappe borough	3 210	2 115	1 800	1 351	865	669	2.07	2.07	1 547.1	651.1
Upper Dublin township	25 878	24 028	22 348	9 344	8 403	6 888	13.22	13.20	1 960.7	708.0
Fort Washington CDP	3 680	3 699	(X)	1 173	1 116	(X)	2.73	2.73	1 349.9	430.3
Maple Glen CDP (part)	3 104	2 685	(X)	1 105	765	(X)	1.62	1.62	1 911.6	680.5
Oreland CDP (part) †	1 631	1 713	(X)	582	600	(X)	0.48	0.48	3 410.4	1 216.9
Upper Frederick township	3 141	2 165	1 759	1 088	707	575	10.14	9.97	315.1	109.2
Upper Gwynedd township	14 243	12 197	9 487	5 496	4 358	3 268	8.14	8.14	1 750.4	675.4
Upper Hanover township	4 885	4 604	3 870	1 764	1 594	1 303	21.20	20.22	241.6	87.2
Upper Merion township †	26 863	25 722	26 138	12 151	11 202	9 594	17.24	16.86	1 593.3	720.7
King of Prussia CDP †	18 511	18 406	(X)	8 705	8 376	(X)	8.47	8.40	2 202.4	1 035.7
Upper Moreland township †	24 993	25 313	25 874	10 403	10 362	9 810	7.96	7.96	3 139.6	1 306.8
Willow Grove CDP (part)	12 956	12 961	(X)	5 325	5 354	(X)	2.90	2.89	4 481.0	1 841.7
Upper Pottsgrove township	4 102	3 315	2 873	1 459	1 196	964	5.05	5.05	812.5	289.0
Halfway House CDP †	1 823	1 415	1 415	662	531	485	2.00	2.00	913.2	331.6
Upper Providence township †	15 398	9 682	9 551	5 545	3 498	3 158	18.22	17.84	862.9	310.7
Upper Salford township	3 024	2 719	2 375	1 074	927	783	9.09	9.01	335.8	119.2
West Conshohocken borough	1 446	1 294	1 516	633	491	541	0.89	0.85	1 701.4	744.8
West Norriton township	14 901	15 209	14 034	6 890	6 568	4 904	6.16	5.86	2 543.9	1 176.3
West Norriton CDP	14 901	15 209	14 034	6 890	6 568	4 904	6.16	5.86	2 543.9	1 176.3
West Pottsgrove township	3 815	3 829	4 208	1 606	1 500	1 534	2.40	2.35	1 622.0	682.8
Stowe CDP	3 585	3 598	3 860	1 507	1 406	1 411	1.46	1.46	2 456.6	1 032.7
Whitemarsh township	16 702	r 14 876	14 985	6 372	r 5 722	5 137	14.71	14.61	1 143.5	436.3
Flourtown CDP (part) †	424	443	(X)	175	172	(X)	0.			

**Table 5. Population and Housing Units: 1980 to 2000; and Area Measurements and Density: 2000—Con.**

[For information concerning historical counts, see "User Notes." Density computed using land area. For information on nonsampling error and definitions, see text]

State County County Subdivision Place	Population			Housing units			2000 area measurements in square miles		2000 average per square mile	
	2000	1990	1980	2000	1990	1980	Total area	Land area	Population	Housing units
<b>The State—Con.</b>										
Montour County . . . . .	18 236	17 735	16 675	7 627	6 885	5 978	132.30	130.75	139.5	58.3
Anthony township . . . . .	1 388	1 287	1 197	513	465	391	26.22	25.95	53.5	19.8
Cooper township . . . . .	966	934	797	420	377	304	7.19	6.91	139.7	60.8
Danville borough . . . . .	4 897	5 165	5 239	2 523	2 461	2 264	1.59	1.59	3 087.2	1 590.5
Derry township † . . . . .	1 215	1 272	1 061	494	471	389	16.35	16.11	75.4	30.7
Liberty township † . . . . .	1 476	1 309	1 308	593	520	448	27.46	27.46	53.8	21.6
Limestone township . . . . .	1 004	787	755	346	267	243	13.40	13.40	74.9	25.8
Mahoning township † . . . . .	4 263	4 134	3 913	1 542	1 299	1 076	8.86	8.24	517.3	187.1
Mechanicsville CDP † . . . . .	3 099	2 803	2 613	1 236	1 017	867	2.04	2.04	1 517.4	605.2
Mayberry township . . . . .	244	207	197	110	93	98	7.21	7.08	34.5	15.5
Valley township . . . . .	2 093	2 010	1 625	811	699	546	16.23	16.23	129.0	50.0
Washingtonville borough . . . . .	201	228	218	93	89	96	0.06	0.06	3 498.0	1 618.5
West Hemlock township † . . . . .	489	402	365	182	144	123	7.73	7.73	63.2	23.5
Northampton County † . . . . .	267 066	247 105	225 418	106 710	95 345	84 265	377.36	373.80	714.5	285.5
Allen township . . . . .	2 630	2 626	2 465	1 030	943	836	11.16	11.09	237.1	92.9
Bangor borough † . . . . .	5 319	5 383	5 006	2 249	2 253	2 086	1.56	1.54	3 453.4	1 460.2
Bath borough . . . . .	2 678	2 358	1 953	1 126	914	746	0.91	0.90	2 960.5	1 244.8
Bethlehem city (part) † . . . . .	52 300	52 561	50 554	21 089	20 233	19 316	14.96	14.87	3 517.1	1 418.2
Bethlehem township . . . . .	21 171	16 425	12 094	7 831	5 925	4 143	14.67	14.58	1 451.7	537.0
Middletown CDP † . . . . .	7 378	6 866	5 801	2 862	2 444	1 943	2.58	2.58	2 858.1	1 108.7
Bushkill township † . . . . .	6 982	5 512	4 469	2 406	1 883	1 512	25.34	25.28	276.1	95.2
Chapman borough . . . . .	234	254	255	91	92	91	0.39	0.38	620.1	241.1
East Allen township . . . . .	4 903	4 572	3 605	1 907	1 637	1 199	14.43	14.43	339.9	132.2
East Bangor borough † . . . . .	979	1 006	955	417	386	364	0.83	0.75	1 304.1	555.5
Easton city . . . . .	26 263	26 276	26 027	10 545	10 309	10 083	4.65	4.26	6 168.4	2 476.7
Forks township . . . . .	8 419	5 923	4 612	3 159	2 259	1 715	12.23	12.06	698.2	262.0
Freemansburg borough . . . . .	1 897	1 946	1 879	721	930	699	0.76	0.73	2 600.5	988.4
Glendon borough † . . . . .	367	391	354	150	152	143	0.64	0.64	573.7	234.5
Hanover township † . . . . .	9 563	7 176	6 073	3 729	2 727	1 976	6.74	6.74	1 418.2	553.0
Hellertown borough † . . . . .	5 606	5 662	6 025	2 570	2 476	2 376	1.34	1.34	4 180.8	1 916.6
Lehigh township † . . . . .	9 728	9 296	7 985	3 816	3 398	2 747	29.93	29.68	327.7	128.6
Lower Mount Bethel township . . . . .	3 228	3 187	2 745	1 347	1 213	1 104	24.67	24.19	133.5	55.7
Lower Nazareth township . . . . .	5 259	4 483	3 535	1 821	1 491	1 188	13.40	13.40	392.5	135.9
Lower Saucon township † . . . . .	9 884	8 448	7 372	3 915	3 169	2 599	24.30	24.14	409.4	162.2
Moore township † . . . . .	8 673	8 418	7 519	3 464	3 124	2 729	37.49	37.46	231.5	92.5
Nazareth borough . . . . .	6 023	5 713	5 443	2 658	2 546	2 295	1.67	1.67	3 603.8	1 590.4
Northampton borough . . . . .	9 405	8 717	8 240	4 023	3 575	3 288	2.70	2.60	3 619.1	1 548.1
North Catasauqua borough . . . . .	2 814	2 867	2 554	1 186	1 110	972	0.75	0.74	3 825.5	1 612.3
Palmer township † . . . . .	16 809	14 965	13 926	6 865	5 647	4 889	10.71	10.70	1 570.4	641.4
Old Orchard CDP . . . . .	2 443	2 598	5 922	940	935	2 083	0.64	0.64	3 797.6	1 461.2
Palmer Heights CDP . . . . .	3 612	3 960	(X)	1 428	1 459	(X)	1.20	1.20	3 012.6	1 191.0
Pen Argyl borough . . . . .	3 615	3 492	3 388	1 506	1 438	1 364	1.40	1.39	2 603.9	1 084.8
Plainfield township . . . . .	5 668	5 444	4 833	2 191	2 051	1 746	24.77	24.73	229.2	88.6
Belfast CDP . . . . .	1 301	1 102	(X)	517	441	(X)	1.10	1.10	1 181.0	469.3
Portland borough . . . . .	579	516	540	247	235	250	0.56	0.52	1 117.7	476.8
Roseto borough . . . . .	1 653	1 555	1 484	670	619	561	0.63	0.63	2 634.5	1 067.8
Stockertown borough . . . . .	687	641	661	293	254	253	1.01	1.00	689.5	294.1
Tatamy borough . . . . .	930	873	910	356	330	326	0.52	0.52	1 789.1	684.9
Upper Mount Bethel township † . . . . .	6 063	5 476	4 247	2 574	2 254	1 854	44.29	43.39	139.7	59.3
Upper Nazareth township † . . . . .	4 426	3 413	3 407	1 364	1 036	987	7.39	7.33	603.9	186.1
Eastlawn Gardens CDP † . . . . .	2 832	1 794	1 771	1 028	703	651	1.67	1.66	1 709.6	620.6
Walnutport borough † . . . . .	2 043	2 055	2 007	865	808	718	0.81	0.75	2 727.6	1 154.8
Washington township † . . . . .	4 152	3 759	3 205	1 670	1 478	1 192	18.08	18.06	229.9	92.5
West Easton borough † . . . . .	1 152	1 163	1 033	482	457	409	0.34	0.31	3 678.9	1 539.3
Williams township † . . . . .	4 470	3 982	3 843	1 738	1 504	1 338	18.32	18.39	243.0	94.5
Wilson borough † . . . . .	7 682	7 830	7 564	3 345	3 325	3 101	1.25	1.24	6 185.9	2 693.5
Wind Gap borough . . . . .	2 812	2 741	2 651	1 294	1 164	1 070	1.37	1.36	2 061.8	948.8
Northumberland County . . . . .	94 556	96 771	100 381	43 164	41 900	40 888	477.38	459.91	205.6	93.9
Coal township . . . . .	10 628	9 922	10 984	4 233	4 433	4 416	26.53	26.49	401.2	159.8
Edgewood CDP † . . . . .	2 619	2 719	3 115	1 318	1 266	1 290	0.49	0.49	5 323.1	2 678.8
Fairview-Ferndale CDP † . . . . .	2 411	2 895	3 167	1 168	1 272	1 261	0.91	0.91	2 662.8	1 290.0
Marshallton CDP . . . . .	1 437	1 482	1 692	756	767	768	0.87	0.87	1 646.3	866.1
Delaware township . . . . .	4 341	4 018	3 640	1 765	1 528	1 280	31.46	30.44	142.6	58.0
East Cameron township . . . . .	686	646	660	301	257	242	11.87	11.87	57.8	25.4
East Chillisquaque township . . . . .	664	679	700	276	273	257	8.08	8.08	82.2	34.1
Herndon borough . . . . .	383	422	483	192	192	204	1.78	0.80	477.6	239.4
Jackson township † . . . . .	928	845	859	373	348	307	14.21	12.75	72.8	29.3
Jordan township . . . . .	761	847	718	317	299	237	17.31	17.31	44.0	18.3
Kulpmont borough . . . . .	2 985	3 233	3 675	1 532	1 438	1 461	0.94	0.94	3 189.6	1 637.0
Lewis township . . . . .	1 862	1 881	1 814	663	623	574	26.37	26.37	70.6	25.1
Little Mahanoy township . . . . .	435	432	392	159	159	140	10.45	10.45	41.6	15.2
Lower Augusta township . . . . .	1 079	1 024	983	425	366	341	20.41	18.25	59.1	23.3
Lower Mahanoy township † . . . . .	1 586	1 669	1 624	691	664	614	25.46	21.92	72.3	31.5
McEwensville borough . . . . .	314	273	247	123	99	101	0.10	0.10	3 272.9	1 282.1
Marion Heights borough † . . . . .	735	837	921	375	379	391	0.19	0.19	3 772.5	1 924.7
Milton borough † . . . . .	6 650	6 746	6 730	3 000	2 806	2 729	3.75	3.46	1 922.6	867.3
Mount Carmel borough . . . . .	6 390	7 196	8 190	3 629	3 725	3 879	0.66	0.66	9 655.6	5 483.6
Mount Carmel township † . . . . .	2 701	2 679	2 599	1 250	1 189	1 091	21.99	21.81	123.8	57.3
Northumberland borough . . . . .	3 714	3 860	3 636	1 772	1 718	1 592	1.57	1.57	2 368.2	1 129.9
Point township . . . . .	3 722	3 466	3 338	1 523	1 373	1 142	27.35	25.16	148.0	60.5
Ralpno township . . . . .	3 764	3 625	3 131	1 600	1 448	1 217	18.46	18.46	203.9	86.7
Elysburg CDP . . . . .	2 067	1 890	1 447	909	754	570	2.92	2.92	708.4	311.5
Riverside borough . . . . .	1 861	1 991	2 266	799	783	797	5.31	4.84	384.4	165.0
Rockefeller township . . . . .	2 221	2 029	1 851	868	718	626	20.63	20.63	107.6	42.1
Rush township . . . . .	1 189	1 097	1 169	469	394	391	27.38	26.77	44.4	17.5
Shamokin city . . . . .	8 009	9 184	10 357	4 674	4 861	5 030	0.83	0.83	9 601.9	5 603.6
Shamokin township . . . . .	2 159	1 697	2 035	906	697	746	31.14	31.04	69.6	29.2
Snydertown borough . . . . .	357	416	358	143	150	131	3.49	3.49	102.4	41.0
Sunbury city . . . . .	10 610	11 591	12 292	5 072	5 116	5 419	2.15	2.12	4 997.1	2 388.8
Turbot township † . . . . .	1 677	1 846	1 540	692	687	568	14.07	13.85	121.1	50.0
Turbotville borough . . . . .	691	675	675	302	287	264	0.45	0.45	1 546.9	676.1
Upper Augusta township . . . . .	2 556	2 681	2 745	1 058	1 041	967	23.28	20.26	126.2	52.2
Upper Mahanoy township . . .										

**Table 5. Population and Housing Units: 1980 to 2000; and Area Measurements and Density: 2000—Con.**

[For information concerning historical counts, see "User Notes." Density computed using land area. For information on nonsampling error and definitions, see text]

State County County Subdivision Place	Population			Housing units			2000 area measurements in square miles		2000 average per square mile	
	2000	1990	1980	2000	1990	1980	Total area	Land area	Population	Housing units
<b>The State—Con.</b>										
Perry County	43 602	41 172	35 718	18 941	17 063	14 784	555.77	553.52	78.8	34.2
Blain borough	252	266	274	102	107	113	0.35	0.35	714.1	289.1
Bloomfield borough †	1 077	1 092	1 109	425	425	402	0.54	0.54	1 983.1	782.6
Buffalo township	1 128	1 080	902	472	425	355	20.24	20.22	55.8	23.3
Carroll township †	5 095	4 597	3 173	2 036	1 660	1 146	34.43	34.41	148.1	59.2
Centre township †	2 209	1 974	1 663	897	730	609	30.24	30.17	73.2	29.7
Duncannon borough †	1 508	1 450	1 645	714	643	707	0.42	0.42	3 566.5	1 688.7
Greenwood township	1 010	947	947	409	372	355	25.37	25.21	40.1	16.2
Howe township	493	459	460	275	260	256	8.65	8.20	60.1	33.5
Jackson township	525	489	437	264	259	269	37.32	37.32	14.1	7.1
Juniata township	1 359	1 278	1 046	538	484	390	21.04	20.97	64.8	25.7
Landisburg borough	195	178	227	89	83	95	0.10	0.10	1 991.9	909.1
Liverpool borough	876	934	809	450	401	318	0.96	0.96	913.3	469.2
Liverpool township	966	915	781	402	368	291	21.01	21.00	46.0	19.1
Marysville borough	2 306	2 425	2 452	1 103	1 050	965	2.39	2.39	966.8	462.4
Miller township	953	894	660	425	403	290	12.85	12.51	76.2	34.0
Millerstown borough	679	646	550	292	274	235	0.92	0.86	788.7	339.2
New Buffalo borough	123	145	156	59	60	60	0.07	0.07	1 843.5	884.3
Newport borough	1 506	1 568	1 600	743	702	693	0.33	0.33	4 604.8	2 271.8
Northeast Madison township	856	674	564	400	346	315	25.79	25.78	33.2	15.5
Oliver township	2 061	2 039	1 749	858	798	631	8.55	8.28	249.1	103.7
Penn township †	3 013	3 283	2 841	1 242	1 260	1 067	21.60	21.44	140.5	57.9
Rye township	2 327	2 136	1 642	872	750	561	25.61	25.61	90.9	34.0
Saville township	2 204	1 818	1 622	984	820	794	46.01	46.01	47.9	21.4
Southwest Madison township	856	745	658	395	371	316	27.56	27.55	31.1	14.3
Spring township †	2 021	1 665	1 537	815	657	583	28.83	28.83	70.1	28.3
Toboyno township	494	455	402	541	554	617	56.27	56.27	8.8	9.6
Tuscarora township	1 122	1 034	884	539	495	439	29.52	29.38	38.2	18.3
Tyrone township	1 863	1 741	1 590	835	717	650	35.75	35.75	52.1	23.4
Watts township	1 196	1 152	962	482	436	359	11.96	11.67	102.4	41.3
Wheatfield township	3 329	3 097	2 376	1 283	1 153	903	21.08	20.91	159.2	61.4
Philadelphia County	1 517 550	1 585 577	1 688 210	661 958	674 899	685 629	142.64	135.09	11 233.6	4 900.1
Philadelphia city	1 517 550	1 585 577	1 688 210	661 958	674 899	685 629	142.64	135.09	11 233.6	4 900.1
Pike County †	46 302	27 966	18 271	34 681	30 852	17 727	566.64	546.81	84.7	63.4
Blooming Grove township	3 621	2 022	1 176	3 273	3 104	2 037	77.11	75.28	48.1	43.5
Delaware township	6 319	3 527	1 492	3 453	2 995	2 290	45.67	44.02	143.6	78.4
Dingman township	8 788	4 591	1 855	5 689	4 181	1 387	59.92	58.17	151.1	97.8
Greene township	3 149	2 097	1 462	2 780	2 563	1 564	61.88	60.17	52.3	46.2
Lackawaxen township	4 154	2 832	2 111	3 750	3 248	1 526	81.05	78.56	52.9	47.7
Lehman township †	7 515	3 055	1 448	4 655	3 975	1 546	50.12	48.88	153.7	95.2
Matamoras borough	2 312	1 934	2 111	921	921	855	0.78	0.70	3 315.0	1 400.8
Milford borough	1 104	1 064	1 143	560	564	521	0.48	0.48	2 318.1	1 175.8
Palmyra township †	1 292	1 013	663	594	563	307	12.62	12.48	103.5	47.6
Palmyra township	3 145	1 976	1 722	3 838	3 911	3 146	39.72	34.42	91.4	111.5
Porter township	3 885	1 163	277	926	872	848	60.39	58.58	6.6	15.8
Shohola township	2 088	1 586	986	3 089	2 916	867	45.88	44.64	46.8	69.2
Westfall township †	2 430	2 106	1 825	1 097	1 039	833	31.00	30.43	79.8	36.0
Potter County	18 080	16 717	17 726	12 159	11 334	10 859	1 081.42	1 081.17	16.7	11.2
Abbott township	226	173	240	457	428	407	69.92	69.92	3.2	6.5
Allegany township	402	413	373	253	248	239	40.34	40.33	10.0	6.3
Austin borough	623	569	740	282	278	325	3.98	3.98	156.5	70.8
Bingham township	687	557	602	308	300	256	35.90	35.84	19.2	8.6
Clara township	168	133	160	146	126	122	19.78	19.78	8.5	7.4
Coudersport borough	2 650	2 854	2 791	1 189	1 247	1 168	5.67	5.67	467.2	209.6
East Fork district	14	15	(X)	152	154	(X)	51.05	51.05	0.3	3.0
Eulalia township	941	686	663	418	318	416	31.09	31.09	30.3	13.4
Galeton borough	1 325	1 370	1 462	608	637	642	0.71	0.70	1 893.8	869.0
Genesee township	789	803	875	438	437	438	36.03	36.02	21.9	12.2
Harrison township	1 093	1 129	1 243	512	517	495	36.03	36.02	30.3	14.2
Hebron township	622	525	496	399	403	317	43.26	43.26	14.4	9.2
Hector township	453	336	343	361	314	298	41.42	41.41	10.9	8.7
Homer township	390	216	187	242	161	152	31.92	31.92	12.2	7.6
Keating township	307	304	334	398	341	383	41.37	41.37	7.4	9.6
Oswayo borough	159	156	183	71	82	78	1.10	1.10	144.0	64.3
Oswayo township	251	214	217	193	167	152	37.86	37.84	6.6	5.1
Pike township	292	252	230	266	251	234	37.05	37.05	7.9	7.2
Pleasant Valley township	80	78	99	84	74	92	19.62	19.62	4.1	4.3
Portage township	223	176	254	257	260	265	37.66	37.66	5.9	6.8
Roulette township	1 348	1 266	1 322	671	650	610	32.67	32.66	41.3	20.5
Sharon township	907	841	965	471	437	403	34.00	33.98	26.7	13.9
Shinglehouse borough	1 250	1 243	1 310	550	539	476	2.09	2.09	599.4	263.7
Stewardson township	74	66	121	334	295	353	74.33	74.33	1.0	4.5
Summit township	112	115	134	203	191	179	49.40	49.40	2.3	4.1
Sweden township	775	581	599	575	448	419	33.74	33.72	23.0	17.1
Sylvania township	61	80	89	289	294	257	29.86	29.86	2.0	9.7
Ulysses borough	684	653	654	296	294	256	4.00	4.00	170.9	73.9
Ulysses township	691	557	561	583	504	507	75.05	75.04	9.2	7.8
West Branch township	392	286	375	669	524	472	62.70	62.63	6.3	10.7
Wharton township	91	70	104	484	415	448	61.80	61.80	1.5	7.8
Schuylkill County	150 336	152 585	160 630	67 806	66 457	64 825	782.61	778.36	193.1	87.1
Ashland borough (part) †	3 283	3 856	4 226	1 724	1 790	1 806	1.73	1.73	1 900.8	998.2
Auburn borough †	839	913	999	340	342	377	1.67	1.66	505.4	204.8
Barry township	967	845	869	451	345	385	16.76	16.74	57.8	26.9
Beuys Lake CDP †	133	(X)	(X)	128	(X)	(X)	0.40	0.39	342.7	329.8
Blythe township	905	1 023	1 228	421	440	462	27.73	27.54	32.9	15.3
Branch township	1 871	2 051	1 906	789	812	684	11.75	11.68	160.2	67.6
Butler township †	3 588	4 099	4 240	1 540	1 639	1 550	26.14	26.10	137.4	59.0
Englewood CDP (part) †	484	(X)	(X)	207	(X)	(X)	0.47	0.47	1 021.2	436.7
Fountain Springs CDP †	100	(X)	(X)	51	(X)	(X)	0.03	0.03	3 682.9	1 878.3
Lavelle-Locustdale CDP †	649	(X)	(X)	299	(X)	(X)	1.04	1.04	624.6	287.7
Cass township †	2 383	2 088	2 414	848	908	919	14.00	13.96	170.7	60.7
Forrestville CDP †	431	(X)	(X)	207	(X)	(X)	0.85	0.85	505.8	242.9
Heckscherville CDP †	76	(X)	(X)	44	(X)	(X)	0.17	0.17	450.9	261.1
Coaldale borough	2 295	2 531	2 762	1 209	1 251	1 285	2.17	2.17	1 055.2	555.9
Cressona borough	1 635	1 694	1 810	711	694	676	1.02	1.02	1 600.3	695.9
Deer Lake borough	528	550	515	216	211	182	0.45	0.42	1 261.8	516.2
Delano township †	487	573	686	224	239	267	8.20	8.19	59.4	27.3
Delano CDP †	377	(X)	(X)	172	(X)	(X)	0.62	0.62	609.2	277.9

**Table 5. Population and Housing Units: 1980 to 2000; and Area Measurements and Density: 2000—Con.**

[For information concerning historical counts, see "User Notes." Density computed using land area. For information on nonsampling error and definitions, see text]

State County County Subdivision Place	Population			Housing units			2000 area measurements in square miles		2000 average per square mile	
	2000	1990	1980	2000	1990	1980	Total area	Land area	Population	Housing units
<b>The State—Con.</b>										
Schuylkill County—Con.										
East Brunswick township	1 601	1 506	1 554	679	628	561	30.49	30.47	52.5	22.3
McKeansburg CDP †	155	(X)	(X)	70	(X)	(X)	0.34	0.34	455.4	205.7
East Norwegian township	864	991	999	383	433	398	4.07	4.07	212.4	94.1
East Union township	1 419	1 374	1 470	731	700	628	26.03	26.00	54.6	28.1
Brandonville CDP †	217	(X)	(X)	99	(X)	(X)	1.41	1.41	153.4	70.0
Oneida CDP †	219	(X)	(X)	135	(X)	(X)	0.18	0.18	1 205.6	743.2
Shepton CDP †	239	(X)	(X)	114	(X)	(X)	0.05	0.05	4 492.4	2 142.8
Eldred township	719	736	726	289	263	244	22.17	22.17	32.4	13.0
Foster township	1 124	298	289	115	129	118	13.19	13.15	85.5	8.7
Buck Run CDP †	203	(X)	(X)	78	(X)	(X)	0.60	0.60	337.1	129.5
Frackville borough	4 361	4 700	5 308	2 094	2 049	2 116	0.60	0.60	7 309.8	3 509.9
Frailey township	416	518	465	187	209	185	9.17	9.14	45.5	20.5
Donaldson CDP †	325	(X)	(X)	148	(X)	(X)	0.11	0.11	2 978.6	1 356.4
Gilberton borough	867	953	1 096	474	480	509	1.46	1.43	608.3	332.6
Girardville borough †	1 742	1 889	2 268	886	885	986	0.54	0.52	3 327.4	1 692.4
Gordon borough	781	768	892	340	337	328	0.63	0.63	1 230.7	535.8
Hegins township	3 519	3 561	3 562	1 540	1 464	1 343	32.02	32.01	109.9	48.1
Valley View CDP †	1 677	1 749	1 722	756	739	673	3.27	3.27	512.3	230.9
Hubleys township	889	928	895	369	359	316	13.08	13.08	68.0	28.2
Kline township	1 591	1 722	1 768	738	721	658	12.35	12.20	130.4	60.5
Landingville borough	175	192	170	74	75	68	0.84	0.84	207.6	87.8
McAdoo borough	2 274	2 459	2 940	1 211	1 202	1 238	0.33	0.33	6 916.7	3 683.4
Mahanoy township	1 112	1 273	1 525	490	554	614	21.12	20.85	53.3	23.5
New Boston-Morea CDP †	441	(X)	(X)	197	(X)	(X)	0.47	0.42	1 054.2	470.9
Mahanoy City borough	4 647	5 209	6 167	2 595	2 788	3 021	0.51	0.51	9 060.8	5 059.8
Mechanicsville borough	515	540	519	230	221	196	0.33	0.33	1 559.8	696.6
Middleport borough	458	520	577	245	256	241	0.43	0.43	1 065.4	569.9
Minersville borough	4 552	4 877	5 635	2 312	2 322	2 416	0.66	0.66	6 948.9	3 529.4
Mount Carbon borough	87	132	157	47	56	61	0.06	0.06	1 414.1	763.9
New Castle township	395	567	718	202	231	264	12.42	12.21	32.3	16.5
New Philadelphia borough	1 149	1 283	1 341	585	601	590	1.49	1.49	772.9	393.5
New Ringgold borough	291	315	301	128	126	113	0.85	0.85	340.4	149.7
North Manheim township	3 287	3 404	3 574	1 339	1 223	1 159	20.56	20.47	160.6	65.4
Renningers CDP †	380	(X)	(X)	156	(X)	(X)	1.14	1.14	332.4	136.5
North Union township	1 225	1 143	1 139	598	570	482	20.04	20.00	61.2	29.9
Nuremberg CDP †	231	(X)	(X)	108	(X)	(X)	0.10	0.10	2 207.4	1 032.0
Norwegian township	2 172	1 938	1 822	894	767	632	5.93	5.84	371.9	153.1
Marlin CDP †	640	(X)	(X)	278	(X)	(X)	0.90	0.90	710.5	308.6
Seltzer CDP †	307	(X)	(X)	137	(X)	(X)	0.07	0.07	4 434.8	1 979.0
Orwigsburg borough †	3 106	2 780	2 700	1 217	1 162	1 035	2.19	2.19	1 419.3	556.1
Palo Alto borough	1 052	1 192	1 321	478	485	517	1.06	1.06	995.9	452.5
Pine Grove borough	2 154	2 118	2 244	937	908	910	1.08	1.08	1 997.0	868.7
Pine Grove township	3 930	3 699	3 521	1 696	1 473	1 251	38.34	38.20	102.9	44.4
Ravine CDP †	629	(X)	(X)	281	(X)	(X)	1.08	1.08	584.7	261.2
Port Carbon borough	2 019	2 134	2 576	927	903	1 008	0.77	0.77	2 638.6	1 211.5
Port Clinton borough	288	328	337	139	138	138	0.50	0.50	577.4	278.7
Porter township †	2 032	2 560	2 593	921	1 086	1 025	18.10	18.09	112.3	50.9
Reinert-Orwin-Muir CDP †	1 037	1 255	(X)	464	535	(X)	1.40	1.40	740.2	331.2
Pottsville city	15 549	16 603	18 195	7 343	7 306	7 423	4.21	4.21	3 697.4	1 746.1
Reilly township	802	835	884	355	346	338	16.26	16.23	49.4	21.9
Branchdale CDP †	436	(X)	(X)	204	(X)	(X)	0.85	0.85	513.7	240.4
Newtown CDP †	244	(X)	(X)	99	(X)	(X)	0.65	0.65	376.4	152.7
Ringtown borough	826	853	837	340	353	326	0.44	0.44	1 869.1	769.4
Rush township †	3 957	3 472	3 440	1 563	1 460	1 379	23.87	22.85	173.2	68.4
Grier City-Park Crest CDP (part) †	315	(X)	(X)	139	(X)	(X)	0.45	0.45	707.0	312.0
Hometown CDP †	1 399	1 545	1 346	600	590	490	1.98	1.98	706.3	302.9
Ryan township †	1 451	2 296	1 275	613	564	520	18.14	17.90	81.1	34.3
Grier City-Park Crest CDP (part) †	639	(X)	(X)	274	(X)	(X)	1.29	1.27	502.9	215.6
St. Clair borough	3 254	3 524	4 037	1 647	1 653	1 659	1.22	1.22	2 661.7	1 347.2
Schuylkill township †	1 123	1 230	1 518	568	567	608	9.83	9.83	114.2	57.8
Tuscarora CDP †	939	1 073	(X)	488	494	(X)	3.59	3.59	261.6	136.0
Schuylkill Haven borough	5 548	5 610	5 977	2 551	2 491	2 451	1.42	1.42	3 908.2	1 797.0
Shenandoah borough	5 624	6 221	7 589	3 339	3 440	3 741	1.58	1.52	3 710.7	2 203.1
South Manheim township †	2 191	1 558	1 015	966	716	452	20.95	20.58	106.4	46.9
Lake Wynonah CDP (part) †	997	475	(X)	496	320	(X)	1.92	1.66	598.9	298.0
Tamaqua borough	7 174	7 943	8 843	3 602	3 594	3 683	9.96	9.83	729.9	366.5
Tower City borough †	1 396	1 518	1 667	684	676	687	0.31	0.31	4 546.9	2 227.8
Tremont borough	1 784	1 814	1 796	749	700	703	0.77	0.77	2 305.5	968.0
Tremont township	250	297	289	100	120	104	23.32	23.32	10.7	4.3
Union township	1 308	1 458	1 162	598	568	434	22.23	22.06	59.3	27.1
Upper Mahantongo township	652	696	787	276	271	270	14.81	14.81	44.0	18.6
Klingerstown CDP †	102	(X)	(X)	45	(X)	(X)	0.42	0.42	242.2	106.8
Walker township †	936	949	884	383	359	327	22.88	22.83	41.0	16.8
Washington township	2 750	2 423	2 205	1 082	921	772	31.10	31.04	88.6	34.9
Wayne township	4 721	3 929	3 565	1 972	1 566	1 291	35.10	35.04	134.7	56.3
Friedensburg CDP †	828	(X)	(X)	414	(X)	(X)	1.57	1.57	527.2	263.6
Lake Wynonah CDP (part) †	964	580	(X)	407	242	(X)	1.33	1.27	756.3	319.3
Summit Station CDP †	208	(X)	(X)	92	(X)	(X)	1.08	1.08	191.9	84.9
West Brunswick township †	3 428	3 227	2 519	1 402	1 265	973	30.53	30.33	113.0	46.2
West Mahanoy township	6 166	3 606	3 934	1 503	1 553	1 555	10.47	10.40	592.7	144.5
Altamont CDP †	2 689	(X)	(X)	329	(X)	(X)	0.94	0.94	2 857.1	349.6
Englewood CDP (part) †	-	(X)	(X)	-	(X)	(X)	-	-	-	-
Shenandoah Heights CDP	1 298	1 386	1 589	613	604	601	0.84	0.82	1 588.6	750.2
West Penn township	3 852	3 693	3 388	1 607	1 493	1 167	58.20	57.98	66.4	27.7
Snyder County										
Adams township	37 546	36 680	33 584	14 890	13 629	11 683	332.16	331.20	113.4	45.0
Troxelville CDP †	192	(X)	(X)	80	(X)	(X)	0.92	0.92	209.1	87.1
Beaver township	527	516	470	217	188	171	18.85	18.85	28.0	11.5
Beavertown borough	870	877	853	394	379	326	0.77	0.77	1 132.9	513.0
Center township †	2 162	1 986	1 651	778	682	567	21.30	21.30	101.5	36.5
Penns Creek CDP †	668	(X)	(X)	231	(X)	(X)	1.15	1.15	580.4	200.7
Chapman township †	1 426	1 442	1 264	471	429	373	13.32	13.32	107.1	35.4
Port Trevorton CDP (part) †	201	(X)	(X)	82	(X)	(X)	1.38	1.38	146.1	59.6
Franklin township	2 094	2 158	2 105	904	847	756	28.46	28.45	73.6	31.8
Paxtonville CDP †	221	(X)	(X)	97	(X)	(X)	0.94	0.94	234.9	103.1
Freeburg borough	584	640	643	248	252	240	0.28	0.28	2 066.6	877.6
Jackson township	1 276	1 383	1 028	524	504	396	15.07	15.07	84.7	34.8
Kratzerville CDP †	391	(X)	(X)	167	(X)	(X)	0.98	0.98	398.6	170.2
McClure borough	975	1 070	1 024	441	426	395	3.70	3.70	263.6	119.2



**Table 5. Population and Housing Units: 1980 to 2000; and Area Measurements and Density: 2000—Con.**

[For information concerning historical counts, see "User Notes." Density computed using land area. For information on nonsampling error and definitions, see text]

State County County Subdivision Place	Population			Housing units			2000 area measurements in square miles		2000 average per square mile	
	2000	1990	1980	2000	1990	1980	Total area	Land area	Population	Housing units
<b>The State—Con.</b>										
Snyder County—Con.										
Middleburg borough	1 382	1 422	1 357	653	602	526	0.89	0.89	1 557.3	735.8
Middlecreek township	1 971	1 791	1 567	754	650	534	14.35	14.33	137.6	52.6
Kreamer CDP †	773	(X)	(X)	308	(X)	(X)	1.99	1.99	388.5	154.8
Monroe township	4 012	3 881	3 502	1 772	1 605	1 387	15.76	15.63	256.6	113.4
Hummels Wharf CDP †	641	1 069	1 474	336	489	631	0.28	0.28	2 254.1	1 181.5
Penn township	3 781	3 208	3 042	1 270	962	661	18.06	17.88	211.4	71.0
Perry township	1 973	1 873	1 721	729	664	571	26.15	26.15	75.5	27.9
Mount Pleasant Mills CDP †	342	(X)	(X)	152	(X)	(X)	1.51	1.51	225.9	100.4
Selinsgrove borough	5 383	5 384	5 227	1 912	1 839	1 677	1.93	1.93	2 790.3	991.1
Shamokin Dam borough	1 502	1 690	1 622	726	754	654	1.88	1.83	821.7	397.2
Spring township	1 563	1 575	1 435	694	675	574	37.00	36.95	42.3	18.8
Beaver Springs CDP †	634	(X)	(X)	274	(X)	(X)	2.47	2.47	256.4	110.8
Union township	1 519	1 466	1 291	530	519	487	14.65	14.56	104.3	36.4
Port Trevorton CDP (part) †	250	(X)	(X)	101	(X)	(X)	1.38	1.38	181.8	73.4
Washington township †	1 532	1 420	1 218	566	484	383	24.51	24.45	62.7	23.1
West Beaver township	1 124	1 096	942	469	436	382	27.93	27.93	40.2	16.8
West Perry township	1 038	969	849	462	401	335	26.40	26.40	39.3	17.5
Somerset County	80 023	78 218	81 243	37 163	35 713	33 409	1 081.17	1 074.66	74.5	34.6
Addison borough †	214	212	259	96	109	113	0.56	0.56	380.4	170.6
Addison township †	1 019	946	1 012	964	1 033	1 052	63.39	61.65	16.5	15.6
Allegheny township †	654	695	596	442	362	289	51.76	51.75	12.6	8.5
Benson borough	194	277	308	83	108	121	0.31	0.31	623.1	266.6
Berlin borough	2 192	2 064	1 999	940	838	778	0.91	0.91	2 420.0	1 037.8
Black township	980	942	1 054	400	403	362	42.54	42.53	23.0	9.4
Boswell borough	1 364	1 485	1 480	681	670	623	0.74	0.74	1 852.2	924.7
Brothersvalley township	4 184	2 395	2 373	917	875	816	62.71	62.69	66.7	14.6
Callimont borough †	51	55	32	24	24	14	4.46	4.46	11.4	5.4
Casselman borough	99	89	114	46	43	38	0.19	0.19	513.3	238.5
Central City borough	1 258	1 246	1 496	595	587	594	0.54	0.54	2 325.6	1 099.9
Conemaugh township	7 452	7 737	8 581	3 089	3 070	3 114	41.88	41.33	180.3	74.7
Davidsville CDP †	1 119	1 167	1 155	458	452	414	2.29	2.29	489.5	200.3
Jerome CDP †	1 068	1 074	1 196	444	445	443	2.61	2.61	408.9	170.0
Confluence borough	834	873	968	404	413	427	1.65	1.60	522.4	253.0
Elk Lick township †	2 293	2 313	2 293	919	890	899	57.51	56.93	40.3	16.1
Fairhope township	137	137	155	112	95	119	14.81	14.81	9.3	7.6
Garrett borough	449	520	563	180	218	227	0.74	0.74	606.3	243.0
Greenville township	718	664	651	273	235	225	25.25	25.24	28.4	10.8
Hooversville borough	779	731	863	364	327	359	0.66	0.66	1 186.2	554.3
Indian Lake borough	450	388	306	548	446	452	4.46	3.69	122.0	148.5
Jefferson township	1 375	1 462	1 212	1 223	1 637	725	41.49	41.32	33.3	29.6
Jenner township	4 054	4 147	4 383	1 773	1 720	1 722	65.10	64.60	62.8	27.4
Jennerstown borough	714	635	656	343	269	297	2.00	1.93	369.4	177.5
Larimer township †	590	547	486	257	215	207	16.69	16.69	35.4	15.4
Lincoln township	1 669	1 655	1 718	676	620	608	25.74	25.74	64.8	26.3
Lower Turkeyfoot township	672	670	707	444	423	295	36.27	35.98	18.7	12.3
Meyersdale borough	2 473	2 518	2 581	1 089	1 058	1 097	0.84	0.84	2 950.7	1 299.3
Middlecreek township	797	764	838	688	634	625	33.59	33.50	23.8	20.5
Millford township †	1 561	1 544	1 580	658	666	582	29.25	29.25	53.4	22.5
New Baltimore borough †	168	162	221	75	65	75	0.32	0.32	531.7	237.4
New Centerville borough	193	211	213	86	84	80	0.28	0.28	686.0	305.7
Northampton township	366	356	433	247	188	224	35.00	35.00	10.5	7.1
Ogle township	588	597	509	251	216	213	36.24	36.21	16.2	6.9
Paint borough †	1 103	1 091	1 177	432	386	366	0.35	0.35	3 152.5	1 234.7
Paint township †	3 300	3 491	3 634	1 386	1 362	1 275	32.11	31.97	103.2	43.3
Quemahoning township †	2 180	2 301	2 334	897	878	844	36.19	35.56	61.3	25.2
Rockwood borough †	954	1 014	1 058	421	449	423	0.31	0.31	3 053.4	1 347.4
Salisbury borough †	878	716	817	368	332	355	0.40	0.40	2 203.6	923.6
Seven Springs borough (part)	126	22	30	886	564	26	1.04	1.04	120.9	849.9
Shade township †	2 886	3 177	3 530	1 276	1 355	1 350	67.19	67.12	43.0	19.0
Shanksville borough	245	235	273	100	95	105	0.18	0.18	1 391.9	568.1
Somerset borough †	6 762	6 454	6 474	3 313	3 100	3 004	2.74	2.74	2 466.0	1 208.2
Somerset township †	9 319	8 452	8 457	3 699	3 296	2 862	64.34	63.91	145.8	57.9
Friedens CDP	1 673	1 576	1 065	682	569	383	3.14	3.14	533.1	217.3
Southampton township	655	552	552	274	247	228	29.35	29.35	22.3	9.3
Stonycreek township	2 221	2 083	1 997	1 033	892	856	61.44	61.17	36.3	16.9
Stoystown borough	428	389	432	201	174	181	0.19	0.19	2 267.5	1 064.9
Summit township	2 368	2 495	2 535	930	942	908	45.11	45.06	52.6	20.6
Upper Turkeyfoot township	1 232	1 132	1 142	663	637	639	38.77	38.74	31.8	17.1
Ursina borough	254	327	311	130	148	135	0.74	0.74	344.3	176.2
Wellersburg borough	176	213	265	90	100	98	0.79	0.79	223.4	114.2
Windber borough †	4 395	4 756	5 585	2 177	2 215	2 382	2.07	2.07	2 118.8	1 049.5
Sullivan County	6 556	6 104	6 349	6 017	5 458	4 857	452.35	449.94	14.6	13.4
Cherry township	1 718	1 481	1 654	1 184	977	931	57.83	57.63	29.8	20.5
Colley township	647	600	730	542	527	326	58.98	57.98	11.2	9.3
Davidson township †	626	597	649	602	534	545	78.18	78.12	8.0	7.7
Dushore borough	663	738	692	395	397	322	0.89	0.88	754.3	449.4
Eagles Mere borough	153	123	164	378	323	289	2.25	2.06	74.4	183.7
Elkland township	607	565	650	503	448	419	38.70	38.49	15.8	13.1
Forks township	407	355	342	401	345	307	43.90	43.87	9.3	9.1
Forksville borough	147	160	137	94	102	112	1.51	1.51	97.6	62.4
Fox township	332	300	295	561	488	506	38.60	38.49	8.6	14.6
Hillsgrove township	265	337	258	340	338	311	28.43	28.42	9.3	12.0
Laporte borough	290	328	230	271	233	210	1.28	1.12	258.2	241.3
Laporte township †	373	213	235	453	443	296	53.73	53.54	7.0	8.5
Shrewsbury township	328	307	313	293	303	243	48.07	47.81	6.9	6.1
Susquehanna County	42 238	40 380	37 876	21 829	20 308	17 202	832.40	822.86	51.3	26.5
Apolacon township	507	493	499	266	252	219	23.39	23.12	21.9	11.5
Ararat township †	531	420	356	452	378	305	19.61	18.95	28.0	23.9
Auburn township	1 816	1 639	1 390	866	783	615	50.84	50.56	35.9	17.1
Bridgewater township	2 668	2 368	2 284	1 245	1 063	894	40.98	40.52	65.8	30.7
Brooklyn township †	889	873	748	403	369	351	24.43	24.24	36.7	16.6
Choconut township	797	799	735	377	374	289	20.34	20.14	39.6	18.7
Clifford township	2 381	2 147	1 704	1 198	1 081	843	40.81	40.20	59.2	29.8
Dimock township	1 398	1 226	1 120	680	631	510	29.83	29.39	47.6	23.1
Forest City borough	1 855	1 846	1 924	937	961	949	0.93	0.90	2 053.3	1 037.2
Forest Lake township	1 194	1 229	1 054	592	575	488	29.87	29.75	40.1	19.9
Franklin township	938	913	751	484	465	328	23.95	23.83	39.4	20.3
Friendsville borough	91	102	72	45	42	32	1.47	1.47	62.0	30.7

**Table 5. Population and Housing Units: 1980 to 2000; and Area Measurements and Density: 2000—Con.**

[For information concerning historical counts, see "User Notes." Density computed using land area. For information on nonsampling error and definitions, see text]

State County County Subdivision Place	Population			Housing units			2000 area measurements in square miles		2000 average per square mile	
	2000	1990	1980	2000	1990	1980	Total area	Land area	Population	Housing units
<b>The State—Con.</b>										
Susquehanna County—Con.										
Gibson township	1 129	1 015	869	590	534	402	32.02	31.72	35.6	18.6
Great Bend borough	700	704	740	344	336	298	0.27	0.27	2 611.4	1 283.3
Great Bend township †	1 890	1 817	1 936	859	781	697	37.04	36.32	52.0	23.7
Hallstead borough †	1 216	1 274	1 280	544	529	468	0.40	0.40	3 052.3	1 365.5
Harford township †	1 301	1 100	1 041	743	634	492	33.27	32.86	39.6	22.6
Harmony township	558	544	506	341	345	215	31.65	31.35	17.8	10.9
Herrick township	599	563	457	685	523	519	24.96	24.65	24.3	27.8
Hop Bottom borough	333	345	405	140	145	158	0.60	0.60	553.1	232.5
Jackson township †	788	757	819	543	496	396	26.44	26.00	30.3	20.9
Jessup township	564	483	418	264	225	178	21.52	21.41	26.3	12.3
Lanesboro borough	588	659	465	278	292	188	2.62	2.55	230.6	109.0
Lathrop township	835	794	715	411	377	314	20.77	20.63	40.5	19.9
Lenox township	1 832	1 581	1 382	929	814	684	40.89	40.25	45.5	23.1
Liberty township	1 266	1 353	1 284	577	605	499	30.01	29.71	42.6	19.4
Little Meadows borough	290	326	375	131	124	128	2.27	2.27	127.5	57.6
Middletown township	340	339	363	264	236	177	28.71	28.70	11.8	9.2
Montrose borough	1 664	1 982	1 980	834	868	881	1.29	1.29	1 288.2	645.7
New Milford borough †	878	953	1 040	396	409	426	1.04	1.04	848.2	382.6
New Milford township †	1 859	1 731	1 637	1 137	1 053	819	45.24	44.52	41.8	25.5
Oakland borough	622	641	734	248	260	271	0.50	0.45	1 374.1	547.9
Oakland township	550	544	522	281	274	223	16.78	16.42	33.5	17.1
Rush township	1 290	1 126	1 079	622	546	436	37.92	37.79	34.1	16.5
Silver Lake township	1 729	1 542	1 073	1 037	934	705	33.30	32.71	52.9	31.7
Springville township	1 555	1 424	1 157	694	628	492	30.67	30.44	51.1	22.8
Susquehanna Depot borough	1 690	1 760	1 994	727	765	787	0.73	0.73	2 308.4	993.0
Thompson borough	299	291	303	148	152	142	0.44	0.44	674.2	333.7
Thompson township	440	374	344	335	304	250	22.02	21.73	20.3	15.4
Union Dale borough	368	303	321	182	145	134	2.59	2.53	145.7	72.0
Tioga County										
Bloss township	41 373	41 126	40 973	19 893	18 202	16 997	1 137.30	1 133.73	36.5	17.5
Blossburg borough	354	388	354	195	183	134	23.23	23.13	15.3	8.4
Brookfield township	1 480	1 571	1 757	694	686	673	4.75	4.75	311.8	146.2
Charleston township	443	432	480	247	229	218	31.77	31.77	13.9	7.8
Chatham township	3 233	2 957	2 712	1 350	1 183	1 017	52.90	52.56	61.5	25.7
Clymer township	587	607	677	399	321	310	35.03	34.98	16.8	11.4
Covington township	597	597	654	411	340	314	33.65	33.49	17.8	12.3
Deerfield township	1 047	918	892	470	403	382	36.31	36.28	28.9	13.0
Delmar township	659	647	619	283	260	241	29.37	29.37	22.4	9.6
Duncan township	2 893	3 048	2 732	1 385	1 329	1 181	80.57	80.41	36.0	17.2
Elk township	213	248	268	142	138	131	19.75	19.75	10.8	7.2
Elkland borough †	51	42	46	185	173	184	74.01	73.90	0.7	2.5
Farmington township	1 786	1 849	1 974	830	807	792	2.35	2.35	759.6	353.0
Gaines township	636	644	722	305	267	242	32.01	32.01	19.9	9.5
Hamilton township	553	601	584	752	570	521	48.72	48.70	11.4	15.4
Jackson township	462	496	529	219	236	202	11.00	10.99	42.0	19.9
Knoxville borough	2 054	2 072	2 051	879	804	749	40.61	40.57	50.6	21.7
Lawrence township	617	589	650	273	250	254	0.46	0.46	1 348.8	596.8
Lawrenceville borough	1 721	1 519	1 522	744	654	562	34.47	34.47	49.9	21.6
Liberty borough	627	481	327	280	209	148	0.55	0.55	1 143.2	510.5
Liberty township	230	199	220	95	86	92	0.52	0.52	446.5	184.4
Mansfield borough	868	930	846	474	432	389	65.13	65.09	13.3	7.3
Middlebury township	3 411	3 538	3 322	1 012	976	965	1.88	1.88	1 815.2	538.5
Morris township	1 221	1 244	1 301	606	509	484	48.77	48.41	25.2	12.5
Nelson township †	646	675	656	551	526	517	73.50	73.47	8.8	7.5
Osceola township †	587	514	377	252	198	136	11.29	11.28	52.0	22.3
Putnam township	700	772	759	297	297	291	13.94	13.94	50.2	21.3
Richmond township	428	444	453	188	196	195	0.63	0.63	681.9	299.5
Roseville borough	2 475	2 305	2 157	1 067	935	858	50.88	50.81	48.7	21.0
Rutland township	207	211	211	84	90	80	0.53	0.53	390.0	158.3
Shippen township	736	646	617	347	294	226	35.42	35.41	20.8	9.8
Sullivan township	472	508	455	338	327	304	48.87	48.84	9.7	6.9
Tioga borough	1 322	1 140	1 086	587	489	439	42.33	42.22	31.3	13.9
Tioga township	622	638	613	261	298	265	0.52	0.43	1 440.0	604.2
Union township	995	1 019	1 066	472	445	418	40.45	38.67	25.7	12.2
Ward township	945	931	915	469	421	395	47.28	47.27	20.0	9.9
Wellsboro borough	128	55	101	220	160	140	34.22	34.21	3.7	6.4
Westfield borough	3 328	3 430	3 805	1 602	1 516	1 559	4.91	4.89	681.0	327.8
Westfield township	1 190	1 119	1 268	551	530	529	1.04	1.04	1 148.8	531.9
Westfield township	849	1 022	1 100	377	415	432	23.70	23.70	35.8	15.9
Union County										
Buffalo township	41 624	36 176	32 870	14 684	12 886	11 195	317.12	316.73	131.4	46.4
East Buffalo township	3 207	2 877	2 562	1 215	1 011	893	30.61	30.61	104.8	39.7
Lintown CDP	5 730	5 245	5 111	1 894	1 718	1 468	15.64	15.64	366.4	121.1
Gregg township	1 542	1 640	1 842	700	701	666	0.71	0.71	2 168.6	984.4
Hartleton borough	4 687	1 114	954	354	375	353	15.12	15.10	310.5	23.5
Hartley township	260	246	220	91	78	74	0.91	0.91	286.4	100.2
Kelly township	1 714	1 896	1 779	1 139	1 044	791	79.70	79.57	21.5	14.3
Lewis township	4 502	4 561	3 767	1 369	1 130	844	17.15	17.15	262.6	79.8
Lewisburg borough	1 405	1 222	1 121	625	536	450	38.82	38.73	36.3	16.1
Limestone township †	5 620	5 785	5 407	1 938	1 855	1 814	0.98	0.98	5 724.7	1 974.1
Mifflinburg borough †	1 572	1 346	1 240	620	513	430	20.59	20.54	76.5	30.2
New Berlin borough †	3 594	3 480	3 151	1 605	1 442	1 351	1.82	1.82	1 976.0	882.4
Union township	838	892	783	355	343	295	0.45	0.45	1 882.4	797.4
West Buffalo township	1 427	1 300	1 216	596	538	442	10.76	10.76	132.6	55.4
White Deer township	2 795	2 254	1 835	1 149	824	646	38.00	37.99	73.6	30.2
White Deer township	4 273	3 958	3 724	1 734	1 479	1 344	46.59	46.48	91.9	37.3
Venango County										
Allegheny township	57 565	59 381	64 444	26 904	26 961	26 650	683.02	675.04	85.3	39.9
Barkeyville borough	281	281	261	184	158	158	24.95	24.95	11.3	7.4
Canal township	237	274	266	106	110	99	3.49	3.49	67.8	30.3
Cherrytree township	1 008	1 067	1 055	432	417	405	24.66	24.54	41.1	17.6
Clinton township	1 543	1 601	1 635	671	639	606	36.83	36.83	41.9	18.2
Clintonville borough	758	733	686	414	416	412	28.74	28.47	26.6	14.5
Cooperstown borough †	528	520	512	242	238	208	1.14	1.14	463.5	212.4
Complanter township	460	506	644	198	204	209	0.59	0.59	786.0	338.3
Hasson Heights CDP †	2 687	2 687	3 038	1 179	1 204	1 120	37.80	37.31	72.0	31.6
Cranberry township	1 495	1 610	1 066	609	616	384	1.53	1.53	978.1	398.4
Seneca CDP †	7 014	7 256	7 873	3 054	2 975	2 903	71.28	70.38	99.7	43.4
Woodland Heights CDP	966	1 029	(X)	432	423	(X)	2.24	2.24	430.8	192.6
Emlenton borough (part)	1 402	1 471	1 684	612	645	648	1.74	1.65	848.4	370.4
Emlenton borough (part)	774	824	794	356	356	334	0.80	0.74	1 049.9	482.9

**Table 5. Population and Housing Units: 1980 to 2000; and Area Measurements and Density: 2000—Con.**

[For information concerning historical counts, see "User Notes." Density computed using land area. For information on nonsampling error and definitions, see text]

State County County Subdivision Place	Population			Housing units			2000 area measurements in square miles		2000 average per square mile	
	2000	1990	1980	2000	1990	1980	Total area	Land area	Population	Housing units
<b>The State—Con.</b>										
Venango County—Con.										
Franklin city †	7 212	7 329	8 146	3 281	3 430	3 541	4.70	4.62	1 560.2	709.8
Frenchcreek township †	1 605	1 676	2 076	788	738	902	29.53	29.33	54.7	26.9
Irwin township	1 309	1 182	1 234	578	504	456	30.15	30.15	43.4	19.2
Jackson township †	1 168	1 089	1 097	473	433	410	24.68	24.68	47.3	19.2
Mineral township	533	514	519	274	263	252	22.52	22.52	23.7	12.2
Oakland township	1 565	1 527	1 559	631	576	566	29.18	29.00	54.0	21.8
Oil City city	11 504	11 949	13 881	5 276	5 449	5 667	4.73	4.51	2 548.4	1 168.8
Oilcreek township	840	915	873	389	400	344	22.96	22.96	36.6	16.9
Pinegrove township	1 338	1 395	1 437	576	559	512	37.01	37.01	36.2	15.6
Pleasantville borough	850	991	1 099	369	371	394	0.96	0.96	887.7	385.4
Plum township	1 060	1 031	1 031	461	453	426	26.60	26.60	39.8	17.3
Polk borough	1 031	1 267	1 884	209	234	246	1.95	1.94	531.0	107.6
President township	543	501	534	719	703	689	38.45	37.37	14.5	19.2
Richland township	744	775	1 055	341	341	575	22.38	22.18	33.5	15.4
Rockland township	1 346	1 320	1 310	1 255	1 309	1 330	49.72	49.72	27.1	25.2
Rouseville borough	472	583	734	240	254	278	0.93	0.91	520.4	264.6
Sandycreek township	2 406	2 495	1 948	914	1 004	767	19.04	17.81	135.1	51.3
Scrubgrass township	799	673	719	600	591	315	27.47	25.75	31.0	23.3
Sugarcreek borough †	5 331	5 332	5 954	2 245	2 230	2 215	37.87	37.36	142.7	60.1
Utica borough	211	242	255	122	120	129	1.38	1.34	157.2	90.9
Victory township	408	365	335	327	282	182	20.53	19.87	20.5	16.5
Warren County †										
Bear Lake borough	193	193	249	74	72	84	0.70	0.70	277.1	106.3
Brokenstraw township	2 068	1 962	1 978	953	887	819	38.78	38.62	53.5	24.7
Cherry Grove township	228	155	183	368	358	340	46.93	46.93	4.9	7.8
Clarendon borough	564	650	776	239	255	267	0.43	0.43	1 308.6	554.5
Columbus township †	1 741	1 776	1 879	733	692	715	40.62	40.62	42.9	18.0
Conewango township	3 915	4 475	5 284	1 659	1 713	1 788	30.43	29.97	130.6	55.4
Deerfield township	333	274	382	647	594	582	43.38	42.91	7.8	15.1
Eldred township	709	669	655	502	383	450	36.14	36.14	19.6	13.9
Elk township	551	541	435	342	291	262	43.86	41.28	13.3	8.3
Farmington township †	1 353	1 287	1 246	523	502	452	34.10	34.08	39.7	15.3
Freehold township	1 402	1 318	1 253	531	490	452	35.62	35.58	39.4	14.9
Glade township	2 319	2 372	2 512	1 071	1 068	981	36.30	35.40	65.5	30.3
Limestone township	418	359	315	1 109	1 005	933	31.54	31.12	13.4	35.6
Mead township	1 555	1 579	1 777	878	871	1 017	85.76	78.51	19.8	11.2
Pine Grove township †	2 712	2 756	2 576	1 193	1 101	979	39.95	39.68	68.4	30.1
Pittsfield township	1 519	1 543	1 623	766	657	699	55.63	55.63	27.3	13.8
Pleasant township	2 528	2 663	2 574	1 238	1 297	1 220	35.01	34.31	73.7	36.1
Warren South CDP	1 651	1 780	1 855	708	691	675	1.80	1.70	972.6	417.1
Sheffield township	2 346	2 382	2 655	1 277	1 217	1 223	58.74	58.73	39.9	21.7
Sheffield CDP	1 268	1 294	1 471	566	553	584	1.73	1.73	733.4	327.4
Southwest township †	561	625	609	332	311	281	33.99	33.99	16.5	9.8
Spring Creek township	872	843	755	569	422	522	48.83	48.74	17.9	11.7
Sugar Grove borough	613	604	630	250	247	242	1.11	1.11	550.2	224.4
Sugar Grove township	1 870	1 745	1 594	705	664	551	35.54	35.51	52.7	19.9
Tidioute borough †	792	791	844	366	373	330	1.40	1.12	707.2	326.8
Triumph township †	286	314	309	415	384	379	28.72	28.52	10.0	14.5
Warren city	10 259	11 122	12 146	5 046	5 223	5 183	3.11	2.92	3 508.3	1 725.6
Watson township	322	276	204	451	373	374	49.87	49.56	6.5	9.1
Youngsville borough	1 834	1 775	2 006	821	785	771	1.33	1.33	1 380.3	617.9
Washington County										
Allenport borough †	202 897	204 584	217 074	87 267	84 113	81 098	860.95	857.09	236.7	101.8
Amwell township	549	595	735	261	276	295	2.13	1.97	278.8	132.5
Beallsville borough	3 960	4 176	3 563	1 566	1 529	1 216	44.85	44.85	88.3	34.9
Bentleyville borough	511	530	588	216	225	223	2.43	2.43	210.6	89.0
Blaine township	2 502	2 673	2 525	1 174	1 269	1 050	3.69	3.69	678.2	318.2
Buffalo township	597	682	734	223	256	239	11.85	11.85	50.4	18.8
Burgettstown borough	2 100	2 148	2 022	803	782	650	20.35	20.34	103.2	39.5
California borough	1 576	1 634	1 867	703	739	725	0.62	0.62	2 531.8	1 129.3
Canonburg borough	5 274	5 748	5 703	2 092	2 038	1 913	11.23	11.03	478.2	189.7
Canton township	8 607	9 200	10 459	4 144	4 086	4 228	2.32	2.32	3 703.5	1 783.1
Carroll township	8 826	9 256	10 311	3 771	3 626	3 589	14.89	14.89	592.7	253.3
Wolfdale CDP †	2 873	2 906	(X)	1 267	1 164	(X)	2.39	2.39	1 202.9	530.5
Cecil township	5 677	6 210	6 590	2 344	2 434	2 347	13.78	13.50	420.4	173.6
Baidland CDP	1 576	1 620	(X)	659	634	(X)	1.97	1.97	800.1	334.6
Wickerham Manor-Fisher CDP	1 783	1 931	2 950	723	750	1 014	2.15	2.15	828.4	335.9
Cecil-Bishop CDP	9 756	8 948	8 923	4 005	3 228	2 944	26.41	26.34	370.3	152.0
Centerville borough	2 585	2 701	(X)	992	974	(X)	2.54	2.54	1 016.8	390.2
Charleroi borough	3 390	3 842	4 207	1 455	1 638	1 659	13.60	13.25	255.9	109.8
Chartiers township	4 871	5 014	5 717	2 656	2 637	2 762	0.86	0.77	6 308.6	3 439.9
McGovern CDP †	7 154	7 063	7 715	2 938	2 964	2 678	24.53	24.53	291.7	119.8
Claysville borough	2 538	2 504	(X)	1 093	1 005	(X)	1.87	1.87	1 355.0	583.5
Coal Center borough	724	962	1 029	261	338	388	0.32	0.31	2 349.8	847.1
Cokeburg borough †	134	184	255	72	97	119	0.14	0.11	1 178.5	633.2
Cross Creek township †	705	724	796	339	334	312	0.37	0.37	1 931.0	928.5
Deemston borough	1 685	1 727	1 704	660	689	601	26.02	26.02	64.8	25.4
Donegal township †	809	770	829	325	311	283	9.61	9.61	84.2	33.8
Donora borough	2 428	2 347	2 361	996	913	809	41.51	41.38	58.7	24.1
Dunlevy borough	5 653	5 928	7 524	2 958	2 957	3 115	2.05	1.90	2 973.8	1 556.1
East Bethlehem township	397	417	463	193	192	201	0.58	0.50	791.3	384.7
Fredericktown-Millsboro CDP	2 524	2 799	3 353	1 210	1 271	1 337	5.34	5.11	494.0	236.8
East Finley township	1 094	1 237	(X)	510	577	(X)	1.75	1.75	624.3	291.0
East Washington borough †	1 489	1 479	1 430	550	514	479	35.12	35.12	42.4	15.7
Elco borough †	1 930	2 126	2 241	983	1 045	1 063	0.46	0.46	4 225.3	2 152.1
Ellsworth borough	362	373	417	146	162	166	0.32	0.24	1 484.9	598.9
Fallowfield township	1 083	1 048	1 228	528	493	486	0.76	0.74	1 467.7	715.6
Finleyville borough	4 461	4 472	5 439	1 878	1 927	1 948	21.32	21.28	209.6	88.2
Green Hills borough	459	446	402	271	237	217	0.17	0.17	2 729.7	1 611.6
Hanover township	18	21	18	8	9	6	0.93	0.92	19.5	8.7
Hopewell township	2 795	2 883	3 275	1 124	1 122	1 082	47.60	47.56	58.8	23.6
Houston borough	992	992	919	370	346	323	20.53	20.53	48.3	18.0
Independence township	1 314	1 445	1 568	668	679	668	0.37	0.37	3 581.7	1 820.8
Jefferson township †	1 676	1 868	1 784	697	716	635	25.77	25.76	65.1	27.1
Long Branch borough †	1 218	1 212	1 369	494	470	461	24.25	24.23	50.3	20.4
McDonald borough (part)	539	482	610	216	204	214	3.31	3.31	162.9	65.3
Marianna borough	1 866	1 809	2 233	954	838	884	0.32	0.32	5 905.9	3 019.4
Midway borough	626	616	907	259	270	348	1.95	1.95	320.3	132.5
	982	1 043	1 187	431	447	430	0.44	0.44	2 225.0	976.6

**Table 5. Population and Housing Units: 1980 to 2000; and Area Measurements and Density: 2000—Con.**

[For information concerning historical counts, see "User Notes." Density computed using land area. For information on nonsampling error and definitions, see text]

State County County Subdivision Place	Population			Housing units			2000 area measurements in square miles		2000 average per square mile	
	2000	1990	1980	2000	1990	1980	Total area	Land area	Population	Housing units
<b>The State—Con.</b>										
Washington County—Con.										
Washington County—Con.										
Monongahela city †	4 761	4 928	5 950	2 382	2 419	2 593	2.13	1.93	2 472.4	1 237.0
Morris township	1 272	1 145	1 191	454	431	409	28.38	28.37	44.8	16.0
Mount Pleasant township †	3 422	3 555	3 612	1 348	1 350	1 194	35.72	35.63	96.0	37.8
New Eagle borough †	2 262	2 172	2 617	1 068	951	990	1.12	1.03	2 189.4	1 033.7
North Bethlehem township †	1 746	1 868	1 897	699	721	688	22.21	22.21	78.6	31.5
North Charleroi borough	1 409	1 562	1 760	706	736	735	0.30	0.26	5 362.1	2 686.8
North Franklin township	4 818	4 997	4 648	2 052	1 787	1 631	7.45	7.28	662.2	282.0
North Strabane township †	10 057	8 157	8 490	4 156	3 186	2 972	27.43	27.30	368.4	152.2
Nottingham township †	2 522	2 303	2 270	1 003	844	733	20.27	20.27	124.4	49.5
Peters township †	17 566	14 467	13 104	6 221	5 105	4 227	19.78	19.59	896.6	317.5
McMurray CDP	4 726	4 082	(X)	1 612	1 384	(X)	3.08	3.08	1 533.5	523.1
Thompsonville CDP	3 592	3 560	(X)	1 254	1 235	(X)	2.08	2.05	1 753.8	612.3
Robinson township	2 193	2 160	1 812	902	890	667	21.24	21.16	103.7	42.6
Roscoe borough	848	872	1 123	426	426	484	0.24	0.20	4 256.0	2 138.0
Smith township	4 567	4 844	5 583	1 928	2 014	2 001	34.40	34.38	132.8	56.1
Somerset township	2 701	2 947	3 150	1 126	1 135	1 137	32.15	32.07	84.2	35.1
South Franklin township	3 796	3 665	3 548	1 450	1 283	1 197	20.66	20.58	184.5	70.5
South Strabane township	7 987	7 676	7 389	3 444	3 157	2 879	23.11	23.10	345.7	149.1
Speers borough	1 241	1 284	1 425	561	555	555	1.09	0.97	1 285.0	580.9
Stockdale borough	555	630	641	267	286	276	0.31	0.27	2 091.2	1 006.0
Twilight borough	241	252	298	103	112	120	1.61	1.61	149.9	64.1
Union township	5 599	6 322	6 692	2 376	2 492	2 426	15.74	15.37	364.3	154.6
Gastonville CDP †	3 002	3 090	(X)	1 269	1 249	(X)	2.75	2.75	1 091.1	461.2
Washington city †	15 268	15 864	18 363	7 111	7 380	7 605	2.94	2.94	5 199.2	2 421.5
West Alexander borough †	320	301	286	125	125	128	0.16	0.16	2 033.5	794.3
West Bethlehem township †	1 432	1 605	1 579	623	642	557	22.22	22.22	64.5	28.0
West Brownsville borough	1 075	1 170	1 433	527	574	618	1.41	1.29	831.7	407.7
West Finley township	951	972	964	374	376	341	39.12	39.12	24.3	9.6
West Middletown borough	144	166	215	69	79	85	0.41	0.41	353.9	169.6
West Pike Run township	1 925	1 818	2 034	824	749	757	16.29	16.29	118.2	50.6
Wayne County										
Wayne County	47 722	39 944	35 237	30 593	28 480	19 598	750.54	729.22	65.4	42.0
Berlin township †	2 188	1 731	1 676	1 008	879	792	39.46	38.60	56.7	26.1
Bethany borough †	292	238	282	128	117	132	0.51	0.51	567.2	248.6
Buckingham township	656	648	667	526	464	393	45.43	44.26	14.8	11.9
Canaan township †	1 916	1 274	928	369	361	268	19.18	18.40	104.1	20.1
Cherry Ridge township †	1 817	1 601	1 362	864	792	593	22.11	21.54	84.3	40.1
Clinton township †	1 926	1 575	1 399	1 098	965	821	39.52	38.42	50.1	28.6
Damascus township †	3 662	3 091	2 536	2 248	1 958	1 535	80.61	79.13	46.3	28.4
Dreher township †	1 280	1 020	743	931	1 003	389	14.79	14.71	87.0	63.3
Dyberry township †	1 353	1 222	898	623	550	421	22.77	22.33	60.6	27.9
Hawley borough	1 303	1 244	1 181	673	644	559	0.64	0.61	2 132.2	1 101.3
Honesdale borough †	4 874	4 972	5 128	2 414	2 313	2 211	4.17	4.12	1 182.9	585.8
Lake township †	4 361	3 276	2 453	3 524	3 200	1 638	29.82	28.09	155.2	125.4
Lebanon township †	645	477	417	360	274	203	37.96	37.22	17.3	9.7
Lehigh township †	1 639	1 186	884	2 454	2 496	1 137	12.91	12.27	133.6	200.0
Manchester township †	888	657	629	754	1 101	439	44.96	44.18	20.1	17.1
Mount Pleasant township †	1 345	1 282	1 196	759	712	546	57.68	56.72	23.7	13.4
Oregon township †	745	608	518	354	297	207	17.95	17.74	42.0	20.0
Palmyra township †	1 127	905	773	576	520	393	16.16	15.89	70.9	36.3
Paupack township †	2 959	1 969	1 379	3 398	3 164	1 687	33.21	28.11	105.3	120.9
Preston township †	1 107	1 036	1 036	1 089	897	720	51.47	49.53	22.3	22.0
Prompton borough †	243	238	249	112	104	99	1.73	1.59	152.4	70.2
Salem township †	3 664	2 943	2 538	2 757	2 389	1 690	31.50	30.79	119.0	89.5
Scott township †	669	586	576	492	401	319	44.46	43.74	15.3	11.2
South Canaan township †	1 666	1 320	1 345	742	611	542	28.16	27.62	60.3	26.9
Starrucca borough †	216	200	216	124	142	110	8.75	8.72	24.8	14.2
Sterling township †	1 251	968	730	639	553	417	27.30	27.18	46.0	23.5
Texas township †	2 501	2 613	2 250	1 062	1 061	875	14.51	14.41	173.5	73.7
Waymart borough †	1 429	1 337	1 248	515	512	462	2.83	2.77	516.3	186.1
Westmoreland County										
Westmoreland County	369 993	370 321	392 184	161 058	153 554	148 002	1 036.34	1 025.48	360.8	157.1
Adamsburg borough	221	257	236	92	99	99	0.26	0.26	838.3	349.0
Allegheny township †	8 002	7 895	7 452	3 196	2 953	2 577	31.56	30.83	259.5	103.7
Arnold city †	5 667	6 113	6 853	2 976	3 022	3 160	0.78	0.74	7 706.6	4 047.1
Arona borough	407	397	446	170	171	162	0.54	0.53	762.0	318.3
Avonmore borough	820	1 089	1 234	376	488	472	1.61	1.50	547.9	251.2
Bell township †	2 458	2 353	2 158	982	892	782	22.12	21.38	115.0	45.9
Bolivar borough	501	544	706	220	229	248	0.19	0.18	2 749.9	1 207.6
Cook township †	2 403	2 033	2 174	1 181	964	909	47.32	47.30	50.8	25.0
Delmont borough	2 497	2 041	2 159	1 139	923	884	1.07	1.07	2 333.1	1 064.2
Derry borough	2 991	2 950	3 072	1 317	1 320	1 197	0.83	0.81	3 696.5	1 627.7
Derry township	14 726	15 446	16 193	6 200	6 039	5 487	97.36	95.84	153.6	64.7
McChesneytown-Loyalhanna CDP	3 415	3 708	4 108	1 536	1 547	1 525	2.34	2.34	1 462.3	657.7
Donegal borough †	165	212	212	79	81	84	0.32	0.32	519.1	248.5
Donegal township †	2 442	2 419	2 336	1 207	1 077	1 058	49.25	49.11	49.7	24.6
East Huntingdon township †	7 781	7 708	8 120	3 289	3 108	2 828	32.80	32.79	237.3	100.3
East Vandergrift borough	742	787	955	375	387	408	0.14	0.12	6 091.4	3 078.6
Export borough †	895	981	1 143	513	504	498	0.38	0.38	2 346.5	1 345.0
Fairfield township	2 536	2 276	2 260	1 141	977	880	60.81	60.52	41.9	18.9
Greensburg city	15 889	16 318	17 558	7 734	7 552	7 465	4.24	4.24	3 746.1	1 823.4
Hempfield township †	40 721	42 609	43 396	16 799	16 100	15 254	76.79	76.62	531.5	219.2
Grapeville CDP †	676	(X)	(X)	277	(X)	(X)	0.13	0.13	5 160.6	2 114.6
Hunker borough	329	328	359	138	133	140	0.37	0.37	886.8	372.0
Hyde Park borough	513	542	633	231	241	231	0.29	0.24	2 163.7	974.3
Irwin borough †	4 366	4 604	4 995	2 277	2 289	2 387	0.88	0.88	4 947.0	2 580.0
Jeannette city †	10 654	11 221	13 106	5 139	5 159	5 445	2.41	2.41	4 414.3	2 129.3
Latrobe city †	8 994	9 265	10 799	4 258	4 316	4 473	2.30	2.30	3 913.6	1 852.8
Laurel Mountain borough	185	195	(X)	109	115	(X)	0.14	0.14	1 347.4	793.9
Ligonier borough	1 695	1 638	1 917	907	903	935	0.49	0.49	3 482.5	1 863.5
Ligonier township	6 973	6 979	7 513	3 556	3 411	3 618	92.14	91.84	75.9	38.7
Lower Burrell city	12 608	12 251	13 200	5 324	4 916	4 645	11.82	11.55	1 091.8	461.0
Loyalhanna township	2 301	2 171	2 359	964	907	874	21.89	19.93	115.4	48.4
Slickville CDP (part) †	136	(X)	(X)	52	(X)	(X)	0.07	0.07	2 043.1	781.2
Madison borough	510	539	531	225	207	191	0.53	0.53	962.6	424.7
Manor borough	2 796	2 627	2 235	1 044	978	745	2.01	2.01	1 390.7	519.3
Monessen city	8 669	9 901	11 928	4 468	4 902	5 051	3.06	2.90	2 986.8	1 539.4
Mount Pleasant borough †	4 728	4 787	5 354	2 227	2 189	2 267	1.15	1.15	4 127.5	1 944.1
Mount Pleasant township †	11 153	11 341	11 851	4 668	4 508	4 339	55.94	55.77	200.0	83.7
Calumet-Norvelt CDP †	1 682	1 790	2 541	709						

**Table 5. Population and Housing Units: 1980 to 2000; and Area Measurements and Density: 2000—Con.**

[For information concerning historical counts, see "User Notes." Density computed using land area. For information on nonsampling error and definitions, see text]

State County County Subdivision Place	Population			Housing units			2000 area measurements in square miles		2000 average per square mile	
	2000	1990	1980	2000	1990	1980	Total area	Land area	Population	Housing units
<b>The State—Con.</b>										
Westmoreland County †—Con.										
Municipality of Murrysville borough †	18 872	17 240	16 036	7 396	6 217	5 197	36.94	36.93	511.0	200.3
New Alexandria borough	595	571	697	271	248	261	0.84	0.84	704.2	320.7
New Florence borough	784	854	855	365	356	342	0.36	0.35	2 242.4	1 044.0
New Kensington city †	14 701	15 894	17 660	7 309	7 269	7 471	4.24	3.97	3 703.9	1 841.5
New Stanton borough	1 906	2 081	2 600	957	943	1 112	3.98	3.93	484.5	243.3
North Belle Vernon borough	2 107	2 112	2 425	992	986	1 003	0.44	0.44	4 826.3	2 272.3
North Huntingdon township †	29 123	28 158	31 517	11 578	10 473	10 412	27.37	27.33	1 065.7	423.7
North Irwin borough	879	956	1 016	393	405	384	0.20	0.20	4 307.2	1 925.8
Oklahoma borough	915	977	1 078	390	406	428	0.79	0.74	1 233.0	525.5
Penn borough †	460	511	619	187	203	233	0.15	0.15	2 974.7	1 209.3
Penn township †	19 591	15 945	16 153	7 089	5 640	5 240	30.53	30.53	641.7	232.2
Harrison City CDP †	155	(X)	(X)	81	(X)	(X)	0.05	0.05	3 029.1	1 582.9
Rostraver township	11 634	11 224	11 430	4 920	4 622	4 270	32.89	32.19	361.5	152.9
Lynnwood-Pricedale CDP (part)	1 201	1 598	1 741	563	699	731	0.77	0.77	1 561.7	732.1
St. Clair township	1 398	1 603	1 668	665	667	613	28.73	28.36	49.3	23.5
Salem township †	6 939	7 282	7 656	3 117	3 071	2 889	47.81	47.14	147.2	66.1
Crabtree CDP (part) †	224	(X)	(X)	120	(X)	(X)	0.07	0.07	3 318.7	1 777.9
Slickville CDP (part) †	236	(X)	(X)	110	(X)	(X)	0.42	0.42	555.9	259.1
Scottdale borough †	4 772	5 184	5 833	2 214	2 289	2 325	1.17	1.17	4 094.9	1 899.9
Seward borough	484	522	675	226	224	259	0.21	0.21	2 255.1	1 053.0
Sewickley township	6 230	6 642	7 095	2 669	2 680	2 558	26.82	26.62	234.0	100.3
Hermie CDP †	856	(X)	(X)	402	(X)	(X)	0.24	0.24	3 507.7	1 647.3
Smithton borough †	444	388	559	208	197	241	0.12	0.12	3 858.5	1 807.6
South Greensburg borough †	2 280	2 293	2 605	1 129	1 081	1 041	0.74	0.74	3 087.0	1 528.6
South Huntingdon township †	6 175	6 352	6 366	2 585	2 557	2 271	45.73	45.28	136.4	57.1
Southwest Greensburg borough	2 398	2 456	2 898	1 187	1 180	1 229	0.40	0.40	6 001.9	2 970.9
Sutersville borough	636	755	863	277	318	318	0.32	0.29	2 184.0	951.2
Trafford borough (part) †	3 205	3 255	3 552	1 621	1 516	1 447	1.25	1.25	2 558.1	1 293.8
Unity township †	21 137	20 109	19 976	8 372	7 586	6 797	67.27	67.11	315.0	124.8
Crabtree CDP (part) †	96	(X)	(X)	40	(X)	(X)	0.03	0.03	3 054.6	1 272.8
Lawson Heights CDP †	2 339	2 464	2 626	1 064	1 051	927	1.53	1.53	1 524.4	693.5
Upper Burrell township †	2 240	2 258	2 179	914	853	792	15.18	15.18	147.6	60.2
Vandergrift borough †	5 455	5 904	6 823	2 772	2 852	2 909	1.31	1.24	4 389.9	2 230.8
Washington township †	7 384	7 725	6 906	2 961	2 867	2 408	32.57	31.70	232.9	93.4
West Leechburg borough	1 290	1 359	1 395	573	580	492	1.00	0.93	1 388.3	616.7
West Newton borough	3 083	3 152	3 387	1 410	1 453	1 484	1.23	1.13	2 717.5	1 242.8
Youngstown borough	400	370	470	189	182	195	0.10	0.10	3 909.7	1 847.3
Youngwood borough †	4 138	3 372	3 749	1 601	1 573	1 588	1.86	1.84	2 249.2	870.2
Wyoming County †										
Braintown township	28 080	28 076	26 433	12 713	11 857	10 666	404.79	397.20	70.7	32.0
Clinton township †	508	465	396	274	249	179	6.33	6.00	84.7	45.7
Eaton township †	1 343	1 063	1 099	496	384	383	12.25	12.23	109.8	40.6
Exeter township	1 644	1 600	1 636	842	678	631	37.32	36.19	45.4	23.3
Factoryville borough †	748	763	640	403	362	325	3.40	3.13	239.0	128.7
Falls township	1 144	1 310	924	363	355	351	0.75	0.75	1 535.3	487.2
Forkston township	1 997	2 055	1 924	763	702	622	21.21	20.66	96.6	36.9
Laceyville borough	386	316	249	336	249	211	70.94	70.75	5.5	4.7
Lemon township †	396	436	498	179	187	220	0.21	0.21	1 880.5	850.0
Mehoopany township	1 189	1 264	856	621	601	421	16.76	16.15	73.6	38.4
Meshoppen borough	993	888	878	406	367	341	17.86	17.16	57.9	23.7
Meshoppen township	459	439	571	209	197	247	0.71	0.71	642.7	292.6
Monroe township †	877	879	786	455	445	288	15.91	15.53	56.5	29.3
Nicholson borough	1 836	1 802	1 813	785	688	643	20.85	20.74	88.5	37.8
Nicholson township †	713	857	945	308	372	369	1.26	1.24	576.9	249.2
North Branch township	1 361	1 287	1 244	644	539	525	22.80	22.54	60.4	28.6
Northmoreland township †	197	168	156	118	117	86	22.46	22.34	8.8	5.3
Noxen township	1 463	1 462	1 162	600	554	432	19.66	19.53	74.9	30.7
Overfield township	951	944	1 048	419	374	363	28.57	28.52	33.3	14.7
Tunkhannock borough	1 532	1 466	1 338	852	887	919	10.20	9.88	155.1	86.3
Tunkhannock township	1 911	2 251	2 144	888	916	905	0.88	0.88	2 168.2	1 007.5
Washington township	4 298	4 371	4 399	1 822	1 818	1 534	31.99	31.11	138.2	58.6
Windham township	1 306	1 212	1 031	525	431	370	19.30	18.68	69.9	28.1
Windham township	828	778	696	405	385	301	23.18	22.27	37.2	18.2
York County										
Carroll township †	381 751	339 574	313 024	156 720	134 761	117 561	910.25	904.45	422.1	173.3
Chanceford township †	4 715	3 287	3 097	1 733	1 210	1 052	15.01	15.01	314.2	115.5
Codorus township †	5 973	5 026	4 584	2 257	1 806	1 565	48.54	48.54	123.1	46.5
Conecatego township †	3 646	3 653	3 591	1 398	1 316	1 167	33.48	33.48	108.9	41.8
Cross Roads borough †	5 278	4 997	4 979	2 113	1 890	1 724	24.66	24.42	126.1	86.5
Dallastown borough †	518	322	267	185	115	100	1.88	1.88	275.5	98.4
Delta borough	4 087	3 974	3 949	1 707	1 638	1 608	0.73	0.73	5 567.2	2 325.2
Dillsburg borough †	741	761	692	324	305	302	0.27	0.27	2 783.3	1 217.0
Dover borough	2 063	1 925	1 733	936	843	714	0.79	0.79	2 600.7	1 180.0
Dover township	1 815	1 884	1 910	790	767	741	0.50	0.50	3 623.6	1 577.2
Dover township †	18 074	15 668	12 589	7 217	5 906	4 337	42.06	42.00	430.4	171.8
Weigelstown CDP †	10 117	8 665	5 213	4 069	3 288	1 812	5.81	5.81	1 740.7	700.1
East Hopewell township †	2 209	1 929	1 450	800	662	488	20.55	20.55	107.5	38.9
East Manchester township †	5 078	3 714	3 564	1 986	1 449	1 298	17.22	16.62	305.5	119.5
East Prospect borough †	678	558	529	272	220	206	0.35	0.35	1 918.4	769.6
Fairview township	14 321	13 258	11 941	5 788	5 024	4 238	35.67	35.60	402.2	162.6
Fawn township	2 727	2 175	1 671	994	755	598	27.07	27.06	100.8	36.7
Fawn Grove borough	463	489	516	198	181	181	1.60	1.60	289.2	123.7
Felton borough	449	438	483	182	157	160	0.65	0.65	688.4	279.1
Franklin township	4 515	3 852	2 830	1 769	1 447	998	19.18	19.13	236.0	92.5
Franklintown borough	532	373	280	222	161	111	0.25	0.25	2 154.3	899.0
Glen Rock borough	1 809	1 688	1 662	753	717	692	0.77	0.77	2 335.8	972.3
Goldsboro borough †	939	458	477	365	196	191	0.41	0.41	2 306.3	896.5
Hallam borough	1 532	1 375	1 428	713	599	557	0.70	0.70	2 182.5	1 015.7
Hanover borough	14 535	14 399	14 890	6 982	6 622	6 352	3.65	3.65	3 981.7	1 912.6
Heidelberg township	2 970	2 622	2 116	1 104	942	709	14.96	14.46	205.4	76.4
Hellam township †	5 930	5 123	4 507	2 538	2 101	1 681	27.70	27.67	214.3	91.7
Hopewell township †	5 062	3 177	2 600	1 842	1 169	918	26.89	26.89	188.2	68.5
Jackson township †	6 095	6 244	5 347	2 364	2 177	1 790	22.64	22.41	272.0	105.5
Jacobus borough	1 203	1 370	1 396	500	528	500	0.91	0.91	1 316.0	547.0
Jefferson borough	631	675	685	261	245	238	0.61	0.61	1 036.4	428.7
Lewisberry borough †	385	314	309	150	122	113	0.13	0.13	2 892.4	1 126.9
Loganville borough	908	954	1 020	377	355	349	0.99	0.99	914.1	379.5
Lower Chanceford township	2 899	2 454	2 250	1 169	999	933	41.74	41.61	69.7	28.1
Susquehanna Trails CDP (part) †	—	—	(X)	—	—	(X)	0.06	0.06	—	—
Lower Windsor township †	7 405	7 051	5 977	3 057	2 624	2 122	25.07	25.07	295.4	121.9

Table 5. **Population and Housing Units: 1980 to 2000; and Area Measurements and Density: 2000—Con.**

[For information concerning historical counts, see "User Notes." Density computed using land area. For information on nonsampling error and definitions, see text]

State County County Subdivision Place	Population			Housing units			2000 area measurements in square miles		2000 average per square mile	
	2000	1990	1980	2000	1990	1980	Total area	Land area	Population	Housing units
<b>The State—Con.</b>										
York County—Con.										
Manchester borough †	2 350	1 830	2 027	1 058	772	782	0.79	0.79	2 986.4	1 344.5
Manchester township †	12 700	7 517	7 637	5 122	2 988	2 732	15.90	15.88	799.6	322.5
Emigsville CDP †	2 467	2 580	2 413	1 086	1 091	900	1.20	1.19	2 067.9	910.3
Manheim township †	3 119	2 692	2 296	1 119	897	705	22.45	21.53	144.8	52.0
Monaghan township	2 132	2 009	1 645	881	751	570	12.95	12.95	164.6	68.0
Mount Wolf borough	1 373	1 365	1 517	570	564	558	0.54	0.54	2 530.6	1 050.6
Newberry township †	14 332	12 003	10 047	5 706	4 546	3 469	30.72	30.44	470.8	187.4
Valley Green CDP	3 550	3 550	3 550	1 355	1 355	1 355	1.37	1.37	2 588.5	988.0
New Freedom borough	3 512	2 920	2 205	1 340	1 055	783	2.05	2.05	1 711.8	653.1
New Salem borough	648	669	832	266	257	284	0.45	0.45	1 427.6	586.0
North Codorus township	7 915	7 565	6 854	2 987	2 688	2 286	32.41	32.33	244.8	92.4
North Hopewell township	2 507	2 205	1 787	984	806	602	18.58	18.58	135.0	53.0
North York borough	1 689	1 689	1 755	778	752	754	0.30	0.30	5 669.1	2 611.3
Paradise township †	3 600	3 180	2 776	1 359	1 123	930	20.16	20.16	178.6	67.4
Peach Bottom township	4 412	3 444	2 692	1 852	1 606	1 318	29.61	29.23	151.0	63.4
Susquehanna Trails CDP (part) †	2 134	1 419	(X)	851	745	(X)	3.12	3.12	683.2	272.5
Penn township	14 592	11 658	9 234	5 643	4 540	3 381	12.91	12.75	1 144.2	442.5
Parkville CDP	6 593	6 014	5 009	2 751	2 454	1 902	2.94	2.94	2 243.0	935.9
Pennville CDP	1 964	1 559	1 398	682	597	516	0.72	0.72	2 718.1	943.9
Railroad borough	300	317	272	116	114	100	0.63	0.63	478.7	185.1
Red Lion borough	6 149	6 130	5 824	2 729	2 572	2 429	1.28	1.28	4 789.9	2 125.8
Seven Valleys borough	492	483	500	204	198	185	1.14	1.14	430.2	178.4
Shrewsbury borough	3 378	2 672	2 688	1 367	1 075	912	1.76	1.76	1 916.4	775.5
Shrewsbury township	5 947	5 898	4 551	2 206	2 053	1 484	29.25	29.24	203.4	75.4
Springettsbury township †	23 883	21 564	19 687	9 483	8 581	7 053	16.74	16.74	1 426.5	566.4
East York CDP (part)	8 752	8 487	(X)	3 825	3 621	(X)	2.88	2.88	3 041.0	1 329.0
Springetts Manor-Yorklyn CDP	4 156	3 433	(X)	1 161	1 095	(X)	1.15	1.15	3 621.2	1 011.6
Stonybrook-Wilshire CDP (part)	4 247	3 906	(X)	1 686	1 453	(X)	2.63	2.63	1 616.2	641.6
Springfield township	3 889	3 918	3 506	1 506	1 395	1 181	26.52	26.21	148.4	57.5
Spring Garden township †	11 974	11 207	11 127	4 343	4 225	4 149	6.66	6.65	1 801.9	653.5
Grantley CDP †	3 580	3 069	(X)	830	846	(X)	1.67	1.66	2 155.3	499.7
Valley View CDP †	2 743	2 911	(X)	1 252	1 263	(X)	0.77	0.77	3 548.1	1 619.5
Spring Grove borough	2 050	1 863	1 832	848	748	752	0.76	0.76	2 698.1	1 116.1
Stewartstown borough †	1 752	1 308	1 072	718	546	442	0.84	0.84	2 091.9	857.3
Warrington township	4 435	4 275	3 586	1 766	1 587	1 217	35.99	35.36	125.4	49.9
Washington township	2 460	2 291	2 055	941	823	701	27.87	27.86	88.3	33.8
Wellsville borough	279	304	347	124	129	132	0.14	0.14	2 004.1	890.7
West Manchester township †	17 035	14 369	12 728	7 417	6 022	4 739	20.06	20.05	849.5	369.9
Shiloh CDP	10 192	8 245	5 315	4 262	3 312	1 880	4.21	4.21	2 422.6	1 013.0
West Manheim township	4 865	4 590	3 688	1 745	1 549	1 175	20.13	19.48	249.8	89.6
West York borough	4 321	4 283	4 526	2 010	2 003	1 943	0.49	0.49	8 759.7	4 074.8
Windsor borough	1 331	1 355	1 205	525	509	446	0.50	0.50	2 676.3	1 055.7
Windsor township †	12 807	9 424	8 807	5 084	3 562	3 028	27.24	27.22	470.5	186.8
Stonybrook-Wilshire CDP (part)	1 167	981	(X)	469	387	(X)	0.73	0.73	1 592.7	640.1
Winterstown borough	546	581	491	215	200	165	2.33	2.33	234.1	92.2
Wrightsville borough	2 223	2 396	2 365	1 009	983	933	0.62	0.62	3 572.8	1 621.7
Yoe borough †	1 022	947	990	456	429	413	0.25	0.25	4 135.1	1 845.0
York city †	40 862	42 192	44 619	18 534	18 407	19 314	5.26	5.20	7 852.2	3 561.6
York township †	23 637	19 231	16 893	10 258	8 066	6 420	25.79	25.47	928.0	402.7
East York CDP (part)	30	(X)	(X)	18	(X)	(X)	0.02	0.02	1 675.2	1 005.1
Spry CDP	4 903	4 271	(X)	2 204	1 905	(X)	2.58	2.58	1 902.7	855.3
Tyler Run-Queens Gate CDP †	2 926	2 716	(X)	1 547	1 291	(X)	1.56	1.56	1 870.6	989.0
Yorkana borough †	239	285	296	100	102	98	0.18	0.18	1 306.9	546.8
York Haven borough	809	758	746	305	290	263	0.34	0.32	2 531.8	954.5

**Table 6. Population and Housing Units: 1980 to 2000; and Area Measurements and Density: 2000**

[For information concerning historical counts, see "User Notes." A place or place part is designated as (U) if it has entirely urban land area, as (R) if it has entirely rural land area, or as (U/R) if it has both urban land area and rural land area. An entity shown as entirely urban (U) may have rural water area, which is not included in the total area shown. An entity with land area rounding to less than 0.01 in square miles (shown as "-") has a small amount of land area in square meters (less than 12,949 square meters). Density computed using land area. For information on nonsampling error and definitions, see text]

State Place and [in Selected States] County Subdivision	2000 urban (U) or rural (R) land area	Population			Housing units			2000 area measurements in square miles		2000 average per square mile	
		2000	1990	1980	2000	1990	1980	Total area	Land area	Population	Housing units
<b>The State</b> .....	<b>(U/R)</b>	<b>12 281 054</b>	<b>11 882 842</b>	<b>11 864 720</b>	<b>5 249 750</b>	<b>4 938 226</b>	<b>4 596 743</b>	<b>46 055.24</b>	<b>44 816.61</b>	<b>274.0</b>	<b>117.1</b>
Aaronsburg CDP, Centre County .....	(R)	485	(X)	(X)	209	(X)	(X)	0.52	0.52	931.1	401.2
Abbott township, Potter County .....	(R)	226	173	240	457	428	407	69.92	69.92	3.2	6.5
Abbottstown borough, Adams County ..	(U/R)	905	539	558	346	230	215	0.57	0.57	1 592.2	608.7
Urban part .....	(U)	896	(X)	(X)	343	(X)	(X)	0.51	0.51	1 745.4	668.2
Rural part .....	(R)	9	(X)	(X)	3	(X)	(X)	0.06	0.06	163.5	54.5
Abington township, Lackawanna County .....	(U/R)	1 616	1 533	1 487	625	565	534	4.61	4.60	351.0	135.7
Urban part .....	(U)	1 215	(X)	(X)	458	(X)	(X)	1.82	1.82	666.7	251.3
Rural part .....	(R)	401	(X)	(X)	167	(X)	(X)	2.78	2.78	144.1	60.0
Abington township, Montgomery County .....	(U)	56 103	56 358	58 836	22 367	22 129	20 983	15.46	15.45	3 630.3	1 447.3
Adams township, Butler County .....	(U/R)	6 774	3 911	3 816	2 544	1 418	1 251	22.65	22.63	299.3	112.4
Urban part .....	(U)	2 971	(X)	(X)	1 113	(X)	(X)	3.42	3.41	871.4	326.4
Rural part .....	(R)	3 803	(X)	(X)	1 431	(X)	(X)	19.23	19.22	197.9	74.5
Adams township, Cambria County .....	(U/R)	6 495	6 820	7 532	2 642	2 602	2 583	46.67	46.52	139.6	56.8
Urban part .....	(U)	1 995	(X)	(X)	784	(X)	(X)	2.10	2.09	952.8	374.4
Rural part .....	(R)	4 500	(X)	(X)	1 858	(X)	(X)	44.57	44.43	101.3	41.8
Adams township, Snyder County .....	(R)	852	833	773	376	331	288	20.90	20.54	41.5	18.3
Adamsburg borough, Westmoreland County .....	(U)	221	257	236	92	99	99	0.26	0.26	838.3	349.0
Adamstown borough .....	(U/R)	1 203	1 108	1 119	533	457	432	1.37	1.37	880.7	390.2
Urban part .....	(U)	851	(X)	(X)	364	(X)	(X)	0.37	0.37	2 330.8	997.0
Rural part .....	(R)	352	(X)	(X)	169	(X)	(X)	1.00	1.00	351.7	168.9
Berks County .....	(U/R)	2	-	12	1	-	3	0.01	0.01	379.1	189.6
Urban part .....	(U)	2	(X)	(X)	1	(X)	(X)	-	-	8 368.3	4 184.1
Rural part .....	(R)	-	(X)	(X)	-	(X)	(X)	0.01	0.01	-	-
Lancaster County .....	(U/R)	1 201	1 108	1 107	532	457	429	1.36	1.36	882.6	391.0
Urban part .....	(U)	849	(X)	(X)	363	(X)	(X)	0.36	0.36	2 326.9	994.9
Rural part .....	(R)	352	(X)	(X)	169	(X)	(X)	1.00	1.00	353.5	169.7
Adamsville CDP, Crawford County .....	(R)	117	(X)	(X)	54	(X)	(X)	0.17	0.17	698.4	322.4
Addison borough, Somerset County ..	(R)	214	212	259	96	109	113	0.56	0.56	380.4	170.6
Addison township, Somerset County ..	(R)	1 019	946	1 012	964	1 033	1 052	63.39	61.65	16.5	15.6
Akron borough, Lancaster County .....	(U)	4 046	3 869	3 471	1 687	1 593	1 279	1.26	1.26	3 199.8	1 334.2
Alba borough, Bradford County .....	(R)	186	170	222	75	65	73	0.68	0.68	274.1	110.5
Albany township, Berks County .....	(R)	1 662	1 547	1 381	686	622	523	40.21	40.20	41.3	17.1
Albany township, Bradford County .....	(R)	927	927	853	495	481	391	32.28	32.22	28.8	15.4
Albion borough, Erie County .....	(U)	1 607	1 575	1 818	695	642	774	1.07	1.06	1 510.7	653.4
Alburtis borough, Lehigh County .....	(U)	2 117	1 415	1 428	799	502	502	0.71	0.71	2 993.2	1 129.7
Aldan borough, Delaware County .....	(U)	4 313	4 549	4 671	1 817	1 816	1 768	0.60	0.60	7 235.4	3 048.1
Aleppo township, Allegheny County ...	(U)	1 039	1 246	1 134	509	515	467	1.81	1.81	573.5	281.0
Aleppo township, Greene County .....	(R)	597	656	721	282	272	261	27.27	27.27	21.9	10.3
Alexandria borough, Huntingdon County .....	(R)	401	411	435	160	158	182	0.11	0.11	3 503.4	1 397.9
Aliquippa city, Beaver County .....	(U)	11 734	13 374	17 094	5 843	6 118	6 646	4.09	4.09	2 867.7	1 428.0
Alleghany township, Potter County .....	(R)	402	413	373	253	248	239	40.34	40.33	10.0	6.3
Allegheny township, Blair County .....	(U/R)	6 965	7 023	7 463	2 847	2 832	2 632	29.44	29.44	236.6	96.7
Urban part .....	(U)	5 187	(X)	(X)	2 122	(X)	(X)	6.10	6.10	850.0	347.7
Rural part .....	(R)	1 778	(X)	(X)	725	(X)	(X)	23.33	23.33	76.2	31.1
Allegheny township, Butler County .....	(R)	555	504	565	373	292	265	24.21	24.21	22.9	15.4
Allegheny township, Cambria County ..	(U/R)	2 498	2 075	1 607	574	537	479	29.58	29.53	84.6	19.4
Urban part .....	(U)	1 052	(X)	(X)	50	(X)	(X)	0.87	0.87	1 205.1	57.3
Rural part .....	(R)	1 446	(X)	(X)	524	(X)	(X)	28.71	28.66	50.5	18.3
Allegheny township, Somerset County ..	(R)	654	695	596	442	362	289	51.76	51.75	12.6	8.5
Allegheny township, Venango County ..	(R)	281	281	261	184	158	158	24.95	24.95	11.3	7.4
Allegheny township, Westmoreland County .....	(U/R)	8 002	7 895	7 452	3 196	2 953	2 577	31.56	30.83	259.5	103.7
Urban part .....	(U)	3 570	(X)	(X)	1 408	(X)	(X)	5.36	5.36	666.1	262.7
Rural part .....	(R)	4 432	(X)	(X)	1 788	(X)	(X)	26.20	25.47	174.0	70.2
Allen township, Northampton County ..	(U/R)	2 630	2 626	2 465	1 030	943	836	11.16	11.09	237.1	92.9
Urban part .....	(U)	2 053	(X)	(X)	794	(X)	(X)	6.81	6.79	302.1	116.9
Rural part .....	(R)	577	(X)	(X)	236	(X)	(X)	4.36	4.30	134.3	54.9
Allenport borough, Washington County .....	(U/R)	549	595	735	261	276	295	2.13	1.97	278.8	132.5
Urban part .....	(U)	383	(X)	(X)	180	(X)	(X)	0.33	0.33	1 156.5	543.5
Rural part .....	(R)	166	(X)	(X)	81	(X)	(X)	1.80	1.64	101.3	49.4
Allentown city, Lehigh County .....	(U/R)	106 632	105 301	103 758	45 960	45 793	43 763	17.97	17.74	6 011.5	2 591.1
Urban part .....	(U)	106 632	(X)	(X)	45 960	(X)	(X)	17.69	17.64	6 043.5	2 604.8
Rural part .....	(R)	-	(X)	(X)	-	(X)	(X)	0.29	0.09	-	-
Allison township, Clinton County .....	(R)	198	191	237	81	72	85	1.99	1.87	105.8	43.3
Almedia CDP, Columbia County .....	(U/R)	1 056	1 116	1 191	480	459	447	0.80	0.63	1 679.2	763.3
Urban part .....	(U)	1 056	(X)	(X)	480	(X)	(X)	0.61	0.61	1 723.1	783.2
Rural part .....	(R)	-	(X)	(X)	-	(X)	(X)	0.18	0.02	-	-

**Table 6. Population and Housing Units: 1980 to 2000; and Area Measurements and Density: 2000—Con.**

[For information concerning historical counts, see "User Notes." A place or place part is designated as (U) if it has entirely urban land area, as (R) if it has entirely rural land area, or as (U/R) if it has both urban land area and rural land area. An entity shown as entirely urban (U) may have rural water area, which is not included in the total area shown. An entity with land area rounding to less than 0.01 in square miles (shown as "-") has a small amount of land area in square meters (less than 12,949 square meters). Density computed using land area. For information on nonsampling error and definitions, see text]

State Place and [in Selected States] County Subdivision	2000 urban (U) or rural (R) land area	Population			Housing units			2000 area measurements in square miles		2000 average per square mile	
		2000	1990	1980	2000	1990	1980	Total area	Land area	Population	Housing units
<b>The State—Con.</b>											
Alsace township, Berks County .....	(U/R)	3 689	3 459	3 456	1 503	1 377	1 243	12.20	12.20	302.3	123.2
Urban part .....	(U)	1 851	(X)	(X)	765	(X)	(X)	3.82	3.82	484.7	200.3
Rural part .....	(R)	1 838	(X)	(X)	738	(X)	(X)	8.38	8.38	219.2	88.0
Altamont CDP, Schuylkill County .....	(U/R)	2 689	(X)	(X)	329	(X)	(X)	0.94	0.94	2 857.1	349.6
Urban part .....	(U)	2 655	(X)	(X)	310	(X)	(X)	0.73	0.73	3 626.7	423.5
Rural part .....	(R)	34	(X)	(X)	19	(X)	(X)	0.21	0.21	162.6	90.9
Altoona city, Blair County .....	(U)	49 523	51 881	57 078	21 681	22 698	22 502	9.77	9.77	5 069.7	2 219.5
Ambler borough, Montgomery County ..	(U)	6 426	6 609	6 628	2 605	2 629	2 490	0.84	0.84	7 605.8	3 083.3
Ambridge borough, Beaver County ....	(U)	7 769	8 133	9 575	4 099	4 078	4 328	1.49	1.48	5 232.8	2 760.9
Amity township, Berks County .....	(U/R)	8 867	6 434	5 883	3 323	2 422	2 093	18.41	18.30	484.5	181.6
Urban part .....	(U)	6 465	(X)	(X)	2 393	(X)	(X)	4.80	4.80	1 347.2	498.7
Rural part .....	(R)	2 402	(X)	(X)	930	(X)	(X)	13.61	13.50	177.9	68.9
Amity township, Erie County .....	(R)	1 140	1 034	1 098	408	354	341	28.27	28.27	40.3	14.4
Amity Gardens CDP, Berks County ...	(U/R)	3 370	2 714	(X)	1 269	968	(X)	0.95	0.95	3 543.8	1 334.4
Urban part .....	(U)	3 347	(X)	(X)	1 259	(X)	(X)	0.90	0.90	3 709.8	1 395.5
Rural part .....	(R)	23	(X)	(X)	10	(X)	(X)	0.05	0.05	471.6	205.0
Amwell township, Washington County ..	(U/R)	3 960	4 176	3 563	1 566	1 529	1 216	44.85	44.85	88.3	34.9
Urban part .....	(U)	11	(X)	(X)	5	(X)	(X)	0.01	0.01	1 718.0	780.9
Rural part .....	(R)	3 949	(X)	(X)	1 561	(X)	(X)	44.84	44.84	88.1	34.8
Ancient Oaks CDP, Lehigh County ....	(U/R)	3 161	2 663	(X)	1 125	857	(X)	2.20	2.20	1 440.0	512.5
Urban part .....	(U)	3 159	(X)	(X)	1 124	(X)	(X)	2.18	2.18	1 450.3	516.0
Rural part .....	(R)	2	(X)	(X)	1	(X)	(X)	0.02	0.02	118.3	59.2
Annin township, McKean County .....	(R)	835	805	853	399	347	326	33.56	33.55	24.9	11.9
Annville township, Lebanon County ...	(U)	4 518	4 294	4 493	1 556	1 442	1 436	1.58	1.58	2 864.6	986.6
Annville CDP, Lebanon County .....	(U)	4 518	4 294	4 493	1 556	1 442	1 436	1.58	1.58	2 864.6	986.6
Anthony township, Lycoming County ..	(R)	904	727	730	319	263	245	15.87	15.86	57.0	20.1
Anthony township, Montour County ...	(R)	1 388	1 287	1 197	513	465	391	26.22	25.95	53.5	19.8
Antis township, Blair County .....	(U/R)	6 328	6 176	6 524	2 661	2 440	2 351	61.01	60.77	104.1	43.8
Urban part .....	(U)	2 720	(X)	(X)	1 178	(X)	(X)	3.59	3.59	757.5	328.1
Rural part .....	(R)	3 608	(X)	(X)	1 483	(X)	(X)	57.42	57.18	63.1	25.9
Antrim township, Franklin County .....	(U/R)	12 504	10 107	9 326	4 598	3 652	3 050	70.19	70.05	178.5	65.6
Urban part .....	(U)	3 193	(X)	(X)	1 184	(X)	(X)	4.20	4.20	759.8	281.8
Rural part .....	(R)	9 311	(X)	(X)	3 414	(X)	(X)	65.99	65.85	141.4	51.8
Apolacon township, Susquehanna County .....	(R)	507	493	499	266	252	219	23.39	23.12	21.9	11.5
Apollo borough, Armstrong County ....	(U)	1 765	1 895	2 212	856	863	948	0.32	0.32	5 577.1	2 704.8
Applewold borough, Armstrong County .....	(U)	356	388	395	160	168	170	0.05	0.05	7 302.3	3 281.9
Ararat township, Susquehanna County .....	(R)	531	420	356	452	378	305	19.61	18.95	28.0	23.9
Archbald borough, Lackawanna County .....	(U/R)	6 220	6 291	6 295	2 594	2 458	2 261	16.84	16.82	369.9	154.2
Urban part .....	(U)	5 383	(X)	(X)	2 258	(X)	(X)	2.39	2.39	2 250.4	944.0
Rural part .....	(R)	837	(X)	(X)	336	(X)	(X)	14.44	14.43	58.0	23.3
Ardmore CDP .....	(U)	12 616	12 646	(X)	5 711	5 567	(X)	1.91	1.91	6 588.5	2 982.5
Delaware County .....	(U)	5 221	5 321	(X)	2 105	2 090	(X)	0.77	0.77	6 816.8	2 748.4
Montgomery County .....	(U)	7 395	7 325	(X)	3 606	3 477	(X)	1.15	1.15	6 436.4	3 138.6
Arendtsville borough, Adams County ..	(R)	848	693	600	340	305	233	0.69	0.69	1 221.0	489.5
Aristes CDP, Columbia County .....	(R)	230	(X)	(X)	118	(X)	(X)	0.20	0.20	1 172.5	601.5
Arlington Heights CDP, Monroe County .....	(U)	5 132	4 768	1 198	2 131	2 015	467	5.30	5.28	972.3	403.7
Armagh borough, Indiana County .....	(R)	131	104	133	59	48	59	0.06	0.06	2 301.9	1 036.7
Armagh township, Mifflin County .....	(U/R)	3 988	3 627	3 710	1 956	1 836	1 695	92.91	92.77	43.0	21.1
Urban part .....	(U)	1 843	(X)	(X)	816	(X)	(X)	1.55	1.55	1 187.4	525.7
Rural part .....	(R)	2 145	(X)	(X)	1 140	(X)	(X)	91.36	91.22	23.5	12.5
Armenia township, Bradford County ...	(R)	166	134	191	155	171	146	18.17	18.07	9.2	8.6
Armstrong township, Indiana County ..	(R)	3 090	3 048	2 786	1 232	1 125	966	37.73	37.70	82.0	32.7
Armstrong township, Lycoming County .....	(R)	717	676	724	334	284	276	25.57	25.03	28.6	13.3
Arnold city, Westmoreland County ....	(U)	5 667	6 113	6 853	2 976	3 022	3 160	0.74	0.74	7 706.6	4 047.1
Arona borough, Westmoreland County .....	(U/R)	407	397	446	170	171	162	0.54	0.53	762.0	318.3
Urban part .....	(U)	305	(X)	(X)	129	(X)	(X)	0.22	0.22	1 394.6	589.9
Rural part .....	(R)	102	(X)	(X)	41	(X)	(X)	0.32	0.32	323.4	130.0
Ashland township, Clarion County .....	(R)	1 081	1 019	1 048	434	398	377	22.57	22.55	47.9	19.2
Ashland borough .....	(U/R)	3 283	3 856	4 235	1 724	1 790	1 812	1.74	1.74	1 886.0	990.4
Urban part .....	(U)	3 283	(X)	(X)	1 724	(X)	(X)	1.73	1.73	1 900.8	998.2
Rural part .....	(R)	-	(X)	(X)	-	(X)	(X)	0.01	0.01	-	-
Columbia County .....	(R)	-	-	9	-	-	6	0.01	0.01	-	-
Schuylkill County .....	(U)	3 283	3 856	4 226	1 724	1 790	1 806	1.73	1.73	1 900.8	998.2
Ashley borough, Luzerne County .....	(U)	2 866	3 291	3 512	1 386	1 433	1 387	0.92	0.92	3 105.2	1 501.7
Ashville borough, Cambria County ....	(R)	279	306	383	122	122	137	0.18	0.18	1 585.4	693.3
Aspinwall borough, Allegheny County ..	(U)	2 960	2 880	3 284	1 584	1 532	1 530	0.33	0.33	8 904.9	4 765.3



**Table 6. Population and Housing Units: 1980 to 2000; and Area Measurements and Density: 2000—Con.**

[For information concerning historical counts, see "User Notes." A place or place part is designated as (U) if it has entirely urban land area, as (R) if it has entirely rural land area, or as (U/R) if it has both urban land area and rural land area. An entity shown as entirely urban (U) may have rural water area, which is not included in the total area shown. An entity with land area rounding to less than 0.01 in square miles (shown as "—") has a small amount of land area in square meters (less than 12,949 square meters). Density computed using land area. For information on nonsampling error and definitions, see text]

State Place and [in Selected States] County Subdivision	2000 urban (U) or rural (R) land area	Population			Housing units			2000 area measurements in square miles		2000 average per square mile	
		2000	1990	1980	2000	1990	1980	Total area	Land area	Population	Housing units
<b>The State—Con.</b>											
Aston township, Delaware County . . . .	(U)	16 203	15 088	14 530	5 978	5 264	4 543	5.74	5.73	2 825.8	1 042.6
Asylum township, Bradford County . . . .	(R)	1 097	981	1 027	501	451	425	26.59	25.61	42.8	19.6
Atglen borough, Chester County . . . . .	(U)	1 217	825	669	429	301	262	0.88	0.88	1 377.2	485.5
Athens borough, Bradford County . . . . .	(U)	3 415	3 468	3 622	1 500	1 515	1 505	1.76	1.76	1 934.9	849.9
Athens township, Bradford County . . . .	(U/R)	5 058	4 755	4 994	2 189	1 996	1 865	45.07	43.78	115.5	50.0
Urban part . . . . .	(U)	2 935	(X)	(X)	1 331	(X)	(X)	2.94	2.94	998.0	452.6
Rural part . . . . .	(R)	2 123	(X)	(X)	858	(X)	(X)	42.13	40.83	52.0	21.0
Athens township, Crawford County . . . .	(R)	775	699	696	326	286	263	28.32	28.28	27.4	11.5
Atlantic CDP, Crawford County . . . . .	(R)	43	(X)	(X)	15	(X)	(X)	0.15	0.15	294.7	102.8
Atwood borough, Armstrong County . . . .	(R)	112	128	107	43	49	43	2.11	2.10	53.4	20.5
Auburn borough, Schuylkill County . . . .	(U/R)	839	913	999	340	342	377	1.67	1.66	505.4	204.8
Urban part . . . . .	(U)	628	(X)	(X)	253	(X)	(X)	0.14	0.14	4 587.0	1 847.9
Rural part . . . . .	(R)	211	(X)	(X)	87	(X)	(X)	1.53	1.52	138.5	57.1
Auburn township, Susquehanna County . . . . .	(R)	1 816	1 639	1 390	866	783	615	50.84	50.56	35.9	17.1
Audubon CDP, Montgomery County . . . .	(U/R)	6 549	6 328	(X)	2 457	2 459	(X)	4.50	4.48	1 461.1	548.1
Urban part . . . . .	(U)	6 345	(X)	(X)	2 391	(X)	(X)	3.88	3.88	1 636.2	616.6
Rural part . . . . .	(R)	204	(X)	(X)	66	(X)	(X)	0.62	0.60	337.4	109.2
Austin borough, Potter County . . . . .	(R)	623	569	740	282	278	325	3.98	3.98	156.5	70.8
Avalon borough, Allegheny County . . . .	(U)	5 294	5 784	6 240	2 845	2 869	2 838	0.63	0.63	8 409.1	4 519.1
Avis borough, Clinton County . . . . .	(U)	1 492	1 506	1 718	652	620	604	0.49	0.49	3 040.4	1 328.7
Avoca borough, Luzerne County . . . . .	(U)	2 851	2 897	3 536	1 267	1 131	1 323	0.89	0.89	3 186.0	1 415.9
Avon CDP, Lebanon County . . . . .	(U)	2 856	2 714	1 359	916	803	514	1.61	1.61	1 769.8	567.6
Avondale borough, Chester County . . . .	(U)	1 108	954	891	361	347	324	0.49	0.49	2 248.7	732.7
Avonia CDP, Erie County . . . . .	(U/R)	1 331	1 336	1 365	540	512	508	2.61	2.61	509.0	206.5
Urban part . . . . .	(U)	1 020	(X)	(X)	395	(X)	(X)	0.99	0.99	1 033.1	400.1
Rural part . . . . .	(R)	311	(X)	(X)	145	(X)	(X)	1.63	1.63	191.1	89.1
Avonmore borough, Westmoreland County . . . . .	(R)	820	1 089	1 234	376	488	472	1.61	1.50	547.9	251.2
Ayr township, Fulton County . . . . .	(R)	1 982	2 167	1 833	911	881	670	46.53	46.23	42.9	19.7
Back Mountain CDP, Luzerne County . . . .	(U/R)	26 690	(X)	(X)	9 997	(X)	(X)	109.20	106.96	249.5	93.5
Urban part . . . . .	(U)	14 265	(X)	(X)	5 591	(X)	(X)	14.21	14.20	1 004.8	393.8
Rural part . . . . .	(R)	12 425	(X)	(X)	4 406	(X)	(X)	94.99	92.76	133.9	47.5
Baden borough, Beaver County . . . . .	(U)	4 377	5 074	5 318	1 986	2 181	2 013	2.29	2.29	1 913.8	868.4
Baidland CDP, Washington County . . . .	(U/R)	1 576	1 620	(X)	659	634	(X)	1.97	1.97	800.1	334.6
Urban part . . . . .	(U)	1 184	(X)	(X)	481	(X)	(X)	1.00	1.00	1 179.6	479.2
Rural part . . . . .	(R)	392	(X)	(X)	178	(X)	(X)	0.97	0.97	405.8	184.3
Bald Eagle township, Clinton County . . .	(U/R)	1 898	1 809	1 680	870	754	654	41.58	41.18	46.1	21.1
Urban part . . . . .	(U)	727	(X)	(X)	331	(X)	(X)	0.49	0.49	1 482.8	675.1
Rural part . . . . .	(R)	1 171	(X)	(X)	539	(X)	(X)	41.09	40.69	28.8	13.2
Baldwin borough, Allegheny County . . . .	(U)	19 999	21 923	24 714	8 883	8 917	8 644	5.77	5.77	3 465.5	1 539.3
Baldwin township, Allegheny County . . .	(U)	2 244	2 479	2 680	880	923	916	0.54	0.54	4 148.9	1 627.0
Bally borough, Berks County . . . . .	(U)	1 062	973	1 051	426	370	359	0.52	0.52	2 030.4	814.5
Bangor borough, Northampton County . .	(U)	5 319	5 383	5 006	2 249	2 253	2 086	1.55	1.54	3 453.4	1 460.2
Banks township, Carbon County . . . . .	(U/R)	1 359	1 485	1 696	620	619	648	10.99	10.99	123.6	56.4
Urban part . . . . .	(U)	1 051	(X)	(X)	470	(X)	(X)	1.63	1.63	644.7	288.3
Rural part . . . . .	(R)	308	(X)	(X)	150	(X)	(X)	9.36	9.36	32.9	16.0
Banks township, Indiana County . . . . .	(R)	997	995	1 084	456	426	421	31.84	31.84	31.3	14.3
Barkeyville borough, Venango County . .	(R)	237	274	266	106	110	99	3.49	3.49	67.8	30.3
Barnett township, Forest County . . . . .	(R)	349	400	333	780	779	715	34.35	34.34	10.2	22.7
Barnett township, Jefferson County . . . .	(R)	272	269	262	378	395	362	15.11	14.54	18.7	26.0
Barr township, Cambria County . . . . .	(U/R)	2 175	2 260	2 318	803	791	734	31.61	31.55	68.9	25.5
Urban part . . . . .	(U)	150	(X)	(X)	66	(X)	(X)	0.19	0.19	797.7	351.0
Rural part . . . . .	(R)	2 025	(X)	(X)	737	(X)	(X)	31.42	31.36	64.6	23.5
Barree township, Huntingdon County . . .	(R)	460	450	331	247	218	179	24.06	23.93	19.2	10.3
Barrett township, Monroe County . . . . .	(R)	3 880	3 216	3 273	2 164	1 902	1 703	53.23	52.58	73.8	41.2
Barry township, Schuylkill County . . . . .	(R)	967	845	869	451	345	385	16.76	16.74	57.8	26.9
Bart township, Lancaster County . . . . .	(R)	3 003	2 774	2 235	836	791	632	16.21	16.21	185.3	51.6
Bastress township, Lycoming County . . .	(R)	574	513	500	201	178	154	8.65	8.65	66.3	23.2
Bath borough, Northampton County . . . .	(U)	2 678	2 358	1 953	1 126	914	746	0.90	0.90	2 960.5	1 244.8
Beale township, Juniata County . . . . .	(R)	726	629	578	328	266	233	21.84	21.84	33.2	15.0
Beallsville borough, Washington County . . . . .	(R)	511	530	588	216	225	223	2.43	2.43	210.6	89.0
Bear Creek township, Luzerne County . . .	(U/R)	2 580	2 725	3 076	1 216	1 300	1 342	67.83	66.19	39.0	18.4
Urban part . . . . .	(U)	331	(X)	(X)	142	(X)	(X)	0.28	0.28	1 184.5	508.2
Rural part . . . . .	(R)	2 249	(X)	(X)	1 074	(X)	(X)	67.55	65.91	34.1	16.3
Bear Creek Village borough, Luzerne County . . . . .	(R)	284	(X)	(X)	134	(X)	(X)	1.97	1.85	153.3	72.3

**Table 6. Population and Housing Units: 1980 to 2000; and Area Measurements and Density: 2000—Con.**

[For information concerning historical counts, see "User Notes." A place or place part is designated as (U) if it has entirely urban land area, as (R) if it has entirely rural land area, or as (U/R) if it has both urban land area and rural land area. An entity shown as entirely urban (U) may have rural water area, which is not included in the total area shown. An entity with land area rounding to less than 0.01 in square miles (shown as "–") has a small amount of land area in square meters (less than 12,949 square meters). Density computed using land area. For information on nonsampling error and definitions, see text]

State Place and [in Selected States] County Subdivision	2000 urban (U) or rural (R) land area	Population			Housing units			2000 area measurements in square miles		2000 average per square mile	
		2000	1990	1980	2000	1990	1980	Total area	Land area	Population	Housing units
<b>The State—Con.</b>											
Bear Lake borough, Warren County ...	(R)	193	193	249	74	72	84	0.70	0.70	277.1	106.3
Beaver borough, Beaver County .....	(U)	4 775	5 028	5 441	2 297	2 365	2 466	0.93	0.93	5 119.3	2 462.6
Beaver township, Clarion County .....	(R)	1 753	1 840	1 900	793	747	689	33.88	33.70	52.0	23.5
Beaver township, Columbia County ...	(R)	885	928	718	437	411	282	35.79	35.68	24.8	12.2
Beaver township, Crawford County ....	(R)	903	831	827	376	337	331	36.71	36.71	24.6	10.2
Beaver township, Jefferson County ...	(R)	544	551	524	234	232	219	21.55	21.55	25.2	10.9
Beaver township, Snyder County .....	(R)	527	516	470	217	188	171	18.85	18.85	28.0	11.5
Beaverdale-Lloydell CDP, Cambria County .....	(R)	1 230	1 278	1 187	541	537	483	1.35	1.35	912.7	401.4
Beaver Falls city, Beaver County .....	(U)	9 920	10 687	12 525	4 380	4 667	5 000	2.12	2.12	4 681.6	2 067.1
Beaver Meadows borough, Carbon County .....	(U)	968	985	1 078	458	427	462	0.26	0.26	3 746.4	1 772.6
Beaver Springs CDP, Snyder County ..	(R)	634	(X)	(X)	274	(X)	(X)	2.47	2.47	256.4	110.8
Beavertown borough, Snyder County ..	(R)	870	877	853	394	379	326	0.77	0.77	1 132.9	513.0
Beccaria township, Clearfield County ..	(R)	1 835	1 917	2 102	873	811	832	36.31	36.31	50.5	24.0
Bechtelsville borough, Berks County ..	(U)	931	884	832	366	318	287	0.53	0.53	1 741.6	684.7
Bedford borough, Bedford County .....	(U)	3 141	3 137	3 326	1 640	1 579	1 563	1.11	1.11	2 830.8	1 478.0
Bedford township, Bedford County ....	(U/R)	5 417	4 945	4 692	2 403	2 292	2 023	68.62	68.59	79.0	35.0
Urban part .....	(U)	1 409	(X)	(X)	588	(X)	(X)	1.77	1.77	794.7	331.6
Rural part .....	(R)	4 008	(X)	(X)	1 815	(X)	(X)	66.85	66.82	60.0	27.2
Bedminster township, Bucks County ...	(U/R)	4 804	4 602	3 611	1 868	1 733	1 265	31.15	30.16	159.3	61.9
Urban part .....	(U)	709	(X)	(X)	314	(X)	(X)	0.35	0.35	2 053.4	909.4
Rural part .....	(R)	4 095	(X)	(X)	1 554	(X)	(X)	30.80	29.81	137.4	52.1
Beech Creek borough, Clinton County .	(R)	717	716	760	315	298	283	0.55	0.55	1 295.9	569.3
Beech Creek township, Clinton County .....	(R)	1 010	1 007	951	653	519	446	96.25	96.22	10.5	6.8
Belfast township, Fulton County .....	(R)	1 341	1 208	1 151	600	515	426	50.15	50.15	26.7	12.0
Belfast CDP, Northampton County ....	(U)	1 301	1 102	(X)	517	441	(X)	1.10	1.10	1 181.0	469.3
Bell township, Clearfield County .....	(R)	825	924	889	452	440	306	56.94	56.80	14.5	8.0
Bell township, Jefferson County .....	(U/R)	2 029	2 055	2 144	874	848	796	18.76	18.72	108.4	46.7
Urban part .....	(U)	604	(X)	(X)	256	(X)	(X)	1.28	1.28	470.5	199.4
Rural part .....	(R)	1 425	(X)	(X)	618	(X)	(X)	17.48	17.44	81.7	35.4
Bell township, Westmoreland County ..	(R)	2 458	2 353	2 158	982	892	782	22.12	21.38	115.0	45.9
Bell Acres borough, Allegheny County .	(U/R)	1 382	1 436	1 307	540	543	459	5.21	5.21	265.3	103.6
Urban part .....	(U)	362	(X)	(X)	148	(X)	(X)	0.41	0.41	890.8	364.2
Rural part .....	(R)	1 020	(X)	(X)	392	(X)	(X)	4.80	4.80	212.3	81.6
Bellefonte borough, Centre County ....	(U)	6 395	6 358	6 300	2 953	2 772	2 571	1.82	1.82	3 510.1	1 620.8
Belle Vernon borough, Fayette County .	(U)	1 211	1 213	1 489	716	648	720	0.26	0.26	4 647.4	2 747.7
Belleville CDP, Mifflin County .....	(R)	1 386	1 589	1 689	589	596	630	2.08	2.08	667.4	283.6
Bellevue borough, Allegheny County ..	(U)	8 770	9 126	10 128	4 770	4 779	4 965	1.00	1.00	8 768.1	4 769.0
Bellwood borough, Blair County .....	(U)	2 016	1 976	2 114	822	809	796	0.46	0.46	4 361.8	1 778.5
Belmont CDP, Cambria County .....	(U/R)	2 846	3 184	3 442	1 350	1 360	1 251	1.82	1.81	1 574.2	746.7
Urban part .....	(U)	2 833	(X)	(X)	1 346	(X)	(X)	1.73	1.73	1 637.6	778.0
Rural part .....	(R)	13	(X)	(X)	4	(X)	(X)	0.09	0.08	166.9	51.4
Ben Avon borough, Allegheny County .	(U)	1 917	2 096	2 314	825	850	863	0.40	0.40	4 805.1	2 067.9
Ben Avon Heights borough, Allegheny County .....	(U)	392	373	398	144	150	143	0.17	0.17	2 328.8	855.5
Bendersville borough, Adams County ..	(R)	576	560	533	222	221	219	0.41	0.41	1 391.9	536.5
Bendersville Station-Aspers CDP, Adams County .....	(R)	324	(X)	(X)	113	(X)	(X)	0.52	0.50	643.3	224.4
Benezette township, Elk County .....	(R)	227	243	310	867	861	704	107.17	106.79	2.1	8.1
Benner township, Centre County .....	(U/R)	5 217	5 111	3 464	1 386	1 307	968	28.51	28.51	183.0	48.6
Urban part .....	(U)	2 152	(X)	(X)	75	(X)	(X)	0.95	0.95	2 259.9	78.8
Rural part .....	(R)	3 065	(X)	(X)	1 311	(X)	(X)	27.56	27.56	111.2	47.6
Bensalem township, Bucks County ....	(U/R)	58 434	56 788	52 368	23 535	22 713	20 757	20.96	19.97	2 926.7	1 178.8
Urban part .....	(U)	58 434	(X)	(X)	23 535	(X)	(X)	19.95	19.94	2 929.8	1 180.0
Rural part .....	(R)	–	(X)	(X)	–	(X)	(X)	1.01	0.02	–	–
Benson borough, Somerset County ...	(R)	194	277	308	83	108	121	0.31	0.31	623.1	266.6
Bentleyville borough, Washington County .....	(U/R)	2 502	2 673	2 525	1 174	1 269	1 050	3.69	3.69	678.2	318.2
Urban part .....	(U)	1 968	(X)	(X)	945	(X)	(X)	1.86	1.86	1 057.4	507.7
Rural part .....	(R)	534	(X)	(X)	229	(X)	(X)	1.83	1.83	292.1	125.3
Benton borough, Columbia County ....	(R)	955	958	981	436	415	401	0.64	0.64	1 503.6	686.5
Benton township, Columbia County ...	(R)	1 216	1 094	1 109	547	450	426	20.07	20.06	60.6	27.3
Benton township, Lackawanna County .	(R)	1 881	1 837	1 670	1 035	992	981	25.10	24.56	76.6	42.2
Berlin borough, Somerset County .....	(R)	2 192	2 064	1 999	940	838	778	0.91	0.91	2 420.0	1 037.8

**Table 6. Population and Housing Units: 1980 to 2000; and Area Measurements and Density: 2000—Con.**

[For information concerning historical counts, see "User Notes." A place or place part is designated as (U) if it has entirely urban land area, as (R) if it has entirely rural land area, or as (U/R) if it has both urban land area and rural land area. An entity shown as entirely urban (U) may have rural water area, which is not included in the total area shown. An entity with land area rounding to less than 0.01 in square miles (shown as "-") has a small amount of land area in square meters (less than 12,949 square meters). Density computed using land area. For information on nonsampling error and definitions, see text]

State Place and [in Selected States] County Subdivision	2000 urban (U) or rural (R) land area	Population			Housing units			2000 area measurements in square miles		2000 average per square mile	
		2000	1990	1980	2000	1990	1980	Total area	Land area	Population	Housing units
<b>The State—Con.</b>											
Berlin township, Wayne County .....	(U/R)	2 188	1 731	1 676	1 008	879	792	39.46	38.60	56.7	26.1
Urban part .....	(U)	54	(X)	(X)	19	(X)	(X)	0.08	0.08	677.1	238.2
Rural part .....	(R)	2 134	(X)	(X)	989	(X)	(X)	39.39	38.52	55.4	25.7
Bern township, Berks County .....	(U/R)	6 758	5 748	5 097	1 964	1 719	1 530	19.97	19.15	352.8	102.5
Urban part .....	(U)	3 953	(X)	(X)	908	(X)	(X)	4.82	4.82	820.4	188.4
Rural part .....	(R)	2 805	(X)	(X)	1 056	(X)	(X)	15.15	14.34	195.7	73.7
Bernville borough, Berks County .....	(R)	865	789	798	372	340	305	0.41	0.41	2 121.8	912.5
Berrysburg borough, Dauphin County ..	(R)	354	376	447	152	153	156	0.68	0.68	519.5	223.0
Berwick township, Adams County .....	(U/R)	1 818	1 831	1 562	715	688	519	7.72	7.72	235.6	92.7
Urban part .....	(U)	534	(X)	(X)	203	(X)	(X)	0.61	0.61	868.8	330.3
Rural part .....	(R)	1 284	(X)	(X)	512	(X)	(X)	7.10	7.10	180.8	72.1
Berwick borough, Columbia County ...	(U)	10 774	10 976	11 850	4 992	4 890	4 940	3.10	3.10	3 477.0	1 611.0
Bessemer borough, Lawrence County ..	(R)	1 172	1 196	1 293	496	500	488	1.73	1.67	701.1	296.7
Bethany borough, Wayne County .....	(U/R)	292	238	282	128	117	132	0.51	0.51	567.2	248.6
Urban part .....	(U)	225	(X)	(X)	108	(X)	(X)	0.31	0.31	718.4	344.8
Rural part .....	(R)	67	(X)	(X)	20	(X)	(X)	0.20	0.20	332.3	99.2
Bethel township, Armstrong County ...	(R)	1 290	1 261	1 349	656	616	644	15.85	15.28	84.4	42.9
Bethel township, Berks County .....	(R)	4 166	3 676	3 312	1 551	1 373	1 093	42.23	42.21	98.7	36.7
Bethel township, Delaware County ....	(U/R)	6 421	3 330	2 438	2 017	1 148	753	5.67	5.67	1 132.3	355.7
Urban part .....	(U)	6 421	(X)	(X)	2 017	(X)	(X)	5.67	5.67	1 132.8	355.8
Rural part .....	(R)	-	(X)	(X)	-	(X)	(X)	-	-	-	-
Bethel township, Fulton County .....	(R)	1 420	1 317	1 292	644	585	513	37.08	37.08	38.3	17.4
Bethel township, Lebanon County .....	(R)	4 526	4 343	4 042	1 710	1 575	1 423	34.75	34.72	130.3	49.2
Bethel Park borough, Allegheny County .....	(U)	33 556	33 823	34 755	13 871	12 997	11 994	11.69	11.69	2 869.8	1 186.3
Bethlehem city .....	(U/R)	71 329	71 427	70 419	29 631	28 485	27 395	19.35	19.26	3 704.4	1 538.8
Urban part .....	(U)	71 142	(X)	(X)	29 559	(X)	(X)	15.64	15.64	4 549.8	1 890.4
Rural part .....	(R)	187	(X)	(X)	72	(X)	(X)	3.71	3.62	51.7	19.9
Lehigh County .....	(U)	19 029	18 866	19 865	8 542	8 252	8 079	4.39	4.39	4 339.2	1 947.9
Northampton County .....	(U/R)	52 300	52 561	50 554	21 089	20 233	19 316	14.96	14.87	3 517.1	1 418.2
Urban part .....	(U)	52 113	(X)	(X)	21 017	(X)	(X)	11.25	11.25	4 631.9	1 868.0
Rural part .....	(R)	187	(X)	(X)	72	(X)	(X)	3.71	3.62	51.7	19.9
Bethlehem township, Northampton County .....	(U/R)	21 171	16 425	12 094	7 831	5 925	4 143	14.67	14.58	1 451.7	537.0
Urban part .....	(U)	20 958	(X)	(X)	7 740	(X)	(X)	11.27	11.26	1 861.2	687.4
Rural part .....	(R)	213	(X)	(X)	91	(X)	(X)	3.40	3.32	64.1	27.4
Beurys Lake CDP, Schuylkill County ..	(R)	133	(X)	(X)	128	(X)	(X)	0.40	0.39	342.7	329.8
Big Beaver borough, Beaver County ...	(U/R)	2 186	2 298	2 815	905	889	961	18.00	17.82	122.7	50.8
Urban part .....	(U)	401	(X)	(X)	158	(X)	(X)	1.53	1.52	263.5	103.8
Rural part .....	(R)	1 785	(X)	(X)	747	(X)	(X)	16.47	16.30	109.5	45.8
Bigler township, Clearfield County .....	(U/R)	1 368	1 391	1 604	647	653	665	24.79	24.79	55.2	26.1
Urban part .....	(U)	37	(X)	(X)	18	(X)	(X)	0.03	0.03	1 240.0	603.2
Rural part .....	(R)	1 331	(X)	(X)	629	(X)	(X)	24.76	24.76	53.7	25.4
Biglerville borough, Adams County ....	(R)	1 101	993	991	460	420	432	0.64	0.64	1 725.3	720.8
Big Run borough, Jefferson County ...	(R)	686	699	822	307	326	339	0.71	0.71	965.9	432.3
Bingham township, Potter County .....	(R)	687	557	602	308	300	256	35.90	35.84	19.2	8.6
Birdsboro borough, Berks County .....	(U/R)	5 064	4 222	3 481	1 927	1 634	1 330	1.43	1.39	3 646.2	1 387.5
Urban part .....	(U)	5 064	(X)	(X)	1 927	(X)	(X)	1.39	1.39	3 647.1	1 387.8
Rural part .....	(R)	-	(X)	(X)	-	(X)	(X)	0.04	-	-	-
Birmingham township, Chester County .....	(U/R)	4 221	2 636	1 584	1 413	866	492	6.48	6.40	659.3	220.7
Urban part .....	(U)	3 501	(X)	(X)	1 179	(X)	(X)	3.47	3.46	1 010.4	340.3
Rural part .....	(R)	720	(X)	(X)	234	(X)	(X)	3.01	2.94	245.1	79.7
Birmingham borough, Huntingdon County .....	(U/R)	91	109	121	44	54	53	0.06	0.06	1 454.2	703.1
Urban part .....	(U)	91	(X)	(X)	44	(X)	(X)	0.05	0.05	1 736.3	839.5
Rural part .....	(R)	-	(X)	(X)	-	(X)	(X)	0.01	0.01	-	-
Black township, Somerset County .....	(R)	980	942	1 054	400	403	362	42.54	42.53	23.0	9.4
Black Creek township, Luzerne County .....	(R)	2 132	1 937	1 927	965	786	720	24.56	24.45	87.2	39.5
Blacklick township, Cambria County ...	(U/R)	2 200	2 206	2 364	897	805	766	31.17	31.12	70.7	28.8
Urban part .....	(U)	259	(X)	(X)	115	(X)	(X)	0.13	0.13	2 057.6	913.6
Rural part .....	(R)	1 941	(X)	(X)	782	(X)	(X)	31.05	30.99	62.6	25.2
Black Lick CDP, Indiana County .....	(U/R)	1 438	1 100	1 313	597	436	430	2.58	2.56	562.4	233.5
Urban part .....	(U)	1 060	(X)	(X)	448	(X)	(X)	1.11	1.11	953.7	403.1
Rural part .....	(R)	378	(X)	(X)	149	(X)	(X)	1.46	1.45	261.5	103.1
Black Lick township, Indiana County ...	(R)	1 317	1 225	1 164	540	460	398	27.94	27.44	48.0	19.7
Blain borough, Perry County .....	(R)	252	266	274	102	107	113	0.35	0.35	714.1	289.1
Blaine township, Washington County ..	(R)	597	682	734	223	256	239	11.85	11.85	50.4	18.8
Blair township, Blair County .....	(U/R)	4 587	3 994	3 937	1 846	1 577	1 402	13.70	13.60	337.3	135.7
Urban part .....	(U)	2 703	(X)	(X)	1 094	(X)	(X)	2.61	2.61	1 037.6	420.0
Rural part .....	(R)	1 884	(X)	(X)	752	(X)	(X)	11.09	10.99	171.4	68.4
Blairsville borough, Indiana County ...	(U)	3 607	3 595	4 166	1 830	1 780	1 765	1.39	1.39	2 591.3	1 314.7

**Table 6. Population and Housing Units: 1980 to 2000; and Area Measurements and Density: 2000—Con.**

[For information concerning historical counts, see "User Notes." A place or place part is designated as (U) if it has entirely urban land area, as (R) if it has entirely rural land area, or as (U/R) if it has both urban land area and rural land area. An entity shown as entirely urban (U) may have rural water area, which is not included in the total area shown. An entity with land area rounding to less than 0.01 in square miles (shown as "-") has a small amount of land area in square meters (less than 12,949 square meters). Density computed using land area. For information on nonsampling error and definitions, see text]

State Place and [in Selected States] County Subdivision	2000 urban (U) or rural (R) land area	Population			Housing units			2000 area measurements in square miles		2000 average per square mile	
		2000	1990	1980	2000	1990	1980	Total area	Land area	Population	Housing units
<b>The State—Con.</b>											
Blakely borough, Lackawanna County .	(U/R)	7 027	7 222	7 438	3 010	2 928	2 748	3.86	3.86	1 818.3	778.8
Urban part .....	(U)	6 983	(X)	(X)	2 995	(X)	(X)	2.37	2.37	2 952.2	1 266.2
Rural part .....	(R)	44	(X)	(X)	15	(X)	(X)	1.50	1.50	29.3	10.0
Blanchard CDP, Centre County .....	(R)	621	(X)	(X)	255	(X)	(X)	1.20	1.20	517.7	212.6
Blawnox borough, Allegheny County ..	(U/R)	1 550	1 626	1 653	931	913	737	0.43	0.32	4 771.6	2 866.0
Urban part .....	(U)	1 550	(X)	(X)	931	(X)	(X)	0.31	0.31	4 971.8	2 986.3
Rural part .....	(R)	-	(X)	(X)	-	(X)	(X)	0.12	0.01	-	-
Bloom township, Clearfield County ....	(R)	412	454	500	220	191	193	18.91	18.89	21.8	11.6
Bloomfield township, Bedford County ..	(R)	973	766	631	356	296	223	19.45	19.45	50.0	18.3
Bloomfield township, Crawford County .	(R)	2 051	1 839	1 714	1 467	1 329	1 404	38.30	37.99	54.0	38.6
Bloomfield borough, Perry County .....	(R)	1 077	1 092	1 109	425	425	402	0.54	0.54	1 983.1	782.6
Blooming Grove township, Pike County .....	(R)	3 621	2 022	1 176	3 273	3 104	2 037	77.11	75.28	48.1	43.5
Blooming Valley borough, Crawford County .....	(R)	378	391	374	156	149	133	1.96	1.94	194.5	80.3
Bloomsburg town, Columbia County ...	(U)	12 375	12 439	11 717	4 399	4 192	3 896	4.39	4.39	2 818.1	1 001.8
Bloss township, Tioga County .....	(R)	354	388	354	195	183	134	23.23	23.13	15.3	8.4
Blossburg borough, Tioga County .....	(R)	1 480	1 571	1 757	694	686	673	4.75	4.75	311.8	146.2
Blue Bell CDP, Montgomery County ...	(U)	6 395	6 091	(X)	2 503	2 371	(X)	5.41	5.41	1 183.0	463.0
Blythe township, Schuylkill County ....	(U/R)	905	1 023	1 228	421	440	462	27.73	27.54	32.9	15.3
Urban part .....	(U)	369	(X)	(X)	180	(X)	(X)	0.12	0.12	3 122.6	1 523.2
Rural part .....	(R)	536	(X)	(X)	241	(X)	(X)	27.62	27.42	19.5	8.8
Boalsburg CDP, Centre County .....	(U/R)	3 578	2 206	2 295	1 382	853	858	6.17	6.17	580.1	224.1
Urban part .....	(U)	2 488	(X)	(X)	980	(X)	(X)	1.40	1.40	1 775.2	699.2
Rural part .....	(R)	1 090	(X)	(X)	402	(X)	(X)	4.77	4.77	228.7	84.3
Boggs township, Armstrong County ...	(R)	979	981	953	486	461	400	24.38	24.10	40.6	20.2
Boggs township, Centre County .....	(U/R)	2 834	2 686	2 246	1 162	998	807	55.34	55.20	51.3	21.1
Urban part .....	(U)	515	(X)	(X)	208	(X)	(X)	0.61	0.61	844.7	341.2
Rural part .....	(R)	2 319	(X)	(X)	954	(X)	(X)	54.73	54.59	42.5	17.5
Boggs township, Clearfield County ....	(R)	1 837	1 907	1 924	791	730	680	36.36	36.27	50.7	21.8
Boiling Springs CDP, Cumberland County .....	(U/R)	2 769	1 978	2 323	1 070	720	794	2.51	2.50	1 108.0	428.2
Urban part .....	(U)	2 410	(X)	(X)	928	(X)	(X)	1.03	1.02	2 356.8	907.5
Rural part .....	(R)	359	(X)	(X)	142	(X)	(X)	1.48	1.48	243.2	96.2
Bolivar borough, Westmoreland County .....	(R)	501	544	706	220	229	248	0.19	0.18	2 749.9	1 207.6
Bonneauville borough, Adams County .	(U)	1 378	1 282	920	514	447	320	0.99	0.99	1 387.8	517.6
Boothwyn CDP, Delaware County .....	(U)	5 206	5 069	(X)	2 126	2 099	(X)	1.23	1.23	4 236.1	1 729.9
Boswell borough, Somerset County ...	(R)	1 364	1 485	1 480	681	670	623	0.74	0.74	1 852.2	924.7
Bowmanstown borough, Carbon County .....	(U/R)	895	888	1 078	417	371	432	0.81	0.77	1 156.2	538.7
Urban part .....	(U)	895	(X)	(X)	417	(X)	(X)	0.77	0.77	1 166.0	543.2
Rural part .....	(R)	-	(X)	(X)	-	(X)	(X)	0.04	0.01	-	-
Boyetown borough, Berks County ....	(U)	3 940	3 759	3 979	1 885	1 713	1 728	0.80	0.80	4 941.7	2 364.2
Brackenridge borough, Allegheny County .....	(U)	3 543	3 784	4 297	1 700	1 756	1 820	0.51	0.51	6 924.2	3 322.4
Braddock borough, Allegheny County .	(U)	2 912	4 682	5 634	1 624	2 641	2 816	0.56	0.56	5 159.9	2 877.6
Braddock Hills borough, Allegheny County .....	(U)	1 998	2 026	2 556	1 077	1 071	1 138	0.97	0.97	2 060.4	1 110.6
Bradford township, Clearfield County ..	(U/R)	3 314	2 504	3 374	1 296	945	1 134	38.77	38.27	86.6	33.9
Urban part .....	(U)	507	(X)	(X)	209	(X)	(X)	0.73	0.73	690.2	284.5
Rural part .....	(R)	2 807	(X)	(X)	1 087	(X)	(X)	38.03	37.53	74.8	29.0
Bradford city, McKean County .....	(U)	9 175	9 625	11 211	4 371	4 477	4 875	3.45	3.45	2 659.7	1 267.1
Bradford township, McKean County ...	(U/R)	4 816	5 065	5 294	1 851	1 852	1 782	55.81	55.56	86.7	33.3
Urban part .....	(U)	1 912	(X)	(X)	643	(X)	(X)	1.10	1.10	1 735.1	583.5
Rural part .....	(R)	2 904	(X)	(X)	1 208	(X)	(X)	54.71	54.46	53.3	22.2
Bradfordwoods borough, Allegheny County .....	(U)	1 149	1 329	1 264	478	476	419	0.90	0.90	1 283.2	533.8
Brady township, Butler County .....	(R)	1 452	834	684	600	390	314	17.18	16.88	86.0	35.6
Brady township, Clarion County .....	(R)	62	78	94	29	38	47	2.19	1.66	37.4	17.5
Brady township, Clearfield County ....	(U/R)	2 010	2 023	1 998	825	764	746	37.46	37.44	53.7	22.0
Urban part .....	(U)	126	(X)	(X)	53	(X)	(X)	0.14	0.14	929.1	390.8
Rural part .....	(R)	1 884	(X)	(X)	772	(X)	(X)	37.32	37.30	50.5	20.7
Brady township, Huntingdon County ...	(R)	1 035	1 053	967	440	399	337	31.58	31.43	32.9	14.0
Brady township, Lycoming County ....	(U/R)	494	822	804	186	179	179	8.63	8.63	57.2	21.6
Urban part .....	(U)	2	(X)	(X)	1	(X)	(X)	0.02	0.02	93.8	46.9
Rural part .....	(R)	492	(X)	(X)	185	(X)	(X)	8.61	8.61	57.1	21.5
Bradys Bend township, Armstrong County .....	(R)	939	963	1 124	582	592	626	12.70	12.70	73.9	45.8
Braintrim township, Wyoming County ..	(R)	508	465	396	274	249	179	6.33	6.00	84.7	45.7

**Table 6. Population and Housing Units: 1980 to 2000; and Area Measurements and Density: 2000—Con.**

[For information concerning historical counts, see "User Notes." A place or place part is designated as (U) if it has entirely urban land area, as (R) if it has entirely rural land area, or as (U/R) if it has both urban land area and rural land area. An entity shown as entirely urban (U) may have rural water area, which is not included in the total area shown. An entity with land area rounding to less than 0.01 in square miles (shown as "-") has a small amount of land area in square meters (less than 12,949 square meters). Density computed using land area. For information on nonsampling error and definitions, see text]

State Place and [in Selected States] County Subdivision	2000 urban (U) or rural (R) land area	Population			Housing units			2000 area measurements in square miles		2000 average per square mile	
		2000	1990	1980	2000	1990	1980	Total area	Land area	Population	Housing units
<b>The State—Con.</b>											
Branch township, Schuylkill County ...	(U/R)	1 871	2 051	1 906	789	812	684	11.75	11.68	160.2	67.6
Urban part .....	(U)	1 045	(X)	(X)	467	(X)	(X)	0.81	0.81	1 295.5	579.0
Rural part .....	(R)	826	(X)	(X)	322	(X)	(X)	10.95	10.87	76.0	29.6
Branchdale CDP, Schuylkill County ...	(R)	436	(X)	(X)	204	(X)	(X)	0.85	0.85	513.7	240.4
Brandonville CDP, Schuylkill County ..	(R)	217	(X)	(X)	99	(X)	(X)	1.41	1.41	153.4	70.0
Bratton township, Mifflin County .....	(R)	1 259	1 427	1 426	605	680	590	33.33	32.81	38.4	18.4
Brecknock township, Berks County .....	(U/R)	4 459	3 770	2 641	1 611	1 332	919	17.84	17.84	250.0	90.3
Urban part .....	(U)	1 001	(X)	(X)	353	(X)	(X)	2.16	2.16	462.6	163.1
Rural part .....	(R)	3 458	(X)	(X)	1 258	(X)	(X)	15.67	15.67	220.6	80.3
Brecknock township, Lancaster County .....	(U/R)	6 699	5 197	4 088	2 161	1 662	1 215	24.93	24.92	268.8	86.7
Urban part .....	(U)	809	(X)	(X)	264	(X)	(X)	0.56	0.56	1 449.2	472.9
Rural part .....	(R)	5 890	(X)	(X)	1 897	(X)	(X)	24.37	24.36	241.8	77.9
Brentwood borough, Allegheny County .....	(U)	10 466	10 823	11 859	4 895	4 775	4 843	1.45	1.45	7 237.2	3 384.9
Bressler-Enhaut-Oberlin CDP, Dauphin County .....	(U)	2 809	2 660	(X)	1 206	1 084	(X)	0.58	0.58	4 802.6	2 061.9
Briar Creek borough, Columbia County .....	(U/R)	651	616	637	280	252	276	1.59	1.59	408.2	175.6
Urban part .....	(U)	465	(X)	(X)	191	(X)	(X)	0.85	0.85	545.5	224.1
Rural part .....	(R)	186	(X)	(X)	89	(X)	(X)	0.74	0.74	250.5	119.9
Briar Creek township, Columbia County .....	(U/R)	3 061	3 010	3 088	1 351	1 182	1 229	21.19	21.08	145.2	64.1
Urban part .....	(U)	1 008	(X)	(X)	428	(X)	(X)	1.14	1.14	886.7	376.5
Rural part .....	(R)	2 053	(X)	(X)	923	(X)	(X)	20.05	19.94	103.0	46.3
Brickerville CDP, Lancaster County ...	(U/R)	1 287	1 268	(X)	438	410	(X)	2.22	2.22	580.0	197.4
Urban part .....	(U)	1 105	(X)	(X)	364	(X)	(X)	1.26	1.26	877.6	289.1
Rural part .....	(R)	182	(X)	(X)	74	(X)	(X)	0.96	0.96	189.6	77.1
Bridgeport borough, Montgomery County .....	(U/R)	4 371	4 287	4 843	2 088	1 894	2 022	0.75	0.65	6 679.9	3 190.9
Urban part .....	(U)	4 371	(X)	(X)	2 088	(X)	(X)	0.65	0.65	6 711.7	3 206.1
Rural part .....	(R)	-	(X)	(X)	-	(X)	(X)	0.10	-	-	-
Bridgeton township, Bucks County .....	(R)	1 408	1 378	1 242	612	573	516	6.71	6.47	217.5	94.6
Bridgeville borough, Allegheny County .	(U)	5 341	5 445	6 154	2 656	2 617	2 605	1.08	1.08	4 938.5	2 455.9
Bridgewater borough, Beaver County ..	(U)	739	751	879	361	351	369	0.69	0.69	1 068.5	522.0
Bridgewater township, Susquehanna County .....	(R)	2 668	2 368	2 284	1 245	1 063	894	40.98	40.52	65.8	30.7
Brighton township, Beaver County .....	(U/R)	8 024	7 489	7 858	2 875	2 544	2 339	19.05	19.01	422.1	151.2
Urban part .....	(U)	5 604	(X)	(X)	1 943	(X)	(X)	7.58	7.58	738.9	256.2
Rural part .....	(R)	2 420	(X)	(X)	932	(X)	(X)	11.46	11.43	211.8	81.6
Brisbin borough, Clearfield County .....	(U/R)	413	369	387	181	152	156	0.63	0.63	655.2	287.1
Urban part .....	(U)	305	(X)	(X)	135	(X)	(X)	0.23	0.23	1 309.6	579.7
Rural part .....	(R)	108	(X)	(X)	46	(X)	(X)	0.40	0.40	271.7	115.7
Bristol borough, Bucks County .....	(U)	9 923	10 405	10 867	4 207	4 137	4 300	1.65	1.65	6 016.5	2 550.8
Bristol township, Bucks County .....	(U)	55 521	57 129	58 733	20 486	20 073	18 994	16.35	16.14	3 439.4	1 269.1
Brittany Farms-Highlands CDP, Bucks County .....	(U)	3 268	2 747	(X)	1 441	1 146	(X)	1.20	1.20	2 729.6	1 203.6
Broad Top township, Bedford County ..	(R)	1 827	1 918	1 837	888	867	783	48.47	48.18	37.9	18.4
Broad Top City borough, Huntingdon County .....	(R)	384	331	340	178	150	135	0.64	0.64	600.8	278.5
Brockway borough, Jefferson County ..	(R)	2 182	2 207	2 376	994	999	953	1.16	1.16	1 879.5	856.2
Brodheadsville CDP, Monroe County ..	(U/R)	1 637	1 389	(X)	667	578	(X)	4.32	4.28	382.8	156.0
Urban part .....	(U)	999	(X)	(X)	373	(X)	(X)	1.55	1.55	645.0	240.8
Rural part .....	(R)	638	(X)	(X)	294	(X)	(X)	2.77	2.73	233.9	107.8
Brokenstraw township, Warren County .....	(U/R)	2 068	1 962	1 978	953	887	819	38.78	38.62	53.5	24.7
Urban part .....	(U)	814	(X)	(X)	265	(X)	(X)	0.63	0.63	1 292.4	420.8
Rural part .....	(R)	1 254	(X)	(X)	688	(X)	(X)	38.15	37.99	33.0	18.1
Brookfield township, Tioga County .....	(R)	443	432	480	247	229	218	31.77	31.77	13.9	7.8
Brookhaven borough, Delaware County .....	(U)	7 985	8 570	7 912	3 595	3 596	2 983	1.70	1.70	4 705.3	2 118.4
Brooklyn township, Susquehanna County .....	(R)	889	873	748	403	369	351	24.43	24.24	36.7	16.6
Brookville borough, Jefferson County ..	(U)	4 230	4 184	4 568	1 976	1 910	1 893	3.22	3.22	1 312.6	613.2
Broomall CDP, Delaware County .....	(U)	11 046	10 930	(X)	4 339	4 280	(X)	2.90	2.90	3 807.1	1 495.5
Brothersvalley township, Somerset County .....	(R)	4 184	2 395	2 373	917	875	816	62.71	62.69	66.7	14.6
Brown township, Lycoming County .....	(R)	111	102	84	353	334	353	73.66	73.26	1.5	4.8
Brown township, Mifflin County .....	(U/R)	3 852	3 320	3 003	1 523	1 326	1 126	33.16	33.16	116.2	45.9
Urban part .....	(U)	1 794	(X)	(X)	778	(X)	(X)	1.07	1.07	1 678.9	728.1
Rural part .....	(R)	2 058	(X)	(X)	745	(X)	(X)	32.09	32.09	64.1	23.2
Brownstown borough, Cambria County .....	(U)	883	937	1 077	372	393	385	0.25	0.25	3 467.6	1 460.9
Brownsville borough, Fayette County ..	(U)	2 804	3 164	4 043	1 550	1 541	1 807	1.00	1.00	2 796.6	1 545.9

**Table 6. Population and Housing Units: 1980 to 2000; and Area Measurements and Density: 2000—Con.**

[For information concerning historical counts, see "User Notes." A place or place part is designated as (U) if it has entirely urban land area, as (R) if it has entirely rural land area, or as (U/R) if it has both urban land area and rural land area. An entity shown as entirely urban (U) may have rural water area, which is not included in the total area shown. An entity with land area rounding to less than 0.01 in square miles (shown as "-") has a small amount of land area in square meters (less than 12,949 square meters). Density computed using land area. For information on nonsampling error and definitions, see text]

State Place and [in Selected States] County Subdivision	2000 urban (U) or rural (R) land area	Population			Housing units			2000 area measurements in square miles		2000 average per square mile	
		2000	1990	1980	2000	1990	1980	Total area	Land area	Population	Housing units
<b>The State—Con.</b>											
Brownsville township, Fayette County . . . . .	(U/R)	769	847	936	362	396	405	1.68	1.63	470.7	221.6
Urban part . . . . .	(U)	571	(X)	(X)	269	(X)	(X)	0.82	0.82	699.3	329.4
Rural part . . . . .	(R)	198	(X)	(X)	93	(X)	(X)	0.86	0.82	242.3	113.8
Bruin borough, Butler County . . . . .	(R)	534	646	722	228	262	269	1.73	1.73	308.8	131.8
Brush Creek township, Fulton County . . . . .	(R)	730	643	548	394	369	279	54.29	54.29	13.4	7.3
Brush Valley township, Indiana County . . . . .	(R)	1 881	1 811	1 815	801	769	723	42.47	41.51	45.3	19.3
Bryn Athyn borough, Montgomery County . . . . .	(U)	1 351	1 081	947	381	336	280	1.91	1.91	706.5	199.3
Bryn Mawr CDP, Montgomery County . . . . .	(U)	4 382	3 271	(X)	1 481	1 498	(X)	0.62	0.62	7 033.7	2 377.2
Buck township, Luzerne County . . . . .	(R)	396	371	397	252	248	222	16.98	16.93	23.4	14.9
Buckhorn CDP, Columbia County . . . . .	(R)	176	(X)	(X)	63	(X)	(X)	0.61	0.61	288.8	103.4
Buckingham township, Bucks County . . . . .	(U/R)	16 442	9 364	8 839	5 861	3 283	2 849	33.11	33.08	497.0	177.2
Urban part . . . . .	(U)	13 432	(X)	(X)	4 753	(X)	(X)	13.95	13.95	962.7	340.6
Rural part . . . . .	(R)	3 010	(X)	(X)	1 108	(X)	(X)	19.15	19.13	157.4	57.9
Buckingham township, Wayne County . . . . .	(R)	656	648	667	526	464	393	45.43	44.26	14.8	11.9
Buck Run CDP, Schuylkill County . . . . .	(U)	203	(X)	(X)	78	(X)	(X)	0.60	0.60	337.1	129.5
Buffalo township, Butler County . . . . .	(U/R)	6 827	6 317	6 371	2 612	2 321	2 168	24.21	24.15	282.7	108.2
Urban part . . . . .	(U)	2 128	(X)	(X)	792	(X)	(X)	3.05	3.05	697.3	259.5
Rural part . . . . .	(R)	4 699	(X)	(X)	1 820	(X)	(X)	21.16	21.10	222.7	86.3
Buffalo township, Perry County . . . . .	(R)	1 128	1 080	902	472	425	355	20.24	20.22	55.8	23.3
Buffalo township, Union County . . . . .	(U/R)	3 207	2 877	2 562	1 215	1 011	893	30.61	30.61	104.8	39.7
Urban part . . . . .	(U)	307	(X)	(X)	157	(X)	(X)	0.50	0.50	617.8	316.0
Rural part . . . . .	(R)	2 900	(X)	(X)	1 058	(X)	(X)	30.11	30.11	96.3	35.1
Buffalo township, Washington County . . . . .	(U/R)	2 100	2 148	2 022	803	782	650	20.35	20.34	103.2	39.5
Urban part . . . . .	(U)	—	(X)	(X)	—	(X)	(X)	0.02	0.02	—	—
Rural part . . . . .	(R)	2 100	(X)	(X)	803	(X)	(X)	20.33	20.32	103.3	39.5
Buffington township, Indiana County . . . . .	(R)	1 275	1 217	1 261	517	466	435	30.66	30.48	41.8	17.0
Bullskin township, Fayette County . . . . .	(U/R)	7 782	7 323	7 008	3 206	2 809	2 530	43.50	43.39	179.4	73.9
Urban part . . . . .	(U)	1 581	(X)	(X)	663	(X)	(X)	2.10	2.10	751.6	315.2
Rural part . . . . .	(R)	6 201	(X)	(X)	2 543	(X)	(X)	41.39	41.29	150.2	61.6
Burgettstown borough, Washington County . . . . .	(R)	1 576	1 634	1 867	703	739	725	0.62	0.62	2 531.8	1 129.3
Burlington borough, Bradford County . . . . .	(R)	182	172	162	64	73	64	0.60	0.60	302.8	106.5
Burlington township, Bradford County . . . . .	(R)	799	705	765	385	343	321	25.16	25.09	31.8	15.3
Burnham borough, Mifflin County . . . . .	(U)	2 144	2 197	2 457	983	955	973	1.07	1.07	2 012.4	922.7
Burnside township, Centre County . . . . .	(R)	410	390	471	325	243	280	86.13	85.23	4.8	3.8
Burnside borough, Clearfield County . . . . .	(R)	283	350	347	115	122	138	1.68	1.68	168.8	68.6
Burnside township, Clearfield County . . . . .	(R)	1 128	1 137	1 246	530	476	449	44.27	44.27	25.5	12.0
Burrell township, Armstrong County . . . . .	(R)	749	728	766	346	286	291	21.87	21.32	35.1	16.2
Burrell township, Indiana County . . . . .	(U/R)	3 746	3 669	4 152	1 632	1 501	1 452	24.47	23.72	157.9	68.8
Urban part . . . . .	(U)	2 043	(X)	(X)	898	(X)	(X)	2.35	2.35	869.6	382.3
Rural part . . . . .	(R)	1 703	(X)	(X)	734	(X)	(X)	22.12	21.37	79.7	34.3
Bushkill township, Northampton County . . . . .	(U/R)	6 982	5 512	4 469	2 406	1 883	1 512	25.34	25.28	276.1	95.2
Urban part . . . . .	(U)	5 058	(X)	(X)	1 709	(X)	(X)	12.25	12.23	413.4	139.7
Rural part . . . . .	(R)	1 924	(X)	(X)	697	(X)	(X)	13.08	13.05	147.4	53.4
Butler township, Adams County . . . . .	(U/R)	2 678	2 514	2 166	1 024	918	755	24.01	24.01	111.5	42.6
Urban part . . . . .	(U)	286	(X)	(X)	101	(X)	(X)	0.06	0.06	4 616.8	1 630.4
Rural part . . . . .	(R)	2 392	(X)	(X)	923	(X)	(X)	23.95	23.95	99.9	38.5
Butler city, Butler County . . . . .	(U)	15 121	15 714	17 026	7 402	7 414	7 490	2.69	2.69	5 611.3	2 746.8
Butler township, Butler County . . . . .	(U/R)	17 185	17 625	18 651	7 500	7 051	6 671	21.62	21.50	799.2	348.8
Urban part . . . . .	(U)	15 650	(X)	(X)	6 900	(X)	(X)	13.17	13.17	1 188.7	524.1
Rural part . . . . .	(R)	1 535	(X)	(X)	600	(X)	(X)	8.46	8.34	184.1	72.0
Butler township, Luzerne County . . . . .	(U/R)	7 166	6 023	5 537	2 747	2 146	1 868	33.58	33.29	215.2	82.5
Urban part . . . . .	(U)	4 600	(X)	(X)	1 662	(X)	(X)	8.72	8.71	528.2	190.9
Rural part . . . . .	(R)	2 566	(X)	(X)	1 085	(X)	(X)	24.86	24.58	104.4	44.1
Butler township, Schuylkill County . . . . .	(U/R)	3 588	4 099	4 240	1 540	1 639	1 550	26.14	26.10	137.4	59.0
Urban part . . . . .	(U)	787	(X)	(X)	346	(X)	(X)	0.57	0.57	1 383.5	608.3
Rural part . . . . .	(R)	2 801	(X)	(X)	1 194	(X)	(X)	25.57	25.54	109.7	46.8
Cadogan township, Armstrong County . . . . .	(U/R)	390	427	459	181	180	190	1.10	0.94	415.1	192.6
Urban part . . . . .	(U)	260	(X)	(X)	125	(X)	(X)	0.13	0.13	1 981.8	952.8
Rural part . . . . .	(R)	130	(X)	(X)	56	(X)	(X)	0.96	0.81	160.8	69.3
Caernarvon township, Berks County . . . . .	(R)	2 312	1 933	1 710	925	766	600	8.89	8.88	260.3	104.1
Caernarvon township, Lancaster County . . . . .	(R)	4 278	3 946	3 392	1 303	1 155	988	22.98	22.98	186.2	56.7
California borough, Washington County . . . . .	(U/R)	5 274	5 748	5 703	2 092	2 038	1 913	11.23	11.03	478.2	189.7
Urban part . . . . .	(U)	4 404	(X)	(X)	1 745	(X)	(X)	2.93	2.93	1 503.0	595.5
Rural part . . . . .	(R)	870	(X)	(X)	347	(X)	(X)	8.30	8.10	107.4	42.8
Callensburg borough, Clarion County . . . . .	(R)	224	205	248	100	91	101	0.15	0.15	1 489.9	665.1
Callery borough, Butler County . . . . .	(R)	444	420	415	164	150	133	0.53	0.53	838.1	309.6

**Table 6. Population and Housing Units: 1980 to 2000; and Area Measurements and Density: 2000—Con.**

[For information concerning historical counts, see "User Notes." A place or place part is designated as (U) if it has entirely urban land area, as (R) if it has entirely rural land area, or as (U/R) if it has both urban land area and rural land area. An entity shown as entirely urban (U) may have rural water area, which is not included in the total area shown. An entity with land area rounding to less than 0.01 in square miles (shown as "—") has a small amount of land area in square meters (less than 12,949 square meters). Density computed using land area. For information on nonsampling error and definitions, see text]

State Place and [in Selected States] County Subdivision	2000 urban (U) or rural (R) land area	Population			Housing units			2000 area measurements in square miles		2000 average per square mile	
		2000	1990	1980	2000	1990	1980	Total area	Land area	Population	Housing units
<b>The State—Con.</b>											
Callimont borough, Somerset County ..	(R)	51	55	32	24	24	14	4.46	4.46	11.4	5.4
Cain township, Chester County .....	(U)	11 916	11 997	9 639	4 535	4 268	3 234	8.77	8.76	1 360.6	517.8
Calumet-Norvelt CDP, Westmoreland County .....	(U/R)	1 682	1 790	2 541	709	707	911	1.45	1.45	1 156.4	487.5
Urban part .....	(U)	1 681	(X)	(X)	708	(X)	(X)	1.45	1.45	1 158.0	487.7
Rural part .....	(R)	1	(X)	(X)	1	(X)	(X)	—	—	357.2	357.2
Cambria township, Cambria County ...	(U/R)	6 323	6 357	7 254	2 105	2 050	2 042	49.58	49.26	128.4	42.7
Urban part .....	(U)	2 643	(X)	(X)	626	(X)	(X)	2.59	2.59	1 020.9	241.8
Rural part .....	(R)	3 680	(X)	(X)	1 479	(X)	(X)	47.00	46.67	78.9	31.7
Cambridge township, Crawford County .....	(R)	1 486	1 496	1 389	701	634	590	21.65	21.51	69.1	32.6
Cambridge Springs borough, Crawford County .....	(R)	2 363	1 837	2 102	761	778	769	0.87	0.87	2 724.3	877.4
Campbelltown CDP, Lebanon County .	(U/R)	2 415	1 609	1 250	939	637	484	2.89	2.89	836.2	325.1
Urban part .....	(U)	2 035	(X)	(X)	796	(X)	(X)	1.78	1.78	1 141.3	446.4
Rural part .....	(R)	380	(X)	(X)	143	(X)	(X)	1.10	1.10	343.9	129.4
Camp Hill borough, Cumberland County .....	(U)	7 636	7 831	8 422	3 529	3 589	3 577	2.15	2.15	3 552.0	1 641.5
Canaan township, Wayne County .....	(U/R)	1 916	1 274	928	369	361	268	19.18	18.40	104.1	20.1
Urban part .....	(U)	1 138	(X)	(X)	10	(X)	(X)	0.17	0.17	6 801.6	59.8
Rural part .....	(R)	778	(X)	(X)	359	(X)	(X)	19.01	18.23	42.7	19.7
Canadohta Lake CDP, Crawford County .....	(R)	572	(X)	(X)	882	(X)	(X)	1.48	1.22	466.9	720.0
Canal township, Venango County .....	(R)	1 008	1 067	1 055	432	417	405	24.66	24.54	41.1	17.6
Canoe township, Indiana County .....	(U/R)	1 670	1 915	1 788	690	717	662	27.14	27.14	61.5	25.4
Urban part .....	(U)	477	(X)	(X)	186	(X)	(X)	0.20	0.20	2 333.0	909.7
Rural part .....	(R)	1 193	(X)	(X)	504	(X)	(X)	26.94	26.94	44.3	18.7
Canonsburg borough, Washington County .....	(U)	8 607	9 200	10 459	4 144	4 086	4 228	2.32	2.32	3 703.5	1 783.1
Canton borough, Bradford County ....	(R)	1 807	1 966	1 959	824	837	864	1.14	1.14	1 580.1	720.5
Canton township, Bradford County ....	(R)	2 084	2 099	1 898	858	824	724	37.01	36.88	56.5	23.3
Canton township, Washington County .	(U/R)	8 826	9 256	10 311	3 771	3 626	3 589	14.89	14.89	592.7	253.3
Urban part .....	(U)	7 445	(X)	(X)	3 236	(X)	(X)	6.27	6.27	1 187.1	516.0
Rural part .....	(R)	1 381	(X)	(X)	535	(X)	(X)	8.62	8.62	160.2	62.1
Carbon township, Huntingdon County .	(R)	428	438	458	201	198	185	18.62	18.62	23.0	10.8
Carbondale city, Lackawanna County .	(U)	9 804	10 664	11 255	4 527	4 489	4 495	3.24	3.24	3 027.5	1 398.0
Carbondale township, Lackawanna County .....	(U/R)	1 008	907	1 032	433	348	395	13.93	13.70	73.6	31.6
Urban part .....	(U)	616	(X)	(X)	267	(X)	(X)	0.69	0.69	893.7	387.4
Rural part .....	(R)	392	(X)	(X)	166	(X)	(X)	13.24	13.01	30.1	12.8
Carlisle borough, Cumberland County .	(U)	17 970	18 419	18 314	8 032	7 690	7 286	5.43	5.43	3 308.9	1 479.0
Carmichaels borough, Greene County .	(U)	556	532	630	255	255	281	0.18	0.18	3 021.2	1 385.6
Carnegie borough, Allegheny County ..	(U)	8 389	9 278	10 099	4 249	4 478	4 448	1.65	1.65	5 076.7	2 571.3
Carnot-Moon CDP, Allegheny County .	(U)	10 637	10 187	11 102	4 943	4 256	3 932	5.97	5.97	1 781.9	828.0
Carroll township, Perry County .....	(R)	5 095	4 597	3 173	2 036	1 660	1 146	34.43	34.41	148.1	59.2
Carroll township, Washington County ..	(U/R)	5 677	6 210	6 590	2 344	2 434	2 347	13.78	13.50	420.4	173.6
Urban part .....	(U)	4 539	(X)	(X)	1 868	(X)	(X)	6.52	6.52	696.0	286.4
Rural part .....	(R)	1 138	(X)	(X)	476	(X)	(X)	7.26	6.98	163.0	68.2
Carroll township, York County .....	(U/R)	4 715	3 287	3 097	1 733	1 210	1 052	15.01	15.01	314.2	115.5
Urban part .....	(U)	2 748	(X)	(X)	1 004	(X)	(X)	4.68	4.68	587.4	214.6
Rural part .....	(R)	1 967	(X)	(X)	729	(X)	(X)	10.33	10.33	190.5	70.6
Carrolltown borough, Cambria County .	(U)	1 049	1 286	1 395	440	478	482	0.66	0.66	1 583.8	664.3
Carroll Valley borough, Adams County.	(U/R)	3 291	1 457	817	1 261	642	417	5.46	5.39	610.4	233.9
Urban part .....	(U)	571	(X)	(X)	176	(X)	(X)	0.45	0.45	1 278.7	394.1
Rural part .....	(R)	2 720	(X)	(X)	1 085	(X)	(X)	5.01	4.95	550.0	219.4
Cascade township, Lycoming County ..	(R)	419	382	364	245	237	216	40.90	40.89	10.2	6.0
Cashtown-McKnightstown CDP, Adams County .....	(R)	753	(X)	(X)	300	(X)	(X)	2.38	2.38	315.9	125.9
Cass township, Huntingdon County ...	(R)	1 062	998	892	622	517	388	32.62	32.62	32.6	19.1
Cass township, Schuylkill County .....	(U/R)	2 383	2 088	2 414	848	908	919	14.00	13.96	170.7	60.7
Urban part .....	(U)	859	(X)	(X)	373	(X)	(X)	1.23	1.23	701.1	304.4
Rural part .....	(R)	1 524	(X)	(X)	475	(X)	(X)	12.78	12.74	119.7	37.3
Cassandra borough, Cambria County .	(U/R)	136	192	238	57	74	104	0.08	0.08	1 812.3	759.6
Urban part .....	(U)	134	(X)	(X)	55	(X)	(X)	0.07	0.07	1 921.7	788.8
Rural part .....	(R)	2	(X)	(X)	2	(X)	(X)	0.01	0.01	376.4	376.4
Casselton borough, Somerset County .....	(R)	99	89	114	46	43	38	0.19	0.19	513.3	238.5
Cassville borough, Huntingdon County .....	(R)	152	183	183	69	83	78	0.57	0.57	266.6	121.0
Castanea township, Clinton County ...	(U/R)	1 233	1 188	1 204	531	481	459	5.86	5.57	221.6	95.4
Urban part .....	(U)	741	(X)	(X)	318	(X)	(X)	0.99	0.92	808.5	347.0
Rural part .....	(R)	492	(X)	(X)	213	(X)	(X)	4.87	4.65	105.8	45.8

**Table 6. Population and Housing Units: 1980 to 2000; and Area Measurements and Density: 2000—Con.**

[For information concerning historical counts, see "User Notes." A place or place part is designated as (U) if it has entirely urban land area, as (R) if it has entirely rural land area, or as (U/R) if it has both urban land area and rural land area. An entity shown as entirely urban (U) may have rural water area, which is not included in the total area shown. An entity with land area rounding to less than 0.01 in square miles (shown as "-") has a small amount of land area in square meters (less than 12,949 square meters). Density computed using land area. For information on nonsampling error and definitions, see text]

State Place and [in Selected States] County Subdivision	2000 urban (U) or rural (R) land area	Population			Housing units			2000 area measurements in square miles		2000 average per square mile	
		2000	1990	1980	2000	1990	1980	Total area	Land area	Population	Housing units
<b>The State—Con.</b>											
Castanea CDP, Clinton County .....	(U/R)	1 189	1 123	1 148	512	457	437	1.37	1.34	887.4	382.1
Urban part .....	(U)	719	(X)	(X)	308	(X)	(X)	0.24	0.24	2 963.6	1 269.5
Rural part .....	(R)	470	(X)	(X)	204	(X)	(X)	1.13	1.10	428.3	185.9
Castle Shannon borough, Allegheny County .....	(U)	8 556	9 135	10 164	4 037	4 066	3 972	1.63	1.63	5 259.8	2 481.8
Catasauqua borough, Lehigh County ..	(U)	6 588	6 662	6 711	2 747	2 625	2 548	1.27	1.27	5 205.7	2 170.6
Catawissa borough, Columbia County .	(U)	1 589	1 683	1 568	762	768	641	0.54	0.54	2 964.1	1 421.4
Catawissa township, Columbia County .....	(U/R)	944	1 037	914	402	393	319	12.88	12.46	75.8	32.3
Urban part .....	(U)	97	(X)	(X)	33	(X)	(X)	0.20	0.20	491.8	167.3
Rural part .....	(R)	847	(X)	(X)	369	(X)	(X)	12.68	12.26	69.1	30.1
Catharine township, Blair County .....	(R)	758	738	691	311	306	260	30.96	30.94	24.5	10.1
Cecil township, Washington County ...	(U/R)	9 756	8 948	8 923	4 005	3 228	2 944	26.41	26.34	370.3	152.0
Urban part .....	(U)	6 282	(X)	(X)	2 631	(X)	(X)	4.76	4.76	1 319.1	552.5
Rural part .....	(R)	3 474	(X)	(X)	1 374	(X)	(X)	21.65	21.58	161.0	63.7
Cecil-Bishop CDP, Washington County .....	(U/R)	2 585	2 701	(X)	992	974	(X)	2.54	2.54	1 016.8	390.2
Urban part .....	(U)	2 392	(X)	(X)	910	(X)	(X)	1.66	1.66	1 443.2	549.0
Rural part .....	(R)	193	(X)	(X)	82	(X)	(X)	0.88	0.88	218.1	92.7
Center township, Beaver County .....	(U/R)	11 492	10 742	10 733	4 438	3 997	3 477	15.66	15.40	746.5	288.3
Urban part .....	(U)	11 031	(X)	(X)	4 296	(X)	(X)	12.55	12.55	879.2	342.4
Rural part .....	(R)	461	(X)	(X)	142	(X)	(X)	3.12	2.85	161.8	49.9
Center township, Butler County .....	(U/R)	8 182	6 239	6 224	3 482	2 436	2 227	24.48	24.45	334.7	142.4
Urban part .....	(U)	3 890	(X)	(X)	1 740	(X)	(X)	3.58	3.56	1 091.2	488.1
Rural part .....	(R)	4 292	(X)	(X)	1 742	(X)	(X)	20.90	20.88	205.5	83.4
Center township, Greene County .....	(R)	1 393	1 460	1 354	566	536	490	48.65	48.64	28.6	11.6
Center township, Indiana County .....	(U/R)	4 876	5 257	5 475	2 132	2 080	1 933	40.48	40.38	120.8	52.8
Urban part .....	(U)	1 510	(X)	(X)	700	(X)	(X)	0.97	0.96	1 568.7	727.2
Rural part .....	(R)	3 366	(X)	(X)	1 432	(X)	(X)	39.51	39.41	85.4	36.3
Center township, Snyder County .....	(R)	2 162	1 986	1 651	778	682	567	21.30	21.30	101.5	36.5
Centerport borough, Berks County ....	(R)	327	284	246	138	117	95	0.19	0.19	1 714.4	723.5
Centerville borough, Crawford County .	(R)	247	249	245	109	102	99	1.79	1.79	138.3	61.0
Centerville borough, Washington County .....	(U/R)	3 390	3 842	4 207	1 455	1 638	1 659	13.60	13.25	255.9	109.8
Urban part .....	(U)	614	(X)	(X)	282	(X)	(X)	0.59	0.59	1 037.5	476.5
Rural part .....	(R)	2 776	(X)	(X)	1 173	(X)	(X)	13.01	12.65	219.4	92.7
Central City borough, Somerset County .....	(R)	1 258	1 246	1 496	595	587	594	0.54	0.54	2 325.6	1 099.9
Centralia borough, Columbia County ..	(R)	21	63	1 017	16	36	447	0.24	0.24	87.5	66.7
Centre township, Berks County .....	(U/R)	3 631	3 154	2 329	1 399	1 137	832	21.57	21.41	169.6	65.3
Urban part .....	(U)	516	(X)	(X)	218	(X)	(X)	0.42	0.38	1 353.1	571.7
Rural part .....	(R)	3 115	(X)	(X)	1 181	(X)	(X)	21.16	21.03	148.1	56.1
Centre township, Perry County .....	(R)	2 209	1 974	1 663	897	730	609	30.24	30.17	73.2	29.7
Centre Hall borough, Centre County ...	(R)	1 079	1 203	1 233	514	497	471	0.62	0.62	1 752.2	834.7
Ceres township, McKean County .....	(R)	1 003	981	1 164	475	442	447	40.70	40.70	24.6	11.7
Chadds Ford township, Delaware County .....	(U/R)	3 170	3 118	2 057	1 338	1 288	798	8.78	8.70	364.2	153.7
Urban part .....	(U)	1 343	(X)	(X)	655	(X)	(X)	0.94	0.94	1 433.1	698.9
Rural part .....	(R)	1 827	(X)	(X)	683	(X)	(X)	7.84	7.77	235.3	88.0
Chalfant borough, Allegheny County ..	(U)	870	959	1 119	449	450	466	0.16	0.16	5 498.6	2 837.8
Chalfont borough, Bucks County .....	(U)	3 900	3 069	2 802	1 404	1 144	903	1.65	1.65	2 365.8	851.7
Chambersburg borough, Franklin County .....	(U)	17 862	16 647	16 174	8 305	7 618	6 939	6.87	6.87	2 601.3	1 209.5
Chanceford township, York County ....	(R)	5 973	5 026	4 584	2 257	1 806	1 565	48.54	48.54	123.1	46.5
Chapman township, Clinton County ...	(R)	993	978	1 240	774	759	688	99.90	99.13	10.0	7.8
Chapman borough, Northampton County .....	(U/R)	234	254	255	91	92	91	0.39	0.38	620.1	241.1
Urban part .....	(U)	163	(X)	(X)	60	(X)	(X)	0.13	0.13	1 251.0	460.5
Rural part .....	(R)	71	(X)	(X)	31	(X)	(X)	0.26	0.25	287.3	125.5
Chapman township, Snyder County ...	(R)	1 426	1 442	1 264	471	429	373	13.32	13.32	107.1	35.4
Charleroi borough, Washington County .....	(U)	4 871	5 014	5 717	2 656	2 637	2 762	0.77	0.77	6 308.6	3 439.9
Charleston township, Tioga County ...	(U/R)	3 233	2 957	2 712	1 350	1 183	1 017	52.90	52.56	61.5	25.7
Urban part .....	(U)	157	(X)	(X)	72	(X)	(X)	0.06	0.06	2 663.4	1 221.5
Rural part .....	(R)	3 076	(X)	(X)	1 278	(X)	(X)	52.84	52.50	58.6	24.3
Charlestown township, Chester County .....	(U/R)	4 051	2 754	2 770	1 397	876	806	12.55	12.53	323.3	111.5
Urban part .....	(U)	1 867	(X)	(X)	610	(X)	(X)	2.13	2.13	877.9	286.8
Rural part .....	(R)	2 184	(X)	(X)	787	(X)	(X)	10.42	10.40	210.0	75.7
Chartiers township, Washington County .....	(U/R)	7 154	7 603	7 715	2 938	2 964	2 678	24.53	24.53	291.7	119.8
Urban part .....	(U)	4 053	(X)	(X)	1 777	(X)	(X)	2.78	2.78	1 458.2	639.3
Rural part .....	(R)	3 101	(X)	(X)	1 161	(X)	(X)	21.75	21.75	142.6	53.4
Chatham township, Tioga County .....	(R)	587	607	677	399	321	310	35.03	34.98	16.8	11.4



**Table 6. Population and Housing Units: 1980 to 2000; and Area Measurements and Density: 2000—Con.**

[For information concerning historical counts, see "User Notes." A place or place part is designated as (U) if it has entirely urban land area, as (R) if it has entirely rural land area, or as (U/R) if it has both urban land area and rural land area. An entity shown as entirely urban (U) may have rural water area, which is not included in the total area shown. An entity with land area rounding to less than 0.01 in square miles (shown as "—") has a small amount of land area in square meters (less than 12,949 square meters). Density computed using land area. For information on nonsampling error and definitions, see text]

State Place and [in Selected States] County Subdivision	2000 urban (U) or rural (R) land area	Population			Housing units			2000 area measurements in square miles		2000 average per square mile	
		2000	1990	1980	2000	1990	1980	Total area	Land area	Population	Housing units
<b>The State—Con.</b>											
Cheltenham township, Montgomery County .....	(U)	36 875	34 900	35 509	14 897	14 459	14 262	9.03	9.03	4 083.1	1 649.5
Cherry township, Butler County .....	(R)	1 053	814	778	412	383	311	26.13	25.87	40.7	15.9
Cherry township, Sullivan County .....	(R)	1 718	1 481	1 654	1 184	977	931	57.83	57.63	29.8	20.5
Cherry Grove township, Warren County .....	(R)	228	155	183	368	358	340	46.93	46.93	4.9	7.8
Cherryhill township, Indiana County ..	(R)	2 842	2 764	2 540	1 099	978	869	49.52	48.81	58.2	22.5
Cherry Ridge township, Wayne County .....	(U/R)	1 817	1 601	1 362	864	792	593	22.11	21.54	84.3	40.1
Urban part .....	(U)	99	(X)	(X)	57	(X)	(X)	0.05	0.05	2 188.3	1 260.0
Rural part .....	(R)	1 718	(X)	(X)	807	(X)	(X)	22.07	21.50	79.9	37.5
Cherry Tree borough, Indiana County ..	(R)	443	431	520	157	151	177	0.53	0.53	833.4	295.3
Cherrytree township, Venango County ..	(R)	1 543	1 601	1 635	671	639	606	36.83	36.83	41.9	18.2
Cherry Valley borough, Butler County ..	(R)	72	96	91	31	39	30	2.86	2.86	25.1	10.8
Chest township, Cambria County .....	(R)	346	312	295	144	105	115	29.35	29.30	11.8	4.9
Chest township, Clearfield County .....	(R)	547	565	611	252	241	239	35.77	35.76	15.3	7.0
Chester city, Delaware County .....	(U)	36 854	41 856	45 794	14 976	16 512	17 829	4.85	4.85	7 605.4	3 090.5
Chester township, Delaware County .....	(U)	4 604	5 388	5 687	1 754	1 876	1 842	1.39	1.39	3 301.7	1 257.8
Chesterbrook CDP, Chester County .....	(U)	4 625	4 561	(X)	2 413	2 396	(X)	1.61	1.61	2 871.7	1 498.3
Chester Heights borough, Delaware County .....	(U)	2 481	2 273	1 302	1 117	1 016	509	2.09	2.09	1 184.8	533.4
Chester Hill borough, Clearfield County .....	(U)	918	945	1 054	434	407	397	0.50	0.50	1 852.6	875.9
Chester Township CDP, Delaware County .....	(U)	4 604	5 399	5 687	1 754	1 879	1 842	1.39	1.39	3 301.7	1 257.8
Chestnuthill township, Monroe County ..	(U/R)	14 418	8 798	4 324	5 593	3 984	2 100	37.58	37.45	384.9	149.3
Urban part .....	(U)	8 329	(X)	(X)	3 209	(X)	(X)	13.24	13.19	631.6	243.3
Rural part .....	(R)	6 089	(X)	(X)	2 384	(X)	(X)	24.34	24.27	250.9	98.2
Chest Springs borough, Cambria County .....	(R)	110	166	198	50	68	70	0.23	0.23	476.9	216.8
Cheswick borough, Allegheny County ..	(U)	1 899	1 971	2 336	887	867	893	0.48	0.48	3 962.5	1 850.8
Chevy Chase Heights CDP, Indiana County .....	(U/R)	1 511	1 535	1 824	805	708	688	1.28	1.28	1 181.3	629.3
Urban part .....	(U)	1 352	(X)	(X)	713	(X)	(X)	0.73	0.73	1 839.5	970.1
Rural part .....	(R)	159	(X)	(X)	92	(X)	(X)	0.54	0.54	292.2	169.1
Chicora borough, Butler County .....	(R)	1 021	1 058	1 192	463	434	452	0.56	0.55	1 841.9	835.3
Chippewa township, Beaver County .....	(U/R)	7 021	6 988	7 245	2 933	2 780	2 546	15.88	15.88	442.0	184.7
Urban part .....	(U)	5 137	(X)	(X)	2 200	(X)	(X)	5.15	5.15	998.1	427.4
Rural part .....	(R)	1 884	(X)	(X)	733	(X)	(X)	10.74	10.74	175.5	68.3
Choconut township, Susquehanna County .....	(R)	797	799	735	377	374	289	20.34	20.14	39.6	18.7
Christiana borough, Lancaster County ..	(U/R)	1 124	1 045	1 183	391	401	395	0.53	0.53	2 121.6	738.0
Urban part .....	(U)	1 122	(X)	(X)	390	(X)	(X)	0.49	0.49	2 288.5	788.5
Rural part .....	(R)	2	(X)	(X)	1	(X)	(X)	0.04	0.04	56.8	28.4
Churchill borough, Allegheny County ..	(U)	3 566	3 883	4 285	1 567	1 567	1 472	2.20	2.20	1 624.3	713.8
Churchville CDP, Bucks County .....	(U)	4 469	4 255	(X)	1 375	1 180	(X)	2.04	2.02	2 215.2	681.6
Clairton city, Allegheny County .....	(U)	8 491	9 656	12 188	4 350	4 676	5 074	2.77	2.76	3 072.3	1 573.9
Clara township, Potter County .....	(R)	168	133	160	146	126	122	19.78	19.78	8.5	7.4
Clarence CDP, Centre County .....	(R)	577	(X)	(X)	246	(X)	(X)	1.65	1.65	350.6	149.5
Clarendon borough, Warren County .....	(U)	564	650	776	239	255	267	0.43	0.43	1 308.6	554.5
Clarion borough, Clarion County .....	(U)	6 185	6 457	6 198	2 192	1 917	1 676	1.49	1.49	4 142.8	1 468.2
Clarion township, Clarion County .....	(U/R)	3 273	3 306	3 313	1 599	1 357	1 133	31.67	31.48	104.0	50.8
Urban part .....	(U)	988	(X)	(X)	466	(X)	(X)	0.52	0.52	1 904.1	898.1
Rural part .....	(R)	2 285	(X)	(X)	1 133	(X)	(X)	31.15	30.96	73.8	36.6
Clark borough, Mercer County .....	(R)	633	610	667	233	207	204	3.78	3.05	207.9	76.5
Clarks Green borough, Lackawanna County .....	(U)	1 630	1 603	1 862	629	606	594	0.57	0.57	2 868.2	1 106.8
Clarks Summit borough, Lackawanna County .....	(U)	5 126	5 433	5 272	2 273	2 201	1 834	1.60	1.60	3 206.7	1 421.9
Clarksville borough, Greene County .....	(R)	234	211	251	90	83	101	0.10	0.10	2 387.1	918.1
Clay township, Butler County .....	(R)	2 628	2 360	2 102	1 036	898	792	25.16	25.16	104.5	41.2
Clay township, Huntingdon County .....	(R)	920	921	903	494	471	365	28.24	28.24	32.6	17.5
Clay township, Lancaster County .....	(U/R)	5 173	5 050	3 718	1 801	1 669	1 202	22.77	22.23	232.7	81.0
Urban part .....	(U)	1 711	(X)	(X)	628	(X)	(X)	1.58	1.58	1 084.4	398.0
Rural part .....	(R)	3 462	(X)	(X)	1 173	(X)	(X)	21.19	20.65	167.6	56.8
Claysburg CDP, Blair County .....	(R)	1 503	1 399	1 346	653	602	531	2.56	2.56	586.7	254.9
Claysville borough, Washington County .....	(R)	724	962	1 029	261	338	388	0.32	0.31	2 349.8	847.1
Clearfield township, Butler County .....	(R)	2 705	2 635	2 308	958	844	741	23.36	23.36	115.8	41.0

**Table 6. Population and Housing Units: 1980 to 2000; and Area Measurements and Density: 2000—Con.**

[For information concerning historical counts, see "User Notes." A place or place part is designated as (U) if it has entirely urban land area, as (R) if it has entirely rural land area, or as (U/R) if it has both urban land area and rural land area. An entity shown as entirely urban (U) may have rural water area, which is not included in the total area shown. An entity with land area rounding to less than 0.01 in square miles (shown as "-") has a small amount of land area in square meters (less than 12,949 square meters). Density computed using land area. For information on nonsampling error and definitions, see text]

State Place and [in Selected States] County Subdivision	2000 urban (U) or rural (R) land area	Population			Housing units			2000 area measurements in square miles		2000 average per square mile	
		2000	1990	1980	2000	1990	1980	Total area	Land area	Population	Housing units
<b>The State—Con.</b>											
Clearfield township, Cambria County ..	(R)	1 680	1 749	1 649	627	608	517	30.94	30.94	54.3	20.3
Clearfield borough, Clearfield County ..	(U)	6 631	6 633	7 580	3 326	3 233	3 314	1.82	1.82	3 649.7	1 830.6
Cleona borough, Lebanon County .....	(U)	2 148	2 322	2 003	913	915	750	0.87	0.87	2 464.9	1 047.7
Cleveland township, Columbia County .	(R)	1 004	997	912	477	444	390	23.43	23.33	43.0	20.4
Clifford township, Susquehanna County .....	(R)	2 381	2 147	1 704	1 198	1 081	843	40.81	40.20	59.2	29.8
Clifton township, Lackawanna County .	(R)	1 139	1 041	855	1 047	966	602	19.78	19.34	58.9	54.2
Clifton Heights borough, Delaware County .....	(U)	6 779	7 111	7 320	2 883	2 836	2 821	0.62	0.62	10 882.5	4 628.2
Clinton township, Butler County .....	(U/R)	2 779	2 556	2 432	1 075	962	852	23.82	23.82	116.7	45.1
Urban part .....	(U)	19	(X)	(X)	11	(X)	(X)	-	-	8 032.9	4 650.6
Rural part .....	(R)	2 760	(X)	(X)	1 064	(X)	(X)	23.82	23.82	115.9	44.7
Clinton township, Lycoming County ...	(U/R)	3 947	3 086	2 467	948	872	821	28.78	27.96	141.2	33.9
Urban part .....	(U)	2 624	(X)	(X)	367	(X)	(X)	3.57	3.57	735.5	102.9
Rural part .....	(R)	1 323	(X)	(X)	581	(X)	(X)	25.21	24.39	54.2	23.8
Clinton township, Venango County ....	(R)	758	733	686	414	416	412	28.74	28.47	26.6	14.5
Clinton township, Wayne County .....	(U/R)	1 926	1 575	1 399	1 098	965	821	39.52	38.42	50.1	28.6
Urban part .....	(U)	455	(X)	(X)	195	(X)	(X)	0.20	0.20	2 291.9	982.3
Rural part .....	(R)	1 471	(X)	(X)	903	(X)	(X)	39.32	38.22	38.5	23.6
Clinton township, Wyoming County ....	(U/R)	1 343	1 063	1 099	496	384	383	12.25	12.23	109.8	40.6
Urban part .....	(U)	41	(X)	(X)	15	(X)	(X)	0.07	0.07	572.5	209.5
Rural part .....	(R)	1 302	(X)	(X)	481	(X)	(X)	12.18	12.15	107.1	39.6
Clintonville borough, Venango County .	(R)	528	520	512	242	238	208	1.14	1.14	463.5	212.4
Clover township, Jefferson County ....	(R)	474	523	500	216	221	195	16.17	16.17	29.3	13.4
Clymer borough, Indiana County .....	(R)	1 547	1 499	1 761	734	647	681	0.59	0.59	2 606.6	1 236.8
Clymer township, Tioga County .....	(R)	597	597	654	411	340	314	33.65	33.49	17.8	12.3
Coal township, Northumberland County .....	(U/R)	10 628	9 922	10 984	4 233	4 433	4 416	26.53	26.49	401.2	159.8
Urban part .....	(U)	9 306	(X)	(X)	3 852	(X)	(X)	2.74	2.74	3 401.7	1 408.0
Rural part .....	(R)	1 322	(X)	(X)	381	(X)	(X)	23.79	23.76	55.6	16.0
Coal Center borough, Washington County .....	(U/R)	134	184	255	72	97	119	0.14	0.11	1 178.5	633.2
Urban part .....	(U)	134	(X)	(X)	72	(X)	(X)	0.08	0.08	1 601.2	860.3
Rural part .....	(R)	-	(X)	(X)	-	(X)	(X)	0.05	0.03	-	-
Coaldale borough, Bedford County ....	(R)	146	143	233	70	70	94	0.05	0.05	2 960.0	1 419.2
Coaldale borough, Schuylkill County ..	(U)	2 295	2 531	2 762	1 209	1 251	1 285	2.17	2.17	1 055.2	555.9
Coalmont borough, Huntingdon County .....	(R)	128	109	128	55	56	60	0.12	0.12	1 108.2	476.2
Coalport borough, Clearfield County ...	(R)	490	578	739	260	270	308	0.38	0.38	1 273.9	675.9
Coatesville city, Chester County .....	(U)	10 838	11 038	10 698	4 360	4 391	4 182	1.87	1.85	5 848.8	2 352.9
Coburn CDP, Centre County .....	(R)	145	(X)	(X)	62	(X)	(X)	0.22	0.22	665.8	284.7
Cochranon borough, Crawford County .....	(R)	1 148	1 174	1 240	506	495	501	1.20	1.20	953.8	420.4
Codus township, York County .....	(U/R)	3 646	3 653	3 591	1 398	1 316	1 167	33.48	33.48	108.9	41.8
Urban part .....	(U)	58	(X)	(X)	20	(X)	(X)	0.10	0.10	599.5	206.7
Rural part .....	(R)	3 588	(X)	(X)	1 378	(X)	(X)	33.38	33.38	107.5	41.3
Cogan House township, Lycoming County .....	(R)	974	807	819	451	360	348	69.92	69.92	13.9	6.5
Cokeburg borough, Washington County .....	(U)	705	724	796	339	334	312	0.37	0.37	1 931.0	928.5
Cold Spring township, Lebanon County .....	(R)	49	13	89	25	10	31	24.34	24.33	2.0	1.0
Colebrook township, Clinton County ...	(R)	179	180	244	92	87	128	18.68	18.23	9.8	5.0
Colebrookdale township, Berks County .....	(U/R)	5 270	5 469	4 748	2 030	1 943	1 630	8.37	8.37	629.3	242.4
Urban part .....	(U)	4 858	(X)	(X)	1 876	(X)	(X)	6.67	6.67	728.3	281.3
Rural part .....	(R)	412	(X)	(X)	154	(X)	(X)	1.70	1.70	241.8	90.4
Colerain township, Bedford County ....	(R)	1 147	1 058	1 015	483	419	359	41.99	41.98	27.3	11.5
Colerain township, Lancaster County ..	(R)	3 261	2 867	2 118	989	835	645	29.40	28.79	113.3	34.3
College township, Centre County .....	(U/R)	8 489	7 677	6 239	3 213	2 689	2 011	18.31	18.31	463.6	175.5
Urban part .....	(U)	7 785	(X)	(X)	2 883	(X)	(X)	5.14	5.14	1 515.9	561.4
Rural part .....	(R)	704	(X)	(X)	330	(X)	(X)	13.17	13.17	53.4	25.0
Collegeville borough, Montgomery County .....	(U)	8 032	4 227	3 406	1 438	1 312	955	1.56	1.56	5 150.7	922.1
Colley township, Sullivan County .....	(R)	647	600	730	542	527	326	58.98	57.98	11.2	9.3
Collier township, Allegheny County ....	(U/R)	5 265	4 841	5 063	2 358	1 785	1 533	14.23	14.19	371.0	166.2
Urban part .....	(U)	4 825	(X)	(X)	2 169	(X)	(X)	9.41	9.37	514.7	231.4
Rural part .....	(R)	440	(X)	(X)	189	(X)	(X)	4.82	4.82	91.3	39.2
Collingdale borough, Delaware County .....	(U)	8 664	9 175	9 539	3 404	3 483	3 429	0.87	0.87	9 995.9	3 927.3
Colonial Park CDP, Dauphin County ..	(U)	13 259	13 777	(X)	6 484	6 546	(X)	4.69	4.69	2 825.6	1 381.8
Columbia township, Bradford County ..	(R)	1 162	1 077	1 119	474	426	375	41.49	41.46	28.0	11.4

**Table 6. Population and Housing Units: 1980 to 2000; and Area Measurements and Density: 2000—Con.**

[For information concerning historical counts, see "User Notes." A place or place part is designated as (U) if it has entirely urban land area, as (R) if it has entirely rural land area, or as (U/R) if it has both urban land area and rural land area. An entity shown as entirely urban (U) may have rural water area, which is not included in the total area shown. An entity with land area rounding to less than 0.01 in square miles (shown as "–") has a small amount of land area in square meters (less than 12,949 square meters). Density computed using land area. For information on nonsampling error and definitions, see text]

State Place and [in Selected States] County Subdivision	2000 urban (U) or rural (R) land area	Population			Housing units			2000 area measurements in square miles		2000 average per square mile	
		2000	1990	1980	2000	1990	1980	Total area	Land area	Population	Housing units
<b>The State—Con.</b>											
Columbia borough, Lancaster County . . . . .	(U)	10 311	10 701	10 466	4 595	4 452	4 092	2.44	2.44	4 227.8	1 884.1
Columbus township, Warren County . . . . .	(U/R)	1 741	1 776	1 879	733	692	715	40.62	40.62	42.9	18.0
Urban part . . . . .	(U)	381	(X)	(X)	159	(X)	(X)	0.32	0.32	1 207.7	504.0
Rural part . . . . .	(R)	1 360	(X)	(X)	574	(X)	(X)	40.30	40.30	33.7	14.2
Colver CDP, Cambria County . . . . .	(R)	1 035	1 024	1 165	445	432	451	1.24	1.24	837.3	360.0
Colwyn borough, Delaware County . . . . .	(U)	2 453	2 613	2 851	954	970	1 004	0.26	0.26	9 600.3	3 733.7
Commodore CDP, Indiana County . . . . .	(R)	337	(X)	(X)	147	(X)	(X)	0.77	0.77	438.7	191.3
Concord township, Butler County . . . . .	(R)	1 493	1 336	1 367	602	549	464	24.90	24.88	60.0	24.2
Concord township, Delaware County . . . . .	(U/R)	9 933	7 261	6 437	3 551	2 297	1 906	13.70	13.67	726.4	259.7
Urban part . . . . .	(U)	9 648	(X)	(X)	3 443	(X)	(X)	11.32	11.29	854.9	305.1
Rural part . . . . .	(R)	285	(X)	(X)	108	(X)	(X)	2.39	2.39	119.3	45.2
Concord township, Erie County . . . . .	(U/R)	1 361	1 384	1 434	536	490	467	33.03	33.02	41.2	16.2
Urban part . . . . .	(U)	60	(X)	(X)	23	(X)	(X)	0.02	0.02	3 684.5	1 412.4
Rural part . . . . .	(R)	1 301	(X)	(X)	513	(X)	(X)	33.01	33.01	39.4	15.5
Conemaugh township, Cambria County . . . . .	(U/R)	2 145	2 399	2 690	889	927	907	11.42	11.30	189.8	78.7
Urban part . . . . .	(U)	442	(X)	(X)	195	(X)	(X)	0.33	0.33	1 320.2	582.5
Rural part . . . . .	(R)	1 703	(X)	(X)	694	(X)	(X)	11.08	10.96	155.3	63.3
Conemaugh township, Indiana County . . . . .	(R)	2 437	2 448	2 559	1 023	966	881	34.44	33.82	72.1	30.3
Conemaugh township, Somerset County . . . . .	(U/R)	7 452	7 737	8 581	3 089	3 070	3 114	41.88	41.33	180.3	74.7
Urban part . . . . .	(U)	1 124	(X)	(X)	456	(X)	(X)	1.63	1.63	691.3	280.4
Rural part . . . . .	(R)	6 328	(X)	(X)	2 633	(X)	(X)	40.25	39.70	159.4	66.3
Conestoga township, Lancaster County . . . . .	(U/R)	3 749	3 470	3 032	1 409	1 289	1 085	16.43	14.62	256.3	96.3
Urban part . . . . .	(U)	1 566	(X)	(X)	595	(X)	(X)	2.31	2.31	677.3	257.3
Rural part . . . . .	(R)	2 183	(X)	(X)	814	(X)	(X)	14.12	12.31	177.3	66.1
Conewago township, Adams County . . . . .	(U/R)	5 709	4 532	3 405	2 189	1 657	1 085	10.50	10.47	545.4	209.1
Urban part . . . . .	(U)	4 857	(X)	(X)	1 850	(X)	(X)	2.78	2.78	1 746.1	665.1
Rural part . . . . .	(R)	852	(X)	(X)	339	(X)	(X)	7.72	7.69	110.9	44.1
Conewago township, Dauphin County . . . . .	(U/R)	2 847	2 832	2 471	1 069	1 012	817	16.73	16.73	170.1	63.9
Urban part . . . . .	(U)	891	(X)	(X)	330	(X)	(X)	1.11	1.11	806.0	298.5
Rural part . . . . .	(R)	1 956	(X)	(X)	739	(X)	(X)	15.63	15.63	125.2	47.3
Conewago township, York County . . . . .	(U/R)	5 278	4 997	4 979	2 113	1 890	1 724	24.66	24.42	216.1	86.5
Urban part . . . . .	(U)	1 609	(X)	(X)	686	(X)	(X)	2.19	2.19	736.1	313.8
Rural part . . . . .	(R)	3 669	(X)	(X)	1 427	(X)	(X)	22.47	22.24	165.0	64.2
Conewango township, Warren County . . . . .	(U/R)	3 915	4 475	5 284	1 659	1 713	1 788	30.43	29.97	130.6	55.4
Urban part . . . . .	(U)	1 977	(X)	(X)	832	(X)	(X)	1.63	1.63	1 213.2	510.6
Rural part . . . . .	(R)	1 938	(X)	(X)	827	(X)	(X)	28.80	28.34	68.4	29.2
Confluence borough, Somerset County . . . . .	(R)	834	873	968	404	413	427	1.65	1.60	522.4	253.0
Conneaut township, Crawford County . . . . .	(R)	1 550	1 399	1 388	791	828	713	41.65	40.90	37.9	19.3
Conneaut township, Erie County . . . . .	(U/R)	3 908	1 938	1 893	771	739	669	43.32	43.31	90.2	17.8
Urban part . . . . .	(U)	2 073	(X)	(X)	81	(X)	(X)	0.99	0.99	2 104.0	82.2
Rural part . . . . .	(R)	1 835	(X)	(X)	690	(X)	(X)	42.34	42.33	43.4	16.3
Conneaut Lake borough, Crawford County . . . . .	(U/R)	708	699	767	370	330	345	0.37	0.37	1 927.9	1 007.5
Urban part . . . . .	(U)	707	(X)	(X)	369	(X)	(X)	0.35	0.35	1 992.2	1 039.8
Rural part . . . . .	(R)	1	(X)	(X)	1	(X)	(X)	0.01	0.01	81.0	81.0
Conneaut Lakeshore CDP, Crawford County . . . . .	(U/R)	2 502	1 852	(X)	2 325	2 100	(X)	6.65	5.20	481.1	447.0
Urban part . . . . .	(U)	1 937	(X)	(X)	1 883	(X)	(X)	3.90	2.45	790.5	768.4
Rural part . . . . .	(R)	565	(X)	(X)	442	(X)	(X)	2.75	2.75	205.4	160.7
Conneautville borough, Crawford County . . . . .	(R)	848	822	971	377	366	377	1.09	1.09	778.7	346.2
Connellsville city, Fayette County . . . . .	(U/R)	9 146	9 229	10 319	4 434	4 210	4 031	2.36	2.26	4 053.5	1 965.2
Urban part . . . . .	(U)	9 131	(X)	(X)	4 426	(X)	(X)	2.03	2.03	4 500.2	2 181.3
Rural part . . . . .	(R)	15	(X)	(X)	8	(X)	(X)	0.34	0.23	66.0	35.2
Connellsville township, Fayette County . . . . .	(U/R)	2 483	2 553	2 761	1 093	1 026	1 059	10.83	10.68	232.5	102.3
Urban part . . . . .	(U)	1 465	(X)	(X)	668	(X)	(X)	1.27	1.27	1 150.7	524.7
Rural part . . . . .	(R)	1 018	(X)	(X)	425	(X)	(X)	9.55	9.41	108.2	45.2
Connoquenessing borough, Butler County . . . . .	(R)	564	507	539	204	191	190	1.43	1.43	395.4	143.0
Connoquenessing township, Butler County . . . . .	(U/R)	3 653	3 093	2 840	1 458	1 247	1 008	22.46	22.46	162.7	64.9
Urban part . . . . .	(U)	530	(X)	(X)	216	(X)	(X)	0.66	0.66	806.4	328.7
Rural part . . . . .	(R)	3 123	(X)	(X)	1 242	(X)	(X)	21.81	21.80	143.3	57.0
Conoy township, Lancaster County . . . . .	(U/R)	3 067	2 687	2 309	1 130	953	792	18.56	14.84	206.6	76.1
Urban part . . . . .	(U)	28	(X)	(X)	9	(X)	(X)	0.02	0.02	1 573.7	505.8
Rural part . . . . .	(R)	3 039	(X)	(X)	1 121	(X)	(X)	18.54	14.82	205.0	75.6
Conshohocken borough, Montgomery County . . . . .	(U)	7 589	8 064	8 591	3 518	3 397	3 249	0.98	0.98	7 720.4	3 578.9
Conway borough, Beaver County . . . . .	(U)	2 290	2 424	2 747	1 026	1 004	938	1.25	1.25	1 825.3	817.8
Conyngham township, Columbia County . . . . .	(U/R)	792	1 041	1 195	377	439	493	20.33	20.16	39.3	18.7
Urban part . . . . .	(U)	328	(X)	(X)	153	(X)	(X)	0.11	0.11	2 951.0	1 376.5
Rural part . . . . .	(R)	464	(X)	(X)	224	(X)	(X)	20.22	20.05	23.1	11.2

**Table 6. Population and Housing Units: 1980 to 2000; and Area Measurements and Density: 2000—Con.**

[For information concerning historical counts, see "User Notes." A place or place part is designated as (U) if it has entirely urban land area, as (R) if it has entirely rural land area, or as (U/R) if it has both urban land area and rural land area. An entity shown as entirely urban (U) may have rural water area, which is not included in the total area shown. An entity with land area rounding to less than 0.01 in square miles (shown as "—") has a small amount of land area in square meters (less than 12,949 square meters). Density computed using land area. For information on nonsampling error and definitions, see text]

State Place and [in Selected States] County Subdivision	2000 urban (U) or rural (R) land area	Population			Housing units			2000 area measurements in square miles		2000 average per square mile	
		2000	1990	1980	2000	1990	1980	Total area	Land area	Population	Housing units
<b>The State—Con.</b>											
Conyngham borough, Luzerne County .	(U)	1 958	2 060	2 242	817	846	845	1.07	1.07	1 834.8	765.6
Conyngham township, Luzerne County .....	(R)	1 385	1 505	1 663	691	720	730	16.71	15.84	87.4	43.6
Cook township, Westmoreland County .	(R)	2 403	2 033	2 174	1 181	964	909	47.32	47.30	50.8	25.0
Cooke township, Cumberland County .	(R)	117	90	197	67	289	334	19.91	19.88	5.9	3.4
Coolbaugh township, Monroe County ..	(U/R)	15 205	6 756	3 993	9 376	7 057	3 561	87.65	85.74	177.3	109.4
Urban part .....	(U)	10 553	(X)	(X)	5 650	(X)	(X)	8.77	8.59	1 228.8	657.9
Rural part .....	(R)	4 652	(X)	(X)	3 726	(X)	(X)	78.88	77.15	60.3	48.3
Coolspring township, Mercer County ..	(U/R)	2 287	2 140	1 984	927	838	686	19.58	19.18	119.2	48.3
Urban part .....	(U)	25	(X)	(X)	12	(X)	(X)	0.01	0.01	2 677.5	1 285.2
Rural part .....	(R)	2 262	(X)	(X)	915	(X)	(X)	19.57	19.17	118.0	47.7
Cooper township, Clearfield County ...	(R)	2 731	2 590	2 819	1 211	1 109	1 089	40.86	40.62	67.2	29.8
Cooper township, Montour County ....	(U/R)	966	934	797	420	377	304	7.19	6.91	139.7	60.8
Urban part .....	(U)	106	(X)	(X)	44	(X)	(X)	0.35	0.35	304.3	126.3
Rural part .....	(R)	860	(X)	(X)	376	(X)	(X)	6.84	6.57	131.0	57.3
Coopersburg borough, Lehigh County .	(U)	2 582	2 599	2 595	1 050	958	899	0.93	0.93	2 780.7	1 130.8
Cooperstown borough, Venango County .....	(R)	460	506	644	198	204	209	0.59	0.59	786.0	338.3
Coplay borough, Lehigh County .....	(U)	3 387	3 267	3 130	1 484	1 350	1 177	0.63	0.63	5 373.1	2 354.2
Coraopolis borough, Allegheny County .....	(U)	6 131	6 747	7 308	3 119	3 263	3 322	1.34	1.34	4 582.3	2 331.1
Complanter township, Venango County .....	(U/R)	2 687	2 968	3 038	1 179	1 204	1 120	37.80	37.31	72.0	31.6
Urban part .....	(U)	1 491	(X)	(X)	608	(X)	(X)	2.09	2.09	715.1	291.6
Rural part .....	(R)	1 196	(X)	(X)	571	(X)	(X)	35.71	35.23	34.0	16.2
Cornwall borough, Lebanon County ...	(U/R)	3 486	3 231	2 653	1 261	1 211	838	9.87	9.76	357.2	129.2
Urban part .....	(U)	1 903	(X)	(X)	629	(X)	(X)	1.54	1.54	1 236.6	408.7
Rural part .....	(R)	1 583	(X)	(X)	632	(X)	(X)	8.33	8.22	192.6	76.9
Cornwells Heights-Eddington CDP, Bucks County .....	(U)	3 406	3 621	(X)	1 239	1 225	(X)	1.02	1.02	3 332.5	1 212.3
Corry city, Erie County .....	(U/R)	6 834	7 216	7 149	2 868	2 941	2 889	6.10	6.10	1 120.5	470.2
Urban part .....	(U)	6 660	(X)	(X)	2 819	(X)	(X)	5.24	5.24	1 272.0	538.4
Rural part .....	(R)	174	(X)	(X)	49	(X)	(X)	0.87	0.86	201.5	56.7
Corsica borough, Jefferson County ....	(R)	354	337	381	157	156	160	0.47	0.47	758.9	336.6
Corydon township, McKean County ...	(R)	301	319	302	242	289	290	73.65	73.20	4.1	3.3
Coudersport borough, Potter County ..	(R)	2 650	2 854	2 791	1 189	1 247	1 168	5.67	5.67	467.2	209.6
Courtdale borough, Luzerne County ...	(U)	791	784	844	328	309	299	1.03	1.03	771.5	319.9
Covington township, Clearfield County .	(R)	621	648	669	431	297	323	52.52	52.37	11.9	8.2
Covington township, Lackawanna County .....	(R)	1 994	2 055	1 858	838	814	689	23.63	23.51	84.8	35.7
Covington township, Tioga County ....	(U/R)	1 047	918	892	470	403	382	36.31	36.28	28.9	13.0
Urban part .....	(U)	42	(X)	(X)	16	(X)	(X)	0.09	0.09	491.3	187.2
Rural part .....	(R)	1 005	(X)	(X)	454	(X)	(X)	36.23	36.19	27.8	12.5
Cowanshannock township, Armstrong County .....	(R)	3 006	2 813	3 178	1 210	1 145	1 146	46.34	45.63	65.9	26.5
Crabtree CDP, Westmoreland County .	(R)	320	(X)	(X)	160	(X)	(X)	0.10	0.10	3 234.8	1 617.4
Crafton borough, Allegheny County ...	(U)	6 706	7 188	7 623	3 344	3 384	3 202	1.13	1.13	5 916.0	2 950.1
Cranberry township, Butler County ....	(U/R)	23 625	14 816	11 066	8 724	5 449	3 509	22.80	22.79	1 036.5	382.8
Urban part .....	(U)	23 046	(X)	(X)	8 514	(X)	(X)	19.17	19.16	1 202.8	444.3
Rural part .....	(R)	579	(X)	(X)	210	(X)	(X)	3.63	3.63	159.4	57.8
Cranberry township, Venango County .	(U/R)	7 014	7 256	7 873	3 054	2 975	2 903	71.28	70.38	99.7	43.4
Urban part .....	(U)	2 833	(X)	(X)	1 279	(X)	(X)	3.31	3.31	856.8	386.8
Rural part .....	(R)	4 181	(X)	(X)	1 775	(X)	(X)	67.97	67.08	62.3	26.5
Cranesville borough, Erie County .....	(U/R)	600	598	703	221	215	234	0.92	0.92	648.7	238.9
Urban part .....	(U)	376	(X)	(X)	135	(X)	(X)	0.42	0.42	893.7	320.9
Rural part .....	(R)	224	(X)	(X)	86	(X)	(X)	0.50	0.50	444.3	170.6
Crawford township, Clinton County ....	(R)	848	665	682	365	295	266	22.07	22.06	38.4	16.5
Creeside borough, Indiana County ...	(R)	323	337	383	153	149	147	0.22	0.22	1 455.0	689.2
Crescent township, Allegheny County .	(U)	2 314	2 490	2 862	920	972	968	2.07	2.07	1 115.8	443.6
Cresson borough, Cambria County .....	(U)	1 631	1 784	2 184	786	779	857	0.49	0.49	3 297.7	1 589.2
Cresson township, Cambria County ...	(U/R)	4 055	3 284	2 739	1 129	917	816	11.85	11.83	342.8	95.5
Urban part .....	(U)	2 199	(X)	(X)	953	(X)	(X)	2.24	2.24	980.0	424.7
Rural part .....	(R)	1 856	(X)	(X)	176	(X)	(X)	9.61	9.58	193.7	18.4
Cressona borough, Schuylkill County ..	(U)	1 635	1 694	1 810	711	694	676	1.02	1.02	1 600.3	695.9
Cromwell township, Huntingdon County .....	(R)	1 632	1 500	1 221	873	581	513	50.85	50.85	32.1	17.2
Cross Creek township, Washington County .....	(R)	1 685	1 727	1 704	660	689	601	26.02	26.02	64.8	25.4
Cross Roads borough, York County ...	(R)	518	322	267	185	115	100	1.88	1.88	275.5	98.4
Croydon CDP, Bucks County .....	(U)	9 993	9 967	(X)	3 875	3 738	(X)	2.48	2.48	4 029.9	1 562.7
Croyle township, Cambria County .....	(R)	2 233	2 451	2 550	862	871	801	18.32	18.27	122.2	47.2

**Table 6. Population and Housing Units: 1980 to 2000; and Area Measurements and Density: 2000—Con.**

[For information concerning historical counts, see "User Notes." A place or place part is designated as (U) if it has entirely urban land area, as (R) if it has entirely rural land area, or as (U/R) if it has both urban land area and rural land area. An entity shown as entirely urban (U) may have rural water area, which is not included in the total area shown. An entity with land area rounding to less than 0.01 in square miles (shown as "–") has a small amount of land area in square meters (less than 12,949 square meters). Density computed using land area. For information on nonsampling error and definitions, see text]

State Place and [in Selected States] County Subdivision	2000 urban (U) or rural (R) land area	Population			Housing units			2000 area measurements in square miles		2000 average per square mile	
		2000	1990	1980	2000	1990	1980	Total area	Land area	Population	Housing units
<b>The State—Con.</b>											
Cumberland township, Adams County . . . . .	(U/R)	5 718	5 431	4 637	2 365	2 034	1 652	33.52	33.45	171.0	70.7
Urban part . . . . .	(U)	3 253	(X)	(X)	1 298	(X)	(X)	5.12	5.11	636.3	253.9
Rural part . . . . .	(R)	2 465	(X)	(X)	1 067	(X)	(X)	28.40	28.34	87.0	37.7
Cumberland township, Greene County . . . . .	(U/R)	6 564	6 742	7 053	2 893	2 836	2 679	38.92	38.23	171.7	75.7
Urban part . . . . .	(U)	3 895	(X)	(X)	1 772	(X)	(X)	4.13	4.13	942.1	428.6
Rural part . . . . .	(R)	2 669	(X)	(X)	1 121	(X)	(X)	34.79	34.10	78.3	32.9
Cumberland Valley township, Bedford County . . . . .	(R)	1 494	1 473	1 494	710	630	591	59.99	59.42	25.1	11.9
Cummings township, Lycoming County . . . . .	(R)	355	334	369	400	403	393	69.40	68.92	5.2	5.8
Cumru township, Berks County . . . . .	(U/R)	13 816	13 142	11 474	6 127	5 697	4 558	20.92	20.68	668.0	296.3
Urban part . . . . .	(U)	11 759	(X)	(X)	5 316	(X)	(X)	7.66	7.66	1 535.3	694.1
Rural part . . . . .	(R)	2 057	(X)	(X)	811	(X)	(X)	13.26	13.02	158.0	62.3
Curtin township, Centre County . . . . .	(R)	551	516	533	339	309	208	44.21	44.21	12.5	7.7
Curtisville CDP, Allegheny County . . . . .	(U/R)	1 173	1 285	1 404	528	544	548	1.43	1.43	822.5	370.2
Urban part . . . . .	(U)	821	(X)	(X)	362	(X)	(X)	0.52	0.52	1 586.0	699.3
Rural part . . . . .	(R)	352	(X)	(X)	166	(X)	(X)	0.91	0.91	387.5	182.7
Curwensville borough, Clearfield County . . . . .	(U)	2 650	2 924	3 116	1 254	1 263	1 247	2.25	2.25	1 178.4	557.7
Cussewago township, Crawford County . . . . .	(R)	1 597	1 409	1 279	644	562	495	41.20	41.10	38.9	15.7
Daisytown borough, Cambria County . . . . .	(U)	356	367	421	145	144	132	0.28	0.28	1 280.6	521.6
Dale borough, Cambria County . . . . .	(U)	1 503	1 642	1 906	745	799	794	0.18	0.18	8 516.1	4 221.2
Dallas borough, Luzerne County . . . . .	(U)	2 557	2 567	2 679	1 094	1 058	979	2.29	2.29	1 116.9	477.8
Dallas township, Luzerne County . . . . .	(U/R)	8 179	7 625	7 287	3 125	2 813	2 417	18.93	18.73	436.7	166.9
Urban part . . . . .	(U)	6 477	(X)	(X)	2 421	(X)	(X)	6.19	6.19	1 046.8	391.3
Rural part . . . . .	(R)	1 702	(X)	(X)	704	(X)	(X)	12.74	12.54	135.7	56.1
Dallastown borough, York County . . . . .	(U)	4 087	3 974	3 949	1 707	1 638	1 608	0.73	0.73	5 567.2	2 325.2
Dalton borough, Lackawanna County . . . . .	(U/R)	1 294	1 369	1 383	519	497	490	3.16	3.10	417.4	167.4
Urban part . . . . .	(U)	997	(X)	(X)	388	(X)	(X)	0.91	0.91	1 100.7	428.4
Rural part . . . . .	(R)	297	(X)	(X)	131	(X)	(X)	2.26	2.19	135.3	59.7
Damascus township, Wayne County . . . . .	(R)	3 662	3 091	2 536	2 248	1 958	1 535	80.61	79.13	46.3	28.4
Danville borough, Montour County . . . . .	(U)	4 897	5 165	5 239	2 523	2 461	2 264	1.59	1.59	3 087.2	1 590.5
Darby borough, Delaware County . . . . .	(U)	10 299	11 140	11 513	3 999	4 042	4 207	0.82	0.82	12 624.5	4 902.0
Darby township, Delaware County . . . . .	(U)	9 622	10 955	12 264	3 868	3 941	3 909	1.43	1.43	6 739.2	2 709.1
Darby Township CDP, Delaware County . . . . .	(U)	9 622	10 955	12 264	3 868	3 941	3 909	1.43	1.43	6 739.2	2 709.1
Darlington borough, Beaver County . . . . .	(U/R)	299	311	377	130	132	145	0.09	0.09	3 217.7	1 399.0
Urban part . . . . .	(U)	299	(X)	(X)	130	(X)	(X)	0.09	0.09	3 295.4	1 432.8
Rural part . . . . .	(R)	–	(X)	(X)	–	(X)	(X)	–	–	–	–
Darlington township, Beaver County . . . . .	(U/R)	1 974	2 040	2 090	847	836	802	22.11	22.04	89.6	38.4
Urban part . . . . .	(U)	160	(X)	(X)	77	(X)	(X)	0.18	0.18	868.1	417.8
Rural part . . . . .	(R)	1 814	(X)	(X)	770	(X)	(X)	21.92	21.86	83.0	35.2
Daugherty township, Beaver County . . . . .	(U/R)	3 441	3 433	3 605	1 317	1 256	1 189	10.00	9.98	344.9	132.0
Urban part . . . . .	(U)	1 798	(X)	(X)	680	(X)	(X)	2.33	2.33	770.3	291.3
Rural part . . . . .	(R)	1 643	(X)	(X)	637	(X)	(X)	7.67	7.64	215.0	83.4
Dauphin borough, Dauphin County . . . . .	(U)	773	845	901	337	345	335	0.44	0.44	1 747.9	762.0
Davidson township, Sullivan County . . . . .	(R)	626	597	649	602	534	545	78.18	78.12	8.0	7.7
Davidsville CDP, Somerset County . . . . .	(U/R)	1 119	1 167	1 155	458	452	414	2.29	2.29	489.5	200.3
Urban part . . . . .	(U)	289	(X)	(X)	110	(X)	(X)	0.18	0.18	1 621.1	617.0
Rural part . . . . .	(R)	830	(X)	(X)	348	(X)	(X)	2.11	2.11	393.8	165.1
Dawson borough, Fayette County . . . . .	(U/R)	451	535	661	205	214	243	0.18	0.17	2 692.6	1 223.9
Urban part . . . . .	(U)	451	(X)	(X)	205	(X)	(X)	0.16	0.16	2 825.2	1 284.2
Rural part . . . . .	(R)	–	(X)	(X)	–	(X)	(X)	0.02	0.01	–	–
Dayton borough, Armstrong County . . . . .	(R)	543	572	648	254	258	265	0.45	0.45	1 208.1	565.1
Dean township, Cambria County . . . . .	(R)	408	398	480	186	186	189	20.66	20.66	19.7	9.0
Decatur township, Clearfield County . . . . .	(U/R)	2 974	3 004	3 395	1 316	1 220	1 214	38.14	38.14	78.0	34.5
Urban part . . . . .	(U)	1 254	(X)	(X)	529	(X)	(X)	1.93	1.93	650.3	274.3
Rural part . . . . .	(R)	1 720	(X)	(X)	787	(X)	(X)	36.21	36.21	47.5	21.7
Decatur township, Mifflin County . . . . .	(R)	3 021	2 735	2 513	1 237	1 046	881	45.19	45.19	66.8	27.4
Deemston borough, Washington County . . . . .	(R)	809	770	829	325	311	283	9.61	9.61	84.2	33.8
Deer Creek township, Mercer County . . . . .	(R)	465	513	496	177	202	187	14.81	14.52	32.0	12.2
Deerfield township, Tioga County . . . . .	(R)	659	647	619	283	260	241	29.37	29.37	22.4	9.6
Deerfield township, Warren County . . . . .	(R)	333	274	382	647	594	582	43.38	42.91	7.8	15.1
Deer Lake borough, Schuylkill County . . . . .	(U/R)	528	550	515	216	211	182	0.45	0.42	1 261.8	516.2
Urban part . . . . .	(U)	508	(X)	(X)	206	(X)	(X)	0.26	0.23	2 245.7	910.7
Rural part . . . . .	(R)	20	(X)	(X)	10	(X)	(X)	0.19	0.19	104.0	52.0
Delano CDP, Schuylkill County . . . . .	(R)	377	(X)	(X)	172	(X)	(X)	0.62	0.62	609.2	277.9
Delano township, Schuylkill County . . . . .	(R)	487	573	686	224	239	267	8.20	8.19	59.4	27.3
Delaware township, Juniata County . . . . .	(R)	1 464	1 440	1 408	642	559	505	29.94	29.40	49.8	21.8
Delaware township, Mercer County . . . . .	(R)	2 159	2 064	2 205	842	797	763	32.81	32.49	66.5	25.9

**Table 6. Population and Housing Units: 1980 to 2000; and Area Measurements and Density: 2000—Con.**

[For information concerning historical counts, see "User Notes." A place or place part is designated as (U) if it has entirely urban land area, as (R) if it has entirely rural land area, or as (U/R) if it has both urban land area and rural land area. An entity shown as entirely urban (U) may have rural water area, which is not included in the total area shown. An entity with land area rounding to less than 0.01 in square miles (shown as "–") has a small amount of land area in square meters (less than 12,949 square meters). Density computed using land area. For information on nonsampling error and definitions, see text]

State Place and [in Selected States] County Subdivision	2000 urban (U) or rural (R) land area	Population			Housing units			2000 area measurements in square miles		2000 average per square mile	
		2000	1990	1980	2000	1990	1980	Total area	Land area	Population	Housing units
<b>The State—Con.</b>											
Delaware township, Northumberland County .....	(U/R)	4 341	4 018	3 640	1 765	1 528	1 280	31.46	30.44	142.6	58.0
Urban part .....	(U)	1 451	(X)	(X)	617	(X)	(X)	1.09	1.09	1 331.1	566.0
Rural part .....	(R)	2 890	(X)	(X)	1 148	(X)	(X)	30.37	29.35	98.5	39.1
Delaware township, Pike County .....	(R)	6 319	3 527	1 492	3 453	2 995	2 290	45.67	44.02	143.6	78.4
Delaware Water Gap borough, Monroe County .....	(U/R)	744	733	597	362	328	330	1.74	1.74	427.4	207.9
Urban part .....	(U)	743	(X)	(X)	360	(X)	(X)	0.56	0.56	1 318.8	639.0
Rural part .....	(R)	1	(X)	(X)	2	(X)	(X)	1.18	1.18	0.8	1.7
Delmar township, Tioga County .....	(R)	2 893	3 048	2 732	1 385	1 329	1 181	80.57	80.41	36.0	17.2
Delmont borough, Westmoreland County .....	(U)	2 497	2 041	2 159	1 139	923	884	1.07	1.07	2 333.1	1 064.2
Delta borough, York County .....	(R)	741	761	692	324	305	302	0.27	0.27	2 783.3	1 217.0
Dennison township, Luzerne County ..	(R)	908	805	753	492	462	402	34.83	34.68	26.2	14.2
Denver borough, Lancaster County ...	(U)	3 332	2 861	2 018	1 298	1 091	780	1.31	1.31	2 550.8	993.7
Derry township, Dauphin County .....	(U/R)	21 273	18 408	18 115	9 481	8 164	6 714	27.31	27.13	784.0	349.4
Urban part .....	(U)	20 343	(X)	(X)	9 129	(X)	(X)	14.51	14.51	1 401.5	628.9
Rural part .....	(R)	930	(X)	(X)	352	(X)	(X)	12.80	12.62	73.7	27.9
Derry township, Mifflin County .....	(U/R)	7 256	7 650	8 108	3 161	3 055	2 902	31.20	31.10	233.3	101.6
Urban part .....	(U)	3 563	(X)	(X)	1 579	(X)	(X)	2.36	2.36	1 507.8	668.2
Rural part .....	(R)	3 693	(X)	(X)	1 582	(X)	(X)	28.84	28.74	128.5	55.0
Derry township, Montour County .....	(R)	1 215	1 272	1 061	494	471	389	16.35	16.11	75.4	30.7
Derry borough, Westmoreland County .	(U)	2 991	2 950	3 072	1 317	1 320	1 197	0.83	0.81	3 696.5	1 627.7
Derry township, Westmoreland County .....	(U/R)	14 726	15 446	16 193	6 200	6 039	5 487	97.36	95.84	153.6	64.7
Urban part .....	(U)	8 397	(X)	(X)	3 543	(X)	(X)	11.06	11.03	761.1	321.1
Rural part .....	(R)	6 329	(X)	(X)	2 657	(X)	(X)	86.30	84.81	74.6	31.3
Devon-Berwyn CDP, Chester County ..	(U)	5 067	5 019	5 246	2 035	1 935	1 746	2.50	2.50	2 028.1	814.5
Dickinson township, Cumberland County .....	(U/R)	4 702	3 870	3 037	1 834	1 498	1 152	45.64	45.62	103.1	40.2
Urban part .....	(U)	268	(X)	(X)	93	(X)	(X)	0.28	0.28	959.4	332.9
Rural part .....	(R)	4 434	(X)	(X)	1 741	(X)	(X)	45.36	45.34	97.8	38.4
Dickson City borough, Lackawanna County .....	(U/R)	6 205	6 276	6 699	2 913	2 795	2 757	4.71	4.71	1 317.4	618.5
Urban part .....	(U)	5 812	(X)	(X)	2 743	(X)	(X)	1.55	1.55	3 759.2	1 774.2
Rural part .....	(R)	393	(X)	(X)	170	(X)	(X)	3.16	3.16	124.2	53.7
Dicksonville CDP, Indiana County .....	(R)	450	(X)	(X)	195	(X)	(X)	0.88	0.88	509.4	220.7
Dillsburg borough, York County .....	(U)	2 063	1 925	1 733	936	843	714	0.79	0.79	2 600.7	1 180.0
Dimock township, Susquehanna County .....	(R)	1 398	1 226	1 120	680	631	510	29.83	29.39	47.6	23.1
Dingman township, Pike County .....	(R)	8 788	4 591	1 855	5 689	4 181	1 387	59.92	58.17	151.1	97.8
District township, Berks County .....	(R)	1 449	1 211	1 094	548	461	400	11.65	11.65	124.4	47.0
Donaldson CDP, Schuylkill County ....	(R)	325	(X)	(X)	148	(X)	(X)	0.11	0.11	2 978.6	1 356.4
Donegal township, Butler County .....	(R)	1 722	1 563	1 540	623	534	485	23.01	22.99	74.9	27.1
Donegal township, Washington County .....	(R)	2 428	2 347	2 361	996	913	809	41.51	41.38	58.7	24.1
Donegal borough, Westmoreland County .....	(R)	165	212	212	79	81	84	0.32	0.32	519.1	248.5
Donegal township, Westmoreland County .....	(R)	2 442	2 419	2 336	1 207	1 077	1 058	49.25	49.11	49.7	24.6
Donora borough, Washington County ..	(U)	5 653	5 928	7 524	2 958	2 957	3 115	1.90	1.90	2 973.8	1 556.1
Dormont borough, Allegheny County ..	(U)	9 305	9 772	11 275	4 287	4 321	4 578	0.74	0.74	12 563.3	5 788.2
Dorrance township, Luzerne County ...	(R)	2 109	1 778	1 815	816	675	595	24.31	24.14	87.4	33.8
Douglass township, Berks County .....	(U/R)	3 327	3 570	3 128	1 239	1 228	1 062	12.76	12.72	261.6	97.4
Urban part .....	(U)	924	(X)	(X)	291	(X)	(X)	1.25	1.25	736.7	232.0
Rural part .....	(R)	2 403	(X)	(X)	948	(X)	(X)	11.51	11.46	209.6	82.7
Douglass township, Montgomery County .....	(U/R)	9 104	7 048	5 833	3 292	2 559	1 981	15.35	15.34	593.4	214.6
Urban part .....	(U)	7 857	(X)	(X)	2 869	(X)	(X)	9.84	9.83	799.0	291.8
Rural part .....	(R)	1 247	(X)	(X)	423	(X)	(X)	5.51	5.51	226.4	76.8
Dover borough, York County .....	(U)	1 815	1 884	1 910	790	767	741	0.50	0.50	3 623.6	1 577.2
Dover township, York County .....	(U/R)	18 074	15 668	12 589	7 217	5 906	4 337	42.06	42.00	430.4	171.8
Urban part .....	(U)	12 307	(X)	(X)	4 920	(X)	(X)	7.92	7.92	1 553.3	621.0
Rural part .....	(R)	5 767	(X)	(X)	2 297	(X)	(X)	34.14	34.07	169.2	67.4
Downingtown borough, Chester County .....	(U)	7 589	7 749	7 650	3 197	3 157	3 043	2.19	2.19	3 473.2	1 463.2
Doylestown borough, Bucks County ...	(U)	8 227	8 575	8 717	4 055	4 100	3 633	2.15	2.15	3 822.5	1 884.1
Doylestown township, Bucks County ..	(U/R)	17 619	14 510	11 824	6 200	4 857	3 652	15.58	15.50	1 136.7	400.0
Urban part .....	(U)	17 619	(X)	(X)	6 200	(X)	(X)	15.56	15.48	1 138.4	400.6
Rural part .....	(R)	–	(X)	(X)	–	(X)	(X)	0.02	0.02	–	–
Dravosburg borough, Allegheny County .....	(U)	2 015	2 377	2 511	1 021	1 114	1 080	1.02	1.02	1 981.8	1 004.2
Dreher township, Wayne County .....	(R)	1 280	1 020	743	931	1 003	389	14.79	14.71	87.0	63.3

**Table 6. Population and Housing Units: 1980 to 2000; and Area Measurements and Density: 2000—Con.**

[For information concerning historical counts, see "User Notes." A place or place part is designated as (U) if it has entirely urban land area, as (R) if it has entirely rural land area, or as (U/R) if it has both urban land area and rural land area. An entity shown as entirely urban (U) may have rural water area, which is not included in the total area shown. An entity with land area rounding to less than 0.01 in square miles (shown as "-") has a small amount of land area in square meters (less than 12,949 square meters). Density computed using land area. For information on nonsampling error and definitions, see text]

State Place and [in Selected States] County Subdivision	2000 urban (U) or rural (R) land area	Population			Housing units			2000 area measurements in square miles		2000 average per square mile	
		2000	1990	1980	2000	1990	1980	Total area	Land area	Population	Housing units
<b>The State—Con.</b>											
Drexel Hill CDP, Delaware County . . . .	(U)	29 364	29 744	(X)	12 328	12 257	(X)	3.22	3.22	9 113.9	3 826.3
Driftwood borough, Cameron County . .	(R)	103	116	163	88	89	93	1.88	1.79	57.5	49.1
Drumore township, Lancaster County . .	(R)	2 243	2 114	1 682	819	790	590	28.92	23.90	93.8	34.3
Dublin borough, Bucks County . . . . .	(U)	2 083	1 985	1 565	869	840	710	0.54	0.54	3 825.7	1 596.0
Dublin township, Fulton County . . . . .	(R)	1 277	1 146	1 140	592	459	458	36.94	36.92	34.6	16.0
Dublin township, Huntingdon County . .	(R)	1 280	1 119	1 017	607	515	438	36.73	36.73	34.9	16.5
DuBois city, Clearfield County . . . . .	(U)	8 123	8 286	9 290	3 956	3 858	3 856	3.35	3.34	2 429.8	1 183.4
Duboistown borough, Lycoming County . . . . .	(U)	1 280	1 201	1 218	558	503	466	0.56	0.56	2 293.5	999.8
Dudley borough, Huntingdon County . .	(R)	192	232	282	89	94	102	0.38	0.38	509.8	236.3
Dunbar borough, Fayette County . . . .	(U/R)	1 219	1 213	1 369	576	529	507	0.65	0.65	1 879.0	887.9
Urban part . . . . .	(U)	1 219	(X)	(X)	576	(X)	(X)	0.65	0.65	1 879.3	888.0
Rural part . . . . .	(R)	-	(X)	(X)	-	(X)	(X)	-	-	-	-
Dunbar township, Fayette County . . . .	(U/R)	7 562	7 460	7 605	3 152	2 912	2 688	59.53	59.08	128.0	53.3
Urban part . . . . .	(U)	4 405	(X)	(X)	1 896	(X)	(X)	12.30	12.30	358.0	154.1
Rural part . . . . .	(R)	3 157	(X)	(X)	1 256	(X)	(X)	47.22	46.78	67.5	26.8
Duncan township, Tioga County . . . . .	(R)	213	248	268	142	138	131	19.75	19.75	10.8	7.2
Duncannon borough, Perry County . . . .	(R)	1 508	1 450	1 645	714	643	707	0.42	0.42	3 566.5	1 688.7
Duncansville borough, Blair County . . .	(U)	1 238	1 309	1 355	610	599	541	0.54	0.54	2 312.5	1 139.4
Dunkard township, Greene County . . . .	(R)	2 358	2 386	2 647	1 073	972	982	31.96	31.66	74.5	33.9
Dunlevy borough, Washington County . .	(U/R)	397	417	463	193	192	201	0.58	0.50	791.3	384.7
Urban part . . . . .	(U)	335	(X)	(X)	165	(X)	(X)	0.25	0.25	1 346.6	663.3
Rural part . . . . .	(R)	62	(X)	(X)	28	(X)	(X)	0.33	0.25	245.1	110.7
Dunmore borough, Lackawanna County . . . . .	(U/R)	14 018	15 403	16 781	6 528	6 307	6 194	8.81	8.74	1 603.7	746.8
Urban part . . . . .	(U)	13 456	(X)	(X)	6 232	(X)	(X)	4.06	4.06	3 311.9	1 533.9
Rural part . . . . .	(R)	562	(X)	(X)	296	(X)	(X)	4.75	4.68	120.1	63.3
Dunnstable township, Clinton County . .	(U/R)	945	846	982	381	327	327	9.56	9.33	101.3	40.8
Urban part . . . . .	(U)	361	(X)	(X)	139	(X)	(X)	1.76	1.76	205.6	79.2
Rural part . . . . .	(R)	584	(X)	(X)	242	(X)	(X)	7.80	7.57	77.1	32.0
Dunnstown CDP, Clinton County . . . . .	(U/R)	1 365	1 486	1 486	595	611	562	0.84	0.84	1 626.9	709.2
Urban part . . . . .	(U)	1 247	(X)	(X)	540	(X)	(X)	0.52	0.52	2 402.5	1 040.4
Rural part . . . . .	(R)	118	(X)	(X)	55	(X)	(X)	0.32	0.32	368.8	171.9
Dupont borough, Luzerne County . . . . .	(U)	2 719	2 984	3 460	1 354	1 316	1 338	1.52	1.52	1 790.9	891.8
Duquesne city, Allegheny County . . . . .	(U)	7 332	8 525	10 094	3 768	4 106	4 326	1.82	1.82	4 035.0	2 073.7
Durham township, Bucks County . . . . .	(R)	1 313	1 209	915	525	485	355	9.37	9.21	142.6	57.0
Duryea borough, Luzerne County . . . . .	(U/R)	4 634	4 869	5 415	2 151	2 089	2 132	5.73	5.51	841.0	390.4
Urban part . . . . .	(U)	4 519	(X)	(X)	2 107	(X)	(X)	2.18	2.18	2 070.1	965.2
Rural part . . . . .	(R)	115	(X)	(X)	44	(X)	(X)	3.55	3.33	34.6	13.2
Dushore borough, Sullivan County . . . .	(R)	663	738	692	395	397	322	0.89	0.88	754.3	449.4
Dyberry township, Wayne County . . . . .	(U/R)	1 353	1 222	898	623	550	421	22.77	22.33	60.6	27.9
Urban part . . . . .	(U)	74	(X)	(X)	32	(X)	(X)	0.18	0.18	402.8	174.2
Rural part . . . . .	(R)	1 279	(X)	(X)	591	(X)	(X)	22.59	22.14	57.8	26.7
Eagles Mere borough, Sullivan County . . . . .	(R)	153	123	164	378	323	289	2.25	2.06	74.4	183.7
Eagleville CDP, Montgomery County . .	(U)	4 458	3 637	(X)	1 136	1 069	(X)	1.60	1.60	2 787.8	710.4
Earl township, Berks County . . . . .	(U/R)	3 050	3 016	2 607	1 202	1 108	922	13.85	13.79	221.1	87.1
Urban part . . . . .	(U)	461	(X)	(X)	183	(X)	(X)	0.56	0.56	826.1	328.0
Rural part . . . . .	(R)	2 589	(X)	(X)	1 019	(X)	(X)	13.29	13.23	195.6	77.0
Earl township, Lancaster County . . . . .	(U/R)	6 183	5 515	5 125	2 126	1 656	1 461	21.98	21.95	281.7	96.9
Urban part . . . . .	(U)	2 527	(X)	(X)	1 077	(X)	(X)	4.40	4.40	574.6	244.9
Rural part . . . . .	(R)	3 656	(X)	(X)	1 049	(X)	(X)	17.58	17.55	208.3	59.8
East Allen township, Northampton County . . . . .	(U/R)	4 903	4 572	3 605	1 907	1 637	1 199	14.43	14.43	339.9	132.2
Urban part . . . . .	(U)	2 962	(X)	(X)	1 144	(X)	(X)	3.51	3.51	844.7	326.2
Rural part . . . . .	(R)	1 941	(X)	(X)	763	(X)	(X)	10.92	10.92	177.8	69.9
East Bangor borough, Northampton County . . . . .	(U/R)	979	1 006	955	417	386	364	0.83	0.75	1 304.1	555.5
Urban part . . . . .	(U)	979	(X)	(X)	417	(X)	(X)	0.76	0.75	1 310.9	558.4
Rural part . . . . .	(R)	-	(X)	(X)	-	(X)	(X)	0.06	-	-	-
East Berlin borough, Adams County . . .	(R)	1 365	1 175	1 054	588	487	430	0.70	0.70	1 962.1	845.2
East Berwick CDP, Luzerne County . . . .	(U/R)	1 998	2 128	2 324	878	870	887	0.99	0.87	2 308.0	1 014.2
Urban part . . . . .	(U)	1 998	(X)	(X)	878	(X)	(X)	0.86	0.86	2 327.7	1 022.9
Rural part . . . . .	(R)	-	(X)	(X)	-	(X)	(X)	0.14	0.01	-	-
East Bethlehem township, Washington County . . . . .	(R)	2 524	2 799	3 353	1 210	1 271	1 337	5.34	5.11	494.0	236.8
East Bradford township, Chester County . . . . .	(U/R)	9 405	6 440	3 219	3 150	2 267	1 108	15.05	15.03	625.6	209.5
Urban part . . . . .	(U)	8 231	(X)	(X)	2 726	(X)	(X)	7.63	7.63	1 079.2	357.4
Rural part . . . . .	(R)	1 174	(X)	(X)	424	(X)	(X)	7.42	7.41	158.5	57.2
East Brady borough, Clarion County . . .	(R)	1 038	1 047	1 153	542	524	498	1.14	0.84	1 233.6	644.1

**Table 6. Population and Housing Units: 1980 to 2000; and Area Measurements and Density: 2000—Con.**

[For information concerning historical counts, see "User Notes." A place or place part is designated as (U) if it has entirely urban land area, as (R) if it has entirely rural land area, or as (U/R) if it has both urban land area and rural land area. An entity shown as entirely urban (U) may have rural water area, which is not included in the total area shown. An entity with land area rounding to less than 0.01 in square miles (shown as "-") has a small amount of land area in square meters (less than 12,949 square meters). Density computed using land area. For information on nonsampling error and definitions, see text]

State Place and [in Selected States] County Subdivision	2000 urban (U) or rural (R) land area	Population			Housing units			2000 area measurements in square miles		2000 average per square mile	
		2000	1990	1980	2000	1990	1980	Total area	Land area	Population	Housing units
<b>The State—Con.</b>											
East Brandywine township, Chester County .....	(U/R)	5 822	5 179	4 690	2 035	1 749	1 482	11.39	11.39	511.3	178.7
Urban part .....	(U)	5 559	(X)	(X)	1 958	(X)	(X)	10.22	10.22	544.0	191.6
Rural part .....	(R)	263	(X)	(X)	77	(X)	(X)	1.17	1.17	225.1	65.9
East Brunswick township, Schuylkill County .....	(R)	1 601	1 506	1 554	679	628	561	30.49	30.47	52.5	22.3
East Buffalo township, Union County ..	(U/R)	5 730	5 245	5 111	1 894	1 718	1 468	15.64	15.64	366.4	121.1
Urban part .....	(U)	4 467	(X)	(X)	1 451	(X)	(X)	3.77	3.77	1 186.3	385.4
Rural part .....	(R)	1 263	(X)	(X)	443	(X)	(X)	11.87	11.87	106.4	37.3
East Butler borough, Butler County ....	(U/R)	679	725	799	302	286	289	1.04	1.04	650.4	289.3
Urban part .....	(U)	625	(X)	(X)	280	(X)	(X)	0.75	0.75	829.8	371.7
Rural part .....	(R)	54	(X)	(X)	22	(X)	(X)	0.29	0.29	185.7	75.6
East Caln township, Chester County ..	(U/R)	2 857	2 619	2 187	1 276	1 082	803	3.69	3.63	786.6	351.3
Urban part .....	(U)	2 832	(X)	(X)	1 270	(X)	(X)	3.43	3.37	840.0	376.7
Rural part .....	(R)	25	(X)	(X)	6	(X)	(X)	0.26	0.26	95.8	23.0
East Cameron township, Northumberland County .....	(R)	686	646	660	301	257	242	11.87	11.87	57.8	25.4
East Carroll township, Cambria County .....	(U/R)	1 798	1 951	2 089	664	690	675	25.30	25.29	71.1	26.3
Urban part .....	(U)	8	(X)	(X)	5	(X)	(X)	0.30	0.30	26.4	16.5
Rural part .....	(R)	1 790	(X)	(X)	659	(X)	(X)	24.99	24.99	71.6	26.4
East Chillisquaque township, Northumberland County .....	(R)	664	679	700	276	273	257	8.08	8.08	82.2	34.1
East Cocalico township, Lancaster County .....	(U/R)	9 954	7 809	6 354	3 557	2 824	2 086	20.61	20.61	482.9	172.6
Urban part .....	(U)	7 489	(X)	(X)	2 722	(X)	(X)	7.27	7.27	1 029.7	374.3
Rural part .....	(R)	2 465	(X)	(X)	835	(X)	(X)	13.34	13.34	184.8	62.6
East Conemaugh borough, Cambria County .....	(U)	1 291	1 470	2 128	679	723	826	0.28	0.28	4 588.9	2 413.5
East Coventry township, Chester County .....	(U/R)	4 566	4 450	4 085	1 684	1 559	1 347	10.96	10.78	423.4	156.2
Urban part .....	(U)	2 944	(X)	(X)	1 059	(X)	(X)	3.81	3.81	773.7	278.3
Rural part .....	(R)	1 622	(X)	(X)	625	(X)	(X)	7.15	6.98	232.4	89.6
East Deer township, Allegheny County .....	(U/R)	1 362	1 558	1 658	682	734	721	2.62	2.31	590.3	295.6
Urban part .....	(U)	1 159	(X)	(X)	579	(X)	(X)	0.87	0.86	1 341.0	669.9
Rural part .....	(R)	203	(X)	(X)	103	(X)	(X)	1.75	1.44	140.7	71.4
East Donegal township, Lancaster County .....	(U/R)	5 405	4 484	4 063	2 010	1 563	1 399	24.10	21.82	247.7	92.1
Urban part .....	(U)	2 577	(X)	(X)	994	(X)	(X)	1.46	1.46	1 769.9	682.7
Rural part .....	(R)	2 828	(X)	(X)	1 016	(X)	(X)	22.64	20.36	138.9	49.9
East Drumore township, Lancaster County .....	(U/R)	3 535	3 225	2 496	1 079	968	734	23.22	23.22	152.2	46.5
Urban part .....	(U)	1 292	(X)	(X)	344	(X)	(X)	2.40	2.40	538.0	143.3
Rural part .....	(R)	2 243	(X)	(X)	735	(X)	(X)	20.82	20.82	107.7	35.3
East Earl township, Lancaster County ..	(U/R)	5 723	5 491	4 872	1 795	1 710	1 463	24.66	24.61	232.6	73.0
Urban part .....	(U)	1 955	(X)	(X)	672	(X)	(X)	3.23	3.23	605.0	208.0
Rural part .....	(R)	3 768	(X)	(X)	1 123	(X)	(X)	21.43	21.37	176.3	52.5
East Fairfield township, Crawford County .....	(R)	848	890	932	418	404	344	12.82	12.82	66.2	32.6
East Fallowfield township, Chester County .....	(U/R)	5 157	4 433	3 962	1 860	1 531	1 361	15.68	15.68	328.9	118.6
Urban part .....	(U)	3 996	(X)	(X)	1 431	(X)	(X)	8.24	8.24	484.9	173.6
Rural part .....	(R)	1 161	(X)	(X)	429	(X)	(X)	7.44	7.44	156.1	57.7
East Fallowfield township, Crawford County .....	(R)	1 434	1 280	1 259	467	428	409	28.09	28.04	51.1	16.7
East Finley township, Washington County .....	(R)	1 489	1 479	1 430	550	514	479	35.12	35.12	42.4	15.7
East Fork district, Potter County .....	(R)	14	15	(X)	152	154	(X)	51.05	51.05	0.3	3.0
East Franklin township, Armstrong County .....	(U/R)	3 900	3 923	3 716	1 656	1 530	1 349	31.54	30.86	126.4	53.7
Urban part .....	(U)	1 833	(X)	(X)	813	(X)	(X)	3.19	3.19	575.3	255.2
Rural part .....	(R)	2 067	(X)	(X)	843	(X)	(X)	28.35	27.67	74.7	30.5
East Goshen township, Chester County .....	(U/R)	16 824	15 138	10 021	7 496	6 535	3 945	10.16	10.13	1 660.5	739.8
Urban part .....	(U)	16 797	(X)	(X)	7 483	(X)	(X)	9.54	9.52	1 764.5	786.1
Rural part .....	(R)	27	(X)	(X)	13	(X)	(X)	0.62	0.61	44.0	21.2
East Greenville borough, Montgomery County .....	(U)	3 103	3 117	2 456	1 173	1 135	954	0.52	0.52	5 978.9	2 260.1
East Hanover township, Dauphin County .....	(U/R)	5 322	4 569	3 574	2 043	1 736	1 344	39.91	39.89	133.4	51.2
Urban part .....	(U)	608	(X)	(X)	211	(X)	(X)	0.83	0.83	736.9	255.7
Rural part .....	(R)	4 714	(X)	(X)	1 832	(X)	(X)	39.09	39.07	120.7	46.9
East Hanover township, Lebanon County .....	(U/R)	2 858	3 058	2 952	1 091	1 105	1 063	32.79	32.64	87.6	33.4
Urban part .....	(U)	57	(X)	(X)	21	(X)	(X)	0.02	0.02	3 184.7	1 173.3
Rural part .....	(R)	2 801	(X)	(X)	1 070	(X)	(X)	32.78	32.62	85.9	32.8
East Hempfield township, Lancaster County .....	(U/R)	21 399	18 597	15 152	8 761	7 446	5 882	21.15	21.15	1 011.6	414.2
Urban part .....	(U)	20 586	(X)	(X)	8 483	(X)	(X)	15.21	15.21	1 353.1	557.6
Rural part .....	(R)	813	(X)	(X)	278	(X)	(X)	5.94	5.94	136.9	46.8



**Table 6. Population and Housing Units: 1980 to 2000; and Area Measurements and Density: 2000—Con.**

[For information concerning historical counts, see "User Notes." A place or place part is designated as (U) if it has entirely urban land area, as (R) if it has entirely rural land area, or as (U/R) if it has both urban land area and rural land area. An entity shown as entirely urban (U) may have rural water area, which is not included in the total area shown. An entity with land area rounding to less than 0.01 in square miles (shown as "-") has a small amount of land area in square meters (less than 12,949 square meters). Density computed using land area. For information on nonsampling error and definitions, see text]

State Place and [in Selected States] County Subdivision	2000 urban (U) or rural (R) land area	Population			Housing units			2000 area measurements in square miles		2000 average per square mile	
		2000	1990	1980	2000	1990	1980	Total area	Land area	Population	Housing units
<b>The State—Con.</b>											
East Hopewell township, York County . . . . .	(R)	2 209	1 929	1 450	800	662	488	20.55	20.55	107.5	38.9
East Huntingdon township, Westmoreland County . . . . .	(U/R)	7 781	7 708	8 120	3 289	3 108	2 828	32.80	32.79	237.3	100.3
Urban part . . . . .	(U)	3 968	(X)	(X)	1 736	(X)	(X)	5.97	5.97	664.8	290.8
Rural part . . . . .	(R)	3 813	(X)	(X)	1 553	(X)	(X)	26.83	26.82	142.2	57.9
East Keating township, Clinton County . . . . .	(R)	24	22	33	145	159	185	51.38	50.79	0.5	2.9
East Lackawannock township, Mercer County . . . . .	(U/R)	1 701	1 606	1 709	599	581	571	21.24	21.22	80.2	28.2
Urban part . . . . .	(U)	303	(X)	(X)	86	(X)	(X)	0.39	0.39	768.9	218.2
Rural part . . . . .	(R)	1 398	(X)	(X)	513	(X)	(X)	20.84	20.83	67.1	24.6
East Lampeter township, Lancaster County . . . . .	(U/R)	13 556	11 999	9 760	5 611	4 794	3 749	20.01	19.95	679.5	281.2
Urban part . . . . .	(U)	12 202	(X)	(X)	5 150	(X)	(X)	13.28	13.28	919.2	387.9
Rural part . . . . .	(R)	1 354	(X)	(X)	461	(X)	(X)	6.74	6.68	202.8	69.1
East Lansdowne borough, Delaware County . . . . .	(U)	2 586	2 691	2 806	1 012	999	1 031	0.21	0.21	12 517.6	4 898.6
Eastlawn Gardens CDP, Northampton County . . . . .	(U/R)	2 832	1 794	1 771	1 028	703	651	1.67	1.66	1 709.6	620.6
Urban part . . . . .	(U)	2 536	(X)	(X)	929	(X)	(X)	0.79	0.79	3 230.4	1 183.4
Rural part . . . . .	(R)	296	(X)	(X)	99	(X)	(X)	0.89	0.87	339.7	113.6
East McKeesport borough, Allegheny County . . . . .	(U)	2 343	2 678	2 940	1 154	1 256	1 244	0.39	0.39	5 947.9	2 929.5
East Mahoning township, Indiana County . . . . .	(R)	1 196	1 140	977	473	430	365	31.38	31.38	38.1	15.1
East Manchester township, York County . . . . .	(U/R)	5 078	3 714	3 564	1 986	1 449	1 298	17.22	16.62	305.5	119.5
Urban part . . . . .	(U)	3 380	(X)	(X)	1 325	(X)	(X)	6.43	6.43	525.6	206.0
Rural part . . . . .	(R)	1 698	(X)	(X)	661	(X)	(X)	10.78	10.19	166.6	64.9
East Marlborough township, Chester County . . . . .	(U/R)	6 317	4 781	3 953	2 188	1 682	1 247	15.62	15.62	404.5	140.1
Urban part . . . . .	(U)	5 555	(X)	(X)	1 908	(X)	(X)	8.64	8.63	643.3	221.0
Rural part . . . . .	(R)	762	(X)	(X)	280	(X)	(X)	6.98	6.98	109.1	40.1
East Mead township, Crawford County . . . . .	(R)	1 485	1 441	1 553	608	534	561	23.43	22.85	65.0	26.6
East Nantmeal township, Chester County . . . . .	(R)	1 787	1 448	1 222	587	514	363	16.40	16.39	109.1	35.8
East Norriton township, Montgomery County . . . . .	(U)	13 211	13 324	12 711	5 310	5 201	4 443	6.09	6.08	2 172.7	873.3
East Norriton CDP, Montgomery County . . . . .	(U)	13 211	13 324	12 711	5 310	5 201	4 443	6.09	6.08	2 172.7	873.3
East Norwegian township, Schuylkill County . . . . .	(U/R)	864	991	999	383	433	398	4.07	4.07	212.4	94.1
Urban part . . . . .	(U)	758	(X)	(X)	327	(X)	(X)	0.77	0.77	987.8	426.1
Rural part . . . . .	(R)	106	(X)	(X)	56	(X)	(X)	3.30	3.30	32.1	17.0
East Nottingham township, Chester County . . . . .	(U/R)	5 516	3 841	3 111	1 837	1 288	1 063	20.06	20.03	275.3	91.7
Urban part . . . . .	(U)	3 062	(X)	(X)	1 006	(X)	(X)	6.21	6.21	492.8	161.9
Rural part . . . . .	(R)	2 454	(X)	(X)	831	(X)	(X)	13.84	13.82	177.6	60.1
Easton city, Northampton County . . . . .	(U/R)	26 263	26 276	26 027	10 545	10 309	10 083	4.65	4.26	6 168.4	2 476.7
Urban part . . . . .	(U)	26 263	(X)	(X)	10 545	(X)	(X)	4.12	4.09	6 422.6	2 578.8
Rural part . . . . .	(R)	-	(X)	(X)	-	(X)	(X)	0.53	0.17	-	-
East Penn township, Carbon County . . . . .	(U/R)	2 461	2 091	1 874	996	775	672	22.55	22.42	109.8	44.4
Urban part . . . . .	(U)	151	(X)	(X)	60	(X)	(X)	0.16	0.16	918.2	364.9
Rural part . . . . .	(R)	2 310	(X)	(X)	936	(X)	(X)	22.39	22.26	103.8	42.1
East Pennsboro township, Cumberland County . . . . .	(U/R)	18 254	15 185	13 931	7 804	6 118	5 396	10.91	10.91	1 673.9	715.6
Urban part . . . . .	(U)	17 948	(X)	(X)	7 666	(X)	(X)	8.73	8.73	2 056.0	878.2
Rural part . . . . .	(R)	306	(X)	(X)	138	(X)	(X)	2.18	2.18	140.7	63.4
East Petersburg borough, Lancaster County . . . . .	(U)	4 450	4 197	3 600	1 766	1 601	1 251	1.21	1.21	3 688.6	1 463.8
East Pikeland township, Chester County . . . . .	(U/R)	6 551	5 825	4 410	2 604	2 014	1 465	8.91	8.79	745.1	296.2
Urban part . . . . .	(U)	5 435	(X)	(X)	2 146	(X)	(X)	3.94	3.93	1 381.7	545.6
Rural part . . . . .	(R)	1 116	(X)	(X)	458	(X)	(X)	4.97	4.86	229.7	94.3
East Pittsburgh borough, Allegheny County . . . . .	(U)	2 017	2 160	2 493	1 107	1 090	1 135	0.39	0.39	5 163.5	2 833.9
East Prospect borough, York County . . . . .	(U/R)	678	558	529	272	220	206	0.35	0.35	1 918.4	769.6
Urban part . . . . .	(U)	676	(X)	(X)	271	(X)	(X)	0.34	0.34	1 987.0	796.6
Rural part . . . . .	(R)	2	(X)	(X)	1	(X)	(X)	0.01	0.01	151.5	75.7
East Providence township, Bedford County . . . . .	(R)	1 858	1 785	1 808	879	778	675	50.72	50.48	36.8	17.4
East Rochester borough, Beaver County . . . . .	(U)	623	672	789	293	294	286	0.40	0.40	1 568.3	737.6
East Rockhill township, Bucks County . . . . .	(U/R)	5 199	3 753	2 971	1 883	1 359	1 073	13.10	12.95	401.5	145.4
Urban part . . . . .	(U)	3 196	(X)	(X)	1 119	(X)	(X)	2.80	2.80	1 142.0	399.9
Rural part . . . . .	(R)	2 003	(X)	(X)	764	(X)	(X)	10.30	10.15	197.3	75.3
East Rutherford CDP, Juniata County . . . . .	(R)	185	(X)	(X)	88	(X)	(X)	0.23	0.23	811.8	386.1
East St. Clair township, Bedford County . . . . .	(R)	3 123	2 765	2 492	1 406	1 256	1 027	33.86	33.85	92.3	41.5

**Table 6. Population and Housing Units: 1980 to 2000; and Area Measurements and Density: 2000—Con.**

[For information concerning historical counts, see "User Notes." A place or place part is designated as (U) if it has entirely urban land area, as (R) if it has entirely rural land area, or as (U/R) if it has both urban land area and rural land area. An entity shown as entirely urban (U) may have rural water area, which is not included in the total area shown. An entity with land area rounding to less than 0.01 in square miles (shown as "-") has a small amount of land area in square meters (less than 12,949 square meters). Density computed using land area. For information on nonsampling error and definitions, see text]

State Place and [in Selected States] County Subdivision	2000 urban (U) or rural (R) land area	Population			Housing units			2000 area measurements in square miles		2000 average per square mile	
		2000	1990	1980	2000	1990	1980	Total area	Land area	Population	Housing units
<b>The State—Con.</b>											
East Side borough, Carbon County . . . .	(R)	290	330	302	146	149	141	1.20	1.19	242.7	122.2
East Stroudsburg borough, Monroe County . . . . .	(U)	9 888	8 781	8 039	3 331	2 993	2 590	2.87	2.87	3 445.6	1 160.7
East Taylor township, Cambria County . . . . .	(U/R)	2 726	3 073	3 276	1 128	1 201	1 144	9.25	8.96	304.1	125.9
Urban part . . . . .	(U)	1 171	(X)	(X)	498	(X)	(X)	1.64	1.64	714.6	303.9
Rural part . . . . .	(R)	1 555	(X)	(X)	630	(X)	(X)	7.61	7.32	212.3	86.0
Easttown township, Chester County . . .	(U/R)	10 270	9 570	9 064	3 862	3 491	2 937	8.23	8.22	1 248.8	469.6
Urban part . . . . .	(U)	10 174	(X)	(X)	3 820	(X)	(X)	7.62	7.62	1 335.9	501.6
Rural part . . . . .	(R)	96	(X)	(X)	42	(X)	(X)	0.61	0.61	157.9	69.1
East Union township, Schuylkill County . . . . .	(R)	1 419	1 374	1 470	731	700	628	26.03	26.00	54.6	28.1
East Uniontown CDP, Fayette County . .	(U)	2 760	2 822	2 874	1 271	1 193	1 116	2.01	2.01	1 375.7	633.5
Eastvale borough, Beaver County . . . .	(U/R)	293	328	379	133	149	145	0.12	0.09	3 424.8	1 554.6
Urban part . . . . .	(U)	293	(X)	(X)	133	(X)	(X)	0.08	0.08	3 507.8	1 592.3
Rural part . . . . .	(R)	-	(X)	(X)	-	(X)	(X)	0.04	-	-	-
East Vandergrift borough, Westmoreland County . . . . .	(U)	742	787	955	375	387	408	0.12	0.12	6 091.4	3 078.6
East Vincent township, Chester County . . . . .	(U/R)	5 493	4 161	4 739	1 960	1 550	1 360	13.69	13.53	405.9	144.8
Urban part . . . . .	(U)	3 662	(X)	(X)	1 314	(X)	(X)	4.55	4.54	806.4	289.3
Rural part . . . . .	(R)	1 831	(X)	(X)	646	(X)	(X)	9.14	8.99	203.7	71.9
East Washington borough, Washington County . . . . .	(U)	1 930	2 126	2 241	983	1 045	1 063	0.46	0.46	4 225.3	2 152.1
East Wheatfield township, Indiana County . . . . .	(R)	2 607	2 735	2 844	1 115	1 081	972	27.23	26.87	97.0	41.5
East Whiteland township, Chester County . . . . .	(U/R)	9 333	8 398	8 468	3 460	3 001	2 732	11.03	11.00	848.6	314.6
Urban part . . . . .	(U)	8 913	(X)	(X)	3 308	(X)	(X)	6.85	6.85	1 301.3	483.0
Rural part . . . . .	(R)	420	(X)	(X)	152	(X)	(X)	4.18	4.15	101.2	36.6
East York CDP, York County . . . . .	(U)	8 782	8 487	(X)	3 843	3 621	(X)	2.90	2.90	3 032.5	1 327.0
Eaton township, Wyoming County . . . .	(U/R)	1 644	1 600	1 636	842	678	631	37.32	36.19	45.4	23.3
Urban part . . . . .	(U)	136	(X)	(X)	75	(X)	(X)	0.26	0.26	532.9	293.9
Rural part . . . . .	(R)	1 508	(X)	(X)	767	(X)	(X)	37.07	35.93	42.0	21.3
Eau Claire borough, Butler County . . . .	(R)	355	371	420	143	154	159	1.37	1.37	258.4	104.1
Ebensburg borough, Cambria County . .	(U)	3 091	3 872	4 096	1 474	1 643	1 620	1.72	1.70	1 816.0	866.0
Economy borough, Beaver County . . . .	(U/R)	9 363	9 305	9 538	3 629	3 268	3 093	17.77	17.70	529.0	205.0
Urban part . . . . .	(U)	6 613	(X)	(X)	2 560	(X)	(X)	7.16	7.16	923.4	357.5
Rural part . . . . .	(R)	2 750	(X)	(X)	1 069	(X)	(X)	10.61	10.54	261.0	101.4
Eddystone borough, Delaware County . .	(U)	2 442	2 446	2 555	1 035	1 020	1 044	1.04	1.04	2 352.6	997.1
Eden township, Lancaster County . . . .	(U/R)	1 856	1 857	1 498	606	555	466	12.42	12.42	149.4	48.8
Urban part . . . . .	(U)	289	(X)	(X)	101	(X)	(X)	0.75	0.75	386.0	134.9
Rural part . . . . .	(R)	1 567	(X)	(X)	505	(X)	(X)	11.68	11.68	134.2	43.3
Edgewood borough, Allegheny County . . . . .	(U)	3 311	3 581	4 382	1 730	1 725	1 735	0.59	0.59	5 600.2	2 926.1
Edgewood CDP, Northumberland County . . . . .	(U)	2 619	2 719	3 115	1 318	1 266	1 290	0.49	0.49	5 323.1	2 678.8
Edgeworth borough, Allegheny County . . . . .	(U)	1 730	1 670	1 738	671	645	645	1.53	1.53	1 133.6	439.7
Edgmont township, Delaware County . .	(U/R)	3 918	2 735	1 410	1 515	1 265	464	9.77	9.75	401.7	155.3
Urban part . . . . .	(U)	2 424	(X)	(X)	870	(X)	(X)	2.18	2.16	1 121.9	402.7
Rural part . . . . .	(R)	1 494	(X)	(X)	645	(X)	(X)	7.60	7.59	196.8	85.0
Edinboro borough, Erie County . . . . .	(U)	6 950	7 736	6 324	2 242	2 030	1 957	2.36	2.32	3 000.6	968.0
Edwardsville borough, Luzerne County . . . . .	(U)	4 984	5 399	5 729	2 587	2 553	2 526	1.18	1.18	4 233.5	2 197.4
Ehrenfeld borough, Cambria County . .	(R)	234	307	360	97	108	125	0.41	0.39	600.5	248.9
Elco borough, Washington County . . . .	(U/R)	362	373	417	146	162	166	0.32	0.24	1 484.9	598.9
Urban part . . . . .	(U)	340	(X)	(X)	138	(X)	(X)	0.09	0.09	3 728.6	1 513.4
Rural part . . . . .	(R)	22	(X)	(X)	8	(X)	(X)	0.22	0.15	144.2	52.4
Elder township, Cambria County . . . . .	(U/R)	990	1 185	1 272	397	403	417	12.99	12.99	76.2	30.6
Urban part . . . . .	(U)	157	(X)	(X)	68	(X)	(X)	0.16	0.16	1 008.4	436.8
Rural part . . . . .	(R)	833	(X)	(X)	329	(X)	(X)	12.84	12.84	64.9	25.6
Elderton borough, Armstrong County . .	(R)	358	371	420	156	157	188	0.28	0.28	1 293.0	563.4
Eldred township, Jefferson County . . . .	(R)	1 277	1 197	1 111	873	811	769	46.56	46.56	27.4	18.7
Eldred township, Lycoming County . . . .	(R)	2 178	2 055	1 771	798	703	584	14.32	14.32	152.1	55.7
Eldred borough, McKean County . . . . .	(R)	858	869	965	405	380	396	0.88	0.88	979.3	462.3
Eldred township, McKean County . . . . .	(R)	1 696	1 768	2 146	783	745	784	39.37	39.37	43.1	19.9
Eldred township, Monroe County . . . . .	(R)	2 665	2 202	1 518	1 069	884	674	24.32	24.31	109.6	44.0
Eldred township, Schuylkill County . . . .	(R)	719	736	726	289	263	244	22.17	22.17	32.4	13.0
Eldred township, Warren County . . . . .	(R)	709	669	655	502	383	450	36.14	36.14	19.6	13.9
Elgin borough, Erie County . . . . .	(R)	236	229	235	88	81	84	1.56	1.56	150.9	56.3
Elim CDP, Cambria County . . . . .	(U)	4 175	3 861	4 669	1 669	1 641	1 603	2.00	2.00	2 082.5	832.5

**Table 6. Population and Housing Units: 1980 to 2000; and Area Measurements and Density: 2000—Con.**

[For information concerning historical counts, see "User Notes." A place or place part is designated as (U) if it has entirely urban land area, as (R) if it has entirely rural land area, or as (U/R) if it has both urban land area and rural land area. An entity shown as entirely urban (U) may have rural water area, which is not included in the total area shown. An entity with land area rounding to less than 0.01 in square miles (shown as "-") has a small amount of land area in square meters (less than 12,949 square meters). Density computed using land area. For information on nonsampling error and definitions, see text]

State Place and [in Selected States] County Subdivision	2000 urban (U) or rural (R) land area	Population			Housing units			2000 area measurements in square miles		2000 average per square mile	
		2000	1990	1980	2000	1990	1980	Total area	Land area	Population	Housing units
<b>The State—Con.</b>											
Elizabeth borough, Allegheny County ..	(U)	1 609	1 610	1 892	758	773	811	0.35	0.35	4 544.8	2 141.1
Elizabeth township, Allegheny County .	(U/R)	13 839	14 712	16 269	5 678	5 673	5 553	23.01	22.55	613.6	251.7
Urban part .....	(U)	11 843	(X)	(X)	4 846	(X)	(X)	10.13	10.13	1 169.7	478.6
Rural part .....	(R)	1 996	(X)	(X)	832	(X)	(X)	12.88	12.43	160.6	66.9
Elizabeth township, Lancaster County .	(U/R)	3 833	3 691	2 379	1 334	1 269	792	17.77	17.58	218.0	75.9
Urban part .....	(U)	1 943	(X)	(X)	637	(X)	(X)	2.47	2.47	787.4	258.2
Rural part .....	(R)	1 890	(X)	(X)	697	(X)	(X)	15.30	15.12	125.0	46.1
Elizabethtown borough, Lancaster County .....	(U)	11 887	9 952	8 233	4 483	3 785	3 040	2.61	2.60	4 567.4	1 722.5
Elizabethville borough, Dauphin County .....	(R)	1 344	1 467	1 531	617	616	616	0.54	0.54	2 476.2	1 136.8
Elk township, Chester County .....	(R)	1 485	1 129	750	527	399	270	10.23	10.23	145.2	51.5
Elk township, Clarion County .....	(U/R)	1 519	1 526	1 615	627	611	553	31.33	31.33	48.5	20.0
Urban part .....	(U)	7	(X)	(X)	3	(X)	(X)	0.01	0.01	874.3	374.7
Rural part .....	(R)	1 512	(X)	(X)	624	(X)	(X)	31.32	31.32	48.3	19.9
Elk township, Tioga County .....	(R)	51	42	46	185	173	184	74.01	73.90	0.7	2.5
Elk township, Warren County .....	(R)	551	541	435	342	291	262	43.86	41.28	13.3	8.3
Elk Creek township, Erie County .....	(U/R)	1 800	1 738	1 775	700	635	609	34.77	34.73	51.8	20.2
Urban part .....	(U)	163	(X)	(X)	71	(X)	(X)	0.25	0.25	652.6	284.3
Rural part .....	(R)	1 637	(X)	(X)	629	(X)	(X)	34.52	34.48	47.5	18.2
Elkland township, Sullivan County.....	(R)	607	565	650	503	448	419	38.70	38.49	15.8	13.1
Elkland borough, Tioga County .....	(R)	1 786	1 849	1 974	830	807	792	2.35	2.35	759.6	353.0
Elk Lick township, Somerset County...	(R)	2 293	2 313	2 293	919	890	899	57.51	56.93	40.3	16.1
Ellport borough, Lawrence County ....	(U)	1 148	1 243	1 290	501	487	474	0.43	0.43	2 642.4	1 153.2
Ellsworth borough, Washington County .....	(U)	1 083	1 048	1 228	528	493	486	0.76	0.74	1 467.7	715.6
Ellwood City borough .....	(U)	8 688	8 894	9 998	4 006	3 999	4 077	2.34	2.34	3 716.6	1 713.7
Beaver County .....	(U)	732	850	795	327	360	312	0.32	0.32	2 283.8	1 020.2
Lawrence County .....	(U)	7 956	8 044	9 203	3 679	3 639	3 765	2.02	2.02	3 944.3	1 823.9
Elmhurst township, Lackawanna County .....	(R)	838	834	953	274	261	266	1.89	1.81	462.5	151.2
Elverson borough, Chester County ....	(R)	959	470	530	460	180	193	1.00	1.00	961.2	461.1
Elysburg CDP, Northumberland County .....	(R)	2 067	1 890	1 447	909	754	570	2.92	2.92	708.4	311.5
Emigsville CDP, York County .....	(U/R)	2 467	2 580	2 413	1 086	1 091	900	1.20	1.19	2 067.9	910.3
Urban part .....	(U)	2 408	(X)	(X)	1 057	(X)	(X)	0.87	0.87	2 772.7	1 217.1
Rural part .....	(R)	59	(X)	(X)	29	(X)	(X)	0.33	0.32	181.8	89.4
Eminton borough .....	(R)	784	834	807	360	359	338	0.89	0.83	947.1	434.9
Clarion County .....	(R)	10	10	13	4	3	4	0.09	0.09	110.4	44.2
Venango County .....	(R)	774	824	794	356	356	334	0.80	0.74	1 049.9	482.9
Emmaus borough, Lehigh County .....	(U)	11 313	11 157	11 001	5 186	4 870	4 359	2.89	2.89	3 918.8	1 796.4
Emporium borough, Cameron County .	(U)	2 526	2 513	2 837	1 215	1 220	1 282	0.73	0.73	3 460.2	1 664.4
Emsworth borough, Allegheny County .	(U)	2 598	2 892	3 074	1 228	1 279	1 279	0.57	0.57	4 519.1	2 136.0
Englewood CDP, Schuylkill County ....	(U/R)	484	(X)	(X)	207	(X)	(X)	0.48	0.48	1 013.1	433.3
Urban part .....	(U)	441	(X)	(X)	184	(X)	(X)	0.19	0.19	2 376.3	991.5
Rural part .....	(R)	43	(X)	(X)	23	(X)	(X)	0.29	0.29	147.2	78.7
Enola CDP, Cumberland County .....	(U)	5 627	5 961	(X)	2 514	2 419	(X)	1.86	1.86	3 018.9	1 348.8
Enon Valley borough, Lawrence County .....	(R)	387	355	408	149	133	144	0.52	0.52	746.5	287.4
Ephrata borough, Lancaster County ...	(U)	13 213	12 133	11 095	5 672	5 047	4 403	3.61	3.60	3 672.7	1 576.6
Ephrata township, Lancaster County ..	(U/R)	8 026	7 116	4 789	2 747	2 322	1 501	16.23	16.23	494.5	169.2
Urban part .....	(U)	5 789	(X)	(X)	2 034	(X)	(X)	5.39	5.39	1 073.2	377.1
Rural part .....	(R)	2 237	(X)	(X)	713	(X)	(X)	10.84	10.84	206.4	65.8
Erie city, Erie County .....	(U/R)	103 717	108 718	119 123	44 971	45 424	46 851	27.99	21.96	4 722.9	2 047.8
Urban part .....	(U)	103 688	(X)	(X)	44 937	(X)	(X)	19.04	19.01	5 453.8	2 363.6
Rural part .....	(R)	29	(X)	(X)	34	(X)	(X)	8.95	2.95	9.8	11.5
Ernest borough, Indiana County .....	(R)	501	492	584	221	216	221	0.23	0.23	2 134.6	941.6
Espy CDP, Columbia County .....	(U/R)	1 428	1 430	1 571	690	655	655	1.09	0.92	1 547.8	747.9
Urban part .....	(U)	1 426	(X)	(X)	689	(X)	(X)	0.91	0.90	1 587.3	766.9
Rural part .....	(R)	2	(X)	(X)	1	(X)	(X)	0.18	0.02	82.7	41.3
Etna borough, Allegheny County .....	(U)	3 924	4 200	4 534	1 934	1 867	1 926	0.75	0.75	5 254.8	2 589.9
Eulalia township, Potter County .....	(R)	941	686	663	418	318	416	31.09	31.09	30.3	13.4
Evansburg CDP, Montgomery County .	(U/R)	1 536	1 047	1 027	615	390	356	1.50	1.50	1 027.4	411.3
Urban part .....	(U)	1 256	(X)	(X)	502	(X)	(X)	0.86	0.86	1 463.4	584.9
Rural part .....	(R)	280	(X)	(X)	113	(X)	(X)	0.64	0.64	439.7	177.5
Evans City borough, Butler County ....	(U)	2 009	2 054	2 299	850	861	875	0.81	0.81	2 476.1	1 047.6
Everett borough, Bedford County .....	(U)	1 905	1 777	1 828	967	904	836	1.07	1.07	1 773.4	900.2
Everson borough, Fayette County .....	(U)	842	939	1 032	385	432	404	0.22	0.22	3 869.6	1 769.4
Exeter township, Berks County .....	(U/R)	21 161	17 260	14 419	8 208	6 780	5 166	24.58	24.39	867.6	336.5
Urban part .....	(U)	18 075	(X)	(X)	7 021	(X)	(X)	11.92	11.91	1 517.6	589.5
Rural part .....	(R)	3 086	(X)	(X)	1 187	(X)	(X)	12.66	12.48	247.3	95.1

**Table 6. Population and Housing Units: 1980 to 2000; and Area Measurements and Density: 2000—Con.**

[For information concerning historical counts, see "User Notes." A place or place part is designated as (U) if it has entirely urban land area, as (R) if it has entirely rural land area, or as (U/R) if it has both urban land area and rural land area. An entity shown as entirely urban (U) may have rural water area, which is not included in the total area shown. An entity with land area rounding to less than 0.01 in square miles (shown as "—") has a small amount of land area in square meters (less than 12,949 square meters). Density computed using land area. For information on nonsampling error and definitions, see text]

State Place and [in Selected States] County Subdivision	2000 urban (U) or rural (R) land area	Population			Housing units			2000 area measurements in square miles		2000 average per square mile	
		2000	1990	1980	2000	1990	1980	Total area	Land area	Population	Housing units
<b>The State—Con.</b>											
Exeter borough, Luzerne County .....	(U/R)	5 955	5 691	5 493	2 641	2 255	2 041	4.96	4.66	1 278.4	567.0
Urban part .....	(U)	5 648	(X)	(X)	2 497	(X)	(X)	2.23	2.23	2 527.9	1 117.6
Rural part .....	(R)	307	(X)	(X)	144	(X)	(X)	2.73	2.42	126.7	59.4
Exeter township, Luzerne County .....	(U/R)	2 557	2 457	2 355	1 038	864	780	13.37	12.88	198.5	80.6
Urban part .....	(U)	51	(X)	(X)	17	(X)	(X)	0.02	0.02	2 380.4	793.5
Rural part .....	(R)	2 506	(X)	(X)	1 021	(X)	(X)	13.35	12.86	194.8	79.4
Exeter township, Wyoming County .....	(R)	748	763	640	403	362	325	3.40	3.13	239.0	128.7
Export borough, Westmoreland County .....	(U)	895	981	1 143	513	504	498	0.38	0.38	2 346.5	1 345.0
Exton CDP, Chester County .....	(U)	4 267	2 550	1 853	2 128	1 277	747	3.18	3.18	1 341.6	669.1
Eyers Grove CDP, Columbia County ..	(R)	86	(X)	(X)	34	(X)	(X)	0.21	0.21	400.1	158.2
Factoryville borough, Wyoming County .....	(U)	1 144	1 310	924	363	355	351	0.75	0.75	1 535.3	487.2
Fairchance borough, Fayette County ..	(U)	2 174	1 918	2 106	932	776	796	1.21	1.21	1 797.1	770.4
Fairdale CDP, Greene County .....	(U/R)	1 955	2 049	2 046	926	913	865	1.42	1.42	1 378.2	652.8
Urban part .....	(U)	1 948	(X)	(X)	922	(X)	(X)	1.34	1.34	1 458.6	690.4
Rural part .....	(R)	7	(X)	(X)	4	(X)	(X)	0.08	0.08	84.3	48.2
Fairfield borough, Adams County .....	(R)	486	524	591	245	226	234	0.69	0.69	708.2	357.0
Fairfield township, Crawford County ...	(R)	1 104	997	1 099	570	542	521	19.44	19.42	56.8	29.4
Fairfield township, Lycoming County ..	(U/R)	2 659	2 580	2 291	1 100	972	855	11.74	11.62	228.8	94.7
Urban part .....	(U)	591	(X)	(X)	253	(X)	(X)	1.00	1.00	593.6	254.1
Rural part .....	(R)	2 068	(X)	(X)	847	(X)	(X)	10.75	10.62	194.6	79.7
Fairfield township, Westmoreland County .....	(R)	2 536	2 276	2 260	1 141	977	880	60.81	60.52	41.9	18.9
Fairhope township, Somerset County ..	(R)	137	137	155	112	95	119	14.81	14.81	9.3	7.6
Fairless Hills CDP, Bucks County .....	(U)	8 365	9 026	(X)	3 298	3 487	(X)	1.93	1.92	4 366.4	1 721.5
Fairmount township, Luzerne County ..	(R)	1 226	1 211	1 167	598	493	499	46.29	45.60	26.9	13.1
Fairview borough, Butler County .....	(R)	220	224	226	79	81	81	0.14	0.14	1 613.5	579.4
Fairview township, Butler County .....	(R)	2 061	2 009	1 934	775	742	684	24.08	24.07	85.6	32.2
Fairview township, Erie County .....	(U/R)	10 140	7 839	7 518	3 711	2 674	2 405	29.21	29.16	347.7	127.3
Urban part .....	(U)	7 817	(X)	(X)	2 763	(X)	(X)	9.82	9.78	799.1	282.4
Rural part .....	(R)	2 323	(X)	(X)	948	(X)	(X)	19.39	19.38	119.9	48.9
Fairview township, Luzerne County ...	(U/R)	3 995	3 014	2 908	1 502	1 133	998	9.75	9.74	410.2	154.2
Urban part .....	(U)	3 678	(X)	(X)	1 369	(X)	(X)	2.20	2.20	1 671.7	622.2
Rural part .....	(R)	317	(X)	(X)	133	(X)	(X)	7.55	7.54	42.0	17.6
Fairview township, Mercer County .....	(R)	1 036	910	965	354	324	296	18.69	18.67	55.5	19.0
Fairview township, York County .....	(U/R)	14 321	13 258	11 941	5 788	5 024	4 238	35.67	35.60	402.2	162.6
Urban part .....	(U)	8 976	(X)	(X)	3 717	(X)	(X)	10.04	10.04	894.2	370.3
Rural part .....	(R)	5 345	(X)	(X)	2 071	(X)	(X)	25.63	25.57	209.1	81.0
Fairview-Ferndale CDP, Northumberland County .....	(U/R)	2 411	2 895	3 167	1 168	1 272	1 261	0.91	0.91	2 662.8	1 290.0
Urban part .....	(U)	2 401	(X)	(X)	1 163	(X)	(X)	0.77	0.77	3 111.6	1 507.2
Rural part .....	(R)	10	(X)	(X)	5	(X)	(X)	0.13	0.13	74.7	37.4
Fallowfield township, Washington County .....	(U/R)	4 461	4 972	5 439	1 878	1 927	1 948	21.32	21.28	209.6	88.2
Urban part .....	(U)	2 779	(X)	(X)	1 163	(X)	(X)	5.61	5.61	495.8	207.5
Rural part .....	(R)	1 682	(X)	(X)	715	(X)	(X)	15.72	15.68	107.3	45.6
Falls township, Bucks County .....	(U/R)	34 865	35 047	36 083	13 528	13 322	12 453	26.56	22.28	1 565.0	607.2
Urban part .....	(U)	34 713	(X)	(X)	13 467	(X)	(X)	10.71	10.52	3 299.0	1 279.8
Rural part .....	(R)	152	(X)	(X)	61	(X)	(X)	15.85	11.76	12.9	5.2
Falls township, Wyoming County .....	(R)	1 997	2 055	1 924	763	702	622	21.21	20.66	96.6	36.9
Falls Creek borough .....	(U/R)	983	1 087	1 208	445	456	467	0.95	0.95	1 030.4	466.4
Urban part .....	(U)	983	(X)	(X)	445	(X)	(X)	0.94	0.94	1 048.0	474.4
Rural part .....	(R)	—	(X)	(X)	—	(X)	(X)	0.02	0.02	—	—
Clearfield County .....	(U/R)	44	54	50	18	22	20	0.04	0.04	1 096.6	448.6
Urban part .....	(U)	44	(X)	(X)	18	(X)	(X)	0.02	0.02	1 825.7	746.9
Rural part .....	(R)	—	(X)	(X)	—	(X)	(X)	0.02	0.02	—	—
Jefferson County .....	(U)	939	1 033	1 158	427	434	447	0.91	0.91	1 027.4	467.2
Failston borough, Beaver County .....	(U)	307	392	312	136	175	124	0.45	0.45	678.7	300.7
Fannett township, Franklin County .....	(R)	2 370	2 309	2 016	1 045	1 005	857	68.43	68.42	34.6	15.3
Farmington township, Clarion County ..	(R)	1 986	1 927	1 914	1 750	1 590	1 582	62.57	62.40	31.8	28.0
Farmington township, Tioga County ...	(R)	636	644	722	305	267	242	32.01	32.01	19.9	9.5
Farmington township, Warren County ..	(R)	1 353	1 287	1 246	523	502	452	34.10	34.08	39.7	15.3
Farrell city, Mercer County .....	(U)	6 050	6 835	8 645	2 752	3 027	3 418	2.34	2.34	2 589.1	1 177.7
Fawn township, Allegheny County .....	(U/R)	2 504	2 712	2 899	1 031	1 080	993	12.92	12.92	193.8	79.8
Urban part .....	(U)	223	(X)	(X)	90	(X)	(X)	0.49	0.49	459.8	185.6
Rural part .....	(R)	2 281	(X)	(X)	941	(X)	(X)	12.43	12.43	183.4	75.7
Fawn township, York County .....	(R)	2 727	2 175	1 671	994	755	598	27.07	27.06	100.8	36.7
Fawn Grove borough, York County .....	(R)	463	489	516	198	181	181	1.60	1.60	289.2	123.7
Fayette township, Juniata County .....	(R)	3 252	3 002	2 679	1 372	1 192	1 040	39.75	39.75	81.8	34.5
Fayette City borough, Fayette County ..	(U)	714	713	788	321	340	343	0.26	0.26	2 769.2	1 245.0

**Table 6. Population and Housing Units: 1980 to 2000; and Area Measurements and Density: 2000—Con.**

[For information concerning historical counts, see "User Notes." A place or place part is designated as (U) if it has entirely urban land area, as (R) if it has entirely rural land area, or as (U/R) if it has both urban land area and rural land area. An entity shown as entirely urban (U) may have rural water area, which is not included in the total area shown. An entity with land area rounding to less than 0.01 in square miles (shown as "-") has a small amount of land area in square meters (less than 12,949 square meters). Density computed using land area. For information on nonsampling error and definitions, see text]

State Place and [in Selected States] County Subdivision	2000 urban (U) or rural (R) land area	Population			Housing units			2000 area measurements in square miles		2000 average per square mile	
		2000	1990	1980	2000	1990	1980	Total area	Land area	Population	Housing units
<b>The State—Con.</b>											
Fayetteville CDP, Franklin County . . . . .	(U/R)	2 774	3 033	3 202	1 147	1 178	1 130	3.26	3.26	851.2	352.0
Urban part . . . . .	(U)	2 450	(X)	(X)	1 010	(X)	(X)	1.73	1.73	1 419.9	585.4
Rural part . . . . .	(R)	324	(X)	(X)	137	(X)	(X)	1.53	1.53	211.3	89.3
Feasterville-Trevoze CDP, Bucks County . . . . .	(U)	6 525	6 696	(X)	2 650	2 690	(X)	1.33	1.33	4 909.4	1 993.8
Fell township, Lackawanna County . . . . .	(U/R)	2 331	2 426	2 817	1 031	1 111	1 157	15.36	15.28	152.5	67.5
Urban part . . . . .	(U)	1 670	(X)	(X)	743	(X)	(X)	2.02	2.02	826.3	367.6
Rural part . . . . .	(R)	661	(X)	(X)	288	(X)	(X)	13.34	13.26	49.8	21.7
Felton borough, York County . . . . .	(R)	449	438	483	182	157	160	0.65	0.65	688.4	279.1
Ferguson township, Centre County . . . . .	(U/R)	14 063	9 368	8 105	5 699	3 789	3 125	48.07	48.07	292.6	118.6
Urban part . . . . .	(U)	10 302	(X)	(X)	4 225	(X)	(X)	4.79	4.79	2 149.0	881.3
Rural part . . . . .	(R)	3 761	(X)	(X)	1 474	(X)	(X)	43.28	43.28	86.9	34.1
Ferguson township, Clearfield County . . . . .	(R)	410	437	411	200	188	162	23.75	23.59	17.4	8.5
Fermanagh township, Juniata County . . . . .	(U/R)	2 544	2 249	2 097	1 098	915	882	32.48	32.10	79.2	34.2
Urban part . . . . .	(U)	670	(X)	(X)	308	(X)	(X)	0.62	0.62	1 089.3	500.8
Rural part . . . . .	(R)	1 874	(X)	(X)	790	(X)	(X)	31.87	31.49	59.5	25.1
Ferndale borough, Cambria County . . . . .	(U)	1 834	2 020	2 204	849	883	887	0.35	0.35	5 198.2	2 406.3
Fernville CDP, Columbia County . . . . .	(U/R)	488	(X)	(X)	209	(X)	(X)	0.81	0.81	599.6	256.8
Urban part . . . . .	(U)	195	(X)	(X)	93	(X)	(X)	0.10	0.10	1 970.9	940.0
Rural part . . . . .	(R)	293	(X)	(X)	116	(X)	(X)	0.71	0.71	409.8	162.3
Ferway CDP, Butler County . . . . .	(U)	12 188	9 072	3 843	4 338	3 130	1 137	5.33	5.33	2 286.9	814.0
Findlay township, Allegheny County . . . . .	(U/R)	5 145	4 500	4 573	2 128	1 872	1 600	32.59	32.59	157.9	65.3
Urban part . . . . .	(U)	3 566	(X)	(X)	1 453	(X)	(X)	9.98	9.98	357.3	145.6
Rural part . . . . .	(R)	1 579	(X)	(X)	675	(X)	(X)	22.61	22.61	69.8	29.9
Findley township, Mercer County . . . . .	(U/R)	2 305	2 284	1 651	564	565	535	21.18	21.13	109.1	26.7
Urban part . . . . .	(U)	996	(X)	(X)	35	(X)	(X)	1.81	1.80	551.8	19.4
Rural part . . . . .	(R)	1 309	(X)	(X)	529	(X)	(X)	19.37	19.32	67.8	27.4
Finleyville borough, Washington County . . . . .	(U)	459	446	402	271	237	217	0.17	0.17	2 729.7	1 611.6
Fishing Creek township, Columbia County . . . . .	(R)	1 393	1 378	1 287	711	641	592	28.53	28.52	48.8	24.9
Fleetwood borough, Berks County . . . . .	(U)	4 018	3 478	3 422	1 623	1 412	1 280	1.04	1.04	3 859.7	1 559.1
Flemington borough, Clinton County . . . . .	(U)	1 319	1 321	1 416	609	586	563	0.45	0.45	2 951.0	1 362.5
Flourtown CDP, Montgomery County . . . . .	(U)	4 669	4 754	(X)	1 772	1 764	(X)	1.41	1.41	3 305.0	1 254.3
Flying Hills CDP, Berks County . . . . .	(U/R)	1 191	1 526	(X)	610	872	(X)	0.31	0.31	3 887.3	1 991.0
Urban part . . . . .	(U)	1 191	(X)	(X)	610	(X)	(X)	0.29	0.29	4 049.0	2 073.8
Rural part . . . . .	(R)	-	(X)	(X)	-	(X)	(X)	0.01	0.01	-	-
Folcroft borough, Delaware County . . . . .	(U)	6 978	7 506	8 231	2 629	2 623	2 575	1.41	1.35	5 151.6	1 940.9
Folsom CDP, Delaware County . . . . .	(U)	8 072	8 173	(X)	3 235	3 156	(X)	1.25	1.25	6 455.1	2 587.0
Ford City borough, Armstrong County . . . . .	(U)	3 451	3 413	3 923	1 713	1 701	1 727	0.71	0.71	4 864.8	2 414.8
Ford Cliff borough, Armstrong County . . . . .	(U)	412	450	516	184	184	186	0.07	0.07	5 967.3	2 665.0
Forest City borough, Susquehanna County . . . . .	(U)	1 855	1 846	1 924	937	961	949	0.91	0.90	2 053.3	1 037.2
Forest Hills borough, Allegheny County . . . . .	(U)	6 831	7 335	8 198	3 203	3 159	3 090	1.56	1.56	4 381.3	2 054.4
Forest Lake township, Susquehanna County . . . . .	(R)	1 194	1 229	1 054	592	575	488	29.87	29.75	40.1	19.9
Forks township, Northampton County . . . . .	(U/R)	8 419	5 923	4 612	3 159	2 259	1 715	12.23	12.06	698.2	262.0
Urban part . . . . .	(U)	7 526	(X)	(X)	2 797	(X)	(X)	4.99	4.99	1 508.6	560.6
Rural part . . . . .	(R)	893	(X)	(X)	362	(X)	(X)	7.24	7.07	126.3	51.2
Forks township, Sullivan County . . . . .	(R)	407	355	342	401	345	307	43.90	43.87	9.3	9.1
Forkston township, Wyoming County . . . . .	(R)	386	316	249	336	249	211	70.94	70.75	5.5	4.7
Forksville borough, Sullivan County . . . . .	(R)	147	160	137	94	102	112	1.51	1.51	97.6	62.4
Forrestville CDP, Schuylkill County . . . . .	(U/R)	431	(X)	(X)	207	(X)	(X)	0.85	0.85	505.8	242.9
Urban part . . . . .	(U)	161	(X)	(X)	75	(X)	(X)	0.10	0.10	1 537.8	716.4
Rural part . . . . .	(R)	270	(X)	(X)	132	(X)	(X)	0.75	0.75	361.2	176.6
Fort Indiantown Gap CDP, Lebanon County . . . . .	(R)	85	(X)	(X)	37	(X)	(X)	18.99	18.84	4.5	2.0
Fort Washington CDP, Montgomery County . . . . .	(U)	3 680	3 699	(X)	1 173	1 116	(X)	2.73	2.73	1 349.9	430.3
Forty Fort borough, Luzerne County . . . . .	(U/R)	4 579	5 049	5 590	2 098	2 126	2 237	1.54	1.34	3 418.3	1 566.2
Urban part . . . . .	(U)	4 572	(X)	(X)	2 096	(X)	(X)	1.33	1.33	3 431.5	1 573.1
Rural part . . . . .	(R)	7	(X)	(X)	2	(X)	(X)	0.21	0.01	973.8	278.2
Forward township, Allegheny County . . . . .	(U/R)	3 771	3 877	4 335	1 616	1 561	1 553	19.91	18.93	199.3	85.4
Urban part . . . . .	(U)	1 116	(X)	(X)	474	(X)	(X)	0.90	0.90	1 239.9	526.6
Rural part . . . . .	(R)	2 655	(X)	(X)	1 142	(X)	(X)	19.01	18.03	147.3	63.4
Forward township, Butler County . . . . .	(U/R)	2 687	2 339	2 146	1 089	1 013	797	23.45	23.33	115.2	46.7
Urban part . . . . .	(U)	116	(X)	(X)	45	(X)	(X)	0.09	0.09	1 357.6	526.6
Rural part . . . . .	(R)	2 571	(X)	(X)	1 044	(X)	(X)	23.36	23.24	110.6	44.9
Foster township, Luzerne County . . . . .	(U/R)	3 323	3 376	3 961	1 657	1 617	1 489	45.12	44.83	74.1	37.0
Urban part . . . . .	(U)	960	(X)	(X)	437	(X)	(X)	0.41	0.41	2 324.4	1 058.1
Rural part . . . . .	(R)	2 363	(X)	(X)	1 220	(X)	(X)	44.70	44.42	53.2	27.5

**Table 6. Population and Housing Units: 1980 to 2000; and Area Measurements and Density: 2000—Con.**

[For information concerning historical counts, see "User Notes." A place or place part is designated as (U) if it has entirely urban land area, as (R) if it has entirely rural land area, or as (U/R) if it has both urban land area and rural land area. An entity shown as entirely urban (U) may have rural water area, which is not included in the total area shown. An entity with land area rounding to less than 0.01 in square miles (shown as "—") has a small amount of land area in square meters (less than 12,949 square meters). Density computed using land area. For information on nonsampling error and definitions, see text]

State Place and [in Selected States] County Subdivision	2000 urban (U) or rural (R) land area	Population			Housing units			2000 area measurements in square miles		2000 average per square mile	
		2000	1990	1980	2000	1990	1980	Total area	Land area	Population	Housing units
<b>The State—Con.</b>											
Foster township, McKean County .....	(U/R)	4 566	4 691	5 106	1 947	1 925	1 858	46.41	46.41	98.4	41.9
Urban part .....	(U)	1 539	(X)	(X)	675	(X)	(X)	1.08	1.08	1 420.5	623.0
Rural part .....	(R)	3 027	(X)	(X)	1 272	(X)	(X)	45.33	45.33	66.8	28.1
Foster township, Schuylkill County .....	(U/R)	1 124	298	289	115	129	118	13.19	13.15	85.5	8.7
Urban part .....	(U)	1 068	(X)	(X)	84	(X)	(X)	1.46	1.46	733.4	57.7
Rural part .....	(R)	56	(X)	(X)	31	(X)	(X)	11.73	11.70	4.8	2.7
Foundryville CDP, Columbia County .....	(U/R)	265	(X)	(X)	107	(X)	(X)	0.71	0.71	373.9	151.0
Urban part .....	(U)	198	(X)	(X)	77	(X)	(X)	0.24	0.24	810.4	315.2
Rural part .....	(R)	67	(X)	(X)	30	(X)	(X)	0.46	0.46	144.3	64.6
Fountain Hill borough, Lehigh County .....	(U)	4 614	4 637	4 805	2 029	1 936	1 789	0.71	0.71	6 542.8	2 877.2
Fountain Springs CDP, Schuylkill County .....	(R)	100	(X)	(X)	51	(X)	(X)	0.03	0.03	3 682.9	1 878.3
Fox township, Elk County .....	(R)	3 734	3 392	3 723	1 569	1 438	1 270	67.30	67.28	55.5	23.3
Fox township, Sullivan County .....	(R)	332	300	295	561	488	506	38.60	38.49	8.6	14.6
Foxburg borough, Clarion County .....	(R)	275	262	289	116	119	124	0.44	0.32	859.3	362.5
Fox Chapel borough, Allegheny County .....	(U)	5 436	5 319	5 049	1 942	1 887	1 630	7.84	7.83	693.9	247.9
Fox Run CDP, Butler County .....	(U)	3 044	2 384	(X)	1 057	768	(X)	2.40	2.40	1 266.5	439.8
Frackville borough, Schuylkill County .....	(U)	4 361	4 700	5 308	2 094	2 049	2 116	0.60	0.60	7 309.8	3 509.9
Frailey township, Schuylkill County .....	(R)	416	518	465	187	209	185	9.17	9.14	45.5	20.5
Franconia township, Montgomery County .....	(U/R)	11 523	7 236	6 545	4 236	2 394	2 031	13.85	13.83	833.1	306.2
Urban part .....	(U)	10 896	(X)	(X)	4 009	(X)	(X)	11.92	11.91	914.8	336.6
Rural part .....	(R)	627	(X)	(X)	227	(X)	(X)	1.93	1.92	326.4	118.2
Frankfort Springs borough, Beaver County .....	(R)	130	134	187	51	49	59	0.25	0.25	520.4	204.1
Franklin township, Adams County .....	(U/R)	4 590	4 086	3 692	1 824	1 790	1 542	68.78	68.42	67.1	26.7
Urban part .....	(U)	31	(X)	(X)	14	(X)	(X)	0.05	0.05	611.8	276.3
Rural part .....	(R)	4 559	(X)	(X)	1 810	(X)	(X)	68.73	68.37	66.7	26.5
Franklin township, Beaver County .....	(U/R)	4 307	3 821	3 772	1 715	1 570	1 460	17.82	17.62	244.5	97.3
Urban part .....	(U)	2 364	(X)	(X)	917	(X)	(X)	2.39	2.39	988.8	383.5
Rural part .....	(R)	1 943	(X)	(X)	798	(X)	(X)	15.43	15.23	127.6	52.4
Franklin township, Bradford County .....	(R)	698	557	559	378	331	276	33.70	33.57	20.8	11.3
Franklin township, Butler County .....	(U/R)	2 292	2 156	2 254	912	806	754	22.40	20.77	110.3	43.9
Urban part .....	(U)	765	(X)	(X)	318	(X)	(X)	1.89	1.88	406.2	168.9
Rural part .....	(R)	1 527	(X)	(X)	594	(X)	(X)	20.51	18.89	80.8	31.4
Franklin borough, Cambria County .....	(U)	442	565	559	228	263	236	0.55	0.55	798.7	412.0
Franklin township, Carbon County .....	(U/R)	4 243	3 706	3 402	1 819	1 442	1 250	15.10	14.56	291.4	124.9
Urban part .....	(U)	2 103	(X)	(X)	909	(X)	(X)	2.11	2.11	996.2	430.6
Rural part .....	(R)	2 140	(X)	(X)	910	(X)	(X)	12.99	12.45	171.9	73.1
Franklin township, Chester County .....	(U/R)	3 850	2 779	1 920	1 237	942	649	13.25	13.25	290.7	93.4
Urban part .....	(U)	948	(X)	(X)	302	(X)	(X)	2.25	2.25	421.3	134.2
Rural part .....	(R)	2 902	(X)	(X)	935	(X)	(X)	11.00	11.00	263.9	85.0
Franklin township, Columbia County .....	(R)	597	624	541	267	258	233	13.48	13.17	45.3	20.3
Franklin township, Erie County .....	(R)	1 609	1 429	1 301	569	513	441	28.82	28.79	55.9	19.8
Franklin township, Fayette County .....	(U/R)	2 628	2 640	2 756	1 072	1 047	1 011	29.84	29.63	88.7	36.2
Urban part .....	(U)	5	(X)	(X)	2	(X)	(X)	—	—	1 858.5	743.4
Rural part .....	(R)	2 623	(X)	(X)	1 070	(X)	(X)	29.84	29.62	88.5	36.1
Franklin township, Greene County .....	(U/R)	7 694	5 562	4 901	2 291	2 149	1 774	40.92	40.89	188.2	56.0
Urban part .....	(U)	4 304	(X)	(X)	1 103	(X)	(X)	1.76	1.76	2 440.5	625.4
Rural part .....	(R)	3 390	(X)	(X)	1 188	(X)	(X)	39.16	39.12	86.6	30.4
Franklin township, Huntingdon County .....	(R)	447	466	464	238	231	202	31.70	31.70	14.1	7.5
Franklin township, Luzerne County .....	(U/R)	1 601	1 414	1 473	679	541	520	13.05	12.72	125.9	53.4
Urban part .....	(U)	143	(X)	(X)	83	(X)	(X)	0.28	0.28	504.5	292.8
Rural part .....	(R)	1 458	(X)	(X)	596	(X)	(X)	12.77	12.43	117.3	47.9
Franklin township, Lycoming County .....	(R)	915	914	819	396	352	321	24.46	24.46	37.4	16.2
Franklin township, Snyder County .....	(R)	2 094	2 158	2 105	904	847	756	28.46	28.45	73.6	31.8
Franklin township, Susquehanna County .....	(R)	938	913	751	484	465	328	23.95	23.83	39.4	20.3
Franklin city, Venango County .....	(U/R)	7 212	7 329	8 146	3 281	3 430	3 541	4.70	4.62	1 560.2	709.8
Urban part .....	(U)	7 212	(X)	(X)	3 281	(X)	(X)	3.87	3.87	1 861.2	846.7
Rural part .....	(R)	—	(X)	(X)	—	(X)	(X)	0.83	0.75	—	—
Franklin township, York County .....	(U/R)	4 515	3 852	2 830	1 769	1 447	998	19.18	19.13	236.0	92.5
Urban part .....	(U)	1 769	(X)	(X)	784	(X)	(X)	2.55	2.54	695.3	308.2
Rural part .....	(R)	2 746	(X)	(X)	985	(X)	(X)	16.63	16.59	165.6	59.4
Franklin Park borough, Allegheny County .....	(U/R)	11 364	10 109	6 135	3 973	3 420	1 972	13.59	13.58	836.5	292.5
Urban part .....	(U)	10 318	(X)	(X)	3 533	(X)	(X)	8.69	8.69	1 187.7	406.7
Rural part .....	(R)	1 046	(X)	(X)	440	(X)	(X)	4.90	4.90	213.6	89.8
Franklintown borough, York County .....	(U/R)	532	373	280	222	161	111	0.25	0.25	2 154.3	899.0
Urban part .....	(U)	499	(X)	(X)	209	(X)	(X)	0.12	0.12	4 037.0	1 690.9
Rural part .....	(R)	33	(X)	(X)	13	(X)	(X)	0.12	0.12	267.5	105.4
Frankstown township, Blair County .....	(U/R)	7 694	7 243	6 363	3 036	2 807	2 380	49.12	48.67	158.1	62.4
Urban part .....	(U)	4 406	(X)	(X)	1 755	(X)	(X)	4.36	4.36	1 009.6	402.2
Rural part .....	(R)	3 288	(X)	(X)	1 281	(X)	(X)	44.76	44.31	74.2	28.9

**Table 6. Population and Housing Units: 1980 to 2000; and Area Measurements and Density: 2000—Con.**

[For information concerning historical counts, see "User Notes." A place or place part is designated as (U) if it has entirely urban land area, as (R) if it has entirely rural land area, or as (U/R) if it has both urban land area and rural land area. An entity shown as entirely urban (U) may have rural water area, which is not included in the total area shown. An entity with land area rounding to less than 0.01 in square miles (shown as "-") has a small amount of land area in square meters (less than 12,949 square meters). Density computed using land area. For information on nonsampling error and definitions, see text]

State Place and [in Selected States] County Subdivision	2000 urban (U) or rural (R) land area	Population			Housing units			2000 area measurements in square miles		2000 average per square mile	
		2000	1990	1980	2000	1990	1980	Total area	Land area	Population	Housing units
<b>The State—Con.</b>											
Frazier township, Allegheny County . . . . .	(U/R)	1 286	1 388	1 509	569	576	536	9.37	9.37	137.2	60.7
Urban part . . . . .	(U)	66	(X)	(X)	25	(X)	(X)	0.16	0.16	415.5	157.4
Rural part . . . . .	(R)	1 220	(X)	(X)	544	(X)	(X)	9.22	9.22	132.4	59.0
Fredericksburg CDP, Crawford											
County . . . . .	(U/R)	1 140	1 269	1 202	553	584	469	3.90	3.90	292.3	141.8
Urban part . . . . .	(U)	978	(X)	(X)	470	(X)	(X)	3.32	3.32	294.7	141.6
Rural part . . . . .	(R)	162	(X)	(X)	83	(X)	(X)	0.58	0.58	278.2	142.5
Fredericksburg CDP, Lebanon County .	(R)	987	2 338	(X)	407	880	(X)	1.97	1.97	501.5	206.8
Fredericktown-Millsboro CDP, Washington County . . . . .	(R)	1 094	1 237	(X)	510	577	(X)	1.75	1.75	624.3	291.0
Fredonia borough, Mercer County . . . .	(R)	652	683	712	272	269	259	0.40	0.40	1 641.3	684.7
Freeburg borough, Snyder County . . . .	(R)	584	640	643	248	252	240	0.28	0.28	2 066.6	877.6
Freedom township, Adams County . . . . .	(R)	844	692	650	376	276	251	13.92	13.90	60.7	27.0
Freedom borough, Beaver County . . . . .	(U)	1 763	1 897	2 272	731	774	849	0.59	0.59	2 984.4	1 237.4
Freedom township, Blair County . . . . .	(U/R)	3 261	2 959	3 060	1 324	1 162	1 023	17.39	17.39	187.6	76.2
Urban part . . . . .	(U)	1 449	(X)	(X)	593	(X)	(X)	1.27	1.27	1 142.7	467.6
Rural part . . . . .	(R)	1 812	(X)	(X)	731	(X)	(X)	16.12	16.12	112.4	45.4
Freehold township, Warren County . . . .	(R)	1 402	1 318	1 253	531	490	452	35.62	35.58	39.4	14.9
Freeland borough, Luzerne County . . . .	(U)	3 643	3 909	4 285	1 847	1 754	1 805	0.70	0.70	5 230.0	2 651.6
Freemansburg borough, Northampton County . . . . .	(U/R)	1 897	1 946	1 879	721	930	699	0.76	0.73	2 600.5	988.4
Urban part . . . . .	(U)	1 897	(X)	(X)	721	(X)	(X)	0.73	0.73	2 606.2	990.5
Rural part . . . . .	(R)	-	(X)	(X)	-	(X)	(X)	0.04	-	-	-
Freeport borough, Armstrong County . . .	(U)	1 962	1 983	2 381	944	925	1 009	1.17	1.16	1 697.9	816.9
Freeport township, Greene County . . . .	(R)	302	327	405	142	144	150	8.66	8.66	34.9	16.4
French Creek township, Mercer County . . . . .	(R)	764	789	765	309	378	346	20.84	20.72	36.9	14.9
Frenchcreek township, Venango County . . . . .	(U/R)	1 605	1 676	2 076	788	738	902	29.53	29.33	54.7	26.9
Urban part . . . . .	(U)	40	(X)	(X)	13	(X)	(X)	0.01	0.01	4 106.5	1 334.6
Rural part . . . . .	(R)	1 565	(X)	(X)	775	(X)	(X)	29.52	29.32	53.4	26.4
Friedens CDP, Somerset County . . . . .	(U/R)	1 673	1 576	1 065	682	569	383	3.14	3.14	533.1	217.3
Urban part . . . . .	(U)	1 008	(X)	(X)	415	(X)	(X)	0.59	0.59	1 702.2	700.8
Rural part . . . . .	(R)	665	(X)	(X)	267	(X)	(X)	2.55	2.55	261.2	104.9
Friedensburg CDP, Schuylkill County . .	(U/R)	828	(X)	(X)	414	(X)	(X)	1.57	1.57	527.2	263.6
Urban part . . . . .	(U)	100	(X)	(X)	47	(X)	(X)	0.05	0.05	2 186.2	1 027.5
Rural part . . . . .	(R)	728	(X)	(X)	367	(X)	(X)	1.52	1.52	477.5	240.7
Friendsville borough, Susquehanna County . . . . .	(R)	91	102	72	45	42	32	1.47	1.47	62.0	30.7
Fullerton CDP, Lehigh County . . . . .	(U)	14 268	13 127	8 055	6 484	6 054	3 291	3.74	3.74	3 815.5	1 733.9
Fulton township, Lancaster County . . . .	(R)	2 826	2 688	2 229	1 043	1 006	826	29.31	25.91	109.1	40.3
Gaines township, Tioga County . . . . .	(R)	553	601	584	752	570	521	48.72	48.70	11.4	15.4
Galeton borough, Potter County . . . . .	(R)	1 325	1 370	1 462	608	637	642	0.71	0.70	1 893.8	869.0
Gallagher township, Clinton County . . .	(R)	340	213	194	328	194	205	53.57	53.57	6.3	6.1
Gallitzin borough, Cambria County . . . .	(U)	1 756	2 003	2 315	763	845	870	0.73	0.73	2 396.0	1 041.1
Gallitzin township, Cambria County . . . .	(U/R)	1 310	1 289	1 250	471	445	409	16.97	16.97	77.2	27.8
Urban part . . . . .	(U)	94	(X)	(X)	30	(X)	(X)	0.14	0.14	655.3	209.1
Rural part . . . . .	(R)	1 216	(X)	(X)	441	(X)	(X)	16.82	16.82	72.3	26.2
Gamble township, Lycoming County . . . .	(R)	854	744	676	382	339	311	46.15	45.52	18.8	8.4
Gap CDP, Lancaster County . . . . .	(U/R)	1 611	1 226	(X)	597	490	(X)	2.79	2.79	576.5	213.6
Urban part . . . . .	(U)	1 092	(X)	(X)	426	(X)	(X)	0.80	0.80	1 370.0	534.4
Rural part . . . . .	(R)	519	(X)	(X)	171	(X)	(X)	2.00	2.00	259.8	85.6
Garden View CDP, Lycoming County . . . .	(U)	2 679	2 687	2 777	1 269	1 159	1 100	1.03	1.03	2 602.1	1 232.6
Garrett borough, Somerset County . . . .	(R)	449	520	563	180	218	227	0.74	0.74	606.3	243.0
Gaskill township, Jefferson County . . . .	(R)	671	674	671	327	289	284	21.53	21.52	31.2	15.2
Gastonville CDP, Washington County . . .	(U)	3 002	3 090	(X)	1 269	1 249	(X)	2.75	2.75	1 091.1	461.2
Geistown borough, Cambria County . . . .	(U)	2 555	2 750	3 304	1 160	1 135	1 257	1.08	1.08	2 364.1	1 073.3
Genesee township, Potter County . . . . .	(R)	789	803	875	438	437	438	36.03	36.02	21.9	12.2
Geneva CDP, Crawford County . . . . .	(R)	115	(X)	(X)	50	(X)	(X)	0.22	0.22	529.2	230.1
Georges township, Fayette County . . . .	(U/R)	6 752	6 525	7 138	2 749	2 522	2 454	47.96	47.93	140.9	57.4
Urban part . . . . .	(U)	1 338	(X)	(X)	555	(X)	(X)	2.07	2.07	647.6	268.6
Rural part . . . . .	(R)	5 414	(X)	(X)	2 194	(X)	(X)	45.89	45.86	118.0	47.8
Georgetown borough, Beaver County . . .	(R)	182	194	231	70	75	76	0.27	0.18	1 010.6	388.7
German township, Fayette County . . . . .	(U/R)	5 595	5 596	5 900	2 333	2 211	2 066	33.72	33.33	167.9	70.0
Urban part . . . . .	(U)	1 194	(X)	(X)	517	(X)	(X)	1.42	1.42	838.2	363.0
Rural part . . . . .	(R)	4 401	(X)	(X)	1 816	(X)	(X)	32.30	31.91	137.9	56.9
Germany township, Adams County . . . . .	(U/R)	2 269	1 949	1 652	788	681	527	10.92	10.92	207.8	72.2
Urban part . . . . .	(U)	502	(X)	(X)	161	(X)	(X)	0.86	0.86	585.2	187.7
Rural part . . . . .	(R)	1 767	(X)	(X)	627	(X)	(X)	10.07	10.06	175.6	62.3
Gettysburg borough, Adams County . . . .	(U)	7 490	7 025	7 194	2 759	2 812	2 633	1.65	1.64	4 562.3	1 680.6
Gibson township, Cameron County . . . . .	(R)	222	215	214	578	526	487	95.25	94.50	2.3	6.1

**Table 6. Population and Housing Units: 1980 to 2000; and Area Measurements and Density: 2000—Con.**

[For information concerning historical counts, see "User Notes." A place or place part is designated as (U) if it has entirely urban land area, as (R) if it has entirely rural land area, or as (U/R) if it has both urban land area and rural land area. An entity shown as entirely urban (U) may have rural water area, which is not included in the total area shown. An entity with land area rounding to less than 0.01 in square miles (shown as "-") has a small amount of land area in square meters (less than 12,949 square meters). Density computed using land area. For information on nonsampling error and definitions, see text]

State Place and [in Selected States] County Subdivision	2000 urban (U) or rural (R) land area	Population			Housing units			2000 area measurements in square miles		2000 average per square mile	
		2000	1990	1980	2000	1990	1980	Total area	Land area	Population	Housing units
<b>The State—Con.</b>											
Gibson township, Susquehanna County .....	(R)	1 129	1 015	869	590	534	402	32.02	31.72	35.6	18.6
Gilberton borough, Schuylkill County ..	(U)	867	953	1 096	474	480	509	1.46	1.43	608.3	332.6
Gilbertsville CDP, Montgomery County .....	(U)	4 242	3 994	3 160	1 668	1 519	1 131	3.37	3.37	1 258.7	494.9
Gilmore township, Greene County ....	(R)	295	365	356	153	162	149	21.69	21.69	13.6	7.1
Gilpin township, Armstrong County ....	(U/R)	2 587	2 804	2 967	1 114	1 245	1 138	17.14	16.48	157.0	67.6
Urban part .....	(U)	255	(X)	(X)	121	(X)	(X)	0.19	0.19	1 368.2	649.2
Rural part .....	(R)	2 332	(X)	(X)	993	(X)	(X)	16.96	16.29	143.1	60.9
Girard township, Clearfield County ....	(R)	674	630	691	496	397	375	63.63	63.36	10.6	7.8
Girard borough, Erie County .....	(U)	3 164	2 879	2 615	1 269	1 162	1 045	2.35	2.35	1 345.0	539.4
Girard township, Erie County .....	(U/R)	5 133	4 722	4 306	2 073	1 896	1 609	31.82	31.77	161.6	65.2
Urban part .....	(U)	2 302	(X)	(X)	974	(X)	(X)	2.53	2.53	911.1	385.5
Rural part .....	(R)	2 831	(X)	(X)	1 099	(X)	(X)	29.29	29.24	96.8	37.6
Girardville borough, Schuylkill County .	(U)	1 742	1 889	2 268	886	885	986	0.54	0.52	3 327.4	1 692.4
Glade township, Warren County .....	(U/R)	2 319	2 372	2 512	1 071	1 068	981	36.30	35.40	65.5	30.3
Urban part .....	(U)	566	(X)	(X)	250	(X)	(X)	0.43	0.43	1 314.7	580.7
Rural part .....	(R)	1 753	(X)	(X)	821	(X)	(X)	35.87	34.97	50.1	23.5
Glasgow borough, Beaver County .....	(U/R)	63	74	106	28	30	38	0.13	0.08	778.4	345.9
Urban part .....	(U)	63	(X)	(X)	28	(X)	(X)	0.06	0.06	1 075.0	477.8
Rural part .....	(R)	-	(X)	(X)	-	(X)	(X)	0.07	0.02	-	-
Glassport borough, Allegheny County .	(U)	4 993	5 582	6 242	2 405	2 508	2 448	1.68	1.68	2 968.5	1 429.8
Glenburn CDP, Lackawanna County ..	(U/R)	1 212	1 242	(X)	503	473	(X)	4.90	4.74	255.7	106.1
Urban part .....	(U)	742	(X)	(X)	288	(X)	(X)	1.15	1.11	666.4	258.7
Rural part .....	(R)	470	(X)	(X)	215	(X)	(X)	3.75	3.63	129.6	59.3
Glenburn township, Lackawanna County .....	(U/R)	1 212	1 242	1 257	503	473	472	4.90	4.74	255.7	106.1
Urban part .....	(U)	742	(X)	(X)	288	(X)	(X)	1.15	1.11	666.4	258.7
Rural part .....	(R)	470	(X)	(X)	215	(X)	(X)	3.75	3.63	129.6	59.3
Glen Campbell borough, Indiana County .....	(R)	306	313	352	125	129	135	0.93	0.93	327.8	133.9
Glendon borough, Northampton County .....	(U/R)	367	391	354	150	152	143	0.64	0.64	573.7	234.5
Urban part .....	(U)	325	(X)	(X)	131	(X)	(X)	0.34	0.34	959.3	386.7
Rural part .....	(R)	42	(X)	(X)	19	(X)	(X)	0.30	0.30	139.6	63.1
Glenfield borough, Allegheny County ..	(U/R)	236	201	246	96	82	101	1.00	0.85	278.7	113.4
Urban part .....	(U)	194	(X)	(X)	84	(X)	(X)	0.50	0.50	389.6	168.7
Rural part .....	(R)	42	(X)	(X)	12	(X)	(X)	0.51	0.35	120.4	34.4
Glen Hope borough, Clearfield County .	(R)	149	187	206	59	63	64	2.07	2.07	72.0	28.5
Glen Lyon CDP, Luzerne County .....	(U/R)	1 881	2 082	2 352	1 089	1 041	1 053	3.41	3.34	563.5	326.3
Urban part .....	(U)	1 739	(X)	(X)	1 017	(X)	(X)	0.68	0.68	2 543.4	1 487.4
Rural part .....	(R)	142	(X)	(X)	72	(X)	(X)	2.73	2.65	53.5	27.1
Glenolden borough, Delaware County .	(U)	7 476	7 260	7 633	3 198	3 055	3 038	0.97	0.97	7 673.6	3 282.5
Glen Rock borough, York County .....	(U)	1 809	1 688	1 662	753	717	692	0.77	0.77	2 335.8	972.3
Glenside CDP, Montgomery County ...	(U)	7 914	8 704	(X)	3 181	3 204	(X)	1.27	1.27	6 217.4	2 499.1
Goldsboro borough, York County .....	(U/R)	939	458	477	365	196	191	0.41	0.41	2 306.3	896.5
Urban part .....	(U)	902	(X)	(X)	337	(X)	(X)	0.27	0.27	3 376.5	1 261.5
Rural part .....	(R)	37	(X)	(X)	28	(X)	(X)	0.14	0.14	264.3	200.0
Gordon borough, Schuylkill County ....	(R)	781	768	892	340	337	328	0.63	0.63	1 230.7	535.8
Goshen township, Clearfield County ...	(R)	496	346	492	331	261	280	49.42	49.22	10.1	6.7
Graham township, Clearfield County ..	(R)	1 236	1 231	1 211	549	447	393	30.42	30.18	40.9	18.2
Grampian borough, Clearfield County .	(R)	441	395	464	177	175	177	0.30	0.30	1 486.0	596.4
Grant township, Indiana County .....	(R)	696	729	770	347	318	312	26.99	26.99	25.8	12.9
Grantley CDP, York County .....	(U)	3 580	3 069	(X)	830	846	(X)	1.67	1.66	2 155.3	499.7
Granville township, Bradford County ...	(R)	873	837	903	363	331	331	24.75	24.72	35.3	14.7
Granville township, Mifflin County .....	(U/R)	4 895	5 090	5 116	2 110	2 069	1 871	40.90	40.16	121.9	52.5
Urban part .....	(U)	469	(X)	(X)	219	(X)	(X)	0.68	0.68	688.6	321.6
Rural part .....	(R)	4 426	(X)	(X)	1 891	(X)	(X)	40.22	39.48	112.1	47.9
Grapeville CDP, Westmoreland County .....	(U)	676	(X)	(X)	277	(X)	(X)	0.13	0.13	5 160.6	2 114.6
Gratz borough, Dauphin County .....	(R)	676	696	678	331	317	270	3.00	3.00	225.2	110.3
Gray township, Greene County .....	(R)	236	220	232	105	97	85	3.30	3.30	71.5	31.8
Great Bend borough, Susquehanna County .....	(U/R)	700	704	740	344	336	298	0.27	0.27	2 611.4	1 283.3
Urban part .....	(U)	700	(X)	(X)	344	(X)	(X)	0.26	0.26	2 643.3	1 299.0
Rural part .....	(R)	-	(X)	(X)	-	(X)	(X)	-	-	-	-
Great Bend township, Susquehanna County .....	(U/R)	1 890	1 817	1 936	859	781	697	37.04	36.32	52.0	23.7
Urban part .....	(U)	514	(X)	(X)	240	(X)	(X)	0.60	0.60	860.1	401.6
Rural part .....	(R)	1 376	(X)	(X)	619	(X)	(X)	36.44	35.72	38.5	17.3
Green township, Forest County .....	(R)	397	335	400	1 183	1 092	1 180	42.50	42.17	9.4	28.0
Green township, Indiana County .....	(R)	3 995	4 095	4 338	1 577	1 531	1 465	52.77	52.76	75.7	29.9



**Table 6. Population and Housing Units: 1980 to 2000; and Area Measurements and Density: 2000—Con.**

[For information concerning historical counts, see "User Notes." A place or place part is designated as (U) if it has entirely urban land area, as (R) if it has entirely rural land area, or as (U/R) if it has both urban land area and rural land area. An entity shown as entirely urban (U) may have rural water area, which is not included in the total area shown. An entity with land area rounding to less than 0.01 in square miles (shown as "--") has a small amount of land area in square meters (less than 12,949 square meters). Density computed using land area. For information on nonsampling error and definitions, see text]

State Place and [in Selected States] County Subdivision	2000 urban (U) or rural (R) land area	Population			Housing units			2000 area measurements in square miles		2000 average per square mile	
		2000	1990	1980	2000	1990	1980	Total area	Land area	Population	Housing units
<b>The State—Con.</b>											
Greencastle borough, Franklin County .	(U)	3 722	3 600	3 679	1 748	1 614	1 528	1.57	1.57	2 371.0	1 113.5
Greene township, Beaver County . . . . .	(R)	2 705	2 573	2 422	1 002	897	773	26.27	24.90	108.6	40.2
Greene township, Clinton County . . . . .	(R)	1 464	1 153	1 002	647	486	407	46.90	46.73	31.3	13.8
Greene township, Erie County . . . . .	(U/R)	4 768	4 959	5 238	1 784	1 676	1 579	37.64	37.53	127.0	47.5
Urban part . . . . .	(U)	433	(X)	(X)	151	(X)	(X)	0.62	0.62	694.4	242.2
Rural part . . . . .	(R)	4 335	(X)	(X)	1 633	(X)	(X)	37.02	36.91	117.5	44.2
Greene township, Franklin County . . . . .	(U/R)	12 284	11 930	11 470	5 309	4 897	4 427	56.76	56.75	216.4	93.5
Urban part . . . . .	(U)	7 027	(X)	(X)	3 184	(X)	(X)	7.62	7.62	922.6	418.1
Rural part . . . . .	(R)	5 257	(X)	(X)	2 125	(X)	(X)	49.15	49.14	107.0	43.2
Greene township, Greene County . . . . .	(R)	445	494	508	203	196	182	18.62	18.62	23.9	10.9
Greene township, Mercer County . . . . .	(R)	1 153	1 247	1 292	484	486	479	21.95	21.94	52.6	22.1
Greene township, Pike County . . . . .	(R)	3 149	2 097	1 462	2 780	2 563	1 564	61.88	60.17	52.3	46.2
Greenfield township, Blair County . . . . .	(R)	3 904	3 802	3 758	1 697	1 604	1 366	35.91	35.91	108.7	47.3
Greenfield township, Erie County . . . . .	(R)	1 909	1 770	1 677	699	624	554	34.09	33.82	56.4	20.7
Greenfield township, Lackawanna County . . . . .	(R)	1 990	1 743	1 524	983	866	863	21.44	20.82	95.6	47.2
Green Hills borough, Washington County . . . . .	(R)	18	21	18	8	9	6	0.93	0.92	19.5	8.7
Green Lane borough, Montgomery County . . . . .	(U)	584	438	542	235	169	202	0.32	0.32	1 797.3	723.2
Greensboro borough, Greene County . . . . .	(R)	295	307	377	140	147	160	0.15	0.11	2 699.1	1 280.9
Greensburg city, Westmoreland County . . . . .	(U)	15 889	16 318	17 558	7 734	7 552	7 465	4.24	4.24	3 746.1	1 823.4
Green Tree borough, Allegheny County . . . . .	(U)	4 719	4 905	5 722	2 026	1 969	2 055	2.10	2.10	2 247.7	965.0
Greenville borough, Mercer County . . . . .	(U/R)	6 380	6 734	7 730	2 723	2 859	2 973	1.95	1.95	3 276.7	1 398.5
Urban part . . . . .	(U)	6 380	(X)	(X)	2 723	(X)	(X)	1.94	1.94	3 280.9	1 400.3
Rural part . . . . .	(R)	--	(X)	(X)	--	(X)	(X)	--	--	--	--
Greenville township, Somerset County . . . . .	(R)	718	664	651	273	235	225	25.25	25.24	28.4	10.8
Greenwich township, Berks County . . . . .	(R)	3 386	2 977	2 432	1 330	1 078	895	31.26	31.26	108.3	42.5
Greenwood township, Clearfield County . . . . .	(R)	424	416	424	214	197	174	20.07	19.81	21.4	10.8
Greenwood township, Columbia County . . . . .	(R)	1 932	1 972	1 885	783	743	693	27.91	27.90	69.3	28.1
Greenwood township, Crawford County . . . . .	(R)	1 487	1 361	1 499	609	561	540	36.45	36.21	41.1	16.8
Greenwood township, Juniata County . . . . .	(R)	548	493	486	223	200	191	19.67	19.67	27.9	11.3
Greenwood township, Perry County . . . . .	(R)	1 010	943	947	409	372	355	25.37	25.21	40.1	16.2
Gregg township, Centre County . . . . .	(R)	2 119	1 805	1 778	927	776	671	45.50	45.49	46.6	20.4
Gregg township, Union County . . . . .	(U/R)	4 687	1 114	954	354	375	353	15.12	15.10	310.5	23.5
Urban part . . . . .	(U)	4 016	(X)	(X)	137	(X)	(X)	4.45	4.43	905.9	30.9
Rural part . . . . .	(R)	671	(X)	(X)	217	(X)	(X)	10.66	10.66	62.9	20.4
Grier City-Park Crest CDP, Schuylkill County . . . . .	(R)	954	(X)	(X)	413	(X)	(X)	1.73	1.72	555.9	240.6
Grindstone-Rowes Run CDP, Fayette County . . . . .	(R)	1 141	1 041	(X)	530	456	(X)	2.15	2.15	531.7	247.0
Grove township, Cameron County . . . . .	(R)	129	168	177	749	685	725	73.96	73.49	1.8	10.2
Grove City borough, Mercer County . . . . .	(U)	8 024	8 240	8 162	2 745	2 762	2 721	2.67	2.65	3 025.7	1 035.1
Grugan township, Clinton County . . . . .	(R)	52	52	46	144	133	135	69.29	68.26	0.8	2.1
Guilford CDP, Franklin County . . . . .	(U)	1 835	1 618	1 632	751	657	576	1.25	1.25	1 467.0	600.4
Guilford township, Franklin County . . . . .	(U/R)	13 100	11 893	10 567	5 130	4 372	3 646	52.58	52.56	249.2	97.6
Urban part . . . . .	(U)	5 984	(X)	(X)	2 260	(X)	(X)	5.30	5.29	1 130.8	427.1
Rural part . . . . .	(R)	7 116	(X)	(X)	2 870	(X)	(X)	47.28	47.27	150.5	60.7
Gulich township, Clearfield County . . . . .	(U/R)	1 275	1 192	1 291	616	570	559	20.07	20.06	63.6	30.7
Urban part . . . . .	(U)	3	(X)	(X)	2	(X)	(X)	0.16	0.16	19.2	12.8
Rural part . . . . .	(R)	1 272	(X)	(X)	614	(X)	(X)	19.92	19.91	63.9	30.8
Guys Mills CDP, Crawford County . . . . .	(R)	133	(X)	(X)	34	(X)	(X)	0.15	0.15	858.3	219.4
Haines township, Centre County . . . . .	(R)	1 479	1 315	1 217	669	573	547	57.78	57.78	25.6	11.6
Halfmoon township, Centre County . . . . .	(R)	2 357	1 469	717	802	503	268	22.64	22.64	104.1	35.4
Halfway House CDP, Montgomery County . . . . .	(U)	1 823	1 415	1 415	662	531	485	2.00	2.00	913.2	331.6
Halifax borough, Dauphin County . . . . .	(R)	875	911	909	419	396	369	0.34	0.34	2 578.4	1 234.7
Halifax township, Dauphin County . . . . .	(U/R)	3 329	3 449	2 943	1 327	1 411	1 081	32.11	27.91	119.3	47.5
Urban part . . . . .	(U)	167	(X)	(X)	79	(X)	(X)	0.27	0.27	625.8	296.0
Rural part . . . . .	(R)	3 162	(X)	(X)	1 248	(X)	(X)	31.84	27.65	114.4	45.1
Hallam borough, York County . . . . .	(U)	1 532	1 375	1 428	713	599	557	0.70	0.70	2 182.5	1 015.7
Hallstead borough, Susquehanna County . . . . .	(U)	1 216	1 274	1 280	544	529	468	0.40	0.40	3 052.3	1 365.5

**Table 6. Population and Housing Units: 1980 to 2000; and Area Measurements and Density: 2000—Con.**

[For information concerning historical counts, see "User Notes." A place or place part is designated as (U) if it has entirely urban land area, as (R) if it has entirely rural land area, or as (U/R) if it has both urban land area and rural land area. An entity shown as entirely urban (U) may have rural water area, which is not included in the total area shown. An entity with land area rounding to less than 0.01 in square miles (shown as "—") has a small amount of land area in square meters (less than 12,949 square meters). Density computed using land area. For information on nonsampling error and definitions, see text]

State Place and [in Selected States] County Subdivision	2000 urban (U) or rural (R) land area	Population			Housing units			2000 area measurements in square miles		2000 average per square mile	
		2000	1990	1980	2000	1990	1980	Total area	Land area	Population	Housing units
<b>The State—Con.</b>											
Hamburg borough, Berks County . . . . .	(U/R)	4 114	3 987	4 011	1 932	1 801	1 743	2.00	1.86	2 212.2	1 038.9
Urban part . . . . .	(U)	4 114	(X)	(X)	1 932	(X)	(X)	1.83	1.83	2 248.7	1 056.0
Rural part . . . . .	(R)	—	(X)	(X)	—	(X)	(X)	0.17	0.03	—	—
Hamilton township, Adams County . . . . .	(U/R)	2 044	1 760	1 692	764	632	546	13.71	13.71	149.1	55.7
Urban part . . . . .	(U)	13	(X)	(X)	6	(X)	(X)	0.12	0.12	105.7	48.8
Rural part . . . . .	(R)	2 031	(X)	(X)	758	(X)	(X)	13.58	13.58	149.5	55.8
Hamilton township, Franklin County . . . . .	(U/R)	8 949	7 745	6 504	3 612	2 980	2 266	35.68	35.68	250.8	101.2
Urban part . . . . .	(U)	4 698	(X)	(X)	1 944	(X)	(X)	4.71	4.71	996.7	412.4
Rural part . . . . .	(R)	4 251	(X)	(X)	1 668	(X)	(X)	30.97	30.97	137.3	53.9
Hamilton township, McKean County . . . . .	(R)	637	612	707	623	605	587	73.80	71.99	8.8	8.7
Hamilton township, Monroe County . . . . .	(U/R)	8 235	6 681	5 138	3 299	2 771	2 205	38.46	38.30	215.0	86.1
Urban part . . . . .	(U)	3 626	(X)	(X)	1 477	(X)	(X)	5.99	5.91	613.3	249.8
Rural part . . . . .	(R)	4 609	(X)	(X)	1 822	(X)	(X)	32.47	32.39	142.3	56.3
Hamilton township, Tioga County . . . . .	(R)	462	496	529	219	236	202	11.00	10.99	42.0	19.9
Hamiltonban township, Adams County . . . . .	(R)	2 216	1 906	1 835	898	772	668	39.25	39.18	56.6	22.9
Hamlin township, McKean County . . . . .	(R)	819	822	892	617	594	600	64.58	64.55	12.7	9.6
Hampden township, Cumberland County . . . . .	(U/R)	24 135	20 384	17 732	9 990	7 885	6 210	17.95	17.77	1 358.1	562.2
Urban part . . . . .	(U)	23 387	(X)	(X)	9 695	(X)	(X)	14.41	14.23	1 643.6	681.3
Rural part . . . . .	(R)	748	(X)	(X)	295	(X)	(X)	3.54	3.54	211.2	83.3
Hampton CDP, Adams County . . . . .	(R)	633	(X)	(X)	238	(X)	(X)	0.63	0.63	1 010.2	379.8
Hampton township, Allegheny County . . . . .	(U)	17 526	15 568	14 319	6 627	5 526	4 889	16.05	16.04	1 092.8	413.2
Hampton Township CDP, Allegheny County . . . . .	(U)	17 526	15 568	(X)	6 627	5 526	(X)	16.05	16.04	1 092.8	413.2
Hanover township, Beaver County . . . . .	(R)	3 529	3 470	3 443	1 413	1 255	1 073	45.01	44.86	78.7	31.5
Hanover township, Lehigh County . . . . .	(U)	1 913	2 033	2 223	937	889	949	4.21	4.21	454.6	222.7
Hanover township, Luzerne County . . . . .	(U/R)	11 488	12 050	12 601	5 338	5 106	4 987	19.15	18.82	610.5	283.7
Urban part . . . . .	(U)	11 324	(X)	(X)	5 278	(X)	(X)	9.24	9.24	1 224.9	570.9
Rural part . . . . .	(R)	164	(X)	(X)	60	(X)	(X)	9.91	9.57	17.1	6.3
Hanover township, Northampton County . . . . .	(U/R)	9 563	7 176	6 073	3 729	2 727	1 976	6.74	6.74	1 418.2	553.0
Urban part . . . . .	(U)	9 423	(X)	(X)	3 669	(X)	(X)	5.13	5.13	1 835.8	714.8
Rural part . . . . .	(R)	140	(X)	(X)	60	(X)	(X)	1.61	1.61	87.0	37.3
Hanover township, Washington County . . . . .	(U/R)	2 795	2 883	3 275	1 124	1 122	1 082	47.60	47.56	58.8	23.6
Urban part . . . . .	(U)	342	(X)	(X)	148	(X)	(X)	0.43	0.43	794.7	343.9
Rural part . . . . .	(R)	2 453	(X)	(X)	976	(X)	(X)	47.17	47.13	52.0	20.7
Hanover borough, York County . . . . .	(U)	14 535	14 399	14 890	6 982	6 622	6 352	3.65	3.65	3 981.7	1 912.6
Harborcreek township, Erie County . . . . .	(U/R)	15 178	15 108	14 644	5 645	5 158	4 742	34.25	34.25	443.2	164.8
Urban part . . . . .	(U)	11 314	(X)	(X)	4 218	(X)	(X)	9.07	9.07	1 246.9	464.9
Rural part . . . . .	(R)	3 864	(X)	(X)	1 427	(X)	(X)	25.17	25.17	153.5	56.7
Harford township, Susquehanna County . . . . .	(R)	1 301	1 100	1 041	743	634	492	33.27	32.86	39.6	22.6
Harleysville CDP, Montgomery County . . . . .	(U)	8 795	7 405	3 673	3 196	2 625	1 326	4.17	4.17	2 111.6	767.3
Harmar township, Allegheny County . . . . .	(U/R)	3 242	3 144	3 461	1 637	1 530	1 565	6.44	5.97	543.3	274.3
Urban part . . . . .	(U)	3 096	(X)	(X)	1 558	(X)	(X)	5.40	5.39	574.0	288.9
Rural part . . . . .	(R)	146	(X)	(X)	79	(X)	(X)	1.05	0.57	254.5	137.7
Harmonsburg CDP, Crawford County . . . . .	(U/R)	356	(X)	(X)	157	(X)	(X)	1.37	1.37	259.9	114.6
Urban part . . . . .	(U)	204	(X)	(X)	93	(X)	(X)	0.28	0.28	733.4	334.4
Rural part . . . . .	(R)	152	(X)	(X)	64	(X)	(X)	1.09	1.09	139.2	58.6
Harmony township, Beaver County . . . . .	(U)	3 373	3 694	3 977	1 509	1 534	1 471	2.87	2.87	1 176.3	526.2
Harmony borough, Butler County . . . . .	(U)	937	1 054	1 334	434	432	505	0.38	0.38	2 468.0	1 143.1
Harmony township, Forest County . . . . .	(R)	511	499	575	892	855	855	34.61	34.13	15.0	26.1
Harmony township, Susquehanna County . . . . .	(R)	558	544	506	341	345	215	31.65	31.35	17.8	10.9
Harmony Township CDP, Beaver County . . . . .	(U)	3 373	3 694	3 977	1 509	1 534	1 471	2.87	2.87	1 176.3	526.2
Harris township, Centre County . . . . .	(U/R)	4 657	4 167	3 415	1 855	1 654	1 298	31.93	31.93	145.9	58.1
Urban part . . . . .	(U)	3 040	(X)	(X)	1 193	(X)	(X)	2.17	2.17	1 398.5	548.8
Rural part . . . . .	(R)	1 617	(X)	(X)	662	(X)	(X)	29.76	29.75	54.3	22.2
Harrisburg city, Dauphin County . . . . .	(U/R)	48 950	52 376	53 264	24 314	24 590	26 034	11.44	8.11	6 035.6	2 997.9
Urban part . . . . .	(U)	48 934	(X)	(X)	24 309	(X)	(X)	6.56	6.56	7 456.9	3 704.4
Rural part . . . . .	(R)	16	(X)	(X)	5	(X)	(X)	4.88	1.55	10.3	3.2
Harrison township, Allegheny County . . . . .	(U/R)	10 934	11 763	13 252	5 246	5 300	5 306	7.73	7.27	1 503.6	721.4
Urban part . . . . .	(U)	10 929	(X)	(X)	5 243	(X)	(X)	6.76	6.76	1 617.3	775.9
Rural part . . . . .	(R)	5	(X)	(X)	3	(X)	(X)	0.97	0.51	9.7	5.8
Harrison township, Bedford County . . . . .	(R)	1 007	967	951	600	560	633	37.70	37.68	26.7	15.9
Harrison township, Potter County . . . . .	(R)	1 093	1 129	1 243	512	517	495	36.03	36.02	30.3	14.2
Harrison City CDP, Westmoreland County . . . . .	(U)	155	(X)	(X)	81	(X)	(X)	0.05	0.05	3 029.1	1 582.9
Harrison Township CDP, Allegheny County . . . . .	(U/R)	10 934	11 763	(X)	5 246	5 300	(X)	7.73	7.27	1 503.6	721.4
Urban part . . . . .	(U)	10 929	(X)	(X)	5 243	(X)	(X)	6.76	6.76	1 617.3	775.9
Rural part . . . . .	(R)	5	(X)	(X)	3	(X)	(X)	0.97	0.51	9.7	5.8

**Table 6. Population and Housing Units: 1980 to 2000; and Area Measurements and Density: 2000—Con.**

[For information concerning historical counts, see "User Notes." A place or place part is designated as (U) if it has entirely urban land area, as (R) if it has entirely rural land area, or as (U/R) if it has both urban land area and rural land area. An entity shown as entirely urban (U) may have rural water area, which is not included in the total area shown. An entity with land area rounding to less than 0.01 in square miles (shown as "–") has a small amount of land area in square meters (less than 12,949 square meters). Density computed using land area. For information on nonsampling error and definitions, see text]

State Place and [in Selected States] County Subdivision	2000 urban (U) or rural (R) land area	Population			Housing units			2000 area measurements in square miles		2000 average per square mile	
		2000	1990	1980	2000	1990	1980	Total area	Land area	Population	Housing units
<b>The State—Con.</b>											
Harrisville borough, Butler County . . . . .	(U)	883	862	1 033	346	315	355	0.82	0.82	1 079.5	423.0
Hartleton borough, Union County . . . . .	(R)	260	246	220	91	78	74	0.91	0.91	286.4	100.2
Hartley township, Union County . . . . .	(R)	1 714	1 896	1 779	1 139	1 044	791	79.70	79.57	21.5	14.3
Hartstown CDP, Crawford County . . . . .	(R)	246	(X)	(X)	111	(X)	(X)	0.88	0.87	284.1	128.2
Harveys Lake borough, Luzerne County . . . . .	(U/R)	2 888	2 746	2 318	1 735	1 685	1 677	6.37	5.35	540.1	324.5
Urban part . . . . .	(U)	1 768	(X)	(X)	1 080	(X)	(X)	2.66	1.68	1 052.8	643.1
Rural part . . . . .	(R)	1 120	(X)	(X)	655	(X)	(X)	3.71	3.67	305.4	178.6
Hasson Heights CDP, Venango County . . . . .	(U/R)	1 495	1 610	1 066	609	616	384	1.53	1.53	978.1	398.4
Urban part . . . . .	(U)	1 396	(X)	(X)	568	(X)	(X)	1.28	1.28	1 090.8	443.8
Rural part . . . . .	(R)	99	(X)	(X)	41	(X)	(X)	0.25	0.25	398.2	164.9
Hastings borough, Cambria County . . . . .	(U)	1 398	1 431	1 574	603	587	588	0.56	0.56	2 484.1	1 071.5
Hatboro borough, Montgomery County . . . . .	(U)	7 393	7 382	7 579	3 121	3 061	2 922	1.42	1.42	5 217.5	2 202.6
Hatfield borough, Montgomery County . . . . .	(U)	2 605	2 650	2 533	1 139	1 172	1 029	0.63	0.63	4 102.7	1 793.9
Hatfield township, Montgomery County . . . . .	(U/R)	16 712	15 439	13 411	6 592	6 128	5 028	9.96	9.96	1 677.6	661.7
Urban part . . . . .	(U)	16 406	(X)	(X)	6 484	(X)	(X)	8.66	8.66	1 893.5	748.3
Rural part . . . . .	(R)	306	(X)	(X)	108	(X)	(X)	1.30	1.30	235.8	83.2
Haverford township, Delaware County . . . . .	(U)	48 498	49 848	52 371	18 378	18 210	17 488	10.01	10.01	4 844.6	1 835.8
Hawley borough, Wayne County . . . . .	(R)	1 303	1 244	1 181	673	644	559	0.64	0.61	2 132.2	1 101.3
Hawthorn borough, Clarion County . . . . .	(R)	587	528	547	220	216	218	1.11	1.11	529.9	198.6
Haycock township, Bucks County . . . . .	(R)	2 191	2 165	1 750	841	791	599	21.25	20.07	109.2	41.9
Hayfield township, Crawford County . . . . .	(R)	3 092	2 937	2 969	1 249	1 155	1 042	38.93	38.87	79.6	32.1
Haysville borough, Allegheny County . . . . .	(U)	78	100	117	38	45	41	0.20	0.20	389.0	189.5
Hazle township, Luzerne County . . . . .	(U/R)	9 000	9 323	9 495	4 002	3 836	3 634	45.16	44.92	200.3	89.1
Urban part . . . . .	(U)	7 052	(X)	(X)	3 086	(X)	(X)	6.55	6.54	1 079.0	472.2
Rural part . . . . .	(R)	1 948	(X)	(X)	916	(X)	(X)	38.61	38.39	50.7	23.9
Hazleton city, Luzerne County . . . . .	(U)	23 329	24 730	27 318	11 556	11 343	11 471	5.97	5.97	3 904.6	1 934.1
Heath township, Jefferson County . . . . .	(R)	160	109	138	707	570	554	29.00	28.64	5.6	24.7
Hebron township, Potter County . . . . .	(R)	622	525	496	399	403	317	43.26	43.26	14.4	9.2
Heckscherville CDP, Schuylkill County . . . . .	(R)	76	(X)	(X)	44	(X)	(X)	0.17	0.17	450.9	261.1
Hector township, Potter County . . . . .	(R)	453	336	343	361	314	298	41.42	41.41	10.9	8.7
Hegins township, Schuylkill County . . . . .	(R)	3 519	3 561	3 562	1 540	1 464	1 343	32.02	32.01	109.9	48.1
Heidelberg borough, Allegheny County . . . . .	(U)	1 225	1 238	1 606	606	600	692	0.26	0.26	4 654.3	2 302.5
Heidelberg township, Berks County . . . . .	(U/R)	1 636	1 513	1 561	613	524	481	14.34	14.34	114.1	42.8
Urban part . . . . .	(U)	675	(X)	(X)	281	(X)	(X)	1.21	1.21	557.7	232.2
Rural part . . . . .	(R)	961	(X)	(X)	332	(X)	(X)	13.13	13.13	73.2	25.3
Heidelberg township, Lebanon County . . . . .	(R)	3 832	3 797	3 583	1 389	1 304	1 180	24.19	24.18	158.5	57.4
Heidelberg township, Lehigh County . . . . .	(U/R)	3 279	3 250	2 691	1 234	1 089	900	24.70	24.70	132.7	50.0
Urban part . . . . .	(U)	556	(X)	(X)	193	(X)	(X)	0.61	0.61	907.2	314.9
Rural part . . . . .	(R)	2 723	(X)	(X)	1 041	(X)	(X)	24.09	24.09	113.0	43.2
Heidelberg township, York County . . . . .	(U/R)	2 970	2 622	2 116	1 104	942	709	14.96	14.46	205.4	76.4
Urban part . . . . .	(U)	886	(X)	(X)	307	(X)	(X)	1.83	1.83	484.5	167.9
Rural part . . . . .	(R)	2 084	(X)	(X)	797	(X)	(X)	13.13	12.63	165.0	63.1
Heilwood CDP, Indiana County . . . . .	(R)	786	(X)	(X)	326	(X)	(X)	3.85	3.85	204.0	84.6
Hellam township, York County . . . . .	(U/R)	5 930	5 123	4 507	2 538	2 101	1 681	27.70	27.67	214.3	91.7
Urban part . . . . .	(U)	1 789	(X)	(X)	782	(X)	(X)	1.72	1.72	1 039.0	454.2
Rural part . . . . .	(R)	4 141	(X)	(X)	1 756	(X)	(X)	25.98	25.95	159.6	67.7
Hellertown borough, Northampton County . . . . .	(U)	5 606	5 662	6 025	2 570	2 476	2 376	1.34	1.34	4 180.8	1 916.6
Hemlock township, Columbia County . . . . .	(U/R)	1 874	1 546	1 579	747	619	594	17.59	17.59	106.5	42.5
Urban part . . . . .	(U)	195	(X)	(X)	93	(X)	(X)	0.10	0.10	1 970.9	940.0
Rural part . . . . .	(R)	1 679	(X)	(X)	654	(X)	(X)	17.49	17.49	96.0	37.4
Hempfield township, Mercer County . . . . .	(U/R)	4 004	3 826	4 078	1 646	1 503	1 485	14.19	14.15	283.0	116.3
Urban part . . . . .	(U)	2 115	(X)	(X)	853	(X)	(X)	2.02	2.02	1 048.4	422.8
Rural part . . . . .	(R)	1 889	(X)	(X)	793	(X)	(X)	12.16	12.13	155.7	65.4
Hempfield township, Westmoreland County . . . . .	(U/R)	40 721	42 609	43 396	16 799	16 100	15 254	76.79	76.62	531.5	219.2
Urban part . . . . .	(U)	33 928	(X)	(X)	13 791	(X)	(X)	33.13	33.05	1 026.6	417.3
Rural part . . . . .	(R)	6 793	(X)	(X)	3 008	(X)	(X)	43.66	43.57	155.9	69.0
Henderson township, Huntingdon County . . . . .	(R)	972	933	854	562	563	408	25.99	25.87	37.6	21.7
Henderson township, Jefferson County . . . . .	(R)	1 727	1 377	1 287	604	515	478	21.98	21.96	78.6	27.5
Henry Clay township, Fayette County . . . . .	(R)	1 984	1 860	1 663	1 306	1 057	1 083	53.02	51.28	38.7	25.5
Hepburn township, Lycoming County . . . . .	(U/R)	2 836	2 834	2 534	1 138	1 050	988	16.64	16.64	170.4	68.4
Urban part . . . . .	(U)	689	(X)	(X)	349	(X)	(X)	0.48	0.48	1 434.8	726.8
Rural part . . . . .	(R)	2 147	(X)	(X)	789	(X)	(X)	16.16	16.16	132.9	48.8
Hereford township, Berks County . . . . .	(R)	3 174	3 026	2 837	1 271	1 106	1 014	15.43	15.43	205.7	82.4

**Table 6. Population and Housing Units: 1980 to 2000; and Area Measurements and Density: 2000—Con.**

[For information concerning historical counts, see "User Notes." A place or place part is designated as (U) if it has entirely urban land area, as (R) if it has entirely rural land area, or as (U/R) if it has both urban land area and rural land area. An entity shown as entirely urban (U) may have rural water area, which is not included in the total area shown. An entity with land area rounding to less than 0.01 in square miles (shown as "—") has a small amount of land area in square meters (less than 12,949 square meters). Density computed using land area. For information on nonsampling error and definitions, see text]

State Place and [in Selected States] County Subdivision	2000 urban (U) or rural (R) land area	Population			Housing units			2000 area measurements in square miles		2000 average per square mile	
		2000	1990	1980	2000	1990	1980	Total area	Land area	Population	Housing units
<b>The State—Con.</b>											
Herminie CDP, Westmoreland County .	(U)	856	(X)	(X)	402	(X)	(X)	0.24	0.24	3 507.7	1 647.3
Hermitage city, Mercer County .....	(U/R)	16 157	15 260	(X)	7 104	6 336	(X)	29.58	29.47	548.3	241.1
Urban part .....	(U)	11 894	(X)	(X)	5 331	(X)	(X)	10.35	10.33	1 151.6	516.1
Rural part .....	(R)	4 263	(X)	(X)	1 773	(X)	(X)	19.23	19.14	222.7	92.6
Herndon borough, Northumberland County .....	(R)	383	422	483	192	192	204	1.78	0.80	477.6	239.4
Herrick township, Bradford County ....	(R)	676	647	601	309	290	244	22.67	22.54	30.0	13.7
Herrick township, Susquehanna County .....	(R)	599	563	457	685	523	519	24.96	24.65	24.3	27.8
Hershey CDP, Dauphin County .....	(U/R)	12 771	11 860	13 249	5 887	5 490	5 006	14.45	14.41	886.5	408.7
Urban part .....	(U)	12 012	(X)	(X)	5 603	(X)	(X)	5.33	5.33	2 251.8	1 050.3
Rural part .....	(R)	759	(X)	(X)	284	(X)	(X)	9.12	9.07	83.7	31.3
Hickory township, Forest County .....	(R)	525	513	560	1 017	1 010	1 046	37.85	37.48	14.0	27.1
Hickory township, Lawrence County ...	(U/R)	2 356	2 317	2 456	982	947	870	16.09	16.08	146.5	61.1
Urban part .....	(U)	54	(X)	(X)	23	(X)	(X)	0.03	0.03	1 619.1	689.6
Rural part .....	(R)	2 302	(X)	(X)	959	(X)	(X)	16.06	16.04	143.5	59.8
Highland township, Adams County ....	(R)	825	821	717	330	304	260	12.14	12.14	68.0	27.2
Highland township, Chester County ...	(R)	1 125	1 199	1 244	459	442	414	17.22	17.22	65.3	26.7
Highland township, Clarion County ....	(R)	633	573	551	365	361	309	19.31	18.95	33.4	19.3
Highland township, Elk County .....	(R)	509	551	672	651	676	638	86.97	86.90	5.9	7.5
Highland Park CDP, Mifflin County ....	(U)	1 446	1 583	1 879	624	642	665	0.74	0.74	1 958.7	845.3
Highspire borough, Dauphin County ...	(U)	2 720	2 668	2 959	1 373	1 253	1 265	0.74	0.72	3 762.6	1 899.3
Hillier CDP, Fayette County .....	(U/R)	1 234	1 401	1 577	567	594	607	1.57	1.52	813.4	373.8
Urban part .....	(U)	1 232	(X)	(X)	566	(X)	(X)	1.46	1.46	846.5	388.9
Rural part .....	(R)	2	(X)	(X)	1	(X)	(X)	0.11	0.06	32.4	16.2
Hillsgrove township, Sullivan County ..	(R)	265	337	258	340	338	311	28.43	28.42	9.3	12.0
Hilltown township, Bucks County .....	(U/R)	12 102	10 582	9 326	4 370	3 659	3 099	26.91	26.91	449.7	162.4
Urban part .....	(U)	6 784	(X)	(X)	2 443	(X)	(X)	6.46	6.46	1 050.6	378.3
Rural part .....	(R)	5 318	(X)	(X)	1 927	(X)	(X)	20.45	20.45	260.0	94.2
Hokendauqua CDP, Lehigh County ...	(U)	3 411	3 413	(X)	1 444	1 379	(X)	1.10	1.10	3 095.5	1 310.4
Hollenback township, Luzerne County .	(R)	1 243	1 202	1 006	466	407	331	15.58	15.58	79.8	29.9
Holidaysburg borough, Blair County ...	(U)	5 368	5 624	5 892	2 392	2 395	2 305	2.37	2.37	2 261.0	1 007.5
Homeacre-Lyndora CDP, Butler County .....	(U/R)	6 685	7 511	8 333	3 260	3 283	3 111	6.68	6.68	1 001.2	488.3
Urban part .....	(U)	6 685	(X)	(X)	3 260	(X)	(X)	6.67	6.67	1 001.8	488.5
Rural part .....	(R)	—	(X)	(X)	—	(X)	(X)	—	—	—	—
Homer township, Potter County .....	(R)	390	216	187	242	161	152	31.92	31.92	12.2	7.6
Homer City borough, Indiana County ..	(U)	1 844	1 809	2 248	869	845	921	0.56	0.56	3 298.3	1 554.4
Homestead borough, Allegheny County .....	(U)	3 569	4 179	5 092	2 071	2 370	2 692	0.57	0.57	6 281.6	3 645.0
Hometown CDP, Schuylkill County .....	(U/R)	1 399	1 545	1 346	600	590	490	1.98	1.98	706.3	302.9
Urban part .....	(U)	1 326	(X)	(X)	562	(X)	(X)	0.98	0.98	1 355.0	574.3
Rural part .....	(R)	73	(X)	(X)	38	(X)	(X)	1.00	1.00	72.8	37.9
Homewood borough, Beaver County ..	(U/R)	147	162	188	62	64	78	0.17	0.17	855.1	360.7
Urban part .....	(U)	146	(X)	(X)	61	(X)	(X)	0.16	0.16	929.8	388.5
Rural part .....	(R)	1	(X)	(X)	1	(X)	(X)	0.01	0.01	67.2	67.2
Honesdale borough, Wayne County ...	(U/R)	4 874	4 972	5 128	2 414	2 313	2 211	4.17	4.12	1 182.9	585.8
Urban part .....	(U)	4 584	(X)	(X)	2 274	(X)	(X)	2.65	2.65	1 729.4	857.9
Rural part .....	(R)	290	(X)	(X)	140	(X)	(X)	1.52	1.47	197.3	95.2
Honey Brook borough, Chester County .....	(R)	1 287	1 184	1 164	500	486	454	0.49	0.49	2 616.7	1 016.6
Honey Brook township, Chester County .....	(U/R)	6 278	5 449	4 128	2 134	1 802	1 264	25.40	25.11	250.0	85.0
Urban part .....	(U)	1 369	(X)	(X)	547	(X)	(X)	0.89	0.89	1 536.6	613.9
Rural part .....	(R)	4 909	(X)	(X)	1 587	(X)	(X)	24.51	24.22	202.7	65.5
Hookstown borough, Beaver County ...	(R)	152	169	228	72	72	77	0.12	0.12	1 279.5	606.1
Hooversville borough, Somerset County .....	(R)	779	731	863	364	327	359	0.66	0.66	1 186.2	554.3
Hop Bottom borough, Susquehanna County .....	(R)	333	345	405	140	145	158	0.60	0.60	553.1	232.5
Hopewell township, Beaver County ....	(U/R)	13 254	13 274	14 662	5 636	5 459	4 996	17.12	16.91	783.7	333.2
Urban part .....	(U)	12 733	(X)	(X)	5 414	(X)	(X)	11.85	11.85	1 074.4	456.8
Rural part .....	(R)	521	(X)	(X)	222	(X)	(X)	5.27	5.06	102.9	43.9
Hopewell borough, Bedford County ...	(R)	222	194	256	111	93	99	0.12	0.12	1 836.9	918.4
Hopewell township, Bedford County ...	(R)	1 894	1 928	1 926	866	835	760	34.37	34.18	55.4	25.3
Hopewell township, Cumberland County .....	(R)	2 096	1 913	1 411	706	682	459	28.09	28.09	74.6	25.1
Hopewell township, Huntingdon County .....	(R)	587	540	560	384	339	227	16.57	15.13	38.8	25.4
Hopewell township, Washington County .....	(R)	992	942	919	370	346	323	20.53	20.53	48.3	18.0

**Table 6. Population and Housing Units: 1980 to 2000; and Area Measurements and Density: 2000—Con.**

[For information concerning historical counts, see "User Notes." A place or place part is designated as (U) if it has entirely urban land area, as (R) if it has entirely rural land area, or as (U/R) if it has both urban land area and rural land area. An entity shown as entirely urban (U) may have rural water area, which is not included in the total area shown. An entity with land area rounding to less than 0.01 in square miles (shown as "-") has a small amount of land area in square meters (less than 12,949 square meters). Density computed using land area. For information on nonsampling error and definitions, see text]

State Place and [in Selected States] County Subdivision	2000 urban (U) or rural (R) land area	Population			Housing units			2000 area measurements in square miles		2000 average per square mile	
		2000	1990	1980	2000	1990	1980	Total area	Land area	Population	Housing units
<b>The State—Con.</b>											
Hopewell township, York County . . . . .	(U/R)	5 062	3 177	2 600	1 842	1 169	918	26.89	26.89	188.2	68.5
Urban part . . . . .	(U)	2 653	(X)	(X)	894	(X)	(X)	2.39	2.39	1 109.9	374.0
Rural part . . . . .	(R)	2 409	(X)	(X)	948	(X)	(X)	24.50	24.50	98.3	38.7
Hopwood CDP, Fayette County . . . . .	(U)	2 006	2 021	2 420	932	901	963	1.87	1.87	1 070.8	497.5
Horsham CDP, Montgomery County . . . . .	(U)	14 779	15 051	9 900	5 917	6 045	3 493	5.46	5.46	2 704.6	1 082.8
Horsham township, Montgomery County . . . . .	(U)	24 232	21 896	15 959	9 269	8 599	5 769	17.33	17.33	1 398.6	535.0
Horton township, Elk County . . . . .	(R)	1 574	1 655	1 577	768	740	670	57.02	56.97	27.6	13.5
Houserville CDP, Centre County . . . . .	(U/R)	1 809	(X)	(X)	708	(X)	(X)	1.09	1.09	1 655.0	647.7
Urban part . . . . .	(U)	1 807	(X)	(X)	707	(X)	(X)	1.08	1.08	1 675.6	655.6
Rural part . . . . .	(R)	2	(X)	(X)	1	(X)	(X)	0.01	0.01	136.2	68.1
Houston borough, Washington County . . . . .	(U)	1 314	1 445	1 568	668	679	668	0.37	0.37	3 581.7	1 820.8
Houtzdale borough, Clearfield County . . . . .	(U)	941	1 204	1 222	432	579	510	0.35	0.35	2 682.2	1 231.4
Hovey township, Armstrong County . . . . .	(R)	93	99	103	97	111	87	2.05	2.05	45.3	47.3
Howard borough, Centre County . . . . .	(R)	699	749	838	295	287	296	0.35	0.35	2 022.3	853.5
Howard township, Centre County . . . . .	(R)	924	1 004	931	375	360	322	20.02	18.38	50.3	20.4
Howe township, Forest County . . . . .	(R)	417	300	302	677	692	741	87.82	87.82	4.7	7.7
Howe township, Perry County . . . . .	(R)	493	459	460	275	260	256	8.65	8.20	60.1	33.5
Hubley township, Schuylkill County . . . . .	(R)	889	928	895	369	359	316	13.08	13.08	68.0	28.2
Hughestown borough, Luzerne County . . . . .	(U)	1 541	1 734	1 783	659	644	613	0.89	0.89	1 734.6	741.8
Hughesville borough, Lycoming County . . . . .	(U)	2 220	2 049	2 174	1 029	923	893	0.65	0.65	3 420.6	1 585.5
Hulmeville borough, Bucks County . . . . .	(U)	893	916	1 014	356	333	348	0.39	0.39	2 319.3	924.6
Hummelstown borough, Dauphin County . . . . .	(U)	4 360	3 981	4 267	1 953	1 838	1 753	1.35	1.35	3 233.6	1 448.4
Hummels Wharf CDP, Snyder County . . . . .	(U)	641	1 069	1 474	336	489	631	0.28	0.28	2 254.1	1 181.5
Hunker borough, Westmoreland County . . . . .	(U/R)	329	328	359	138	133	140	0.37	0.37	886.8	372.0
Urban part . . . . .	(U)	320	(X)	(X)	134	(X)	(X)	0.33	0.33	979.9	410.3
Rural part . . . . .	(R)	9	(X)	(X)	4	(X)	(X)	0.04	0.04	202.7	90.1
Hunlock township, Luzerne County . . . . .	(R)	2 568	2 496	2 419	988	936	859	21.57	21.29	120.6	46.4
Huntingdon borough, Huntingdon County . . . . .	(U)	6 918	6 843	7 042	2 817	2 715	2 698	3.45	3.45	2 006.2	816.9
Huntingdon township, Adams County . . . . .	(R)	2 233	1 989	1 557	881	727	538	25.14	25.13	88.9	35.1
Huntingdon township, Luzerne County . . . . .	(R)	2 104	1 905	1 943	893	752	736	28.65	28.42	74.0	31.4
Huston township, Blair County . . . . .	(R)	1 262	1 189	1 049	476	426	339	35.09	35.07	36.0	13.6
Huston township, Centre County . . . . .	(R)	1 311	1 282	1 222	547	532	422	26.01	26.01	50.4	21.0
Huston township, Clearfield County . . . . .	(R)	1 468	1 352	1 390	985	874	830	63.65	63.62	23.1	15.5
Hyde CDP, Clearfield County . . . . .	(U/R)	1 491	1 643	1 791	697	666	618	1.66	1.66	900.7	421.0
Urban part . . . . .	(U)	1 259	(X)	(X)	590	(X)	(X)	1.16	1.16	1 084.6	508.3
Rural part . . . . .	(R)	232	(X)	(X)	107	(X)	(X)	0.50	0.49	469.0	216.3
Hyde Park borough, Westmoreland County . . . . .	(U)	513	542	633	231	241	231	0.24	0.24	2 163.7	974.3
Hydetown borough, Crawford County . . . . .	(U/R)	605	681	760	264	279	264	2.17	2.17	279.0	121.7
Urban part . . . . .	(U)	423	(X)	(X)	183	(X)	(X)	0.51	0.51	822.8	356.0
Rural part . . . . .	(R)	182	(X)	(X)	81	(X)	(X)	1.65	1.65	110.0	49.0
Hyndman borough, Bedford County . . . . .	(R)	1 005	1 019	1 106	448	445	435	0.54	0.54	1 849.6	824.5
Imperial-Enlow CDP, Allegheny County . . . . .	(U/R)	3 514	3 449	3 207	1 492	1 491	1 206	4.04	4.04	869.6	369.2
Urban part . . . . .	(U)	3 324	(X)	(X)	1 410	(X)	(X)	3.42	3.42	971.4	412.0
Rural part . . . . .	(R)	190	(X)	(X)	82	(X)	(X)	0.62	0.62	307.0	132.5
Independence township, Beaver County . . . . .	(R)	2 802	2 563	2 534	1 069	951	834	23.27	22.87	122.5	46.7
Independence township, Washington County . . . . .	(R)	1 676	1 868	1 784	697	716	635	25.77	25.76	65.1	27.1
Indiana township, Allegheny County . . . . .	(U/R)	6 809	6 024	6 080	2 457	2 208	2 034	17.72	17.72	384.2	138.6
Urban part . . . . .	(U)	5 807	(X)	(X)	2 075	(X)	(X)	9.39	9.39	618.5	221.0
Rural part . . . . .	(R)	1 002	(X)	(X)	382	(X)	(X)	8.33	8.33	120.2	45.8
Indiana borough, Indiana County . . . . .	(U)	14 895	15 174	16 051	5 096	4 803	4 734	1.76	1.76	8 440.0	2 887.6
Indian Lake borough, Somerset County . . . . .	(R)	450	388	306	548	446	452	4.46	3.69	122.0	148.5
Industry borough, Beaver County . . . . .	(U/R)	1 921	2 124	2 417	816	792	827	10.56	9.84	195.2	82.9
Urban part . . . . .	(U)	705	(X)	(X)	311	(X)	(X)	0.34	0.34	2 100.9	926.8
Rural part . . . . .	(R)	1 216	(X)	(X)	505	(X)	(X)	10.23	9.51	127.9	53.1
Ingram borough, Allegheny County . . . . .	(U)	3 712	3 901	4 346	1 650	1 679	1 794	0.44	0.44	8 525.1	3 789.4
Iola CDP, Columbia County . . . . .	(R)	129	(X)	(X)	66	(X)	(X)	0.27	0.27	484.1	247.7
Irvona borough, Clearfield County . . . . .	(R)	680	666	644	258	262	232	0.64	0.64	1 069.2	405.7
Irwin township, Venango County . . . . .	(R)	1 309	1 182	1 234	578	504	456	30.15	30.15	43.4	19.2
Irwin borough, Westmoreland County . . . . .	(U)	4 366	4 604	4 995	2 277	2 289	2 387	0.88	0.88	4 947.0	2 580.0

**Table 6. Population and Housing Units: 1980 to 2000; and Area Measurements and Density: 2000—Con.**

[For information concerning historical counts, see "User Notes." A place or place part is designated as (U) if it has entirely urban land area, as (R) if it has entirely rural land area, or as (U/R) if it has both urban land area and rural land area. An entity shown as entirely urban (U) may have rural water area, which is not included in the total area shown. An entity with land area rounding to less than 0.01 in square miles (shown as "-") has a small amount of land area in square meters (less than 12,949 square meters). Density computed using land area. For information on nonsampling error and definitions, see text]

State Place and [in Selected States] County Subdivision	2000 urban (U) or rural (R) land area	Population			Housing units			2000 area measurements in square miles		2000 average per square mile	
		2000	1990	1980	2000	1990	1980	Total area	Land area	Population	Housing units
<b>The State—Con.</b>											
Ivyland borough, Bucks County .....	(U)	492	490	661	199	192	203	0.31	0.31	1 600.3	647.3
Jackson township, Butler County .....	(U/R)	3 645	3 078	2 441	1 439	1 242	1 067	21.20	21.16	172.2	68.0
Urban part .....	(U)	694	(X)	(X)	233	(X)	(X)	1.14	1.14	609.9	204.8
Rural part .....	(R)	2 951	(X)	(X)	1 206	(X)	(X)	20.06	20.02	147.4	60.2
Jackson township, Cambria County ...	(U/R)	4 925	5 213	5 477	2 025	1 996	1 849	48.38	48.33	101.9	41.9
Urban part .....	(U)	2 044	(X)	(X)	816	(X)	(X)	3.36	3.36	608.1	242.7
Rural part .....	(R)	2 881	(X)	(X)	1 209	(X)	(X)	45.02	44.97	64.1	26.9
Jackson township, Columbia County ..	(R)	598	508	459	309	244	200	18.58	18.58	32.2	16.6
Jackson township, Dauphin County ...	(R)	1 728	1 797	1 568	679	666	500	38.93	38.93	44.4	17.4
Jackson township, Greene County ....	(R)	516	546	539	228	229	205	29.43	29.42	17.5	7.7
Jackson township, Huntingdon County.	(R)	882	816	743	675	585	479	72.52	72.46	12.2	9.3
Jackson township, Lebanon County ...	(U/R)	6 338	5 732	5 028	2 478	2 010	1 661	23.93	23.79	266.4	104.1
Urban part .....	(U)	2 153	(X)	(X)	1 034	(X)	(X)	2.34	2.30	937.2	450.1
Rural part .....	(R)	4 185	(X)	(X)	1 444	(X)	(X)	21.59	21.50	194.7	67.2
Jackson township, Luzerne County ....	(U/R)	4 453	5 336	2 941	1 004	907	709	13.37	13.28	335.4	75.6
Urban part .....	(U)	1 167	(X)	(X)	420	(X)	(X)	1.84	1.83	639.0	230.0
Rural part .....	(R)	3 286	(X)	(X)	584	(X)	(X)	11.53	11.45	287.0	51.0
Jackson township, Lycoming County ..	(R)	414	421	449	192	181	189	35.61	35.61	11.6	5.4
Jackson township, Mercer County ....	(R)	1 206	1 089	1 045	514	439	454	17.31	17.13	70.4	30.0
Jackson township, Monroe County ....	(U/R)	5 979	3 757	2 315	2 744	1 970	1 143	29.83	29.39	203.4	93.4
Urban part .....	(U)	239	(X)	(X)	106	(X)	(X)	0.12	0.12	2 067.9	917.1
Rural part .....	(R)	5 740	(X)	(X)	2 638	(X)	(X)	29.71	29.27	196.1	90.1
Jackson township, Northumberland County .....	(R)	928	845	859	373	348	307	14.21	12.75	72.8	29.3
Jackson township, Perry County .....	(R)	525	489	437	264	259	269	37.32	37.32	14.1	7.1
Jackson township, Snyder County ....	(R)	1 276	1 383	1 028	524	504	396	15.07	15.07	84.7	34.8
Jackson township, Susquehanna County .....	(R)	788	757	819	543	496	396	26.44	26.00	30.3	20.9
Jackson township, Tioga County .....	(R)	2 054	2 072	2 051	879	804	749	40.61	40.57	50.6	21.7
Jackson township, Venango County ...	(R)	1 168	1 089	1 097	473	433	410	24.68	24.68	47.3	19.2
Jackson township, York County .....	(U/R)	6 095	6 244	5 347	2 364	2 177	1 790	22.64	22.41	272.0	105.5
Urban part .....	(U)	2 771	(X)	(X)	1 055	(X)	(X)	3.02	3.02	918.7	349.8
Rural part .....	(R)	3 324	(X)	(X)	1 309	(X)	(X)	19.62	19.39	171.4	67.5
Jackson Center borough, Mercer County .....	(R)	221	244	265	85	102	107	1.14	1.14	193.3	74.4
Jacksonville CDP, Indiana County ....	(R)	675	(X)	(X)	331	(X)	(X)	6.76	6.75	100.0	49.0
Jacobus borough, York County .....	(U/R)	1 203	1 370	1 396	500	528	500	0.91	0.91	1 316.0	547.0
Urban part .....	(U)	1 138	(X)	(X)	469	(X)	(X)	0.62	0.62	1 837.9	757.4
Rural part .....	(R)	65	(X)	(X)	31	(X)	(X)	0.29	0.29	220.4	105.1
Jamestown borough, Mercer County ..	(R)	636	761	854	297	340	352	0.79	0.78	819.5	382.7
Jamison City CDP, Columbia County ..	(R)	102	(X)	(X)	96	(X)	(X)	0.24	0.24	417.1	392.6
Jay township, Elk County .....	(R)	2 094	2 087	2 166	1 195	1 177	1 020	67.82	67.80	30.9	17.6
Jeannette city, Westmoreland County .	(U)	10 654	11 221	13 106	5 139	5 159	5 445	2.41	2.41	4 414.3	2 129.3
Jeddo borough, Luzerne County .....	(U/R)	144	124	128	66	53	56	0.30	0.30	474.9	217.7
Urban part .....	(U)	84	(X)	(X)	35	(X)	(X)	0.02	0.02	3 741.1	1 558.8
Rural part .....	(R)	60	(X)	(X)	31	(X)	(X)	0.28	0.28	213.7	110.4
Jefferson township, Berks County .....	(R)	1 604	1 410	1 310	602	551	438	16.10	16.05	99.9	37.5
Jefferson township, Butler County .....	(U/R)	5 690	4 812	3 777	1 970	1 682	1 284	23.41	23.39	243.3	84.2
Urban part .....	(U)	2 260	(X)	(X)	723	(X)	(X)	2.38	2.38	950.6	304.1
Rural part .....	(R)	3 430	(X)	(X)	1 247	(X)	(X)	21.03	21.01	163.3	59.4
Jefferson township, Dauphin County ..	(R)	327	385	340	146	228	182	24.21	24.21	13.5	6.0
Jefferson township, Fayette County ...	(U/R)	2 259	2 047	2 265	900	790	801	20.49	20.19	111.9	44.6
Urban part .....	(U)	5	(X)	(X)	1	(X)	(X)	-	-	2 176.8	435.4
Rural part .....	(R)	2 254	(X)	(X)	899	(X)	(X)	20.48	20.19	111.7	44.5
Jefferson borough, Greene County ....	(R)	337	355	413	147	137	159	0.19	0.19	1 801.8	786.0
Jefferson township, Greene County ...	(R)	2 528	2 536	2 671	1 087	1 033	986	21.76	21.64	116.8	50.2
Jefferson township, Lackawanna County .....	(R)	3 592	3 438	3 132	1 529	1 446	1 301	34.05	33.51	107.2	45.6
Jefferson township, Mercer County ....	(R)	2 416	1 998	2 007	993	763	743	25.31	24.53	98.5	40.5
Jefferson township, Somerset County .	(R)	1 375	1 462	1 212	1 223	1 637	725	41.49	41.32	33.3	29.6
Jefferson township, Washington County .....	(R)	1 218	1 212	1 369	494	470	461	24.25	24.23	50.3	20.4
Jefferson borough, York County .....	(R)	631	675	685	261	245	238	0.61	0.61	1 036.4	428.7
Jefferson Hills borough, Allegheny County .....	(U/R)	9 666	9 533	8 643	3 954	3 752	3 082	16.61	16.57	583.5	238.7
Urban part .....	(U)	9 587	(X)	(X)	3 921	(X)	(X)	14.61	14.61	656.0	268.3
Rural part .....	(R)	79	(X)	(X)	33	(X)	(X)	1.99	1.95	40.5	16.9
Jenkins township, Luzerne County ....	(U/R)	4 584	4 729	4 508	1 843	1 902	1 622	13.85	13.59	337.4	135.7
Urban part .....	(U)	4 346	(X)	(X)	1 747	(X)	(X)	3.51	3.51	1 236.8	497.2
Rural part .....	(R)	238	(X)	(X)	96	(X)	(X)	10.34	10.07	23.6	9.5

**Table 6. Population and Housing Units: 1980 to 2000; and Area Measurements and Density: 2000—Con.**

[For information concerning historical counts, see "User Notes." A place or place part is designated as (U) if it has entirely urban land area, as (R) if it has entirely rural land area, or as (U/R) if it has both urban land area and rural land area. An entity shown as entirely urban (U) may have rural water area, which is not included in the total area shown. An entity with land area rounding to less than 0.01 in square miles (shown as "–") has a small amount of land area in square meters (less than 12,949 square meters). Density computed using land area. For information on nonsampling error and definitions, see text]

State Place and [in Selected States] County Subdivision	2000 urban (U) or rural (R) land area	Population			Housing units			2000 area measurements in square miles		2000 average per square mile	
		2000	1990	1980	2000	1990	1980	Total area	Land area	Population	Housing units
<b>The State—Con.</b>											
Jenkintown borough, Montgomery County .....	(U)	4 478	4 574	4 942	2 085	2 072	2 108	0.57	0.57	7 844.0	3 652.2
Jenks township, Forest County .....	(R)	1 261	1 321	1 375	1 623	1 542	1 553	84.66	84.50	14.9	19.2
Jenner township, Somerset County ...	(R)	4 054	4 147	4 383	1 773	1 720	1 722	65.10	64.60	62.8	27.4
Jennerstown borough, Somerset County .....	(R)	714	635	656	343	269	297	2.00	1.93	369.4	177.5
Jermyn borough, Lackawanna County .	(U)	2 287	2 263	2 411	1 012	957	940	0.78	0.78	2 931.3	1 297.1
Jerome CDP, Somerset County .....	(R)	1 068	1 074	1 196	444	445	443	2.61	2.61	408.9	170.0
Jersey Shore borough, Lycoming County .....	(U)	4 482	4 353	4 631	1 904	1 816	1 785	1.23	1.23	3 655.1	1 552.7
Jerseytown CDP, Columbia County ...	(R)	150	(X)	(X)	55	(X)	(X)	1.17	1.17	127.9	46.9
Jessup borough, Lackawanna County .	(U/R)	4 718	4 605	4 974	2 073	1 913	1 937	6.73	6.69	704.9	309.7
Urban part .....	(U)	4 703	(X)	(X)	2 067	(X)	(X)	1.26	1.26	3 730.3	1 639.5
Rural part .....	(R)	15	(X)	(X)	6	(X)	(X)	5.47	5.43	2.8	1.1
Jessup township, Susquehanna County .....	(R)	564	483	418	264	225	178	21.52	21.41	26.3	12.3
Jim Thorpe borough, Carbon County ..	(U/R)	4 804	5 048	5 263	2 193	2 098	2 015	14.77	14.47	332.1	151.6
Urban part .....	(X)	3 467	(X)	(X)	1 619	(X)	(X)	1.04	1.04	3 327.7	1 554.0
Rural part .....	(R)	1 337	(X)	(X)	574	(X)	(X)	13.72	13.42	99.6	42.8
Johnsonburg borough, Elk County ....	(U)	3 003	3 350	3 938	1 435	1 440	1 467	3.03	3.03	989.6	472.9
Johnstown city, Cambria County .....	(U)	23 906	28 124	35 496	12 802	14 663	15 171	5.83	5.83	4 097.0	2 194.0
Jones township, Elk County .....	(R)	1 721	1 870	1 959	1 175	1 153	1 134	147.11	145.43	11.8	8.1
Jonestown CDP, Columbia County ....	(R)	34	(X)	(X)	47	(X)	(X)	0.31	0.31	109.3	151.1
Jonestown borough, Lebanon County .	(U/R)	1 028	931	814	418	380	315	0.64	0.64	1 597.0	649.4
Urban part .....	(U)	974	(X)	(X)	399	(X)	(X)	0.36	0.36	2 730.0	1 118.4
Rural part .....	(R)	54	(X)	(X)	19	(X)	(X)	0.29	0.29	188.2	66.2
Jordan township, Clearfield County ....	(R)	543	533	580	259	218	225	24.21	24.20	22.4	10.7
Jordan township, Lycoming County ...	(R)	878	871	822	407	374	345	20.70	20.70	42.4	19.7
Jordan township, Northumberland County .....	(R)	761	847	718	317	299	237	17.31	17.31	44.0	18.3
Julian CDP, Centre County .....	(R)	152	(X)	(X)	61	(X)	(X)	0.14	0.14	1 057.4	424.4
Juniata township, Bedford County .....	(R)	1 016	865	799	585	522	422	47.38	47.38	21.4	12.3
Juniata township, Blair County .....	(U/R)	1 115	1 116	1 129	471	444	435	26.66	26.61	41.9	17.7
Urban part .....	(U)	153	(X)	(X)	66	(X)	(X)	0.12	0.12	1 267.8	546.9
Rural part .....	(R)	962	(X)	(X)	405	(X)	(X)	26.54	26.48	36.3	15.3
Juniata township, Huntingdon County .	(R)	553	429	411	351	264	228	20.06	16.48	33.6	21.3
Juniata township, Perry County .....	(R)	1 359	1 278	1 046	538	484	390	21.04	20.97	64.8	25.7
Juniata Terrace borough, Mifflin County .....	(U/R)	502	556	631	233	250	251	0.13	0.13	3 939.8	1 828.6
Urban part .....	(U)	502	(X)	(X)	233	(X)	(X)	0.11	0.11	4 616.8	2 142.8
Rural part .....	(R)	—	(X)	(X)	—	(X)	(X)	0.02	0.02	—	—
Kane borough, McKean County .....	(U/R)	4 126	4 590	4 916	1 993	2 018	2 072	1.56	1.56	2 643.8	1 277.0
Urban part .....	(U)	4 097	(X)	(X)	1 980	(X)	(X)	1.43	1.43	2 858.2	1 381.3
Rural part .....	(R)	29	(X)	(X)	13	(X)	(X)	0.13	0.13	228.0	102.2
Karns City borough, Butler County ....	(R)	244	226	354	96	83	128	0.38	0.38	645.8	254.1
Karthus township, Clearfield County ..	(R)	811	547	631	359	329	352	36.24	35.64	22.8	10.1
Keating township, McKean County ....	(R)	3 087	3 070	3 366	1 293	1 277	1 172	98.15	98.15	31.5	13.2
Keating township, Potter County .....	(R)	307	304	334	398	341	383	41.37	41.37	7.4	9.6
Kelly township, Union County .....	(U/R)	4 502	4 561	3 767	1 369	1 130	844	17.15	17.15	262.6	79.8
Urban part .....	(U)	2 932	(X)	(X)	766	(X)	(X)	2.57	2.57	1 140.6	298.0
Rural part .....	(R)	1 570	(X)	(X)	603	(X)	(X)	14.57	14.57	107.7	41.4
Kenhorst borough, Berks County .....	(U)	2 679	2 918	3 187	1 254	1 286	1 257	0.59	0.59	4 551.8	2 130.6
Kenilworth CDP, Chester County .....	(U/R)	1 576	1 890	1 686	711	733	643	1.72	1.70	924.4	417.0
Urban part .....	(U)	1 511	(X)	(X)	686	(X)	(X)	1.57	1.57	964.1	437.7
Rural part .....	(R)	65	(X)	(X)	25	(X)	(X)	0.16	0.14	472.1	181.6
Kennedy township, Allegheny County .	(U)	7 504	7 265	7 159	2 980	2 726	2 456	5.44	5.44	1 378.3	547.3
Kennedy Township CDP, Allegheny County .....	(U)	7 504	7 152	7 159	2 980	2 683	2 456	5.44	5.44	1 378.3	547.3
Kennett township, Chester County ....	(U/R)	6 451	4 624	4 201	2 526	1 835	1 516	15.57	15.55	414.9	162.5
Urban part .....	(U)	3 855	(X)	(X)	1 473	(X)	(X)	5.59	5.58	691.1	264.1
Rural part .....	(R)	2 596	(X)	(X)	1 053	(X)	(X)	9.98	9.97	260.4	105.6
Kennett Square borough, Chester County .....	(U)	5 273	5 218	4 715	1 967	1 984	1 824	1.13	1.13	4 679.2	1 745.5
Kidder township, Carbon County .....	(R)	1 185	1 319	946	2 197	2 045	1 252	69.78	69.00	17.2	31.8
Kilbuck township, Allegheny County ...	(U/R)	723	890	1 219	318	370	321	2.58	2.54	284.2	125.0
Urban part .....	(U)	490	(X)	(X)	221	(X)	(X)	0.86	0.86	572.9	258.4
Rural part .....	(R)	233	(X)	(X)	97	(X)	(X)	1.73	1.69	137.9	57.4
Kimmel township, Bedford County ....	(R)	1 609	1 605	1 492	852	749	524	20.43	20.43	78.7	41.7
King township, Bedford County .....	(R)	1 264	1 226	1 154	514	466	447	15.45	15.45	81.8	33.3

**Table 6. Population and Housing Units: 1980 to 2000; and Area Measurements and Density: 2000—Con.**

[For information concerning historical counts, see "User Notes." A place or place part is designated as (U) if it has entirely urban land area, as (R) if it has entirely rural land area, or as (U/R) if it has both urban land area and rural land area. An entity shown as entirely urban (U) may have rural water area, which is not included in the total area shown. An entity with land area rounding to less than 0.01 in square miles (shown as "-") has a small amount of land area in square meters (less than 12,949 square meters). Density computed using land area. For information on nonsampling error and definitions, see text]

State Place and [in Selected States] County Subdivision	2000 urban (U) or rural (R) land area	Population			Housing units			2000 area measurements in square miles		2000 average per square mile	
		2000	1990	1980	2000	1990	1980	Total area	Land area	Population	Housing units
<b>The State—Con.</b>											
King of Prussia CDP, Montgomery County .....	(U)	18 511	18 406	(X)	8 705	8 376	(X)	8.47	8.40	2 202.4	1 035.7
Kingsley township, Forest County .....	(R)	261	218	252	1 294	1 204	1 321	61.89	61.43	4.2	21.1
Kingston borough, Luzerne County .....	(U)	13 855	14 507	15 681	6 555	6 570	6 616	2.14	2.14	6 461.6	3 057.1
Kingston township, Luzerne County .....	(U/R)	7 145	6 763	6 535	2 923	2 573	2 269	13.88	13.58	562.2	215.3
Urban part .....	(U)	6 013	(X)	(X)	2 480	(X)	(X)	5.31	5.31	1 131.6	466.7
Rural part .....	(R)	1 132	(X)	(X)	443	(X)	(X)	8.57	8.27	137.0	53.6
Kiskiminetas township, Armstrong County .....	(U/R)	4 950	5 456	5 875	2 074	2 201	2 130	41.03	40.74	121.5	50.9
Urban part .....	(U)	1 128	(X)	(X)	476	(X)	(X)	1.32	1.32	853.1	360.0
Rural part .....	(R)	3 822	(X)	(X)	1 598	(X)	(X)	39.71	39.42	97.0	40.5
Kistler borough, Mifflin County .....	(U/R)	344	314	364	141	149	145	0.28	0.26	1 341.1	549.7
Urban part .....	(U)	337	(X)	(X)	137	(X)	(X)	0.10	0.10	3 459.0	1 406.2
Rural part .....	(R)	7	(X)	(X)	4	(X)	(X)	0.18	0.16	44.0	25.1
Kittanning borough, Armstrong County .....	(U)	4 787	5 120	5 432	2 251	2 391	2 439	1.04	1.04	4 615.2	2 170.2
Kittanning township, Armstrong County .....	(R)	2 359	2 310	2 160	915	804	785	30.80	30.71	76.8	29.8
Kiine township, Schuylkill County .....	(U/R)	1 591	1 722	1 768	738	721	658	12.35	12.20	130.4	60.5
Urban part .....	(U)	1 140	(X)	(X)	529	(X)	(X)	0.63	0.63	1 808.9	839.4
Rural part .....	(R)	451	(X)	(X)	209	(X)	(X)	11.72	11.57	39.0	18.1
Klingerstown CDP, Schuylkill County ..	(R)	102	(X)	(X)	45	(X)	(X)	0.42	0.42	242.2	106.8
Knox borough, Clarion County .....	(R)	1 176	1 182	1 364	570	538	526	0.57	0.57	2 056.0	996.5
Knox township, Clarion County .....	(R)	1 045	1 281	1 244	443	442	394	17.19	17.19	60.8	25.8
Knox township, Clearfield County .....	(R)	705	704	784	356	311	310	25.28	25.28	27.9	14.1
Knox township, Jefferson County .....	(U/R)	1 056	1 014	1 072	501	445	411	31.23	31.23	33.8	16.0
Urban part .....	(U)	11	(X)	(X)	4	(X)	(X)	0.01	0.01	1 756.7	638.8
Rural part .....	(R)	1 045	(X)	(X)	497	(X)	(X)	31.22	31.22	33.5	15.9
Knoxville borough, Tioga County .....	(R)	617	589	650	273	250	254	0.46	0.46	1 348.8	596.8
Koppel borough, Beaver County .....	(U)	856	1 024	1 146	409	438	452	0.53	0.53	1 619.0	773.6
Kratzerville CDP, Snyder County .....	(R)	391	(X)	(X)	167	(X)	(X)	0.98	0.98	398.6	170.2
Kreamer CDP, Snyder County .....	(R)	773	(X)	(X)	308	(X)	(X)	1.99	1.99	388.5	154.8
Kulpmont borough, Northumberland County .....	(U)	2 985	3 233	3 675	1 532	1 438	1 461	0.94	0.94	3 189.6	1 637.0
Kulpsville CDP, Montgomery County ..	(U)	8 005	5 183	(X)	3 250	2 047	(X)	3.44	3.44	2 329.0	945.6
Kutztown borough, Berks County .....	(U)	5 067	4 704	4 040	1 940	1 805	1 650	1.59	1.59	3 191.4	1 221.9
Laceyville borough, Wyoming County ..	(R)	396	436	498	179	187	220	0.21	0.21	1 880.5	850.0
Lack township, Juniata County .....	(R)	750	714	616	570	455	409	56.90	56.90	13.2	10.0
Lackawannock township, Mercer County .....	(R)	2 561	2 677	2 814	952	937	913	20.76	20.76	123.4	45.9
Lackawaxen township, Pike County .....	(R)	4 154	2 832	2 111	3 750	3 248	1 526	81.05	78.56	52.9	47.7
Lafayette township, McKean County ..	(R)	2 337	2 106	1 056	673	693	551	71.17	71.16	32.8	9.5
Lafin borough, Luzerne County .....	(U)	1 502	1 498	1 650	632	548	550	1.35	1.35	1 111.0	467.5
Lake township, Luzerne County .....	(R)	2 110	1 924	1 783	865	786	673	27.03	26.98	78.2	32.1
Lake township, Mercer County .....	(R)	706	651	598	246	272	212	16.00	15.85	44.5	15.5
Lake township, Wayne County .....	(R)	4 361	3 276	2 453	3 524	3 200	1 638	29.82	28.09	155.2	125.4
Lake City borough, Erie County .....	(U)	2 811	2 519	2 384	1 076	921	803	1.80	1.80	1 564.7	598.9
Lake Heritage CDP, Adams County .....	(U)	1 136	(X)	(X)	508	(X)	(X)	0.90	0.66	1 724.0	770.9
Lake Meade CDP, Adams County .....	(R)	1 832	(X)	(X)	760	(X)	(X)	1.44	1.02	1 800.4	746.9
Lake Wynonah CDP, Schuylkill County .....	(R)	1 961	1 055	(X)	903	562	(X)	3.25	2.94	667.2	307.2
Lamar township, Clinton County .....	(U/R)	2 450	2 345	2 384	967	898	846	41.00	40.97	59.8	23.6
Urban part .....	(U)	663	(X)	(X)	275	(X)	(X)	0.82	0.82	809.2	335.6
Rural part .....	(R)	1 787	(X)	(X)	692	(X)	(X)	40.18	40.15	44.5	17.2
Lancaster township, Butler County .....	(U/R)	2 511	2 268	2 300	932	830	783	23.38	23.38	107.4	39.9
Urban part .....	(U)	140	(X)	(X)	56	(X)	(X)	0.09	0.09	1 591.1	636.5
Rural part .....	(R)	2 371	(X)	(X)	876	(X)	(X)	23.29	23.29	101.8	37.6
Lancaster city, Lancaster County .....	(U/R)	56 348	55 551	54 725	23 024	22 468	21 959	7.40	7.40	7 616.5	3 112.1
Urban part .....	(U)	56 348	(X)	(X)	23 024	(X)	(X)	7.31	7.30	7 714.9	3 152.3
Rural part .....	(R)	-	(X)	(X)	-	(X)	(X)	0.09	0.09	-	-
Lancaster township, Lancaster County .....	(U/R)	13 944	13 187	10 833	6 094	5 534	4 341	6.02	6.02	2 314.9	1 011.7
Urban part .....	(U)	13 702	(X)	(X)	5 998	(X)	(X)	5.19	5.19	2 640.6	1 155.9
Rural part .....	(R)	242	(X)	(X)	96	(X)	(X)	0.83	0.83	290.0	115.0
Landingville borough, Schuylkill County .....	(R)	175	192	170	74	75	68	0.84	0.84	207.6	87.8
Landisburg borough, Perry County .....	(R)	195	178	227	89	83	95	0.10	0.10	1 991.9	909.1
Lanesboro borough, Susquehanna County .....	(U/R)	588	659	465	278	292	188	2.62	2.55	230.6	109.0
Urban part .....	(U)	323	(X)	(X)	133	(X)	(X)	0.32	0.32	997.5	410.7
Rural part .....	(R)	265	(X)	(X)	145	(X)	(X)	2.29	2.23	119.0	65.1



**Table 6. Population and Housing Units: 1980 to 2000; and Area Measurements and Density: 2000—Con.**

[For information concerning historical counts, see "User Notes." A place or place part is designated as (U) if it has entirely urban land area, as (R) if it has entirely rural land area, or as (U/R) if it has both urban land area and rural land area. An entity shown as entirely urban (U) may have rural water area, which is not included in the total area shown. An entity with land area rounding to less than 0.01 in square miles (shown as "-") has a small amount of land area in square meters (less than 12,949 square meters). Density computed using land area. For information on nonsampling error and definitions, see text]

State Place and [in Selected States] County Subdivision	2000 urban (U) or rural (R) land area	Population			Housing units			2000 area measurements in square miles		2000 average per square mile	
		2000	1990	1980	2000	1990	1980	Total area	Land area	Population	Housing units
<b>The State—Con.</b>											
Langhorne borough, Bucks County . . . .	(U)	1 981	1 361	1 697	649	545	559	0.49	0.49	4 016.3	1 315.8
Langhorne Manor borough, Bucks County . . . . .	(U)	927	807	1 103	336	304	360	0.59	0.59	1 559.7	565.3
Lansdale borough, Montgomery County . . . . .	(U)	16 071	16 362	16 526	6 893	7 009	6 476	3.06	3.06	5 245.8	2 250.0
Lansdowne borough, Delaware County . . . . .	(U)	11 044	11 712	11 891	4 999	5 115	4 973	1.18	1.18	9 382.0	4 246.7
Lansford borough, Carbon County . . . .	(U)	4 230	4 583	4 466	2 228	2 215	2 099	1.56	1.56	2 710.0	1 427.4
La Plume township, Lackawanna County . . . . .	(R)	603	647	1 001	264	251	266	2.41	2.40	251.0	109.9
Laporte borough, Sullivan County . . . . .	(R)	290	328	230	271	233	250	1.28	1.12	258.2	241.3
Laporte township, Sullivan County . . . .	(R)	373	213	235	453	443	296	53.73	53.54	7.0	8.5
Larimer township, Somerset County . . .	(R)	590	547	486	257	215	207	16.69	16.69	35.4	15.4
Larksville borough, Luzerne County . . .	(U/R)	4 694	4 700	4 410	1 939	1 808	1 705	4.92	4.76	986.0	407.3
Urban part . . . . .	(U)	4 113	(X)	(X)	1 699	(X)	(X)	1.90	1.90	2 162.1	893.1
Rural part . . . . .	(R)	581	(X)	(X)	240	(X)	(X)	3.02	2.86	203.3	84.0
Lathrop township, Susquehanna County . . . . .	(R)	835	794	715	411	377	314	20.77	20.63	40.5	19.9
Latimore township, Adams County . . . .	(R)	2 528	2 209	1 369	973	792	485	21.44	21.22	119.1	45.9
Latrobe city, Westmoreland County . . .	(U)	8 994	9 265	10 799	4 258	4 316	4 473	2.30	2.30	3 913.6	1 852.8
Laureldale borough, Berks County . . . .	(U)	3 759	3 726	4 047	1 685	1 643	1 615	0.81	0.81	4 618.7	2 070.4
Laurel Mountain borough, Westmoreland County . . . . .	(U/R)	185	195	(X)	109	115	(X)	0.14	0.14	1 347.4	793.9
Urban part . . . . .	(U)	185	(X)	(X)	109	(X)	(X)	0.13	0.13	1 372.3	808.6
Rural part . . . . .	(R)	-	(X)	(X)	-	(X)	(X)	-	-	-	-
Laurel Run borough, Luzerne County . .	(R)	723	708	725	292	265	250	5.13	5.13	140.9	56.9
Lausanne township, Carbon County . . .	(R)	218	237	196	109	101	88	5.78	5.78	37.7	18.9
Lavelle-Locustdale CDP, Schuylkill County . . . . .	(R)	649	(X)	(X)	299	(X)	(X)	1.04	1.04	624.6	287.7
Lawnton CDP, Dauphin County . . . . .	(U)	3 787	3 221	(X)	1 630	1 373	(X)	1.13	1.13	3 342.3	1 438.6
Lawrence township, Clearfield County .	(U/R)	7 712	8 000	8 563	3 401	3 204	3 195	83.71	83.11	92.8	40.9
Urban part . . . . .	(U)	4 369	(X)	(X)	1 853	(X)	(X)	4.08	4.08	1 069.6	453.6
Rural part . . . . .	(R)	3 343	(X)	(X)	1 548	(X)	(X)	79.63	79.03	42.3	19.6
Lawrence township, Tioga County . . . .	(R)	1 721	1 519	1 522	744	654	562	34.47	34.47	49.9	21.6
Lawrence Park township, Erie County . .	(U)	4 048	4 310	4 584	1 626	1 631	1 627	1.86	1.86	2 176.8	874.4
Lawrence Park CDP, Erie County . . . . .	(U)	4 048	4 310	4 584	1 626	1 631	1 627	1.86	1.86	2 176.8	874.4
Lawrenceville borough, Tioga County . .	(R)	627	481	327	280	209	148	0.55	0.55	1 143.2	510.5
Lawson Heights CDP, Westmoreland County . . . . .	(U)	2 339	2 464	2 626	1 064	1 051	927	1.53	1.53	1 524.4	693.5
Leacock township, Lancaster County . .	(U/R)	4 878	4 668	4 119	1 476	1 375	1 219	20.69	20.67	236.0	71.4
Urban part . . . . .	(U)	1 195	(X)	(X)	477	(X)	(X)	1.88	1.88	635.2	253.5
Rural part . . . . .	(R)	3 683	(X)	(X)	999	(X)	(X)	18.81	18.78	196.1	53.2
Leacock-Laola-Bareville CDP, Lancaster County . . . . .	(U/R)	6 625	5 685	(X)	2 506	2 142	(X)	6.03	6.03	1 098.6	415.6
Urban part . . . . .	(U)	6 483	(X)	(X)	2 457	(X)	(X)	5.04	5.04	1 287.1	487.8
Rural part . . . . .	(R)	142	(X)	(X)	49	(X)	(X)	0.99	0.99	143.0	49.3
Lebanon city, Lebanon County . . . . .	(U)	24 461	24 800	25 711	11 220	10 996	10 732	4.19	4.19	5 844.8	2 681.0
Lebanon township, Wayne County . . . .	(R)	645	477	417	360	274	203	37.96	37.22	17.3	9.7
Lebanon South CDP, Lebanon County . . . . .	(U)	2 145	1 764	1 865	974	773	757	0.79	0.79	2 711.6	1 231.3
LeBoeuf township, Erie County . . . . .	(R)	1 680	1 521	1 500	630	557	488	33.73	33.71	49.8	18.7
Leechburg borough, Armstrong County . . . . .	(U)	2 386	2 504	2 682	1 193	1 243	1 272	0.45	0.45	5 320.9	2 660.5
Leesport borough, Berks County . . . . .	(U)	1 805	1 825	1 258	718	729	532	0.72	0.72	2 507.9	997.6
Leet township, Allegheny County . . . . .	(U)	1 568	1 731	1 854	599	617	595	1.59	1.59	983.9	375.9
Leetsdale borough, Allegheny County . .	(U)	1 232	1 387	1 604	653	682	626	0.99	0.99	1 246.0	660.4
Lehigh township, Carbon County . . . . .	(R)	527	500	458	237	216	197	26.57	26.25	20.1	9.0
Lehigh township, Northampton County .	(U/R)	9 728	9 296	7 985	3 816	3 398	2 747	29.93	29.68	327.7	128.6
Urban part . . . . .	(U)	5 143	(X)	(X)	1 986	(X)	(X)	8.59	8.59	598.7	231.2
Rural part . . . . .	(R)	4 585	(X)	(X)	1 830	(X)	(X)	21.34	21.09	217.4	86.8
Lehigh township, Wayne County . . . . .	(R)	1 639	1 186	884	2 454	2 496	1 137	12.91	12.27	133.6	200.0
Lehighton borough, Carbon County . . .	(U)	5 537	5 914	5 826	2 546	2 469	2 270	1.71	1.71	3 230.8	1 485.6
Lehman township, Luzerne County . . . .	(U/R)	3 206	3 076	3 030	1 403	1 361	1 265	22.93	21.67	148.0	64.8
Urban part . . . . .	(U)	465	(X)	(X)	187	(X)	(X)	0.59	0.59	792.2	318.6
Rural part . . . . .	(R)	2 741	(X)	(X)	1 216	(X)	(X)	22.34	21.08	130.0	57.7
Lehman township, Pike County . . . . .	(U/R)	7 515	3 055	1 448	4 655	3 975	1 546	50.12	48.88	153.7	95.2
Urban part . . . . .	(U)	2 132	(X)	(X)	1 723	(X)	(X)	2.78	2.76	773.5	625.1
Rural part . . . . .	(R)	5 383	(X)	(X)	2 932	(X)	(X)	47.35	46.12	116.7	63.6
Leidy township, Clinton County . . . . .	(R)	229	214	263	759	609	540	97.14	96.97	2.4	7.8
Leith-Hatfield CDP, Fayette County . . .	(U)	2 820	2 437	2 297	1 143	983	884	1.87	1.87	1 506.8	610.7

**Table 6. Population and Housing Units: 1980 to 2000; and Area Measurements and Density: 2000—Con.**

[For information concerning historical counts, see "User Notes." A place or place part is designated as (U) if it has entirely urban land area, as (R) if it has entirely rural land area, or as (U/R) if it has both urban land area and rural land area. An entity shown as entirely urban (U) may have rural water area, which is not included in the total area shown. An entity with land area rounding to less than 0.01 in square miles (shown as "-") has a small amount of land area in square meters (less than 12,949 square meters). Density computed using land area. For information on nonsampling error and definitions, see text]

State Place and [in Selected States] County Subdivision	2000 urban (U) or rural (R) land area	Population			Housing units			2000 area measurements in square miles		2000 average per square mile	
		2000	1990	1980	2000	1990	1980	Total area	Land area	Population	Housing units
<b>The State—Con.</b>											
Lemon township, Wyoming County . . . .	(R)	1 189	1 264	856	621	601	421	16.76	16.15	73.6	38.4
Lemont CDP, Centre County . . . . .	(U/R)	2 116	(X)	(X)	867	(X)	(X)	1.24	1.24	1 703.1	697.8
Urban part . . . . .	(U)	2 064	(X)	(X)	843	(X)	(X)	1.11	1.11	1 860.5	759.9
Rural part . . . . .	(R)	52	(X)	(X)	24	(X)	(X)	0.13	0.13	390.7	180.3
Lemoynne borough, Cumberland County . . . . .	(U)	3 995	3 959	4 178	2 027	1 953	1 955	1.56	1.56	2 565.8	1 301.9
Lenape Heights CDP, Armstrong County . . . . .	(U/R)	1 212	1 355	1 548	543	568	574	0.73	0.73	1 670.9	748.6
Urban part . . . . .	(U)	1 137	(X)	(X)	509	(X)	(X)	0.55	0.55	2 057.1	920.9
Rural part . . . . .	(R)	75	(X)	(X)	34	(X)	(X)	0.17	0.17	434.4	196.9
Lenhartsville borough, Berks County . .	(R)	173	195	200	82	85	74	0.13	0.13	1 296.6	614.6
Lenox township, Susquehanna County . . . . .	(R)	1 832	1 581	1 382	929	814	684	40.89	40.25	45.5	23.1
Le Raysville borough, Bradford County . . . . .	(R)	318	336	356	120	124	129	0.80	0.80	400.0	150.9
Leroy township, Bradford County . . . .	(R)	627	610	639	320	286	231	44.98	44.78	14.0	7.1
Letterkenny township, Franklin County .	(U/R)	2 074	2 251	1 960	829	999	751	70.43	70.29	29.5	11.8
Urban part . . . . .	(U)	225	(X)	(X)	86	(X)	(X)	0.18	0.18	1 274.4	487.1
Rural part . . . . .	(R)	1 849	(X)	(X)	743	(X)	(X)	70.25	70.12	26.4	10.6
Levittown CDP, Bucks County . . . . .	(U)	53 966	55 362	(X)	19 044	18 468	(X)	10.23	10.16	5 309.5	1 873.7
Lewis township, Lycoming County . . . .	(R)	1 139	1 194	1 149	572	544	482	37.85	37.85	30.1	15.1
Lewis township, Northumberland County . . . . .	(R)	1 862	1 881	1 814	663	623	574	26.37	26.37	70.6	25.1
Lewis township, Union County . . . . .	(R)	1 405	1 222	1 121	625	536	450	38.82	38.73	36.3	16.1
Lewisberry borough, York County . . . .	(U/R)	385	314	309	150	122	113	0.13	0.13	2 892.4	1 126.9
Urban part . . . . .	(U)	385	(X)	(X)	150	(X)	(X)	0.13	0.13	3 005.4	1 171.0
Rural part . . . . .	(R)	-	(X)	(X)	-	(X)	(X)	0.01	0.01	-	-
Lewisburg borough, Union County . . . .	(U)	5 620	5 785	5 407	1 938	1 855	1 814	0.98	0.98	5 724.7	1 974.1
Lewis Run borough, McKean County . .	(R)	577	578	677	287	255	263	1.94	1.94	297.7	148.1
Lewistown borough, Mifflin County . . . .	(U)	8 998	9 341	9 830	4 515	4 476	4 576	2.01	2.01	4 466.3	2 241.1
Liberty township, Adams County . . . . .	(U/R)	1 063	938	823	433	338	267	16.18	16.17	65.7	26.8
Urban part . . . . .	(U)	29	(X)	(X)	9	(X)	(X)	0.21	0.21	140.1	43.5
Rural part . . . . .	(R)	1 034	(X)	(X)	424	(X)	(X)	15.97	15.97	64.8	26.6
Liberty borough, Allegheny County . . . .	(U)	2 670	2 744	3 112	1 162	1 144	1 168	1.44	1.44	1 856.7	808.1
Liberty township, Bedford County . . . .	(R)	1 477	1 478	1 534	693	652	634	26.64	26.29	56.2	26.4
Liberty township, Centre County . . . . .	(R)	1 830	1 747	1 618	825	695	601	22.86	21.81	83.9	37.8
Liberty township, McKean County . . . . .	(R)	1 726	1 764	1 881	898	839	832	83.52	83.51	20.7	10.8
Liberty township, Mercer County . . . . .	(U/R)	1 276	1 223	1 199	514	486	417	14.68	14.56	87.6	35.3
Urban part . . . . .	(U)	162	(X)	(X)	54	(X)	(X)	0.17	0.17	979.5	326.5
Rural part . . . . .	(R)	1 114	(X)	(X)	460	(X)	(X)	14.52	14.40	77.4	32.0
Liberty township, Montour County . . . .	(R)	1 476	1 309	1 308	593	520	448	27.46	27.46	53.8	21.6
Liberty township, Susquehanna County . . . . .	(R)	1 266	1 353	1 284	577	605	499	30.01	29.71	42.6	19.4
Liberty borough, Tioga County . . . . .	(R)	230	199	220	95	86	92	0.52	0.52	446.5	184.4
Liberty township, Tioga County . . . . .	(R)	868	930	846	474	432	389	65.13	65.09	13.3	7.3
Licking township, Clarion County . . . . .	(R)	479	483	585	235	210	215	17.84	17.45	27.5	13.5
Licking Creek township, Fulton County . . . . .	(R)	1 532	1 410	1 231	724	626	566	44.66	44.66	34.3	16.2
Lightstreet CDP, Columbia County . . . .	(U/R)	881	(X)	(X)	430	(X)	(X)	0.80	0.80	1 098.5	536.2
Urban part . . . . .	(U)	881	(X)	(X)	430	(X)	(X)	0.77	0.77	1 141.7	557.2
Rural part . . . . .	(R)	-	(X)	(X)	-	(X)	(X)	0.03	0.03	-	-
Ligonier borough, Westmoreland County . . . . .	(U)	1 695	1 638	1 917	907	903	935	0.49	0.49	3 482.5	1 863.5
Ligonier township, Westmoreland County . . . . .	(U/R)	6 973	6 979	7 513	3 556	3 411	3 618	92.14	91.84	75.9	38.7
Urban part . . . . .	(U)	2 013	(X)	(X)	959	(X)	(X)	2.87	2.87	701.3	334.1
Rural part . . . . .	(R)	4 960	(X)	(X)	2 597	(X)	(X)	89.27	88.97	55.7	29.2
Lilly borough, Cambria County . . . . .	(U)	948	1 162	1 462	439	452	496	0.49	0.49	1 952.4	904.1
Lima CDP, Delaware County . . . . .	(U)	3 225	2 670	(X)	1 003	599	(X)	1.45	1.45	2 221.7	691.0
Limerick township, Montgomery County . . . . .	(U/R)	13 534	6 691	5 298	5 442	2 520	1 831	22.78	22.57	599.6	241.1
Urban part . . . . .	(U)	11 042	(X)	(X)	4 500	(X)	(X)	9.21	9.21	1 198.4	488.4
Rural part . . . . .	(R)	2 492	(X)	(X)	942	(X)	(X)	13.57	13.36	186.6	70.5
Lime Ridge CDP, Columbia County . . . .	(U/R)	951	1 051	(X)	431	439	(X)	1.53	1.27	747.5	338.8
Urban part . . . . .	(U)	951	(X)	(X)	431	(X)	(X)	1.24	1.24	768.3	348.2
Rural part . . . . .	(R)	-	(X)	(X)	-	(X)	(X)	0.29	0.03	-	-
Limestone township, Clarion County . . .	(R)	1 773	1 686	1 558	725	647	581	37.65	37.65	47.1	19.3
Limestone township, Lycoming County . . . . .	(R)	2 136	1 893	1 839	732	634	592	34.17	34.08	62.7	21.5
Limestone township, Montour County . .	(R)	1 004	787	755	346	267	243	13.40	13.40	74.9	25.8

**Table 6. Population and Housing Units: 1980 to 2000; and Area Measurements and Density: 2000—Con.**

[For information concerning historical counts, see "User Notes." A place or place part is designated as (U) if it has entirely urban land area, as (R) if it has entirely rural land area, or as (U/R) if it has both urban land area and rural land area. An entity shown as entirely urban (U) may have rural water area, which is not included in the total area shown. An entity with land area rounding to less than 0.01 in square miles (shown as "–") has a small amount of land area in square meters (less than 12,949 square meters). Density computed using land area. For information on nonsampling error and definitions, see text]

State Place and [in Selected States] County Subdivision	2000 urban (U) or rural (R) land area	Population			Housing units			2000 area measurements in square miles		2000 average per square mile	
		2000	1990	1980	2000	1990	1980	Total area	Land area	Population	Housing units
<b>The State—Con.</b>											
Limestone township, Union County . . . . .	(U/R)	1 572	1 346	1 240	620	513	430	20.59	20.54	76.5	30.2
Urban part . . . . .	(U)	123	(X)	(X)	37	(X)	(X)	0.09	0.09	1 315.8	395.8
Rural part . . . . .	(R)	1 449	(X)	(X)	583	(X)	(X)	20.49	20.45	70.9	28.5
Limestone township, Warren County . .	(R)	418	359	315	1 109	1 005	933	31.54	31.12	13.4	35.6
Lincoln borough, Allegheny County . . . .	(U/R)	1 218	1 187	1 428	506	459	486	5.03	4.80	253.9	105.5
Urban part . . . . .	(U)	62	(X)	(X)	24	(X)	(X)	0.04	0.04	1 559.5	603.7
Rural part . . . . .	(R)	1 156	(X)	(X)	482	(X)	(X)	4.99	4.76	242.9	101.3
Lincoln township, Bedford County . . . . .	(R)	380	394	349	177	142	123	16.23	16.23	23.4	10.9
Lincoln township, Huntingdon County . .	(R)	319	320	340	265	238	164	21.11	18.94	16.8	14.0
Lincoln township, Somerset County . . .	(R)	1 669	1 655	1 718	676	620	608	25.74	25.74	64.8	26.3
Lincolnton CDP, Crawford County . . . . .	(R)	112	(X)	(X)	40	(X)	(X)	0.29	0.29	381.4	136.2
Linesville borough, Crawford County . .	(R)	1 155	1 166	1 198	501	514	504	0.76	0.76	1 510.4	655.2
Linglestown CDP, Dauphin County . . . .	(U/R)	6 414	5 862	(X)	2 587	2 156	(X)	3.74	3.74	1 713.1	691.0
Urban part . . . . .	(U)	6 135	(X)	(X)	2 479	(X)	(X)	2.78	2.78	2 204.0	890.6
Rural part . . . . .	(R)	279	(X)	(X)	108	(X)	(X)	0.96	0.96	290.5	112.4
Linntown CDP, Union County . . . . .	(U)	1 542	1 640	1 842	700	701	666	0.71	0.71	2 168.6	984.4
Linwood CDP, Delaware County . . . . .	(U)	3 374	3 425	(X)	1 275	1 258	(X)	0.53	0.53	6 386.5	2 413.4
Lionville-Marchwood CDP, Chester County . . . . .	(U)	6 298	6 468	(X)	2 645	2 548	(X)	2.48	2.48	2 542.9	1 068.0
Litchfield township, Bradford County . .	(U/R)	1 307	1 296	1 203	546	499	426	30.27	30.12	43.4	18.1
Urban part . . . . .	(U)	11	(X)	(X)	6	(X)	(X)	–	–	2 308.6	1 259.2
Rural part . . . . .	(R)	1 296	(X)	(X)	540	(X)	(X)	30.27	30.11	43.0	17.9
Lititz borough, Lancaster County . . . . .	(U)	9 029	8 280	7 590	3 827	3 217	2 866	2.32	2.32	3 884.0	1 646.2
Little Beaver township, Lawrence County . . . . .	(R)	1 310	1 251	1 060	502	435	335	20.55	20.42	64.1	24.6
Little Britain township, Lancaster County . . . . .	(R)	3 514	2 701	2 131	1 156	855	699	27.54	27.39	128.3	42.2
Little Mahanoy township, Northumberland County . . . . .	(R)	435	432	392	159	159	140	10.45	10.45	41.6	15.2
Little Meadows borough, Susquehanna County . . . . .	(R)	290	326	375	131	124	128	2.27	2.27	127.5	57.6
Littlestown borough, Adams County . . .	(U)	3 947	2 974	2 870	1 692	1 265	1 211	1.57	1.57	2 517.0	1 079.0
Liverpool borough, Perry County . . . . .	(R)	876	934	809	450	401	318	0.96	0.96	913.3	469.2
Liverpool township, Perry County . . . . .	(R)	966	915	781	402	368	291	21.01	21.00	46.0	19.1
Lock Haven city, Clinton County . . . . .	(U)	9 149	9 230	9 617	3 565	3 302	3 452	2.52	2.51	3 643.9	1 419.9
Locust township, Columbia County . . . .	(R)	1 410	1 308	1 152	698	569	538	17.97	17.96	78.5	38.9
Locustdale CDP, Columbia County . . . .	(U)	70	(X)	(X)	32	(X)	(X)	0.01	0.01	7 463.3	3 411.8
Logan township, Blair County . . . . .	(U/R)	11 925	12 381	12 183	4 975	4 770	4 572	46.96	46.62	255.8	106.7
Urban part . . . . .	(U)	8 572	(X)	(X)	3 638	(X)	(X)	7.06	7.04	1 218.3	517.1
Rural part . . . . .	(R)	3 353	(X)	(X)	1 337	(X)	(X)	39.90	39.59	84.7	33.8
Logan township, Clinton County . . . . .	(R)	773	730	737	338	297	292	24.01	24.01	32.2	14.1
Logan township, Huntingdon County . .	(R)	703	684	678	315	291	238	22.84	22.70	31.0	13.9
Loganton borough, Clinton County . . . .	(R)	435	443	474	176	173	182	1.06	1.06	411.7	166.6
Loganville borough, York County . . . . .	(U/R)	908	954	1 020	377	355	349	0.99	0.99	914.1	379.5
Urban part . . . . .	(U)	808	(X)	(X)	326	(X)	(X)	0.75	0.75	1 073.7	433.2
Rural part . . . . .	(R)	100	(X)	(X)	51	(X)	(X)	0.24	0.24	415.2	211.8
London Britain township, Chester County . . . . .	(U/R)	2 797	2 671	1 546	979	901	501	9.87	9.87	283.4	99.2
Urban part . . . . .	(U)	1 397	(X)	(X)	481	(X)	(X)	2.26	2.26	618.6	213.0
Rural part . . . . .	(R)	1 400	(X)	(X)	498	(X)	(X)	7.61	7.61	184.0	65.4
Londonderry township, Bedford County . . . . .	(U/R)	1 760	1 893	1 899	799	786	758	54.68	54.68	32.2	14.6
Urban part . . . . .	(U)	16	(X)	(X)	6	(X)	(X)	0.02	0.02	961.9	360.7
Rural part . . . . .	(R)	1 744	(X)	(X)	793	(X)	(X)	54.66	54.66	31.9	14.5
Londonderry township, Chester County . . . . .	(R)	1 632	1 243	1 293	539	448	386	11.34	11.33	144.0	47.6
Londonderry township, Dauphin County . . . . .	(U/R)	5 224	4 926	5 138	2 095	2 240	2 092	26.86	22.77	229.4	92.0
Urban part . . . . .	(U)	2 160	(X)	(X)	876	(X)	(X)	3.63	3.63	594.4	241.1
Rural part . . . . .	(R)	3 064	(X)	(X)	1 219	(X)	(X)	23.23	19.14	160.1	63.7
London Grove township, Chester County . . . . .	(U/R)	5 265	3 922	3 531	1 698	1 310	1 115	17.22	17.21	305.9	98.7
Urban part . . . . .	(U)	3 657	(X)	(X)	1 162	(X)	(X)	6.54	6.53	559.8	177.9
Rural part . . . . .	(R)	1 608	(X)	(X)	536	(X)	(X)	10.69	10.68	150.6	50.2
Long Branch borough, Washington County . . . . .	(R)	539	482	610	216	204	214	3.31	3.31	162.9	65.3
Longswamp township, Berks County . . .	(U/R)	5 608	5 387	4 627	2 097	1 925	1 619	22.81	22.79	246.1	92.0
Urban part . . . . .	(U)	1 455	(X)	(X)	447	(X)	(X)	1.13	1.12	1 294.0	397.5
Rural part . . . . .	(R)	4 153	(X)	(X)	1 650	(X)	(X)	21.68	21.66	191.7	76.2
Lorain borough, Cambria County . . . . .	(U)	747	823	989	365	360	400	0.33	0.33	2 244.7	1 096.8
Lorane CDP, Berks County . . . . .	(U)	2 994	2 580	(X)	1 206	967	(X)	1.58	1.58	1 899.6	765.2

**Table 6. Population and Housing Units: 1980 to 2000; and Area Measurements and Density: 2000—Con.**

[For information concerning historical counts, see "User Notes." A place or place part is designated as (U) if it has entirely urban land area, as (R) if it has entirely rural land area, or as (U/R) if it has both urban land area and rural land area. An entity shown as entirely urban (U) may have rural water area, which is not included in the total area shown. An entity with land area rounding to less than 0.01 in square miles (shown as "—") has a small amount of land area in square meters (less than 12,949 square meters). Density computed using land area. For information on nonsampling error and definitions, see text]

State Place and [in Selected States] County Subdivision	2000 urban (U) or rural (R) land area	Population			Housing units			2000 area measurements in square miles		2000 average per square mile	
		2000	1990	1980	2000	1990	1980	Total area	Land area	Population	Housing units
<b>The State—Con.</b>											
Loretto borough, Cambria County .....	(U/R)	1 190	1 072	1 395	153	168	192	1.02	1.02	1 167.3	150.1
Urban part .....	(U)	1 096	(X)	(X)	116	(X)	(X)	0.23	0.23	4 769.1	504.8
Rural part .....	(R)	94	(X)	(X)	37	(X)	(X)	0.79	0.79	119.0	46.9
Lower Allen CDP, Cumberland County .....	(U)	6 619	6 329	(X)	3 131	2 921	(X)	2.34	2.34	2 827.7	1 337.6
Lower Allen township, Cumberland County .....	(U/R)	17 437	15 254	14 077	6 520	6 117	4 870	10.29	10.29	1 695.1	633.8
Urban part .....	(U)	17 058	(X)	(X)	6 373	(X)	(X)	8.79	8.79	1 940.8	725.1
Rural part .....	(R)	379	(X)	(X)	147	(X)	(X)	1.50	1.50	253.0	98.1
Lower Alsace township, Berks County .	(U/R)	4 478	4 627	4 906	1 956	1 984	1 917	4.73	4.71	950.9	415.4
Urban part .....	(U)	4 203	(X)	(X)	1 852	(X)	(X)	2.28	2.28	1 845.8	813.3
Rural part .....	(R)	275	(X)	(X)	104	(X)	(X)	2.46	2.43	113.1	42.8
Lower Augusta township, Northumberland County .....	(R)	1 079	1 024	983	425	366	341	20.41	18.25	59.1	23.3
Lower Burrell city, Westmoreland County .....	(U/R)	12 608	12 251	13 200	5 324	4 916	4 645	11.82	11.55	1 091.8	461.0
Urban part .....	(U)	11 024	(X)	(X)	4 687	(X)	(X)	6.19	6.19	1 782.0	757.6
Rural part .....	(R)	1 584	(X)	(X)	637	(X)	(X)	5.63	5.36	295.4	118.8
Lower Chanceford township, York County .....	(R)	2 899	2 454	2 250	1 169	999	933	41.74	41.61	69.7	28.1
Lower Chichester township, Delaware County .....	(U)	3 591	3 660	3 784	1 356	1 335	1 305	1.11	1.11	3 224.5	1 217.6
Lower Frankford township, Cumberland County .....	(R)	1 823	1 491	1 261	707	568	409	15.06	14.96	121.9	47.3
Lower Frederick township, Montgomery County .....	(U/R)	4 795	3 396	2 379	1 806	1 268	890	8.13	8.00	599.6	225.8
Urban part .....	(U)	4 283	(X)	(X)	1 608	(X)	(X)	4.46	4.46	959.7	360.3
Rural part .....	(R)	512	(X)	(X)	198	(X)	(X)	3.66	3.53	144.9	56.0
Lower Gwynedd township, Montgomery County .....	(U)	10 422	9 958	6 902	4 360	3 820	2 008	9.35	9.34	1 115.9	466.8
Lower Heidelberg township, Berks County .....	(U/R)	4 150	2 209	1 819	1 578	870	668	15.49	14.94	277.7	105.6
Urban part .....	(U)	2 334	(X)	(X)	873	(X)	(X)	1.11	1.11	2 103.7	786.9
Rural part .....	(R)	1 816	(X)	(X)	705	(X)	(X)	14.38	13.83	131.3	51.0
Lower Macungie township, Lehigh County .....	(U/R)	19 220	16 871	12 958	7 405	6 171	4 529	22.57	22.57	851.5	328.1
Urban part .....	(U)	18 459	(X)	(X)	7 074	(X)	(X)	14.92	14.92	1 237.3	474.2
Rural part .....	(R)	761	(X)	(X)	331	(X)	(X)	7.65	7.65	99.4	43.3
Lower Mahanoy township, Northumberland County .....	(R)	1 586	1 669	1 624	691	664	614	25.46	21.92	72.3	31.5
Lower Makefield township, Bucks County .....	(U/R)	32 681	25 083	17 351	11 931	8 861	5 542	18.30	17.94	1 821.8	665.1
Urban part .....	(U)	32 681	(X)	(X)	11 931	(X)	(X)	17.80	17.79	1 836.9	670.6
Rural part .....	(R)	—	(X)	(X)	—	(X)	(X)	0.49	0.15	—	—
Lower Merion township, Montgomery County .....	(U/R)	59 850	58 003	59 629	23 699	23 868	22 326	23.85	23.69	2 526.1	1 000.3
Urban part .....	(U)	59 850	(X)	(X)	23 699	(X)	(X)	23.70	23.69	2 526.7	1 000.5
Rural part .....	(R)	—	(X)	(X)	—	(X)	(X)	0.16	0.01	—	—
Lower Milflin township, Cumberland County .....	(R)	1 620	1 700	1 122	616	622	397	24.01	23.99	67.5	25.7
Lower Milford township, Lehigh County .....	(U/R)	3 617	3 269	2 865	1 308	1 151	921	19.65	19.65	184.1	66.6
Urban part .....	(U)	1 404	(X)	(X)	493	(X)	(X)	2.47	2.47	567.8	199.4
Rural part .....	(R)	2 213	(X)	(X)	815	(X)	(X)	17.18	17.18	128.8	47.4
Lower Moreland township, Montgomery County .....	(U)	11 281	11 768	12 472	4 209	4 243	3 964	7.29	7.29	1 548.3	577.7
Lower Mount Bethel township, Northampton County .....	(U/R)	3 228	3 187	2 745	1 347	1 213	1 104	24.67	24.19	133.5	55.7
Urban part .....	(U)	698	(X)	(X)	321	(X)	(X)	0.45	0.45	1 565.5	720.0
Rural part .....	(R)	2 530	(X)	(X)	1 026	(X)	(X)	24.22	23.74	106.6	43.2
Lower Nazareth township, Northampton County .....	(U/R)	5 259	4 483	3 535	1 821	1 491	1 188	13.40	13.40	392.5	135.9
Urban part .....	(U)	3 840	(X)	(X)	1 271	(X)	(X)	3.21	3.21	1 198.0	396.5
Rural part .....	(R)	1 419	(X)	(X)	550	(X)	(X)	10.19	10.19	139.2	54.0
Lower Oxford township, Chester County .....	(U/R)	4 319	3 264	2 836	1 018	809	715	18.55	18.21	237.2	55.9
Urban part .....	(U)	2 236	(X)	(X)	304	(X)	(X)	2.50	2.50	894.6	121.6
Rural part .....	(R)	2 083	(X)	(X)	714	(X)	(X)	16.05	15.71	132.6	45.5
Lower Paxton township, Dauphin County .....	(U/R)	44 424	39 162	34 830	19 606	16 895	14 221	28.10	28.10	1 580.9	697.7
Urban part .....	(U)	43 444	(X)	(X)	19 256	(X)	(X)	23.76	23.76	1 828.2	810.3
Rural part .....	(R)	980	(X)	(X)	350	(X)	(X)	4.34	4.34	226.0	80.7
Lower Pottsgrove township, Montgomery County .....	(U/R)	11 213	8 808	7 319	4 127	3 175	2 544	8.02	7.90	1 420.2	522.7
Urban part .....	(U)	11 141	(X)	(X)	4 093	(X)	(X)	6.60	6.60	1 688.5	620.3
Rural part .....	(R)	72	(X)	(X)	34	(X)	(X)	1.42	1.30	55.5	26.2
Lower Providence township, Montgomery County .....	(U/R)	22 390	19 351	18 945	7 690	6 826	6 315	15.55	15.35	1 458.8	501.0
Urban part .....	(U)	21 866	(X)	(X)	7 487	(X)	(X)	12.89	12.87	1 699.5	581.9
Rural part .....	(R)	524	(X)	(X)	203	(X)	(X)	2.67	2.48	211.1	81.8

**Table 6. Population and Housing Units: 1980 to 2000; and Area Measurements and Density: 2000—Con.**

[For information concerning historical counts, see "User Notes." A place or place part is designated as (U) if it has entirely urban land area, as (R) if it has entirely rural land area, or as (U/R) if it has both urban land area and rural land area. An entity shown as entirely urban (U) may have rural water area, which is not included in the total area shown. An entity with land area rounding to less than 0.01 in square miles (shown as "—") has a small amount of land area in square meters (less than 12,949 square meters). Density computed using land area. For information on nonsampling error and definitions, see text]

State Place and [in Selected States] County Subdivision	2000 urban (U) or rural (R) land area	Population			Housing units			2000 area measurements in square miles		2000 average per square mile	
		2000	1990	1980	2000	1990	1980	Total area	Land area	Population	Housing units
<b>The State—Con.</b>											
Lower Salford township, Montgomery County .....	(U/R)	12 893	10 723	6 156	4 531	3 828	2 151	14.48	14.42	894.0	314.2
Urban part .....	(U)	12 246	(X)	(X)	4 291	(X)	(X)	11.39	11.39	1 075.4	376.8
Rural part .....	(R)	647	(X)	(X)	240	(X)	(X)	3.09	3.03	213.3	79.1
Lower Saucon township, Northampton County .....	(U/R)	9 884	8 448	7 372	3 915	3 169	2 599	24.30	24.14	409.4	162.2
Urban part .....	(U)	6 738	(X)	(X)	2 725	(X)	(X)	7.58	7.58	888.7	359.4
Rural part .....	(R)	3 146	(X)	(X)	1 190	(X)	(X)	16.71	16.56	190.0	71.9
Lower Southampton township, Bucks County .....	(U)	19 276	19 860	18 305	7 333	7 263	6 185	6.68	6.68	2 887.7	1 098.6
Lower Swatara township, Dauphin County .....	(U/R)	8 149	7 072	6 772	3 124	2 683	2 361	14.80	12.12	672.3	257.7
Urban part .....	(U)	7 477	(X)	(X)	2 871	(X)	(X)	7.48	7.48	1 000.0	384.0
Rural part .....	(R)	672	(X)	(X)	253	(X)	(X)	7.32	4.64	144.7	54.5
Lower Towamensing township, Carbon County .....	(U/R)	3 173	2 948	2 669	1 296	1 123	975	21.16	21.10	150.4	61.4
Urban part .....	(U)	707	(X)	(X)	271	(X)	(X)	0.78	0.78	901.6	345.6
Rural part .....	(R)	2 466	(X)	(X)	1 025	(X)	(X)	20.37	20.32	121.4	50.4
Lower Turkeyfoot township, Somerset County .....	(R)	672	670	707	444	423	295	36.27	35.98	18.7	12.3
Lower Tyrone township, Fayette County .....	(U/R)	1 171	1 138	1 089	480	422	375	16.13	15.84	73.9	30.3
Urban part .....	(U)	70	(X)	(X)	30	(X)	(X)	0.05	0.05	1 312.2	562.4
Rural part .....	(R)	1 101	(X)	(X)	450	(X)	(X)	16.07	15.79	69.7	28.5
Lower Windsor township, York County .....	(U/R)	7 405	7 051	5 977	3 057	2 624	2 122	25.07	25.07	295.4	121.9
Urban part .....	(U)	2 473	(X)	(X)	953	(X)	(X)	6.07	6.07	407.7	157.1
Rural part .....	(R)	4 932	(X)	(X)	2 104	(X)	(X)	19.00	19.00	259.6	110.7
Lower Yoder township, Cambria County .....	(U/R)	3 029	3 339	4 026	1 508	1 543	1 517	13.26	13.18	229.8	114.4
Urban part .....	(U)	2 697	(X)	(X)	1 354	(X)	(X)	2.26	2.26	1 191.2	598.0
Rural part .....	(R)	332	(X)	(X)	154	(X)	(X)	11.00	10.92	30.4	14.1
Lowhill township, Lehigh County .....	(U/R)	1 869	1 602	1 356	703	578	474	13.99	13.99	133.6	50.2
Urban part .....	(U)	25	(X)	(X)	8	(X)	(X)	0.03	0.03	834.2	266.9
Rural part .....	(R)	1 844	(X)	(X)	695	(X)	(X)	13.96	13.96	132.1	49.8
Loyalhanna township, Westmoreland County .....	(R)	2 301	2 171	2 359	964	907	874	21.89	19.93	115.4	48.4
Loyalsock township, Lycoming County .....	(U/R)	10 876	10 644	10 763	4 687	4 381	4 011	21.25	21.01	517.6	223.1
Urban part .....	(U)	8 212	(X)	(X)	3 668	(X)	(X)	5.29	5.29	1 551.6	693.0
Rural part .....	(R)	2 664	(X)	(X)	1 019	(X)	(X)	15.96	15.72	169.5	64.8
Lucerne Mines CDP, Indiana County .....	(U/R)	951	1 074	1 195	427	444	441	0.86	0.86	1 105.8	496.5
Urban part .....	(U)	903	(X)	(X)	404	(X)	(X)	0.53	0.53	1 716.9	768.1
Rural part .....	(R)	48	(X)	(X)	23	(X)	(X)	0.33	0.33	143.7	68.9
Lumber township, Cameron County .....	(R)	241	195	216	368	299	291	51.50	51.39	4.7	7.2
Lumber City borough, Clearfield County .....	(R)	86	83	117	40	41	41	2.72	2.72	31.6	14.7
Lurgan township, Franklin County .....	(R)	2 014	2 026	1 986	749	739	662	32.91	32.79	61.4	22.8
Luzerne township, Fayette County .....	(U/R)	4 683	4 909	5 549	2 043	2 029	2 107	30.75	29.59	158.3	69.0
Urban part .....	(U)	2 400	(X)	(X)	1 065	(X)	(X)	4.81	4.79	501.5	222.6
Rural part .....	(R)	2 283	(X)	(X)	978	(X)	(X)	25.94	24.80	92.0	39.4
Luzerne borough, Luzerne County .....	(U)	2 952	3 206	3 703	1 520	1 521	1 552	0.69	0.69	4 299.3	2 213.7
Lycoming township, Lycoming County .....	(U/R)	1 606	1 748	1 902	658	641	739	15.35	15.25	105.3	43.2
Urban part .....	(U)	476	(X)	(X)	218	(X)	(X)	0.28	0.28	1 725.5	790.3
Rural part .....	(R)	1 130	(X)	(X)	440	(X)	(X)	15.08	14.97	75.5	29.4
Lykens borough, Dauphin County .....	(U/R)	1 937	1 986	2 181	925	919	972	1.34	1.34	1 450.5	692.7
Urban part .....	(U)	1 798	(X)	(X)	859	(X)	(X)	0.37	0.37	4 922.7	2 351.8
Rural part .....	(R)	139	(X)	(X)	66	(X)	(X)	0.97	0.97	143.3	68.0
Lykens township, Dauphin County .....	(R)	1 095	1 238	1 138	371	435	398	26.41	26.40	41.5	14.1
Lynn township, Lehigh County .....	(R)	3 849	3 220	2 733	1 453	1 210	978	41.65	41.44	92.9	35.1
Lynnwood-Pricedale CDP .....	(U)	2 168	2 664	2 919	998	1 172	1 184	1.26	1.26	1 721.7	792.5
Fayette County .....	(U)	967	1 066	1 178	435	473	453	0.49	0.49	1 972.7	887.4
Westmoreland County .....	(U)	1 201	1 598	1 741	563	699	731	0.77	0.77	1 561.7	732.1
Lyons borough, Berks County .....	(U/R)	504	499	579	216	220	212	0.39	0.39	1 278.8	548.1
Urban part .....	(U)	464	(X)	(X)	199	(X)	(X)	0.20	0.20	2 371.4	1 017.1
Rural part .....	(R)	40	(X)	(X)	17	(X)	(X)	0.20	0.20	201.6	85.7
McAdoo borough, Schuylkill County .....	(U)	2 274	2 459	2 940	1 211	1 202	1 238	0.33	0.33	6 916.7	3 683.4
McAlisterville CDP, Juniata County .....	(R)	765	(X)	(X)	366	(X)	(X)	0.94	0.94	818.2	391.4
McCalmont township, Jefferson County .....	(R)	1 068	1 006	1 089	462	442	434	26.33	26.33	40.6	17.5
McCandless township, Allegheny County .....	(U/R)	29 022	28 781	26 191	11 697	10 933	9 078	16.65	16.54	1 754.4	707.1
Urban part .....	(U)	28 921	(X)	(X)	11 658	(X)	(X)	14.63	14.63	1 977.4	797.1
Rural part .....	(R)	101	(X)	(X)	39	(X)	(X)	2.03	1.92	52.7	20.3
McCandless Township CDP, Allegheny County .....	(U/R)	29 022	28 781	26 191	11 697	10 933	9 078	16.65	16.54	1 754.4	707.1
Urban part .....	(U)	28 921	(X)	(X)	11 658	(X)	(X)	14.63	14.63	1 977.4	797.1
Rural part .....	(R)	101	(X)	(X)	39	(X)	(X)	2.03	1.92	52.7	20.3
McChesneytown-Loyalhanna CDP, Westmoreland County .....	(U)	3 415	3 708	4 108	1 536	1 547	1 525	2.34	2.34	1 462.3	657.7

**Table 6. Population and Housing Units: 1980 to 2000; and Area Measurements and Density: 2000—Con.**

[For information concerning historical counts, see "User Notes." A place or place part is designated as (U) if it has entirely urban land area, as (R) if it has entirely rural land area, or as (U/R) if it has both urban land area and rural land area. An entity shown as entirely urban (U) may have rural water area, which is not included in the total area shown. An entity with land area rounding to less than 0.01 in square miles (shown as "—") has a small amount of land area in square meters (less than 12,949 square meters). Density computed using land area. For information on nonsampling error and definitions, see text]

State Place and [in Selected States] County Subdivision	2000 urban (U) or rural (R) land area	Population			Housing units			2000 area measurements in square miles		2000 average per square mile	
		2000	1990	1980	2000	1990	1980	Total area	Land area	Population	Housing units
<b>The State—Con.</b>											
McClure borough, Snyder County .....	(R)	975	1 070	1 024	441	426	395	3.70	3.70	263.6	119.2
McConnellsburg borough, Fulton County .....	(R)	1 073	1 106	1 178	551	547	562	0.36	0.36	2 998.2	1 539.6
McDonald borough .....	(U)	2 281	2 252	2 772	1 134	1 026	1 086	0.52	0.52	4 387.3	2 181.1
Allegheny County .....	(U)	415	443	539	180	188	202	0.20	0.20	2 034.8	882.5
Washington County .....	(U)	1 866	1 809	2 233	954	838	884	0.32	0.32	5 905.9	3 019.4
McEwensville borough, Northumberland County .....	(R)	314	273	247	123	99	101	0.10	0.10	3 272.9	1 282.1
McGovern CDP, Washington County ..	(U)	2 538	2 504	(X)	1 093	1 005	(X)	1.87	1.87	1 355.0	583.5
McHenry township, Lycoming County ..	(R)	145	246	204	514	522	533	76.50	76.03	1.9	6.8
McIntyre township, Lycoming County ..	(R)	539	588	698	278	279	349	47.24	47.15	11.4	5.9
McKean borough, Erie County .....	(R)	389	418	465	161	163	154	0.58	0.58	673.6	278.8
McKean township, Erie County .....	(U/R)	4 619	4 503	4 047	1 714	1 578	1 347	36.69	36.61	126.2	46.8
Urban part .....	(U)	1 004	(X)	(X)	391	(X)	(X)	1.07	1.07	937.6	365.1
Rural part .....	(R)	3 615	(X)	(X)	1 323	(X)	(X)	35.62	35.54	101.7	37.2
McKeansburg CDP, Schuylkill County ..	(R)	155	(X)	(X)	70	(X)	(X)	0.34	0.34	455.4	205.7
McKeesport city, Allegheny County ....	(U)	24 040	26 016	31 012	11 124	12 535	13 195	5.00	5.00	4 806.9	2 224.3
McKees Rocks borough, Allegheny County .....	(U)	6 622	7 691	8 742	3 402	3 676	3 858	1.04	1.04	6 377.5	3 276.4
McMurray CDP, Washington County ..	(U)	4 726	4 082	(X)	1 612	1 384	(X)	3.08	3.08	1 533.5	523.1
McNett township, Lycoming County ...	(R)	211	200	235	191	183	161	33.77	33.77	6.2	5.7
McSherrystown borough, Adams County .....	(U)	2 691	2 769	2 764	1 231	1 136	981	0.52	0.52	5 138.7	2 350.7
Macungie borough, Lehigh County ....	(U)	3 039	2 597	1 899	1 418	1 147	778	0.99	0.99	3 057.0	1 426.4
McVeytown borough, Mifflin County ...	(R)	405	408	447	182	179	183	0.10	0.09	4 379.9	1 968.2
Madison township, Armstrong County ..	(R)	943	941	1 030	566	548	522	31.19	30.32	31.1	18.7
Madison township, Clarion County ....	(R)	1 442	1 423	1 524	628	598	593	27.93	27.13	53.1	23.1
Madison township, Columbia County ..	(R)	1 590	1 565	1 373	644	555	470	35.33	35.29	45.1	18.3
Madison township, Lackawanna County .....	(R)	2 542	2 207	1 659	985	802	651	17.10	16.98	149.7	58.0
Madison borough, Westmoreland County .....	(R)	510	539	531	225	207	191	0.53	0.53	962.6	424.7
Madisonburg CDP, Centre County ....	(R)	135	(X)	(X)	56	(X)	(X)	0.12	0.12	1 085.2	450.2
Mahaffey borough, Clearfield County ..	(R)	402	341	513	157	145	188	0.38	0.37	1 085.5	423.9
Mahanoy township, Schuylkill County ..	(U/R)	1 112	1 273	1 525	490	554	614	21.12	20.85	53.3	23.5
Urban part .....	(U)	39	(X)	(X)	9	(X)	(X)	0.04	0.04	894.6	206.4
Rural part .....	(R)	1 073	(X)	(X)	481	(X)	(X)	21.07	20.80	51.6	23.1
Mahanoy City borough, Schuylkill County .....	(U)	4 647	5 209	6 167	2 595	2 788	3 021	0.51	0.51	9 060.8	5 059.8
Mahoning township, Armstrong County .....	(R)	1 502	1 504	1 649	667	647	629	25.33	24.84	60.5	26.8
Mahoning township, Carbon County ...	(U/R)	3 978	4 198	3 853	1 693	1 617	1 453	23.69	23.61	168.5	71.7
Urban part .....	(U)	821	(X)	(X)	335	(X)	(X)	0.55	0.55	1 490.4	608.1
Rural part .....	(R)	3 157	(X)	(X)	1 358	(X)	(X)	23.14	23.05	136.9	58.9
Mahoning township, Lawrence County ..	(R)	3 447	3 560	3 686	1 436	1 405	1 369	25.00	24.55	140.4	58.5
Mahoning township, Montour County ..	(U/R)	4 263	4 134	3 913	1 542	1 299	1 076	8.86	8.24	517.3	187.1
Urban part .....	(U)	3 321	(X)	(X)	1 208	(X)	(X)	1.55	1.55	2 138.6	777.9
Rural part .....	(R)	942	(X)	(X)	334	(X)	(X)	7.31	6.69	140.9	49.9
Maidencreek township, Berks County ..	(U/R)	6 553	3 397	2 377	2 357	1 259	862	14.35	13.25	494.5	177.9
Urban part .....	(U)	5 332	(X)	(X)	1 908	(X)	(X)	3.76	3.76	1 417.5	507.2
Rural part .....	(R)	1 221	(X)	(X)	449	(X)	(X)	10.59	9.49	128.7	47.3
Main township, Columbia County .....	(U/R)	1 289	1 241	1 096	490	448	359	16.67	16.20	79.6	30.2
Urban part .....	(U)	214	(X)	(X)	61	(X)	(X)	0.03	0.03	6 288.6	1 792.5
Rural part .....	(R)	1 075	(X)	(X)	429	(X)	(X)	16.63	16.17	66.5	26.5
Mainville CDP, Columbia County .....	(R)	83	(X)	(X)	38	(X)	(X)	0.48	0.48	172.4	78.9
Malvern borough, Chester County ....	(U)	3 059	2 944	2 999	1 419	1 319	1 228	1.25	1.25	2 444.6	1 134.0
Manchester township, Wayne County ..	(R)	888	657	629	754	1 101	439	44.96	44.18	20.1	17.1
Manchester borough, York County ....	(U)	2 350	1 830	2 027	1 058	772	782	0.79	0.79	2 986.4	1 344.5
Manchester township, York County ...	(U/R)	12 700	7 517	7 637	5 122	2 988	2 732	15.90	15.88	799.6	322.5
Urban part .....	(U)	11 870	(X)	(X)	4 787	(X)	(X)	10.67	10.66	1 113.7	449.1
Rural part .....	(R)	830	(X)	(X)	335	(X)	(X)	5.23	5.22	158.9	64.1
Manheim borough, Lancaster County ..	(U)	4 784	5 011	5 015	2 075	2 104	1 978	1.40	1.40	3 416.7	1 481.9
Manheim township, Lancaster County ..	(U/R)	33 697	28 880	26 042	13 434	11 009	9 390	24.30	24.21	1 391.6	554.8
Urban part .....	(U)	33 299	(X)	(X)	13 291	(X)	(X)	21.05	21.05	1 581.9	631.4
Rural part .....	(R)	398	(X)	(X)	143	(X)	(X)	3.25	3.16	125.8	45.2
Manheim township, York County .....	(U/R)	3 119	2 692	2 296	1 119	897	705	22.45	21.53	144.8	52.0
Urban part .....	(U)	63	(X)	(X)	19	(X)	(X)	0.11	0.11	598.0	180.3
Rural part .....	(R)	3 056	(X)	(X)	1 100	(X)	(X)	22.35	21.43	142.6	51.3
Mann township, Bedford County .....	(R)	481	481	455	385	305	241	35.86	35.86	13.4	10.7

**Table 6. Population and Housing Units: 1980 to 2000; and Area Measurements and Density: 2000—Con.**

[For information concerning historical counts, see "User Notes." A place or place part is designated as (U) if it has entirely urban land area, as (R) if it has entirely rural land area, or as (U/R) if it has both urban land area and rural land area. An entity shown as entirely urban (U) may have rural water area, which is not included in the total area shown. An entity with land area rounding to less than 0.01 in square miles (shown as "–") has a small amount of land area in square meters (less than 12,949 square meters). Density computed using land area. For information on nonsampling error and definitions, see text]

State Place and [in Selected States] County Subdivision	2000 urban (U) or rural (R) land area	Population			Housing units			2000 area measurements in square miles		2000 average per square mile	
		2000	1990	1980	2000	1990	1980	Total area	Land area	Population	Housing units
<b>The State—Con.</b>											
Manns Choice borough, Bedford County .....	(R)	291	249	286	124	117	107	0.47	0.47	620.0	264.2
Manor township, Armstrong County ...	(U/R)	4 231	4 482	4 819	1 879	1 901	1 812	17.17	16.61	254.7	113.1
Urban part .....	(U)	2 113	(X)	(X)	926	(X)	(X)	1.40	1.40	1 513.9	663.4
Rural part .....	(R)	2 118	(X)	(X)	953	(X)	(X)	15.77	15.22	139.2	62.6
Manor township, Lancaster County .....	(U/R)	16 498	14 130	11 474	6 710	5 431	4 174	48.61	38.55	427.9	174.0
Urban part .....	(U)	11 746	(X)	(X)	4 955	(X)	(X)	6.91	6.91	1 699.0	716.7
Rural part .....	(R)	4 752	(X)	(X)	1 755	(X)	(X)	41.70	31.64	150.2	55.5
Manor borough, Westmoreland County .....	(U)	2 796	2 627	2 235	1 044	978	745	2.01	2.01	1 390.7	519.3
Manorville borough, Armstrong County .....	(U)	401	418	409	191	188	188	0.10	0.10	4 058.8	1 933.2
Mansfield borough, Tioga County .....	(U)	3 411	3 538	3 322	1 012	976	965	1.88	1.88	1 815.2	538.5
Maple Glen CDP, Montgomery County .....	(U)	7 042	5 881	(X)	2 349	1 816	(X)	3.10	3.10	2 273.4	758.3
Mapleton borough, Huntingdon County .....	(R)	473	529	591	201	206	215	0.24	0.22	2 173.1	923.5
Marcus Hook borough, Delaware County .....	(U)	2 314	2 546	2 638	1 025	987	1 054	1.13	1.13	2 055.7	910.6
Marianna borough, Washington County .....	(R)	626	616	907	259	270	348	1.95	1.95	320.3	132.5
Marietta borough, Lancaster County ...	(U)	2 689	2 778	2 740	1 168	1 144	1 059	0.75	0.75	3 587.0	1 558.1
Marion township, Beaver County .....	(R)	940	909	941	388	386	370	10.53	10.27	91.5	37.8
Marion township, Berks County .....	(U/R)	1 573	1 415	1 341	551	496	464	15.33	15.32	102.6	36.0
Urban part .....	(U)	509	(X)	(X)	203	(X)	(X)	0.54	0.54	950.0	378.9
Rural part .....	(R)	1 064	(X)	(X)	348	(X)	(X)	14.80	14.79	71.9	23.5
Marion township, Butler County .....	(R)	1 330	1 113	1 204	550	473	441	25.47	25.47	52.2	21.6
Marion township, Centre County .....	(R)	978	730	661	339	247	216	21.94	21.94	44.6	15.5
Marion Center borough, Indiana County .....	(R)	451	476	494	191	198	195	0.75	0.75	605.3	256.4
Marion Heights borough, Northumberland County .....	(U)	735	837	921	375	379	391	0.19	0.19	3 772.5	1 924.7
Marklesburg borough, Huntingdon County .....	(R)	216	165	188	138	114	88	0.89	0.89	243.5	155.6
Markleysburg borough, Fayette County .....	(R)	282	320	356	105	105	106	0.29	0.29	989.3	368.3
Marlborough township, Montgomery County .....	(U/R)	3 104	3 120	2 849	1 222	1 142	978	12.70	12.53	247.6	97.5
Urban part .....	(U)	1 020	(X)	(X)	430	(X)	(X)	1.26	1.26	810.1	341.5
Rural part .....	(R)	2 084	(X)	(X)	792	(X)	(X)	11.44	11.28	184.8	70.2
Marlin CDP, Schuylkill County .....	(U)	640	(X)	(X)	278	(X)	(X)	0.90	0.90	710.5	308.6
Marple township, Delaware County .....	(U)	23 737	23 123	23 642	8 797	8 433	7 833	10.51	10.20	2 326.1	862.1
Mars borough, Butler County .....	(U)	1 746	1 713	1 803	715	672	659	0.45	0.45	3 906.5	1 599.7
Marshall township, Allegheny County ...	(U/R)	5 996	4 010	2 594	2 018	1 382	900	15.60	15.60	384.4	129.4
Urban part .....	(U)	4 316	(X)	(X)	1 434	(X)	(X)	4.53	4.53	952.8	316.6
Rural part .....	(R)	1 680	(X)	(X)	584	(X)	(X)	11.07	11.07	151.8	52.8
Marshallton CDP, Northumberland County .....	(U/R)	1 437	1 482	1 692	756	767	768	0.87	0.87	1 646.3	866.1
Urban part .....	(U)	1 437	(X)	(X)	756	(X)	(X)	0.86	0.86	1 665.0	876.0
Rural part .....	(R)	–	(X)	(X)	–	(X)	(X)	0.01	0.01	–	–
Martic township, Lancaster County ....	(R)	4 990	4 362	3 286	1 789	1 524	1 154	32.71	29.02	172.0	61.7
Martinsburg borough, Blair County ...	(U)	2 236	2 119	2 231	924	938	874	0.63	0.63	3 544.3	1 464.6
Marysville borough, Perry County .....	(U)	2 306	2 425	2 452	1 103	1 050	965	2.39	2.39	966.8	462.4
Masontown borough, Fayette County ..	(U)	3 611	3 759	4 909	1 701	1 646	1 879	1.52	1.52	2 376.6	1 119.5
Matamoras borough, Pike County .....	(U)	2 312	1 934	2 111	977	921	855	0.70	0.70	3 315.0	1 400.8
Maxatawny township, Berks County ...	(U/R)	5 982	5 724	5 269	1 384	1 270	1 139	26.27	26.24	228.0	52.8
Urban part .....	(U)	3 193	(X)	(X)	319	(X)	(X)	1.87	1.86	1 717.6	171.6
Rural part .....	(R)	2 789	(X)	(X)	1 065	(X)	(X)	24.41	24.38	114.4	43.7
Mayberry township, Montour County ..	(R)	244	207	197	110	93	98	7.21	7.08	34.5	15.5
Mayfield borough, Lackawanna County .....	(U/R)	1 756	1 890	1 812	795	762	670	2.44	2.44	718.6	325.3
Urban part .....	(U)	1 735	(X)	(X)	780	(X)	(X)	1.83	1.83	946.3	425.4
Rural part .....	(R)	21	(X)	(X)	15	(X)	(X)	0.61	0.61	34.4	24.6
Maytown CDP, Lancaster County .....	(U/R)	2 604	1 720	1 479	962	577	481	3.67	3.67	709.4	262.1
Urban part .....	(U)	1 744	(X)	(X)	674	(X)	(X)	0.60	0.60	2 909.6	1 124.5
Rural part .....	(R)	860	(X)	(X)	288	(X)	(X)	3.07	3.07	280.0	93.8
Mead township, Warren County .....	(U/R)	1 555	1 579	1 777	878	871	1 017	85.76	78.51	19.8	11.2
Urban part .....	(U)	552	(X)	(X)	244	(X)	(X)	0.55	0.55	1 007.1	445.2
Rural part .....	(R)	1 003	(X)	(X)	634	(X)	(X)	85.21	77.96	12.9	8.1
Meadowood CDP, Butler County .....	(U)	2 912	3 011	3 320	1 130	1 073	1 100	1.55	1.55	1 881.2	730.0
Meadville city, Crawford County .....	(U/R)	13 685	14 318	15 544	5 985	6 150	6 496	4.36	4.35	3 145.2	1 375.5
Urban part .....	(U)	13 685	(X)	(X)	5 985	(X)	(X)	4.29	4.28	3 195.6	1 397.6
Rural part .....	(R)	–	(X)	(X)	–	(X)	(X)	0.07	0.07	–	–

**Table 6. Population and Housing Units: 1980 to 2000; and Area Measurements and Density: 2000—Con.**

[For information concerning historical counts, see "User Notes." A place or place part is designated as (U) if it has entirely urban land area, as (R) if it has entirely rural land area, or as (U/R) if it has both urban land area and rural land area. An entity shown as entirely urban (U) may have rural water area, which is not included in the total area shown. An entity with land area rounding to less than 0.01 in square miles (shown as "—") has a small amount of land area in square meters (less than 12,949 square meters). Density computed using land area. For information on nonsampling error and definitions, see text]

State Place and [in Selected States] County Subdivision	2000 urban (U) or rural (R) land area	Population			Housing units			2000 area measurements in square miles		2000 average per square mile	
		2000	1990	1980	2000	1990	1980	Total area	Land area	Population	Housing units
<b>The State—Con.</b>											
Mechanicsburg borough, Cumberland County .....	(U)	9 042	9 452	9 487	4 169	4 067	3 706	2.59	2.59	3 494.6	1 611.3
Mechanicsville CDP, Montour County .	(U/R)	3 099	2 803	2 613	1 236	1 017	867	2.04	2.04	1 517.4	605.2
Urban part .....	(U)	2 941	(X)	(X)	1 170	(X)	(X)	1.43	1.43	2 063.2	820.8
Rural part .....	(R)	158	(X)	(X)	66	(X)	(X)	0.62	0.62	256.1	107.0
Mechanicsville borough, Schuylkill County .....	(U)	515	540	519	230	221	196	0.33	0.33	1 559.8	696.6
Media borough, Delaware County .....	(U)	5 533	5 957	6 119	2 966	3 023	3 051	0.75	0.75	7 399.0	3 966.3
Mehoopany township, Wyoming County .....	(R)	993	888	878	406	367	341	17.86	17.16	57.9	23.7
Menallen township, Adams County .....	(R)	2 974	2 700	2 354	1 229	1 195	883	42.82	42.77	69.5	28.7
Menallen township, Fayette County ...	(R)	4 644	4 739	5 201	1 964	1 893	1 867	21.29	21.25	218.6	92.4
Menno township, Mifflin County .....	(R)	1 763	1 637	1 590	551	516	488	23.83	23.83	74.0	23.1
Mercer township, Butler County .....	(U/R)	1 183	1 110	1 103	503	443	408	12.74	12.73	92.9	39.5
Urban part .....	(U)	46	(X)	(X)	21	(X)	(X)	0.11	0.11	401.9	183.5
Rural part .....	(R)	1 137	(X)	(X)	482	(X)	(X)	12.63	12.61	90.1	38.2
Mercer borough, Mercer County .....	(U)	2 391	2 444	2 532	1 086	1 043	1 013	1.24	1.24	1 930.3	876.7
Mercersburg borough, Franklin County .....	(R)	1 540	1 640	1 617	770	727	687	0.97	0.97	1 581.0	790.5
Meridian CDP, Butler County .....	(U/R)	3 794	3 473	2 513	1 524	1 287	813	2.84	2.84	1 337.7	537.3
Urban part .....	(U)	3 598	(X)	(X)	1 442	(X)	(X)	2.36	2.36	1 525.4	611.3
Rural part .....	(R)	196	(X)	(X)	82	(X)	(X)	0.48	0.48	410.5	171.7
Meshoppen borough, Wyoming County .....	(R)	459	439	571	209	197	247	0.71	0.71	642.7	292.6
Meshoppen township, Wyoming County .....	(R)	877	879	786	455	445	288	15.91	15.53	56.5	29.3
Metal township, Franklin County .....	(R)	1 721	1 612	1 576	782	910	871	44.54	44.48	38.7	17.6
Mexico CDP, Juniata County .....	(R)	279	(X)	(X)	116	(X)	(X)	0.74	0.74	375.7	156.2
Meyersdale borough, Somerset County .....	(U)	2 473	2 518	2 581	1 089	1 058	1 097	0.84	0.84	2 950.7	1 299.3
Middleburg borough, Snyder County ..	(R)	1 382	1 422	1 357	653	602	526	0.89	0.89	1 557.3	735.8
Middlebury township, Tioga County ...	(R)	1 221	1 244	1 301	606	509	484	48.77	48.41	25.2	12.5
Middlecreek township, Snyder County .	(R)	1 971	1 791	1 567	754	650	534	14.35	14.33	137.6	52.6
Middlecreek township, Somerset County .....	(R)	797	764	838	688	634	625	33.59	33.50	23.8	20.5
Middle Paxton township, Dauphin County .....	(U/R)	4 823	5 129	4 745	1 988	1 984	1 737	59.20	54.56	88.4	36.4
Urban part .....	(U)	877	(X)	(X)	370	(X)	(X)	0.89	0.89	983.6	415.0
Rural part .....	(R)	3 946	(X)	(X)	1 618	(X)	(X)	58.30	53.67	73.5	30.1
Middleport borough, Schuylkill County .	(R)	458	520	577	245	256	241	0.43	0.43	1 065.4	569.9
Middlesex township, Butler County .....	(U/R)	5 586	5 578	5 480	2 105	1 990	1 861	23.04	22.97	243.2	91.7
Urban part .....	(U)	1 147	(X)	(X)	448	(X)	(X)	1.46	1.46	783.7	306.1
Rural part .....	(R)	4 439	(X)	(X)	1 657	(X)	(X)	21.58	21.50	206.4	77.1
Middlesex township, Cumberland County .....	(U/R)	6 669	5 780	4 506	2 392	2 017	1 637	26.03	25.92	257.2	92.3
Urban part .....	(U)	1 178	(X)	(X)	216	(X)	(X)	0.74	0.74	1 599.9	293.4
Rural part .....	(R)	5 491	(X)	(X)	2 176	(X)	(X)	25.29	25.19	218.0	86.4
Middle Smithfield township, Monroe County .....	(U/R)	11 495	6 382	3 497	6 021	4 526	2 489	54.15	53.13	216.3	113.3
Urban part .....	(U)	2 019	(X)	(X)	782	(X)	(X)	2.92	2.83	713.8	276.5
Rural part .....	(R)	9 476	(X)	(X)	5 239	(X)	(X)	51.23	50.31	188.4	104.1
Middle Taylor township, Cambria County .....	(U/R)	792	802	1 019	331	305	359	4.93	4.81	164.6	68.8
Urban part .....	(U)	111	(X)	(X)	46	(X)	(X)	0.13	0.13	840.1	348.2
Rural part .....	(R)	681	(X)	(X)	285	(X)	(X)	4.79	4.68	145.5	60.9
Middletown township, Bucks County ...	(U)	44 141	43 063	34 246	15 713	14 942	11 652	19.38	19.11	2 309.5	822.1
Middletown borough, Dauphin County .	(U)	9 242	9 254	10 122	4 387	4 201	4 236	2.04	2.04	4 536.5	2 153.4
Middletown township, Delaware County .....	(U/R)	16 064	14 130	12 463	5 641	4 482	4 025	13.47	13.47	1 192.6	418.8
Urban part .....	(U)	15 848	(X)	(X)	5 573	(X)	(X)	11.80	11.80	1 343.0	472.3
Rural part .....	(R)	216	(X)	(X)	68	(X)	(X)	1.67	1.67	129.4	40.7
Middletown CDP, Northampton County .....	(U)	7 378	6 866	5 801	2 862	2 444	1 943	2.58	2.58	2 858.1	1 108.7
Middletown township, Susquehanna County .....	(R)	340	339	363	264	236	177	28.71	28.70	11.8	9.2
Midland borough, Beaver County .....	(U)	3 137	3 321	4 310	1 651	1 688	1 875	2.04	2.04	1 537.1	809.0
Midway CDP, Adams County .....	(U)	2 323	2 254	1 599	923	882	548	0.68	0.68	3 421.6	1 359.5
Midway borough, Washington County .	(R)	982	1 043	1 187	431	447	430	0.44	0.44	2 225.0	976.6
Mifflin township, Columbia County .....	(U/R)	2 251	2 305	2 192	953	875	777	20.00	19.18	117.4	49.7
Urban part .....	(U)	1 200	(X)	(X)	523	(X)	(X)	1.12	1.12	1 073.6	467.9
Rural part .....	(R)	1 051	(X)	(X)	430	(X)	(X)	18.88	18.06	58.2	23.8
Mifflin township, Dauphin County .....	(R)	662	676	553	231	235	190	15.35	15.35	43.1	15.0



**Table 6. Population and Housing Units: 1980 to 2000; and Area Measurements and Density: 2000—Con.**

[For information concerning historical counts, see "User Notes." A place or place part is designated as (U) if it has entirely urban land area, as (R) if it has entirely rural land area, or as (U/R) if it has both urban land area and rural land area. An entity shown as entirely urban (U) may have rural water area, which is not included in the total area shown. An entity with land area rounding to less than 0.01 in square miles (shown as "-") has a small amount of land area in square meters (less than 12,949 square meters). Density computed using land area. For information on nonsampling error and definitions, see text]

State Place and [in Selected States] County Subdivision	2000 urban (U) or rural (R) land area	Population			Housing units			2000 area measurements in square miles		2000 average per square mile	
		2000	1990	1980	2000	1990	1980	Total area	Land area	Population	Housing units
<b>The State—Con.</b>											
Mifflin borough, Juniata County .....	(U/R)	627	660	648	260	266	270	0.18	0.18	3 506.9	1 454.2
Urban part .....	(U)	626	(X)	(X)	259	(X)	(X)	0.16	0.16	4 003.5	1 656.4
Rural part .....	(R)	1	(X)	(X)	1	(X)	(X)	0.02	0.02	44.6	44.6
Mifflin township, Lycoming County ....	(R)	1 145	1 110	985	470	428	362	27.89	27.87	41.1	16.9
Mifflinburg borough, Union County ....	(U)	3 594	3 480	3 151	1 605	1 442	1 351	1.82	1.82	1 976.0	882.4
Mifflintown borough, Juniata County ...	(U)	861	866	783	395	393	357	0.14	0.14	6 184.9	2 837.4
Mifflinville CDP, Columbia County .....	(U/R)	1 213	1 329	1 341	534	498	485	1.38	1.38	876.0	385.7
Urban part .....	(U)	1 180	(X)	(X)	512	(X)	(X)	0.84	0.84	1 404.0	609.2
Rural part .....	(R)	33	(X)	(X)	22	(X)	(X)	0.54	0.54	60.6	40.4
Miles township, Centre County .....	(R)	1 573	1 494	1 375	693	621	555	62.74	62.74	25.1	11.0
Milesburg borough, Centre County ....	(U)	1 187	1 144	1 309	482	464	478	0.45	0.45	2 646.1	1 074.5
Milford township, Bucks County .....	(U/R)	8 810	7 360	6 053	3 161	2 525	2 105	28.09	28.06	314.0	112.7
Urban part .....	(U)	5 048	(X)	(X)	1 784	(X)	(X)	6.86	6.86	735.8	260.0
Rural part .....	(R)	3 762	(X)	(X)	1 377	(X)	(X)	21.23	21.20	177.5	65.0
Milford township, Juniata County .....	(U/R)	1 758	1 429	1 452	747	593	547	40.43	40.01	43.9	18.7
Urban part .....	(U)	285	(X)	(X)	139	(X)	(X)	0.33	0.33	855.2	417.1
Rural part .....	(R)	1 473	(X)	(X)	608	(X)	(X)	40.10	39.67	37.1	15.3
Milford borough, Pike County .....	(R)	1 104	1 064	1 143	560	564	521	0.48	0.48	2 318.1	1 175.8
Milford township, Pike County .....	(R)	1 292	1 013	663	594	563	307	12.62	12.48	103.5	47.6
Milford township, Somerset County ...	(R)	1 561	1 544	1 580	658	666	582	29.25	29.25	53.4	22.5
Millbourne borough, Delaware County .	(U)	943	831	652	420	418	415	0.07	0.07	13 749.1	6 123.7
Millcreek township, Clarion County ....	(R)	415	407	371	496	455	470	29.25	28.94	14.3	17.1
Millcreek township, Erie County .....	(U/R)	52 129	46 820	44 303	22 369	19 285	16 273	29.48	29.48	1 768.5	758.9
Urban part .....	(U)	51 934	(X)	(X)	22 298	(X)	(X)	26.79	26.78	1 939.4	832.7
Rural part .....	(R)	195	(X)	(X)	71	(X)	(X)	2.70	2.70	72.3	26.3
Mill Creek borough, Huntingdon County .....	(R)	351	392	367	139	167	148	0.37	0.37	945.6	374.5
Millcreek township, Lebanon County ..	(U/R)	2 921	2 687	2 564	1 090	968	912	20.37	20.36	143.5	53.5
Urban part .....	(U)	1 412	(X)	(X)	595	(X)	(X)	1.01	1.01	1 404.5	591.8
Rural part .....	(R)	1 509	(X)	(X)	495	(X)	(X)	19.36	19.35	78.0	25.6
Mill Creek township, Lycoming County .	(R)	572	477	417	238	206	151	11.40	11.40	50.2	20.9
Mill Creek township, Mercer County ...	(R)	639	604	587	265	276	257	19.34	18.93	33.7	14.0
Miller township, Huntingdon County ...	(R)	514	474	404	239	220	179	22.43	22.43	22.9	10.7
Miller township, Perry County .....	(R)	953	894	660	425	403	290	12.85	12.51	76.2	34.0
Millersburg borough, Dauphin County .	(U)	2 562	2 729	2 770	1 315	1 294	1 235	0.78	0.78	3 290.2	1 688.7
Millerstown borough, Perry County ....	(R)	679	646	550	292	274	235	0.92	0.86	788.7	339.2
Millersville borough, Lancaster County .	(U)	7 774	8 099	7 668	2 469	2 324	2 027	2.04	2.04	3 811.4	1 210.5
Mill Hall borough, Clinton County .....	(U)	1 568	1 702	1 744	710	723	692	1.01	1.01	1 554.8	704.0
Millheim borough, Centre County .....	(R)	749	847	800	333	357	339	1.31	1.31	572.6	254.6
Millstone township, Elk County .....	(R)	95	85	121	403	381	375	41.65	41.57	2.3	9.7
Millvale borough, Allegheny County ...	(U)	4 028	4 341	4 772	2 085	2 078	2 149	0.65	0.65	6 187.1	3 202.6
Mill Village borough, Erie County .....	(R)	412	429	427	162	154	148	0.91	0.91	452.6	177.9
Millville borough, Columbia County .....	(R)	991	969	975	408	392	346	0.95	0.95	1 039.7	428.0
Milroy CDP, Mifflin County .....	(U/R)	1 386	1 456	1 594	614	600	621	0.67	0.67	2 072.0	917.9
Urban part .....	(U)	1 386	(X)	(X)	614	(X)	(X)	0.66	0.66	2 087.1	924.6
Rural part .....	(R)	-	(X)	(X)	-	(X)	(X)	-	-	-	-
Milton borough, Northumberland County .....	(U/R)	6 650	6 746	6 730	3 000	2 806	2 729	3.75	3.46	1 922.6	867.3
Urban part .....	(U)	6 650	(X)	(X)	3 000	(X)	(X)	3.40	3.40	1 953.2	881.2
Rural part .....	(R)	-	(X)	(X)	-	(X)	(X)	0.35	0.05	-	-
Mineral township, Venango County ....	(R)	533	514	519	274	263	252	22.52	22.52	23.7	12.2
Minersville borough, Schuylkill County .	(U)	4 552	4 877	5 635	2 312	2 322	2 416	0.66	0.66	6 948.9	3 529.4
Modena borough, Chester County ....	(U)	610	563	672	211	206	215	0.33	0.33	1 847.4	639.0
Mohnton borough, Berks County .....	(U)	2 963	2 484	2 156	1 259	1 044	858	0.87	0.87	3 396.0	1 443.0
Monaca borough, Beaver County .....	(U)	6 286	6 739	7 661	2 892	2 772	2 856	2.09	2.09	3 004.0	1 382.1
Monaghan township, York County .....	(U/R)	2 132	2 009	1 645	881	751	570	12.95	12.95	164.6	68.0
Urban part .....	(U)	555	(X)	(X)	199	(X)	(X)	0.91	0.91	608.9	218.3
Rural part .....	(R)	1 577	(X)	(X)	682	(X)	(X)	12.04	12.04	131.0	56.7
Monessen city, Westmoreland County .	(U)	8 669	9 901	11 928	4 468	4 902	5 051	2.90	2.90	2 986.8	1 539.4
Monongahela township, Greene County .....	(R)	1 714	1 858	1 920	726	734	714	17.83	17.27	99.2	42.0
Monongahela city, Washington County .....	(U)	4 761	4 928	5 950	2 382	2 419	2 593	1.93	1.93	2 472.4	1 237.0
Monroe township, Bedford County ....	(R)	1 372	1 305	1 202	672	597	515	88.05	88.04	15.6	7.6
Monroe borough, Bradford County ....	(U/R)	514	540	627	224	233	226	0.65	0.65	789.6	344.1
Urban part .....	(U)	469	(X)	(X)	203	(X)	(X)	0.43	0.43	1 083.2	468.8
Rural part .....	(R)	45	(X)	(X)	21	(X)	(X)	0.22	0.22	206.5	96.4

**Table 6. Population and Housing Units: 1980 to 2000; and Area Measurements and Density: 2000—Con.**

[For information concerning historical counts, see "User Notes." A place or place part is designated as (U) if it has entirely urban land area, as (R) if it has entirely rural land area, or as (U/R) if it has both urban land area and rural land area. An entity shown as entirely urban (U) may have rural water area, which is not included in the total area shown. An entity with land area rounding to less than 0.01 in square miles (shown as "-") has a small amount of land area in square meters (less than 12,949 square meters). Density computed using land area. For information on nonsampling error and definitions, see text]

State Place and [in Selected States] County Subdivision	2000 urban (U) or rural (R) land area	Population			Housing units			2000 area measurements in square miles		2000 average per square mile	
		2000	1990	1980	2000	1990	1980	Total area	Land area	Population	Housing units
<b>The State—Con.</b>											
Monroe township, Bradford County . . .	(U/R)	1 271	1 235	1 214	586	545	449	36.50	36.50	34.8	16.1
Urban part . . . . .	(U)	7	(X)	(X)	2	(X)	(X)	0.04	0.04	182.5	52.2
Rural part . . . . .	(R)	1 264	(X)	(X)	584	(X)	(X)	36.46	36.46	34.7	16.0
Monroe township, Clarion County . . . .	(U/R)	1 587	1 314	1 247	648	527	461	29.73	29.47	53.9	22.0
Urban part . . . . .	(U)	197	(X)	(X)	92	(X)	(X)	0.04	0.04	4 585.1	2 141.3
Rural part . . . . .	(R)	1 390	(X)	(X)	556	(X)	(X)	29.69	29.43	47.2	18.9
Monroe township, Cumberland County . . . . .	(U/R)	5 530	5 468	4 836	2 165	2 004	1 693	26.14	26.14	211.5	82.8
Urban part . . . . .	(U)	1 439	(X)	(X)	608	(X)	(X)	2.23	2.23	646.6	273.2
Rural part . . . . .	(R)	4 091	(X)	(X)	1 557	(X)	(X)	23.92	23.92	171.1	65.1
Monroe township, Juniata County . . . .	(R)	2 042	1 800	1 651	765	661	601	19.63	19.63	104.0	39.0
Monroe township, Snyder County . . . .	(U/R)	4 012	3 881	3 502	1 772	1 605	1 387	15.76	15.63	256.6	113.4
Urban part . . . . .	(U)	2 165	(X)	(X)	1 034	(X)	(X)	3.65	3.59	603.4	288.2
Rural part . . . . .	(R)	1 847	(X)	(X)	738	(X)	(X)	12.11	12.05	153.3	61.3
Monroe township, Wyoming County . . .	(R)	1 836	1 802	1 813	785	688	643	20.85	20.74	88.5	37.8
Mont Alto borough, Franklin County . . .	(U)	1 357	1 395	1 592	576	455	437	0.58	0.58	2 339.5	993.1
Montgomery township, Franklin County . . . . .	(R)	4 949	4 558	4 252	1 849	1 610	1 406	67.11	67.10	73.8	27.6
Montgomery township, Indiana County . . . . .	(R)	1 706	1 729	1 813	701	671	641	28.70	28.66	59.5	24.5
Montgomery borough, Lycoming County . . . . .	(U)	1 695	1 631	1 653	680	649	659	0.54	0.54	3 117.2	1 250.6
Montgomery township, Montgomery County . . . . .	(U)	22 025	12 179	5 718	8 053	4 825	2 024	10.66	10.66	2 067.1	755.8
Montgomeryville CDP, Montgomery County . . . . .	(U)	12 031	9 114	(X)	4 158	3 322	(X)	4.77	4.77	2 521.8	871.5
Montour township, Columbia County . .	(U/R)	1 437	1 419	1 580	612	580	569	9.63	9.22	155.9	66.4
Urban part . . . . .	(U)	626	(X)	(X)	274	(X)	(X)	0.73	0.73	855.4	374.4
Rural part . . . . .	(R)	811	(X)	(X)	338	(X)	(X)	8.90	8.49	95.6	39.8
Montoursville borough, Lycoming County . . . . .	(U/R)	4 777	4 983	5 403	2 169	2 098	2 061	4.17	4.04	1 181.0	536.3
Urban part . . . . .	(U)	4 777	(X)	(X)	2 169	(X)	(X)	3.74	3.74	1 277.8	580.2
Rural part . . . . .	(R)	-	(X)	(X)	-	(X)	(X)	0.44	0.31	-	-
Montrose borough, Susquehanna County . . . . .	(R)	1 664	1 982	1 980	834	868	881	1.29	1.29	1 288.2	645.7
Monument CDP, Centre County . . . . .	(R)	133	(X)	(X)	55	(X)	(X)	0.19	0.19	697.5	288.4
Moon township, Allegheny County . . . .	(U/R)	22 290	19 631	20 935	9 200	7 857	7 406	24.08	23.74	939.1	387.6
Urban part . . . . .	(U)	22 172	(X)	(X)	9 149	(X)	(X)	22.78	22.78	973.4	401.7
Rural part . . . . .	(R)	118	(X)	(X)	51	(X)	(X)	1.30	0.96	123.1	53.2
Moore township, Northampton County .	(U/R)	8 673	8 418	7 519	3 464	3 124	2 729	37.49	37.46	231.5	92.5
Urban part . . . . .	(U)	2 544	(X)	(X)	1 052	(X)	(X)	2.65	2.65	960.6	397.2
Rural part . . . . .	(R)	6 129	(X)	(X)	2 412	(X)	(X)	34.84	34.81	176.1	69.3
Moosic borough, Lackawanna County . .	(U/R)	5 575	5 397	6 068	2 206	2 157	2 190	6.52	6.46	863.4	341.6
Urban part . . . . .	(U)	5 447	(X)	(X)	2 148	(X)	(X)	3.64	3.64	1 495.4	589.7
Rural part . . . . .	(R)	128	(X)	(X)	58	(X)	(X)	2.88	2.81	45.5	20.6
Moreland township, Lycoming County .	(R)	1 036	984	868	391	348	303	23.94	23.94	43.3	16.3
Morgan township, Greene County . . . .	(R)	2 600	2 887	2 955	1 117	1 037	999	24.55	24.53	106.0	45.5
Morris township, Clearfield County . . .	(U/R)	3 063	2 680	3 006	1 296	1 104	1 136	19.76	19.74	155.1	65.6
Urban part . . . . .	(U)	536	(X)	(X)	248	(X)	(X)	0.64	0.64	835.0	386.3
Rural part . . . . .	(R)	2 527	(X)	(X)	1 048	(X)	(X)	19.12	19.10	132.3	54.9
Morris township, Greene County . . . . .	(R)	1 040	898	870	375	333	301	35.82	35.80	29.0	10.5
Morris township, Huntingdon County . .	(R)	416	415	342	158	161	117	12.09	12.09	34.4	13.1
Morris township, Tioga County . . . . .	(R)	646	675	656	551	526	517	73.50	73.47	8.8	7.5
Morris township, Washington County . .	(R)	1 272	1 145	1 191	454	431	409	28.38	28.37	44.8	16.0
Morrisville borough, Bucks County . . .	(U)	10 023	9 765	9 845	4 313	4 185	3 919	1.78	1.77	5 659.0	2 435.1
Morrisville CDP, Greene County . . . . .	(U/R)	1 443	1 365	1 518	680	622	633	1.52	1.52	947.7	446.6
Urban part . . . . .	(U)	1 199	(X)	(X)	572	(X)	(X)	0.66	0.66	1 814.5	865.6
Rural part . . . . .	(R)	244	(X)	(X)	108	(X)	(X)	0.86	0.86	283.1	125.3
Morton borough, Delaware County . . . .	(U)	2 715	2 851	2 412	1 209	1 219	975	0.36	0.36	7 502.4	3 340.8
Moscow borough, Lackawanna County . . . . .	(R)	1 883	1 527	1 536	714	578	525	2.75	2.75	684.3	259.5
Mountainhome CDP, Monroe County . .	(R)	1 169	1 042	(X)	566	489	(X)	1.89	1.89	619.0	299.7
Mountain Top CDP, Luzerne County . .	(U/R)	15 269	(X)	(X)	5 774	(X)	(X)	69.01	68.17	224.0	84.7
Urban part . . . . .	(U)	8 120	(X)	(X)	2 978	(X)	(X)	5.89	5.89	1 379.2	505.8
Rural part . . . . .	(R)	7 149	(X)	(X)	2 796	(X)	(X)	63.12	62.28	114.8	44.9
Mount Carbon borough, Schuylkill County . . . . .	(U/R)	87	132	157	47	56	61	0.06	0.06	1 414.1	763.9
Urban part . . . . .	(U)	83	(X)	(X)	44	(X)	(X)	0.02	0.02	3 685.5	1 953.8
Rural part . . . . .	(R)	4	(X)	(X)	3	(X)	(X)	0.04	0.04	102.6	76.9
Mount Carmel borough, Northumberland County . . . . .	(U)	6 390	7 196	8 190	3 629	3 725	3 879	0.66	0.66	9 655.6	5 483.6
Mount Carmel township, Northumberland County . . . . .	(U/R)	2 701	2 679	2 599	1 250	1 189	1 091	21.99	21.81	123.8	57.3
Urban part . . . . .	(U)	1 314	(X)	(X)	616	(X)	(X)	0.78	0.78	1 685.2	790.0
Rural part . . . . .	(R)	1 387	(X)	(X)	634	(X)	(X)	21.21	21.03	66.0	30.1

**Table 6. Population and Housing Units: 1980 to 2000; and Area Measurements and Density: 2000—Con.**

[For information concerning historical counts, see "User Notes." A place or place part is designated as (U) if it has entirely urban land area, as (R) if it has entirely rural land area, or as (U/R) if it has both urban land area and rural land area. An entity shown as entirely urban (U) may have rural water area, which is not included in the total area shown. An entity with land area rounding to less than 0.01 in square miles (shown as "–") has a small amount of land area in square meters (less than 12,949 square meters). Density computed using land area. For information on nonsampling error and definitions, see text]

State Place and [in Selected States] County Subdivision	2000 urban (U) or rural (R) land area	Population			Housing units			2000 area measurements in square miles		2000 average per square mile	
		2000	1990	1980	2000	1990	1980	Total area	Land area	Population	Housing units
<b>The State—Con.</b>											
Mount Cobb CDP, Lackawanna County .....	(R)	2 140	2 043	(X)	893	843	(X)	16.80	16.62	128.7	53.7
Mount Gretna borough, Lebanon County .....	(R)	242	303	280	205	186	191	0.16	0.16	1 557.5	1 319.4
Mount Gretna Heights CDP, Lebanon County .....	(R)	360	(X)	(X)	292	(X)	(X)	0.13	0.13	2 815.5	2 283.7
Mount Holly Springs borough, Cumberland County .....	(U/R)	1 925	1 925	2 068	926	838	795	1.56	1.51	1 276.8	614.2
Urban part .....	(U)	1 802	(X)	(X)	862	(X)	(X)	0.84	0.78	2 307.0	1 103.6
Rural part .....	(R)	123	(X)	(X)	64	(X)	(X)	0.73	0.73	169.3	88.1
Mount Jewett borough, McKean County .....	(R)	1 070	1 029	1 053	504	477	465	2.38	2.38	449.1	211.5
Mount Joy township, Adams County ...	(U/R)	3 232	2 848	2 564	1 267	1 039	869	26.12	25.90	124.8	48.9
Urban part .....	(U)	1 021	(X)	(X)	439	(X)	(X)	1.18	0.99	1 033.2	444.2
Rural part .....	(R)	2 211	(X)	(X)	828	(X)	(X)	24.94	24.91	88.8	33.2
Mount Joy borough, Lancaster County .	(U)	6 765	6 398	5 680	2 957	2 628	2 284	2.35	2.35	2 884.7	1 260.9
Mount Joy township, Lancaster County .....	(U/R)	7 944	6 227	5 128	2 947	2 213	1 640	27.96	27.96	284.1	105.4
Urban part .....	(U)	4 067	(X)	(X)	1 609	(X)	(X)	4.56	4.56	891.4	352.6
Rural part .....	(R)	3 877	(X)	(X)	1 338	(X)	(X)	23.40	23.40	165.7	57.2
Mount Lebanon township, Allegheny County .....	(U)	33 017	33 362	34 414	14 089	14 159	13 356	6.05	6.05	5 457.2	2 328.7
Mount Lebanon CDP, Allegheny County .....	(U)	33 017	33 362	34 414	14 089	14 159	13 356	6.05	6.05	5 457.2	2 328.7
Mount Oliver borough, Allegheny County .....	(U)	3 970	4 160	4 576	1 864	1 893	1 935	0.34	0.34	11 720.0	5 502.8
Mount Penn borough, Berks County ...	(U)	3 016	2 883	3 025	1 335	1 303	1 314	0.43	0.43	7 076.8	3 132.5
Mount Pleasant township, Adams County .....	(U/R)	4 420	4 076	3 473	1 681	1 463	1 157	30.70	30.63	144.3	54.9
Urban part .....	(U)	937	(X)	(X)	391	(X)	(X)	1.12	1.08	863.9	360.5
Rural part .....	(R)	3 483	(X)	(X)	1 290	(X)	(X)	29.59	29.55	117.9	43.7
Mount Pleasant township, Columbia County .....	(R)	1 459	1 383	1 276	561	495	417	17.45	17.45	83.6	32.1
Mount Pleasant township, Washington County .....	(U/R)	3 422	3 555	3 612	1 348	1 350	1 194	35.72	35.63	96.0	37.8
Urban part .....	(U)	139	(X)	(X)	67	(X)	(X)	0.09	0.09	1 578.7	761.0
Rural part .....	(R)	3 283	(X)	(X)	1 281	(X)	(X)	35.63	35.55	92.4	36.0
Mount Pleasant township, Wayne County .....	(R)	1 345	1 282	1 196	759	712	546	57.68	56.72	23.7	13.4
Mount Pleasant borough, Westmoreland County .....	(U)	4 728	4 787	5 354	2 227	2 189	2 267	1.15	1.15	4 127.5	1 944.1
Mount Pleasant township, Westmoreland County .....	(U/R)	11 153	11 341	11 851	4 668	4 508	4 339	55.94	55.77	200.0	83.7
Urban part .....	(U)	5 151	(X)	(X)	2 209	(X)	(X)	6.10	6.09	845.5	362.6
Rural part .....	(R)	6 002	(X)	(X)	2 459	(X)	(X)	49.84	49.68	120.8	49.5
Mount Pleasant Mills CDP, Snyder County .....	(R)	342	(X)	(X)	152	(X)	(X)	1.51	1.51	225.9	100.4
Mount Pocono borough, Monroe County .....	(U/R)	2 742	1 795	1 237	1 239	1 119	578	3.47	3.46	792.2	358.0
Urban part .....	(U)	2 587	(X)	(X)	1 147	(X)	(X)	1.64	1.64	1 581.5	701.2
Rural part .....	(R)	155	(X)	(X)	92	(X)	(X)	1.83	1.83	84.9	50.4
Mount Union borough, Huntingdon County .....	(U)	2 504	2 878	3 101	1 288	1 373	1 354	1.13	1.13	2 221.6	1 142.8
Mountville borough, Lancaster County .	(U)	2 444	1 977	1 505	1 041	791	585	0.86	0.86	2 856.8	1 216.8
Mount Wolf borough, York County ....	(U/R)	1 373	1 365	1 517	570	564	558	0.54	0.54	2 530.6	1 050.6
Urban part .....	(U)	1 373	(X)	(X)	570	(X)	(X)	0.53	0.53	2 583.6	1 072.6
Rural part .....	(R)	–	(X)	(X)	–	(X)	(X)	0.01	0.01	–	–
Muddy Creek township, Butler County .	(R)	2 267	2 139	1 832	941	827	643	23.83	21.82	103.9	43.1
Muhlenberg township, Berks County ..	(U/R)	16 305	12 636	13 031	6 897	5 159	4 985	12.19	12.02	1 357.0	574.0
Urban part .....	(U)	15 675	(X)	(X)	6 649	(X)	(X)	9.20	9.17	1 708.6	724.8
Rural part .....	(R)	630	(X)	(X)	248	(X)	(X)	3.00	2.84	221.7	87.3
Muncy borough, Lycoming County ....	(U)	2 663	2 702	2 700	1 233	1 150	1 114	0.84	0.84	3 174.3	1 469.7
Muncy township, Lycoming County ....	(U/R)	1 059	1 036	1 051	437	422	378	15.76	15.62	67.8	28.0
Urban part .....	(U)	14	(X)	(X)	4	(X)	(X)	0.01	0.01	1 330.1	380.0
Rural part .....	(R)	1 045	(X)	(X)	433	(X)	(X)	15.75	15.61	66.9	27.7
Muncy Creek township, Lycoming County .....	(U/R)	3 487	3 401	3 427	1 453	1 353	1 226	20.74	20.15	173.1	72.1
Urban part .....	(U)	1 965	(X)	(X)	822	(X)	(X)	2.81	2.81	699.0	292.4
Rural part .....	(R)	1 522	(X)	(X)	631	(X)	(X)	17.92	17.34	87.8	36.4
Munhall borough, Allegheny County ...	(U)	12 264	13 158	14 535	5 780	5 835	5 798	2.31	2.31	5 311.2	2 503.2
Municipality of Monroeville borough, Allegheny County .....	(U)	29 349	29 169	30 977	13 159	12 644	11 359	19.80	19.79	1 483.0	664.9
Municipality of Murrysville borough, Westmoreland County .....	(U/R)	18 872	17 240	16 036	7 396	6 217	5 197	36.94	36.93	511.0	200.3
Urban part .....	(U)	14 460	(X)	(X)	5 648	(X)	(X)	12.25	12.25	1 180.8	461.2
Rural part .....	(R)	4 412	(X)	(X)	1 748	(X)	(X)	24.69	24.69	178.7	70.8
Munster township, Cambria County ...	(R)	675	688	675	240	216	197	14.19	14.13	47.8	17.0

**Table 6. Population and Housing Units: 1980 to 2000; and Area Measurements and Density: 2000—Con.**

[For information concerning historical counts, see "User Notes." A place or place part is designated as (U) if it has entirely urban land area, as (R) if it has entirely rural land area, or as (U/R) if it has both urban land area and rural land area. An entity shown as entirely urban (U) may have rural water area, which is not included in the total area shown. An entity with land area rounding to less than 0.01 in square miles (shown as "—") has a small amount of land area in square meters (less than 12,949 square meters). Density computed using land area. For information on nonsampling error and definitions, see text]

State Place and [in Selected States] County Subdivision	2000 urban (U) or rural (R) land area	Population			Housing units			2000 area measurements in square miles		2000 average per square mile	
		2000	1990	1980	2000	1990	1980	Total area	Land area	Population	Housing units
<b>The State—Con.</b>											
Myerstown borough, Lebanon County . . . . .	(U)	3 171	3 236	3 131	1 339	1 232	1 164	0.89	0.89	3 559.1	1 502.9
Nanticoke city, Luzerne County . . . . .	(U)	10 955	12 267	13 044	5 487	5 635	5 699	3.51	3.51	3 124.0	1 564.7
Nanty-Glo borough, Cambria County . . . . .	(U)	3 054	3 190	3 936	1 362	1 296	1 389	1.84	1.83	1 670.1	744.8
Napier township, Bedford County . . . . .	(R)	2 145	2 054	1 977	1 156	985	1 155	58.59	57.90	37.0	20.0
Narberth borough, Montgomery County . . . . .	(U)	4 233	4 278	4 496	1 981	2 044	1 948	0.49	0.49	8 571.7	4 011.5
Nazareth borough, Northampton County . . . . .	(U)	6 023	5 713	5 443	2 658	2 546	2 295	1.67	1.67	3 603.8	1 590.4
Nelson township, Tioga County . . . . .	(R)	587	514	377	252	198	136	11.29	11.28	52.0	22.3
Nemacolin CDP, Greene County . . . . .	(U/R)	1 034	1 097	1 235	451	450	462	1.56	1.41	732.0	319.3
Urban part . . . . .	(U)	1 031	(X)	(X)	450	(X)	(X)	1.37	1.37	752.4	328.4
Rural part . . . . .	(R)	3	(X)	(X)	1	(X)	(X)	0.19	0.04	71.0	23.7
Nescopeck borough, Luzerne County . . . . .	(U)	1 528	1 651	1 768	729	735	758	1.00	1.00	1 534.8	732.3
Nescopeck township, Luzerne County . . . . .	(U/R)	1 096	1 072	833	459	394	324	18.75	18.08	60.6	25.4
Urban part . . . . .	(U)	4	(X)	(X)	3	(X)	(X)	—	—	1 152.9	864.7
Rural part . . . . .	(R)	1 092	(X)	(X)	456	(X)	(X)	18.75	18.08	60.4	25.2
Neshannock township, Lawrence County . . . . .	(U/R)	9 216	8 373	8 662	3 978	3 436	3 190	17.39	17.33	531.9	229.6
Urban part . . . . .	(U)	7 108	(X)	(X)	3 118	(X)	(X)	6.12	6.10	1 164.4	510.8
Rural part . . . . .	(R)	2 108	(X)	(X)	860	(X)	(X)	11.28	11.22	187.8	76.6
Nesquehoning borough, Carbon County . . . . .	(R)	3 288	3 364	3 346	1 599	1 527	1 436	21.58	21.16	155.4	75.6
Nether Providence township, Delaware County . . . . .	(U)	13 456	13 229	12 730	5 125	5 045	4 354	4.72	4.71	2 857.7	1 088.4
Nether Providence Township CDP, Delaware County . . . . .	(U)	13 456	13 229	12 730	5 125	5 045	4 354	4.72	4.71	2 857.7	1 088.4
Neville township, Allegheny County . . . . .	(U)	1 232	1 273	1 416	676	689	699	1.33	1.33	929.4	510.0
New Albany borough, Bradford County . . . . .	(R)	306	306	336	147	138	145	0.48	0.48	642.3	308.6
New Alexandria borough, Westmoreland County . . . . .	(R)	595	571	697	271	248	261	0.84	0.84	704.2	320.7
New Baltimore borough, Somerset County . . . . .	(R)	168	162	221	75	65	75	0.32	0.32	531.7	237.4
New Beaver borough, Lawrence County . . . . .	(R)	1 677	1 736	1 885	696	662	671	14.51	14.47	115.9	48.1
New Berlin borough, Union County . . . . .	(R)	838	892	783	355	343	295	0.45	0.45	1 882.4	797.4
Newberry township, York County . . . . .	(U/R)	14 332	12 003	10 047	5 706	4 546	3 469	30.72	30.44	470.8	187.4
Urban part . . . . .	(U)	10 757	(X)	(X)	4 247	(X)	(X)	14.34	14.34	749.9	296.1
Rural part . . . . .	(R)	3 575	(X)	(X)	1 459	(X)	(X)	16.38	16.10	222.1	90.6
New Bethlehem borough, Clarion County . . . . .	(R)	1 057	1 151	1 441	575	590	651	0.48	0.48	2 217.9	1 206.5
New Boston-Morea CDP, Schuylkill County . . . . .	(R)	441	(X)	(X)	197	(X)	(X)	0.47	0.42	1 054.2	470.9
New Brighton borough, Beaver County . . . . .	(U)	6 641	6 854	7 364	2 999	3 116	3 056	1.03	1.03	6 450.1	2 912.8
New Britain borough, Bucks County . . . . .	(U)	3 125	2 174	2 519	930	828	711	1.27	1.27	2 454.1	730.3
New Britain township, Bucks County . . . . .	(U/R)	10 698	9 099	7 415	3 969	3 284	2 394	15.25	14.70	727.6	270.0
Urban part . . . . .	(U)	8 909	(X)	(X)	3 306	(X)	(X)	5.47	5.47	1 628.0	604.1
Rural part . . . . .	(R)	1 789	(X)	(X)	663	(X)	(X)	9.78	9.23	193.8	71.8
New Buffalo borough, Perry County . . . . .	(R)	123	145	156	59	60	60	0.07	0.07	1 843.5	884.3
Newburg borough, Clearfield County . . . . .	(R)	81	117	132	52	47	54	1.72	1.72	47.0	30.2
Newburg borough, Cumberland County . . . . .	(R)	372	312	303	148	123	123	0.26	0.26	1 458.1	580.1
New Castle city, Lawrence County . . . . .	(U)	26 309	28 334	33 621	11 709	12 463	13 325	8.58	8.54	3 082.0	1 371.6
New Castle township, Schuylkill County . . . . .	(U/R)	395	567	718	202	231	264	12.42	12.21	32.3	16.5
Urban part . . . . .	(U)	248	(X)	(X)	124	(X)	(X)	0.02	0.02	10 439.9	5 220.0
Rural part . . . . .	(R)	147	(X)	(X)	78	(X)	(X)	12.39	12.19	12.1	6.4
New Castle Northwest CDP, Lawrence County . . . . .	(U)	1 535	1 515	1 685	731	686	698	0.86	0.86	1 791.8	853.3
New Centerville borough, Somerset County . . . . .	(R)	193	211	213	86	84	80	0.28	0.28	686.0	305.7
New Columbus borough, Luzerne County . . . . .	(R)	215	228	214	96	91	74	3.16	3.16	68.1	30.4
New Cumberland borough, Cumberland County . . . . .	(U)	7 349	7 665	8 051	3 417	3 410	3 278	1.67	1.67	4 389.7	2 041.0
New Eagle borough, Washington County . . . . .	(U)	2 262	2 172	2 617	1 068	951	990	1.03	1.03	2 189.4	1 033.7
Newell borough, Fayette County . . . . .	(R)	551	518	629	232	217	246	0.77	0.62	892.6	375.8
New Florence borough, Westmoreland County . . . . .	(R)	784	854	855	365	356	342	0.36	0.35	2 242.4	1 044.0
New Freedom borough, York County . . . . .	(U)	3 512	2 920	2 205	1 340	1 055	783	2.05	2.05	1 711.8	653.1

**Table 6. Population and Housing Units: 1980 to 2000; and Area Measurements and Density: 2000—Con.**

[For information concerning historical counts, see "User Notes." A place or place part is designated as (U) if it has entirely urban land area, as (R) if it has entirely rural land area, or as (U/R) if it has both urban land area and rural land area. An entity shown as entirely urban (U) may have rural water area, which is not included in the total area shown. An entity with land area rounding to less than 0.01 in square miles (shown as "-") has a small amount of land area in square meters (less than 12,949 square meters). Density computed using land area. For information on nonsampling error and definitions, see text]

State Place and [in Selected States] County Subdivision	2000 urban (U) or rural (R) land area	Population			Housing units			2000 area measurements in square miles		2000 average per square mile	
		2000	1990	1980	2000	1990	1980	Total area	Land area	Population	Housing units
<b>The State—Con.</b>											
New Galilee borough, Beaver County...	(R)	424	500	596	189	208	221	0.28	0.28	1 522.5	678.6
New Garden township, Chester County .....	(U/R)	9 083	5 430	4 790	2 831	1 778	1 549	16.19	16.14	562.9	175.5
Urban part .....	(U)	8 106	(X)	(X)	2 539	(X)	(X)	11.69	11.64	696.6	218.2
Rural part .....	(R)	977	(X)	(X)	292	(X)	(X)	4.50	4.50	217.1	64.9
New Hanover township, Montgomery County .....	(U/R)	7 369	5 956	4 623	2 615	2 076	1 550	21.60	21.59	341.3	121.1
Urban part .....	(U)	4 185	(X)	(X)	1 397	(X)	(X)	4.85	4.85	862.5	287.9
Rural part .....	(R)	3 184	(X)	(X)	1 218	(X)	(X)	16.74	16.74	190.2	72.8
New Holland borough, Lancaster County .....	(U)	5 092	4 484	4 147	2 159	1 885	1 589	2.08	2.08	2 444.2	1 036.3
New Hope borough, Bucks County .....	(U)	2 252	1 400	1 473	1 251	1 007	911	1.27	1.27	1 770.9	983.8
New Kensington city, Westmoreland County .....	(U/R)	14 701	15 894	17 660	7 309	7 269	7 471	4.24	3.97	3 703.9	1 841.5
Urban part .....	(U)	14 701	(X)	(X)	7 309	(X)	(X)	3.97	3.95	3 724.3	1 851.7
Rural part .....	(R)	-	(X)	(X)	-	(X)	(X)	0.27	0.02	-	-
New Kingstown CDP, Cumberland County .....	(U/R)	539	(X)	(X)	243	(X)	(X)	1.59	1.59	339.2	152.9
Urban part .....	(U)	373	(X)	(X)	176	(X)	(X)	0.49	0.49	575.2	357.3
Rural part .....	(R)	166	(X)	(X)	67	(X)	(X)	1.10	1.10	151.4	61.1
New Lebanon borough, Mercer County .....	(R)	205	209	197	94	101	84	1.29	1.28	160.0	73.4
Newlin township, Chester County .....	(U/R)	1 150	1 092	725	446	411	242	12.00	11.98	96.0	37.2
Urban part .....	(U)	2	(X)	(X)	1	(X)	(X)	-	-	837.9	419.0
Rural part .....	(R)	1 148	(X)	(X)	445	(X)	(X)	12.00	11.97	95.9	37.2
New London township, Chester County .....	(U/R)	4 583	2 721	1 312	1 390	922	448	11.86	11.86	386.5	117.2
Urban part .....	(U)	2 156	(X)	(X)	627	(X)	(X)	3.37	3.37	640.3	186.2
Rural part .....	(R)	2 427	(X)	(X)	763	(X)	(X)	8.49	8.49	285.8	89.9
Newmanstown CDP, Lebanon County ..	(U/R)	1 536	1 410	1 417	635	554	562	2.19	2.19	702.3	290.3
Urban part .....	(U)	1 385	(X)	(X)	584	(X)	(X)	0.89	0.89	1 558.3	657.1
Rural part .....	(R)	151	(X)	(X)	51	(X)	(X)	1.30	1.30	116.3	39.3
New Milford borough, Susquehanna County .....	(U/R)	878	953	1 040	396	409	426	1.04	1.04	848.2	382.6
Urban part .....	(U)	793	(X)	(X)	359	(X)	(X)	0.47	0.47	1 680.8	760.9
Rural part .....	(R)	85	(X)	(X)	37	(X)	(X)	0.56	0.56	150.9	65.7
New Milford township, Susquehanna County .....	(U/R)	1 859	1 731	1 637	1 137	1 053	819	45.24	44.52	41.8	25.5
Urban part .....	(U)	50	(X)	(X)	16	(X)	(X)	0.09	0.09	569.0	182.1
Rural part .....	(R)	1 809	(X)	(X)	1 121	(X)	(X)	45.15	44.43	40.7	25.2
New Morgan borough, Berks County ..	(R)	35	36	(X)	12	14	(X)	5.78	5.56	6.3	2.2
New Oxford borough, Adams County ..	(U)	1 696	1 617	1 921	725	662	639	0.63	0.63	2 700.7	1 154.5
New Paris borough, Bedford County...	(R)	214	223	199	84	85	82	0.05	0.05	4 158.3	1 632.2
New Philadelphia borough, Schuylkill County .....	(U/R)	1 149	1 283	1 341	585	601	590	1.49	1.49	772.9	393.5
Urban part .....	(U)	948	(X)	(X)	486	(X)	(X)	0.25	0.25	3 847.7	1 972.6
Rural part .....	(R)	201	(X)	(X)	99	(X)	(X)	1.24	1.24	162.1	79.8
Newport township, Luzerne County ..	(U/R)	5 006	4 593	4 989	2 166	2 082	2 109	16.80	16.36	306.1	132.4
Urban part .....	(U)	3 248	(X)	(X)	1 710	(X)	(X)	2.89	2.88	1 127.1	593.4
Rural part .....	(R)	1 758	(X)	(X)	456	(X)	(X)	13.91	13.47	130.5	33.8
Newport borough, Perry County .....	(U)	1 506	1 568	1 600	743	702	693	0.33	0.33	4 604.8	2 271.8
New Ringgold borough, Schuylkill County .....	(R)	291	315	301	128	126	113	0.85	0.85	340.4	149.7
Newry borough, Blair County .....	(U/R)	245	288	353	116	129	146	0.10	0.10	2 550.2	1 207.4
Urban part .....	(U)	243	(X)	(X)	113	(X)	(X)	0.08	0.08	2 989.8	1 390.3
Rural part .....	(R)	2	(X)	(X)	3	(X)	(X)	0.01	0.01	135.2	202.8
New Salem borough, York County .....	(U)	648	669	832	266	257	284	0.45	0.45	1 427.6	586.0
New Salem-Buffington CDP, Fayette County .....	(R)	808	1 169	1 628	362	475	597	1.18	1.18	685.8	307.3
New Sewickley township, Beaver County .....	(U/R)	7 076	7 075	7 340	2 879	2 628	2 479	32.67	32.67	216.6	88.1
Urban part .....	(U)	1 299	(X)	(X)	522	(X)	(X)	1.74	1.74	747.2	300.3
Rural part .....	(R)	5 777	(X)	(X)	2 357	(X)	(X)	30.93	30.93	186.8	76.2
New Stanton borough, Westmoreland County .....	(U/R)	1 906	2 081	2 600	957	943	1 112	3.98	3.93	484.5	243.3
Urban part .....	(U)	1 596	(X)	(X)	807	(X)	(X)	1.15	1.15	1 391.8	703.8
Rural part .....	(R)	310	(X)	(X)	150	(X)	(X)	2.83	2.79	111.2	53.8
Newton township, Lackawanna County .....	(U/R)	2 699	2 843	2 521	961	828	742	22.69	22.42	120.4	42.9
Urban part .....	(U)	243	(X)	(X)	7	(X)	(X)	0.12	0.12	2 092.9	60.3
Rural part .....	(R)	2 456	(X)	(X)	954	(X)	(X)	22.57	22.30	110.1	42.8
Newton Hamilton borough, Mifflin County .....	(U)	272	287	317	114	114	114	0.17	0.17	1 624.1	680.7
Newtown borough, Bucks County .....	(U)	2 312	2 565	2 519	936	1 104	966	0.55	0.55	4 201.6	1 701.0
Newtown township, Bucks County .....	(U/R)	18 206	13 685	4 527	6 848	5 329	1 564	11.96	11.96	1 522.6	572.7
Urban part .....	(U)	18 009	(X)	(X)	6 781	(X)	(X)	11.18	11.18	1 610.8	606.5
Rural part .....	(R)	197	(X)	(X)	67	(X)	(X)	0.78	0.78	253.5	86.2

**Table 6. Population and Housing Units: 1980 to 2000; and Area Measurements and Density: 2000—Con.**

[For information concerning historical counts, see "User Notes." A place or place part is designated as (U) if it has entirely urban land area, as (R) if it has entirely rural land area, or as (U/R) if it has both urban land area and rural land area. An entity shown as entirely urban (U) may have rural water area, which is not included in the total area shown. An entity with land area rounding to less than 0.01 in square miles (shown as "–") has a small amount of land area in square meters (less than 12,949 square meters). Density computed using land area. For information on nonsampling error and definitions, see text]

State Place and [in Selected States] County Subdivision	2000 urban (U) or rural (R) land area	Population			Housing units			2000 area measurements in square miles		2000 average per square mile	
		2000	1990	1980	2000	1990	1980	Total area	Land area	Population	Housing units
<b>The State—Con.</b>											
Newtown township, Delaware County . . . . .	(U/R)	11 700	11 366	11 775	4 690	4 433	3 993	10.10	10.03	1 166.0	467.4
Urban part . . . . .	(U)	10 901	(X)	(X)	4 440	(X)	(X)	7.04	6.97	1 564.1	637.1
Rural part . . . . .	(R)	799	(X)	(X)	250	(X)	(X)	3.07	3.06	260.7	81.6
Newtown CDP, Schuylkill County . . . . .	(R)	244	(X)	(X)	99	(X)	(X)	0.65	0.65	376.4	152.7
Newtown Grant CDP, Bucks County . . . . .	(U)	3 887	2 141	(X)	1 545	932	(X)	0.77	0.77	5 062.5	2 012.2
New Vernon township, Mercer County . . . . .	(R)	524	493	476	218	209	189	16.49	15.07	34.8	14.5
Newville borough, Cumberland County . . . . .	(R)	1 367	1 349	1 370	620	610	593	0.44	0.44	3 084.2	1 398.8
New Washington borough, Clearfield County . . . . .	(R)	89	78	103	43	39	36	2.16	2.16	41.2	19.9
New Wilmington borough, Lawrence County . . . . .	(U)	2 452	2 706	2 774	611	612	624	1.08	1.06	2 313.2	576.4
Nicholson township, Fayette County . . . . .	(R)	1 989	1 995	2 143	777	738	719	22.03	21.88	90.9	35.5
Nicholson borough, Wyoming County . . . . .	(R)	713	857	945	308	372	369	1.26	1.24	576.9	249.2
Nicholson township, Wyoming County . . . . .	(R)	1 361	1 287	1 244	644	539	525	22.80	22.54	60.4	28.6
Nippenose township, Lycoming County . . . . .	(R)	729	742	714	296	285	255	11.23	10.69	68.2	27.7
Nixon CDP, Butler County . . . . .	(U/R)	1 404	1 342	1 196	529	463	405	2.68	2.67	526.7	198.4
Urban part . . . . .	(U)	1 076	(X)	(X)	398	(X)	(X)	1.62	1.61	667.7	247.0
Rural part . . . . .	(R)	328	(X)	(X)	131	(X)	(X)	1.05	1.05	311.1	124.2
Nockamixon township, Bucks County . . . . .	(R)	3 517	3 329	2 787	1 411	1 260	1 042	22.59	22.19	158.5	63.6
Norristown borough, Montgomery County . . . . .	(U)	31 282	30 754	34 684	13 531	13 081	13 233	3.53	3.53	8 871.6	3 837.4
North Abington township, Lackawanna County . . . . .	(R)	782	691	619	275	238	225	9.48	9.47	82.6	29.0
Northampton township, Bucks County . . . . .	(U/R)	39 384	35 406	27 392	13 138	11 486	7 333	26.11	25.83	1 524.7	508.6
Urban part . . . . .	(U)	38 572	(X)	(X)	12 870	(X)	(X)	23.28	23.00	1 676.9	559.5
Rural part . . . . .	(R)	812	(X)	(X)	268	(X)	(X)	2.83	2.83	286.9	94.7
Northampton borough, Northampton County . . . . .	(U)	9 405	8 717	8 240	4 023	3 575	3 288	2.63	2.60	3 619.1	1 548.1
Northampton township, Somerset County . . . . .	(R)	366	356	433	247	188	224	35.00	35.00	10.5	7.1
North Anville township, Lebanon County . . . . .	(U/R)	2 279	2 441	2 421	861	889	833	17.45	17.42	130.9	49.4
Urban part . . . . .	(U)	204	(X)	(X)	73	(X)	(X)	0.30	0.30	689.7	246.8
Rural part . . . . .	(R)	2 075	(X)	(X)	788	(X)	(X)	17.16	17.12	121.2	46.0
North Apollo borough, Armstrong County . . . . .	(U)	1 426	1 391	1 487	626	614	596	0.54	0.54	2 662.3	1 168.7
North Beaver township, Lawrence County . . . . .	(U/R)	4 022	3 982	4 367	1 580	1 473	1 527	43.25	43.06	93.4	36.7
Urban part . . . . .	(U)	44	(X)	(X)	14	(X)	(X)	0.09	0.09	508.4	161.8
Rural part . . . . .	(R)	3 978	(X)	(X)	1 566	(X)	(X)	43.16	42.98	92.6	36.4
North Belle Vernon borough, Westmoreland County . . . . .	(U)	2 107	2 112	2 425	992	986	1 003	0.44	0.44	4 826.3	2 272.3
North Bethlehem township, Washington County . . . . .	(U/R)	1 746	1 868	1 897	699	721	688	22.21	22.21	78.6	31.5
Urban part . . . . .	(U)	98	(X)	(X)	42	(X)	(X)	0.13	0.13	782.5	335.3
Rural part . . . . .	(R)	1 648	(X)	(X)	657	(X)	(X)	22.09	22.09	74.6	29.7
North Braddock borough, Allegheny County . . . . .	(U)	6 410	7 036	8 711	3 250	3 347	3 705	1.54	1.54	4 155.5	2 106.9
North Branch township, Wyoming County . . . . .	(R)	197	168	156	118	117	86	22.46	22.34	8.8	5.3
North Buffalo township, Armstrong County . . . . .	(U/R)	2 942	2 897	2 827	1 203	1 111	998	25.16	24.68	119.2	48.8
Urban part . . . . .	(U)	202	(X)	(X)	92	(X)	(X)	0.62	0.60	334.2	152.2
Rural part . . . . .	(R)	2 740	(X)	(X)	1 111	(X)	(X)	24.54	24.07	113.8	46.2
North Catasauqua borough, Northampton County . . . . .	(U)	2 814	2 867	2 554	1 186	1 110	972	0.74	0.74	3 825.5	1 612.3
North Centre township, Columbia County . . . . .	(U/R)	2 009	1 860	1 523	792	688	513	15.37	15.37	130.7	51.5
Urban part . . . . .	(U)	65	(X)	(X)	21	(X)	(X)	0.11	0.11	578.4	186.9
Rural part . . . . .	(R)	1 944	(X)	(X)	771	(X)	(X)	15.25	15.25	127.4	50.5
North Charleroi borough, Washington County . . . . .	(U)	1 409	1 562	1 760	706	736	735	0.26	0.26	5 362.1	2 686.8
North Codorus township, York County . . . . .	(U/R)	7 915	7 565	6 854	2 987	2 688	2 286	32.41	32.33	244.8	92.4
Urban part . . . . .	(U)	1 657	(X)	(X)	690	(X)	(X)	2.63	2.63	630.1	262.4
Rural part . . . . .	(R)	6 258	(X)	(X)	2 297	(X)	(X)	29.78	29.70	210.7	77.3
North Cornwall township, Lebanon County . . . . .	(U/R)	6 403	4 886	4 401	2 604	2 024	1 660	9.52	9.52	672.8	273.6
Urban part . . . . .	(U)	5 838	(X)	(X)	2 403	(X)	(X)	4.78	4.78	1 220.8	502.5
Rural part . . . . .	(R)	565	(X)	(X)	201	(X)	(X)	4.73	4.73	119.3	42.5
North Coventry township, Chester County . . . . .	(U/R)	7 381	7 506	7 164	3 114	2 896	2 671	13.57	13.40	550.7	232.4
Urban part . . . . .	(U)	6 066	(X)	(X)	2 633	(X)	(X)	7.68	7.65	792.6	344.0
Rural part . . . . .	(R)	1 315	(X)	(X)	481	(X)	(X)	5.89	5.75	228.7	83.7
North East borough, Erie County . . . . .	(U)	4 601	4 617	4 568	1 795	1 835	1 702	1.31	1.31	3 515.4	1 371.5

**Table 6. Population and Housing Units: 1980 to 2000; and Area Measurements and Density: 2000—Con.**

[For information concerning historical counts, see "User Notes." A place or place part is designated as (U) if it has entirely urban land area, as (R) if it has entirely rural land area, or as (U/R) if it has both urban land area and rural land area. An entity shown as entirely urban (U) may have rural water area, which is not included in the total area shown. An entity with land area rounding to less than 0.01 in square miles (shown as "–") has a small amount of land area in square meters (less than 12,949 square meters). Density computed using land area. For information on nonsampling error and definitions, see text]

State Place and [in Selected States] County Subdivision	2000 urban (U) or rural (R) land area	Population			Housing units			2000 area measurements in square miles		2000 average per square mile	
		2000	1990	1980	2000	1990	1980	Total area	Land area	Population	Housing units
<b>The State—Con.</b>											
North East township, Erie County . . . . .	(U/R)	7 702	6 283	5 750	2 691	2 516	2 247	42.49	42.36	181.8	63.5
Urban part . . . . .	(U)	3 876	(X)	(X)	1 232	(X)	(X)	3.11	3.11	1 245.1	395.8
Rural part . . . . .	(R)	3 826	(X)	(X)	1 459	(X)	(X)	39.38	39.25	97.5	37.2
Northeast Madison township, Perry County . . . . .	(R)	856	674	564	400	346	315	25.79	25.78	33.2	15.5
Northern Cambria borough, Cambria County . . . . .	(U)	4 199	(X)	(X)	1 954	(X)	(X)	3.00	3.00	1 401.9	652.4
North Fayette township, Allegheny County . . . . .	(U/R)	12 254	9 537	7 351	5 293	4 037	2 624	25.08	25.08	488.6	211.0
Urban part . . . . .	(U)	9 480	(X)	(X)	4 172	(X)	(X)	4.98	4.98	1 905.3	838.5
Rural part . . . . .	(R)	2 774	(X)	(X)	1 121	(X)	(X)	20.11	20.11	138.0	55.8
North Franklin township, Washington County . . . . .	(U/R)	4 818	4 997	4 648	2 052	1 787	1 631	7.45	7.28	662.2	282.0
Urban part . . . . .	(U)	4 616	(X)	(X)	1 975	(X)	(X)	5.40	5.39	855.8	366.2
Rural part . . . . .	(R)	202	(X)	(X)	77	(X)	(X)	2.05	1.88	107.3	40.9
North Heidelberg township, Berks County . . . . .	(R)	1 325	1 288	953	488	468	323	13.89	13.48	98.3	36.2
North Hopewell township, York County . . . . .	(U/R)	2 507	2 205	1 787	984	806	602	18.58	18.58	135.0	53.0
Urban part . . . . .	(U)	251	(X)	(X)	133	(X)	(X)	0.14	0.14	1 738.7	921.3
Rural part . . . . .	(R)	2 256	(X)	(X)	851	(X)	(X)	18.43	18.43	122.4	46.2
North Huntingdon township, Westmoreland County . . . . .	(U/R)	29 123	28 158	31 517	11 578	10 473	10 412	27.37	27.33	1 065.7	423.7
Urban part . . . . .	(U)	26 935	(X)	(X)	10 718	(X)	(X)	17.10	17.09	1 576.3	627.2
Rural part . . . . .	(R)	2 188	(X)	(X)	860	(X)	(X)	10.27	10.24	213.7	84.0
North Irwin borough, Westmoreland County . . . . .	(U)	879	956	1 016	393	405	384	0.20	0.20	4 307.2	1 925.8
North Lebanon township, Lebanon County . . . . .	(U/R)	10 629	9 741	8 343	4 234	3 695	2 997	17.01	16.90	629.0	250.6
Urban part . . . . .	(U)	7 854	(X)	(X)	3 187	(X)	(X)	6.01	5.97	1 316.2	534.1
Rural part . . . . .	(R)	2 775	(X)	(X)	1 047	(X)	(X)	11.00	10.93	253.9	95.8
North Londonderry township, Lebanon County . . . . .	(U/R)	6 771	5 630	4 749	2 782	2 173	1 525	10.81	10.81	626.5	257.4
Urban part . . . . .	(U)	5 948	(X)	(X)	2 450	(X)	(X)	4.83	4.83	1 231.2	507.1
Rural part . . . . .	(R)	823	(X)	(X)	332	(X)	(X)	5.98	5.98	137.7	55.6
North Mahoning township, Indiana County . . . . .	(R)	1 383	1 254	1 174	522	475	436	28.31	28.31	48.8	18.4
North Manheim township, Schuylkill County . . . . .	(U/R)	3 287	3 404	3 574	1 339	1 223	1 159	20.56	20.47	160.6	65.4
Urban part . . . . .	(U)	1 767	(X)	(X)	696	(X)	(X)	3.09	3.09	572.1	225.4
Rural part . . . . .	(R)	1 520	(X)	(X)	643	(X)	(X)	17.47	17.38	87.5	37.0
North Middleton township, Cumberland County . . . . .	(U/R)	10 197	9 833	9 785	4 213	3 755	3 214	23.53	23.53	433.3	179.0
Urban part . . . . .	(U)	7 450	(X)	(X)	3 077	(X)	(X)	4.06	4.06	1 834.7	757.8
Rural part . . . . .	(R)	2 747	(X)	(X)	1 136	(X)	(X)	19.47	19.47	141.1	58.3
Northmoreland township, Wyoming County . . . . .	(R)	1 463	1 462	1 162	600	554	432	19.66	19.53	74.9	30.7
North Newton township, Cumberland County . . . . .	(R)	2 169	1 779	1 697	784	622	545	22.51	22.51	96.4	34.8
North Philipsburg CDP, Centre County . . . . .	(U/R)	697	(X)	(X)	285	(X)	(X)	0.74	0.74	945.6	386.6
Urban part . . . . .	(U)	697	(X)	(X)	285	(X)	(X)	0.72	0.72	972.2	397.5
Rural part . . . . .	(R)	–	(X)	(X)	–	(X)	(X)	0.02	0.02	–	–
North Sewickley township, Beaver County . . . . .	(U/R)	6 120	6 178	6 758	2 326	2 248	2 199	21.17	20.77	294.7	112.0
Urban part . . . . .	(U)	2 323	(X)	(X)	916	(X)	(X)	4.02	4.02	577.8	227.8
Rural part . . . . .	(R)	3 797	(X)	(X)	1 410	(X)	(X)	17.15	16.75	226.7	84.2
North Shenango township, Crawford County . . . . .	(R)	1 387	902	816	1 728	1 722	1 558	26.22	18.84	73.6	91.7
North Strabane township, Washington County . . . . .	(U/R)	10 057	8 157	8 490	4 156	3 186	2 972	27.43	27.30	368.4	152.2
Urban part . . . . .	(U)	7 056	(X)	(X)	3 003	(X)	(X)	6.52	6.52	1 082.5	460.7
Rural part . . . . .	(R)	3 001	(X)	(X)	1 153	(X)	(X)	20.91	20.78	144.4	55.5
North Towanda township, Bradford County . . . . .	(U/R)	927	909	1 003	431	415	416	9.09	8.85	104.7	48.7
Urban part . . . . .	(U)	438	(X)	(X)	216	(X)	(X)	0.43	0.43	1 017.9	502.0
Rural part . . . . .	(R)	489	(X)	(X)	215	(X)	(X)	8.66	8.42	58.1	25.5
Northumberland borough, Northumberland County . . . . .	(U)	3 714	3 860	3 636	1 772	1 718	1 592	1.57	1.57	2 368.2	1 129.9
North Union township, Fayette County . County . . . . .	(U/R)	14 140	13 910	15 340	6 234	5 761	5 694	38.71	38.70	365.4	161.1
Urban part . . . . .	(U)	11 250	(X)	(X)	5 056	(X)	(X)	11.27	11.26	998.9	448.9
Rural part . . . . .	(R)	2 890	(X)	(X)	1 178	(X)	(X)	27.44	27.43	105.3	42.9
North Union township, Schuylkill County . . . . .	(R)	1 225	1 143	1 139	598	570	482	20.04	20.00	61.2	29.9
North Vandergrift-Pleasant View CDP, Armstrong County . . . . .	(U/R)	1 355	1 431	1 625	604	619	635	1.88	1.81	746.7	332.8
Urban part . . . . .	(U)	885	(X)	(X)	395	(X)	(X)	0.39	0.39	2 286.1	1 020.3
Rural part . . . . .	(R)	470	(X)	(X)	209	(X)	(X)	1.49	1.43	329.2	146.4
North Versailles township, Allegheny County . . . . .	(U)	11 125	12 302	13 294	5 227	5 328	5 249	8.11	8.11	1 371.9	644.6

**Table 6. Population and Housing Units: 1980 to 2000; and Area Measurements and Density: 2000—Con.**

[For information concerning historical counts, see "User Notes." A place or place part is designated as (U) if it has entirely urban land area, as (R) if it has entirely rural land area, or as (U/R) if it has both urban land area and rural land area. An entity shown as entirely urban (U) may have rural water area, which is not included in the total area shown. An entity with land area rounding to less than 0.01 in square miles (shown as "–") has a small amount of land area in square meters (less than 12,949 square meters). Density computed using land area. For information on nonsampling error and definitions, see text]

State Place and [in Selected States] County Subdivision	2000 urban (U) or rural (R) land area	Population			Housing units			2000 area measurements in square miles		2000 average per square mile	
		2000	1990	1980	2000	1990	1980	Total area	Land area	Population	Housing units
<b>The State—Con.</b>											
North Versailles CDP, Allegheny County .....	(U)	11 125	12 302	13 294	5 227	5 328	5 249	8.11	8.11	1 371.9	644.6
North Wales borough, Montgomery County .....	(U)	3 342	3 802	3 391	1 330	1 515	1 283	0.57	0.57	5 848.7	2 327.6
Northwest Harborcreek CDP, Erie County .....	(U)	8 658	6 662	7 485	3 294	2 283	2 465	5.03	5.03	1 722.3	655.3
North Whitehall township, Lehigh County .....	(U/R)	14 731	10 827	8 820	5 473	4 059	3 216	28.87	28.52	516.5	191.9
Urban part .....	(U)	11 584	(X)	(X)	4 316	(X)	(X)	12.04	12.02	963.8	359.1
Rural part .....	(R)	3 147	(X)	(X)	1 157	(X)	(X)	16.83	16.50	190.7	70.1
North Woodbury township, Blair County .....	(U/R)	2 276	2 219	1 851	919	771	608	20.80	20.80	109.4	44.2
Urban part .....	(U)	588	(X)	(X)	297	(X)	(X)	1.93	1.93	305.4	154.2
Rural part .....	(R)	1 688	(X)	(X)	622	(X)	(X)	18.87	18.87	89.5	33.0
North York borough, York County .....	(U)	1 689	1 689	1 755	778	752	754	0.30	0.30	5 669.1	2 611.3
Norwegian township, Schuylkill County .....	(U/R)	2 172	1 938	1 822	894	767	632	5.93	5.84	371.9	153.1
Urban part .....	(U)	1 858	(X)	(X)	765	(X)	(X)	2.11	2.11	878.9	361.9
Rural part .....	(R)	314	(X)	(X)	129	(X)	(X)	3.81	3.73	84.3	34.6
Norwich township, McKean County .....	(R)	633	593	599	587	562	540	95.62	95.62	6.6	6.1
Norwood borough, Delaware County ..	(U)	5 985	6 162	6 647	2 363	2 267	2 269	0.83	0.80	7 484.3	2 955.0
Nottingham township, Washington County .....	(U/R)	2 522	2 303	2 270	1 003	844	733	20.27	20.27	124.4	49.5
Urban part .....	(U)	588	(X)	(X)	233	(X)	(X)	0.99	0.99	594.4	235.5
Rural part .....	(R)	1 934	(X)	(X)	770	(X)	(X)	19.28	19.28	100.3	39.9
Noxen township, Wyoming County .....	(R)	951	944	1 048	419	374	363	28.57	28.52	33.3	14.7
Noyes township, Clinton County .....	(R)	419	463	631	368	366	330	91.03	90.02	4.7	4.1
Nuangola borough, Luzerne County ..	(R)	671	701	726	370	389	393	1.28	1.13	594.7	327.9
Numidia CDP, Columbia County .....	(R)	254	(X)	(X)	113	(X)	(X)	1.06	1.06	240.0	106.8
Nuremberg CDP, Schuylkill County ..	(R)	231	(X)	(X)	108	(X)	(X)	0.10	0.10	2 207.4	1 032.0
Oakdale borough, Allegheny County ..	(U)	1 551	1 752	1 955	640	665	663	0.52	0.52	2 956.0	1 219.8
Oak Hills CDP, Butler County .....	(U/R)	2 335	2 245	(X)	973	867	(X)	3.23	3.23	723.4	301.5
Urban part .....	(U)	1 921	(X)	(X)	823	(X)	(X)	1.86	1.86	1 033.7	442.9
Rural part .....	(R)	414	(X)	(X)	150	(X)	(X)	1.37	1.37	302.3	109.5
Oakland township, Butler County .....	(U/R)	3 074	2 820	2 767	1 168	973	878	23.23	22.93	134.1	50.9
Urban part .....	(U)	194	(X)	(X)	71	(X)	(X)	0.35	0.35	559.7	204.8
Rural part .....	(R)	2 880	(X)	(X)	1 097	(X)	(X)	22.88	22.58	127.5	48.6
Oakland CDP, Lawrence County .....	(U)	1 516	1 766	1 935	656	685	706	0.92	0.92	1 653.3	715.4
Oakland borough, Susquehanna County .....	(U)	622	641	734	248	260	271	0.45	0.45	1 374.1	547.9
Oakland township, Susquehanna County .....	(U/R)	550	544	522	281	274	223	16.78	16.42	33.5	17.1
Urban part .....	(U)	36	(X)	(X)	14	(X)	(X)	0.04	0.04	1 027.2	399.5
Rural part .....	(R)	514	(X)	(X)	267	(X)	(X)	16.74	16.39	31.4	16.3
Oakland township, Venango County ..	(R)	1 565	1 527	1 559	631	576	566	29.18	29.00	54.0	21.8
Oakmont borough, Allegheny County ..	(U)	6 911	6 961	7 039	3 269	3 177	2 836	1.63	1.63	4 250.0	2 010.3
Oakwood CDP, Lawrence County .....	(U/R)	2 249	2 541	3 090	978	1 026	1 085	2.58	2.56	877.0	381.4
Urban part .....	(U)	2 073	(X)	(X)	889	(X)	(X)	1.49	1.49	1 388.8	595.6
Rural part .....	(R)	176	(X)	(X)	89	(X)	(X)	1.09	1.07	164.2	83.0
Ogle township, Somerset County .....	(R)	588	597	509	251	216	213	36.24	36.21	16.2	6.9
O'Hara township, Allegheny County ...	(U)	8 856	9 096	9 233	3 381	3 377	3 004	7.03	7.03	1 259.1	480.7
O'Hara Township CDP, Allegheny County .....	(U)	8 856	9 096	(X)	3 381	3 377	(X)	7.03	7.03	1 259.1	480.7
Ohio township, Allegheny County .....	(U/R)	3 086	2 459	2 072	1 177	850	723	6.86	6.86	449.9	171.6
Urban part .....	(U)	1 744	(X)	(X)	639	(X)	(X)	2.09	2.09	836.3	306.4
Rural part .....	(R)	1 342	(X)	(X)	538	(X)	(X)	4.77	4.77	281.1	112.7
Ohioville borough, Fayette County .....	(R)	77	81	124	44	50	64	0.49	0.41	185.9	106.2
Ohioville borough, Beaver County .....	(U/R)	3 759	3 865	4 217	1 439	1 396	1 339	23.70	23.36	160.9	61.6
Urban part .....	(U)	–	(X)	(X)	1	(X)	(X)	0.16	0.16	–	6.3
Rural part .....	(R)	3 759	(X)	(X)	1 438	(X)	(X)	23.54	23.20	162.0	62.0
Oil City city, Venango County .....	(U)	11 504	11 949	13 881	5 276	5 449	5 667	4.51	4.51	2 548.4	1 168.8
Oil Creek township, Crawford County ..	(U/R)	1 880	2 070	2 035	844	853	820	32.30	32.30	58.2	26.1
Urban part .....	(U)	94	(X)	(X)	38	(X)	(X)	0.29	0.29	322.3	130.3
Rural part .....	(R)	1 786	(X)	(X)	806	(X)	(X)	32.01	32.01	55.8	25.2
Oilcreek township, Venango County ...	(R)	840	915	873	389	400	344	22.96	22.96	36.6	16.9
Oklahoma borough, Westmoreland County .....	(U)	915	977	1 078	390	406	428	0.74	0.74	1 233.0	525.5
Old Forge borough, Lackawanna County .....	(U)	8 798	8 834	9 304	3 981	3 798	3 740	3.45	3.45	2 546.9	1 152.4
Old Lycoming township, Lycoming County .....	(U/R)	5 508	5 526	5 220	2 369	2 250	1 939	9.51	9.44	583.4	250.9
Urban part .....	(U)	4 553	(X)	(X)	2 012	(X)	(X)	3.45	3.45	1 319.5	583.1
Rural part .....	(R)	955	(X)	(X)	357	(X)	(X)	6.06	5.99	159.4	59.6



**Table 6. Population and Housing Units: 1980 to 2000; and Area Measurements and Density: 2000—Con.**

[For information concerning historical counts, see "User Notes." A place or place part is designated as (U) if it has entirely urban land area, as (R) if it has entirely rural land area, or as (U/R) if it has both urban land area and rural land area. An entity shown as entirely urban (U) may have rural water area, which is not included in the total area shown. An entity with land area rounding to less than 0.01 in square miles (shown as "—") has a small amount of land area in square meters (less than 12,949 square meters). Density computed using land area. For information on nonsampling error and definitions, see text]

State Place and [in Selected States] County Subdivision	2000 urban (U) or rural (R) land area	Population			Housing units			2000 area measurements in square miles		2000 average per square mile	
		2000	1990	1980	2000	1990	1980	Total area	Land area	Population	Housing units
<b>The State—Con.</b>											
Old Orchard CDP, Northampton County .....	(U)	2 443	2 598	5 922	940	935	2 083	0.64	0.64	3 797.6	1 461.2
Oley township, Berks County .....	(U/R)	3 583	3 362	3 024	1 425	1 281	1 076	24.19	24.19	148.1	58.9
Urban part .....	(U)	168	(X)	(X)	56	(X)	(X)	0.27	0.27	627.3	209.1
Rural part .....	(R)	3 415	(X)	(X)	1 369	(X)	(X)	23.93	23.93	142.7	57.2
Oliver CDP, Fayette County .....	(U/R)	2 925	3 271	3 777	1 375	1 416	1 432	2.21	2.21	1 324.1	622.4
Urban part .....	(U)	2 908	(X)	(X)	1 369	(X)	(X)	1.74	1.74	1 670.5	786.4
Rural part .....	(R)	17	(X)	(X)	6	(X)	(X)	0.47	0.47	36.3	12.8
Oliver township, Jefferson County .....	(R)	1 129	1 119	1 199	518	476	463	30.39	30.39	37.1	17.0
Oliver township, Mifflin County .....	(R)	2 060	1 822	1 774	962	760	720	34.97	34.53	59.7	27.9
Oliver township, Perry County .....	(U/R)	2 061	2 039	1 749	858	798	631	8.55	8.28	249.1	103.7
Urban part .....	(U)	1 427	(X)	(X)	593	(X)	(X)	0.75	0.75	1 908.1	792.9
Rural part .....	(R)	634	(X)	(X)	265	(X)	(X)	7.80	7.53	84.2	35.2
Olyphant borough, Lackawanna County .....	(U/R)	4 978	5 222	5 204	2 381	2 229	2 096	5.44	5.38	925.3	442.6
Urban part .....	(U)	4 508	(X)	(X)	2 182	(X)	(X)	1.10	1.10	4 087.4	1 978.4
Rural part .....	(R)	470	(X)	(X)	199	(X)	(X)	4.34	4.28	109.9	46.5
Oneida township, Huntingdon County .	(U/R)	1 129	1 085	1 085	511	502	438	17.65	17.62	64.1	29.0
Urban part .....	(U)	27	(X)	(X)	12	(X)	(X)	0.01	0.01	3 393.8	1 508.4
Rural part .....	(R)	1 102	(X)	(X)	499	(X)	(X)	17.64	17.62	62.6	28.3
Oneida CDP, Schuylkill County .....	(R)	219	(X)	(X)	135	(X)	(X)	0.18	0.18	1 205.6	743.2
Ontelaunee township, Berks County ...	(U/R)	1 217	1 359	1 408	555	627	559	9.20	8.59	141.7	64.6
Urban part .....	(U)	757	(X)	(X)	317	(X)	(X)	3.04	3.03	249.6	104.5
Rural part .....	(R)	460	(X)	(X)	238	(X)	(X)	6.16	5.56	82.8	42.8
Orange township, Columbia County ...	(U/R)	1 148	1 043	730	532	395	254	13.05	13.05	87.9	40.8
Urban part .....	(U)	257	(X)	(X)	91	(X)	(X)	0.94	0.94	272.5	96.5
Rural part .....	(R)	891	(X)	(X)	441	(X)	(X)	12.11	12.11	73.6	36.4
Orangeville borough, Columbia County .....	(U/R)	500	504	507	158	153	162	0.43	0.43	1 164.4	368.0
Urban part .....	(U)	477	(X)	(X)	140	(X)	(X)	0.37	0.37	1 298.3	381.1
Rural part .....	(R)	23	(X)	(X)	18	(X)	(X)	0.06	0.06	371.0	290.3
Orbisonia borough, Huntingdon County .....	(R)	425	447	506	217	204	231	0.09	0.09	4 790.2	2 445.8
Orchard Hills CDP, Armstrong County .	(U/R)	2 152	2 019	1 415	901	883	530	3.94	3.92	549.0	229.9
Urban part .....	(U)	934	(X)	(X)	394	(X)	(X)	1.06	1.06	884.9	373.3
Rural part .....	(R)	1 218	(X)	(X)	507	(X)	(X)	2.88	2.86	425.2	177.0
Oregon township, Wayne County .....	(R)	745	608	518	354	297	207	17.95	17.74	42.0	20.0
Oreland CDP, Montgomery County ...	(U)	5 509	5 695	(X)	2 115	2 120	(X)	1.45	1.45	3 812.1	1 463.5
Orrstown borough, Franklin County ...	(R)	231	220	247	85	86	91	0.06	0.06	3 714.2	1 366.7
Orrtanna CDP, Adams County .....	(R)	169	(X)	(X)	71	(X)	(X)	0.18	0.18	921.8	387.3
Orwell township, Bradford County .....	(R)	1 097	1 107	1 020	462	439	385	32.13	31.93	34.4	14.5
Orwigsburg borough, Schuylkill County .....	(U)	3 106	2 780	2 700	1 217	1 162	1 035	2.19	2.19	1 419.3	556.1
Osborne borough, Allegheny County ..	(U)	566	565	529	222	200	194	0.45	0.45	1 262.9	495.3
Osceola township, Tioga County .....	(R)	700	772	759	297	297	291	13.94	13.94	50.2	21.3
Osceola Mills borough, Clearfield County .....	(U)	1 249	1 310	1 466	581	539	591	0.34	0.34	3 717.8	1 729.4
Oswayo borough, Potter County .....	(R)	159	156	183	71	82	78	1.10	1.10	144.0	64.3
Oswayo township, Potter County .....	(R)	251	214	217	193	167	152	37.86	37.84	6.6	5.1
Otter Creek township, Mercer County .	(R)	611	583	605	246	232	224	11.81	11.80	51.8	20.8
Otto township, McKean County .....	(R)	1 738	1 820	1 962	742	759	730	34.80	34.80	49.9	21.3
Overfield township, Wyoming County ..	(R)	1 532	1 466	1 338	852	887	919	10.20	9.88	155.1	86.3
Overton township, Bradford County ...	(R)	187	157	239	266	249	187	47.15	46.99	4.0	5.7
Oxford township, Adams County .....	(U/R)	4 876	3 437	2 302	1 753	1 144	683	9.75	9.74	500.7	180.0
Urban part .....	(U)	3 972	(X)	(X)	1 410	(X)	(X)	3.36	3.36	1 181.7	419.5
Rural part .....	(R)	904	(X)	(X)	343	(X)	(X)	6.39	6.38	141.8	53.8
Oxford borough, Chester County .....	(U)	4 315	3 769	3 633	1 825	1 613	1 512	1.91	1.91	2 254.6	953.6
Packer township, Carbon County .....	(R)	986	918	813	407	356	279	28.79	28.79	34.2	14.1
Paint township, Clarion County .....	(U/R)	1 778	1 730	1 681	758	702	704	20.81	20.47	86.8	37.0
Urban part .....	(U)	1 148	(X)	(X)	466	(X)	(X)	1.87	1.87	614.3	249.4
Rural part .....	(R)	630	(X)	(X)	292	(X)	(X)	18.94	18.60	33.9	15.7
Paint borough, Somerset County .....	(U)	1 103	1 091	1 177	432	386	366	0.35	0.35	3 152.5	1 234.7
Paint township, Somerset County .....	(U/R)	3 300	3 491	3 634	1 386	1 362	1 275	32.11	31.97	103.2	43.3
Urban part .....	(U)	307	(X)	(X)	132	(X)	(X)	0.29	0.29	1 061.3	456.3
Rural part .....	(R)	2 993	(X)	(X)	1 254	(X)	(X)	31.82	31.68	94.5	39.6
Palmer township, Northampton County .....	(U/R)	16 809	14 965	13 926	6 865	5 647	4 889	10.71	10.70	1 570.4	641.4
Urban part .....	(U)	16 670	(X)	(X)	6 813	(X)	(X)	7.36	7.36	2 264.4	925.4
Rural part .....	(R)	139	(X)	(X)	52	(X)	(X)	3.35	3.34	41.6	15.6
Palmer Heights CDP, Northampton County .....	(U)	3 612	3 960	(X)	1 428	1 459	(X)	1.20	1.20	3 012.6	1 191.0

**Table 6. Population and Housing Units: 1980 to 2000; and Area Measurements and Density: 2000—Con.**

[For information concerning historical counts, see "User Notes." A place or place part is designated as (U) if it has entirely urban land area, as (R) if it has entirely rural land area, or as (U/R) if it has both urban land area and rural land area. An entity shown as entirely urban (U) may have rural water area, which is not included in the total area shown. An entity with land area rounding to less than 0.01 in square miles (shown as "-") has a small amount of land area in square meters (less than 12,949 square meters). Density computed using land area. For information on nonsampling error and definitions, see text]

State Place and [in Selected States] County Subdivision	2000 urban (U) or rural (R) land area	Population			Housing units			2000 area measurements in square miles		2000 average per square mile	
		2000	1990	1980	2000	1990	1980	Total area	Land area	Population	Housing units
<b>The State—Con.</b>											
Palmerton borough, Carbon County . . .	(U/R)	5 248	5 394	5 455	2 365	2 254	2 218	2.52	2.49	2 109.1	950.5
Urban part . . . . .	(U)	5 248	(X)	(X)	2 365	(X)	(X)	2.49	2.49	2 109.4	950.6
Rural part . . . . .	(R)	—	(X)	(X)	—	(X)	(X)	0.04	—	—	—
Palmyra borough, Lebanon County . . . .	(U)	7 096	6 910	7 228	3 363	3 120	3 028	1.86	1.86	3 814.3	1 807.7
Palmyra township, Pike County . . . . .	(R)	3 145	1 976	1 722	3 838	3 911	3 146	39.72	34.42	91.4	111.5
Palmyra township, Wayne County . . . . .	(U/R)	1 127	905	773	576	520	393	16.16	15.89	70.9	36.3
Urban part . . . . .	(U)	25	(X)	(X)	9	(X)	(X)	0.03	0.03	889.3	320.1
Rural part . . . . .	(R)	1 102	(X)	(X)	567	(X)	(X)	16.13	15.86	69.5	35.7
Palo Alto borough, Schuylkill County . .	(U)	1 052	1 192	1 321	478	485	517	1.06	1.06	995.9	452.5
Paoli CDP, Chester County . . . . .	(U)	5 425	5 603	5 277	2 468	2 229	1 951	2.00	2.00	2 710.2	1 233.0
Paradise CDP, Lancaster County . . . . .	(U/R)	1 028	1 043	1 107	386	374	407	1.16	1.13	907.4	340.7
Urban part . . . . .	(U)	886	(X)	(X)	333	(X)	(X)	0.58	0.58	1 520.2	571.4
Rural part . . . . .	(R)	142	(X)	(X)	53	(X)	(X)	0.58	0.55	258.1	96.3
Paradise township, Lancaster County . .	(U/R)	4 698	4 430	4 084	1 600	1 436	1 330	18.67	18.62	252.4	85.9
Urban part . . . . .	(U)	1 667	(X)	(X)	607	(X)	(X)	1.71	1.71	977.4	355.9
Rural part . . . . .	(R)	3 031	(X)	(X)	993	(X)	(X)	16.96	16.91	179.2	58.7
Paradise township, Monroe County . . . .	(U/R)	2 671	2 251	1 983	1 306	1 317	1 155	21.53	21.43	124.6	60.9
Urban part . . . . .	(U)	10	(X)	(X)	3	(X)	(X)	0.01	0.01	1 926.9	578.1
Rural part . . . . .	(R)	2 661	(X)	(X)	1 303	(X)	(X)	21.52	21.43	124.2	60.8
Paradise township, York County . . . . .	(R)	3 600	3 180	2 776	1 359	1 123	930	20.16	20.16	178.6	67.4
Parker city, Armstrong County . . . . .	(R)	799	853	808	356	349	357	1.10	1.10	728.6	324.6
Parker township, Butler County . . . . .	(R)	700	601	614	297	267	244	23.55	23.55	29.7	12.6
Parkesburg borough, Chester County . .	(U)	3 373	2 981	2 578	1 321	1 155	1 025	1.25	1.25	2 706.8	1 060.1
Park Forest Village CDP, Centre County . . . . .	(U/R)	8 830	6 703	(X)	3 473	2 656	(X)	2.38	2.38	3 711.4	1 459.8
Urban part . . . . .	(U)	8 830	(X)	(X)	3 473	(X)	(X)	2.37	2.37	3 718.0	1 462.4
Rural part . . . . .	(R)	—	(X)	(X)	—	(X)	(X)	—	—	—	—
Parks township, Armstrong County . . . .	(U/R)	2 754	2 739	3 123	1 186	1 146	1 199	14.21	14.09	195.4	84.2
Urban part . . . . .	(U)	885	(X)	(X)	395	(X)	(X)	0.39	0.39	2 286.1	1 020.3
Rural part . . . . .	(R)	1 869	(X)	(X)	791	(X)	(X)	13.82	13.71	136.4	57.7
Parkside borough, Delaware County . . .	(U)	2 267	2 369	2 464	918	956	940	0.21	0.21	10 897.8	4 413.0
Parkville CDP, York County . . . . .	(U)	6 593	6 014	5 009	2 751	2 454	1 902	2.94	2.94	2 243.0	935.9
Parryville borough, Carbon County . . . .	(U/R)	478	488	481	222	202	199	1.65	1.63	293.2	136.2
Urban part . . . . .	(U)	281	(X)	(X)	138	(X)	(X)	0.64	0.64	442.1	217.1
Rural part . . . . .	(R)	197	(X)	(X)	84	(X)	(X)	1.02	0.99	198.1	84.5
Patterson township, Beaver County . . . .	(U)	3 197	3 074	3 288	1 332	1 331	1 257	1.68	1.68	1 903.1	792.9
Patterson Heights borough, Beaver County . . . . .	(U)	670	576	797	268	234	294	0.24	0.24	2 757.4	1 103.0
Patterson Township CDP, Beaver County . . . . .	(U)	3 197	3 074	3 288	1 332	1 331	1 257	1.68	1.68	1 903.1	792.9
Patton borough, Cambria County . . . . .	(R)	2 023	2 206	2 441	980	961	954	0.99	0.99	2 033.3	985.0
Patton township, Centre County . . . . .	(U/R)	11 420	9 971	7 409	4 974	4 335	3 124	24.84	24.82	460.1	200.4
Urban part . . . . .	(U)	9 755	(X)	(X)	4 285	(X)	(X)	4.33	4.33	2 252.7	989.5
Rural part . . . . .	(R)	1 665	(X)	(X)	689	(X)	(X)	20.51	20.49	81.3	33.6
Paupack township, Wayne County . . . . .	(R)	2 959	1 696	1 379	3 398	3 164	1 687	33.21	28.11	105.3	120.9
Pavia township, Bedford County . . . . .	(R)	325	296	215	191	159	105	22.00	22.00	14.8	8.7
Paxtang borough, Dauphin County . . . .	(U)	1 570	1 599	1 649	703	706	715	0.42	0.42	3 753.6	1 680.8
Paxtonia CDP, Dauphin County . . . . .	(U)	5 254	4 862	(X)	2 188	2 032	(X)	2.32	2.32	2 267.8	944.4
Paxtonville CDP, Snyder County . . . . .	(R)	221	(X)	(X)	97	(X)	(X)	0.94	0.94	234.9	103.1
Peach Bottom township, York County . .	(R)	4 412	3 444	2 692	1 852	1 606	1 318	29.61	29.23	151.0	63.4
Pen Argyl borough, Northampton County . . . . .	(U)	3 615	3 492	3 388	1 506	1 438	1 364	1.40	1.39	2 603.9	1 084.8
Penbrook borough, Dauphin County . . . .	(U)	3 044	2 791	3 006	1 398	1 305	1 352	0.46	0.46	6 636.1	3 047.7
Penn township, Berks County . . . . .	(U/R)	1 993	1 831	1 254	744	642	414	19.07	18.58	107.3	40.0
Urban part . . . . .	(U)	175	(X)	(X)	85	(X)	(X)	0.34	0.34	507.5	188.5
Rural part . . . . .	(R)	1 818	(X)	(X)	679	(X)	(X)	18.73	18.24	99.7	37.2
Penn township, Butler County . . . . .	(U/R)	5 210	5 080	5 219	1 980	1 829	1 726	24.16	24.15	215.8	82.0
Urban part . . . . .	(U)	1 390	(X)	(X)	517	(X)	(X)	2.46	2.45	566.5	210.7
Rural part . . . . .	(R)	3 820	(X)	(X)	1 463	(X)	(X)	21.70	21.69	176.1	67.4
Penn township, Centre County . . . . .	(R)	1 044	935	853	533	445	505	28.21	28.17	37.1	18.9
Penn township, Chester County . . . . .	(U/R)	2 812	2 257	1 888	1 093	848	671	9.59	9.59	293.2	114.0
Urban part . . . . .	(U)	1 408	(X)	(X)	547	(X)	(X)	2.37	2.37	593.1	230.4
Rural part . . . . .	(R)	1 404	(X)	(X)	546	(X)	(X)	7.22	7.22	194.6	75.7
Penn township, Clearfield County . . . . .	(R)	1 326	1 372	1 378	568	548	481	25.33	25.30	52.4	22.5
Penn township, Cumberland County . . . .	(R)	2 807	2 425	1 944	996	848	680	29.22	29.21	96.1	34.1
Penn township, Huntingdon County . . . .	(R)	1 054	956	933	666	638	391	34.27	28.22	37.3	23.6
Penn township, Lancaster County . . . . .	(U/R)	7 312	6 760	5 865	2 671	2 335	1 972	29.64	29.63	246.8	90.2
Urban part . . . . .	(U)	3 822	(X)	(X)	1 477	(X)	(X)	7.04	7.04	543.2	209.9
Rural part . . . . .	(R)	3 490	(X)	(X)	1 194	(X)	(X)	22.61	22.59	154.5	52.8
Penn township, Lycoming County . . . . .	(R)	900	788	739	420	345	325	26.72	26.58	33.9	15.8

**Table 6. Population and Housing Units: 1980 to 2000; and Area Measurements and Density: 2000—Con.**

[For information concerning historical counts, see "User Notes." A place or place part is designated as (U) if it has entirely urban land area, as (R) if it has entirely rural land area, or as (U/R) if it has both urban land area and rural land area. An entity shown as entirely urban (U) may have rural water area, which is not included in the total area shown. An entity with land area rounding to less than 0.01 in square miles (shown as "–") has a small amount of land area in square meters (less than 12,949 square meters). Density computed using land area. For information on nonsampling error and definitions, see text]

State Place and [in Selected States] County Subdivision	2000 urban (U) or rural (R) land area	Population			Housing units			2000 area measurements in square miles		2000 average per square mile	
		2000	1990	1980	2000	1990	1980	Total area	Land area	Population	Housing units
<b>The State—Con.</b>											
Penn township, Perry County .....	(U/R)	3 013	3 283	2 841	1 242	1 260	1 067	21.60	21.44	140.5	57.9
Urban part .....	(U)	268	(X)	(X)	119	(X)	(X)	0.35	0.35	761.7	338.2
Rural part .....	(R)	2 745	(X)	(X)	1 123	(X)	(X)	21.25	21.09	130.2	53.2
Penn township, Snyder County .....	(U/R)	3 781	3 208	3 042	1 270	962	661	18.06	17.88	211.4	71.0
Urban part .....	(U)	1 785	(X)	(X)	426	(X)	(X)	2.40	2.40	742.8	177.3
Rural part .....	(R)	1 996	(X)	(X)	844	(X)	(X)	15.66	15.48	128.9	54.5
Penn borough, Westmoreland County ..	(U)	460	511	619	187	203	233	0.15	0.15	2 974.7	1 209.3
Penn township, Westmoreland County ..	(U/R)	19 591	15 945	16 153	7 089	5 640	5 240	30.53	30.53	641.7	232.2
Urban part .....	(U)	16 724	(X)	(X)	5 988	(X)	(X)	13.61	13.61	1 228.5	439.9
Rural part .....	(R)	2 867	(X)	(X)	1 101	(X)	(X)	16.92	16.92	169.5	65.1
Penn township, York County .....	(U/R)	14 592	11 658	9 234	5 643	4 540	3 381	12.91	12.75	1 144.2	442.5
Urban part .....	(U)	13 856	(X)	(X)	5 359	(X)	(X)	8.52	8.52	1 626.6	629.1
Rural part .....	(R)	736	(X)	(X)	284	(X)	(X)	4.39	4.23	173.8	67.1
Pennel borough, Bucks County .....	(U)	2 420	2 703	2 703	927	988	996	0.44	0.44	5 541.5	2 122.7
Penn Forest township, Carbon County ..	(U/R)	5 439	2 895	1 368	4 806	3 484	1 722	75.38	74.20	73.3	64.8
Urban part .....	(U)	990	(X)	(X)	704	(X)	(X)	1.58	1.57	630.8	448.5
Rural part .....	(R)	4 449	(X)	(X)	4 102	(X)	(X)	73.80	72.63	61.3	56.5
Penn Hills township, Allegheny County .....	(U/R)	46 809	51 479	57 632	20 355	20 467	20 081	19.30	19.03	2 460.1	1 069.8
Urban part .....	(U)	46 809	(X)	(X)	20 355	(X)	(X)	19.02	19.02	2 461.4	1 070.4
Rural part .....	(R)	–	(X)	(X)	–	(X)	(X)	0.28	0.01	–	–
Penn Hills CDP, Allegheny County .....	(U/R)	46 809	51 430	57 632	20 355	20 439	20 081	19.30	19.03	2 460.1	1 069.8
Urban part .....	(U)	46 809	(X)	(X)	20 355	(X)	(X)	19.02	19.02	2 461.4	1 070.4
Rural part .....	(R)	–	(X)	(X)	–	(X)	(X)	0.28	0.01	–	–
Penn Lake Park borough, Luzerne County .....	(R)	269	242	217	222	206	195	2.05	1.96	137.5	113.5
Pennsburg borough, Montgomery County .....	(U)	2 732	2 460	2 339	1 078	912	891	0.77	0.77	3 567.8	1 407.8
Pennsbury township, Chester County ..	(U/R)	3 500	3 326	2 604	1 438	1 141	928	10.02	9.91	353.0	145.0
Urban part .....	(U)	1 910	(X)	(X)	839	(X)	(X)	1.96	1.95	977.8	429.5
Rural part .....	(R)	1 590	(X)	(X)	599	(X)	(X)	8.07	7.96	199.7	75.2
Pennsbury Village borough, Allegheny County .....	(U)	738	774	798	500	501	499	0.06	0.06	12 710.3	8 611.3
Penns Creek CDP, Snyder County .....	(R)	668	(X)	(X)	231	(X)	(X)	1.15	1.15	580.4	200.7
Pennville CDP, York County .....	(U/R)	1 964	1 559	1 398	682	597	516	0.72	0.72	2 718.1	943.9
Urban part .....	(U)	1 964	(X)	(X)	682	(X)	(X)	0.72	0.72	2 740.8	951.7
Rural part .....	(R)	–	(X)	(X)	–	(X)	(X)	0.01	0.01	–	–
Penn Wynne CDP, Montgomery County .....	(U)	5 382	5 807	(X)	2 113	2 289	(X)	1.04	1.04	5 158.1	2 025.1
Pequea township, Lancaster County ..	(U/R)	4 358	4 512	3 557	1 626	1 600	1 184	13.61	13.61	320.3	119.5
Urban part .....	(U)	3 681	(X)	(X)	1 386	(X)	(X)	9.82	9.82	374.9	141.1
Rural part .....	(R)	677	(X)	(X)	240	(X)	(X)	3.79	3.79	178.8	63.4
Perkasie borough, Bucks County .....	(U)	8 828	7 878	5 241	3 378	3 089	2 084	2.59	2.59	3 408.9	1 304.4
Perkiomen township, Montgomery County .....	(U/R)	7 093	3 200	3 265	2 556	1 240	1 100	4.93	4.83	1 467.5	528.8
Urban part .....	(U)	6 985	(X)	(X)	2 518	(X)	(X)	4.31	4.31	1 620.6	584.2
Rural part .....	(R)	108	(X)	(X)	38	(X)	(X)	0.62	0.52	206.4	72.6
Perry township, Armstrong County .....	(R)	404	322	396	263	258	257	15.04	15.04	26.9	17.5
Perry township, Berks County .....	(U/R)	2 517	2 516	2 420	1 017	934	845	18.43	18.28	137.7	55.6
Urban part .....	(U)	575	(X)	(X)	252	(X)	(X)	1.03	1.03	557.5	244.3
Rural part .....	(R)	1 942	(X)	(X)	765	(X)	(X)	17.39	17.25	112.6	44.3
Perry township, Clarion County .....	(R)	1 064	1 076	1 295	539	517	505	30.27	28.97	36.7	18.6
Perry township, Fayette County .....	(R)	2 786	2 817	3 119	1 245	1 117	1 148	20.25	19.76	141.0	63.0
Perry township, Greene County .....	(R)	1 720	1 719	1 734	771	723	621	30.29	30.28	56.8	25.5
Perry township, Jefferson County .....	(R)	1 289	1 293	1 257	557	525	470	28.73	28.70	44.9	19.4
Perry township, Lawrence County .....	(U/R)	1 930	1 841	2 057	772	700	727	18.46	18.39	104.9	42.0
Urban part .....	(U)	751	(X)	(X)	304	(X)	(X)	0.45	0.45	1 664.8	673.9
Rural part .....	(R)	1 179	(X)	(X)	468	(X)	(X)	18.01	17.94	65.7	26.1
Perry township, Mercer County .....	(R)	1 471	1 468	1 597	627	593	548	18.04	18.02	81.6	34.8
Perry township, Snyder County .....	(R)	1 973	1 873	1 721	729	664	571	26.15	26.15	75.5	27.9
Perryopolis borough, Fayette County ..	(R)	1 764	1 833	2 139	831	797	810	1.78	1.78	989.6	466.2
Peters township, Franklin County .....	(R)	4 251	4 090	4 060	1 718	1 628	1 524	56.03	55.89	76.1	30.7
Peters township, Washington County ..	(U/R)	17 566	14 467	13 104	6 221	5 105	4 227	19.78	19.59	896.6	317.5
Urban part .....	(U)	17 098	(X)	(X)	6 056	(X)	(X)	17.01	16.98	1 006.9	356.6
Rural part .....	(R)	468	(X)	(X)	165	(X)	(X)	2.77	2.61	179.2	63.2
Petersburg borough, Huntingdon County .....	(R)	455	469	543	193	186	189	0.38	0.38	1 182.1	501.4
Petrolia borough, Butler County .....	(R)	218	292	472	99	133	179	0.40	0.40	543.7	246.9
Philadelphia city, Philadelphia County ..	(U/R)	1 517 550	1 585 577	1 688 210	661 958	674 899	685 629	142.64	135.09	11 233.6	4 900.1
Urban part .....	(U)	1 517 550	(X)	(X)	661 958	(X)	(X)	135.67	135.08	11 234.1	4 900.4
Rural part .....	(R)	–	(X)	(X)	–	(X)	(X)	6.97	0.01	–	–
Philipsburg borough, Centre County ...	(U)	3 056	3 035	3 533	1 527	1 523	1 578	0.82	0.82	3 727.0	1 862.3
Phoenixville borough, Chester County ..	(U)	14 788	15 066	14 165	6 793	6 623	5 718	3.60	3.59	4 120.0	1 892.6

**Table 6. Population and Housing Units: 1980 to 2000; and Area Measurements and Density: 2000—Con.**

[For information concerning historical counts, see "User Notes." A place or place part is designated as (U) if it has entirely urban land area, as (R) if it has entirely rural land area, or as (U/R) if it has both urban land area and rural land area. An entity shown as entirely urban (U) may have rural water area, which is not included in the total area shown. An entity with land area rounding to less than 0.01 in square miles (shown as "-") has a small amount of land area in square meters (less than 12,949 square meters). Density computed using land area. For information on nonsampling error and definitions, see text]

State Place and [in Selected States] County Subdivision	2000 urban (U) or rural (R) land area	Population			Housing units			2000 area measurements in square miles		2000 average per square mile	
		2000	1990	1980	2000	1990	1980	Total area	Land area	Population	Housing units
<b>The State—Con.</b>											
Piatt township, Lycoming County .....	(U/R)	1 259	1 097	1 059	511	459	396	10.14	9.85	127.8	51.9
Urban part .....	(U)	144	(X)	(X)	65	(X)	(X)	0.18	0.18	818.2	369.3
Rural part .....	(R)	1 115	(X)	(X)	446	(X)	(X)	9.96	9.67	115.3	46.1
Picture Rocks borough, Lycoming County .....	(U/R)	693	660	615	288	259	209	0.94	0.94	740.3	307.7
Urban part .....	(U)	460	(X)	(X)	201	(X)	(X)	0.25	0.25	1 809.0	790.4
Rural part .....	(R)	233	(X)	(X)	87	(X)	(X)	0.68	0.68	341.7	127.6
Pike township, Berks County .....	(R)	1 677	1 359	1 056	627	516	379	13.93	13.93	120.4	45.0
Pike township, Bradford County .....	(R)	657	684	598	305	331	209	28.84	28.67	22.9	10.6
Pike township, Clearfield County .....	(U/R)	2 309	2 044	2 195	930	769	754	42.09	40.69	56.7	22.9
Urban part .....	(U)	626	(X)	(X)	231	(X)	(X)	3.76	3.76	166.7	61.5
Rural part .....	(R)	1 683	(X)	(X)	699	(X)	(X)	38.33	36.93	45.6	18.9
Pike township, Potter County .....	(R)	292	252	230	266	251	234	37.05	37.05	7.9	7.2
Pillow borough, Dauphin County .....	(R)	304	341	359	139	137	140	0.48	0.48	634.6	290.1
Pine township, Allegheny County .....	(U/R)	7 683	4 048	3 908	2 500	1 514	1 248	16.80	16.79	457.7	148.9
Urban part .....	(U)	4 806	(X)	(X)	1 556	(X)	(X)	5.13	5.13	937.0	303.4
Rural part .....	(R)	2 877	(X)	(X)	944	(X)	(X)	11.67	11.66	246.8	81.0
Pine township, Armstrong County .....	(R)	499	534	656	284	286	287	5.15	4.91	101.6	57.8
Pine township, Clearfield County .....	(R)	77	43	29	117	99	72	32.03	32.03	2.4	3.7
Pine township, Columbia County .....	(R)	1 092	990	955	483	420	368	26.57	26.57	41.1	18.2
Pine township, Crawford County .....	(R)	531	455	435	397	387	345	12.58	6.60	80.5	60.2
Pine township, Indiana County .....	(R)	2 140	2 172	2 152	894	878	796	31.03	31.03	69.0	28.8
Pine township, Lycoming County .....	(R)	329	290	312	397	359	363	75.79	75.78	4.3	5.2
Pine township, Mercer County .....	(U/R)	4 493	4 193	3 762	1 619	1 509	1 251	26.01	25.72	174.7	62.9
Urban part .....	(U)	1 604	(X)	(X)	466	(X)	(X)	3.19	3.19	503.3	146.2
Rural part .....	(R)	2 889	(X)	(X)	1 153	(X)	(X)	22.82	22.53	128.2	51.2
Pine Creek township, Clinton County ..	(U/R)	3 184	3 188	3 100	1 379	1 251	1 118	14.89	14.39	221.3	95.9
Urban part .....	(U)	1 359	(X)	(X)	617	(X)	(X)	1.47	1.47	922.5	418.8
Rural part .....	(R)	1 825	(X)	(X)	762	(X)	(X)	13.42	12.91	141.3	59.0
Pine Creek township, Jefferson County .....	(U/R)	1 369	1 413	1 407	477	473	468	28.54	28.53	48.0	16.7
Urban part .....	(U)	375	(X)	(X)	43	(X)	(X)	0.51	0.51	741.6	85.0
Rural part .....	(R)	994	(X)	(X)	434	(X)	(X)	28.04	28.02	35.5	15.5
Pine Glen CDP, Centre County .....	(R)	210	(X)	(X)	105	(X)	(X)	1.53	1.53	137.0	68.5
Pine Grove borough, Schuylkill County .....	(U)	2 154	2 118	2 244	937	908	910	1.08	1.08	1 997.0	868.7
Pine Grove township, Schuylkill County .....	(U/R)	3 930	3 699	3 521	1 696	1 473	1 251	38.34	38.20	102.9	44.4
Urban part .....	(U)	727	(X)	(X)	322	(X)	(X)	0.94	0.94	776.1	343.8
Rural part .....	(R)	3 203	(X)	(X)	1 374	(X)	(X)	37.41	37.26	86.0	36.9
Pinegrove township, Venango County .	(R)	1 338	1 395	1 437	576	559	512	37.01	37.01	36.2	15.6
Pine Grove township, Warren County .	(U/R)	2 712	2 756	2 576	1 193	1 101	979	39.95	39.68	68.4	30.1
Urban part .....	(U)	948	(X)	(X)	420	(X)	(X)	1.01	1.01	940.0	416.5
Rural part .....	(R)	1 764	(X)	(X)	773	(X)	(X)	38.94	38.67	45.6	20.0
Pine Grove Mills CDP, Centre County .	(U/R)	1 141	1 129	1 030	489	431	395	4.35	4.35	262.6	112.5
Urban part .....	(U)	679	(X)	(X)	288	(X)	(X)	0.71	0.71	950.7	403.3
Rural part .....	(R)	462	(X)	(X)	201	(X)	(X)	3.63	3.63	127.2	55.4
Piney township, Clarion County .....	(R)	516	515	479	162	155	152	17.92	17.81	29.0	9.1
Pitcairn borough, Allegheny County ...	(U)	3 689	4 087	4 175	1 901	1 917	1 833	0.54	0.54	6 892.2	3 551.7
Pittsburgh city, Allegheny County .....	(U/R)	334 563	369 879	423 959	163 366	170 159	179 198	58.35	55.58	6 019.0	2 939.1
Urban part .....	(U)	334 563	(X)	(X)	163 366	(X)	(X)	55.46	55.37	6 042.5	2 950.5
Rural part .....	(R)	-	(X)	(X)	-	(X)	(X)	2.89	0.22	-	-
Pittsfield township, Warren County .....	(U/R)	1 519	1 543	1 623	766	657	699	55.63	55.63	27.3	13.8
Urban part .....	(U)	209	(X)	(X)	84	(X)	(X)	0.16	0.16	1 283.1	515.7
Rural part .....	(R)	1 310	(X)	(X)	682	(X)	(X)	55.46	55.46	23.6	12.3
Pittston city, Luzerne County .....	(U)	8 104	9 389	9 930	3 902	4 029	3 862	1.60	1.60	5 072.6	2 442.4
Pittston township, Luzerne County .....	(U/R)	3 450	2 725	3 611	1 437	1 022	1 190	14.38	14.36	240.2	100.1
Urban part .....	(U)	2 529	(X)	(X)	1 077	(X)	(X)	3.32	3.32	762.2	324.6
Rural part .....	(R)	921	(X)	(X)	360	(X)	(X)	11.06	11.04	83.4	32.6
Plainfield CDP, Cumberland County ...	(U/R)	376	(X)	(X)	162	(X)	(X)	0.63	0.63	594.3	256.1
Urban part .....	(U)	341	(X)	(X)	147	(X)	(X)	0.46	0.46	744.8	321.1
Rural part .....	(R)	35	(X)	(X)	15	(X)	(X)	0.17	0.17	200.2	85.8
Plainfield township, Northampton County .....	(U/R)	5 668	5 444	4 833	2 191	2 051	1 746	24.77	24.73	229.2	88.6
Urban part .....	(U)	3 286	(X)	(X)	1 248	(X)	(X)	4.28	4.28	768.6	291.9
Rural part .....	(R)	2 382	(X)	(X)	943	(X)	(X)	20.49	20.45	116.5	46.1
Plain Grove township, Lawrence County .....	(R)	854	791	754	351	347	298	17.97	17.89	47.7	19.6
Plains township, Luzerne County .....	(U/R)	10 906	10 999	11 338	5 007	4 382	4 218	13.56	13.27	822.1	377.4
Urban part .....	(U)	10 846	(X)	(X)	4 985	(X)	(X)	8.68	8.67	1 251.7	575.3
Rural part .....	(R)	60	(X)	(X)	22	(X)	(X)	4.88	4.60	13.0	4.8
Platea borough, Erie County .....	(R)	474	467	492	184	164	162	3.29	3.29	144.0	55.9
Pleasant township, Warren County .....	(U/R)	2 528	2 663	2 574	1 238	1 297	1 220	35.01	34.31	73.7	36.1
Urban part .....	(U)	1 655	(X)	(X)	710	(X)	(X)	1.70	1.70	972.7	417.3
Rural part .....	(R)	873	(X)	(X)	528	(X)	(X)	33.31	32.61	26.8	16.2

**Table 6. Population and Housing Units: 1980 to 2000; and Area Measurements and Density: 2000—Con.**

[For information concerning historical counts, see "User Notes." A place or place part is designated as (U) if it has entirely urban land area, as (R) if it has entirely rural land area, or as (U/R) if it has both urban land area and rural land area. An entity shown as entirely urban (U) may have rural water area, which is not included in the total area shown. An entity with land area rounding to less than 0.01 in square miles (shown as "-") has a small amount of land area in square meters (less than 12,949 square meters). Density computed using land area. For information on nonsampling error and definitions, see text]

State Place and [in Selected States] County Subdivision	2000 urban (U) or rural (R) land area	Population			Housing units			2000 area measurements in square miles		2000 average per square mile	
		2000	1990	1980	2000	1990	1980	Total area	Land area	Population	Housing units
<b>The State—Con.</b>											
Pleasant Gap CDP, Centre County . . . . .	(U/R)	1 611	1 699	1 859	749	724	707	1.58	1.58	1 020.1	474.3
Urban part . . . . .	(U)	1 424	(X)	(X)	665	(X)	(X)	0.48	0.48	2 975.8	1 389.7
Rural part . . . . .	(R)	187	(X)	(X)	84	(X)	(X)	1.10	1.10	169.9	76.3
Pleasant Hill CDP, Lebanon County . . . . .	(U)	2 301	1 659	1 116	982	704	425	0.73	0.73	3 152.7	1 345.5
Pleasant Hills borough, Allegheny County . . . . .	(U)	8 397	8 884	9 604	3 572	3 515	3 466	2.72	2.72	3 084.8	1 312.2
Pleasant Valley township, Potter County . . . . .	(R)	80	78	99	84	74	92	19.62	19.62	4.1	4.3
Pleasantville borough, Bedford County . . . . .	(R)	211	215	275	87	85	91	0.07	0.07	3 057.8	1 260.8
Pleasantville borough, Venango County . . . . .	(R)	850	991	1 099	369	371	394	0.96	0.96	887.7	385.4
Plum borough, Allegheny County . . . . .	(U/R)	26 940	25 609	25 390	10 624	9 289	8 323	29.01	28.63	941.0	371.1
Urban part . . . . .	(U)	24 078	(X)	(X)	9 462	(X)	(X)	17.10	17.10	1 408.1	553.3
Rural part . . . . .	(R)	2 862	(X)	(X)	1 162	(X)	(X)	11.91	11.53	248.3	100.8
Plum township, Venango County . . . . .	(R)	1 060	1 031	1 031	461	453	426	26.60	26.60	39.8	17.3
Plumcreek township, Armstrong County . . . . .	(R)	2 304	2 400	2 303	935	867	793	42.97	42.31	54.5	22.1
Plumstead township, Bucks County . . . . .	(U/R)	11 409	6 289	5 153	4 103	2 295	1 907	27.21	27.16	420.1	151.1
Urban part . . . . .	(U)	8 323	(X)	(X)	2 923	(X)	(X)	10.23	10.23	813.9	285.9
Rural part . . . . .	(R)	3 086	(X)	(X)	1 180	(X)	(X)	16.98	16.94	182.2	69.7
Plumville borough, Indiana County . . . . .	(R)	342	390	431	145	150	151	0.51	0.51	673.3	285.4
Plunketts Creek township, Lycoming County . . . . .	(R)	771	905	710	501	547	491	55.25	55.23	14.0	9.1
Plymouth borough, Luzerne County . . . . .	(U/R)	6 507	7 134	7 605	3 260	3 318	3 291	1.19	1.10	5 924.2	2 968.0
Urban part . . . . .	(U)	6 507	(X)	(X)	3 260	(X)	(X)	1.07	1.07	6 062.1	3 037.1
Rural part . . . . .	(R)	-	(X)	(X)	-	(X)	(X)	0.12	0.02	-	-
Plymouth township, Luzerne County . . . . .	(U/R)	2 097	1 773	2 437	899	717	966	15.99	15.51	135.2	58.0
Urban part . . . . .	(U)	1 357	(X)	(X)	607	(X)	(X)	1.19	1.19	1 142.7	511.1
Rural part . . . . .	(R)	740	(X)	(X)	292	(X)	(X)	14.80	14.33	51.7	20.4
Plymouth township, Montgomery County . . . . .	(U)	16 045	15 958	17 168	6 703	6 392	6 037	8.43	8.41	1 907.3	796.8
Plymouth Meeting CDP, Montgomery County . . . . .	(U)	5 593	6 241	(X)	2 285	2 629	(X)	3.78	3.78	1 478.8	604.2
Plymptonville CDP, Clearfield County . . . . .	(U/R)	1 040	1 074	1 225	495	483	498	1.31	1.31	796.4	379.1
Urban part . . . . .	(U)	737	(X)	(X)	363	(X)	(X)	0.29	0.29	2 530.1	1 246.2
Rural part . . . . .	(R)	303	(X)	(X)	132	(X)	(X)	1.02	1.01	298.7	130.1
Pocono township, Monroe County . . . . .	(U/R)	9 607	7 529	5 233	4 250	3 557	2 653	34.41	34.21	280.8	124.2
Urban part . . . . .	(U)	4 714	(X)	(X)	1 801	(X)	(X)	6.71	6.69	704.8	269.3
Rural part . . . . .	(R)	4 893	(X)	(X)	2 449	(X)	(X)	27.69	27.52	177.8	89.0
Pocono Pines CDP, Monroe County . . . . .	(R)	1 013	824	(X)	1 864	1 776	(X)	4.42	3.98	254.5	468.4
Pocopson township, Chester County . . . . .	(U/R)	3 350	3 266	2 331	890	830	579	8.40	8.28	404.4	107.4
Urban part . . . . .	(U)	2 366	(X)	(X)	507	(X)	(X)	2.18	2.17	1 089.0	233.4
Rural part . . . . .	(R)	984	(X)	(X)	383	(X)	(X)	6.22	6.11	161.0	62.7
Point township, Northumberland County . . . . .	(U/R)	3 722	3 466	3 338	1 523	1 373	1 142	27.35	25.16	148.0	60.5
Urban part . . . . .	(U)	1 320	(X)	(X)	601	(X)	(X)	1.13	1.13	1 167.7	531.6
Rural part . . . . .	(R)	2 402	(X)	(X)	922	(X)	(X)	26.22	24.03	100.0	38.4
Point Marion borough, Fayette County . . . . .	(R)	1 333	1 344	1 642	682	609	640	0.42	0.42	3 141.9	1 607.5
Polk township, Jefferson County . . . . .	(R)	294	305	216	389	366	322	30.69	30.66	9.6	12.7
Polk township, Monroe County . . . . .	(U/R)	6 533	4 517	3 265	2 824	2 246	1 762	31.44	31.03	210.5	91.0
Urban part . . . . .	(U)	988	(X)	(X)	403	(X)	(X)	1.35	1.34	736.4	300.4
Rural part . . . . .	(R)	5 545	(X)	(X)	2 421	(X)	(X)	30.09	29.69	186.7	81.5
Polk borough, Venango County . . . . .	(R)	1 031	1 267	1 884	209	234	246	1.95	1.94	531.0	107.6
Portage borough, Cambria County . . . . .	(U)	2 837	3 105	3 510	1 367	1 380	1 374	0.67	0.67	4 262.7	2 054.0
Portage township, Cambria County . . . . .	(U/R)	3 906	4 089	4 507	1 552	1 546	1 547	24.43	24.32	160.6	63.8
Urban part . . . . .	(U)	2 561	(X)	(X)	1 003	(X)	(X)	2.64	2.64	970.5	380.1
Rural part . . . . .	(R)	1 345	(X)	(X)	549	(X)	(X)	21.79	21.68	62.0	25.3
Portage township, Cameron County . . . . .	(U/R)	258	211	304	136	128	145	18.13	18.11	14.2	7.5
Urban part . . . . .	(U)	153	(X)	(X)	71	(X)	(X)	0.26	0.26	579.1	268.8
Rural part . . . . .	(R)	105	(X)	(X)	65	(X)	(X)	17.87	17.85	5.9	3.6
Portage township, Potter County . . . . .	(R)	223	176	254	257	260	265	37.66	37.66	5.9	6.8
Port Allegany borough, McKean County . . . . .	(R)	2 355	2 391	2 593	992	1 023	1 071	1.83	1.83	1 286.0	541.7
Port Carbon borough, Schuylkill County . . . . .	(U)	2 019	2 134	2 576	927	903	1 008	0.77	0.77	2 638.6	1 211.5
Port Clinton borough, Schuylkill County . . . . .	(U/R)	288	328	337	139	138	138	0.50	0.50	577.4	278.7
Urban part . . . . .	(U)	257	(X)	(X)	125	(X)	(X)	0.16	0.16	1 641.8	798.5
Rural part . . . . .	(R)	31	(X)	(X)	14	(X)	(X)	0.34	0.34	90.6	40.9
Porter township, Clarion County . . . . .	(R)	1 466	1 564	1 657	603	599	587	44.49	44.47	33.0	13.6
Porter township, Clinton County . . . . .	(R)	1 419	1 437	1 492	615	543	554	25.70	25.68	55.3	23.9
Porter township, Huntingdon County . . . . .	(R)	1 917	1 942	1 778	870	813	673	35.62	35.38	54.2	24.6
Porter township, Jefferson County . . . . .	(R)	282	310	313	137	133	127	17.71	17.71	15.9	7.7

**Table 6. Population and Housing Units: 1980 to 2000; and Area Measurements and Density: 2000—Con.**

[For information concerning historical counts, see "User Notes." A place or place part is designated as (U) if it has entirely urban land area, as (R) if it has entirely rural land area, or as (U/R) if it has both urban land area and rural land area. An entity shown as entirely urban (U) may have rural water area, which is not included in the total area shown. An entity with land area rounding to less than 0.01 in square miles (shown as "-") has a small amount of land area in square meters (less than 12,949 square meters). Density computed using land area. For information on nonsampling error and definitions, see text]

State Place and [in Selected States] County Subdivision	2000 urban (U) or rural (R) land area	Population			Housing units			2000 area measurements in square miles		2000 average per square mile	
		2000	1990	1980	2000	1990	1980	Total area	Land area	Population	Housing units
<b>The State—Con.</b>											
Porter township, Lycoming County . . . .	(U/R)	1 633	1 441	1 541	662	570	548	7.95	7.64	213.6	86.6
Urban part . . . . .	(U)	815	(X)	(X)	355	(X)	(X)	0.66	0.66	1 237.7	539.1
Rural part . . . . .	(R)	818	(X)	(X)	307	(X)	(X)	7.29	6.99	117.1	43.9
Porter township, Pike County . . . . .	(R)	385	163	277	926	872	848	60.39	58.58	6.6	15.8
Porter township, Schuylkill County . . . .	(U/R)	2 032	2 560	2 593	921	1 086	1 025	18.10	18.09	112.3	50.9
Urban part . . . . .	(U)	1 289	(X)	(X)	584	(X)	(X)	0.86	0.86	1 498.7	679.0
Rural part . . . . .	(R)	743	(X)	(X)	337	(X)	(X)	17.24	17.23	43.1	19.6
Portersville borough, Butler County . . . .	(R)	268	307	320	109	115	117	0.82	0.82	328.4	133.6
Portland borough, Northampton County . . . . .	(R)	579	516	540	247	235	250	0.56	0.52	1 117.7	476.8
Port Matilda borough, Centre County . .	(R)	638	669	647	274	269	251	0.55	0.55	1 169.4	502.2
Port Royal borough, Juniata County . . .	(U)	977	836	835	434	389	348	0.66	0.66	1 471.9	653.9
Port Trevorton CDP, Snyder County . . .	(R)	451	(X)	(X)	183	(X)	(X)	2.75	2.75	163.9	66.5
Port Vue borough, Allegheny County . .	(U)	4 228	4 641	5 316	1 940	1 957	1 922	1.10	1.10	3 858.4	1 770.4
Potter township, Beaver County . . . . .	(U/R)	580	546	605	222	206	223	6.73	6.13	94.6	36.2
Urban part . . . . .	(U)	-	(X)	(X)	-	(X)	(X)	0.25	0.25	-	-
Rural part . . . . .	(R)	580	(X)	(X)	222	(X)	(X)	6.48	5.87	98.7	37.8
Potter township, Centre County . . . . .	(R)	3 339	3 020	2 643	1 467	1 331	1 107	58.24	58.10	57.5	25.2
Pottsgrove CDP, Montgomery County . .	(U)	3 266	3 122	3 199	1 237	1 103	1 045	2.74	2.74	1 191.7	451.4
Pottstown borough, Montgomery County . . . . .	(U/R)	21 859	21 831	22 729	9 973	9 700	9 433	4.92	4.83	4 526.3	2 065.1
Urban part . . . . .	(U)	21 859	(X)	(X)	9 973	(X)	(X)	4.82	4.82	4 538.6	2 070.7
Rural part . . . . .	(R)	-	(X)	(X)	-	(X)	(X)	0.09	0.01	-	-
Pottsville city, Schuylkill County . . . . .	(U)	15 549	16 603	18 195	7 343	7 306	7 423	4.21	4.21	3 697.4	1 746.1
President township, Venango County . .	(R)	543	501	534	719	703	689	38.45	37.37	14.5	19.2
Preston township, Wayne County . . . . .	(R)	1 107	1 036	1 036	1 089	897	720	51.47	49.53	22.3	22.0
Price township, Monroe County . . . . .	(U/R)	2 649	1 633	684	1 270	1 060	554	25.19	25.03	105.8	50.7
Urban part . . . . .	(U)	1 062	(X)	(X)	349	(X)	(X)	1.00	1.00	1 063.9	349.6
Rural part . . . . .	(R)	1 587	(X)	(X)	921	(X)	(X)	24.19	24.03	66.0	38.3
Pringle borough, Luzerne County . . . . .	(U)	991	1 161	1 221	459	465	453	0.47	0.47	2 130.5	986.8
Progress CDP, Dauphin County . . . . .	(U)	9 647	9 654	(X)	4 569	4 524	(X)	2.76	2.76	3 498.4	1 656.9
Prompton borough, Wayne County . . . .	(R)	243	238	249	112	104	99	1.73	1.59	152.4	70.2
Prospect borough, Butler County . . . . .	(U/R)	1 234	1 122	1 016	518	461	405	4.78	4.78	258.4	108.5
Urban part . . . . .	(U)	696	(X)	(X)	299	(X)	(X)	0.85	0.85	820.7	352.5
Rural part . . . . .	(R)	538	(X)	(X)	219	(X)	(X)	3.93	3.93	137.0	55.8
Prospect Park borough, Delaware County . . . . .	(U)	6 594	6 764	6 593	2 683	2 712	2 682	0.75	0.74	8 859.7	3 604.9
Providence township, Lancaster County . . . . .	(U/R)	6 651	6 071	4 781	2 486	2 181	1 667	20.14	20.14	330.3	123.4
Urban part . . . . .	(U)	3 946	(X)	(X)	1 556	(X)	(X)	5.64	5.64	699.4	275.8
Rural part . . . . .	(R)	2 705	(X)	(X)	930	(X)	(X)	14.50	14.50	186.6	64.2
Pulaski township, Beaver County . . . . .	(U)	1 674	1 697	1 998	764	743	772	0.82	0.82	2 032.0	927.4
Pulaski township, Lawrence County . . .	(R)	3 658	3 469	4 189	1 358	1 261	1 440	30.54	30.47	120.0	44.6
Punxsutawney borough, Jefferson County . . . . .	(U)	6 271	6 782	7 479	3 042	3 111	3 241	3.42	3.42	1 836.2	890.7
Putnam township, Tioga County . . . . .	(U/R)	428	444	453	188	196	195	0.63	0.63	681.9	299.5
Urban part . . . . .	(U)	380	(X)	(X)	166	(X)	(X)	0.35	0.35	1 088.0	475.3
Rural part . . . . .	(R)	48	(X)	(X)	22	(X)	(X)	0.28	0.28	172.4	79.0
Pymatuning township, Mercer County . .	(R)	3 782	3 736	3 880	1 632	1 496	1 404	18.07	16.50	229.3	98.9
Pymatuning Central CDP, Crawford County . . . . .	(R)	2 216	(X)	(X)	2 713	(X)	(X)	16.44	16.38	135.3	165.6
Pymatuning North CDP, Crawford County . . . . .	(R)	325	(X)	(X)	394	(X)	(X)	1.90	1.90	171.2	207.5
Pymatuning South CDP, Crawford County . . . . .	(R)	467	(X)	(X)	342	(X)	(X)	2.56	2.55	183.1	134.1
Quakertown borough, Bucks County . .	(U)	8 931	8 982	8 867	3 631	3 625	3 596	2.02	2.02	4 424.7	1 798.9
Quarryville borough, Lancaster County . . . . .	(U)	1 994	1 642	1 558	864	724	659	1.31	1.31	1 520.9	659.0
Quemahoning township, Somerset County . . . . .	(R)	2 180	2 301	2 334	897	878	844	36.19	35.56	61.3	25.2
Quentin CDP, Lebanon County . . . . .	(U/R)	529	(X)	(X)	235	(X)	(X)	0.62	0.62	850.6	377.9
Urban part . . . . .	(U)	433	(X)	(X)	192	(X)	(X)	0.17	0.17	2 475.4	1 097.6
Rural part . . . . .	(R)	96	(X)	(X)	43	(X)	(X)	0.45	0.45	214.8	96.2
Quincy township, Franklin County . . . .	(U/R)	5 846	5 704	5 792	1 917	1 739	1 683	44.66	44.65	130.9	42.9
Urban part . . . . .	(U)	1 798	(X)	(X)	482	(X)	(X)	2.41	2.41	746.3	200.1
Rural part . . . . .	(R)	4 048	(X)	(X)	1 435	(X)	(X)	42.25	42.24	95.8	34.0
Raccoon township, Beaver County . . . .	(R)	3 397	3 426	3 133	1 227	1 177	1 062	19.27	18.53	183.3	66.2
Radnor township, Delaware County . . .	(U)	30 878	28 703	27 676	10 731	10 580	9 481	13.77	13.76	2 244.3	779.9
Radnor Township CDP, Delaware County . . . . .	(U)	30 878	28 705	27 676	10 731	10 579	9 481	13.77	13.76	2 244.3	779.9
Railroad borough, York County . . . . .	(U)	300	317	272	116	114	100	0.63	0.63	478.7	185.1

**Table 6. Population and Housing Units: 1980 to 2000; and Area Measurements and Density: 2000—Con.**

[For information concerning historical counts, see "User Notes." A place or place part is designated as (U) if it has entirely urban land area, as (R) if it has entirely rural land area, or as (U/R) if it has both urban land area and rural land area. An entity shown as entirely urban (U) may have rural water area, which is not included in the total area shown. An entity with land area rounding to less than 0.01 in square miles (shown as "-") has a small amount of land area in square meters (less than 12,949 square meters). Density computed using land area. For information on nonsampling error and definitions, see text]

State Place and [in Selected States] County Subdivision	2000 urban (U) or rural (R) land area	Population			Housing units			2000 area measurements in square miles		2000 average per square mile	
		2000	1990	1980	2000	1990	1980	Total area	Land area	Population	Housing units
<b>The State—Con.</b>											
Rainsburg borough, Bedford County . . .	(R)	146	175	201	66	64	71	0.16	0.16	915.8	414.0
Ralpho township, Northumberland County . . . . .	(R)	3 764	3 625	3 131	1 600	1 448	1 217	18.46	18.46	203.9	86.7
Ramblewood CDP, Centre County . . . .	(R)	1 054	1 104	(X)	385	367	(X)	6.64	6.64	158.8	58.0
Ramey borough, Clearfield County . . . .	(U/R)	525	536	568	222	228	212	0.90	0.90	584.8	247.3
Urban part . . . . .	(U)	379	(X)	(X)	159	(X)	(X)	0.37	0.37	1 025.0	430.0
Rural part . . . . .	(R)	146	(X)	(X)	63	(X)	(X)	0.53	0.53	276.5	119.3
Randolph township, Crawford County . .	(R)	1 838	1 661	1 589	720	667	615	43.44	43.11	42.6	16.7
Rankin borough, Allegheny County . . . .	(U)	2 315	2 503	2 892	1 126	1 186	1 200	0.44	0.44	5 299.5	2 577.6
Ransom township, Lackawanna County . . . . .	(U/R)	1 429	1 608	1 506	579	584	468	17.96	17.63	81.0	32.8
Urban part . . . . .	(U)	94	(X)	(X)	34	(X)	(X)	0.06	0.06	1 469.4	531.5
Rural part . . . . .	(R)	1 335	(X)	(X)	545	(X)	(X)	17.89	17.57	76.0	31.0
Rapho township, Lancaster County . . . .	(U/R)	8 578	8 211	7 157	3 185	2 916	2 490	47.54	47.54	180.5	67.0
Urban part . . . . .	(U)	1 518	(X)	(X)	645	(X)	(X)	1.88	1.88	808.3	343.4
Rural part . . . . .	(R)	7 060	(X)	(X)	2 540	(X)	(X)	45.66	45.66	154.6	55.6
Ravine CDP, Schuylkill County . . . . .	(U/R)	629	(X)	(X)	281	(X)	(X)	1.08	1.08	584.7	261.2
Urban part . . . . .	(U)	526	(X)	(X)	232	(X)	(X)	0.58	0.58	906.4	399.8
Rural part . . . . .	(R)	103	(X)	(X)	49	(X)	(X)	0.50	0.50	207.9	98.9
Rayburn township, Armstrong County . .	(U/R)	1 811	1 823	1 971	737	723	698	12.35	11.89	152.4	62.0
Urban part . . . . .	(U)	842	(X)	(X)	331	(X)	(X)	1.06	1.06	796.7	313.2
Rural part . . . . .	(R)	969	(X)	(X)	406	(X)	(X)	11.30	10.83	89.5	37.5
Rayne township, Indiana County . . . . .	(R)	3 292	3 339	3 207	1 318	1 196	1 115	47.26	47.21	69.7	27.9
Reade township, Cambria County . . . . .	(R)	1 764	1 716	1 895	726	767	787	39.01	38.99	45.2	18.6
Reading township, Adams County . . . . .	(R)	5 106	3 828	2 660	1 982	1 495	1 010	26.79	26.56	192.3	74.6
Reading city, Berks County . . . . .	(U)	81 207	78 380	78 686	34 314	34 276	34 142	9.84	9.82	8 270.2	3 494.6
Reamstown CDP, Lancaster County . . . .	(U/R)	3 498	2 649	1 308	1 194	954	465	2.27	2.27	1 542.0	526.3
Urban part . . . . .	(U)	3 351	(X)	(X)	1 150	(X)	(X)	1.94	1.94	1 726.5	592.5
Rural part . . . . .	(R)	147	(X)	(X)	44	(X)	(X)	0.33	0.33	448.8	134.3
Rebersburg CDP, Centre County . . . . .	(R)	492	(X)	(X)	190	(X)	(X)	1.51	1.51	325.3	125.6
Redbank township, Armstrong County . .	(R)	1 296	1 058	1 161	510	468	408	32.62	32.36	40.1	15.8
Redbank township, Clarion County . . . .	(R)	1 502	1 576	1 735	615	612	622	30.12	30.12	49.9	20.4
Red Hill borough, Montgomery County . .	(U)	2 196	1 794	1 727	944	715	548	0.72	0.72	3 046.0	1 309.4
Red Lion borough, York County . . . . .	(U)	6 149	6 130	5 824	2 729	2 572	2 429	1.28	1.28	4 789.9	2 125.8
Redstone township, Fayette County . . . .	(U/R)	6 397	6 454	7 681	2 943	2 822	2 958	22.65	22.60	283.1	130.2
Urban part . . . . .	(U)	2 391	(X)	(X)	1 166	(X)	(X)	3.01	3.01	794.2	387.3
Rural part . . . . .	(R)	4 006	(X)	(X)	1 777	(X)	(X)	19.64	19.59	204.5	90.7
Reed township, Dauphin County . . . . .	(R)	182	259	289	79	115	116	8.46	5.95	30.6	13.3
Reedsville CDP, Mifflin County . . . . .	(U/R)	858	1 030	1 023	346	425	420	2.74	2.74	313.2	126.3
Urban part . . . . .	(U)	661	(X)	(X)	270	(X)	(X)	0.26	0.26	2 591.9	1 058.7
Rural part . . . . .	(R)	197	(X)	(X)	76	(X)	(X)	2.48	2.48	79.3	30.6
Reiffton CDP, Berks County . . . . .	(U)	2 888	2 522	(X)	1 099	996	(X)	1.62	1.62	1 780.2	677.5
Reilly township, Schuylkill County . . . .	(R)	802	835	884	355	346	338	16.26	16.23	49.4	21.9
Reinerton-Orwin-Muir CDP, Schuylkill County . . . . .	(U/R)	1 037	1 255	(X)	464	535	(X)	1.40	1.40	740.2	331.2
Urban part . . . . .	(U)	955	(X)	(X)	428	(X)	(X)	0.70	0.70	1 368.1	613.1
Rural part . . . . .	(R)	82	(X)	(X)	36	(X)	(X)	0.70	0.70	116.7	51.2
Renningers CDP, Schuylkill County . . . .	(U/R)	380	(X)	(X)	156	(X)	(X)	1.14	1.14	332.4	136.5
Urban part . . . . .	(U)	154	(X)	(X)	61	(X)	(X)	0.13	0.13	1 169.5	463.2
Rural part . . . . .	(R)	226	(X)	(X)	95	(X)	(X)	1.01	1.01	223.5	93.9
Renovo borough, Clinton County . . . . .	(R)	1 318	1 526	1 812	727	785	817	1.16	1.16	1 136.0	626.6
Republic CDP, Fayette County . . . . .	(U)	1 396	1 603	2 220	714	734	877	0.74	0.74	1 887.4	965.3
Reserve township, Allegheny County . . . .	(U)	3 856	3 866	4 306	1 605	1 489	1 503	1.99	1.99	1 934.3	805.1
Reserve Township CDP, Allegheny County . . . . .	(U)	3 856	3 866	4 306	1 605	1 489	1 503	1.99	1.99	1 934.3	805.1
Reynoldsville borough, Jefferson County . . . . .	(U)	2 710	2 818	3 016	1 233	1 258	1 286	1.45	1.45	1 874.2	852.7
Rheems CDP, Lancaster County . . . . .	(U/R)	1 557	1 044	1 267	521	368	418	1.18	1.18	1 321.7	442.3
Urban part . . . . .	(U)	1 303	(X)	(X)	461	(X)	(X)	0.38	0.38	3 457.6	1 223.3
Rural part . . . . .	(R)	254	(X)	(X)	60	(X)	(X)	0.80	0.80	317.0	74.9
Rice township, Luzerne County . . . . .	(U/R)	2 460	1 907	1 921	950	686	616	11.33	11.08	222.0	85.7
Urban part . . . . .	(U)	660	(X)	(X)	287	(X)	(X)	0.44	0.44	1 495.9	650.5
Rural part . . . . .	(R)	1 800	(X)	(X)	663	(X)	(X)	10.88	10.64	169.2	62.3
Rices Landing borough, Greene County . . . . .	(R)	443	457	516	190	186	210	0.89	0.77	574.8	246.5
Riceville CDP, Crawford County . . . . .	(R)	82	(X)	(X)	32	(X)	(X)	0.43	0.43	192.7	75.2
Richboro CDP, Bucks County . . . . .	(U)	6 678	5 332	5 141	2 072	1 548	1 354	4.38	4.38	1 524.5	473.0
Richfield CDP, Juniata County . . . . .	(R)	459	(X)	(X)	177	(X)	(X)	0.84	0.84	548.1	211.3
Richhill township, Greene County . . . . .	(R)	1 062	1 102	1 183	518	485	459	56.07	56.00	19.0	9.3
Richland township, Allegheny County . .	(U/R)	9 231	8 600	7 749	3 508	3 201	2 887	14.55	14.55	634.3	241.0
Urban part . . . . .	(U)	7 905	(X)	(X)	3 061	(X)	(X)	8.77	8.77	900.9	348.9
Rural part . . . . .	(R)	1 326	(X)	(X)	447	(X)	(X)	5.78	5.78	229.5	77.4

**Table 6. Population and Housing Units: 1980 to 2000; and Area Measurements and Density: 2000—Con.**

[For information concerning historical counts, see "User Notes." A place or place part is designated as (U) if it has entirely urban land area, as (R) if it has entirely rural land area, or as (U/R) if it has both urban land area and rural land area. An entity shown as entirely urban (U) may have rural water area, which is not included in the total area shown. An entity with land area rounding to less than 0.01 in square miles (shown as "-") has a small amount of land area in square meters (less than 12,949 square meters). Density computed using land area. For information on nonsampling error and definitions, see text]

State Place and [in Selected States] County Subdivision	2000 urban (U) or rural (R) land area	Population			Housing units			2000 area measurements in square miles		2000 average per square mile	
		2000	1990	1980	2000	1990	1980	Total area	Land area	Population	Housing units
<b>The State—Con.</b>											
Richland township, Bucks County . . . .	(U/R)	9 920	8 560	6 286	3 877	3 344	2 531	20.51	20.47	484.7	189.4
Urban part . . . . .	(U)	6 864	(X)	(X)	2 705	(X)	(X)	5.03	5.03	1 365.8	538.3
Rural part . . . . .	(R)	3 056	(X)	(X)	1 172	(X)	(X)	15.49	15.44	197.9	75.9
Richland township, Cambria County . . .	(U/R)	12 598	12 731	12 899	4 994	4 743	4 299	20.00	19.96	631.2	250.2
Urban part . . . . .	(U)	11 531	(X)	(X)	4 555	(X)	(X)	12.59	12.59	915.5	361.7
Rural part . . . . .	(R)	1 067	(X)	(X)	439	(X)	(X)	7.40	7.36	144.9	59.6
Richland township, Clarion County . . . .	(R)	553	490	541	279	246	226	15.74	15.09	36.6	18.5
Richland borough, Lebanon County . . .	(U/R)	1 508	1 457	1 470	602	557	526	1.56	1.56	965.7	385.5
Urban part . . . . .	(U)	1 486	(X)	(X)	596	(X)	(X)	1.30	1.30	1 145.1	459.3
Rural part . . . . .	(R)	22	(X)	(X)	6	(X)	(X)	0.26	0.26	83.4	22.7
Richland township, Venango County . .	(R)	744	775	1 055	341	341	575	22.38	22.18	33.5	15.4
Richlandtown borough, Bucks County . .	(R)	1 283	1 195	1 180	451	379	381	0.25	0.25	5 034.2	1 769.6
Richmond township, Berks County . . . .	(U/R)	3 500	3 439	3 204	1 484	1 343	1 177	23.66	23.62	148.2	62.8
Urban part . . . . .	(U)	713	(X)	(X)	324	(X)	(X)	1.25	1.25	570.0	259.0
Rural part . . . . .	(R)	2 787	(X)	(X)	1 160	(X)	(X)	22.41	22.37	124.6	51.9
Richmond township, Crawford County . .	(R)	1 379	1 370	1 228	577	550	493	36.65	36.58	37.7	15.8
Richmond township, Tioga County . . . .	(U/R)	2 475	2 305	2 157	1 067	935	858	50.88	50.81	48.7	21.0
Urban part . . . . .	(U)	163	(X)	(X)	88	(X)	(X)	0.27	0.27	595.7	321.6
Rural part . . . . .	(R)	2 312	(X)	(X)	979	(X)	(X)	50.60	50.54	45.8	19.4
Ridgebury township, Bradford County . .	(R)	1 982	2 026	2 102	954	874	755	38.40	38.30	51.8	24.9
Ridgway borough, Elk County . . . . .	(U)	4 591	4 793	5 604	2 089	2 141	2 204	2.67	2.67	1 722.7	783.8
Ridgway township, Elk County . . . . .	(U/R)	2 802	2 617	2 777	1 237	1 127	1 035	87.78	87.28	32.1	14.2
Urban part . . . . .	(U)	208	(X)	(X)	85	(X)	(X)	0.25	0.25	847.7	346.4
Rural part . . . . .	(R)	2 594	(X)	(X)	1 152	(X)	(X)	87.53	87.04	29.8	13.2
Ridley township, Delaware County . . . .	(U)	30 791	31 169	33 771	12 544	12 276	12 179	5.07	5.07	6 075.9	2 475.3
Ridley Park borough, Delaware County . . . . .	(U)	7 196	7 592	7 889	3 167	3 152	3 062	1.07	1.07	6 749.6	2 970.5
Riegelsville borough, Bucks County . . .	(R)	863	912	993	403	404	393	1.05	0.99	867.8	405.3
Rimersburg borough, Clarion County . .	(R)	1 051	1 053	1 096	472	468	464	0.35	0.35	2 961.0	1 329.8
Ringgold township, Jefferson County . .	(R)	764	705	883	330	308	311	19.19	19.15	39.9	17.2
Ringtown borough, Schuylkill County . .	(R)	826	853	837	340	353	326	0.44	0.44	1 869.1	769.4
Riverside borough, Northumberland County . . . . .	(U/R)	1 861	1 991	2 266	799	783	797	5.31	4.84	384.4	165.0
Urban part . . . . .	(U)	990	(X)	(X)	435	(X)	(X)	0.44	0.44	2 248.0	987.7
Rural part . . . . .	(R)	871	(X)	(X)	364	(X)	(X)	4.87	4.40	197.9	82.7
Roaring Brook township, Lackawanna County . . . . .	(R)	1 637	1 966	1 895	656	695	608	22.12	21.66	75.6	30.3
Roaring Creek township, Columbia County . . . . .	(R)	495	478	469	279	311	198	23.52	23.51	21.1	11.9
Roaring Spring borough, Blair County . .	(U)	2 418	2 615	2 962	1 087	1 089	1 181	0.80	0.80	3 020.5	1 357.8
Robeson township, Berks County . . . .	(U/R)	6 869	5 954	4 729	2 568	2 181	1 714	34.11	33.90	202.6	75.8
Urban part . . . . .	(U)	1 532	(X)	(X)	591	(X)	(X)	2.23	2.23	687.3	265.1
Rural part . . . . .	(R)	5 337	(X)	(X)	1 977	(X)	(X)	31.88	31.67	168.5	62.4
Robesonia borough, Berks County . . . .	(U)	2 036	1 944	1 748	858	772	662	0.89	0.89	2 293.6	966.6
Robinson township, Allegheny County . .	(U/R)	12 289	10 830	9 416	5 158	4 498	3 179	14.93	14.75	833.2	349.7
Urban part . . . . .	(U)	12 289	(X)	(X)	5 158	(X)	(X)	14.23	14.21	864.9	363.0
Rural part . . . . .	(R)	-	(X)	(X)	-	(X)	(X)	0.70	0.54	-	-
Robinson township, Washington County . . . . .	(U/R)	2 193	2 160	1 812	902	890	667	21.24	21.16	103.7	42.6
Urban part . . . . .	(U)	431	(X)	(X)	184	(X)	(X)	0.10	0.10	4 180.1	1 784.5
Rural part . . . . .	(R)	1 762	(X)	(X)	718	(X)	(X)	21.14	21.05	83.7	34.1
Robinson Township CDP, Allegheny County . . . . .	(U/R)	12 289	10 830	(X)	5 158	4 498	(X)	14.93	14.75	833.2	349.7
Urban part . . . . .	(U)	12 289	(X)	(X)	5 158	(X)	(X)	14.23	14.21	864.9	363.0
Rural part . . . . .	(R)	-	(X)	(X)	-	(X)	(X)	0.70	0.54	-	-
Rochester borough, Beaver County . . . .	(U)	4 014	4 156	4 759	1 900	1 952	2 041	0.59	0.59	6 861.5	3 247.8
Rochester township, Beaver County . . .	(U/R)	3 129	3 247	3 427	1 268	1 246	1 178	3.87	3.82	819.9	332.3
Urban part . . . . .	(U)	2 507	(X)	(X)	1 061	(X)	(X)	1.99	1.99	1 257.4	532.2
Rural part . . . . .	(R)	622	(X)	(X)	207	(X)	(X)	1.88	1.82	341.3	113.6
Rockdale township, Crawford County . .	(R)	1 343	1 045	1 060	576	481	518	36.19	35.99	37.3	16.0
Rockefeller township, Northumberland County . . . . .	(U/R)	2 221	2 029	1 851	868	718	626	20.63	20.63	107.6	42.1
Urban part . . . . .	(U)	11	(X)	(X)	6	(X)	(X)	0.01	0.01	880.8	480.4
Rural part . . . . .	(R)	2 210	(X)	(X)	862	(X)	(X)	20.62	20.62	107.2	41.8
Rockhill Furnace borough, Huntingdon County . . . . .	(R)	414	421	472	186	185	181	0.31	0.31	1 323.8	594.7
Rockland township, Berks County . . . .	(R)	3 765	2 675	1 911	1 368	989	704	17.06	17.06	220.7	80.2
Rockland township, Venango County . .	(R)	1 346	1 320	1 310	1 255	1 309	1 330	49.72	49.72	27.1	25.2
Rockledge borough, Montgomery County . . . . .	(U)	2 577	2 679	2 538	1 091	1 119	1 103	0.35	0.35	7 428.9	3 145.1
Rockwood borough, Somerset County . .	(R)	954	1 014	1 058	421	449	423	0.31	0.31	3 053.4	1 347.4
Rohrsburg CDP, Columbia County . . . .	(R)	164	(X)	(X)	59	(X)	(X)	0.74	0.74	221.3	79.6
Rome borough, Bradford County . . . . .	(R)	382	475	426	176	191	176	0.62	0.62	617.3	284.4



**Table 6. Population and Housing Units: 1980 to 2000; and Area Measurements and Density: 2000—Con.**

[For information concerning historical counts, see "User Notes." A place or place part is designated as (U) if it has entirely urban land area, as (R) if it has entirely rural land area, or as (U/R) if it has both urban land area and rural land area. An entity shown as entirely urban (U) may have rural water area, which is not included in the total area shown. An entity with land area rounding to less than 0.01 in square miles (shown as "–") has a small amount of land area in square meters (less than 12,949 square meters). Density computed using land area. For information on nonsampling error and definitions, see text]

State Place and [in Selected States] County Subdivision	2000 urban (U) or rural (R) land area	Population			Housing units			2000 area measurements in square miles		2000 average per square mile	
		2000	1990	1980	2000	1990	1980	Total area	Land area	Population	Housing units
<b>The State—Con.</b>											
Rome township, Bradford County . . . . .	(R)	1 221	1 043	938	529	438	413	30.03	29.93	40.8	17.7
Rome township, Crawford County . . . . .	(R)	1 745	1 491	1 304	618	510	444	41.23	41.23	42.3	15.0
Roscoe borough, Washington County . . . . .	(U)	848	872	1 123	426	426	484	0.20	0.20	4 256.0	2 138.0
Rose township, Jefferson County . . . . .	(U/R)	1 232	1 198	1 157	529	485	455	19.14	19.13	64.4	27.7
Urban part . . . . .	(U)	130	(X)	(X)	63	(X)	(X)	0.08	0.08	1 579.3	765.3
Rural part . . . . .	(R)	1 102	(X)	(X)	466	(X)	(X)	19.06	19.04	57.9	24.5
Roseto borough, Northampton County . . . . .	(U)	1 653	1 555	1 484	670	619	561	0.63	0.63	2 634.5	1 067.8
Rose Valley borough, Delaware County . . . . .	(U)	944	982	1 038	351	341	336	0.71	0.71	1 332.8	495.6
Roseville borough, Tioga County . . . . .	(R)	207	230	211	84	90	80	0.53	0.53	390.0	158.3
Ross township, Allegheny County . . . . .	(U)	32 551	33 482	35 102	14 422	14 124	13 386	14.43	14.43	2 255.3	999.2
Ross township, Luzerne County . . . . .	(R)	2 742	2 634	2 323	1 258	1 167	1 121	43.73	43.24	63.4	29.1
Ross township, Monroe County . . . . .	(U/R)	5 435	3 696	2 267	1 974	1 416	859	22.66	22.62	240.3	87.3
Urban part . . . . .	(U)	2 740	(X)	(X)	937	(X)	(X)	4.13	4.12	665.2	227.5
Rural part . . . . .	(R)	2 695	(X)	(X)	1 037	(X)	(X)	18.53	18.50	145.7	56.1
Rossiter CDP, Indiana County . . . . .	(U/R)	790	(X)	(X)	282	(X)	(X)	1.86	1.86	424.3	151.4
Urban part . . . . .	(U)	471	(X)	(X)	184	(X)	(X)	0.20	0.20	2 381.7	930.4
Rural part . . . . .	(R)	319	(X)	(X)	98	(X)	(X)	1.66	1.66	191.7	58.9
Rosslyn Farms borough, Allegheny County . . . . .	(U)	464	483	521	193	194	189	0.60	0.60	767.6	319.3
Ross Township CDP, Allegheny County . . . . .	(U)	32 551	33 482	35 102	14 422	14 124	13 386	14.43	14.43	2 255.3	999.2
Rostraver township, Westmoreland County . . . . .	(U/R)	11 634	11 224	11 430	4 920	4 622	4 270	32.89	32.19	361.5	152.9
Urban part . . . . .	(U)	7 044	(X)	(X)	3 016	(X)	(X)	7.21	7.21	976.6	418.1
Rural part . . . . .	(R)	4 590	(X)	(X)	1 904	(X)	(X)	25.67	24.97	183.8	76.2
Rothsville CDP, Lancaster County . . . . .	(U/R)	3 017	2 097	1 263	1 060	765	493	2.47	2.47	1 221.1	429.0
Urban part . . . . .	(U)	3 007	(X)	(X)	1 056	(X)	(X)	2.36	2.36	1 275.0	447.8
Rural part . . . . .	(R)	10	(X)	(X)	4	(X)	(X)	0.11	0.11	89.0	35.6
Roulette township, Potter County . . . . .	(R)	1 348	1 266	1 322	671	650	610	32.67	32.66	41.3	20.5
Rouseville borough, Venango County . . . . .	(U/R)	472	583	734	240	254	278	0.93	0.91	520.4	264.6
Urban part . . . . .	(U)	443	(X)	(X)	224	(X)	(X)	0.74	0.74	594.8	300.8
Rural part . . . . .	(R)	29	(X)	(X)	16	(X)	(X)	0.18	0.16	178.7	98.6
Rouzensville CDP, Franklin County . . . . .	(U/R)	862	1 188	1 371	388	462	506	0.65	0.65	1 321.5	594.8
Urban part . . . . .	(U)	843	(X)	(X)	379	(X)	(X)	0.61	0.61	1 382.0	621.3
Rural part . . . . .	(R)	19	(X)	(X)	9	(X)	(X)	0.04	0.04	449.4	212.9
Royalton borough, Dauphin County . . . . .	(U)	963	1 120	981	415	456	362	0.35	0.35	2 774.8	1 195.8
Royersford borough, Montgomery County . . . . .	(U)	4 246	4 458	4 243	2 039	1 942	1 786	0.79	0.79	5 400.8	2 593.5
Rupert CDP, Columbia County . . . . .	(U/R)	174	(X)	(X)	77	(X)	(X)	0.91	0.91	192.0	85.0
Urban part . . . . .	(U)	91	(X)	(X)	42	(X)	(X)	0.14	0.14	644.0	297.2
Rural part . . . . .	(R)	83	(X)	(X)	35	(X)	(X)	0.77	0.77	108.5	45.7
Rural Valley borough, Armstrong County . . . . .	(R)	922	957	1 033	414	411	395	2.10	2.10	438.3	196.8
Ruscombmanor township, Berks County . . . . .	(U/R)	3 776	3 129	2 546	1 421	1 163	919	13.92	13.92	271.3	102.1
Urban part . . . . .	(U)	75	(X)	(X)	27	(X)	(X)	0.04	0.04	1 870.9	673.5
Rural part . . . . .	(R)	3 701	(X)	(X)	1 394	(X)	(X)	13.88	13.88	266.7	100.4
Rush township, Centre County . . . . .	(U/R)	3 466	3 424	3 434	1 687	1 585	1 464	149.01	148.65	23.3	11.3
Urban part . . . . .	(U)	1 286	(X)	(X)	551	(X)	(X)	1.61	1.61	799.7	342.6
Rural part . . . . .	(R)	2 180	(X)	(X)	1 136	(X)	(X)	147.41	147.04	14.8	7.7
Rush township, Dauphin County . . . . .	(R)	180	201	212	75	104	117	24.38	23.42	7.7	3.2
Rush township, Northumberland County . . . . .	(R)	1 189	1 097	1 169	469	394	391	27.38	26.77	44.4	17.5
Rush township, Schuylkill County . . . . .	(U/R)	3 957	3 472	3 440	1 563	1 460	1 379	23.87	22.85	173.2	68.4
Urban part . . . . .	(U)	1 328	(X)	(X)	563	(X)	(X)	0.98	0.98	1 352.5	573.4
Rural part . . . . .	(R)	2 629	(X)	(X)	1 000	(X)	(X)	22.89	21.86	120.2	45.7
Rush township, Susquehanna County . . . . .	(R)	1 290	1 126	1 079	622	546	436	37.92	37.79	34.1	16.5
Russellton CDP, Allegheny County . . . . .	(U/R)	1 530	1 691	1 878	645	659	651	1.44	1.44	1 065.3	449.1
Urban part . . . . .	(U)	1 497	(X)	(X)	632	(X)	(X)	1.24	1.24	1 204.0	508.3
Rural part . . . . .	(R)	33	(X)	(X)	13	(X)	(X)	0.19	0.19	171.1	67.4
Rutherford CDP, Dauphin County . . . . .	(U)	3 859	3 481	(X)	1 675	1 404	(X)	1.23	1.23	3 143.7	1 364.5
Rutland township, Tioga County . . . . .	(R)	736	646	617	347	294	226	35.42	35.41	20.8	9.8
Rutledge borough, Delaware County . . . . .	(U)	860	843	934	305	326	318	0.13	0.13	6 410.8	2 273.6
Ryan township, Schuylkill County . . . . .	(R)	1 451	2 296	1 275	613	564	520	18.14	17.90	81.1	34.3
Rye township, Perry County . . . . .	(U/R)	2 327	2 136	1 642	872	750	561	25.61	25.61	90.9	34.0
Urban part . . . . .	(U)	491	(X)	(X)	172	(X)	(X)	0.85	0.85	579.6	203.0
Rural part . . . . .	(R)	1 836	(X)	(X)	700	(X)	(X)	24.77	24.77	74.1	28.3
Sadsbury township, Chester County . . . . .	(U/R)	2 582	2 510	2 398	1 025	915	881	6.25	6.25	413.3	164.1
Urban part . . . . .	(U)	1 851	(X)	(X)	745	(X)	(X)	1.83	1.83	1 009.4	406.3
Rural part . . . . .	(R)	731	(X)	(X)	280	(X)	(X)	4.41	4.41	165.6	63.4
Sadsbury township, Crawford County . . . . .	(U/R)	2 941	2 575	2 702	2 177	2 031	1 875	25.08	23.71	124.0	91.8
Urban part . . . . .	(U)	1 432	(X)	(X)	1 419	(X)	(X)	2.67	1.40	1 024.7	1 015.4
Rural part . . . . .	(R)	1 509	(X)	(X)	758	(X)	(X)	22.40	22.32	67.6	34.0

**Table 6. Population and Housing Units: 1980 to 2000; and Area Measurements and Density: 2000—Con.**

[For information concerning historical counts, see "User Notes." A place or place part is designated as (U) if it has entirely urban land area, as (R) if it has entirely rural land area, or as (U/R) if it has both urban land area and rural land area. An entity shown as entirely urban (U) may have rural water area, which is not included in the total area shown. An entity with land area rounding to less than 0.01 in square miles (shown as "-") has a small amount of land area in square meters (less than 12,949 square meters). Density computed using land area. For information on nonsampling error and definitions, see text]

State Place and [in Selected States] County Subdivision	2000 urban (U) or rural (R) land area	Population			Housing units			2000 area measurements in square miles		2000 average per square mile	
		2000	1990	1980	2000	1990	1980	Total area	Land area	Population	Housing units
<b>The State—Con.</b>											
Sadsbury township, Lancaster County .	(U/R)	3 025	2 712	2 048	899	803	603	19.72	19.72	153.4	45.6
Urban part .....	(U)	917	(X)	(X)	298	(X)	(X)	2.86	2.86	320.1	104.0
Rural part .....	(R)	2 108	(X)	(X)	601	(X)	(X)	16.86	16.86	125.0	35.6
Saegertown borough, Crawford County .....	(U/R)	1 071	1 066	942	378	364	376	1.44	1.44	743.5	262.4
Urban part .....	(U)	808	(X)	(X)	277	(X)	(X)	0.56	0.56	1 449.4	496.9
Rural part .....	(R)	263	(X)	(X)	101	(X)	(X)	0.89	0.88	297.8	114.4
St. Clair borough, Schuylkill County ...	(U)	3 254	3 524	4 037	1 647	1 653	1 659	1.22	1.22	2 661.7	1 347.2
St. Clair township, Westmoreland County .....	(R)	1 398	1 603	1 668	665	667	613	28.73	28.36	49.3	23.5
St. Clairsville borough, Bedford County .....	(R)	86	88	90	38	41	37	0.03	0.03	2 692.7	1 189.8
St. Lawrence borough, Berks County ..	(U)	1 812	1 542	1 376	781	622	546	0.91	0.91	1 996.8	860.7
St. Marys city, Elk County .....	(U/R)	14 502	5 511	6 417	6 092	2 436	2 398	99.48	99.32	146.0	61.3
Urban part .....	(U)	10 613	(X)	(X)	4 593	(X)	(X)	7.04	7.04	1 507.7	652.5
Rural part .....	(R)	3 889	(X)	(X)	1 499	(X)	(X)	92.44	92.28	42.1	16.2
St. Michael-Sidman CDP, Cambria County .....	(R)	973	1 189	1 445	417	463	533	2.04	2.03	480.3	205.8
St. Petersburg borough, Clarion County .....	(R)	405	349	452	168	163	178	0.34	0.34	1 189.8	493.6
St. Thomas township, Franklin County .	(U/R)	5 775	5 861	5 711	2 292	2 181	2 010	51.73	51.71	111.7	44.3
Urban part .....	(U)	2 076	(X)	(X)	875	(X)	(X)	2.66	2.66	780.0	328.8
Rural part .....	(R)	3 699	(X)	(X)	1 417	(X)	(X)	49.07	49.04	75.4	28.9
Salem township, Clarion County .....	(R)	852	893	906	349	345	349	16.27	16.08	53.0	21.7
Salem township, Luzerne County .....	(U/R)	4 269	4 503	4 627	1 924	1 824	1 728	30.02	29.01	147.2	66.3
Urban part .....	(U)	2 011	(X)	(X)	885	(X)	(X)	0.86	0.86	2 326.0	1 023.6
Rural part .....	(R)	2 258	(X)	(X)	1 039	(X)	(X)	29.16	28.14	80.2	36.9
Salem township, Mercer County .....	(R)	769	678	695	313	270	241	13.36	13.33	57.7	23.5
Salem township, Wayne County .....	(R)	3 664	2 943	2 538	2 757	2 389	1 690	31.50	30.79	119.0	89.5
Salem township, Westmoreland County .....	(U/R)	6 939	7 282	7 656	3 117	3 071	2 889	47.81	47.14	147.2	66.1
Urban part .....	(U)	922	(X)	(X)	546	(X)	(X)	0.84	0.84	1 093.9	647.8
Rural part .....	(R)	6 017	(X)	(X)	2 571	(X)	(X)	46.96	46.30	130.0	55.5
Salford township, Montgomery County .	(U/R)	2 363	2 216	1 995	821	732	644	9.55	9.54	247.8	86.1
Urban part .....	(U)	616	(X)	(X)	214	(X)	(X)	1.00	1.00	616.1	214.1
Rural part .....	(R)	1 747	(X)	(X)	607	(X)	(X)	8.55	8.54	204.7	71.1
Salisbury township, Lancaster County .	(U/R)	10 012	8 527	7 126	3 112	2 704	2 194	41.86	41.86	239.2	74.4
Urban part .....	(U)	2 271	(X)	(X)	871	(X)	(X)	1.66	1.66	1 369.9	525.4
Rural part .....	(R)	7 741	(X)	(X)	2 241	(X)	(X)	40.20	40.20	192.6	55.7
Salisbury township, Lehigh County .....	(U/R)	13 498	13 401	12 259	5 281	5 071	4 325	11.14	11.02	1 224.9	479.2
Urban part .....	(U)	13 090	(X)	(X)	5 114	(X)	(X)	9.35	9.35	1 400.4	547.1
Rural part .....	(R)	408	(X)	(X)	167	(X)	(X)	1.79	1.67	244.0	99.9
Salisbury borough, Somerset County ..	(R)	878	716	817	368	332	355	0.40	0.40	2 203.6	923.6
Salix-Beauty Line Park CDP, Cambria County .....	(U)	1 259	1 257	(X)	483	443	(X)	0.97	0.97	1 298.3	498.1
Salladasburg borough, Lycoming County .....	(R)	260	301	273	113	118	103	0.78	0.78	333.7	145.0
Salttillo borough, Huntingdon County ...	(R)	343	347	373	152	147	147	0.31	0.31	1 112.6	493.1
Saltlick township, Fayette County .....	(R)	3 715	3 253	3 241	1 743	1 368	1 298	37.66	37.65	98.7	46.3
Saltsburg borough, Indiana County .....	(R)	955	990	964	445	432	423	0.24	0.21	4 628.9	2 156.9
Salunga-Landisville CDP, Lancaster County .....	(U/R)	4 771	4 239	(X)	1 780	1 580	(X)	3.04	3.04	1 567.2	584.7
Urban part .....	(U)	4 771	(X)	(X)	1 780	(X)	(X)	3.04	3.04	1 568.5	585.2
Rural part .....	(R)	-	(X)	(X)	-	(X)	(X)	-	-	-	-
Sanatoga CDP, Montgomery County ..	(U/R)	7 734	5 534	3 723	2 811	2 013	1 355	3.42	3.41	2 265.7	823.5
Urban part .....	(U)	7 662	(X)	(X)	2 777	(X)	(X)	3.10	3.10	2 468.7	894.8
Rural part .....	(R)	72	(X)	(X)	34	(X)	(X)	0.32	0.31	232.3	109.7
Sand Hill CDP, Lebanon County .....	(U)	2 345	2 307	1 837	917	833	646	1.01	1.01	2 312.5	904.3
Sandy CDP, Clearfield County .....	(U)	1 687	1 795	1 835	687	733	721	1.40	1.40	1 203.5	490.1
Sandy township, Clearfield County .....	(U/R)	11 556	9 005	7 600	5 028	3 946	3 009	52.78	51.78	223.2	97.1
Urban part .....	(U)	6 922	(X)	(X)	2 907	(X)	(X)	6.00	5.53	1 251.4	525.5
Rural part .....	(R)	4 634	(X)	(X)	2 121	(X)	(X)	46.78	46.25	100.2	45.9
Sandy Creek township, Mercer County .....	(R)	848	806	847	350	323	310	16.23	15.94	53.2	22.0
Sandycreek township, Venango County .....	(U/R)	2 406	2 495	1 948	914	1 004	767	19.04	17.81	135.1	51.3
Urban part .....	(U)	264	(X)	(X)	114	(X)	(X)	0.25	0.25	1 043.8	450.7
Rural part .....	(R)	2 142	(X)	(X)	800	(X)	(X)	18.79	17.56	122.0	45.6
Sandy Lake borough, Mercer County ..	(R)	743	722	779	330	344	339	0.83	0.83	896.4	398.1
Sandy Lake township, Mercer County .	(R)	1 248	1 161	1 163	515	480	448	24.75	24.47	51.0	21.0
Sandy Ridge CDP, Centre County .....	(R)	340	(X)	(X)	140	(X)	(X)	0.64	0.64	533.9	219.8
Sankertown borough, Cambria County .	(U)	680	770	804	265	281	276	0.28	0.28	2 434.4	948.7
Saville township, Perry County .....	(R)	2 204	1 818	1 622	984	820	794	46.01	46.01	47.9	21.4
Saxonburg borough, Butler County .....	(U)	1 629	1 345	1 336	713	580	549	0.88	0.88	1 852.8	811.0

**Table 6. Population and Housing Units: 1980 to 2000; and Area Measurements and Density: 2000—Con.**

[For information concerning historical counts, see "User Notes." A place or place part is designated as (U) if it has entirely urban land area, as (R) if it has entirely rural land area, or as (U/R) if it has both urban land area and rural land area. An entity shown as entirely urban (U) may have rural water area, which is not included in the total area shown. An entity with land area rounding to less than 0.01 in square miles (shown as "—") has a small amount of land area in square meters (less than 12,949 square meters). Density computed using land area. For information on nonsampling error and definitions, see text]

State Place and [in Selected States] County Subdivision	2000 urban (U) or rural (R) land area	Population			Housing units			2000 area measurements in square miles		2000 average per square mile	
		2000	1990	1980	2000	1990	1980	Total area	Land area	Population	Housing units
<b>The State—Con.</b>											
Saxton borough, Bedford County . . . .	(R)	803	838	814	397	403	359	0.41	0.41	1 949.9	964.0
Sayre borough, Bradford County . . . . .	(U)	5 813	5 791	6 951	2 722	2 602	2 738	2.03	2.03	2 866.8	1 342.4
Scalp Level borough, Cambria County .	(U)	851	1 158	1 186	375	476	423	0.62	0.62	1 368.5	603.0
Schaefferstown CDP, Lebanon County . . . . .	(R)	984	(X)	(X)	386	(X)	(X)	2.69	2.69	365.8	143.5
Schellsburg borough, Bedford County .	(R)	316	245	325	148	132	148	0.40	0.40	793.6	371.7
Schlusser CDP, Cumberland County . .	(U/R)	4 750	4 728	(X)	2 039	1 859	(X)	2.94	2.94	1 616.4	693.9
Urban part . . . . .	(U)	4 637	(X)	(X)	1 988	(X)	(X)	1.93	1.93	2 399.8	1 028.8
Rural part . . . . .	(R)	113	(X)	(X)	51	(X)	(X)	1.01	1.01	112.3	50.7
Schnecksville CDP, Lehigh County . . . .	(U)	1 989	1 780	(X)	738	634	(X)	1.26	1.26	1 572.5	583.5
Schuylkill township, Chester County . .	(U/R)	6 960	5 538	5 993	2 652	2 115	2 024	8.89	8.57	812.2	309.5
Urban part . . . . .	(U)	6 611	(X)	(X)	2 507	(X)	(X)	6.53	6.34	1 042.8	395.5
Rural part . . . . .	(R)	349	(X)	(X)	145	(X)	(X)	2.36	2.23	156.5	65.0
Schuylkill township, Schuylkill County .	(R)	1 123	1 230	1 518	568	567	608	9.83	9.83	114.2	57.8
Schuylkill Haven borough, Schuylkill County . . . . .	(U)	5 548	5 610	5 977	2 551	2 491	2 451	1.42	1.42	3 908.2	1 797.0
Schwenksville borough, Montgomery County . . . . .	(U)	1 693	1 326	1 041	662	543	459	0.40	0.40	4 198.5	1 641.7
Scott township, Allegheny County . . . . .	(U)	17 288	17 118	20 413	8 163	7 797	7 832	3.97	3.97	4 350.8	2 054.3
Scott township, Columbia County . . . . .	(U/R)	4 768	4 423	3 951	2 090	1 866	1 522	7.43	7.10	671.8	294.5
Urban part . . . . .	(U)	4 280	(X)	(X)	1 912	(X)	(X)	3.57	3.56	1 203.8	537.8
Rural part . . . . .	(R)	488	(X)	(X)	178	(X)	(X)	3.86	3.54	137.8	50.3
Scott township, Lackawanna County . .	(U/R)	4 931	5 350	4 624	2 123	2 020	1 864	27.67	27.33	180.4	77.7
Urban part . . . . .	(U)	496	(X)	(X)	202	(X)	(X)	0.43	0.43	1 163.6	473.9
Rural part . . . . .	(R)	4 435	(X)	(X)	1 921	(X)	(X)	27.24	26.91	164.8	71.4
Scott township, Lawrence County . . . . .	(R)	2 235	2 200	1 821	895	816	689	19.72	19.67	113.6	45.5
Scott township, Wayne County . . . . .	(R)	669	586	576	492	401	319	44.46	43.74	15.3	11.2
Scottdale borough, Westmoreland County . . . . .	(U)	4 772	5 184	5 833	2 214	2 289	2 325	1.17	1.17	4 094.9	1 899.9
Scott Township CDP, Allegheny County . . . . .	(U)	17 288	17 118	20 413	8 163	7 797	7 832	3.97	3.97	4 350.8	2 054.3
Scranton city, Lackawanna County . . . .	(U/R)	76 415	81 805	88 117	35 336	35 357	36 159	25.44	25.23	3 029.2	1 400.8
Urban part . . . . .	(U)	75 451	(X)	(X)	34 934	(X)	(X)	16.05	16.04	4 702.6	2 177.3
Rural part . . . . .	(R)	964	(X)	(X)	402	(X)	(X)	9.39	9.18	105.0	43.8
Scrubgrass township, Venango County . . . . .	(R)	799	673	719	600	591	315	27.47	25.75	31.0	23.3
Selinsgrove borough, Snyder County . .	(U)	5 383	5 384	5 227	1 912	1 839	1 677	1.93	1.93	2 790.3	991.1
Sellersville borough, Bucks County . . . .	(U)	4 564	4 479	3 143	1 827	1 703	1 153	1.16	1.16	3 934.1	1 574.8
Seltzer CDP, Schuylkill County . . . . .	(U)	307	(X)	(X)	137	(X)	(X)	0.07	0.07	4 434.8	1 979.0
Seneca CDP, Venango County . . . . .	(U/R)	966	1 029	(X)	432	423	(X)	2.24	2.24	430.8	192.6
Urban part . . . . .	(U)	720	(X)	(X)	327	(X)	(X)	0.63	0.63	1 141.5	518.4
Rural part . . . . .	(R)	246	(X)	(X)	105	(X)	(X)	1.61	1.61	152.6	65.2
Sergeant township, McKean County . . .	(R)	176	154	171	329	278	286	80.32	80.28	2.2	4.1
Seven Fields borough, Butler County . .	(U)	1 986	556	(X)	827	274	(X)	0.84	0.84	2 374.8	988.9
Seven Springs borough . . . . .	(R)	127	22	30	888	564	27	1.15	1.15	110.1	770.0
Fayette County . . . . .	(R)	1	—	—	2	—	1	0.11	0.11	9.0	18.1
Somerset County . . . . .	(R)	126	22	30	886	564	26	1.04	1.04	120.9	849.9
Seven Valleys borough, York County . .	(R)	492	483	500	204	198	185	1.14	1.14	430.2	178.4
Seward borough, Westmoreland County . . . . .	(R)	484	522	675	226	224	259	0.21	0.21	2 255.1	1 053.0
Sewickley borough, Allegheny County .	(U)	3 902	4 134	4 778	2 037	2 116	2 198	0.96	0.96	4 071.2	2 125.3
Sewickley township, Westmoreland County . . . . .	(U/R)	6 230	6 642	7 095	2 669	2 680	2 558	26.82	26.62	234.0	100.3
Urban part . . . . .	(U)	2 179	(X)	(X)	1 007	(X)	(X)	1.50	1.50	1 454.4	672.1
Rural part . . . . .	(R)	4 051	(X)	(X)	1 662	(X)	(X)	25.32	25.12	161.3	66.2
Sewickley Heights borough, Allegheny County . . . . .	(U/R)	981	984	899	355	406	330	7.33	7.33	133.9	48.5
Urban part . . . . .	(U)	221	(X)	(X)	37	(X)	(X)	0.21	0.21	1 049.9	175.8
Rural part . . . . .	(R)	760	(X)	(X)	318	(X)	(X)	7.11	7.11	106.8	44.7
Sewickley Hills borough, Allegheny County . . . . .	(U/R)	652	622	419	231	222	143	2.49	2.49	261.8	92.8
Urban part . . . . .	(U)	388	(X)	(X)	136	(X)	(X)	1.08	1.08	359.7	126.1
Rural part . . . . .	(R)	264	(X)	(X)	95	(X)	(X)	1.41	1.41	187.0	67.3
Shade township, Somerset County . . . .	(R)	2 886	3 177	3 530	1 276	1 355	1 350	67.19	67.12	43.0	19.0
Shade Gap borough, Huntingdon County . . . . .	(R)	97	113	141	43	50	56	0.05	0.05	2 103.7	932.6
Shaler township, Allegheny County . . . .	(U)	29 757	30 533	33 694	12 334	11 830	11 530	11.03	11.01	2 703.6	1 120.6
Shaler Township CDP, Allegheny County . . . . .	(U)	29 757	30 533	33 694	12 334	11 830	11 530	11.03	11.01	2 703.6	1 120.6
Shamokin city, Northumberland County . . . . .	(U)	8 009	9 184	10 357	4 674	4 861	5 030	0.83	0.83	9 601.9	5 603.6

**Table 6. Population and Housing Units: 1980 to 2000; and Area Measurements and Density: 2000—Con.**

[For information concerning historical counts, see "User Notes." A place or place part is designated as (U) if it has entirely urban land area, as (R) if it has entirely rural land area, or as (U/R) if it has both urban land area and rural land area. An entity shown as entirely urban (U) may have rural water area, which is not included in the total area shown. An entity with land area rounding to less than 0.01 in square miles (shown as "—") has a small amount of land area in square meters (less than 12,949 square meters). Density computed using land area. For information on nonsampling error and definitions, see text]

State Place and [in Selected States] County Subdivision	2000 urban (U) or rural (R) land area	Population			Housing units			2000 area measurements in square miles		2000 average per square mile	
		2000	1990	1980	2000	1990	1980	Total area	Land area	Population	Housing units
<b>The State—Con.</b>											
Shamokin township, Northumberland County .....	(R)	2 159	1 697	2 035	906	697	746	31.14	31.04	69.6	29.2
Shamokin Dam borough, Snyder County .....	(U)	1 502	1 690	1 622	726	754	654	1.83	1.83	821.7	397.2
Shanksville borough, Somerset County .....	(R)	245	235	273	100	95	105	0.18	0.18	1 391.9	568.1
Shanor-Northvue CDP, Butler County .	(U/R)	4 825	3 517	(X)	2 093	1 364	(X)	6.74	6.72	718.1	311.5
Urban part .....	(U)	3 442	(X)	(X)	1 543	(X)	(X)	3.17	3.15	1 092.9	489.9
Rural part .....	(R)	1 383	(X)	(X)	550	(X)	(X)	3.57	3.57	387.5	154.1
Sharon city, Mercer County .....	(U)	16 328	17 533	19 057	7 388	7 693	7 745	3.76	3.76	4 342.6	1 964.9
Sharon township, Potter County .....	(R)	907	841	965	471	437	403	34.00	33.98	26.7	13.9
Sharon Hill borough, Delaware County .....	(U)	5 468	5 771	6 221	2 246	2 251	2 193	0.76	0.76	7 191.7	2 954.0
Sharpsburg borough, Allegheny County .....	(U/R)	3 594	3 781	4 351	1 911	1 864	2 039	0.65	0.49	7 393.8	3 931.4
Urban part .....	(U)	3 594	(X)	(X)	1 911	(X)	(X)	0.48	0.48	7 468.3	3 971.0
Rural part .....	(R)	—	(X)	(X)	—	(X)	(X)	0.17	—	—	—
Sharpsville borough, Mercer County .	(U)	4 500	4 729	5 375	2 016	2 041	2 088	1.39	1.39	3 244.3	1 453.4
Sheakleyville borough, Mercer County .	(R)	164	145	155	71	61	66	0.16	0.16	1 023.0	442.9
Sheffield CDP, Warren County .....	(R)	1 268	1 294	1 471	566	553	584	1.73	1.73	733.4	327.4
Sheffield township, Warren County .....	(R)	2 346	2 382	2 655	1 277	1 217	1 223	58.74	58.73	39.9	21.7
Shelocta borough, Indiana County ....	(R)	127	108	139	55	51	55	0.10	0.10	1 231.5	533.3
Shenandoah borough, Schuylkill County .....	(U)	5 624	6 221	7 589	3 339	3 440	3 741	1.58	1.52	3 710.7	2 203.1
Shenandoah Heights CDP, Schuylkill County .....	(U/R)	1 298	1 386	1 589	613	604	601	0.84	0.82	1 588.6	750.2
Urban part .....	(U)	1 252	(X)	(X)	592	(X)	(X)	0.25	0.25	5 108.2	2 415.4
Rural part .....	(R)	46	(X)	(X)	21	(X)	(X)	0.59	0.57	80.4	36.7
Shenango township, Lawrence County .....	(U/R)	7 633	7 187	7 937	2 996	2 667	2 660	24.43	24.42	312.6	122.7
Urban part .....	(U)	4 046	(X)	(X)	1 663	(X)	(X)	4.99	4.99	810.5	333.2
Rural part .....	(R)	3 587	(X)	(X)	1 333	(X)	(X)	19.44	19.42	184.7	68.6
Shenango township, Mercer County ...	(R)	4 037	4 339	4 399	1 693	1 709	1 522	29.92	29.87	135.1	56.7
Sheppton CDP, Schuylkill County .....	(R)	239	(X)	(X)	114	(X)	(X)	0.05	0.05	4 492.4	2 142.8
Sheshequin township, Bradford County .....	(R)	1 300	1 211	1 141	563	534	457	36.07	35.32	36.8	15.9
Shickshinny borough, Luzerne County .	(R)	959	1 108	1 192	478	494	513	0.37	0.37	2 591.2	1 291.6
Shillington borough, Berks County .....	(U)	5 059	5 062	5 601	2 321	2 256	2 267	1.02	1.02	4 964.4	2 277.6
Shiloh CDP, York County .....	(U)	10 192	8 245	5 315	4 262	3 312	1 880	4.21	4.21	2 422.6	1 013.0
Shinglehouse borough, Potter County .	(R)	1 250	1 243	1 310	550	539	476	2.09	2.09	599.4	263.7
Shippen township, Cameron County ...	(U/R)	2 495	2 495	2 763	1 458	1 452	1 407	157.15	157.15	15.9	9.3
Urban part .....	(U)	718	(X)	(X)	303	(X)	(X)	0.62	0.62	1 159.0	489.1
Rural part .....	(R)	1 777	(X)	(X)	1 155	(X)	(X)	156.53	156.53	11.4	7.4
Shippen township, Tioga County .....	(R)	472	508	455	338	327	304	48.87	48.84	9.7	6.9
Shippensburg borough .....	(U)	5 586	5 331	5 261	2 602	2 366	2 277	2.02	2.02	2 772.0	1 291.2
Cumberland County .....	(U)	4 467	4 328	4 376	2 093	1 903	1 894	1.32	1.32	3 388.5	1 587.7
Franklin County .....	(U)	1 119	1 003	885	509	463	383	0.70	0.70	1 605.7	730.4
Shippensburg township, Cumberland County .....	(U)	4 504	4 606	4 136	938	864	719	2.52	2.52	1 786.2	372.0
Shippenville borough, Clarion County ..	(R)	505	474	558	226	212	213	0.41	0.41	1 241.8	555.7
Shippingport borough, Beaver County .	(R)	237	227	255	95	91	102	3.64	3.28	72.2	29.0
Shiremanstown borough, Cumberland County .....	(U)	1 521	1 567	1 719	742	752	701	0.30	0.30	5 105.8	2 490.8
Shirley township, Huntingdon County ..	(U/R)	2 526	2 494	2 387	1 272	1 126	970	58.54	58.22	43.4	21.8
Urban part .....	(U)	529	(X)	(X)	227	(X)	(X)	0.22	0.22	2 380.1	1 021.3
Rural part .....	(R)	1 997	(X)	(X)	1 045	(X)	(X)	58.32	58.00	34.4	18.0
Shirleysburg borough, Huntingdon County .....	(R)	140	140	147	64	69	62	0.16	0.16	878.5	401.6
Shoemakersville borough, Berks County .....	(U)	2 124	1 443	1 391	638	594	562	0.50	0.50	4 272.8	1 283.5
Shohola township, Pike County .....	(R)	2 088	1 586	986	3 089	2 916	867	45.88	44.64	46.8	69.2
Shrewsbury township, Lycoming County .....	(R)	433	402	436	252	221	252	17.50	17.49	24.8	14.4
Shrewsbury township, Sullivan County .	(R)	328	307	313	293	303	243	48.07	47.81	6.9	6.1
Shrewsbury borough, York County .....	(U)	3 378	2 672	2 688	1 367	1 075	912	1.76	1.76	1 916.4	775.5
Shrewsbury township, York County ...	(U/R)	5 947	5 898	4 551	2 206	2 053	1 484	29.25	29.24	203.4	75.4
Urban part .....	(U)	2 873	(X)	(X)	1 049	(X)	(X)	3.64	3.63	791.1	288.8
Rural part .....	(R)	3 074	(X)	(X)	1 157	(X)	(X)	25.61	25.61	120.0	45.2
Silverdale borough, Bucks County .....	(U)	1 001	881	499	329	309	177	0.45	0.45	2 220.0	729.7
Silver Lake township, Susquehanna County .....	(R)	1 729	1 542	1 073	1 037	934	705	33.30	32.71	52.9	31.7

**Table 6. Population and Housing Units: 1980 to 2000; and Area Measurements and Density: 2000—Con.**

[For information concerning historical counts, see "User Notes." A place or place part is designated as (U) if it has entirely urban land area, as (R) if it has entirely rural land area, or as (U/R) if it has both urban land area and rural land area. An entity shown as entirely urban (U) may have rural water area, which is not included in the total area shown. An entity with land area rounding to less than 0.01 in square miles (shown as "–") has a small amount of land area in square meters (less than 12,949 square meters). Density computed using land area. For information on nonsampling error and definitions, see text]

State Place and [in Selected States] County Subdivision	2000 urban (U) or rural (R) land area	Population			Housing units			2000 area measurements in square miles		2000 average per square mile	
		2000	1990	1980	2000	1990	1980	Total area	Land area	Population	Housing units
<b>The State—Con.</b>											
Silver Spring township, Cumberland County .....	(U/R)	10 592	8 369	7 148	4 185	3 254	2 528	32.89	32.51	325.8	128.7
Urban part .....	(U)	6 226	(X)	(X)	2 507	(X)	(X)	6.07	6.07	1 025.1	412.8
Rural part .....	(R)	4 366	(X)	(X)	1 678	(X)	(X)	26.82	26.44	165.2	63.5
Sinking Spring borough, Berks County ..	(U)	2 639	2 467	2 617	1 269	1 198	1 123	1.35	1.35	1 960.7	942.8
Skippack CDP, Montgomery County ...	(U/R)	2 899	2 042	(X)	1 152	815	(X)	2.56	2.55	1 134.0	452.2
Urban part .....	(U)	2 661	(X)	(X)	1 049	(X)	(X)	1.43	1.43	1 861.5	733.8
Rural part .....	(R)	228	(X)	(X)	103	(X)	(X)	1.12	1.12	203.9	92.1
Skippack township, Montgomery County .....	(U/R)	6 516	8 790	5 784	2 477	1 784	1 382	13.99	13.83	471.0	179.0
Urban part .....	(U)	4 828	(X)	(X)	1 834	(X)	(X)	3.42	3.41	1 415.7	537.8
Rural part .....	(R)	1 688	(X)	(X)	643	(X)	(X)	10.57	10.42	161.9	61.7
Skyline View CDP, Dauphin County ...	(U/R)	2 307	2 370	2 218	890	815	674	2.66	2.66	867.7	334.8
Urban part .....	(U)	2 163	(X)	(X)	840	(X)	(X)	2.27	2.27	952.6	369.9
Rural part .....	(R)	144	(X)	(X)	50	(X)	(X)	0.39	0.39	371.2	128.9
Slabtown CDP, Columbia County .....	(R)	105	(X)	(X)	65	(X)	(X)	0.36	0.36	288.3	178.5
Slatington borough, Lehigh County ....	(U)	4 434	4 678	4 277	1 867	1 849	1 669	1.33	1.32	3 354.6	1 412.5
Slickville CDP, Westmoreland County ..	(R)	372	(X)	(X)	162	(X)	(X)	0.49	0.49	757.5	329.9
Sligo borough, Clarion County .....	(R)	728	706	798	300	294	314	1.43	1.43	509.9	210.1
Slippery Rock borough, Butler County ..	(U)	3 068	3 008	3 047	1 039	887	780	1.69	1.69	1 820.4	616.5
Slippery Rock township, Butler County ..	(U/R)	5 251	4 638	4 607	1 470	1 260	1 305	25.90	25.85	203.1	56.9
Urban part .....	(U)	2 370	(X)	(X)	224	(X)	(X)	0.82	0.82	2 888.9	273.0
Rural part .....	(R)	2 881	(X)	(X)	1 246	(X)	(X)	25.07	25.03	115.1	49.8
Slippery Rock township, Lawrence County .....	(R)	3 179	3 196	3 234	1 285	1 199	1 105	30.20	30.13	105.5	42.7
Slocum township, Luzerne County ....	(R)	1 112	1 159	1 015	435	429	360	10.57	10.16	109.5	42.8
Smethport borough, McKean County ..	(R)	1 684	1 734	1 797	739	767	757	1.68	1.67	1 009.5	443.0
Smicksburg borough, Indiana County ..	(R)	49	76	82	28	35	37	0.14	0.14	362.5	207.1
Smith township, Washington County ...	(R)	4 567	4 844	5 583	1 928	2 014	2 001	34.40	34.38	132.8	56.1
Smithfield township, Bradford County ..	(R)	1 538	1 520	1 536	649	620	575	41.71	41.63	36.9	15.6
Smithfield borough, Fayette County ...	(R)	854	1 000	1 084	384	397	432	0.71	0.71	1 196.5	538.0
Smithfield township, Huntingdon County .....	(U/R)	4 466	4 181	2 495	637	624	621	5.77	5.64	791.7	112.9
Urban part .....	(U)	3 956	(X)	(X)	415	(X)	(X)	0.95	0.95	4 178.0	438.3
Rural part .....	(R)	510	(X)	(X)	222	(X)	(X)	4.83	4.69	108.7	47.3
Smithfield township, Monroe County ...	(U/R)	5 672	4 692	3 466	3 028	2 382	1 670	23.88	23.18	244.7	130.6
Urban part .....	(U)	2 654	(X)	(X)	1 020	(X)	(X)	4.77	4.73	561.4	215.8
Rural part .....	(R)	3 018	(X)	(X)	2 008	(X)	(X)	19.11	18.45	163.6	108.8
Smithton borough, Westmoreland County .....	(R)	444	388	559	208	197	241	0.12	0.12	3 858.5	1 807.6
Snake Spring township, Bedford County .....	(U/R)	1 482	1 511	1 498	652	630	571	25.76	25.76	57.5	25.3
Urban part .....	(U)	42	(X)	(X)	23	(X)	(X)	0.08	0.08	539.7	295.5
Rural part .....	(R)	1 440	(X)	(X)	629	(X)	(X)	25.69	25.69	56.1	24.5
Snow Shoe borough, Centre County ..	(R)	771	800	852	305	301	299	0.59	0.59	1 297.0	513.1
Snow Shoe township, Centre County ..	(R)	1 760	1 756	1 878	858	785	707	83.08	83.07	21.2	10.3
S.N.P.J. borough, Lawrence County ...	(R)	–	12	16	–	6	12	0.70	0.70	–	–
Snyder township, Blair County .....	(U/R)	3 358	3 163	3 454	1 430	1 285	1 276	45.24	45.19	74.3	31.6
Urban part .....	(U)	1 004	(X)	(X)	440	(X)	(X)	1.08	1.08	926.5	406.0
Rural part .....	(R)	2 354	(X)	(X)	990	(X)	(X)	44.16	44.11	53.4	22.4
Snyder township, Jefferson County ...	(R)	2 432	2 535	2 626	1 063	1 041	966	41.75	41.74	58.3	25.5
Snydertown borough, Northumberland County .....	(R)	357	416	358	143	150	131	3.49	3.49	102.4	41.0
Solebury township, Bucks County .....	(U/R)	7 743	5 998	4 827	3 207	2 503	1 917	27.24	26.64	290.6	120.4
Urban part .....	(U)	2 876	(X)	(X)	1 159	(X)	(X)	3.10	3.08	932.4	375.8
Rural part .....	(R)	4 867	(X)	(X)	2 048	(X)	(X)	24.13	23.56	206.6	86.9
Somerset borough, Somerset County ..	(U)	6 762	6 454	6 474	3 313	3 100	3 004	2.74	2.74	2 466.0	1 208.2
Somerset township, Somerset County ..	(U/R)	9 319	8 732	8 457	3 699	3 296	2 862	64.34	63.91	145.8	57.9
Urban part .....	(U)	3 600	(X)	(X)	1 379	(X)	(X)	3.49	3.49	1 031.0	394.9
Rural part .....	(R)	5 719	(X)	(X)	2 320	(X)	(X)	60.85	60.42	94.7	38.4
Somerset township, Washington County .....	(U/R)	2 701	2 947	3 150	1 126	1 135	1 137	32.15	32.07	84.2	35.1
Urban part .....	(U)	153	(X)	(X)	61	(X)	(X)	0.15	0.15	1 044.7	416.5
Rural part .....	(R)	2 548	(X)	(X)	1 065	(X)	(X)	32.00	31.92	79.8	33.4
Souderton borough, Montgomery County .....	(U)	6 730	5 957	6 657	2 720	2 423	2 499	1.12	1.12	6 015.7	2 431.3
South Abington township, Lackawanna County .....	(U/R)	8 638	6 377	6 353	3 062	2 225	2 057	9.11	8.97	963.3	341.5
Urban part .....	(U)	8 155	(X)	(X)	2 877	(X)	(X)	6.10	6.08	1 341.6	473.3
Rural part .....	(R)	483	(X)	(X)	185	(X)	(X)	3.01	2.89	167.2	64.1
Southampton township, Bedford County .....	(R)	1 010	920	825	526	484	372	79.85	79.85	12.6	6.6

**Table 6. Population and Housing Units: 1980 to 2000; and Area Measurements and Density: 2000—Con.**

[For information concerning historical counts, see "User Notes." A place or place part is designated as (U) if it has entirely urban land area, as (R) if it has entirely rural land area, or as (U/R) if it has both urban land area and rural land area. An entity shown as entirely urban (U) may have rural water area, which is not included in the total area shown. An entity with land area rounding to less than 0.01 in square miles (shown as "—") has a small amount of land area in square meters (less than 12,949 square meters). Density computed using land area. For information on nonsampling error and definitions, see text]

State Place and [in Selected States] County Subdivision	2000 urban (U) or rural (R) land area	Population			Housing units			2000 area measurements in square miles		2000 average per square mile	
		2000	1990	1980	2000	1990	1980	Total area	Land area	Population	Housing units
<b>The State—Con.</b>											
Southampton township, Cumberland County .....	(U/R)	4 787	3 552	3 004	1 748	1 253	988	52.45	52.45	91.3	33.3
Urban part .....	(U)	989	(X)	(X)	391	(X)	(X)	1.34	1.34	737.7	291.6
Rural part .....	(R)	3 798	(X)	(X)	1 357	(X)	(X)	51.11	51.11	74.3	26.6
Southampton township, Franklin County .....	(U/R)	6 138	5 484	4 604	2 359	2 107	1 627	38.02	38.01	161.5	62.1
Urban part .....	(U)	1 753	(X)	(X)	736	(X)	(X)	1.40	1.40	1 255.3	527.1
Rural part .....	(R)	4 385	(X)	(X)	1 623	(X)	(X)	36.62	36.61	119.8	44.3
Southampton township, Somerset County .....	(R)	655	553	552	274	247	228	29.35	29.35	22.3	9.3
South Annville township, Lebanon County .....	(U/R)	2 946	3 008	2 792	1 129	1 098	972	19.65	19.65	149.9	57.5
Urban part .....	(U)	914	(X)	(X)	404	(X)	(X)	0.53	0.53	1 715.3	758.2
Rural part .....	(R)	2 032	(X)	(X)	725	(X)	(X)	19.12	19.12	106.3	37.9
South Beaver township, Beaver County .....	(U/R)	2 974	2 942	2 932	1 139	1 065	989	30.10	30.00	99.1	38.0
Urban part .....	(U)	153	(X)	(X)	92	(X)	(X)	0.24	0.24	638.0	383.6
Rural part .....	(R)	2 821	(X)	(X)	1 047	(X)	(X)	29.86	29.76	94.8	35.2
South Bend township, Armstrong County .....	(R)	1 259	1 304	1 237	523	470	410	22.75	22.66	55.6	23.1
South Bethlehem borough, Armstrong County .....	(R)	444	479	476	208	206	222	0.16	0.16	2 746.6	1 286.7
South Buffalo township, Armstrong County .....	(U/R)	2 785	2 687	2 636	1 048	1 009	946	28.00	27.10	102.8	38.7
Urban part .....	(U)	24	(X)	(X)	8	(X)	(X)	0.03	0.03	882.4	294.1
Rural part .....	(R)	2 761	(X)	(X)	1 040	(X)	(X)	27.97	27.08	102.0	38.4
South Canaan township, Wayne County .....	(R)	1 666	1 320	1 345	742	611	542	28.16	27.62	60.3	26.9
South Centre township, Columbia County .....	(U/R)	1 972	1 891	1 907	865	773	761	5.79	5.32	370.7	162.6
Urban part .....	(U)	1 766	(X)	(X)	790	(X)	(X)	2.30	2.30	769.0	344.0
Rural part .....	(R)	206	(X)	(X)	75	(X)	(X)	3.50	3.02	68.1	24.8
South Coatesville borough, Chester County .....	(U)	997	1 026	1 359	419	411	489	1.70	1.70	586.2	246.3
South Connellsville borough, Fayette County .....	(U)	2 281	2 204	2 296	948	899	843	1.68	1.68	1 355.1	563.2
South Coventry township, Chester County .....	(U/R)	1 895	1 682	1 556	721	662	534	7.47	7.47	253.6	96.5
Urban part .....	(U)	520	(X)	(X)	177	(X)	(X)	0.76	0.76	683.8	232.8
Rural part .....	(R)	1 375	(X)	(X)	544	(X)	(X)	6.71	6.71	204.8	81.0
South Creek township, Bradford County .....	(R)	1 261	1 229	1 345	559	492	501	28.06	28.04	45.0	19.9
South Fayette township, Allegheny County .....	(U/R)	12 271	10 329	9 707	4 924	3 775	3 210	20.35	20.34	603.2	242.1
Urban part .....	(U)	10 880	(X)	(X)	4 364	(X)	(X)	11.30	11.29	963.5	386.5
Rural part .....	(R)	1 391	(X)	(X)	560	(X)	(X)	9.05	9.05	153.7	61.9
South Fork borough, Cambria County County .....	(R)	1 138	1 197	1 401	484	500	522	0.55	0.52	2 208.1	939.1
South Franklin township, Washington County .....	(U/R)	3 796	3 665	3 548	1 450	1 283	1 197	20.66	20.58	184.5	70.5
Urban part .....	(U)	683	(X)	(X)	264	(X)	(X)	1.14	1.14	599.2	231.6
Rural part .....	(R)	3 113	(X)	(X)	1 186	(X)	(X)	19.52	19.44	160.2	61.0
South Greensburg borough, Westmoreland County .....	(U)	2 280	2 293	2 605	1 129	1 081	1 041	0.74	0.74	3 087.0	1 528.6
South Hanover township, Dauphin County .....	(U/R)	4 793	4 626	4 046	1 772	1 630	1 368	11.39	11.26	425.8	157.4
Urban part .....	(U)	4 332	(X)	(X)	1 596	(X)	(X)	8.48	8.47	511.6	188.5
Rural part .....	(R)	461	(X)	(X)	176	(X)	(X)	2.91	2.79	165.2	63.1
South Heidelberg township, Berks County .....	(U/R)	5 491	4 382	3 355	2 027	1 475	1 027	13.76	13.76	399.1	147.3
Urban part .....	(U)	3 316	(X)	(X)	1 227	(X)	(X)	4.47	4.47	741.4	274.3
Rural part .....	(R)	2 175	(X)	(X)	800	(X)	(X)	9.29	9.29	234.2	86.1
South Heights borough, Beaver County .....	(U)	542	647	765	256	269	275	0.35	0.35	1 556.5	735.2
South Huntingdon township, Westmoreland County .....	(U/R)	6 175	6 352	6 366	2 585	2 557	2 271	45.73	45.28	136.4	57.1
Urban part .....	(U)	267	(X)	(X)	107	(X)	(X)	0.34	0.34	790.8	316.9
Rural part .....	(R)	5 908	(X)	(X)	2 478	(X)	(X)	45.39	44.94	131.5	55.1
South Lebanon township, Lebanon County .....	(U/R)	8 383	7 491	7 431	3 030	2 465	2 261	21.84	21.77	385.1	139.2
Urban part .....	(U)	7 076	(X)	(X)	2 594	(X)	(X)	5.46	5.46	1 297.2	475.5
Rural part .....	(R)	1 307	(X)	(X)	436	(X)	(X)	16.38	16.31	80.1	26.7
South Londonderry township, Lebanon County .....	(U/R)	5 458	4 502	3 777	2 138	1 679	1 362	24.08	24.06	226.8	88.9
Urban part .....	(U)	2 543	(X)	(X)	968	(X)	(X)	2.51	2.51	1 011.1	384.9
Rural part .....	(R)	2 915	(X)	(X)	1 170	(X)	(X)	21.56	21.55	135.3	54.3
South Mahoning township, Indiana County .....	(R)	1 852	1 713	1 608	677	609	540	28.59	28.59	64.8	23.7
South Manheim township, Schuylkill County .....	(R)	2 191	1 558	1 015	966	716	452	20.95	20.58	106.4	46.9

**Table 6. Population and Housing Units: 1980 to 2000; and Area Measurements and Density: 2000—Con.**

[For information concerning historical counts, see "User Notes." A place or place part is designated as (U) if it has entirely urban land area, as (R) if it has entirely rural land area, or as (U/R) if it has both urban land area and rural land area. An entity shown as entirely urban (U) may have rural water area, which is not included in the total area shown. An entity with land area rounding to less than 0.01 in square miles (shown as "-") has a small amount of land area in square meters (less than 12,949 square meters). Density computed using land area. For information on nonsampling error and definitions, see text]

State Place and [in Selected States] County Subdivision	2000 urban (U) or rural (R) land area	Population			Housing units			2000 area measurements in square miles		2000 average per square mile	
		2000	1990	1980	2000	1990	1980	Total area	Land area	Population	Housing units
<b>The State—Con.</b>											
South Middleton township, Cumberland County .....	(U/R)	12 939	10 340	8 941	5 302	3 939	3 169	49.52	49.47	261.6	107.2
Urban part .....	(U)	8 345	(X)	(X)	3 516	(X)	(X)	8.16	8.15	1 023.5	431.2
Rural part .....	(R)	4 594	(X)	(X)	1 786	(X)	(X)	41.36	41.31	111.2	43.2
Southmont borough, Cambria County ..	(U)	2 262	2 415	2 683	1 021	1 072	1 027	1.05	1.05	2 151.1	970.9
South New Castle borough, Lawrence County .....	(U)	808	805	879	326	322	327	0.34	0.34	2 380.0	960.2
South Newton township, Cumberland County .....	(R)	1 290	1 153	972	480	427	345	11.10	11.10	116.3	43.3
South Park township, Allegheny County .....	(U)	14 340	14 292	13 535	5 616	5 368	4 752	9.17	9.17	1 563.6	612.4
South Park Township CDP, Allegheny County .....	(U)	14 340	14 292	(X)	5 616	5 368	(X)	9.17	9.17	1 563.6	612.4
South Philipsburg borough, Centre County .....	(U)	438	438	523	183	171	179	0.26	0.26	1 675.1	699.9
South Pottstown CDP, Chester County .....	(U/R)	2 135	1 966	2 120	1 046	932	937	1.62	1.55	1 373.0	672.7
Urban part .....	(U)	2 135	(X)	(X)	1 046	(X)	(X)	1.53	1.53	1 394.6	683.2
Rural part .....	(R)	-	(X)	(X)	-	(X)	(X)	0.09	0.02	-	-
South Pymatuning township, Mercer County .....	(U/R)	2 857	2 775	3 016	1 168	1 076	1 054	21.47	19.33	147.8	60.4
Urban part .....	(U)	368	(X)	(X)	153	(X)	(X)	0.24	0.24	1 547.8	643.5
Rural part .....	(R)	2 489	(X)	(X)	1 015	(X)	(X)	21.23	19.09	130.4	53.2
South Renovo borough, Clinton County .....	(R)	557	579	663	261	252	273	0.24	0.20	2 824.2	1 323.4
South Shenango township, Crawford County .....	(R)	2 047	1 560	1 479	1 709	1 562	1 464	30.02	26.59	77.0	64.3
South Strabane township, Washington County .....	(U/R)	7 987	7 676	7 389	3 444	3 157	2 879	23.11	23.10	345.7	149.1
Urban part .....	(U)	6 036	(X)	(X)	2 666	(X)	(X)	5.07	5.07	1 190.7	525.9
Rural part .....	(R)	1 951	(X)	(X)	778	(X)	(X)	18.04	18.03	108.2	43.1
South Union township, Fayette County .....	(U/R)	11 337	10 223	10 992	4 795	4 190	4 147	16.77	16.74	677.4	286.5
Urban part .....	(U)	10 428	(X)	(X)	4 390	(X)	(X)	8.19	8.19	1 273.8	536.3
Rural part .....	(R)	909	(X)	(X)	405	(X)	(X)	8.58	8.55	106.3	47.4
South Versailles township, Allegheny County .....	(U/R)	351	515	425	162	206	155	0.98	0.86	407.6	188.1
Urban part .....	(U)	320	(X)	(X)	148	(X)	(X)	0.57	0.57	561.3	259.6
Rural part .....	(R)	31	(X)	(X)	14	(X)	(X)	0.41	0.29	106.5	48.1
South Waverly borough, Bradford County .....	(U)	987	1 049	1 176	431	417	417	0.88	0.88	1 124.6	491.1
Southwest township, Warren County ..	(R)	561	625	609	332	311	281	33.99	33.99	16.5	9.8
Southwest Greensburg borough, Westmoreland County .....	(U)	2 398	2 456	2 898	1 187	1 180	1 229	0.40	0.40	6 001.9	2 970.9
Southwest Madison township, Perry County .....	(R)	856	745	658	395	371	316	27.56	27.55	31.1	14.3
South Whitehall township, Lehigh County .....	(U/R)	18 028	18 261	15 919	7 154	6 689	5 650	17.21	17.12	1 052.8	417.8
Urban part .....	(U)	16 953	(X)	(X)	6 697	(X)	(X)	8.99	8.97	1 889.9	746.6
Rural part .....	(R)	1 075	(X)	(X)	457	(X)	(X)	8.21	8.15	131.8	56.0
South Williamsport borough, Lycoming County .....	(U)	6 412	6 496	6 581	2 884	2 732	2 623	1.88	1.88	3 414.0	1 535.5
South Woodbury township, Bedford County .....	(R)	2 000	1 839	1 755	762	691	618	34.13	34.13	58.6	22.3
Sparta township, Crawford County .....	(R)	1 740	1 554	1 405	559	515	444	42.13	41.95	41.5	13.3
Spartansburg borough, Crawford County .....	(R)	333	403	403	140	145	157	0.69	0.67	499.1	209.8
Speers borough, Washington County ..	(U/R)	1 241	1 284	1 425	561	555	555	1.09	0.97	1 285.0	580.9
Urban part .....	(U)	1 241	(X)	(X)	561	(X)	(X)	0.82	0.82	1 513.4	684.1
Rural part .....	(R)	-	(X)	(X)	-	(X)	(X)	0.27	0.15	-	-
Spring township, Berks County .....	(U/R)	21 805	18 899	17 193	8 995	7 437	6 197	18.26	18.22	1 196.9	493.7
Urban part .....	(U)	19 512	(X)	(X)	8 154	(X)	(X)	6.98	6.98	2 794.0	1 167.6
Rural part .....	(R)	2 293	(X)	(X)	841	(X)	(X)	11.28	11.23	204.1	74.9
Spring township, Centre County .....	(U/R)	6 117	5 318	5 006	2 559	2 101	1 843	25.85	25.85	236.6	99.0
Urban part .....	(U)	2 991	(X)	(X)	1 298	(X)	(X)	1.35	1.35	2 212.8	960.3
Rural part .....	(R)	3 126	(X)	(X)	1 261	(X)	(X)	24.50	24.50	127.6	51.5
Spring township, Crawford County .....	(R)	1 571	1 561	1 500	657	623	562	45.62	45.60	34.4	14.4
Spring township, Perry County .....	(R)	2 021	1 665	1 537	815	657	583	28.83	28.83	70.1	28.3
Spring township, Snyder County .....	(R)	1 563	1 575	1 435	694	675	574	37.00	36.95	42.3	18.8
Springboro borough, Crawford County ..	(R)	491	471	557	208	190	202	0.85	0.85	577.5	244.6
Spring Brook township, Lackawanna County .....	(R)	2 367	2 097	2 144	985	855	791	34.69	34.09	69.4	28.9
Spring City borough, Chester County ..	(U)	3 305	3 433	3 389	1 508	1 474	1 424	0.76	0.76	4 321.9	1 972.0
Spring Creek township, Elk County .....	(R)	260	215	266	634	594	659	64.24	63.60	4.1	10.0
Spring Creek township, Warren County .....	(R)	872	843	755	569	422	522	48.83	48.74	17.9	11.7

**Table 6. Population and Housing Units: 1980 to 2000; and Area Measurements and Density: 2000—Con.**

[For information concerning historical counts, see "User Notes." A place or place part is designated as (U) if it has entirely urban land area, as (R) if it has entirely rural land area, or as (U/R) if it has both urban land area and rural land area. An entity shown as entirely urban (U) may have rural water area, which is not included in the total area shown. An entity with land area rounding to less than 0.01 in square miles (shown as "-") has a small amount of land area in square meters (less than 12,949 square meters). Density computed using land area. For information on nonsampling error and definitions, see text]

State Place and [in Selected States] County Subdivision	2000 urban (U) or rural (R) land area	Population			Housing units			2000 area measurements in square miles		2000 average per square mile	
		2000	1990	1980	2000	1990	1980	Total area	Land area	Population	Housing units
<b>The State—Con.</b>											
Springdale borough, Allegheny County .....	(U)	3 828	3 992	4 418	1 802	1 846	1 779	0.93	0.93	4 104.2	1 932.0
Springdale township, Allegheny County .....	(U/R)	1 802	1 777	1 918	838	740	730	2.39	2.24	804.9	374.3
Urban part .....	(U)	1 598	(X)	(X)	750	(X)	(X)	1.03	1.03	1 555.1	729.9
Rural part .....	(R)	204	(X)	(X)	88	(X)	(X)	1.36	1.21	168.4	72.6
Springettsbury township, York County .	(U/R)	23 883	21 564	19 687	9 483	8 581	7 053	16.74	16.74	1 426.5	566.4
Urban part .....	(U)	23 011	(X)	(X)	9 146	(X)	(X)	13.27	13.27	1 734.0	689.2
Rural part .....	(R)	872	(X)	(X)	337	(X)	(X)	3.47	3.47	251.2	97.1
Springetts Manor-Yorklyn CDP, York County .....	(U)	4 156	3 433	(X)	1 161	1 095	(X)	1.15	1.15	3 621.2	1 011.6
Springfield township, Bradford County .	(R)	1 167	1 118	1 121	557	516	472	41.98	41.85	27.9	13.3
Springfield township, Bucks County ...	(U/R)	4 963	5 177	4 817	1 972	1 938	1 635	30.78	30.78	161.2	64.1
Urban part .....	(U)	495	(X)	(X)	197	(X)	(X)	1.62	1.62	305.1	121.4
Rural part .....	(R)	4 468	(X)	(X)	1 775	(X)	(X)	29.16	29.16	153.2	60.9
Springfield township, Delaware County .....	(U)	23 677	24 160	25 326	8 800	8 604	8 367	6.37	6.36	3 723.0	1 383.7
Springfield CDP, Delaware County ....	(U)	23 677	24 160	25 326	8 800	8 604	8 367	6.37	6.36	3 723.0	1 383.7
Springfield township, Erie County .....	(R)	3 378	3 218	3 395	1 462	1 338	1 288	37.78	37.69	89.6	38.8
Springfield township, Fayette County ..	(R)	3 111	2 968	2 865	1 283	1 137	935	60.04	59.83	52.0	21.4
Springfield township, Huntingdon County .....	(R)	612	507	498	413	326	248	27.86	27.86	22.0	14.8
Springfield township, Mercer County ..	(R)	1 972	1 892	1 904	771	725	691	27.43	27.19	72.5	28.4
Springfield township, Montgomery County .....	(U)	19 533	19 599	20 344	7 631	7 189	6 817	6.80	6.79	2 875.4	1 123.3
Springfield township, York County .....	(U/R)	3 889	3 918	3 506	1 506	1 395	1 181	26.52	26.21	148.4	57.5
Urban part .....	(U)	541	(X)	(X)	194	(X)	(X)	0.73	0.73	736.5	264.1
Rural part .....	(R)	3 348	(X)	(X)	1 312	(X)	(X)	25.78	25.48	131.4	51.5
Spring Garden township, York County .	(U/R)	11 974	11 207	11 127	4 343	4 225	4 149	6.66	6.65	1 801.9	653.5
Urban part .....	(U)	11 475	(X)	(X)	4 219	(X)	(X)	4.92	4.90	2 340.6	860.6
Rural part .....	(R)	499	(X)	(X)	124	(X)	(X)	1.74	1.74	286.3	71.2
Spring Grove borough, York County ...	(U)	2 050	1 863	1 832	848	748	752	0.76	0.76	2 698.1	1 116.1
Spring Hill CDP, Cambria County .....	(U/R)	970	1 014	1 278	408	406	432	1.02	1.02	951.1	400.0
Urban part .....	(U)	934	(X)	(X)	392	(X)	(X)	0.92	0.92	1 009.8	423.8
Rural part .....	(R)	36	(X)	(X)	16	(X)	(X)	0.09	0.09	379.1	168.5
Springhill township, Fayette County ...	(R)	2 974	2 800	2 906	1 270	1 112	980	34.06	33.49	88.8	37.9
Springhill township, Greene County ...	(R)	476	506	504	224	215	183	22.10	22.10	21.5	10.1
Spring House CDP, Montgomery County .....	(U)	3 290	2 782	(X)	1 396	1 026	(X)	2.58	2.58	1 275.1	541.0
Spring Mills CDP, Centre County .....	(R)	289	(X)	(X)	110	(X)	(X)	0.46	0.46	622.2	236.8
Spring Mount CDP, Montgomery County .....	(U)	2 205	1 365	(X)	830	534	(X)	0.65	0.65	3 395.2	1 278.0
Spring Ridge CDP, Berks County .....	(U/R)	786	(X)	(X)	397	(X)	(X)	0.89	0.89	882.1	445.5
Urban part .....	(U)	786	(X)	(X)	397	(X)	(X)	0.65	0.65	1 208.1	610.2
Rural part .....	(R)	-	(X)	(X)	-	(X)	(X)	0.24	0.24	-	-
Springville township, Susquehanna County .....	(R)	1 555	1 424	1 157	694	628	492	30.67	30.44	51.1	22.8
Spruce Creek township, Huntingdon County .....	(R)	263	281	366	146	145	149	8.25	8.20	32.1	17.8
Spruce Hill township, Juniata County ..	(R)	724	694	618	335	254	240	21.66	21.66	33.4	15.5
Spry CDP, York County .....	(U)	4 903	4 271	(X)	2 204	1 905	(X)	2.58	2.58	1 902.7	855.3
Standing Stone township, Bradford County .....	(R)	596	436	419	268	228	197	16.28	15.83	37.6	16.9
Starrucca borough, Wayne County ....	(R)	216	200	216	124	142	110	8.75	8.72	24.8	14.2
State College borough, Centre County .	(U)	38 420	38 981	36 130	12 488	11 623	10 135	4.54	4.54	8 459.3	2 749.6
Steelton borough, Dauphin County ....	(U)	5 858	5 152	6 484	2 533	2 302	2 639	1.82	1.82	3 215.6	1 390.4
Sterling township, Wayne County .....	(R)	1 251	968	730	639	553	417	27.30	27.18	46.0	23.5
Steuben township, Crawford County ...	(R)	908	820	819	413	369	318	24.56	24.54	37.0	16.8
Stevens township, Bradford County ...	(R)	414	401	412	225	256	158	15.51	15.43	26.8	14.6
Stewardson township, Potter County ..	(R)	74	66	121	334	295	353	74.33	74.33	1.0	4.5
Stewart township, Fayette County .....	(R)	743	734	787	338	331	331	51.11	50.64	14.7	6.7
Stewartstown borough, York County ..	(U)	1 752	1 308	1 072	718	546	442	0.84	0.84	2 091.9	857.3
Stillwater borough, Columbia County ..	(R)	194	223	201	96	87	80	3.07	3.07	63.1	31.2
Stockdale borough, Washington County .....	(U)	555	630	641	267	286	276	0.27	0.27	2 091.2	1 006.0
Stockertown borough, Northampton County .....	(U)	687	641	661	293	254	253	1.01	1.00	689.5	294.1
Stoneboro borough, Mercer County ...	(R)	1 104	1 091	1 177	517	528	489	2.90	2.79	395.4	185.1
Stonybrook-Wilshire CDP, York County .....	(U)	5 414	4 887	(X)	2 155	1 840	(X)	3.36	3.36	1 611.1	641.3



**Table 6. Population and Housing Units: 1980 to 2000; and Area Measurements and Density: 2000—Con.**

[For information concerning historical counts, see "User Notes." A place or place part is designated as (U) if it has entirely urban land area, as (R) if it has entirely rural land area, or as (U/R) if it has both urban land area and rural land area. An entity shown as entirely urban (U) may have rural water area, which is not included in the total area shown. An entity with land area rounding to less than 0.01 in square miles (shown as "–") has a small amount of land area in square meters (less than 12,949 square meters). Density computed using land area. For information on nonsampling error and definitions, see text]

State Place and [in Selected States] County Subdivision	2000 urban (U) or rural (R) land area	Population			Housing units			2000 area measurements in square miles		2000 average per square mile	
		2000	1990	1980	2000	1990	1980	Total area	Land area	Population	Housing units
<b>The State—Con.</b>											
Stonycreek township, Cambria County .	(U/R)	3 204	3 654	4 430	1 599	1 629	1 646	3.43	3.38	947.6	472.9
Urban part .....	(U)	3 198	(X)	(X)	1 596	(X)	(X)	2.76	2.76	1 158.5	578.2
Rural part .....	(R)	6	(X)	(X)	3	(X)	(X)	0.67	0.62	9.7	4.8
Stonycreek township, Somerset County .....	(R)	2 221	2 083	1 997	1 033	892	856	61.44	61.17	36.3	16.9
Stormstown CDP, Centre County .....	(R)	1 602	(X)	(X)	528	(X)	(X)	3.52	3.52	455.2	150.0
Stowe township, Allegheny County .....	(U/R)	6 706	7 681	9 202	3 556	3 674	3 761	2.34	1.98	3 391.4	1 798.3
Urban part .....	(U)	6 706	(X)	(X)	3 556	(X)	(X)	1.91	1.91	3 502.0	1 857.0
Rural part .....	(R)	–	(X)	(X)	–	(X)	(X)	0.42	0.06	–	–
Stowe CDP, Montgomery County .....	(U)	3 585	3 598	3 860	1 507	1 406	1 411	1.46	1.46	2 456.6	1 032.7
Stowe Township CDP, Allegheny County .....	(U/R)	6 706	7 681	9 202	3 556	3 674	3 761	2.34	1.98	3 391.4	1 798.3
Urban part .....	(U)	6 706	(X)	(X)	3 556	(X)	(X)	1.91	1.91	3 502.0	1 857.0
Rural part .....	(R)	–	(X)	(X)	–	(X)	(X)	0.42	0.06	–	–
Stoystown borough, Somerset County .	(R)	428	389	432	201	174	181	0.19	0.19	2 267.5	1 064.9
Straban township, Adams County .....	(U/R)	4 539	4 565	4 240	1 816	1 727	1 446	34.44	34.40	131.9	52.8
Urban part .....	(U)	1 439	(X)	(X)	538	(X)	(X)	1.89	1.86	771.7	288.5
Rural part .....	(R)	3 100	(X)	(X)	1 278	(X)	(X)	32.55	32.54	95.3	39.3
Strasburg borough, Lancaster County .	(U)	2 800	2 568	1 999	1 135	1 032	786	1.03	1.03	2 714.1	1 100.2
Strasburg township, Lancaster County .	(U/R)	4 021	3 688	3 188	1 295	1 192	967	20.04	20.00	201.1	64.8
Urban part .....	(U)	1 215	(X)	(X)	428	(X)	(X)	2.65	2.65	459.2	161.8
Rural part .....	(R)	2 806	(X)	(X)	867	(X)	(X)	17.39	17.35	161.7	50.0
Strattanville borough, Clarion County ..	(U/R)	542	490	555	254	233	222	0.53	0.53	1 013.6	475.0
Urban part .....	(U)	476	(X)	(X)	222	(X)	(X)	0.28	0.28	1 694.4	790.2
Rural part .....	(R)	66	(X)	(X)	32	(X)	(X)	0.25	0.25	260.0	126.1
Strausstown borough, Berks County ..	(R)	339	353	377	146	155	148	0.18	0.18	1 919.6	826.7
Stroud township, Monroe County .....	(U/R)	13 978	10 600	9 150	5 935	4 894	3 655	31.45	31.19	448.2	190.3
Urban part .....	(U)	11 792	(X)	(X)	4 948	(X)	(X)	16.17	16.09	732.7	307.4
Rural part .....	(R)	2 186	(X)	(X)	987	(X)	(X)	15.28	15.09	144.8	65.4
Stroudsburg borough, Monroe County .	(U)	5 756	5 312	5 148	2 630	2 550	2 490	1.80	1.77	3 245.1	1 482.7
Sturgeon-Noblestown CDP, Allegheny County .....	(U/R)	1 764	1 350	1 312	715	533	493	2.87	2.87	615.5	249.5
Urban part .....	(U)	985	(X)	(X)	427	(X)	(X)	1.12	1.12	883.4	383.0
Rural part .....	(R)	779	(X)	(X)	288	(X)	(X)	1.75	1.75	444.9	164.5
Sugarcreek township, Armstrong County .....	(R)	1 557	1 496	1 511	570	544	527	27.05	27.05	57.6	21.1
Sugarcreek borough, Venango County .....	(U/R)	5 331	5 532	5 954	2 245	2 230	2 215	37.87	37.36	142.7	60.1
Urban part .....	(U)	2 591	(X)	(X)	1 156	(X)	(X)	1.13	1.13	2 298.2	1 025.4
Rural part .....	(R)	2 740	(X)	(X)	1 089	(X)	(X)	36.74	36.23	75.6	30.1
Sugar Grove township, Mercer County .....	(R)	909	987	1 153	377	398	419	12.30	12.29	74.0	30.7
Sugar Grove borough, Warren County .	(R)	613	604	630	250	247	242	1.11	1.11	550.2	224.4
Sugar Grove township, Warren County .....	(R)	1 870	1 745	1 594	705	664	551	35.54	35.51	52.7	19.9
Sugarloaf township, Columbia County .	(R)	885	730	614	779	614	497	25.87	25.85	34.2	30.1
Sugarloaf township, Luzerne County ..	(U/R)	3 652	3 531	3 202	1 302	1 186	1 061	21.93	21.91	166.6	59.4
Urban part .....	(U)	1 145	(X)	(X)	298	(X)	(X)	1.88	1.88	609.5	158.6
Rural part .....	(R)	2 507	(X)	(X)	1 004	(X)	(X)	20.06	20.04	125.1	50.1
Sugar Notch borough, Luzerne County .....	(U)	1 023	1 044	1 191	459	455	465	1.02	1.02	1 002.8	449.9
Sullivan township, Tioga County .....	(R)	1 322	1 140	1 086	587	489	439	42.33	42.22	31.3	13.9
Summerhill borough, Cambria County .	(R)	521	614	725	227	251	252	0.32	0.32	1 647.5	717.8
Summerhill township, Cambria County .	(U/R)	2 724	2 847	2 762	1 097	1 086	970	29.54	28.87	94.3	38.0
Urban part .....	(U)	16	(X)	(X)	5	(X)	(X)	0.14	0.14	115.9	36.2
Rural part .....	(R)	2 708	(X)	(X)	1 092	(X)	(X)	29.41	28.73	94.2	38.0
Summerhill township, Crawford County .....	(R)	1 350	1 264	1 196	518	458	405	25.46	25.44	53.1	20.4
Summerville borough, Jefferson County .....	(R)	525	675	830	241	290	318	0.62	0.62	843.6	387.2
Summit township, Butler County .....	(U/R)	4 728	4 284	4 628	1 755	1 557	1 509	22.34	22.29	212.1	78.7
Urban part .....	(U)	1 343	(X)	(X)	422	(X)	(X)	2.44	2.44	550.3	172.9
Rural part .....	(R)	3 385	(X)	(X)	1 333	(X)	(X)	19.90	19.85	170.5	67.1
Summit township, Crawford County ...	(U/R)	2 172	1 890	1 992	1 333	1 231	1 179	25.96	25.76	84.3	51.8
Urban part .....	(U)	754	(X)	(X)	582	(X)	(X)	1.56	1.38	545.0	420.7
Rural part .....	(R)	1 418	(X)	(X)	751	(X)	(X)	24.40	24.37	58.2	30.8
Summit township, Erie County .....	(U/R)	5 529	5 284	5 381	2 212	1 977	1 838	23.88	23.88	231.6	92.6
Urban part .....	(U)	2 672	(X)	(X)	1 125	(X)	(X)	3.38	3.38	789.7	332.5
Rural part .....	(R)	2 857	(X)	(X)	1 087	(X)	(X)	20.50	20.49	139.4	53.0
Summit township, Potter County .....	(R)	112	115	134	203	191	179	49.40	49.40	2.3	4.1
Summit township, Somerset County ...	(U/R)	2 368	2 495	2 535	930	942	908	45.11	45.06	52.6	20.6
Urban part .....	(U)	423	(X)	(X)	181	(X)	(X)	0.75	0.75	562.6	240.7
Rural part .....	(R)	1 945	(X)	(X)	749	(X)	(X)	44.36	44.31	43.9	16.9
Summit Hill borough, Carbon County ..	(U/R)	2 974	3 332	3 418	1 451	1 431	1 358	9.41	8.91	333.7	162.8
Urban part .....	(U)	2 329	(X)	(X)	1 125	(X)	(X)	0.26	0.26	8 989.8	4 342.4
Rural part .....	(R)	645	(X)	(X)	326	(X)	(X)	9.15	8.65	74.5	37.7

**Table 6. Population and Housing Units: 1980 to 2000; and Area Measurements and Density: 2000—Con.**

[For information concerning historical counts, see "User Notes." A place or place part is designated as (U) if it has entirely urban land area, as (R) if it has entirely rural land area, or as (U/R) if it has both urban land area and rural land area. An entity shown as entirely urban (U) may have rural water area, which is not included in the total area shown. An entity with land area rounding to less than 0.01 in square miles (shown as "-") has a small amount of land area in square meters (less than 12,949 square meters). Density computed using land area. For information on nonsampling error and definitions, see text]

State Place and [in Selected States] County Subdivision	2000 urban (U) or rural (R) land area	Population			Housing units			2000 area measurements in square miles		2000 average per square mile	
		2000	1990	1980	2000	1990	1980	Total area	Land area	Population	Housing units
<b>The State—Con.</b>											
Summit Station CDP, Schuylkill County .....	(R)	208	(X)	(X)	92	(X)	(X)	1.08	1.08	191.9	84.9
Sunbury city, Northumberland County .	(U)	10 610	11 591	12 292	5 072	5 116	5 419	2.15	2.12	4 997.1	2 388.8
Susquehanna township, Cambria County .....	(U/R)	2 198	2 299	2 672	898	915	938	27.68	27.68	79.4	32.4
Urban part .....	(U)	339	(X)	(X)	159	(X)	(X)	1.47	1.47	230.3	108.0
Rural part .....	(R)	1 859	(X)	(X)	739	(X)	(X)	26.21	26.21	70.9	28.2
Susquehanna township, Dauphin County .....	(U/R)	21 895	18 636	18 034	9 593	8 090	7 363	15.19	13.41	1 632.9	715.4
Urban part .....	(U)	21 837	(X)	(X)	9 571	(X)	(X)	12.66	12.66	1 724.6	755.9
Rural part .....	(R)	58	(X)	(X)	22	(X)	(X)	2.53	0.75	77.7	29.5
Susquehanna township, Juniata County .....	(R)	1 261	1 022	823	444	380	299	16.49	16.49	76.5	26.9
Susquehanna township, Lycoming County .....	(R)	993	1 046	1 099	431	448	386	7.80	7.12	139.5	60.5
Susquehanna Depot borough, Susquehanna County .....	(U)	1 690	1 760	1 994	727	765	787	0.73	0.73	2 308.4	993.0
Susquehanna Trails CDP, York County .....	(R)	2 134	1 419	(X)	851	745	(X)	3.18	3.18	671.3	267.7
Sutersville borough, Westmoreland County .....	(U/R)	636	755	863	277	318	318	0.32	0.29	2 184.0	951.2
Urban part .....	(U)	634	(X)	(X)	276	(X)	(X)	0.29	0.29	2 214.0	963.8
Rural part .....	(R)	2	(X)	(X)	1	(X)	(X)	0.03	-	412.6	206.3
Swarthmore borough, Delaware County .....	(U)	6 170	6 157	5 950	2 064	2 115	2 021	1.38	1.38	4 460.4	1 492.1
Swatara township, Dauphin County ...	(U/R)	22 611	19 661	18 796	9 068	7 900	6 975	15.75	13.23	1 708.4	685.2
Urban part .....	(U)	22 611	(X)	(X)	9 068	(X)	(X)	12.88	12.88	1 756.0	704.2
Rural part .....	(R)	-	(X)	(X)	-	(X)	(X)	2.87	0.36	-	-
Swatara township, Lebanon County ...	(U/R)	3 941	3 318	3 443	1 487	1 231	1 170	21.18	21.17	186.1	70.2
Urban part .....	(U)	1 508	(X)	(X)	542	(X)	(X)	1.14	1.14	1 322.9	475.5
Rural part .....	(R)	2 433	(X)	(X)	945	(X)	(X)	20.04	20.03	121.5	47.2
Sweden township, Potter County .....	(R)	775	581	599	575	448	419	33.74	33.72	23.0	17.1
Swissvale borough, Allegheny County .	(U)	9 653	10 637	11 345	5 097	5 284	4 839	1.20	1.20	8 052.0	4 251.6
Swoyersville borough, Luzerne County .....	(U)	5 157	5 630	5 795	2 356	2 334	2 135	2.16	2.16	2 386.4	1 090.3
Sykesville borough, Jefferson County ..	(R)	1 246	1 387	1 537	604	605	598	1.59	1.59	784.7	380.4
Sylvania borough, Bradford County ...	(R)	200	203	236	85	84	94	0.62	0.62	322.5	137.1
Sylvania township, Potter County .....	(R)	61	80	89	289	294	257	29.86	29.86	2.0	9.7
Tamaqua borough, Schuylkill County ..	(U/R)	7 174	7 943	8 843	3 602	3 594	3 683	9.96	9.83	729.9	366.5
Urban part .....	(U)	6 733	(X)	(X)	3 395	(X)	(X)	1.16	1.16	5 787.2	2 918.1
Rural part .....	(R)	441	(X)	(X)	207	(X)	(X)	8.80	8.67	50.9	23.9
Tarentum borough, Allegheny County .	(U)	4 993	5 674	6 419	2 556	2 649	2 787	1.24	1.24	4 011.0	2 053.3
Tatamy borough, Northampton County .....	(U)	930	873	910	356	330	326	0.52	0.52	1 789.1	684.9
Taylor township, Blair County .....	(U/R)	2 239	2 327	2 108	909	864	707	23.12	23.12	96.8	39.3
Urban part .....	(U)	116	(X)	(X)	45	(X)	(X)	0.21	0.21	550.0	213.4
Rural part .....	(R)	2 123	(X)	(X)	864	(X)	(X)	22.91	22.91	92.7	37.7
Taylor township, Centre County .....	(R)	741	714	657	333	277	262	30.42	30.42	24.4	10.9
Taylor township, Fulton County .....	(R)	1 237	1 172	1 148	568	533	454	32.65	32.65	37.9	17.4
Taylor borough, Lackawanna County ..	(U/R)	6 475	6 941	7 246	2 872	2 828	2 819	5.22	5.22	1 240.0	550.0
Urban part .....	(U)	6 108	(X)	(X)	2 720	(X)	(X)	3.02	3.02	2 024.0	901.3
Rural part .....	(R)	367	(X)	(X)	152	(X)	(X)	2.20	2.20	166.5	69.0
Taylor township, Lawrence County ....	(U/R)	1 198	1 326	1 519	506	490	517	5.35	5.10	234.9	99.2
Urban part .....	(U)	886	(X)	(X)	388	(X)	(X)	0.83	0.83	1 072.8	469.8
Rural part .....	(R)	312	(X)	(X)	118	(X)	(X)	4.52	4.27	73.0	27.6
Telford borough .....	(U)	4 690	4 238	3 507	1 977	1 768	1 338	1.01	1.01	4 618.2	1 950.9
Bucks County .....	(U)	2 211	1 673	987	1 015	761	431	0.53	0.53	4 171.0	1 914.8
Montgomery County .....	(U)	2 469	2 565	2 520	962	1 007	907	0.48	0.48	5 108.6	1 990.5
Tell township, Huntingdon County .....	(R)	648	551	604	343	294	263	42.55	42.55	15.2	8.1
Terre Hill borough, Lancaster County ..	(U/R)	1 237	1 282	1 217	454	446	423	0.46	0.46	2 710.3	994.7
Urban part .....	(U)	1 237	(X)	(X)	454	(X)	(X)	0.46	0.46	2 712.9	995.7
Rural part .....	(R)	-	(X)	(X)	-	(X)	(X)	-	-	-	-
Terry township, Bradford County .....	(R)	942	871	823	534	476	458	33.42	32.72	28.8	16.3
Texas township, Wayne County .....	(U/R)	2 501	2 613	2 250	1 062	1 061	875	14.51	14.41	173.5	73.7
Urban part .....	(U)	1 073	(X)	(X)	418	(X)	(X)	1.40	1.40	766.6	298.6
Rural part .....	(R)	1 428	(X)	(X)	644	(X)	(X)	13.11	13.01	109.7	49.5
Thompson township, Fulton County ...	(R)	998	1 048	913	441	440	362	37.95	37.94	26.3	11.6
Thompson borough, Susquehanna County .....	(R)	299	291	303	148	152	142	0.44	0.44	674.2	333.7
Thompson township, Susquehanna County .....	(R)	440	374	344	335	304	250	22.02	21.73	20.3	15.4
Thompsontown borough, Juniata County .....	(R)	711	582	593	371	302	237	0.32	0.32	2 193.1	1 144.4

**Table 6. Population and Housing Units: 1980 to 2000; and Area Measurements and Density: 2000—Con.**

[For information concerning historical counts, see "User Notes." A place or place part is designated as (U) if it has entirely urban land area, as (R) if it has entirely rural land area, or as (U/R) if it has both urban land area and rural land area. An entity shown as entirely urban (U) may have rural water area, which is not included in the total area shown. An entity with land area rounding to less than 0.01 in square miles (shown as "-") has a small amount of land area in square meters (less than 12,949 square meters). Density computed using land area. For information on nonsampling error and definitions, see text]

State Place and [in Selected States] County Subdivision	2000 urban (U) or rural (R) land area	Population			Housing units			2000 area measurements in square miles		2000 average per square mile	
		2000	1990	1980	2000	1990	1980	Total area	Land area	Population	Housing units
<b>The State—Con.</b>											
Thompsonville CDP, Washington County .....	(U)	3 592	3 560	(X)	1 254	1 235	(X)	2.05	2.05	1 753.8	612.3
Thornburg borough, Allegheny County .	(U)	468	461	526	182	177	164	0.44	0.44	1 060.8	412.5
Thornbury township, Chester County ..	(U/R)	2 678	1 131	1 323	1 095	388	335	3.91	3.91	684.8	280.0
Urban part .....	(U)	2 229	(X)	(X)	940	(X)	(X)	1.97	1.97	1 131.6	477.2
Rural part .....	(R)	449	(X)	(X)	155	(X)	(X)	1.94	1.94	231.3	79.9
Thornbury township, Delaware County .	(U/R)	7 093	4 728	3 653	1 387	1 021	812	9.26	9.22	769.1	150.4
Urban part .....	(U)	5 745	(X)	(X)	869	(X)	(X)	4.78	4.77	1 203.7	182.1
Rural part .....	(R)	1 348	(X)	(X)	518	(X)	(X)	4.48	4.45	302.9	116.4
Thomdale CDP, Chester County .....	(U)	3 561	3 518	(X)	1 418	1 321	(X)	1.83	1.82	1 953.2	777.8
Thornhurst township, Lackawanna County .....	(R)	798	486	326	561	442	263	23.23	23.00	34.7	24.4
Three Springs borough, Huntingdon County .....	(R)	445	422	501	217	194	193	1.24	1.24	357.7	174.4
Throop borough, Lackawanna County .	(U/R)	4 010	4 070	4 166	1 813	1 688	1 584	5.04	5.04	796.3	360.0
Urban part .....	(U)	3 929	(X)	(X)	1 774	(X)	(X)	1.26	1.26	3 114.2	1 406.1
Rural part .....	(R)	81	(X)	(X)	39	(X)	(X)	3.77	3.77	21.5	10.3
Tidioute borough, Warren County .....	(R)	792	791	844	366	373	330	1.40	1.12	707.2	326.8
Tilden township, Berks County .....	(U/R)	3 553	2 622	2 247	1 357	887	739	19.00	18.93	187.7	71.7
Urban part .....	(U)	1 472	(X)	(X)	609	(X)	(X)	0.98	0.98	1 501.4	621.2
Rural part .....	(R)	2 081	(X)	(X)	748	(X)	(X)	18.02	17.95	115.9	41.7
Timber Hills CDP, Lebanon County ...	(R)	329	(X)	(X)	166	(X)	(X)	0.76	0.76	433.9	218.9
Timblin borough, Jefferson County ....	(R)	151	165	197	72	73	85	0.91	0.91	166.4	79.4
Tinicum township, Bucks County .....	(R)	4 206	4 167	3 533	1 834	1 709	1 371	31.18	30.20	139.3	60.7
Tinicum township, Delaware County ...	(U/R)	4 353	4 440	4 291	1 876	1 796	1 643	8.71	5.74	758.5	326.9
Urban part .....	(U)	4 353	(X)	(X)	1 876	(X)	(X)	5.66	5.60	777.8	335.2
Rural part .....	(R)	-	(X)	(X)	-	(X)	(X)	3.04	0.14	-	-
Tinicum Township CDP, Delaware County .....	(U/R)	4 353	4 440	4 291	1 876	1 796	1 643	8.71	5.74	758.5	326.9
Urban part .....	(U)	4 353	(X)	(X)	1 876	(X)	(X)	5.66	5.60	777.8	335.2
Rural part .....	(R)	-	(X)	(X)	-	(X)	(X)	3.04	0.14	-	-
Tioga borough, Tioga County .....	(R)	622	638	613	261	298	265	0.52	0.43	1 440.0	604.2
Tioga township, Tioga County .....	(R)	995	1 019	1 066	472	445	418	40.45	38.67	25.7	12.2
Tionesta borough, Forest County .....	(R)	615	634	659	337	351	322	1.34	1.34	457.5	250.7
Tionesta township, Forest County .....	(R)	610	582	616	898	920	905	46.36	44.90	13.6	20.0
Tipton CDP, Blair County .....	(U/R)	1 225	1 194	1 348	478	466	507	1.85	1.85	663.9	259.1
Urban part .....	(U)	1 018	(X)	(X)	403	(X)	(X)	0.68	0.68	1 494.1	591.5
Rural part .....	(R)	207	(X)	(X)	75	(X)	(X)	1.16	1.16	177.9	64.4
Titusville city, Crawford County .....	(U)	6 146	6 434	6 884	2 742	2 746	2 691	2.91	2.91	2 115.2	943.7
Toboyne township, Perry County .....	(R)	494	455	402	541	554	617	56.27	56.27	8.8	9.6
Toby township, Clarion County .....	(R)	1 166	1 153	1 314	501	471	499	29.12	28.91	40.3	17.3
Tobyhanna township, Monroe County .	(U/R)	6 152	4 318	3 302	6 199	5 671	3 980	52.82	50.42	122.0	122.9
Urban part .....	(U)	1 536	(X)	(X)	876	(X)	(X)	2.16	2.13	720.9	411.1
Rural part .....	(R)	4 616	(X)	(X)	5 323	(X)	(X)	50.65	48.29	95.6	110.2
Todd township, Huntingdon County ...	(R)	1 004	889	870	572	477	332	44.80	44.79	22.4	12.8
Todd township, Fulton County .....	(R)	1 488	1 434	1 281	735	644	503	28.97	28.91	51.5	25.4
Topton borough, Berks County .....	(U/R)	1 948	1 987	1 818	842	779	693	0.68	0.68	2 844.0	1 229.3
Urban part .....	(U)	1 903	(X)	(X)	822	(X)	(X)	0.50	0.50	3 838.9	1 658.2
Rural part .....	(R)	45	(X)	(X)	20	(X)	(X)	0.19	0.19	237.8	105.7
Toughkenamon CDP, Chester County .	(U/R)	1 375	1 273	1 111	384	366	344	2.09	2.08	660.3	184.4
Urban part .....	(U)	1 196	(X)	(X)	334	(X)	(X)	1.34	1.33	900.4	251.5
Rural part .....	(R)	179	(X)	(X)	50	(X)	(X)	0.75	0.75	237.4	66.3
Towamencin township, Montgomery County .....	(U)	17 597	14 167	11 112	7 035	5 389	3 966	9.69	9.69	1 815.6	725.9
Towamensing township, Carbon County .....	(R)	3 475	3 111	1 920	1 458	1 272	732	28.76	27.02	128.6	54.0
Towanda borough, Bradford County ...	(U)	3 024	3 242	3 526	1 459	1 464	1 456	1.13	1.13	2 674.2	1 290.2
Towanda township, Bradford County ..	(U/R)	1 131	1 133	1 269	467	464	448	15.38	15.19	74.5	30.7
Urban part .....	(U)	400	(X)	(X)	173	(X)	(X)	0.51	0.51	779.1	337.0
Rural part .....	(R)	731	(X)	(X)	294	(X)	(X)	14.87	14.68	49.8	20.0
Tower City borough, Schuylkill County .	(U)	1 396	1 518	1 667	684	676	687	0.31	0.31	4 546.8	2 227.8
Townville borough, Crawford County ..	(R)	306	358	364	125	141	142	0.57	0.57	535.3	218.7
Trafford borough .....	(U)	3 236	3 345	3 662	1 631	1 546	1 480	1.43	1.43	2 258.6	1 138.4
Allegheny County .....	(U)	31	90	110	10	30	33	0.18	0.18	172.4	55.6
Westmoreland County .....	(U)	3 205	3 255	3 552	1 621	1 516	1 447	1.25	1.25	2 558.1	1 293.8
Trainer borough, Delaware County ....	(U)	1 901	2 271	2 056	797	912	772	1.06	1.06	1 801.3	755.2
Trappe borough, Montgomery County .	(U)	3 210	2 115	1 800	1 351	865	669	2.07	2.07	1 547.1	651.1
Treasure Lake CDP, Clearfield County .....	(U/R)	4 507	2 185	(X)	2 178	1 254	(X)	11.52	10.72	420.5	203.2
Urban part .....	(U)	3 667	(X)	(X)	1 709	(X)	(X)	3.35	2.88	1 271.9	592.8
Rural part .....	(R)	840	(X)	(X)	469	(X)	(X)	8.17	7.84	107.2	59.9

**Table 6. Population and Housing Units: 1980 to 2000; and Area Measurements and Density: 2000—Con.**

[For information concerning historical counts, see "User Notes." A place or place part is designated as (U) if it has entirely urban land area, as (R) if it has entirely rural land area, or as (U/R) if it has both urban land area and rural land area. An entity shown as entirely urban (U) may have rural water area, which is not included in the total area shown. An entity with land area rounding to less than 0.01 in square miles (shown as "—") has a small amount of land area in square meters (less than 12,949 square meters). Density computed using land area. For information on nonsampling error and definitions, see text]

State Place and [in Selected States] County Subdivision	2000 urban (U) or rural (R) land area	Population			Housing units			2000 area measurements in square miles		2000 average per square mile	
		2000	1990	1980	2000	1990	1980	Total area	Land area	Population	Housing units
<b>The State—Con.</b>											
Tredyffrin township, Chester County . . .	(U/R)	29 062	28 028	23 019	12 551	11 924	8 845	19.86	19.84	1 464.9	632.6
Urban part . . . . .	(U)	28 504	(X)	(X)	12 348	(X)	(X)	16.84	16.82	1 695.1	734.3
Rural part . . . . .	(R)	558	(X)	(X)	203	(X)	(X)	3.02	3.02	184.5	67.1
Tremont borough, Schuylkill County . . .	(R)	1 784	1 814	1 796	749	700	703	0.77	0.77	2 305.5	968.0
Tremont township, Schuylkill County . .	(R)	250	297	289	100	120	104	23.32	23.32	10.7	4.3
Trescow CDP, Carbon County . . . . .	(U/R)	964	1 033	1 128	415	419	425	1.82	1.82	530.3	228.3
Urban part . . . . .	(U)	803	(X)	(X)	342	(X)	(X)	0.59	0.59	1 356.6	577.8
Rural part . . . . .	(R)	161	(X)	(X)	73	(X)	(X)	1.23	1.23	131.3	59.5
Trevorton CDP, Northumberland County . . . . .	(R)	2 010	2 058	2 192	931	897	902	4.28	4.28	470.2	217.8
Triumph township, Warren County . . . .	(R)	286	314	309	415	384	379	28.72	28.52	10.0	14.5
Trooper CDP, Montgomery County . . . .	(U)	6 061	5 137	7 370	2 107	1 777	2 495	2.38	2.38	2 546.9	885.4
Troutville borough, Clearfield County . .	(R)	224	226	204	86	78	73	0.78	0.78	286.1	109.8
Troxelville CDP, Snyder County . . . . .	(R)	192	(X)	(X)	80	(X)	(X)	0.92	0.92	209.1	87.1
Troy borough, Bradford County . . . . .	(R)	1 508	1 262	1 381	617	583	561	0.78	0.78	1 923.2	786.9
Troy township, Bradford County . . . . .	(R)	1 645	1 797	1 666	702	672	594	36.57	36.54	45.0	19.2
Troy township, Crawford County . . . . .	(R)	1 339	1 235	1 276	559	496	442	31.65	31.60	42.4	17.7
Trumbauersville borough, Bucks County . . . . .	(U)	1 059	894	781	382	292	261	0.43	0.43	2 475.2	892.8
Tullytown borough, Bucks County . . . .	(U)	2 031	2 289	2 277	819	858	791	1.59	1.58	1 289.2	519.9
Tulpehocken township, Berks County . .	(R)	3 290	2 843	2 569	1 052	875	787	23.30	23.30	141.2	45.1
Tunkhannock township, Monroe County . . . . .	(U/R)	4 983	2 060	980	2 967	2 196	1 071	38.94	38.63	129.0	76.8
Urban part . . . . .	(U)	2 483	(X)	(X)	1 319	(X)	(X)	3.55	3.54	701.1	372.5
Rural part . . . . .	(R)	2 500	(X)	(X)	1 648	(X)	(X)	35.40	35.09	71.2	47.0
Tunkhannock borough, Wyoming County . . . . .	(U)	1 911	2 251	2 144	888	916	905	0.88	0.88	2 168.2	1 007.5
Tunkhannock township, Wyoming County . . . . .	(U/R)	4 298	4 371	4 399	1 822	1 818	1 534	31.99	31.11	138.2	58.6
Urban part . . . . .	(U)	995	(X)	(X)	415	(X)	(X)	2.00	1.99	499.4	208.3
Rural part . . . . .	(R)	3 303	(X)	(X)	1 407	(X)	(X)	29.99	29.12	113.4	48.3
Tunnelhill borough . . . . .	(U/R)	409	365	513	188	158	200	0.48	0.48	844.4	388.1
Urban part . . . . .	(U)	382	(X)	(X)	179	(X)	(X)	0.28	0.28	1 385.4	649.2
Rural part . . . . .	(R)	27	(X)	(X)	9	(X)	(X)	0.21	0.21	129.4	43.1
Blair County . . . . .	(U/R)	118	106	154	44	46	58	0.26	0.26	446.7	166.6
Urban part . . . . .	(U)	91	(X)	(X)	35	(X)	(X)	0.06	0.06	1 638.9	630.3
Rural part . . . . .	(R)	27	(X)	(X)	9	(X)	(X)	0.21	0.21	129.4	43.1
Cambria County . . . . .	(U)	291	259	359	144	112	142	0.22	0.22	1 321.5	654.0
Turbett township, Juniata County . . . .	(R)	819	779	793	403	297	329	16.55	16.42	49.9	24.5
Turbot township, Northumberland County . . . . .	(U/R)	1 677	1 846	1 540	692	687	568	14.07	13.85	121.1	50.0
Urban part . . . . .	(U)	697	(X)	(X)	306	(X)	(X)	0.50	0.50	1 406.4	617.4
Rural part . . . . .	(R)	980	(X)	(X)	386	(X)	(X)	13.57	13.35	73.4	28.9
Turbotville borough, Northumberland County . . . . .	(R)	691	675	675	302	287	264	0.45	0.45	1 546.9	676.1
Turtle Creek borough, Allegheny County . . . . .	(U)	6 076	6 556	6 959	2 969	3 067	2 974	0.98	0.98	6 205.2	3 032.1
Tuscarora township, Bradford County . .	(R)	1 072	996	930	473	426	359	29.59	29.30	36.6	16.1
Tuscarora township, Juniata County . . .	(R)	1 159	1 099	1 004	647	519	530	47.40	47.40	24.5	13.7
Tuscarora township, Perry County . . . .	(R)	1 122	1 034	884	539	495	439	29.52	29.38	38.2	18.3
Tuscarora CDP, Schuylkill County . . . .	(R)	939	1 073	(X)	488	494	(X)	3.59	3.59	261.6	136.0
Twilight borough, Washington County . .	(U/R)	241	252	298	103	112	120	1.61	1.61	149.9	64.1
Urban part . . . . .	(U)	128	(X)	(X)	50	(X)	(X)	0.15	0.15	839.1	327.8
Rural part . . . . .	(R)	113	(X)	(X)	53	(X)	(X)	1.46	1.46	77.7	36.4
Tyler Run-Queens Gate CDP, York County . . . . .	(U)	2 926	2 739	(X)	1 547	1 311	(X)	1.56	1.56	1 870.6	989.0
Tyrone township, Adams County . . . . .	(R)	2 273	1 829	1 534	835	617	525	21.48	21.47	105.9	38.9
Tyrone borough, Blair County . . . . .	(U)	5 528	5 743	6 346	2 567	2 524	2 579	2.02	2.02	2 736.6	1 270.8
Tyrone township, Blair County . . . . .	(R)	1 800	1 677	1 647	719	676	610	41.85	41.80	43.1	17.2
Tyrone township, Perry County . . . . .	(R)	1 863	1 741	1 590	835	717	650	35.75	35.75	52.1	23.4
Ulster township, Bradford County . . . .	(R)	1 340	1 295	1 321	573	531	520	19.47	18.97	70.6	30.2
Ulysses borough, Potter County . . . . .	(R)	684	653	654	296	294	256	4.00	4.00	170.9	73.9
Ulysses township, Potter County . . . . .	(R)	691	557	561	583	504	507	75.05	75.04	9.2	7.8
Union township, Adams County . . . . .	(U/R)	2 989	2 178	1 978	1 112	780	663	17.49	17.46	171.2	63.7
Urban part . . . . .	(U)	634	(X)	(X)	242	(X)	(X)	0.32	0.32	2 008.7	766.7
Rural part . . . . .	(R)	2 355	(X)	(X)	870	(X)	(X)	17.17	17.15	137.3	50.7
Union township, Berks County . . . . .	(U/R)	3 453	3 440	2 815	1 370	1 244	968	23.49	23.19	148.9	59.1
Urban part . . . . .	(U)	1 617	(X)	(X)	610	(X)	(X)	2.04	2.04	792.2	298.8
Rural part . . . . .	(R)	1 836	(X)	(X)	760	(X)	(X)	21.45	21.15	86.8	35.9
Union township, Centre County . . . . .	(R)	1 200	895	1 139	506	345	432	46.45	46.45	25.8	10.9
Union township, Clearfield County . . . .	(R)	918	833	807	476	427	369	31.47	31.14	29.5	15.3

**Table 6. Population and Housing Units: 1980 to 2000; and Area Measurements and Density: 2000—Con.**

[For information concerning historical counts, see "User Notes." A place or place part is designated as (U) if it has entirely urban land area, as (R) if it has entirely rural land area, or as (U/R) if it has both urban land area and rural land area. An entity shown as entirely urban (U) may have rural water area, which is not included in the total area shown. An entity with land area rounding to less than 0.01 in square miles (shown as "—") has a small amount of land area in square meters (less than 12,949 square meters). Density computed using land area. For information on nonsampling error and definitions, see text]

State Place and [in Selected States] County Subdivision	2000 urban (U) or rural (R) land area	Population			Housing units			2000 area measurements in square miles		2000 average per square mile	
		2000	1990	1980	2000	1990	1980	Total area	Land area	Population	Housing units
<b>The State—Con.</b>											
Union township, Crawford County . . . . .	(R)	1 049	895	884	454	391	369	15.91	15.83	66.3	28.7
Union township, Erie County . . . . .	(U/R)	1 663	1 735	1 779	631	628	569	36.56	36.50	45.6	17.3
Urban part . . . . .	(U)	127	(X)	(X)	51	(X)	(X)	0.18	0.18	696.1	279.5
Rural part . . . . .	(R)	1 536	(X)	(X)	580	(X)	(X)	36.38	36.32	42.3	16.0
Union township, Fulton County . . . . .	(R)	634	623	571	326	306	242	30.50	30.50	20.8	10.7
Union township, Huntingdon County . . . . .	(R)	1 005	992	1 065	638	521	428	39.39	39.22	25.6	16.3
Union township, Jefferson County . . . . .	(R)	816	733	721	401	355	291	17.77	17.77	45.9	22.6
Union township, Lawrence County . . . . .	(U/R)	5 103	5 581	6 544	2 227	2 223	2 323	9.66	9.62	530.3	231.4
Urban part . . . . .	(U)	3 967	(X)	(X)	1 710	(X)	(X)	2.97	2.97	1 335.4	575.6
Rural part . . . . .	(R)	1 136	(X)	(X)	517	(X)	(X)	6.69	6.65	170.8	77.7
Union township, Lebanon County . . . . .	(U/R)	2 590	2 745	2 700	1 105	1 097	1 001	29.94	29.92	86.6	36.9
Urban part . . . . .	(U)	520	(X)	(X)	217	(X)	(X)	0.74	0.73	708.4	295.6
Rural part . . . . .	(R)	2 070	(X)	(X)	888	(X)	(X)	29.20	29.18	70.9	30.4
Union township, Luzerne County . . . . .	(R)	2 100	2 028	1 828	857	772	721	20.35	19.90	105.5	43.1
Union township, Mifflin County . . . . .	(R)	3 313	3 265	3 131	1 242	1 175	1 082	25.53	25.53	129.8	48.7
Union township, Schuylkill County . . . . .	(R)	1 308	1 458	1 162	598	568	434	22.23	22.06	59.3	27.1
Union township, Snyder County . . . . .	(R)	1 519	1 466	1 291	530	519	487	14.65	14.56	104.3	36.4
Union township, Tioga County . . . . .	(R)	945	931	915	469	421	395	47.28	47.27	20.0	9.9
Union township, Union County . . . . .	(U/R)	1 427	1 300	1 216	596	538	442	10.76	10.76	132.6	55.4
Urban part . . . . .	(U)	221	(X)	(X)	96	(X)	(X)	0.25	0.25	870.9	378.3
Rural part . . . . .	(R)	1 206	(X)	(X)	500	(X)	(X)	10.51	10.51	114.7	47.6
Union township, Washington County . . . . .	(U/R)	5 599	6 322	6 692	2 376	2 492	2 426	15.74	15.37	364.3	154.6
Urban part . . . . .	(U)	3 768	(X)	(X)	1 625	(X)	(X)	4.34	4.34	868.5	374.6
Rural part . . . . .	(R)	1 831	(X)	(X)	751	(X)	(X)	11.41	11.03	166.0	68.1
Union City borough, Erie County . . . . .	(U)	3 463	3 537	3 623	1 422	1 477	1 387	1.87	1.87	1 848.6	759.1
Union Dale borough, Susquehanna County . . . . .	(R)	368	303	321	182	145	134	2.59	2.53	145.7	72.0
Uniontown city, Fayette County . . . . .	(U)	12 422	12 034	14 510	6 320	5 881	6 283	2.04	2.04	6 098.9	3 103.0
Unionville borough, Centre County . . . . .	(R)	313	284	361	127	124	123	0.26	0.26	1 182.4	479.8
Unity township, Westmoreland County . . . . .	(U/R)	21 137	20 109	19 976	8 372	7 586	6 797	67.27	67.11	315.0	124.8
Urban part . . . . .	(U)	14 759	(X)	(X)	5 756	(X)	(X)	17.44	17.37	849.5	331.3
Rural part . . . . .	(R)	6 378	(X)	(X)	2 616	(X)	(X)	49.83	49.73	128.2	52.6
Upland borough, Delaware County . . . . .	(U)	2 977	3 334	3 458	1 216	1 224	1 214	0.67	0.67	4 439.0	1 813.2
Upper Allen township, Cumberland County . . . . .	(U/R)	15 338	13 347	10 533	5 198	4 539	3 337	13.26	13.26	1 156.5	391.9
Urban part . . . . .	(U)	14 864	(X)	(X)	5 018	(X)	(X)	10.32	10.32	1 440.2	486.2
Rural part . . . . .	(R)	474	(X)	(X)	180	(X)	(X)	2.94	2.94	161.1	61.2
Upper Augusta township, Northumberland County . . . . .	(U/R)	2 556	2 681	2 745	1 058	1 041	967	23.28	20.26	126.2	52.2
Urban part . . . . .	(U)	932	(X)	(X)	405	(X)	(X)	1.21	1.21	770.8	335.0
Rural part . . . . .	(R)	1 624	(X)	(X)	653	(X)	(X)	22.07	19.05	85.3	34.3
Upper Bern township, Berks County . . . . .	(R)	1 479	1 458	1 159	611	577	431	18.25	18.25	81.0	33.5
Upper Burrell township, Westmoreland County . . . . .	(R)	2 240	2 258	2 179	914	853	792	15.18	15.18	147.6	60.2
Upper Chichester township, Delaware County . . . . .	(U)	16 842	15 004	14 377	6 705	5 749	5 071	6.73	6.71	2 508.2	998.5
Upper Darby township, Delaware County . . . . .	(U)	81 821	81 177	84 054	34 322	34 115	33 882	7.87	7.87	10 397.7	4 361.6
Upper Dublin township, Montgomery County . . . . .	(U)	25 878	24 028	22 348	9 344	8 403	6 888	13.22	13.20	1 960.7	708.0
Upper Fairfield township, Lycoming County . . . . .	(R)	1 854	1 774	1 761	736	689	595	18.23	18.11	102.4	40.6
Upper Frankford township, Cumberland County . . . . .	(R)	1 807	1 703	1 552	719	649	513	19.55	19.54	92.5	36.8
Upper Frederick township, Montgomery County . . . . .	(U/R)	3 141	2 165	1 759	1 088	707	575	10.14	9.97	315.1	109.2
Urban part . . . . .	(U)	1 151	(X)	(X)	407	(X)	(X)	1.10	1.10	1 047.1	370.3
Rural part . . . . .	(R)	1 990	(X)	(X)	681	(X)	(X)	9.04	8.87	224.4	76.8
Upper Gwynedd township, Montgomery County . . . . .	(U)	14 243	12 197	9 487	5 496	4 358	3 268	8.14	8.14	1 750.4	675.4
Upper Hanover township, Montgomery County . . . . .	(U/R)	4 885	4 604	3 870	1 764	1 594	1 303	21.20	20.22	241.6	87.2
Urban part . . . . .	(U)	853	(X)	(X)	293	(X)	(X)	1.41	1.41	604.0	207.5
Rural part . . . . .	(R)	4 032	(X)	(X)	1 471	(X)	(X)	19.79	18.81	214.4	76.2
Upper Leacock township, Lancaster County . . . . .	(U/R)	8 229	7 254	6 569	2 854	2 528	2 185	18.09	18.00	457.1	158.5
Urban part . . . . .	(U)	6 694	(X)	(X)	2 438	(X)	(X)	8.34	8.34	802.8	292.4
Rural part . . . . .	(R)	1 535	(X)	(X)	416	(X)	(X)	9.75	9.67	158.8	43.0
Upper Macungie township, Lehigh County . . . . .	(U/R)	13 895	8 757	7 446	5 335	3 343	2 602	26.34	26.24	529.5	203.3
Urban part . . . . .	(U)	12 028	(X)	(X)	4 554	(X)	(X)	7.93	7.87	1 527.8	578.5
Rural part . . . . .	(R)	1 867	(X)	(X)	781	(X)	(X)	18.41	18.37	101.6	42.5
Upper Mahanoy township, Northumberland County . . . . .	(R)	599	621	648	247	240	220	23.36	23.36	25.6	10.6

**Table 6. Population and Housing Units: 1980 to 2000; and Area Measurements and Density: 2000—Con.**

[For information concerning historical counts, see "User Notes." A place or place part is designated as (U) if it has entirely urban land area, as (R) if it has entirely rural land area, or as (U/R) if it has both urban land area and rural land area. An entity shown as entirely urban (U) may have rural water area, which is not included in the total area shown. An entity with land area rounding to less than 0.01 in square miles (shown as "-") has a small amount of land area in square meters (less than 12,949 square meters). Density computed using land area. For information on nonsampling error and definitions, see text]

State Place and [in Selected States] County Subdivision	2000 urban (U) or rural (R) land area	Population			Housing units			2000 area measurements in square miles		2000 average per square mile	
		2000	1990	1980	2000	1990	1980	Total area	Land area	Population	Housing units
<b>The State—Con.</b>											
Upper Mahantongo township, Schuylkill County .....	(R)	652	696	787	276	271	270	14.81	14.81	44.0	18.6
Upper Makefield township, Bucks County .....	(U/R)	7 180	5 949	4 577	2 598	2 024	1 478	21.55	20.93	343.1	124.1
Urban part .....	(U)	3 891	(X)	(X)	1 422	(X)	(X)	4.02	4.02	966.8	353.3
Rural part .....	(R)	3 289	(X)	(X)	1 176	(X)	(X)	17.53	16.91	194.6	69.6
Upper Merion township, Montgomery County .....	(U/R)	26 863	25 722	26 138	12 151	11 202	9 594	17.24	16.86	1 593.3	720.7
Urban part .....	(U)	26 858	(X)	(X)	12 147	(X)	(X)	14.65	14.58	1 841.5	832.9
Rural part .....	(R)	5	(X)	(X)	4	(X)	(X)	2.58	2.28	2.2	1.8
Upper Mifflin township, Cumberland County .....	(R)	1 347	1 013	964	469	400	294	21.86	21.86	61.6	21.5
Upper Milford township, Lehigh County .....	(U/R)	6 889	6 304	5 013	2 576	2 222	1 698	17.91	17.91	384.7	143.9
Urban part .....	(U)	2 996	(X)	(X)	1 109	(X)	(X)	4.52	4.52	662.3	245.1
Rural part .....	(R)	3 893	(X)	(X)	1 467	(X)	(X)	13.38	13.38	290.9	109.6
Upper Moreland township, Montgomery County .....	(U)	24 993	25 313	25 874	10 403	10 362	9 810	7.96	7.96	3 139.6	1 306.8
Upper Mount Bethel township, Northampton County .....	(U/R)	6 063	5 476	4 247	2 574	2 254	1 854	44.29	43.39	139.7	59.3
Urban part .....	(U)	198	(X)	(X)	80	(X)	(X)	0.23	0.23	849.8	343.3
Rural part .....	(R)	5 865	(X)	(X)	2 494	(X)	(X)	44.05	43.16	135.9	57.8
Upper Nazareth township, Northampton County .....	(U/R)	4 426	3 413	3 407	1 364	1 036	987	7.39	7.33	603.9	186.1
Urban part .....	(U)	3 735	(X)	(X)	1 108	(X)	(X)	1.75	1.75	2 134.4	633.2
Rural part .....	(R)	691	(X)	(X)	256	(X)	(X)	5.64	5.58	123.8	45.9
Upper Oxford township, Chester County .....	(U/R)	2 095	1 615	1 332	743	552	420	16.79	16.79	124.8	44.3
Urban part .....	(U)	165	(X)	(X)	53	(X)	(X)	0.28	0.28	593.9	190.8
Rural part .....	(R)	1 930	(X)	(X)	690	(X)	(X)	16.51	16.51	116.9	41.8
Upper Paxton township, Dauphin County .....	(U/R)	3 930	3 680	3 435	1 528	1 355	1 168	31.06	25.98	151.3	58.8
Urban part .....	(U)	1 534	(X)	(X)	586	(X)	(X)	0.92	0.92	1 674.6	639.7
Rural part .....	(R)	2 396	(X)	(X)	942	(X)	(X)	30.15	25.07	95.6	37.6
Upper Pottsgrove township, Montgomery County .....	(U/R)	4 102	3 315	2 873	1 459	1 196	964	5.05	5.05	812.5	289.0
Urban part .....	(U)	3 948	(X)	(X)	1 416	(X)	(X)	4.41	4.41	894.7	320.9
Rural part .....	(R)	154	(X)	(X)	43	(X)	(X)	0.64	0.64	242.2	67.6
Upper Providence township, Delaware County .....	(U)	10 509	9 727	9 477	4 299	3 861	3 535	5.84	5.59	1 879.6	768.9
Upper Providence township, Montgomery County .....	(U/R)	15 398	9 682	9 551	5 545	3 498	3 158	18.22	17.84	862.9	310.7
Urban part .....	(U)	15 299	(X)	(X)	5 497	(X)	(X)	16.39	16.36	935.2	336.0
Rural part .....	(R)	99	(X)	(X)	48	(X)	(X)	1.84	1.49	66.7	32.3
Upper Providence Township CDP, Delaware County .....	(U)	10 509	9 727	9 477	4 299	3 861	3 535	5.84	5.59	1 879.6	768.9
Upper St. Clair township, Allegheny County .....	(U)	20 053	19 692	19 023	7 091	6 806	5 879	9.76	9.75	2 055.7	726.9
Upper St. Clair CDP, Allegheny County .....	(U)	20 053	19 692	19 023	7 091	6 806	5 879	9.76	9.75	2 055.7	726.9
Upper Salford township, Montgomery County .....	(U/R)	3 024	2 719	2 375	1 074	927	783	9.09	9.01	335.8	119.2
Urban part .....	(U)	1 070	(X)	(X)	384	(X)	(X)	1.78	1.78	602.8	216.3
Rural part .....	(R)	1 954	(X)	(X)	690	(X)	(X)	7.31	7.23	270.2	95.4
Upper Saucon township, Lehigh County .....	(U/R)	11 939	9 775	9 635	4 117	3 360	3 024	24.70	24.67	483.9	166.9
Urban part .....	(U)	9 303	(X)	(X)	3 156	(X)	(X)	15.09	15.06	617.6	209.5
Rural part .....	(R)	2 636	(X)	(X)	961	(X)	(X)	9.61	9.61	274.3	100.0
Upper Southampton township, Bucks County .....	(U)	15 764	16 076	15 806	6 123	5 918	5 062	6.61	6.61	2 384.5	926.2
Upper Tulpehocken township, Berks County .....	(R)	1 495	1 289	1 154	587	466	384	22.90	22.87	65.4	25.7
Upper Turkeyfoot township, Somerset County .....	(R)	1 232	1 132	1 142	663	637	639	38.77	38.74	31.8	17.1
Upper Tyrone township, Fayette County .....	(U/R)	2 244	1 995	1 913	902	762	691	7.81	7.78	288.4	115.9
Urban part .....	(U)	1 275	(X)	(X)	518	(X)	(X)	2.05	2.05	621.7	252.6
Rural part .....	(R)	969	(X)	(X)	384	(X)	(X)	5.76	5.73	169.1	67.0
Upper Uwchlan township, Chester County .....	(U/R)	6 850	4 396	1 805	2 167	1 390	584	11.60	10.75	637.2	201.6
Urban part .....	(U)	6 279	(X)	(X)	1 984	(X)	(X)	7.21	7.18	874.5	276.3
Rural part .....	(R)	571	(X)	(X)	183	(X)	(X)	4.39	3.57	159.9	51.2
Upper Yoder township, Cambria County .....	(U/R)	5 862	5 435	6 138	2 275	2 187	2 097	11.92	11.88	493.6	191.6
Urban part .....	(U)	4 726	(X)	(X)	1 838	(X)	(X)	2.26	2.26	2 091.8	813.5
Rural part .....	(R)	1 136	(X)	(X)	437	(X)	(X)	9.66	9.62	118.1	45.4
Ursina borough, Somerset County .....	(R)	254	327	311	130	148	135	0.74	0.74	344.3	176.2
Utica borough, Venango County .....	(R)	211	242	255	122	120	129	1.38	1.34	157.2	90.9
Uwchlan township, Chester County .....	(U)	16 576	12 999	8 364	6 030	4 743	2 744	10.45	10.44	1 587.1	577.4

**Table 6. Population and Housing Units: 1980 to 2000; and Area Measurements and Density: 2000—Con.**

[For information concerning historical counts, see "User Notes." A place or place part is designated as (U) if it has entirely urban land area, as (R) if it has entirely rural land area, or as (U/R) if it has both urban land area and rural land area. An entity shown as entirely urban (U) may have rural water area, which is not included in the total area shown. An entity with land area rounding to less than 0.01 in square miles (shown as "-") has a small amount of land area in square meters (less than 12,949 square meters). Density computed using land area. For information on nonsampling error and definitions, see text]

State Place and [in Selected States] County Subdivision	2000 urban (U) or rural (R) land area	Population			Housing units			2000 area measurements in square miles		2000 average per square mile	
		2000	1990	1980	2000	1990	1980	Total area	Land area	Population	Housing units
<b>The State—Con.</b>											
Valencia borough, Butler County .....	(U/R)	384	364	340	106	104	101	0.39	0.39	996.2	275.0
Urban part .....	(U)	378	(X)	(X)	102	(X)	(X)	0.35	0.35	1 067.0	287.9
Rural part .....	(R)	6	(X)	(X)	4	(X)	(X)	0.03	0.03	192.5	128.3
Valley township, Armstrong County ...	(R)	681	709	628	298	256	217	14.73	14.73	46.2	20.2
Valley township, Chester County .....	(U/R)	5 116	4 007	3 598	1 974	1 509	1 258	5.97	5.97	857.1	330.7
Urban part .....	(U)	4 930	(X)	(X)	1 893	(X)	(X)	3.95	3.95	1 248.3	479.3
Rural part .....	(R)	186	(X)	(X)	81	(X)	(X)	2.02	2.02	92.1	40.1
Valley township, Montour County .....	(R)	2 093	2 010	1 625	811	699	546	16.23	16.23	129.0	50.0
Valley Green CDP, York County .....	(U)	3 550	3 017	(X)	1 355	1 072	(X)	1.37	1.37	2 588.5	988.0
Valley-Hi borough, Fulton County .....	(R)	20	19	8	29	26	20	0.57	0.50	39.7	57.5
Valley View CDP, Schuylkill County ...	(R)	1 677	1 749	1 722	756	739	673	3.27	3.27	512.3	230.9
Valley View CDP, York County .....	(U)	2 743	2 911	(X)	1 252	1 263	(X)	0.77	0.77	3 548.1	1 619.5
Vanderbilt borough, Fayette County ...	(U/R)	553	545	689	234	237	267	0.18	0.18	2 995.9	1 267.7
Urban part .....	(U)	548	(X)	(X)	229	(X)	(X)	0.16	0.16	3 352.8	1 401.1
Rural part .....	(R)	5	(X)	(X)	5	(X)	(X)	0.02	0.02	236.6	236.6
Vandergrift borough, Westmoreland County .....	(U)	5 455	5 904	6 823	2 772	2 852	2 909	1.24	1.24	4 389.9	2 230.8
Vandling borough, Lackawanna County .....	(U/R)	738	660	557	315	296	244	1.30	1.30	566.1	241.6
Urban part .....	(U)	682	(X)	(X)	284	(X)	(X)	0.51	0.51	1 329.1	553.5
Rural part .....	(R)	56	(X)	(X)	31	(X)	(X)	0.79	0.79	70.8	39.2
Vanport township, Beaver County .....	(U)	1 451	1 700	2 013	827	848	817	0.94	0.94	1 551.2	884.1
Venango township, Butler County .....	(R)	732	707	667	348	308	242	20.75	20.75	35.3	16.8
Venango borough, Crawford County ...	(R)	288	289	298	112	112	116	0.26	0.26	1 089.7	423.8
Venango township, Crawford County ..	(R)	956	729	693	407	329	304	16.94	16.90	56.6	24.1
Venango township, Erie County .....	(R)	2 277	2 235	2 089	821	766	695	43.67	43.58	52.3	18.8
Vernon township, Crawford County .....	(U/R)	5 499	5 605	6 348	2 599	2 397	2 507	29.56	29.55	186.1	87.9
Urban part .....	(U)	2 578	(X)	(X)	1 249	(X)	(X)	6.58	6.58	391.9	189.9
Rural part .....	(R)	2 921	(X)	(X)	1 350	(X)	(X)	22.98	22.98	127.1	58.8
Verona borough, Allegheny County ...	(U)	3 124	3 260	3 179	1 480	1 404	1 296	0.53	0.53	5 841.0	2 767.2
Versailles borough, Allegheny County .	(U)	1 724	1 821	2 150	937	928	925	0.49	0.49	3 511.1	1 908.3
Victory township, Venango County .....	(R)	408	365	335	327	282	182	20.53	19.87	20.5	16.5
Village Green-Green Ridge CDP, Delaware County .....	(U)	8 279	9 026	(X)	3 218	3 276	(X)	1.83	1.83	4 527.7	1 759.9
Village Shires CDP, Bucks County .....	(U)	4 137	4 364	(X)	1 751	1 770	(X)	1.19	1.19	3 477.5	1 471.9
Vinco CDP, Cambria County .....	(U/R)	1 429	1 586	(X)	611	613	(X)	4.00	4.00	357.4	152.8
Urban part .....	(U)	623	(X)	(X)	262	(X)	(X)	0.52	0.52	1 207.9	508.0
Rural part .....	(R)	806	(X)	(X)	349	(X)	(X)	3.48	3.48	231.4	100.2
Vintondale borough, Cambria County ..	(R)	528	582	697	231	248	269	0.50	0.46	1 143.7	500.4
Volant borough, Lawrence County .....	(R)	113	152	203	64	71	78	0.11	0.11	991.3	561.5
Walker township, Centre County .....	(R)	3 299	2 801	2 655	1 257	1 028	888	40.52	40.52	81.4	31.0
Walker township, Huntingdon County ..	(R)	1 747	1 515	1 390	735	631	522	18.78	18.78	93.0	39.1
Walker township, Juniata County .....	(U/R)	2 598	2 331	2 124	997	864	768	29.50	29.02	89.5	34.4
Urban part .....	(U)	18	(X)	(X)	13	(X)	(X)	0.01	0.01	1 242.6	897.4
Rural part .....	(R)	2 580	(X)	(X)	984	(X)	(X)	29.48	29.01	88.9	33.9
Walker township, Schuylkill County .....	(R)	936	949	884	383	359	327	22.88	22.83	41.0	16.8
Wall borough, Allegheny County .....	(U)	727	853	989	363	368	405	0.44	0.44	1 641.0	819.4
Wallace township, Chester County .....	(U/R)	3 240	2 541	1 881	1 045	780	568	12.08	12.03	269.3	86.9
Urban part .....	(U)	123	(X)	(X)	49	(X)	(X)	0.11	0.11	1 118.5	445.6
Rural part .....	(R)	3 117	(X)	(X)	996	(X)	(X)	11.97	11.92	261.4	83.5
Wallacetown borough, Clearfield County .....	(R)	350	319	393	134	117	123	0.70	0.70	500.1	191.5
Waller CDP, Columbia County .....	(R)	55	(X)	(X)	33	(X)	(X)	1.26	1.26	43.7	26.2
Walnutport borough, Northampton County .....	(U/R)	2 043	2 055	2 007	865	808	718	0.81	0.75	2 727.6	1 154.8
Urban part .....	(U)	2 043	(X)	(X)	865	(X)	(X)	0.75	0.75	2 737.1	1 158.9
Rural part .....	(R)	-	(X)	(X)	-	(X)	(X)	0.06	-	-	-
Wampum borough, Lawrence County ..	(R)	678	666	851	310	308	346	0.96	0.92	736.1	336.6
Ward township, Tioga County .....	(R)	128	55	101	220	160	140	34.22	34.21	3.7	6.4
Warminster township, Bucks County ..	(U)	31 383	32 832	35 463	11 644	11 207	10 655	10.25	10.25	3 061.0	1 135.7
Warminster Heights CDP, Bucks County .....	(U)	4 191	4 310	(X)	1 647	1 701	(X)	0.62	0.62	6 802.0	2 673.1
Warren township, Bradford County .....	(R)	1 025	927	874	576	557	425	42.17	42.00	24.4	13.7
Warren township, Franklin County .....	(R)	334	310	269	148	138	117	30.54	30.54	10.9	4.8
Warren city, Warren County .....	(U)	10 259	11 122	12 146	5 046	5 223	5 183	2.92	2.92	3 508.3	1 725.6
Warren South CDP, Warren County ...	(U)	1 651	1 780	1 855	708	691	675	1.70	1.70	972.6	417.1
Warrington township, Bucks County ...	(U)	17 580	12 169	10 704	6 314	4 458	3 639	13.77	13.77	1 276.8	458.6

**Table 6. Population and Housing Units: 1980 to 2000; and Area Measurements and Density: 2000—Con.**

[For information concerning historical counts, see "User Notes." A place or place part is designated as (U) if it has entirely urban land area, as (R) if it has entirely rural land area, or as (U/R) if it has both urban land area and rural land area. An entity shown as entirely urban (U) may have rural water area, which is not included in the total area shown. An entity with land area rounding to less than 0.01 in square miles (shown as "-") has a small amount of land area in square meters (less than 12,949 square meters). Density computed using land area. For information on nonsampling error and definitions, see text]

State Place and [in Selected States] County Subdivision	2000 urban (U) or rural (R) land area	Population			Housing units			2000 area measurements in square miles		2000 average per square mile	
		2000	1990	1980	2000	1990	1980	Total area	Land area	Population	Housing units
<b>The State—Con.</b>											
Warrington township, York County . . . .	(U/R)	4 435	4 275	3 586	1 766	1 587	1 217	35.99	35.36	125.4	49.9
Urban part . . . . .	(U)	52	(X)	(X)	20	(X)	(X)	0.02	0.02	2 187.4	841.3
Rural part . . . . .	(R)	4 383	(X)	(X)	1 746	(X)	(X)	35.97	35.34	124.0	49.4
Warrior Run borough, Luzerne County .	(U)	624	656	784	285	290	312	0.77	0.77	806.2	368.2
Warriors Mark township, Huntingdon County . . . . .	(U/R)	1 635	1 375	1 377	664	545	497	29.50	29.50	55.4	22.5
Urban part . . . . .	(U)	2	(X)	(X)	4	(X)	(X)	0.04	0.04	55.4	110.7
Rural part . . . . .	(R)	1 633	(X)	(X)	660	(X)	(X)	29.46	29.46	55.4	22.4
Warsaw township, Jefferson County . . .	(R)	1 346	1 213	1 169	746	649	623	51.32	51.32	26.2	14.5
Warwick township, Bucks County . . . .	(U/R)	11 977	5 915	2 307	4 050	1 981	797	11.14	11.14	1 075.3	363.6
Urban part . . . . .	(U)	11 499	(X)	(X)	3 872	(X)	(X)	7.71	7.70	1 492.5	502.6
Rural part . . . . .	(R)	478	(X)	(X)	178	(X)	(X)	3.43	3.43	139.2	51.8
Warwick township, Chester County . . . .	(R)	2 556	2 575	2 350	1 033	976	841	19.18	19.18	133.2	53.8
Warwick township, Lancaster County . .	(U/R)	15 475	11 622	8 213	5 707	4 077	2 766	19.87	19.79	782.0	288.4
Urban part . . . . .	(U)	14 098	(X)	(X)	5 208	(X)	(X)	11.45	11.45	1 231.5	454.9
Rural part . . . . .	(R)	1 377	(X)	(X)	499	(X)	(X)	8.42	8.34	165.1	59.8
Washington township, Armstrong County . . . . .	(R)	1 029	984	1 008	695	606	543	22.95	22.00	46.8	31.6
Washington township, Berks County . .	(U/R)	3 354	2 799	2 568	1 250	969	848	14.02	14.02	239.2	89.2
Urban part . . . . .	(U)	1 071	(X)	(X)	379	(X)	(X)	2.10	2.10	509.7	180.4
Rural part . . . . .	(R)	2 283	(X)	(X)	871	(X)	(X)	11.92	11.92	191.5	73.1
Washington township, Butler County . .	(R)	1 419	1 280	1 287	560	508	463	25.04	25.02	56.7	22.4
Washington township, Cambria County . . . . .	(U/R)	921	929	901	370	349	306	12.95	12.93	71.2	28.6
Urban part . . . . .	(U)	304	(X)	(X)	125	(X)	(X)	0.59	0.59	519.6	213.6
Rural part . . . . .	(R)	617	(X)	(X)	245	(X)	(X)	12.37	12.35	50.0	19.8
Washington township, Clarion County .	(R)	2 037	1 925	2 078	1 109	1 026	963	32.52	32.51	62.6	34.1
Washington township, Dauphin County . . . . .	(U/R)	2 047	1 816	1 734	787	672	597	18.60	18.60	110.0	42.3
Urban part . . . . .	(U)	264	(X)	(X)	121	(X)	(X)	0.23	0.23	1 165.8	534.3
Rural part . . . . .	(R)	1 783	(X)	(X)	666	(X)	(X)	18.38	18.38	97.0	36.2
Washington township, Erie County . . . .	(U/R)	4 526	4 102	3 567	1 720	1 500	1 302	45.52	45.19	100.1	38.1
Urban part . . . . .	(U)	1 356	(X)	(X)	516	(X)	(X)	1.42	1.42	953.3	362.8
Rural part . . . . .	(R)	3 170	(X)	(X)	1 204	(X)	(X)	44.10	43.77	72.4	27.5
Washington township, Fayette County .	(U/R)	4 461	4 613	5 069	1 948	1 919	1 886	9.73	9.58	465.6	203.3
Urban part . . . . .	(U)	3 664	(X)	(X)	1 634	(X)	(X)	2.73	2.73	1 343.3	599.1
Rural part . . . . .	(R)	797	(X)	(X)	314	(X)	(X)	7.01	6.85	116.3	45.8
Washington township, Franklin County . . . . .	(U/R)	11 559	11 119	9 616	4 840	4 355	3 520	38.90	38.89	297.2	124.4
Urban part . . . . .	(U)	7 651	(X)	(X)	3 292	(X)	(X)	10.09	10.08	759.0	326.6
Rural part . . . . .	(R)	3 908	(X)	(X)	1 548	(X)	(X)	28.81	28.81	135.6	53.7
Washington township, Greene County .	(R)	1 106	1 071	1 035	435	393	322	27.02	27.00	41.0	16.1
Washington township, Indiana County .	(R)	1 805	1 861	1 602	714	652	526	38.26	38.26	47.2	18.7
Washington township, Jefferson County . . . . .	(U/R)	1 931	1 939	1 943	823	777	719	47.76	47.52	40.6	17.3
Urban part . . . . .	(U)	9	(X)	(X)	3	(X)	(X)	0.02	0.02	539.7	179.9
Rural part . . . . .	(R)	1 922	(X)	(X)	820	(X)	(X)	47.74	47.51	40.5	17.3
Washington township, Lawrence County . . . . .	(R)	714	671	750	289	275	288	16.62	16.40	43.5	17.6
Washington township, Lehigh County . .	(U/R)	6 598	6 356	5 152	2 594	2 340	1 849	23.78	23.66	278.4	109.6
Urban part . . . . .	(U)	4 624	(X)	(X)	1 801	(X)	(X)	10.69	10.69	432.6	168.5
Rural part . . . . .	(R)	1 964	(X)	(X)	793	(X)	(X)	13.09	12.97	151.4	61.1
Washington township, Lycoming County . . . . .	(R)	1 613	1 552	1 368	639	582	559	48.55	48.55	33.2	13.2
Washington township, Northampton County . . . . .	(U/R)	4 152	3 759	3 205	1 670	1 478	1 192	18.08	18.06	229.9	92.5
Urban part . . . . .	(U)	1 017	(X)	(X)	427	(X)	(X)	0.98	0.98	1 037.4	435.5
Rural part . . . . .	(R)	3 135	(X)	(X)	1 243	(X)	(X)	17.10	17.08	183.6	72.8
Washington township, Northumberland County . . . . .	(R)	660	620	644	283	237	238	18.11	18.11	36.4	15.6
Washington township, Schuylkill County . . . . .	(R)	2 750	2 423	2 205	1 082	921	772	31.10	31.04	88.6	34.9
Washington township, Snyder County .	(R)	1 532	1 420	1 218	566	484	383	24.51	24.45	62.7	23.1
Washington city, Washington County . .	(U)	15 268	15 864	18 363	7 111	7 380	7 605	2.94	2.94	5 199.2	2 421.5
Washington township, Westmoreland County . . . . .	(U/R)	7 384	7 725	6 906	2 961	2 867	2 408	32.57	31.70	232.9	93.4
Urban part . . . . .	(U)	2 264	(X)	(X)	825	(X)	(X)	2.43	2.42	934.0	340.3
Rural part . . . . .	(R)	5 120	(X)	(X)	2 136	(X)	(X)	30.14	29.27	174.9	73.0
Washington township, Wyoming County . . . . .	(R)	1 306	1 212	1 031	525	431	370	19.30	18.68	69.9	28.1
Washington township, York County . . .	(R)	2 460	2 291	2 055	941	823	701	27.87	27.86	88.3	33.8
Washingtonville borough, Montour County . . . . .	(R)	201	228	218	93	89	96	0.06	0.06	3 498.0	1 618.5
Waterford borough, Erie County . . . . .	(R)	1 449	1 492	1 568	590	618	582	1.23	1.22	1 189.3	484.3
Waterford township, Erie County . . . . .	(R)	3 878	3 402	2 874	1 447	1 173	935	50.33	50.02	77.5	28.9



**Table 6. Population and Housing Units: 1980 to 2000; and Area Measurements and Density: 2000—Con.**

[For information concerning historical counts, see "User Notes." A place or place part is designated as (U) if it has entirely urban land area, as (R) if it has entirely rural land area, or as (U/R) if it has both urban land area and rural land area. An entity shown as entirely urban (U) may have rural water area, which is not included in the total area shown. An entity with land area rounding to less than 0.01 in square miles (shown as "-") has a small amount of land area in square meters (less than 12,949 square meters). Density computed using land area. For information on nonsampling error and definitions, see text]

State Place and [in Selected States] County Subdivision	2000 urban (U) or rural (R) land area	Population			Housing units			2000 area measurements in square miles		2000 average per square mile	
		2000	1990	1980	2000	1990	1980	Total area	Land area	Population	Housing units
<b>The State—Con.</b>											
Watson township, Lycoming County . . .	(U/R)	550	565	530	285	273	274	23.55	23.19	23.7	12.3
Urban part . . . . .	(U)	10	(X)	(X)	5	(X)	(X)	-	-	2 511.6	1 255.8
Rural part . . . . .	(R)	540	(X)	(X)	280	(X)	(X)	23.54	23.19	23.3	12.1
Watson township, Warren County . . . . .	(R)	322	276	204	451	373	374	49.87	49.56	6.5	9.1
Watson town borough, Northumberland County . . . . .	(U)	2 255	2 310	2 366	1 017	1 017	967	0.71	0.71	3 161.9	1 426.0
Watts township, Perry County . . . . .	(R)	1 196	1 152	962	482	436	359	11.96	11.67	102.4	41.3
Wattsburg borough, Erie County . . . . .	(R)	378	486	513	166	178	188	0.33	0.33	1 160.8	509.8
Waymart borough, Wayne County . . . . .	(R)	1 429	1 337	1 248	515	512	462	2.83	2.77	516.3	186.1
Wayne township, Armstrong County . . . . .	(R)	1 117	937	1 020	462	423	382	44.87	44.66	25.0	10.3
Wayne township, Clinton County . . . . .	(R)	1 363	782	728	496	297	275	22.84	22.32	61.1	22.2
Wayne township, Crawford County . . . . .	(R)	1 558	1 401	1 335	664	593	556	35.24	34.98	44.5	19.0
Wayne township, Dauphin County . . . . .	(R)	1 184	847	698	426	303	229	13.95	13.95	84.9	30.5
Wayne township, Erie County . . . . .	(U/R)	1 766	1 679	1 767	681	611	578	38.32	38.29	46.1	17.8
Urban part . . . . .	(U)	57	(X)	(X)	22	(X)	(X)	0.05	0.05	1 063.4	410.4
Rural part . . . . .	(R)	1 709	(X)	(X)	659	(X)	(X)	38.27	38.23	44.7	17.2
Wayne township, Greene County . . . . .	(R)	1 223	1 317	1 493	536	538	506	39.48	39.44	31.0	13.6
Wayne township, Lawrence County . . . . .	(U/R)	2 328	2 785	3 130	946	1 094	1 145	16.42	16.12	144.4	58.7
Urban part . . . . .	(U)	364	(X)	(X)	146	(X)	(X)	0.31	0.31	1 190.0	477.3
Rural part . . . . .	(R)	1 964	(X)	(X)	800	(X)	(X)	16.12	15.81	124.2	50.6
Wayne township, Mifflin County . . . . .	(U/R)	2 414	2 521	2 491	1 230	1 055	969	49.81	49.06	49.2	25.1
Urban part . . . . .	(U)	571	(X)	(X)	247	(X)	(X)	0.65	0.65	878.1	379.8
Rural part . . . . .	(R)	1 843	(X)	(X)	983	(X)	(X)	49.16	48.41	38.1	20.3
Wayne township, Schuylkill County . . . . .	(U/R)	4 721	3 929	3 565	1 972	1 566	1 291	35.10	35.04	134.7	56.3
Urban part . . . . .	(U)	156	(X)	(X)	68	(X)	(X)	0.19	0.19	830.1	361.8
Rural part . . . . .	(R)	4 565	(X)	(X)	1 904	(X)	(X)	34.91	34.85	131.0	54.6
Wayne Heights CDP, Franklin County . . . . .	(U/R)	1 805	1 683	1 384	801	684	504	2.13	2.13	847.5	376.1
Urban part . . . . .	(U)	1 600	(X)	(X)	705	(X)	(X)	0.77	0.77	2 083.7	918.1
Rural part . . . . .	(R)	205	(X)	(X)	96	(X)	(X)	1.36	1.36	150.5	70.5
Waynesboro borough, Franklin County . . . . .	(U)	9 614	9 578	9 726	4 633	4 354	4 142	3.36	3.36	2 864.0	1 380.1
Waynesburg borough, Greene County . . . . .	(U)	4 184	4 270	4 482	1 811	1 805	1 846	0.83	0.83	5 038.6	2 180.9
Weatherly borough, Carbon County . . . . .	(R)	2 612	2 640	2 891	1 033	994	1 077	3.01	3.01	866.8	342.8
Weigelstown CDP, York County . . . . .	(U)	10 117	8 665	5 213	4 069	3 288	1 812	5.81	5.81	1 740.7	700.1
Weisenberg township, Lehigh County . . . . .	(U/R)	4 144	3 246	2 272	1 514	1 119	814	26.82	26.82	154.5	56.5
Urban part . . . . .	(U)	878	(X)	(X)	297	(X)	(X)	1.08	1.08	812.7	274.9
Rural part . . . . .	(R)	3 266	(X)	(X)	1 217	(X)	(X)	25.74	25.74	126.9	47.3
Weissport borough, Carbon County . . . . .	(U)	434	472	486	196	193	215	0.13	0.13	3 264.5	1 474.3
Weissport East CDP, Carbon County . . . . .	(U/R)	1 936	1 843	1 909	860	750	717	2.09	2.09	927.4	412.0
Urban part . . . . .	(U)	1 859	(X)	(X)	825	(X)	(X)	1.72	1.72	1 080.3	479.4
Rural part . . . . .	(R)	77	(X)	(X)	35	(X)	(X)	0.37	0.37	209.9	95.4
Wellersburg borough, Somerset County . . . . .	(R)	176	213	265	90	100	98	0.79	0.79	223.4	114.2
Wells township, Bradford County . . . . .	(R)	1 278	1 018	1 080	538	399	427	33.95	33.92	37.7	15.9
Wells township, Fulton County . . . . .	(R)	529	544	548	275	253	246	37.38	37.38	14.2	7.4
Wellsboro borough, Tioga County . . . . .	(U/R)	3 328	3 430	3 805	1 602	1 516	1 559	4.91	4.99	681.0	327.8
Urban part . . . . .	(U)	2 344	(X)	(X)	1 175	(X)	(X)	0.83	0.83	2 811.0	1 409.1
Rural part . . . . .	(R)	984	(X)	(X)	427	(X)	(X)	4.08	4.05	242.8	105.4
Wellsville borough, York County . . . . .	(R)	279	304	347	124	129	132	0.14	0.14	2 004.1	890.7
Wernersville borough, Berks County . . . . .	(U/R)	2 150	1 934	1 811	870	770	703	0.80	0.80	2 690.3	1 088.6
Urban part . . . . .	(U)	2 130	(X)	(X)	859	(X)	(X)	0.72	0.72	2 938.3	1 185.0
Rural part . . . . .	(R)	20	(X)	(X)	11	(X)	(X)	0.07	0.07	269.4	148.2
Wesleyville borough, Erie County . . . . .	(U)	3 617	3 655	3 998	1 512	1 538	1 547	0.53	0.53	6 765.4	2 828.1
West township, Huntingdon County . . . . .	(R)	528	572	519	287	270	217	31.00	30.99	17.0	9.3
West Abington township, Lackawanna County . . . . .	(U/R)	311	294	295	122	112	100	5.46	5.44	57.2	22.4
Urban part . . . . .	(U)	22	(X)	(X)	9	(X)	(X)	0.23	0.23	95.2	39.0
Rural part . . . . .	(R)	289	(X)	(X)	113	(X)	(X)	5.23	5.21	55.5	21.7
West Alexander borough, Washington County . . . . .	(R)	320	301	286	125	125	128	0.16	0.16	2 033.5	794.3
West Beaver township, Snyder County . . . . .	(R)	1 124	1 096	942	469	436	382	27.93	27.93	40.2	16.8
West Bethlehem township, Washington County . . . . .	(R)	1 432	1 605	1 579	623	642	557	22.22	22.22	64.5	28.0
West Bradford township, Chester County . . . . .	(U/R)	10 775	10 406	7 343	3 464	3 217	2 201	18.62	18.56	580.5	186.6
Urban part . . . . .	(U)	9 429	(X)	(X)	2 954	(X)	(X)	11.88	11.88	793.9	248.7
Rural part . . . . .	(R)	1 346	(X)	(X)	510	(X)	(X)	6.74	6.69	201.3	76.3
West Branch township, Potter County . . . . .	(R)	392	286	375	669	524	472	62.70	62.63	6.3	10.7
West Brandywine township, Chester County . . . . .	(U/R)	7 153	5 984	4 068	2 610	2 062	1 388	13.41	13.38	534.5	195.0
Urban part . . . . .	(U)	6 292	(X)	(X)	2 314	(X)	(X)	9.65	9.65	651.8	239.7
Rural part . . . . .	(R)	861	(X)	(X)	296	(X)	(X)	3.76	3.73	230.8	79.4

**Table 6. Population and Housing Units: 1980 to 2000; and Area Measurements and Density: 2000—Con.**

[For information concerning historical counts, see "User Notes." A place or place part is designated as (U) if it has entirely urban land area, as (R) if it has entirely rural land area, or as (U/R) if it has both urban land area and rural land area. An entity shown as entirely urban (U) may have rural water area, which is not included in the total area shown. An entity with land area rounding to less than 0.01 in square miles (shown as "-") has a small amount of land area in square meters (less than 12,949 square meters). Density computed using land area. For information on nonsampling error and definitions, see text]

State Place and [in Selected States] County Subdivision	2000 urban (U) or rural (R) land area	Population			Housing units			2000 area measurements in square miles		2000 average per square mile	
		2000	1990	1980	2000	1990	1980	Total area	Land area	Population	Housing units
<b>The State—Con.</b>											
West Brownsville borough, Washington County .....	(U)	1 075	1 170	1 433	527	574	618	1.29	1.29	831.7	407.7
West Brunswick township, Schuylkill County .....	(U/R)	3 428	3 227	2 519	1 402	1 265	973	30.53	30.33	113.0	46.2
Urban part .....	(U)	1 253	(X)	(X)	492	(X)	(X)	1.12	1.12	1 119.7	439.7
Rural part .....	(R)	2 175	(X)	(X)	910	(X)	(X)	29.41	29.21	74.5	31.2
West Buffalo township, Union County ..	(U/R)	2 795	2 254	1 835	1 149	824	646	38.00	37.99	73.6	30.2
Urban part .....	(U)	646	(X)	(X)	289	(X)	(X)	0.79	0.79	821.9	367.7
Rural part .....	(R)	2 149	(X)	(X)	860	(X)	(X)	37.21	37.20	57.8	23.1
West Burlington township, Bradford County .....	(R)	782	724	637	214	184	153	24.14	24.07	32.5	8.9
West Cain township, Chester County ..	(U/R)	7 054	6 143	4 958	2 458	2 075	1 622	21.84	21.75	324.3	113.0
Urban part .....	(U)	1 373	(X)	(X)	514	(X)	(X)	1.81	1.81	757.6	283.6
Rural part .....	(R)	5 681	(X)	(X)	1 944	(X)	(X)	20.02	19.94	285.0	97.5
West Cameron township, Northumberland County .....	(R)	517	527	476	205	194	156	11.84	11.84	43.7	17.3
West Carroll township, Cambria County .....	(U/R)	1 445	1 524	1 834	570	575	592	10.67	10.67	135.5	53.4
Urban part .....	(U)	629	(X)	(X)	246	(X)	(X)	1.25	1.25	502.9	196.7
Rural part .....	(R)	816	(X)	(X)	324	(X)	(X)	9.42	9.41	86.7	34.4
West Chester borough, Chester County .....	(U)	17 861	18 041	17 435	6 541	6 457	6 070	1.84	1.84	9 703.3	3 553.5
West Chillisquaque township, Northumberland County .....	(U/R)	2 846	3 119	3 384	1 284	1 259	1 228	13.85	12.93	220.1	99.3
Urban part .....	(U)	1 805	(X)	(X)	838	(X)	(X)	3.05	3.05	592.4	275.0
Rural part .....	(R)	1 041	(X)	(X)	446	(X)	(X)	10.81	9.88	105.3	45.1
West Cocalico township, Lancaster County .....	(U/R)	6 967	5 521	4 948	2 383	1 890	1 582	27.63	27.58	252.6	86.4
Urban part .....	(U)	4 193	(X)	(X)	1 446	(X)	(X)	6.52	6.52	643.6	221.9
Rural part .....	(R)	2 774	(X)	(X)	937	(X)	(X)	21.11	21.07	131.7	44.5
West Conshohocken borough, Montgomery County .....	(U)	1 446	1 294	1 516	633	491	541	0.85	0.85	1 701.4	744.8
West Cornwall township, Lebanon County .....	(U/R)	1 909	1 996	1 597	944	925	716	8.73	8.72	218.9	108.2
Urban part .....	(U)	467	(X)	(X)	203	(X)	(X)	0.22	0.22	2 148.6	934.0
Rural part .....	(R)	1 442	(X)	(X)	741	(X)	(X)	8.51	8.50	169.6	87.1
West Deer township, Allegheny County .....	(U/R)	11 563	11 371	10 897	4 584	4 304	3 825	28.98	28.98	399.0	158.2
Urban part .....	(U)	7 825	(X)	(X)	3 020	(X)	(X)	7.17	7.17	1 091.1	421.1
Rural part .....	(R)	3 738	(X)	(X)	1 564	(X)	(X)	21.81	21.81	171.4	71.7
West Donegal township, Lancaster County .....	(U/R)	6 539	5 605	4 862	2 560	1 631	1 332	15.57	15.57	420.1	164.5
Urban part .....	(U)	5 599	(X)	(X)	2 261	(X)	(X)	9.95	9.95	562.9	227.3
Rural part .....	(R)	940	(X)	(X)	299	(X)	(X)	5.62	5.62	167.3	53.2
West Earl township, Lancaster County .	(U/R)	6 766	6 434	5 552	2 283	2 033	1 679	18.00	17.64	383.5	129.4
Urban part .....	(U)	4 189	(X)	(X)	1 532	(X)	(X)	3.65	3.65	1 147.6	419.7
Rural part .....	(R)	2 577	(X)	(X)	751	(X)	(X)	14.35	13.99	184.1	53.7
West Easton borough, Northampton County .....	(U)	1 152	1 163	1 033	482	457	409	0.31	0.31	3 678.9	1 539.3
West Elizabeth borough, Allegheny County .....	(U)	565	634	808	279	271	312	0.20	0.20	2 764.6	1 365.2
Westfall township, Pike County .....	(U/R)	2 430	2 106	1 825	1 097	1 039	833	31.00	30.43	79.8	36.0
Urban part .....	(U)	643	(X)	(X)	291	(X)	(X)	0.38	0.38	1 681.4	760.9
Rural part .....	(R)	1 787	(X)	(X)	806	(X)	(X)	30.62	30.05	59.5	26.8
West Fallowfield township, Chester County .....	(R)	2 485	2 342	2 122	858	792	682	18.07	18.07	137.5	47.5
West Fallowfield township, Crawford County .....	(R)	659	693	650	311	299	271	11.67	11.54	57.1	26.9
Westfield borough, Tioga County .....	(R)	1 190	1 119	1 268	551	530	529	1.04	1.04	1 148.8	531.9
Westfield township, Tioga County .....	(R)	849	1 022	1 100	377	415	432	23.70	23.70	35.8	15.9
West Finley township, Washington County .....	(R)	951	972	964	374	376	341	39.12	39.12	24.3	9.6
West Franklin township, Armstrong County .....	(U/R)	1 935	2 008	1 863	804	758	677	26.28	26.28	73.6	30.6
Urban part .....	(U)	260	(X)	(X)	99	(X)	(X)	0.36	0.36	725.2	276.1
Rural part .....	(R)	1 675	(X)	(X)	705	(X)	(X)	25.92	25.92	64.6	27.2
West Goshen CDP, Chester County ...	(U)	8 472	8 948	7 998	3 376	3 431	2 932	3.18	3.18	2 663.7	1 061.5
West Goshen township, Chester County .....	(U)	20 495	18 082	16 164	7 703	6 802	5 719	12.03	11.92	1 719.6	646.3
West Grove borough, Chester County .	(U)	2 652	2 128	1 820	889	780	667	0.63	0.63	4 177.6	1 400.4
West Hanover township, Dauphin County .....	(U/R)	6 505	6 125	6 115	2 584	2 250	2 011	23.39	23.39	278.1	110.5
Urban part .....	(U)	3 676	(X)	(X)	1 491	(X)	(X)	6.06	6.05	607.3	246.3
Rural part .....	(R)	2 829	(X)	(X)	1 093	(X)	(X)	17.34	17.34	163.2	63.1
West Hazleton borough, Luzerne County .....	(U/R)	3 542	4 136	4 871	1 834	1 999	2 139	1.55	1.55	2 281.0	1 181.1
Urban part .....	(U)	3 542	(X)	(X)	1 834	(X)	(X)	0.73	0.73	4 826.0	2 498.8
Rural part .....	(R)	-	(X)	(X)	-	(X)	(X)	0.82	0.82	-	-

**Table 6. Population and Housing Units: 1980 to 2000; and Area Measurements and Density: 2000—Con.**

[For information concerning historical counts, see "User Notes." A place or place part is designated as (U) if it has entirely urban land area, as (R) if it has entirely rural land area, or as (U/R) if it has both urban land area and rural land area. An entity shown as entirely urban (U) may have rural water area, which is not included in the total area shown. An entity with land area rounding to less than 0.01 in square miles (shown as "-") has a small amount of land area in square meters (less than 12,949 square meters). Density computed using land area. For information on nonsampling error and definitions, see text]

State Place and [in Selected States] County Subdivision	2000 urban (U) or rural (R) land area	Population			Housing units			2000 area measurements in square miles		2000 average per square mile	
		2000	1990	1980	2000	1990	1980	Total area	Land area	Population	Housing units
<b>The State—Con.</b>											
West Hemlock township, Montour County .....	(R)	489	402	365	182	144	123	7.73	7.73	63.2	23.5
West Hempfield township, Lancaster County .....	(U/R)	15 128	12 942	8 239	5 542	4 639	2 869	20.93	18.86	802.3	293.9
Urban part .....	(U)	14 163	(X)	(X)	5 166	(X)	(X)	12.34	12.31	1 150.5	419.6
Rural part .....	(R)	965	(X)	(X)	376	(X)	(X)	8.59	6.54	147.4	57.5
West Hills CDP, Armstrong County .....	(U/R)	1 229	1 240	(X)	517	473	(X)	3.52	3.31	371.8	156.4
Urban part .....	(U)	1 004	(X)	(X)	417	(X)	(X)	1.87	1.87	536.6	222.9
Rural part .....	(R)	225	(X)	(X)	100	(X)	(X)	1.64	1.43	156.9	69.7
West Homestead borough, Allegheny County .....	(U)	2 197	2 495	3 128	1 106	1 218	1 273	0.91	0.91	2 408.9	1 212.7
West Keating township, Clinton County .....	(R)	42	34	43	168	107	130	38.56	38.23	1.1	4.4
West Kittanning borough, Armstrong County .....	(U)	1 199	1 253	1 591	572	569	651	0.40	0.40	3 029.6	1 445.3
West Lampeter township, Lancaster County .....	(U/R)	13 145	9 865	6 836	5 467	4 109	2 539	16.43	16.43	800.0	332.7
Urban part .....	(U)	11 556	(X)	(X)	4 939	(X)	(X)	8.29	8.29	1 393.5	595.6
Rural part .....	(R)	1 589	(X)	(X)	528	(X)	(X)	8.14	8.14	195.3	64.9
West Lawn borough, Berks County .....	(U)	1 597	1 606	1 686	730	729	733	0.21	0.21	7 428.8	3 395.8
West Lebanon township, Lebanon County .....	(U)	836	872	887	346	347	343	0.41	0.40	2 079.5	860.7
West Leechburg borough, Westmoreland County .....	(U/R)	1 290	1 359	1 395	573	580	492	1.00	0.93	1 388.3	616.7
Urban part .....	(U)	1 290	(X)	(X)	573	(X)	(X)	0.93	0.93	1 389.4	617.2
Rural part .....	(R)	-	(X)	(X)	-	(X)	(X)	0.07	-	-	-
West Liberty borough, Butler County ..	(R)	325	282	301	123	122	131	3.95	3.91	83.1	31.4
West Mahanoy township, Schuylkill County .....	(U/R)	6 166	3 606	3 934	1 503	1 553	1 555	10.47	10.40	592.7	144.5
Urban part .....	(U)	5 335	(X)	(X)	1 082	(X)	(X)	2.48	2.45	2 179.7	442.1
Rural part .....	(R)	831	(X)	(X)	421	(X)	(X)	7.99	7.96	104.4	52.9
West Mahoning township, Indiana County .....	(R)	1 128	1 032	824	357	315	268	29.37	29.37	38.4	12.2
West Manchester township, York County .....	(U/R)	17 035	14 369	12 728	7 417	6 022	4 739	20.06	20.05	849.5	369.9
Urban part .....	(U)	16 022	(X)	(X)	7 008	(X)	(X)	9.98	9.98	1 606.1	702.5
Rural part .....	(R)	1 013	(X)	(X)	409	(X)	(X)	10.09	10.08	100.5	40.6
West Manheim township, York County ..	(U/R)	4 865	4 590	3 688	1 745	1 549	1 175	20.13	19.48	249.8	89.6
Urban part .....	(U)	1 883	(X)	(X)	668	(X)	(X)	2.41	2.41	782.0	277.4
Rural part .....	(R)	2 982	(X)	(X)	1 077	(X)	(X)	17.72	17.07	174.7	63.1
West Marlborough township, Chester County .....	(R)	859	874	941	375	374	355	17.13	17.13	50.1	21.9
West Mayfield borough, Beaver County .....	(U)	1 187	1 312	1 712	499	625	641	0.78	0.78	1 514.8	636.8
West Mead township, Crawford County .....	(U/R)	5 227	5 401	5 590	2 184	2 132	2 105	18.56	18.22	286.9	119.9
Urban part .....	(U)	3 606	(X)	(X)	1 508	(X)	(X)	4.93	4.92	732.5	306.3
Rural part .....	(R)	1 621	(X)	(X)	676	(X)	(X)	13.63	13.29	121.9	50.8
West Middlesex borough, Mercer County .....	(R)	929	982	1 064	398	410	440	0.95	0.95	981.8	420.6
West Middletown borough, Washington County .....	(R)	144	166	215	69	79	85	0.41	0.41	353.9	169.6
West Mifflin borough, Allegheny County .....	(U)	22 464	23 644	26 322	9 966	9 948	9 636	14.16	14.16	1 586.2	703.7
Westmont borough, Cambria County ..	(U)	5 523	5 789	6 113	2 376	2 413	2 342	2.37	2.37	2 330.0	1 002.4
West Nantmeal township, Chester County .....	(R)	2 031	1 958	1 766	745	659	521	13.47	13.42	151.4	55.5
West Newton borough, Westmoreland County .....	(U)	3 083	3 152	3 387	1 410	1 453	1 484	1.13	1.13	2 717.5	1 242.8
West Norriton township, Montgomery County .....	(U/R)	14 901	15 209	14 034	6 890	6 568	4 904	6.16	5.86	2 543.9	1 176.3
Urban part .....	(U)	14 901	(X)	(X)	6 890	(X)	(X)	5.72	5.71	2 607.7	1 205.7
Rural part .....	(R)	-	(X)	(X)	-	(X)	(X)	0.45	0.14	-	-
West Norriton CDP, Montgomery County .....	(U/R)	14 901	15 209	14 034	6 890	6 568	4 904	6.16	5.86	2 543.9	1 176.3
Urban part .....	(U)	14 901	(X)	(X)	6 890	(X)	(X)	5.72	5.71	2 607.7	1 205.7
Rural part .....	(R)	-	(X)	(X)	-	(X)	(X)	0.45	0.14	-	-
West Nottingham township, Chester County .....	(U/R)	2 634	2 183	2 030	1 007	805	674	13.91	13.87	189.9	72.6
Urban part .....	(U)	746	(X)	(X)	287	(X)	(X)	1.05	1.05	709.1	272.8
Rural part .....	(R)	1 888	(X)	(X)	720	(X)	(X)	12.85	12.82	147.3	56.2
Westover borough, Clearfield County ..	(R)	458	446	517	182	182	196	2.75	2.75	166.7	66.3
West Penn township, Schuylkill County .....	(R)	3 852	3 693	3 388	1 607	1 493	1 167	58.20	57.98	66.4	27.7
West Pennsboro township, Cumberland County .....	(U/R)	5 263	4 945	4 329	2 016	1 802	1 424	30.49	30.49	172.6	66.1
Urban part .....	(U)	682	(X)	(X)	280	(X)	(X)	1.06	1.06	640.8	263.1
Rural part .....	(R)	4 581	(X)	(X)	1 736	(X)	(X)	29.42	29.42	155.7	59.0

**Table 6. Population and Housing Units: 1980 to 2000; and Area Measurements and Density: 2000—Con.**

[For information concerning historical counts, see "User Notes." A place or place part is designated as (U) if it has entirely urban land area, as (R) if it has entirely rural land area, or as (U/R) if it has both urban land area and rural land area. An entity shown as entirely urban (U) may have rural water area, which is not included in the total area shown. An entity with land area rounding to less than 0.01 in square miles (shown as "-") has a small amount of land area in square meters (less than 12,949 square meters). Density computed using land area. For information on nonsampling error and definitions, see text]

State Place and [in Selected States] County Subdivision	2000 urban (U) or rural (R) land area	Population			Housing units			2000 area measurements in square miles		2000 average per square mile	
		2000	1990	1980	2000	1990	1980	Total area	Land area	Population	Housing units
<b>The State—Con.</b>											
West Perry township, Snyder County . . .	(R)	1 038	969	849	462	401	335	26.40	26.40	39.3	17.5
West Pikeland township, Chester County . . . . .	(U/R)	3 551	2 323	1 536	1 240	837	545	9.99	9.97	356.3	124.4
Urban part . . . . .	(U)	1 884	(X)	(X)	644	(X)	(X)	2.11	2.10	899.1	307.3
Rural part . . . . .	(R)	1 667	(X)	(X)	596	(X)	(X)	7.87	7.87	211.8	75.7
West Pike Run township, Washington County . . . . .	(U/R)	1 925	1 818	2 034	824	749	757	16.29	16.29	118.2	50.6
Urban part . . . . .	(U)	132	(X)	(X)	60	(X)	(X)	0.01	0.01	25 852.9	11 751.3
Rural part . . . . .	(R)	1 793	(X)	(X)	764	(X)	(X)	16.28	16.28	110.1	46.9
West Pittston borough, Luzerne County . . . . .	(U)	5 072	5 590	5 980	2 381	2 411	2 347	0.82	0.82	6 199.1	2 910.1
West Pottsgrove township, Montgomery County . . . . .	(U)	3 815	3 829	4 208	1 606	1 500	1 534	2.35	2.35	1 622.0	682.8
West Providence township, Bedford County . . . . .	(U/R)	3 323	3 233	3 361	1 590	1 514	1 426	38.91	38.48	86.4	41.3
Urban part . . . . .	(U)	1 358	(X)	(X)	620	(X)	(X)	1.25	1.25	1 084.1	494.9
Rural part . . . . .	(R)	1 965	(X)	(X)	970	(X)	(X)	37.65	37.23	52.8	26.1
West Reading borough, Berks County . .	(U)	4 049	4 142	4 507	1 783	1 778	1 747	0.57	0.57	7 079.6	3 117.5
West Rockhill township, Bucks County .	(U/R)	4 233	4 518	3 776	1 701	1 684	1 328	16.38	16.30	259.7	104.4
Urban part . . . . .	(U)	1 465	(X)	(X)	625	(X)	(X)	2.67	2.67	548.5	234.0
Rural part . . . . .	(R)	2 768	(X)	(X)	1 076	(X)	(X)	13.71	13.63	203.1	79.0
West Sadsbury township, Chester County . . . . .	(U/R)	2 444	2 160	1 728	818	690	532	10.67	10.67	229.1	76.7
Urban part . . . . .	(U)	1 274	(X)	(X)	424	(X)	(X)	3.96	3.96	321.7	107.1
Rural part . . . . .	(R)	1 170	(X)	(X)	394	(X)	(X)	6.71	6.71	174.4	58.7
West St. Clair township, Bedford County . . . . .	(R)	1 647	1 543	1 251	681	622	472	29.96	29.96	55.0	22.7
West Salem township, Mercer County .	(U/R)	3 565	3 547	3 862	1 441	1 330	1 262	37.01	37.00	96.3	38.9
Urban part . . . . .	(U)	569	(X)	(X)	181	(X)	(X)	0.62	0.62	922.2	293.4
Rural part . . . . .	(R)	2 996	(X)	(X)	1 260	(X)	(X)	36.40	36.38	82.3	34.6
West Shenango township, Crawford County . . . . .	(R)	541	496	474	288	362	420	8.88	6.81	79.5	42.3
West Sunbury borough, Butler County . .	(R)	104	177	203	47	73	84	0.10	0.10	1 021.8	461.8
West Taylor township, Cambria County . . . . .	(U/R)	862	995	1 150	392	407	406	5.99	5.87	146.9	66.8
Urban part . . . . .	(U)	340	(X)	(X)	149	(X)	(X)	0.35	0.35	960.6	421.0
Rural part . . . . .	(R)	522	(X)	(X)	243	(X)	(X)	5.64	5.52	94.6	44.1
Westtown township, Chester County . . .	(U/R)	10 352	9 937	6 774	3 795	3 279	2 028	8.75	8.73	1 185.5	434.6
Urban part . . . . .	(U)	10 273	(X)	(X)	3 762	(X)	(X)	7.83	7.83	1 311.6	480.3
Rural part . . . . .	(R)	79	(X)	(X)	33	(X)	(X)	0.92	0.90	87.8	36.7
West View borough, Allegheny County . . . . .	(U)	7 277	7 734	7 648	3 304	3 352	3 031	1.01	1.01	7 210.8	3 273.9
West Vincent township, Chester County . . . . .	(U/R)	3 170	2 262	1 992	1 121	846	686	17.78	17.75	178.6	63.2
Urban part . . . . .	(U)	32	(X)	(X)	12	(X)	(X)	0.03	0.03	1 190.8	446.6
Rural part . . . . .	(R)	3 138	(X)	(X)	1 109	(X)	(X)	17.76	17.72	177.1	62.6
West Wheatfield township, Indiana County . . . . .	(R)	2 375	2 370	2 699	967	913	924	31.96	31.61	75.1	30.6
West Whiteland township, Chester County . . . . .	(U)	16 499	12 403	9 581	6 748	4 900	3 158	12.98	12.96	1 273.0	520.7
West Wyoming borough, Luzerne County . . . . .	(U/R)	2 833	3 117	3 288	1 240	1 262	1 176	3.63	3.63	780.2	341.5
Urban part . . . . .	(U)	2 196	(X)	(X)	959	(X)	(X)	1.06	1.06	2 065.6	902.1
Rural part . . . . .	(R)	637	(X)	(X)	281	(X)	(X)	2.57	2.57	248.0	109.4
West Wyomissing CDP, Berks County . .	(U)	3 016	3 097	(X)	1 411	1 331	(X)	0.66	0.66	4 565.0	2 135.7
West York borough, York County . . . . .	(U)	4 321	4 283	4 526	2 010	2 003	1 943	0.49	0.49	8 759.7	4 074.8
Wetmore township, McKean County . . .	(U/R)	1 721	1 745	1 924	894	850	882	79.00	79.00	21.8	11.3
Urban part . . . . .	(U)	78	(X)	(X)	34	(X)	(X)	0.10	0.10	774.2	337.5
Rural part . . . . .	(R)	1 643	(X)	(X)	860	(X)	(X)	78.90	78.90	20.8	10.9
Wharton township, Fayette County . . . .	(R)	4 145	3 390	3 305	1 750	1 507	1 392	92.05	91.89	45.1	19.0
Wharton township, Potter County . . . . .	(R)	91	70	104	484	415	448	61.80	61.80	1.5	7.8
Wheatfield township, Perry County . . . .	(R)	3 329	3 097	2 376	1 283	1 153	903	21.08	20.91	159.2	61.4
Wheatland borough, Mercer County . . .	(U)	748	766	1 132	379	376	458	0.88	0.88	847.8	429.6
Whitaker borough, Allegheny County . . .	(U)	1 338	1 416	1 615	620	617	622	0.30	0.30	4 427.0	2 051.4
White township, Beaver County . . . . .	(U)	1 434	1 610	1 870	667	703	745	0.72	0.72	1 978.1	920.1
White township, Cambria County . . . . .	(R)	813	553	535	490	266	314	22.61	20.19	40.3	24.3
White township, Indiana County . . . . .	(U/R)	14 034	13 788	13 177	6 553	5 777	4 840	42.87	42.57	329.6	153.9
Urban part . . . . .	(U)	9 686	(X)	(X)	4 640	(X)	(X)	7.51	7.51	1 289.3	617.6
Rural part . . . . .	(R)	4 348	(X)	(X)	1 913	(X)	(X)	35.36	35.06	124.0	54.6
White Deer township, Union County . . .	(U/R)	4 273	3 958	3 724	1 734	1 479	1 344	46.59	46.48	91.9	37.3
Urban part . . . . .	(U)	1 338	(X)	(X)	596	(X)	(X)	2.90	2.90	461.5	205.6
Rural part . . . . .	(R)	2 935	(X)	(X)	1 138	(X)	(X)	43.68	43.59	67.3	26.1
Whitehall borough, Allegheny County . .	(U)	14 444	14 451	15 143	6 519	6 346	6 147	3.28	3.28	4 397.8	1 984.9
Whitehall township, Lehigh County . . . .	(U/R)	24 896	22 779	21 538	10 744	9 762	8 513	12.79	12.57	1 981.1	855.0
Urban part . . . . .	(U)	24 689	(X)	(X)	10 668	(X)	(X)	10.45	10.43	2 367.1	1 022.8
Rural part . . . . .	(R)	207	(X)	(X)	76	(X)	(X)	2.35	2.14	96.9	35.6

**Table 6. Population and Housing Units: 1980 to 2000; and Area Measurements and Density: 2000—Con.**

[For information concerning historical counts, see "User Notes." A place or place part is designated as (U) if it has entirely urban land area, as (R) if it has entirely rural land area, or as (U/R) if it has both urban land area and rural land area. An entity shown as entirely urban (U) may have rural water area, which is not included in the total area shown. An entity with land area rounding to less than 0.01 in square miles (shown as "-") has a small amount of land area in square meters (less than 12,949 square meters). Density computed using land area. For information on nonsampling error and definitions, see text]

State Place and [in Selected States] County Subdivision	2000 urban (U) or rural (R) land area	Population			Housing units			2000 area measurements in square miles		2000 average per square mile	
		2000	1990	1980	2000	1990	1980	Total area	Land area	Population	Housing units
<b>The State—Con.</b>											
White Haven borough, Luzerne County .....	(R)	1 182	1 132	1 218	515	505	513	1.22	1.20	982.1	427.9
Whiteley township, Greene County ...	(R)	754	766	726	320	285	252	31.26	31.25	24.1	10.2
Whitemarsh township, Montgomery County .....	(U)	16 702	14 876	14 985	6 372	5 722	5 137	14.61	14.61	1 143.5	436.3
White Oak borough, Allegheny County .	(U)	8 437	8 761	9 480	3 821	3 838	3 628	6.67	6.67	1 265.4	573.1
Whitfield CDP, Berks County .....	(U)	2 952	2 585	(X)	1 102	911	(X)	0.67	0.67	4 395.1	1 640.7
Whitpain township, Montgomery County .....	(U)	18 562	15 660	11 772	7 305	5 699	4 045	12.93	12.92	1 436.3	565.3
Wickerham Manor-Fisher CDP, Washington County .....	(U)	1 783	1 931	2 950	723	750	1 014	2.15	2.15	828.4	335.9
Wiconisco township, Dauphin County ..	(U/R)	1 168	1 372	1 566	530	554	576	10.08	10.08	115.9	52.6
Urban part .....	(U)	765	(X)	(X)	342	(X)	(X)	0.45	0.45	1 690.5	755.8
Rural part .....	(R)	403	(X)	(X)	188	(X)	(X)	9.63	9.63	41.9	19.5
Wilburton Number One CDP, Columbia County .....	(U/R)	248	(X)	(X)	116	(X)	(X)	0.10	0.10	2 389.3	1 117.6
Urban part .....	(U)	248	(X)	(X)	116	(X)	(X)	0.10	0.10	2 525.3	1 181.2
Rural part .....	(R)	-	(X)	(X)	-	(X)	(X)	0.01	0.01	-	-
Wilburton Number Two CDP, Columbia County .....	(R)	77	(X)	(X)	42	(X)	(X)	0.72	0.72	106.9	58.3
Wilkes-Barre city, Luzerne County ....	(U/R)	43 123	47 523	51 551	20 294	20 734	21 395	7.18	6.85	6 296.3	2 963.1
Urban part .....	(U)	43 123	(X)	(X)	20 294	(X)	(X)	6.83	6.83	6 310.6	2 969.8
Rural part .....	(R)	-	(X)	(X)	-	(X)	(X)	0.35	0.02	-	-
Wilkes-Barre township, Luzerne County .....	(U/R)	3 235	3 572	4 244	1 572	1 685	1 745	2.96	2.96	1 093.2	531.2
Urban part .....	(U)	3 235	(X)	(X)	1 572	(X)	(X)	1.81	1.81	1 784.2	867.0
Rural part .....	(R)	-	(X)	(X)	-	(X)	(X)	1.15	1.15	-	-
Wilkes-Barre Township CDP, Luzerne County .....	(U/R)	3 235	3 572	4 244	1 572	1 685	1 745	2.96	2.96	1 093.2	531.2
Urban part .....	(U)	3 235	(X)	(X)	1 572	(X)	(X)	1.81	1.81	1 784.2	867.0
Rural part .....	(R)	-	(X)	(X)	-	(X)	(X)	1.15	1.15	-	-
Wilkins township, Allegheny County ...	(U)	6 917	7 585	8 472	3 432	3 370	3 318	2.62	2.62	2 637.6	1 308.7
Wilkinsburg borough, Allegheny County .....	(U)	19 196	21 080	23 669	10 696	11 354	11 144	2.30	2.30	8 335.1	4 644.3
Wilkins Township CDP, Allegheny County .....	(U)	6 917	7 487	8 472	3 432	3 325	3 318	2.62	2.62	2 637.6	1 308.7
Williams township, Dauphin County ...	(U/R)	1 135	1 146	1 033	504	489	401	8.78	8.78	129.3	57.4
Urban part .....	(U)	657	(X)	(X)	297	(X)	(X)	0.81	0.81	814.0	368.0
Rural part .....	(R)	478	(X)	(X)	207	(X)	(X)	7.97	7.97	60.0	26.0
Williams township, Northampton County .....	(U/R)	4 470	3 982	3 843	1 738	1 504	1 338	18.72	18.39	243.0	94.5
Urban part .....	(U)	147	(X)	(X)	55	(X)	(X)	0.40	0.40	370.1	138.5
Rural part .....	(R)	4 323	(X)	(X)	1 683	(X)	(X)	18.33	17.99	240.2	93.5
Williamsburg borough, Blair County ...	(R)	1 345	1 456	1 400	583	614	591	0.37	0.37	3 599.7	1 560.3
Williamsport city, Lycoming County ....	(U/R)	30 706	31 933	33 401	13 524	13 326	13 689	9.54	8.88	3 456.3	1 522.3
Urban part .....	(U)	30 706	(X)	(X)	13 524	(X)	(X)	8.89	8.87	3 463.4	1 525.4
Rural part .....	(R)	-	(X)	(X)	-	(X)	(X)	0.65	0.02	-	-
Williamstown borough, Dauphin County .....	(U)	1 433	1 509	1 664	716	705	721	0.25	0.25	5 692.2	2 844.1
Willistown township, Chester County ..	(U/R)	10 011	9 380	8 284	3 932	3 434	2 745	18.23	18.23	549.0	215.6
Urban part .....	(U)	7 955	(X)	(X)	3 192	(X)	(X)	5.29	5.29	1 502.5	602.9
Rural part .....	(R)	2 056	(X)	(X)	740	(X)	(X)	12.94	12.94	158.9	57.2
Willow Grove CDP, Montgomery County .....	(U)	16 234	16 325	(X)	6 582	6 619	(X)	3.62	3.62	4 485.7	1 818.7
Willow Street CDP, Lancaster County .	(U/R)	7 258	5 817	(X)	3 323	2 628	(X)	5.41	5.41	1 340.9	613.9
Urban part .....	(U)	6 769	(X)	(X)	3 159	(X)	(X)	3.35	3.35	2 021.1	943.2
Rural part .....	(R)	489	(X)	(X)	164	(X)	(X)	2.06	2.06	237.0	79.5
Wilmerding borough, Allegheny County .....	(U)	2 145	2 222	2 421	1 199	1 165	1 154	0.45	0.45	4 789.7	2 677.3
Wilmington township, Lawrence County .....	(U/R)	2 760	2 467	2 561	991	873	849	20.05	20.03	137.8	49.5
Urban part .....	(U)	67	(X)	(X)	26	(X)	(X)	0.11	0.11	592.6	230.0
Rural part .....	(R)	2 693	(X)	(X)	965	(X)	(X)	19.94	19.92	135.2	48.4
Wilmington township, Mercer County ..	(U/R)	1 105	1 177	1 073	392	382	323	13.09	13.08	84.5	30.0
Urban part .....	(U)	4	(X)	(X)	2	(X)	(X)	-	-	815.3	407.6
Rural part .....	(R)	1 101	(X)	(X)	390	(X)	(X)	13.09	13.07	84.2	29.8
Wilmore borough, Cambria County ....	(U/R)	252	277	299	96	104	107	0.34	0.34	745.7	284.1
Urban part .....	(U)	205	(X)	(X)	84	(X)	(X)	0.12	0.12	1 695.4	694.7
Rural part .....	(R)	47	(X)	(X)	12	(X)	(X)	0.22	0.22	216.6	55.3
Wilmot township, Bradford County ....	(R)	1 177	1 057	995	723	642	489	44.79	43.93	26.8	16.5
Wilson borough, Northampton County .	(U)	7 682	7 830	7 564	3 345	3 325	3 101	1.24	1.24	6 185.9	2 693.5
Windber borough, Somerset County ...	(U)	4 395	4 756	5 585	2 177	2 215	2 382	2.07	2.07	2 118.8	1 049.5
Wind Gap borough, Northampton County .....	(U)	2 812	2 741	2 651	1 294	1 164	1 070	1.37	1.36	2 061.8	948.8
Windham township, Bradford County ..	(R)	967	862	800	442	389	323	32.61	32.40	29.8	13.6
Windham township, Wyoming County .	(R)	828	778	696	405	385	301	23.18	22.27	37.2	18.2

**Table 6. Population and Housing Units: 1980 to 2000; and Area Measurements and Density: 2000—Con.**

[For information concerning historical counts, see "User Notes." A place or place part is designated as (U) if it has entirely urban land area, as (R) if it has entirely rural land area, or as (U/R) if it has both urban land area and rural land area. An entity shown as entirely urban (U) may have rural water area, which is not included in the total area shown. An entity with land area rounding to less than 0.01 in square miles (shown as "—") has a small amount of land area in square meters (less than 12,949 square meters). Density computed using land area. For information on nonsampling error and definitions, see text]

State Place and [in Selected States] County Subdivision	2000 urban (U) or rural (R) land area	Population			Housing units			2000 area measurements in square miles		2000 average per square mile	
		2000	1990	1980	2000	1990	1980	Total area	Land area	Population	Housing units
<b>The State—Con.</b>											
Windsor township, Berks County .....	(U/R)	2 392	2 101	2 199	939	690	587	22.59	22.46	106.5	41.8
Urban part .....	(U)	787	(X)	(X)	236	(X)	(X)	0.59	0.59	1 336.7	400.8
Rural part .....	(R)	1 605	(X)	(X)	703	(X)	(X)	22.00	21.87	73.4	32.1
Windsor borough, York County .....	(U)	1 331	1 355	1 205	525	509	446	0.50	0.50	2 676.3	1 055.7
Windsor township, York County .....	(U/R)	12 807	9 424	8 807	5 084	3 562	3 028	27.24	27.22	470.5	186.8
Urban part .....	(U)	9 838	(X)	(X)	3 911	(X)	(X)	15.77	15.76	624.4	248.2
Rural part .....	(R)	2 969	(X)	(X)	1 173	(X)	(X)	11.47	11.47	258.9	102.3
Winfield township, Butler County .....	(U/R)	3 585	3 162	3 278	1 381	1 141	1 110	24.42	24.42	146.8	56.6
Urban part .....	(U)	807	(X)	(X)	350	(X)	(X)	1.12	1.12	720.6	312.5
Rural part .....	(R)	2 778	(X)	(X)	1 031	(X)	(X)	23.30	23.30	119.2	44.3
Winslow township, Jefferson County ..	(U/R)	2 591	2 526	2 586	1 114	993	959	45.50	45.47	57.0	24.5
Urban part .....	(U)	145	(X)	(X)	60	(X)	(X)	0.15	0.15	937.6	388.0
Rural part .....	(R)	2 446	(X)	(X)	1 054	(X)	(X)	45.34	45.32	54.0	23.3
Winterstown borough, York County ...	(R)	546	581	491	215	200	165	2.33	2.33	234.1	92.2
Wolf township, Lycoming County .....	(U/R)	2 707	2 617	2 147	1 102	1 013	799	19.57	19.57	138.3	56.3
Urban part .....	(U)	1 146	(X)	(X)	472	(X)	(X)	1.43	1.43	804.0	331.2
Rural part .....	(R)	1 561	(X)	(X)	630	(X)	(X)	18.14	18.14	86.0	34.7
Wolf Creek township, Mercer County ..	(U/R)	729	653	711	292	260	247	16.84	16.62	43.9	17.6
Urban part .....	(U)	8	(X)	(X)	4	(X)	(X)	—	—	6 932.1	3 466.0
Rural part .....	(R)	721	(X)	(X)	288	(X)	(X)	16.84	16.62	43.4	17.3
Wolfdale CDP, Washington County ...	(U/R)	2 873	2 906	(X)	1 267	1 164	(X)	2.39	2.39	1 202.9	530.5
Urban part .....	(U)	2 596	(X)	(X)	1 163	(X)	(X)	1.78	1.78	1 461.1	654.6
Rural part .....	(R)	277	(X)	(X)	104	(X)	(X)	0.61	0.61	452.8	170.0
Womelsdorf borough, Berks County ...	(U)	2 599	2 270	1 827	1 112	948	768	0.87	0.87	2 995.8	1 281.8
Wood township, Huntingdon County ...	(R)	713	727	840	383	378	333	16.43	16.43	43.4	23.3
Woodbourne CDP, Bucks County .....	(U)	3 512	2 953	(X)	1 008	829	(X)	1.22	1.22	2 882.1	827.2
Woodbury borough, Bedford County ..	(R)	269	239	267	114	95	124	0.11	0.11	2 518.5	1 067.3
Woodbury township, Bedford County ..	(R)	1 198	1 129	966	409	388	312	23.71	23.69	50.6	17.3
Woodbury township, Blair County .....	(R)	1 637	1 418	1 519	614	544	516	32.55	32.55	50.3	18.9
Woodcock borough, Crawford County ..	(R)	146	148	126	57	56	52	0.56	0.56	260.2	101.6
Woodcock township, Crawford County ..	(U/R)	2 976	2 412	2 680	1 107	988	943	33.09	32.55	91.4	34.0
Urban part .....	(U)	846	(X)	(X)	266	(X)	(X)	1.52	1.52	555.5	174.7
Rural part .....	(R)	2 130	(X)	(X)	841	(X)	(X)	31.56	31.03	68.6	27.1
Woodland Heights CDP, Venango County .....	(U/R)	1 402	1 471	1 684	612	645	648	1.74	1.65	848.4	370.4
Urban part .....	(U)	1 359	(X)	(X)	591	(X)	(X)	1.43	1.43	948.0	412.3
Rural part .....	(R)	43	(X)	(X)	21	(X)	(X)	0.31	0.22	196.4	95.9
Woodlyn CDP, Delaware County .....	(U)	10 036	10 151	(X)	4 132	4 048	(X)	1.65	1.65	6 100.8	2 511.8
Woodside CDP, Bucks County .....	(U)	2 575	2 947	(X)	799	802	(X)	1.02	1.02	2 518.7	781.5
Woodward CDP, Centre County .....	(R)	126	(X)	(X)	69	(X)	(X)	0.90	0.90	140.4	76.9
Woodward township, Clearfield County .....	(U/R)	3 550	1 621	1 852	863	712	730	22.20	22.20	159.9	38.9
Urban part .....	(U)	2 678	(X)	(X)	458	(X)	(X)	3.33	3.33	804.7	137.6
Rural part .....	(R)	872	(X)	(X)	405	(X)	(X)	18.87	18.87	46.2	21.5
Woodward township, Clinton County ..	(U/R)	2 296	2 662	2 894	1 050	1 105	1 113	18.26	17.92	128.1	58.6
Urban part .....	(U)	1 381	(X)	(X)	611	(X)	(X)	0.68	0.68	2 040.4	902.7
Rural part .....	(R)	915	(X)	(X)	439	(X)	(X)	17.59	17.25	53.1	25.5
Woodward township, Lycoming County .....	(U/R)	2 397	2 267	2 370	1 010	943	885	13.63	13.16	182.2	76.8
Urban part .....	(U)	975	(X)	(X)	440	(X)	(X)	1.43	1.40	698.1	315.1
Rural part .....	(R)	1 422	(X)	(X)	570	(X)	(X)	12.20	11.76	120.9	48.5
Worcester township, Montgomery County .....	(U/R)	7 789	4 686	4 661	3 026	1 832	1 596	16.23	16.22	480.2	186.6
Urban part .....	(U)	5 485	(X)	(X)	2 171	(X)	(X)	6.48	6.48	845.8	334.8
Rural part .....	(R)	2 304	(X)	(X)	855	(X)	(X)	9.74	9.74	236.7	87.8
Wormleysburg borough, Cumberland County .....	(U)	2 607	2 847	2 796	1 399	1 437	1 240	0.93	0.93	2 794.1	1 499.4
Worth township, Butler County .....	(R)	1 331	955	840	543	435	400	25.21	24.25	54.9	22.4
Worth township, Centre County .....	(R)	835	709	568	350	279	213	21.68	21.68	38.5	16.1
Worth township, Mercer County .....	(R)	830	906	893	329	351	333	25.02	24.77	33.5	13.3
Worthington borough, Armstrong County .....	(U)	778	713	760	319	289	293	0.56	0.56	1 380.4	566.0
Worthville borough, Jefferson County ..	(R)	85	65	87	35	32	37	0.18	0.18	463.6	190.9
Wright township, Luzerne County .....	(U/R)	5 593	4 685	4 825	2 071	1 612	1 501	13.06	13.05	428.4	158.6
Urban part .....	(U)	3 782	(X)	(X)	1 322	(X)	(X)	3.25	3.25	1 165.0	407.2
Rural part .....	(R)	1 811	(X)	(X)	749	(X)	(X)	9.81	9.81	184.6	76.4
Wrightstown township, Bucks County ..	(U/R)	2 839	2 426	2 207	986	863	780	9.96	9.93	286.0	99.3
Urban part .....	(U)	952	(X)	(X)	331	(X)	(X)	2.65	2.64	360.4	125.3
Rural part .....	(R)	1 887	(X)	(X)	655	(X)	(X)	7.31	7.29	259.0	89.9
Wrightsville borough, York County .....	(U)	2 223	2 396	2 365	1 009	983	933	0.62	0.62	3 572.8	1 621.7
Wyalusing borough, Bradford County ..	(R)	564	686	716	280	313	310	0.85	0.80	706.0	350.5
Wyalusing township, Bradford County ..	(R)	1 341	1 235	1 192	573	552	530	28.74	28.07	47.8	20.4
Wyncote CDP, Montgomery County ...	(U)	3 046	2 960	(X)	1 069	1 121	(X)	0.82	0.82	3 732.5	1 309.9

**Table 6. Population and Housing Units: 1980 to 2000; and Area Measurements and Density: 2000—Con.**

[For information concerning historical counts, see "User Notes." A place or place part is designated as (U) if it has entirely urban land area, as (R) if it has entirely rural land area, or as (U/R) if it has both urban land area and rural land area. An entity shown as entirely urban (U) may have rural water area, which is not included in the total area shown. An entity with land area rounding to less than 0.01 in square miles (shown as "-") has a small amount of land area in square meters (less than 12,949 square meters). Density computed using land area. For information on nonsampling error and definitions, see text]

State Place and [in Selected States] County Subdivision	2000 urban (U) or rural (R) land area	Population			Housing units			2000 area measurements in square miles		2000 average per square mile	
		2000	1990	1980	2000	1990	1980	Total area	Land area	Population	Housing units
<b>The State—Con.</b>											
Wyndmoor CDP, Montgomery County . . . . .	(U)	5 601	5 682	(X)	2 191	2 082	(X)	1.65	1.65	3 392.0	1 326.9
Wyoming borough, Luzerne County . . . . .	(U/R)	3 221	3 255	3 655	1 580	1 564	1 577	1.56	1.42	2 271.6	1 114.3
Urban part . . . . .	(U)	3 221	(X)	(X)	1 580	(X)	(X)	1.36	1.36	2 373.9	1 164.5
Rural part . . . . .	(R)	-	(X)	(X)	-	(X)	(X)	0.20	0.06	-	-
Wyomissing borough, Berks County . . . . .	(U)	8 587	7 332	6 551	3 539	3 196	2 712	3.82	3.82	2 246.0	925.7
Wyomissing Hills borough, Berks County . . . . .	(U)	2 568	2 469	2 150	1 011	916	726	0.71	0.71	3 606.6	1 419.9
Wysox township, Bradford County . . . . .	(R)	1 763	1 685	1 796	798	761	773	23.22	22.49	78.4	35.5
Yardley borough, Bucks County . . . . .	(U)	2 498	2 288	2 533	1 209	1 085	1 114	0.92	0.92	2 729.0	1 320.8
Yatesville borough, Luzerne County . . . . .	(U)	649	506	555	241	179	175	0.55	0.55	1 171.1	434.9
Yeadon borough, Delaware County . . . . .	(U)	11 762	11 980	11 727	4 958	5 019	4 783	1.61	1.61	7 297.1	3 075.9
Yeagertown CDP, Mifflin County . . . . .	(U/R)	1 035	1 150	1 305	449	455	483	0.47	0.47	2 221.0	963.5
Urban part . . . . .	(U)	1 024	(X)	(X)	444	(X)	(X)	0.44	0.44	2 329.6	1 010.1
Rural part . . . . .	(R)	11	(X)	(X)	5	(X)	(X)	0.03	0.03	415.9	189.0
Yoe borough, York County . . . . .	(U)	1 022	947	990	456	429	413	0.25	0.25	4 135.1	1 845.0
York city, York County . . . . .	(U)	40 862	42 192	44 619	18 534	18 407	19 314	5.26	5.20	7 852.2	3 561.6
York township, York County . . . . .	(U/R)	23 637	19 231	16 893	10 258	8 066	6 420	25.79	25.47	928.0	402.7
Urban part . . . . .	(U)	21 935	(X)	(X)	9 604	(X)	(X)	17.03	17.03	1 287.8	563.8
Rural part . . . . .	(R)	1 702	(X)	(X)	654	(X)	(X)	8.76	8.44	201.7	77.5
Yorkana borough, York County . . . . .	(U)	239	285	296	100	102	98	0.18	0.18	1 306.9	546.8
York Haven borough, York County . . . . .	(U/R)	809	758	746	305	290	263	0.34	0.32	2 531.8	954.5
Urban part . . . . .	(U)	809	(X)	(X)	305	(X)	(X)	0.30	0.30	2 734.6	1 031.0
Rural part . . . . .	(R)	-	(X)	(X)	-	(X)	(X)	0.04	0.02	-	-
York Springs borough, Adams County . . . . .	(R)	574	547	556	213	219	200	0.20	0.20	2 836.0	1 052.4
Young township, Indiana County . . . . .	(R)	1 744	1 805	2 043	805	754	770	34.85	34.84	50.1	23.1
Young township, Jefferson County . . . . .	(U/R)	1 800	1 667	1 577	756	699	628	15.53	15.53	115.9	48.7
Urban part . . . . .	(U)	118	(X)	(X)	46	(X)	(X)	0.10	0.10	1 238.9	483.0
Rural part . . . . .	(R)	1 682	(X)	(X)	710	(X)	(X)	15.43	15.43	109.0	46.0
Youngstown borough, Westmoreland County . . . . .	(U)	400	370	470	189	182	195	0.10	0.10	3 909.7	1 847.3
Youngsville borough, Warren County . . . . .	(U)	1 834	1 775	2 006	821	785	771	1.33	1.33	1 380.3	617.9
Youngwood borough, Westmoreland County . . . . .	(U)	4 138	3 372	3 749	1 601	1 573	1 588	1.84	1.84	2 249.2	870.2
Zelienople borough, Butler County . . . . .	(U/R)	4 123	4 158	3 502	2 113	1 838	1 406	2.17	2.13	1 938.1	993.3
Urban part . . . . .	(U)	4 123	(X)	(X)	2 113	(X)	(X)	2.09	2.09	1 976.8	1 013.1
Rural part . . . . .	(R)	-	(X)	(X)	-	(X)	(X)	0.08	0.04	-	-
Zerbe township, Northumberland County . . . . .	(R)	2 021	2 067	2 251	946	902	925	11.60	11.59	174.4	81.6
Zion CDP, Centre County . . . . .	(R)	2 054	1 573	(X)	759	544	(X)	13.09	13.09	156.9	58.0

**Table 7. Rank by 2000 Population and Housing Units: 1990 and 2000**

[For information concerning historical counts, see "User Notes." For information on nonsampling error and definitions, see text]

State Place [2,500 or More Population]	Population			Housing units		
	2000 rank	2000	1990	2000 rank	2000	1990
<b>The State</b> .....	<b>(X)</b>	<b>12 281 054</b>	<b>r 11 882 842</b>	<b>(X)</b>	<b>5 249 750</b>	<b>r 4 938 226</b>
Philadelphia city.....	1	1 517 550	1 585 577	1	661 958	674 899
Pittsburgh city.....	2	334 563	369 879	2	163 366	170 159
Allentown city.....	3	106 632	r 105 301	3	45 960	r 45 793
Erie city.....	4	103 717	108 718	4	44 971	45 424
Reading city.....	5	81 207	78 380	6	34 314	34 276
Scranton city.....	6	76 415	81 805	5	35 336	35 357
Bethlehem city.....	7	71 329	r 71 427	7	29 631	r 28 485
Lancaster city.....	8	56 348	55 551	9	23 024	22 468
Levittown CDP.....	9	53 966	55 362	13	19 044	18 468
Altoona city.....	10	49 523	51 881	10	21 681	22 698
Harrisburg city.....	11	48 950	52 376	8	24 314	24 590
Penn Hills CDP.....	12	46 809	51 430	11	20 355	20 439
Wilkes-Barre city.....	13	43 123	47 523	12	20 294	20 734
York city.....	14	40 862	42 192	14	18 534	18 407
State College borough.....	15	38 420	r 38 981	23	12 488	11 623
Chester city.....	16	36 854	41 856	15	14 976	16 512
Bethel Park borough.....	17	33 556	33 823	18	13 871	12 997
Mount Lebanon CDP.....	18	33 017	33 362	17	14 089	14 159
Ross Township CDP.....	19	32 551	33 482	16	14 422	14 124
Norristown borough.....	20	31 282	r 30 754	19	13 531	r 13 081
Radnor Township CDP.....	21	30 878	28 705	31	10 731	10 579
Williamsport city.....	22	30 706	31 933	20	13 524	13 326
Shaler Township CDP.....	23	29 757	30 533	24	12 334	11 830
Drexel Hill CDP.....	24	29 364	29 744	25	12 328	12 257
Municipality of Monroeville borough.....	25	29 349	29 169	21	13 159	12 644
McCandless Township CDP.....	26	29 022	28 781	27	11 697	10 933
Plum borough.....	27	26 940	25 609	33	10 624	9 289
Back Mountain CDP.....	28	26 690	(X)	35	9 997	(X)
New Castle city.....	29	26 309	28 334	26	11 709	12 463
Easton city.....	30	26 263	26 276	34	10 545	10 309
Lebanon city.....	31	24 461	24 800	29	11 220	10 996
McKeesport city.....	32	24 040	26 016	30	11 124	12 535
Johnstown city.....	33	23 906	r 28 124	22	12 802	r 14 663
Springfield CDP.....	34	23 677	24 160	39	8 800	8 604
Hazleton city.....	35	23 329	24 730	28	11 556	11 343
West Mifflin borough.....	36	22 464	23 644	37	9 966	9 948
Pottstown borough.....	37	21 859	21 831	36	9 973	9 700
Upper St. Clair CDP.....	38	20 053	19 692	52	7 091	6 806
Baldwin borough.....	39	19 999	21 923	38	8 883	8 917
Wilkesburg borough.....	40	19 196	21 080	32	10 696	11 354
Municipality of Murrysville borough.....	41	18 872	17 240	46	7 396	6 217
King of Prussia CDP.....	42	18 511	18 406	40	8 705	8 376
Carlisle borough.....	43	17 970	18 419	43	8 032	7 690
Chambersburg borough.....	44	17 862	16 647	41	8 305	7 618
West Chester borough.....	45	17 861	18 041	60	6 541	6 457
Hampton Township CDP.....	46	17 526	15 568	57	6 627	5 526
Scott Township CDP.....	47	17 288	17 118	42	8 163	7 797
Sharon city.....	48	16 328	r 17 533	47	7 388	r 7 693
Willow Grove CDP.....	49	16 234	16 325	58	6 582	6 619
Hermitage city.....	50	16 157	r 15 260	51	7 104	r 6 336
Lansdale borough.....	51	16 071	16 362	54	6 893	7 009
Greensburg city.....	52	15 889	16 318	44	7 734	7 552
Pottsville city.....	53	15 549	16 603	48	7 343	7 306
Mountain Top CDP.....	54	15 269	(X)	72	5 774	(X)
Washington city.....	55	15 268	15 864	50	7 111	7 380
Butler city.....	56	15 121	15 714	45	7 402	7 414
West Norriton CDP.....	57	14 901	15 209	55	6 890	6 568
Indiana borough.....	58	14 895	15 174	87	5 096	4 803
Phoenixville borough.....	59	14 788	15 066	56	6 793	6 623
Horsham CDP.....	60	14 779	15 051	68	5 917	6 045
New Kensington city.....	61	14 701	15 894	49	7 309	7 269
Hanover borough.....	62	14 535	14 399	53	6 982	6 622
St. Marys city.....	63	14 502	5 511	66	6 092	2 436
Whitehall borough.....	64	14 444	14 451	62	6 519	6 346
South Park Township CDP.....	65	14 340	14 292	75	5 616	5 368
Fullerton CDP.....	66	14 268	13 127	63	6 484	6 054
Dunmore borough.....	67	14 018	15 403	61	6 528	6 307
Kingston borough.....	68	13 855	14 507	59	6 555	6 570
Meadville city.....	69	13 685	14 318	67	5 985	6 150
Nether Providence Township CDP.....	70	13 456	13 229	85	5 125	5 045
Colonial Park CDP.....	71	13 259	13 777	63	6 484	6 546
Ephrata borough.....	72	13 213	12 133	74	5 672	5 047
East Norriton CDP.....	73	13 211	13 324	78	5 310	5 201
Hershey CDP.....	74	12 771	11 860	69	5 887	5 490
Ardmore CDP.....	75	12 616	12 646	73	5 711	5 567
Lower Burrell city.....	76	12 608	12 251	77	5 324	4 916
Uniontown city.....	77	12 422	12 034	65	6 320	5 881
Bloomsburg town.....	78	12 375	12 439	105	4 399	4 192
Robinson Township CDP.....	79	12 289	10 830	83	5 158	4 498
Munhall borough.....	80	12 264	13 158	71	5 780	5 835
Ferway CDP.....	81	12 188	9 072	112	4 338	3 130
Montgomeryville CDP.....	82	12 031	9 114	121	4 158	3 322
Elizabethtown borough.....	83	11 887	9 952	102	4 483	3 785
Yeadon borough.....	84	11 762	11 980	92	4 958	5 019
Aliquippa city.....	85	11 734	13 374	70	5 843	6 118
Oil City city.....	86	11 504	11 949	79	5 276	5 449
Franklin Park borough.....	87	11 364	10 109	132	3 973	3 420
Emmaus borough.....	88	11 313	11 157	82	5 186	4 870
North Versailles CDP.....	89	11 125	12 302	81	5 227	5 328
Broomall CDP.....	90	11 046	10 930	111	4 339	4 280
Lansdowne borough.....	91	11 044	11 712	90	4 999	5 115
Nanticoke city.....	92	10 955	12 267	76	5 487	5 635
Harrison Township CDP.....	93	10 934	11 763	80	5 246	5 300
Coatesville city.....	94	10 838	11 038	109	4 360	4 391
Berwick borough.....	95	10 774	10 976	91	4 992	4 890



**Table 7. Rank by 2000 Population and Housing Units: 1990 and 2000—Con.**

[For information concerning historical counts, see "User Notes." For information on nonsampling error and definitions, see text]

State Place [2,500 or More Population]	Population			Housing units		
	2000 rank	2000	1990	2000 rank	2000	1990
<b>The State—Con.</b>						
Jeannette city .....	96	10 654	11 221	84	5 139	5 159
Carnot-Moon CDP .....	97	10 637	10 187	93	4 943	4 256
Sunbury city .....	98	10 610	11 591	88	5 072	5 116
Upper Providence Township CDP .....	99	10 509	9 727	114	4 299	3 861
Brentwood borough .....	100	10 466	10 823	94	4 895	4 775
Columbia borough .....	101	10 311	10 701	98	4 595	4 452
Darby borough .....	102	10 299	11 140	130	3 999	4 042
Warren city .....	103	10 259	11 122	89	5 046	5 223
Shiloh CDP .....	104	10 192	8 245	116	4 262	3 312
Weigelstown CDP .....	105	10 117	8 665	125	4 069	3 288
Woodlyn CDP .....	106	10 036	10 151	123	4 132	4 048
Morrisville borough .....	107	10 023	9 765	113	4 313	4 185
Croydon CDP .....	108	9 993	9 967	136	3 875	3 738
Bristol borough .....	109	9 923	10 405	119	4 207	4 137
Beaver Falls city .....	110	9 920	10 687	107	4 380	4 667
East Stroudsburg borough .....	111	9 888	8 781	165	3 331	2 993
Carbondale city .....	112	9 804	10 664	100	4 527	4 489
Jefferson Hills borough .....	113	9 666	9 533	134	3 954	3 752
Swissvale borough .....	114	9 653	10 637	86	5 097	5 284
Progress CDP .....	115	9 647	9 654	99	4 569	4 524
Darby Township CDP .....	116	9 622	10 955	137	3 868	3 941
Waynesboro borough .....	117	9 614	9 578	97	4 633	4 354
Northampton borough .....	118	9 405	8 717	128	4 023	3 575
Economy borough .....	119	9 363	9 305	143	3 629	3 268
Dormont borough .....	120	9 305	9 772	115	4 287	4 321
Middletown borough .....	121	9 242	9 254	106	4 387	4 201
Bradford city .....	122	9 175	9 625	108	4 371	4 477
Lock Haven city .....	123	9 149	9 230	148	3 565	3 302
Connellsville city .....	124	9 146	9 229	104	4 434	4 210
Mechanicsburg borough .....	125	9 042	9 452	120	4 169	4 067
Lititz borough .....	126	9 029	8 280	139	3 827	3 217
Lewistown borough .....	127	8 998	9 341	101	4 515	4 476
Latrobe city .....	128	8 994	9 265	117	4 258	4 316
Quakertown borough .....	129	8 931	8 982	142	3 631	3 625
O'Hara Township CDP .....	130	8 856	9 096	158	3 381	3 377
Park Forest Village CDP .....	131	8 830	6 703	153	3 473	2 656
Perkasie borough .....	132	8 828	7 878	159	3 378	3 089
Old Forge borough .....	133	8 798	8 834	131	3 981	3 798
Harleysville CDP .....	134	8 795	7 405	183	3 196	2 625
East York CDP .....	135	8 782	8 487	138	3 843	3 621
Bellevue borough .....	136	8 770	9 126	95	4 770	4 779
Ellwood City borough .....	137	8 688	8 894	129	4 006	3 999
Monessen city .....	138	8 669	9 901	103	4 468	4 902
Collingdale borough .....	139	8 664	9 175	156	3 404	3 483
Northwest Harborscreek CDP .....	140	8 658	6 662	171	3 294	2 283
Canonsburg borough .....	141	8 607	9 200	122	4 144	4 086
Wyomissing borough .....	142	8 587	7 332	150	3 539	3 196
Castle Shannon borough .....	143	8 556	9 135	127	4 037	4 066
Clairton city .....	144	8 491	9 656	110	4 350	4 676
West Goshen CDP .....	145	8 472	8 948	160	3 376	3 431
White Oak borough .....	146	8 437	8 761	140	3 821	3 838
Pleasant Hills borough .....	147	8 397	8 884	147	3 572	3 515
Carnegie borough .....	148	8 389	9 278	118	4 249	4 478
Fairless Hills CDP .....	149	8 365	9 026	170	3 298	3 487
Village Green-Green Ridge CDP .....	150	8 279	9 026	179	3 218	3 276
Doylestown borough .....	151	8 227	8 575	126	4 055	4 100
DuBois city .....	152	8 123	8 286	133	3 956	3 858
Pittston city .....	153	8 104	9 389	135	3 902	4 029
Folsom CDP .....	154	8 072	8 173	178	3 235	3 156
Collegeville borough .....	155	8 032	4 227	419	1 438	1 312
Grove City borough .....	156	8 024	8 240	215	2 745	2 762
Shamokin city .....	157	8 009	9 184	96	4 674	4 861
Kulpsville CDP .....	158	8 005	5 183	176	3 250	2 047
Brookhaven borough .....	159	7 985	8 570	146	3 595	3 596
Glenside CDP .....	160	7 914	8 704	184	3 181	3 204
Millersville borough .....	161	7 774	8 099	246	2 469	2 324
Ambridge borough .....	162	7 769	8 133	124	4 099	4 078
Sanatoga CDP .....	163	7 734	5 534	209	2 811	2 013
Wilson borough .....	164	7 682	7 830	162	3 345	3 325
Camp Hill borough .....	165	7 636	7 831	151	3 529	3 589
Downingtown borough .....	166	7 589	7 749	182	3 197	3 157
Conshohocken borough .....	166	7 589	8 064	152	3 518	3 397
Kennedy Township CDP .....	168	7 504	7 152	193	2 980	2 683
Gattysburg borough .....	169	7 490	7 025	211	2 759	2 812
Glenolden borough .....	170	7 476	7 260	181	3 198	3 055
Hatboro borough .....	171	7 393	7 382	187	3 121	3 061
Middletown CDP .....	172	7 378	6 866	206	2 862	2 444
New Cumberland borough .....	173	7 349	7 665	155	3 417	3 410
Duquesne city .....	174	7 332	8 525	141	3 768	4 106
West View borough .....	175	7 277	7 734	169	3 304	3 352
Willow Street CDP .....	176	7 258	5 817	167	3 323	2 628
Franklin city .....	177	7 212	7 329	172	3 281	3 430
Ridley Park borough .....	178	7 196	7 592	185	3 167	3 152
Tamaqua borough .....	179	7 174	7 943	145	3 602	3 594
Palmyra borough .....	180	7 096	6 910	161	3 363	3 120
Maple Glen CDP .....	181	7 042	5 881	260	2 349	1 816
Blakely borough .....	182	7 027	7 222	190	3 010	2 928
Folcroft borough .....	183	6 978	7 506	229	2 629	2 623
Edinboro borough .....	184	6 950	7 736	272	2 242	2 030
Huntingdon borough .....	185	6 918	6 843	208	2 817	2 715
Wilkins Township CDP .....	186	6 917	7 487	154	3 432	3 325
Oakmont borough .....	187	6 911	6 961	173	3 269	3 177
Corry city .....	188	6 834	7 216	205	2 868	2 941
Forest Hills borough .....	189	6 831	7 335	180	3 203	3 159
Clifton Heights borough .....	190	6 779	7 111	203	2 883	2 836

**Table 7. Rank by 2000 Population and Housing Units: 1990 and 2000—Con.**

[For information concerning historical counts, see "User Notes." For information on nonsampling error and definitions, see text]

State Place [2,500 or More Population]	Population			Housing units		
	2000 rank	2000	1990	2000 rank	2000	1990
<b>The State—Con.</b>						
Mount Joy borough	191	6 765	6 398	198	2 957	2 628
Somerset borough	192	6 762	6 454	168	3 313	3 100
Souderton borough	193	6 730	5 957	220	2 720	2 423
Crafton borough	194	6 706	7 188	163	3 344	3 384
Stowe Township CDP	194	6 706	7 681	149	3 556	3 674
Homeacre-Lyndora CDP	196	6 685	7 511	174	3 260	3 283
Richboro CDP	197	6 678	5 332	305	2 072	1 548
Milton borough	198	6 650	6 746	191	3 000	2 806
New Brighton borough	199	6 641	6 854	192	2 999	3 116
Clearfield borough	200	6 631	6 633	166	3 326	3 233
Leacock-Leola-Bareville CDP	201	6 625	5 685	244	2 506	2 142
McKees Rocks borough	202	6 622	7 691	157	3 402	3 676
Lower Allen CDP	203	6 619	6 329	186	3 131	2 921
Prospect Park borough	204	6 594	6 764	221	2 683	2 712
Parkville CDP	205	6 593	6 014	213	2 751	2 454
Catasauqua borough	206	6 588	6 662	214	2 747	2 625
Audubon CDP	207	6 549	6 328	248	2 457	2 459
Feasterville-Trevose CDP	208	6 525	6 696	225	2 650	2 690
Plymouth borough	209	6 507	7 134	174	3 260	3 318
Taylor borough	210	6 475	6 941	204	2 872	2 828
Ambler borough	211	6 426	6 609	230	2 605	2 629
Linglestown CDP	212	6 414	5 862	234	2 587	2 156
South Williamsport borough	213	6 412	6 496	202	2 884	2 732
North Braddock borough	214	6 410	7 036	176	3 250	3 347
Bellefonte borough	215	6 395	6 358	199	2 953	2 772
Blue Bell CDP	215	6 395	6 091	245	2 503	2 371
Mount Carmel borough	217	6 390	7 196	143	3 629	3 725
Greenville borough	218	6 380	6 734	218	2 723	2 859
Lionville-Marchwood CDP	219	6 298	6 468	226	2 645	2 548
Monaca borough	220	6 286	6 739	201	2 892	2 772
Punxsutawney borough	221	6 271	6 782	189	3 042	3 111
Archbald borough	222	6 220	6 291	233	2 594	2 458
Dickson City borough	223	6 205	6 276	200	2 913	2 795
Clarion borough	224	6 185	6 457	279	2 192	1 917
Swarthmore borough	225	6 170	6 157	307	2 064	2 115
Red Lion borough	226	6 149	6 130	217	2 729	2 572
Titusville city	227	6 146	6 434	216	2 742	2 746
Coraopolis borough	228	6 131	6 747	188	3 119	3 263
Turtle Creek borough	229	6 076	6 556	195	2 969	3 067
Trooper CDP	230	6 061	5 137	294	2 107	1 777
Farrell city	231	6 050	6 835	212	2 752	3 027
Nazareth borough	232	6 023	5 713	222	2 658	2 546
Norwood borough	233	5 985	6 162	258	2 363	2 267
Exeter borough	234	5 955	5 691	227	2 641	2 255
Steelton borough	235	5 858	5 152	241	2 533	2 302
Sayre borough	236	5 813	5 791	219	2 722	2 602
Stroudsburg borough	237	5 756	5 312	228	2 630	2 550
Arnold city	238	5 667	6 113	194	2 976	3 022
Donora borough	239	5 653	5 928	197	2 958	2 957
Enola CDP	240	5 627	5 961	243	2 514	2 419
Shenandoah borough	241	5 624	6 221	164	3 339	3 440
Lewisburg borough	242	5 620	5 785	329	1 938	1 855
Hellertown borough	243	5 606	5 662	236	2 570	2 476
Wyndmoor CDP	244	5 601	5 682	280	2 191	2 082
Plymouth Meeting CDP	245	5 593	6 241	265	2 285	2 629
Shippensburg borough	246	5 586	5 331	231	2 602	2 366
Moosic borough	247	5 575	5 397	276	2 206	2 157
Schuylkill Haven borough	248	5 548	5 610	239	2 551	2 491
Lehighton borough	249	5 537	5 914	240	2 546	2 469
Media borough	250	5 533	5 957	196	2 966	3 023
Tyrone borough	251	5 528	5 743	237	2 567	2 524
Westmont borough	252	5 523	5 789	256	2 376	2 413
Oreland CDP	253	5 509	5 695	291	2 115	2 120
Sharon Hill borough	254	5 468	5 771	270	2 246	2 251
Vandergrift borough	255	5 455	5 904	210	2 772	2 852
Fox Chapel borough	256	5 436	5 319	325	1 942	1 887
Paoli CDP	257	5 425	5 603	247	2 468	2 229
Stonybrook-Wilshire CDP	258	5 414	4 887	286	2 155	1 840
Selinsgrove borough	259	5 383	5 384	333	1 912	1 839
Penn Wynne CDP	260	5 382	5 807	292	2 113	2 289
Holidaysburg borough	261	5 368	5 624	252	2 392	2 395
Bridgeville borough	262	5 341	5 445	223	2 656	2 617
Sugarcreek borough	263	5 331	5 532	271	2 245	2 230
Bangor borough	264	5 319	5 383	269	2 249	2 253
Avalon borough	265	5 294	5 784	207	2 845	2 869
California borough	266	5 274	5 748	298	2 092	2 038
Kennett Square borough	267	5 273	5 218	322	1 967	1 984
Paxtonia CDP	268	5 254	4 862	281	2 188	2 032
Palmerton borough	269	5 248	5 394	257	2 365	2 254
Boothwyn CDP	270	5 206	5 069	290	2 126	2 099
Swoyersville borough	271	5 157	5 630	259	2 356	2 334
Arlington Heights CDP	272	5 132	4 768	288	2 131	2 015
Clarks Summit borough	273	5 126	5 433	267	2 273	2 201
New Holland borough	274	5 092	4 484	285	2 159	1 885
West Pittston borough	275	5 072	5 590	254	2 381	2 411
Kutztown borough	276	5 067	4 704	326	1 940	1 805
Devon-Berwyn CDP	276	5 067	5 019	311	2 035	1 935
Birdsboro borough	278	5 064	4 222	332	1 927	1 634
Shillington borough	279	5 059	5 062	262	2 321	2 256
Glassport borough	280	4 993	5 582	251	2 405	2 508
Tarentum borough	280	4 993	5 674	238	2 556	2 649
Edwardsville borough	282	4 984	5 399	234	2 587	2 553
Olyphant borough	283	4 978	5 222	254	2 381	2 229
Spry CDP	284	4 903	4 271	277	2 204	1 905
Danville borough	285	4 897	5 165	242	2 523	2 461

**Table 7. Rank by 2000 Population and Housing Units: 1990 and 2000—Con.**

[For information concerning historical counts, see "User Notes." For information on nonsampling error and definitions, see text]

State Place [2,500 or More Population]	Population			Housing units		
	2000 rank	2000	1990	2000 rank	2000	1990
<b>The State—Con.</b>						
Honesdale borough	286	4 874	4 972	249	2 414	2 313
Charleroi borough	287	4 871	5 014	223	2 656	2 637
Shanor-Northvue CDP	288	4 825	3 517	297	2 093	1 364
Jim Thorpe borough	289	4 804	5 048	278	2 193	2 098
Kittanning borough	290	4 787	5 120	268	2 251	2 391
Manheim borough	291	4 784	5 011	303	2 075	2 104
Montoursville borough	292	4 777	4 983	284	2 169	2 098
Beaver borough	293	4 775	5 028	264	2 297	2 365
Scottdale borough	294	4 772	5 184	275	2 214	2 289
Salunga-Landisville CDP	295	4 771	4 239	353	1 780	1 580
Monongahela city	296	4 761	4 928	253	2 382	2 419
Schlusser CDP	297	4 750	4 728	308	2 039	1 859
Mount Pleasant borough	298	4 728	4 787	274	2 227	2 189
McMurray CDP	299	4 726	4 082	383	1 612	1 384
Green Tree borough	300	4 719	4 905	314	2 026	1 969
Jessup borough	301	4 718	4 605	304	2 073	1 913
Larksville borough	302	4 694	4 700	328	1 939	1 808
Telford borough	303	4 680	4 238	320	1 977	1 768
Flourtown CDP	304	4 669	4 754	354	1 772	1 764
Mahanoy City borough	305	4 647	5 209	232	2 595	2 788
Duryea borough	306	4 634	4 869	287	2 151	2 089
Chesterbrook CDP	307	4 625	4 561	250	2 413	2 396
Fountain Hill borough	308	4 614	4 637	312	2 029	1 936
Chester Township CDP	309	4 604	5 399	357	1 754	1 879
North East borough	310	4 601	4 617	351	1 795	1 835
Ridgway borough	311	4 591	4 793	299	2 089	2 141
Forty Fort borough	312	4 579	5 049	295	2 098	2 126
Sellersville borough	313	4 564	4 479	345	1 827	1 703
Minersville borough	314	4 552	4 877	263	2 312	2 322
Annville CDP	315	4 518	4 294	393	1 556	1 442
Treasure Lake CDP	316	4 507	2 185	282	2 178	1 254
Sharpsville borough	317	4 500	4 729	315	2 016	2 041
Jersey Shore borough	318	4 482	4 353	335	1 904	1 816
Jenkintown borough	319	4 478	4 574	301	2 085	2 072
Churchville CDP	320	4 469	4 255	434	1 375	1 180
Eagleville CDP	321	4 458	3 637	501	1 136	1 069
East Petersburg borough	322	4 450	4 197	356	1 766	1 601
Slatington borough	323	4 434	4 678	340	1 867	1 849
Windber borough	324	4 395	4 756	283	2 177	2 215
Bryn Mawr CDP	325	4 382	3 271	410	1 481	1 498
Baden borough	326	4 377	5 074	318	1 986	2 181
Bridgeport borough	327	4 371	4 287	300	2 088	1 894
Irwin borough	328	4 366	4 604	266	2 277	2 289
Frackville borough	329	4 361	4 700	296	2 094	2 049
Hummelstown borough	330	4 360	3 981	324	1 953	1 838
Tinicum Township CDP	331	4 353	4 440	339	1 876	1 796
West York borough	332	4 321	4 283	316	2 010	2 003
Oxford borough	333	4 315	3 769	346	1 825	1 613
Aldan borough	334	4 313	4 549	347	1 817	1 816
Exton CDP	335	4 267	2 550	289	2 128	1 277
Royersford borough	336	4 246	4 458	308	2 039	1 942
Gilbertsville CDP	337	4 242	3 994	372	1 668	1 519
Narberth borough	338	4 233	4 278	319	1 981	2 044
Lansford borough	339	4 230	4 583	273	2 228	2 215
Brookville borough	339	4 230	4 184	321	1 976	1 910
Port Vue borough	341	4 228	4 641	326	1 940	1 957
Northern Cambria borough	342	4 199	(X)	323	1 954	(X)
Warminster Heights CDP	343	4 191	4 310	375	1 647	1 701
Waynesburg borough	344	4 184	4 270	349	1 811	1 805
Elim CDP	345	4 175	3 861	371	1 669	1 641
Springetts Manor-Yorklyn CDP	346	4 156	3 433	495	1 161	1 095
Youngwood borough	347	4 138	3 372	387	1 601	1 573
Village Shires CDP	348	4 137	4 364	358	1 751	1 770
Kane borough	349	4 126	4 590	317	1 993	2 018
Zelienople borough	350	4 123	4 158	292	2 113	1 838
Hamburg borough	351	4 114	3 987	331	1 932	1 801
Dallastown borough	352	4 087	3 974	364	1 707	1 638
West Reading borough	353	4 049	4 142	352	1 783	1 778
Lawrence Park CDP	354	4 048	4 310	380	1 626	1 631
Akron borough	355	4 046	3 869	368	1 687	1 593
Millvale borough	356	4 028	4 341	301	2 085	2 078
Fleetwood borough	357	4 018	3 478	382	1 623	1 412
Rochester borough	358	4 014	4 156	337	1 900	1 952
Throp borough	359	4 010	4 070	348	1 813	1 688
Lemoyne borough	360	3 995	3 959	313	2 027	1 953
Mount Oliver borough	361	3 970	4 160	341	1 864	1 893
Littlestown borough	362	3 947	2 974	367	1 692	1 265
Boyetown borough	363	3 940	3 759	338	1 885	1 713
Etna borough	364	3 924	4 200	330	1 934	1 867
Sewickley borough	365	3 902	4 134	310	2 037	2 116
Chalfont borough	366	3 900	3 069	428	1 404	1 144
Newtown Grant CDP	367	3 887	2 141	396	1 545	932
Rutherford CDP	368	3 859	3 481	370	1 675	1 404
Reserve Township CDP	369	3 856	3 866	384	1 605	1 489
Springdale borough	370	3 828	3 992	350	1 802	1 846
Meridian CDP	371	3 794	3 473	400	1 524	1 287
Lawnton CDP	372	3 787	3 221	379	1 630	1 373
Ohioville borough	373	3 759	3 865	418	1 439	1 396
Laureldale borough	373	3 759	3 726	369	1 685	1 643
Greencastle borough	375	3 722	3 600	359	1 748	1 614
Northumberland borough	376	3 714	3 860	354	1 772	1 718
Ingram borough	377	3 712	3 901	374	1 650	1 679
Pitcairn borough	378	3 689	4 087	336	1 901	1 917
Fort Washington CDP	379	3 680	3 699	491	1 173	1 116
Freeland borough	380	3 643	3 909	342	1 847	1 754

**Table 7. Rank by 2000 Population and Housing Units: 1990 and 2000—Con.**

[For information concerning historical counts, see "User Notes." For information on nonsampling error and definitions, see text]

State Place [2,500 or More Population]	Population			Housing units		
	2000 rank	2000	1990	2000 rank	2000	1990
<b>The State—Con.</b>						
Wesleyville borough	381	3 617	3 655	402	1 512	1 538
Pen Argyl borough	382	3 615	3 492	406	1 506	1 438
Palmer Heights CDP	383	3 612	3 960	421	1 428	1 459
Masontown borough	384	3 611	3 759	365	1 701	1 646
Blairsville borough	385	3 607	3 595	344	1 830	1 780
Sharpsburg borough	386	3 594	3 781	334	1 911	1 864
Mifflinburg borough	386	3 594	3 480	384	1 605	1 442
Thompsonville CDP	388	3 592	3 560	469	1 254	1 235
Stowe CDP	389	3 585	3 598	405	1 507	1 406
Grantley CDP	390	3 580	3 069	533	830	846
Boalsburg CDP	391	3 578	2 206	433	1 382	853
Homestead borough	392	3 569	4 179	306	2 071	2 370
Churchill borough	393	3 566	3 883	392	1 567	1 567
Thorndale CDP	394	3 561	3 518	424	1 418	1 321
Valley Green CDP	395	3 550	3 017	440	1 355	1 072
Brackenridge borough	396	3 543	3 784	366	1 700	1 756
West Hazleton borough	397	3 542	4 136	343	1 834	1 999
Imperial-Enlow CDP	398	3 514	3 449	408	1 492	1 491
Woodbourne CDP	399	3 512	2 953	526	1 008	829
New Freedom borough	399	3 512	2 920	444	1 340	1 055
Reamstown CDP	401	3 498	2 649	487	1 194	954
Cornwall borough	402	3 486	3 231	465	1 261	1 211
Union City borough	403	3 463	3 537	422	1 422	1 477
Ford City borough	404	3 451	3 413	363	1 713	1 701
Athens borough	405	3 415	3 468	407	1 500	1 515
McChesneytown-Loyalhanna CDP	405	3 415	3 708	397	1 536	1 547
Hokendauqua CDP	407	3 411	3 413	416	1 444	1 379
Mansfield borough	407	3 411	3 538	523	1 012	976
Cornwells Heights-Eddington CDP	409	3 406	3 621	473	1 239	1 225
Centerville borough	410	3 390	3 842	414	1 455	1 638
Coplay borough	411	3 387	3 267	409	1 484	1 350
Shrewsbury borough	412	3 378	2 672	437	1 367	1 075
Linwood CDP	413	3 374	3 425	456	1 275	1 258
Harmony Township CDP	414	3 373	3 694	403	1 509	1 534
Parkeburg borough	414	3 373	2 981	449	1 321	1 155
Amity Gardens CDP	416	3 370	2 714	458	1 269	968
North Wales borough	417	3 342	3 802	448	1 330	1 515
Denver borough	418	3 332	2 861	453	1 298	1 091
Wellsboro borough	419	3 328	3 430	386	1 602	1 516
Edgewood borough	420	3 311	3 581	361	1 730	1 725
Spring City borough	421	3 305	3 433	404	1 508	1 474
Carroll Valley borough	422	3 291	1 457	465	1 261	642
Spring House CDP	423	3 290	2 782	431	1 396	1 026
Nesquehoning borough	424	3 288	3 364	388	1 599	1 527
Ashland borough	425	3 283	3 856	362	1 724	1 790
Brittany Farms-Highlands CDP	426	3 268	2 747	417	1 441	1 146
Pottsgrove CDP	427	3 266	3 122	475	1 237	1 103
St. Clair borough	428	3 254	3 524	375	1 647	1 653
Trafford borough	429	3 236	3 345	378	1 631	1 546
Wilkes-Barre Township CDP	430	3 235	3 572	391	1 572	1 685
Lima CDP	431	3 225	2 670	527	1 003	599
Wyoming borough	432	3 221	3 255	390	1 580	1 564
Trappe borough	433	3 210	2 115	442	1 351	865
Patterson Township CDP	434	3 197	3 074	447	1 332	1 331
Myerstown borough	435	3 171	3 236	445	1 339	1 232
Girard borough	436	3 164	2 879	460	1 269	1 162
Ancient Oaks CDP	437	3 161	2 663	505	1 125	857
Bedford borough	438	3 141	3 137	377	1 640	1 579
Midland borough	439	3 137	3 321	373	1 651	1 688
New Britain borough	440	3 125	2 174	530	930	828
Verona borough	441	3 124	3 260	411	1 480	1 404
Orwigsburg borough	442	3 106	2 780	481	1 217	1 162
East Greenville borough	443	3 103	3 117	491	1 173	1 135
Mechanicsville CDP	444	3 099	2 803	476	1 236	1 017
Ebensburg borough	445	3 091	3 872	412	1 474	1 643
West Newton borough	446	3 083	3 152	427	1 410	1 453
Slippery Rock borough	447	3 068	3 008	520	1 039	887
Malvern borough	448	3 059	2 944	423	1 419	1 319
Philipsburg borough	449	3 056	3 035	399	1 527	1 523
Nanty-Glo borough	450	3 054	3 190	439	1 362	1 296
Wyncote CDP	451	3 046	2 960	515	1 069	1 121
Fox Run CDP	452	3 044	2 384	517	1 057	768
Penbrook borough	452	3 044	2 791	430	1 398	1 305
Macungie borough	454	3 039	2 597	424	1 418	1 147
Towanda borough	455	3 024	3 242	413	1 459	1 464
Rothsville CDP	456	3 017	2 097	516	1 060	765
Mount Penn borough	457	3 016	2 883	446	1 335	1 303
West Wyomissing CDP	457	3 016	3 097	426	1 411	1 331
Johnsonburg borough	459	3 003	3 350	420	1 435	1 440
Gastonville CDP	460	3 002	3 090	459	1 269	1 249
Lorane CDP	461	2 994	2 580	485	1 206	967
Derry borough	462	2 991	2 950	451	1 317	1 320
Kulpmont borough	463	2 985	3 233	398	1 532	1 438
Upland borough	464	2 977	3 334	482	1 216	1 224
Summit Hill borough	465	2 974	3 332	415	1 451	1 431
Mohnton borough	466	2 963	2 484	467	1 259	1 044
Aspinwall borough	467	2 960	2 880	389	1 584	1 532
Whitfield CDP	468	2 952	2 585	507	1 102	911
Luzerne borough	468	2 952	3 206	401	1 520	1 521
Tyler Run-Queens Gate CDP	470	2 926	2 739	395	1 547	1 311
Oliver CDP	471	2 925	3 271	434	1 375	1 416
Braddock borough	472	2 912	4 682	381	1 624	2 641
Meadowood CDP	472	2 912	3 011	503	1 130	1 073
Skippack CDP	474	2 889	2 042	497	1 152	815
Reiffton CDP	475	2 888	2 522	508	1 099	996

**Table 7. Rank by 2000 Population and Housing Units: 1990 and 2000—Con.**

[For information concerning historical counts, see "User Notes." For information on nonsampling error and definitions, see text]

State Place [2,500 or More Population]	Population			Housing units		
	2000 rank	2000	1990	2000 rank	2000	1990
<b>The State—Con.</b>						
Harveys Lake borough .....	475	2 888	2 746	360	1 735	1 685
Wolfdale CDP .....	477	2 873	2 906	463	1 267	1 164
Ashley borough .....	478	2 866	3 291	432	1 386	1 433
Avon CDP .....	479	2 856	2 714	531	916	803
Avoca borough .....	480	2 851	2 897	463	1 267	1 131
Belmont CDP .....	481	2 846	3 184	443	1 350	1 360
Portage borough .....	482	2 837	3 105	437	1 367	1 380
West Wyoming borough .....	483	2 833	3 117	472	1 240	1 262
Eastlawn Gardens CDP .....	484	2 832	1 794	522	1 028	703
Leith-Hatfield CDP .....	485	2 820	2 437	499	1 143	983
North Catasauqua borough .....	486	2 814	2 867	489	1 186	1 110
Wind Gap borough .....	487	2 812	2 741	454	1 294	1 164
Lake City borough .....	488	2 811	2 519	513	1 076	921
Bressler-Enhaut-Oberlin CDP .....	489	2 809	2 860	485	1 206	1 084
Brownsville borough .....	490	2 804	3 164	394	1 550	1 541
Strasburg borough .....	491	2 800	2 568	502	1 135	1 032
Manor borough .....	492	2 796	2 627	519	1 044	978
Fayetteville CDP .....	493	2 774	3 033	498	1 147	1 178
Boiling Springs CDP .....	494	2 769	1 978	514	1 070	720
East Uniontown CDP .....	495	2 760	2 822	457	1 271	1 193
Valley View CDP .....	496	2 743	2 911	471	1 252	1 263
Mount Pocono borough .....	497	2 742	1 795	473	1 239	1 119
Pennsburg borough .....	498	2 732	2 460	512	1 078	912
Highspire borough .....	499	2 720	2 668	436	1 373	1 253
Dupont borough .....	500	2 719	2 984	441	1 354	1 316
Morton borough .....	501	2 715	2 851	484	1 209	1 219
Reynoldsville borough .....	502	2 710	2 818	477	1 233	1 258
McSherrystown borough .....	503	2 691	2 769	479	1 231	1 136
Marietta borough .....	504	2 689	2 778	493	1 168	1 144
Altamont CDP .....	504	2 689	(X)	535	329	(X)
Kenhorst borough .....	506	2 679	2 918	468	1 254	1 286
Garden View CDP .....	506	2 679	2 687	458	1 269	1 159
Bath borough .....	508	2 678	2 358	504	1 126	914
Liberty borough .....	509	2 670	2 744	494	1 162	1 144
Muncy borough .....	510	2 663	2 702	477	1 233	1 150
West Grove borough .....	511	2 652	2 128	532	889	780
Curwensville borough .....	512	2 650	2 924	468	1 254	1 263
Coudersport borough .....	512	2 650	2 854	488	1 189	1 247
Sinking Spring borough .....	514	2 639	2 467	461	1 269	1 198
Edgewood CDP .....	515	2 619	2 719	450	1 318	1 266
Weatherly borough .....	516	2 612	2 640	521	1 033	994
Wormleysburg borough .....	517	2 607	2 847	429	1 399	1 437
Hatfield borough .....	518	2 605	2 650	500	1 139	1 172
Maytown CDP .....	519	2 604	1 720	529	962	577
Womelsdorf borough .....	520	2 599	2 270	506	1 112	948
Emsworth borough .....	521	2 598	2 892	480	1 228	1 279
East Lansdowne borough .....	522	2 586	2 691	523	1 012	999
Cecil-Bishop CDP .....	523	2 585	2 701	528	992	974
Coopersburg borough .....	524	2 582	2 599	518	1 050	958
Rockledge borough .....	525	2 577	2 679	511	1 091	1 119
Woodside CDP .....	526	2 575	2 947	534	799	802
Wyomissing Hills borough .....	527	2 568	2 469	525	1 011	916
Millersburg borough .....	528	2 562	2 729	452	1 315	1 294
Dallas borough .....	529	2 557	2 567	509	1 094	1 058
Geistown borough .....	530	2 555	2 750	496	1 160	1 135
McGovern CDP .....	531	2 538	2 504	510	1 093	1 005
Emporium borough .....	532	2 526	2 513	483	1 215	1 220
Mount Union borough .....	533	2 504	2 878	455	1 288	1 373
Conneaut Lakeshore CDP .....	534	2 502	1 852	261	2 325	2 100
Bentleyville borough .....	534	2 502	2 673	490	1 174	1 269

**Table 7a. Rank by 2000 Population and Housing Units: 1990 and 2000**

[For information concerning historical counts, see "User Notes." For information on nonsampling error and definitions, see text]

State Minor Civil Division [2,500 or More Population]	Population			Housing units		
	2000 rank	2000	1990	2000 rank	2000	1990
<b>THE STATE</b>						
Philadelphia city, Philadelphia County .....	1	1 517 550	1 585 577	1	661 958	674 899
Pittsburgh city, Allegheny County .....	2	334 563	369 879	2	163 366	170 159
Allentown city, Lehigh County .....	3	106 632	105 301	3	45 960	45 793
Erie city, Erie County .....	4	103 717	108 718	4	44 971	45 424
Upper Darby township, Delaware County .....	5	81 821	81 177	6	34 322	34 115
Reading city, Berks County .....	6	81 207	78 380	7	34 314	34 276
Scranton city, Lackawanna County .....	7	76 415	81 805	5	35 336	35 357
Lower Merion township, Montgomery County .....	8	59 850	58 003	9	23 699	23 868
Bensalem township, Bucks County .....	9	58 434	56 788	10	23 535	22 713
Lancaster city, Lancaster County .....	10	56 348	55 551	11	23 024	22 468
Abington township, Montgomery County .....	11	56 103	56 358	13	22 367	22 129
Bristol township, Bucks County .....	12	55 521	57 129	16	20 486	20 073
Bethlehem city, Northampton County .....	13	52 300	52 561	15	21 089	20 233
Millcreek township, Erie County .....	14	52 129	46 820	12	22 369	19 285
Altoona city, Blair County .....	15	49 523	51 881	14	21 681	22 698
Harrisburg city, Dauphin County .....	16	48 950	52 376	8	24 314	24 590
Haverford township, Delaware County .....	17	48 498	49 848	21	18 378	18 210
Penn Hills township, Allegheny County .....	18	46 809	51 479	17	20 355	20 467
Lower Paxton township, Dauphin County .....	19	44 424	39 162	19	19 606	16 895
Middletown township, Bucks County .....	20	44 141	43 063	23	15 713	14 942
Wilkes-Barre city, Luzerne County .....	21	43 123	47 523	18	20 294	20 734
York city, York County .....	22	40 862	42 192	20	18 534	18 407
Hempfield township, Westmoreland County .....	23	40 721	42 609	22	16 799	16 100
Northampton township, Bucks County .....	24	39 384	35 406	34	13 138	11 486
State College borough, Centre County .....	25	38 420	38 981	38	12 488	11 623
Cheltenham township, Montgomery County .....	26	36 875	34 900	25	14 897	14 459
Chester city, Delaware County .....	27	36 854	41 856	24	14 976	16 512
Falls township, Bucks County .....	28	34 865	35 047	30	13 528	13 322
Manheim township, Lancaster County .....	29	33 697	28 880	32	13 434	11 009
Bethel Park borough, Allegheny County .....	30	33 556	33 823	28	13 871	12 997
Mount Lebanon township, Allegheny County .....	31	33 017	33 362	27	14 089	14 159
Lower Makefield township, Bucks County .....	32	32 681	25 083	41	11 931	8 861
Ross township, Allegheny County .....	33	32 551	33 482	26	14 422	14 124
Warminster township, Bucks County .....	34	31 383	32 832	44	11 644	11 207
Norristown borough, Montgomery County .....	35	31 282	30 754	29	13 531	13 081
Radnor township, Delaware County .....	36	30 878	28 703	50	10 731	10 580
Ridley township, Delaware County .....	37	30 791	31 169	37	12 544	12 276
Williamsport city, Lycoming County .....	38	30 706	31 933	31	13 524	13 326
Shaler township, Allegheny County .....	39	29 757	30 533	39	12 334	11 830
Municipality of Monroeville borough, Allegheny County .....	40	29 349	29 169	33	13 159	12 644
North Huntingdon township, Westmoreland County .....	41	29 123	28 158	45	11 578	10 473
Tredyffrin township, Chester County .....	42	29 062	28 028	36	12 551	11 924
McCandless township, Allegheny County .....	43	29 022	28 781	43	11 697	10 933
Plum borough, Allegheny County .....	44	26 940	25 609	52	10 624	9 289
Upper Merion township, Montgomery County .....	45	26 863	25 722	40	12 151	11 202
New Castle city, Lawrence County .....	46	26 309	28 334	42	11 709	12 463
Easton city, Northampton County .....	47	26 263	26 276	53	10 545	10 309
Upper Dublin township, Montgomery County .....	48	25 878	24 028	63	9 344	8 403
Upper Moreland township, Montgomery County .....	49	24 993	25 313	54	10 403	10 362
Whitehall township, Lehigh County .....	50	24 896	22 779	49	10 744	9 762
Lebanon city, Lebanon County .....	51	24 461	24 800	47	11 220	10 996
Horsham township, Montgomery County .....	52	24 232	21 896	64	9 269	8 599
Hampden township, Cumberland County .....	53	24 135	20 384	56	9 990	7 885
McKeesport city, Allegheny County .....	54	24 040	26 016	48	11 124	12 535
Johnstown city, Cambria County .....	55	23 906	28 124	35	12 802	14 663
Springettsbury township, York County .....	56	23 883	21 564	60	9 483	8 581
Marple township, Delaware County .....	57	23 737	23 123	70	8 797	8 433
Springfield township, Delaware County .....	58	23 677	24 160	69	8 800	8 604
York township, York County .....	59	23 637	19 231	55	10 258	8 066
Cranberry township, Butler County .....	60	23 625	14 816	72	8 724	5 449
Hazleton city, Luzerne County .....	61	23 329	24 730	46	11 556	11 343
Swatara township, Dauphin County .....	62	22 611	19 661	66	9 068	7 900
West Mifflin borough, Allegheny County .....	63	22 464	23 644	58	9 966	9 948
Lower Providence township, Montgomery County .....	64	22 390	19 351	84	7 690	6 826
Moon township, Allegheny County .....	65	22 290	19 631	65	9 200	7 857
Montgomery township, Montgomery County .....	66	22 025	12 179	78	8 053	4 825
Susquehanna township, Dauphin County .....	67	21 895	18 636	59	9 593	8 090
Pottstown borough, Montgomery County .....	68	21 859	21 831	57	9 973	9 700
Spring township, Berks County .....	69	21 805	18 899	67	8 995	7 437
East Hempfield township, Lancaster County .....	70	21 399	18 597	71	8 761	7 446
Derry township, Dauphin County .....	71	21 273	18 408	61	9 481	8 164
Bethlehem township, Northampton County .....	72	21 171	16 425	80	7 831	5 925
Exeter township, Berks County .....	73	21 161	17 260	76	8 208	6 780
Unity township, Westmoreland County .....	74	21 137	20 109	74	8 372	7 586
West Goshen township, Chester County .....	75	20 495	18 082	83	7 703	6 802
Upper St. Clair township, Allegheny County .....	76	20 053	19 692	101	7 091	6 806
Baldwin borough, Allegheny County .....	77	19 999	21 923	68	8 883	8 917
Penn township, Westmoreland County .....	78	19 591	15 945	102	7 089	5 640
Springfield township, Montgomery County .....	79	19 533	19 599	85	7 631	7 189
Lower Southampton township, Bucks County .....	80	19 276	19 860	94	7 333	7 263
Lower Macungie township, Lehigh County .....	81	19 220	16 871	89	7 405	6 171
Wilkesburg borough, Allegheny County .....	82	19 196	21 080	51	10 696	11 354
Bethlehem city, Lehigh County .....	83	19 029	18 866	73	8 542	8 252
Municipality of Murrsville borough, Westmoreland County .....	84	18 872	17 240	91	7 396	6 217
Whitpain township, Montgomery County .....	85	18 562	15 660	96	7 305	5 699
East Pennsboro township, Cumberland County .....	86	18 254	15 185	81	7 804	6 118
Newtown township, Bucks County .....	87	18 206	13 685	109	6 848	5 329
Dover township, York County .....	88	18 074	15 668	97	7 217	5 906
South Whitehall township, Lehigh County .....	89	18 028	18 261	98	7 154	6 689
Carlisle borough, Cumberland County .....	90	17 970	18 419	79	8 032	7 690

**Table 7a. Rank by 2000 Population and Housing Units: 1990 and 2000—Con.**

[For information concerning historical counts, see "User Notes." For information on nonsampling error and definitions, see text]

State Minor Civil Division [2,500 or More Population]	Population			Housing units		
	2000 rank	2000	1990	2000 rank	2000	1990
<b>THE STATE—Con.</b>						
Chambersburg borough, Franklin County .....	91	17 862	16 647	75	8 305	7 618
West Chester borough, Chester County .....	92	17 861	18 041	119	6 541	6 457
Doylestown township, Bucks County .....	93	17 619	14 510	128	6 200	4 857
Towamencin township, Montgomery County .....	94	17 597	14 167	103	7 035	5 389
Warrington township, Bucks County .....	95	17 580	12 169	125	6 314	4 458
Peters township, Washington County .....	96	17 566	14 467	127	6 221	5 105
Hampton township, Allegheny County .....	97	17 526	15 568	115	6 627	5 526
Lower Allen township, Cumberland County .....	98	17 437	15 254	121	6 520	6 117
Scott township, Allegheny County .....	99	17 288	17 118	77	8 163	7 797
Butler township, Butler County .....	100	17 185	17 625	86	7 500	7 051
West Manchester township, York County .....	101	17 035	14 369	88	7 417	6 022
Upper Chichester township, Delaware County .....	102	16 842	15 004	113	6 705	5 749
East Goshen township, Chester County .....	103	16 824	15 138	87	7 496	6 535
Palmer township, Northampton County .....	104	16 809	14 965	108	6 865	5 647
Hatfield township, Montgomery County .....	105	16 712	15 439	116	6 592	6 128
Whitemarsh township, Montgomery County .....	106	16 702	14 876	123	6 372	5 722
Uwchlan township, Chester County .....	107	16 576	12 999	135	6 030	4 743
West Whiteland township, Chester County .....	108	16 499	12 403	111	6 748	4 900
Manor township, Lancaster County .....	109	16 498	14 130	112	6 710	5 431
Buckingham township, Bucks County .....	110	16 442	9 364	140	5 861	3 283
Sharon city, Mercer County .....	111	16 328	17 533	92	7 388	7 693
Muhlenberg township, Berks County .....	112	16 305	12 636	105	6 897	5 159
Aston township, Delaware County .....	113	16 203	15 088	138	5 978	5 264
Hermitage city, Mercer County .....	114	16 157	15 260	100	7 104	6 336
Lansdale borough, Montgomery County .....	115	16 071	16 362	106	6 893	7 009
Middletown township, Delaware County .....	116	16 064	14 130	152	5 641	4 482
Plymouth township, Montgomery County .....	117	16 045	15 958	114	6 703	6 392
Greensburg city, Westmoreland County .....	118	15 889	16 318	82	7 734	7 552
Upper Southampton township, Bucks County .....	119	15 764	16 076	132	6 123	5 918
Pottsville city, Schuylkill County .....	120	15 549	16 603	93	7 343	7 306
Warwick township, Lancaster County .....	121	15 475	11 622	144	5 707	4 077
Upper Providence township, Montgomery County .....	122	15 398	9 682	157	5 545	3 498
Upper Allen township, Cumberland County .....	123	15 338	13 347	175	5 198	4 539
Washington city, Washington County .....	124	15 268	15 864	99	7 111	7 380
Coolbaugh township, Monroe County .....	125	15 205	6 756	62	9 376	7 057
Harborcreek township, Erie County .....	126	15 178	15 108	150	5 645	5 158
West Hempfield township, Lancaster County .....	127	15 128	12 942	158	5 542	4 639
Butler city, Butler County .....	128	15 121	15 714	90	7 402	7 414
West Norriton township, Montgomery County .....	129	14 901	15 209	107	6 890	6 568
Indiana borough, Indiana County .....	130	14 895	15 174	183	5 096	4 803
Phoenixville borough, Chester County .....	131	14 788	15 066	110	6 793	6 623
North Whitehall township, Lehigh County .....	132	14 731	10 827	161	5 473	4 059
Derry township, Westmoreland County .....	133	14 726	15 446	128	6 200	6 039
New Kensington city, Westmoreland County .....	134	14 701	15 894	95	7 309	7 269
Penn township, York County .....	135	14 592	11 658	151	5 643	4 540
Hanover borough, York County .....	136	14 535	14 399	104	6 982	6 622
St. Marys city, Elk County .....	137	14 502	5 511	134	6 092	2 436
Whitehall borough, Allegheny County .....	138	14 444	14 451	122	6 519	6 346
Chestnut Hill township, Monroe County .....	139	14 418	8 798	156	5 593	3 984
South Park township, Allegheny County .....	140	14 340	14 292	154	5 616	5 368
Newberry township, York County .....	141	14 332	12 003	145	5 706	4 546
Fairview township, York County .....	142	14 321	13 258	142	5 788	5 024
Upper Gwynedd township, Montgomery County .....	143	14 243	12 197	159	5 496	4 358
North Union township, Fayette County .....	144	14 140	13 910	128	6 234	5 761
Ferguson township, Centre County .....	145	14 063	9 368	146	5 699	3 789
White township, Indiana County .....	146	14 034	13 788	118	6 553	5 777
Dunmore borough, Lackawanna County .....	147	14 018	15 403	120	6 528	6 307
Stroud township, Monroe County .....	148	13 978	10 600	139	5 935	4 894
Lancaster township, Lancaster County .....	149	13 944	13 187	133	6 094	5 534
Upper Macungie township, Lehigh County .....	150	13 895	8 757	165	5 335	3 343
Kingston borough, Luzerne County .....	151	13 855	14 507	117	6 555	6 570
Elizabeth township, Allegheny County .....	152	13 839	14 712	148	5 678	5 673
Cumru township, Berks County .....	153	13 816	13 142	131	6 127	5 697
Meadville city, Crawford County .....	154	13 685	14 318	137	5 985	6 150
East Lampeter township, Lancaster County .....	155	13 556	11 999	155	5 611	4 794
Limerick township, Montgomery County .....	156	13 534	6 691	163	5 442	2 520
Salisbury township, Lehigh County .....	157	13 498	13 401	171	5 281	5 071
Nether Providence township, Delaware County .....	158	13 456	13 229	180	5 125	5 045
Hopewell township, Beaver County .....	159	13 254	13 274	153	5 636	5 459
Ephrata borough, Lancaster County .....	160	13 213	12 133	149	5 672	5 047
East Norriton township, Montgomery County .....	161	13 211	13 324	167	5 310	5 201
West Lampeter township, Lancaster County .....	162	13 145	9 865	162	5 467	4 109
Guilford township, Franklin County .....	163	13 100	11 893	179	5 130	4 372
South Middleton township, Cumberland County .....	164	12 939	10 340	169	5 302	3 939
Lower Salford township, Montgomery County .....	165	12 893	10 723	212	4 531	3 828
Windsor township, York County .....	166	12 807	9 424	184	5 084	3 562
Manchester township, York County .....	167	12 700	7 517	181	5 122	2 988
Lower Burrell city, Westmoreland County .....	168	12 608	12 251	166	5 324	4 916
Richland township, Cambria County .....	169	12 598	12 731	190	4 994	4 743
Antrim township, Franklin County .....	170	12 504	10 107	208	4 598	3 652
Uniontown city, Fayette County .....	171	12 422	12 034	124	6 320	5 881
Bloomsburg town, Columbia County .....	172	12 375	12 375	219	4 399	4 192
Robinson township, Allegheny County .....	173	12 289	10 830	177	5 158	4 498
Greene township, Franklin County .....	174	12 284	11 930	168	5 309	4 897
South Fayette township, Allegheny County .....	175	12 271	10 329	195	4 924	3 775
Munhall borough, Allegheny County .....	176	12 264	13 158	143	5 780	5 835
North Fayette township, Allegheny County .....	177	12 254	9 537	170	5 293	4 037
Hilltown township, Bucks County .....	178	12 102	10 582	223	4 370	3 659
Warwick township, Bucks County .....	179	11 977	5 915	249	4 050	1 981
Spring Garden township, York County .....	180	11 974	11 207	227	4 343	4 225

**Table 7a. Rank by 2000 Population and Housing Units: 1990 and 2000—Con.**

[For information concerning historical counts, see "User Notes." For information on nonsampling error and definitions, see text]

State Minor Civil Division [2,500 or More Population]	Population			Housing units		
	2000 rank	2000	1990	2000 rank	2000	1990
<b>THE STATE—Con.</b>						
Upper Saucon township, Lehigh County	181	11 939	9 775	245	4 117	3 360
Logan township, Blair County	182	11 925	12 381	192	4 975	4 770
Caln township, Chester County	183	11 916	11 997	211	4 535	4 268
Elizabethtown borough, Lancaster County	184	11 887	9 952	215	4 483	3 785
Yeadon borough, Delaware County	185	11 762	11 980	194	4 958	5 019
Aliquippa city, Beaver County	186	11 734	13 374	141	5 843	6 118
Newtown township, Delaware County	187	11 700	11 366	202	4 690	4 433
Rostraver township, Westmoreland County	188	11 634	11 224	196	4 920	4 622
West Deer township, Allegheny County	189	11 563	11 371	210	4 584	4 304
Washington township, Franklin County	190	11 559	11 119	198	4 840	4 355
Sandy township, Clearfield County	191	11 556	9 005	187	5 028	3 946
Franconia township, Montgomery County	192	11 523	9 236	234	4 236	2 394
Oil City city, Venango County	193	11 504	11 949	172	5 276	5 449
Middle Smithfield township, Monroe County	194	11 495	6 382	136	6 021	4 526
Center township, Beaver County	195	11 492	10 742	217	4 438	3 997
Hanover township, Luzerne County	196	11 488	12 050	164	5 338	5 106
Patton township, Centre County	197	11 420	9 971	193	4 974	4 335
Plumstead township, Bucks County	198	11 409	6 289	246	4 103	2 295
Franklin Park borough, Allegheny County	199	11 364	10 109	257	3 973	3 420
South Union township, Fayette County	200	11 337	10 223	200	4 795	4 190
Emmaus borough, Lehigh County	201	11 313	11 157	176	5 186	4 870
Lower Moreland township, Montgomery County	202	11 281	11 768	238	4 209	4 243
Lower Pottsgrove township, Montgomery County	203	11 213	8 808	244	4 127	3 175
Mount Pleasant township, Westmoreland County	204	11 153	11 341	205	4 668	4 508
North Versailles township, Allegheny County	205	11 125	12 302	174	5 227	5 328
Lansdowne borough, Delaware County	206	11 044	11 712	189	4 999	5 115
Nanticoke city, Luzerne County	207	10 955	12 267	160	5 487	5 635
Harrison township, Allegheny County	208	10 934	11 763	173	5 246	5 300
Plains township, Luzerne County	209	10 906	10 999	188	5 007	4 382
Loyalsock township, Lycoming County	210	10 876	10 644	203	4 687	4 381
Coatesville city, Chester County	211	10 838	11 038	224	4 360	4 391
West Bradford township, Chester County	212	10 775	10 406	297	3 464	3 217
Berwick borough, Columbia County	213	10 774	10 976	191	4 992	4 890
New Britain township, Bucks County	214	10 698	9 099	258	3 969	3 284
Jeannette city, Westmoreland County	215	10 654	11 221	178	5 139	5 159
North Lebanon township, Lebanon County	216	10 629	9 741	235	4 234	3 695
Coal township, Northumberland County	217	10 628	9 922	236	4 233	4 433
Sunbury city, Northumberland County	218	10 610	11 591	185	5 072	5 116
Silver Spring township, Cumberland County	219	10 592	8 369	240	4 185	3 254
Upper Providence township, Delaware County	220	10 509	9 727	229	4 299	3 861
Brentwood borough, Allegheny County	221	10 466	10 823	197	4 895	4 775
Lower Gwynedd township, Montgomery County	222	10 422	9 958	224	4 360	3 820
Westtown township, Chester County	223	10 352	9 937	271	3 795	3 279
Columbia borough, Lancaster County	224	10 311	10 701	209	4 595	4 452
Darby borough, Delaware County	225	10 299	11 140	254	3 999	4 042
Easttown township, Chester County	226	10 270	9 570	266	3 862	3 491
Warren city, Warren County	227	10 259	11 122	186	5 046	5 223
North Middleton township, Cumberland County	228	10 197	9 833	237	4 213	3 755
Fairview township, Erie County	229	10 140	7 839	276	3 711	2 674
North Strabane township, Washington County	230	10 057	8 157	242	4 156	3 186
Morrisville borough, Bucks County	231	10 023	9 765	228	4 313	4 185
Salisbury township, Lancaster County	232	10 012	8 527	347	3 112	2 704
Willistown township, Chester County	233	10 011	9 380	261	3 932	3 434
East Cocalico township, Lancaster County	234	9 954	7 809	287	3 557	2 824
Concord township, Delaware County	235	9 933	7 261	290	3 551	2 297
Bristol borough, Bucks County	236	9 923	10 405	239	4 207	4 137
Beaver Falls city, Beaver County	237	9 920	10 687	221	4 380	4 667
Richland township, Bucks County	237	9 920	8 560	264	3 877	3 344
East Stroudsburg borough, Monroe County	239	9 888	8 781	314	3 331	2 993
Lower Saucon township, Northampton County	240	9 884	8 448	262	3 915	3 169
Carbondale city, Lackawanna County	241	9 804	10 664	213	4 527	4 489
Cecil township, Washington County	242	9 756	8 948	252	4 005	3 228
Lehigh township, Northampton County	243	9 728	9 296	270	3 816	3 398
Jefferson Hills borough, Allegheny County	244	9 666	9 533	260	3 954	3 752
Swissvale borough, Allegheny County	245	9 653	10 637	182	5 097	5 284
Darby township, Delaware County	246	9 622	10 955	265	3 868	3 941
Waynesboro borough, Franklin County	247	9 614	9 578	207	4 633	4 354
Pocono township, Monroe County	248	9 607	7 529	232	4 250	3 557
Hanover township, Northampton County	249	9 563	7 176	275	3 729	2 727
Northampton borough, Northampton County	250	9 405	8 717	251	4 023	3 575
East Bradford township, Chester County	250	9 405	6 440	340	3 150	2 267
Economy borough, Beaver County	252	9 363	9 305	280	3 629	3 268
East Whiteland township, Chester County	253	9 333	8 398	299	3 460	3 001
Somerset township, Somerset County	254	9 319	8 732	277	3 699	3 296
Dormont borough, Allegheny County	255	9 305	9 772	230	4 287	4 321
Middletown borough, Dauphin County	256	9 242	9 254	220	4 387	4 201
Richland township, Allegheny County	257	9 231	8 600	295	3 508	3 201
Neshannock township, Lawrence County	258	9 216	8 373	256	3 978	3 436
Bradford city, McKean County	259	9 175	9 625	222	4 371	4 477
Lock Haven city, Clinton County	260	9 149	9 230	286	3 565	3 302
Connellsville city, Fayette County	261	9 146	9 229	218	4 434	4 210
Douglass township, Montgomery County	262	9 104	7 048	320	3 292	2 559
New Garden township, Chester County	263	9 083	5 430	388	2 831	1 778
Mechanicsburg borough, Cumberland County	264	9 042	9 452	241	4 169	4 067
Litz borough, Lancaster County	265	9 029	8 280	268	3 827	3 217
Hazle township, Luzerne County	266	9 000	9 323	253	4 002	3 836
Lewistown borough, Mifflin County	267	8 998	9 341	214	4 515	4 476
Latrobe city, Westmoreland County	268	8 994	9 265	231	4 258	4 316
Hamilton township, Franklin County	269	8 949	7 745	282	3 612	2 980
Quakertown borough, Bucks County	270	8 931	8 982	279	3 631	3 625



**Table 7a. Rank by 2000 Population and Housing Units: 1990 and 2000—Con.**

[For information concerning historical counts, see "User Notes." For information on nonsampling error and definitions, see text]

State Minor Civil Division [2,500 or More Population]	Population			Housing units		
	2000 rank	2000	1990	2000 rank	2000	1990
<b>THE STATE—Con.</b>						
Amity township, Berks County	271	8 867	6 434	316	3 323	2 422
O'Hara township, Allegheny County	272	8 856	9 096	308	3 381	3 377
Perkasie borough, Bucks County	273	8 828	7 878	309	3 378	3 089
Canton township, Washington County	274	8 826	9 256	272	3 771	3 626
Milford township, Bucks County	275	8 810	7 360	336	3 161	2 525
Old Forge borough, Lackawanna County	276	8 798	8 834	255	3 981	3 798
Dingman township, Pike County	277	8 788	4 591	147	5 689	4 181
Belleveue borough, Allegheny County	278	8 770	9 126	201	4 770	4 779
Moore township, Northampton County	279	8 673	8 418	297	3 464	3 124
Monessen city, Westmoreland County	280	8 669	9 901	216	4 468	4 902
Collingdale borough, Delaware County	281	8 664	9 175	304	3 404	3 483
South Abington township, Lackawanna County	282	8 638	6 377	349	3 062	2 225
Canonsburg borough, Washington County	283	8 607	9 200	243	4 144	4 086
Wyomissing borough, Berks County	284	8 587	7 332	291	3 539	3 196
Rapho township, Lancaster County	285	8 578	8 211	334	3 185	2 916
Castle Shannon borough, Allegheny County	286	8 556	9 135	250	4 037	4 066
Clairton city, Allegheny County	287	8 491	9 656	226	4 350	4 676
College township, Centre County	288	8 489	7 677	327	3 213	2 689
White Oak borough, Allegheny County	289	8 437	8 761	269	3 821	3 838
Forks township, Northampton County	290	8 419	5 923	338	3 159	2 259
Pleasant Hills borough, Allegheny County	291	8 397	8 884	285	3 572	3 515
Carnegie borough, Allegheny County	292	8 389	9 278	233	4 249	4 478
South Lebanon township, Lebanon County	293	8 383	7 491	354	3 030	2 465
Hamilton township, Monroe County	294	8 235	6 681	319	3 299	2 771
Upper Leacock township, Lancaster County	295	8 229	7 254	385	2 854	2 528
Doylestown borough, Bucks County	296	8 227	8 575	248	4 055	4 100
Center township, Butler County	297	8 182	6 239	296	3 482	2 436
Dallas township, Luzerne County	298	8 179	7 625	341	3 125	2 813
Lower Swatara township, Dauphin County	299	8 149	7 072	342	3 124	2 683
DuBois city, Clearfield County	300	8 123	8 286	259	3 956	3 858
Pittston city, Luzerne County	301	8 104	9 389	263	3 902	4 029
Collegetown borough, Montgomery County	302	8 032	4 227	785	1 438	1 312
Ephrata township, Lancaster County	303	8 026	7 116	398	2 747	2 322
Brighton township, Beaver County	304	8 024	7 489	382	2 875	2 544
Grove City borough, Mercer County	304	8 024	8 240	401	2 745	2 762
Shamokin city, Northumberland County	306	8 009	9 184	204	4 674	4 861
Allegheny township, Westmoreland County	307	8 002	7 895	333	3 196	2 953
South Strabane township, Washington County	308	7 987	7 676	301	3 444	3 157
Brookhaven borough, Delaware County	309	7 985	8 570	284	3 595	3 596
Ellwood City borough, Lawrence County	310	7 956	8 044	278	3 679	3 639
Mount Joy township, Lancaster County	311	7 944	6 227	371	2 947	2 213
North Codorus township, York County	312	7 915	7 565	361	2 987	2 688
Worcester township, Montgomery County	313	7 789	4 686	356	3 026	1 832
Bullskin township, Fayette County	314	7 782	7 323	329	3 206	2 809
East Huntingdon township, Westmoreland County	315	7 781	7 208	321	3 289	3 108
Millersville borough, Lancaster County	316	7 774	8 099	455	2 469	2 324
Ambridge borough, Beaver County	317	7 769	8 133	247	4 099	4 078
Solebury township, Bucks County	318	7 743	5 998	328	3 207	2 503
Lawrence township, Clearfield County	319	7 712	8 000	306	3 401	3 204
North East township, Erie County	320	7 702	6 283	408	2 691	2 516
Frankstown township, Blair County	321	7 694	7 243	353	3 036	2 807
Franklin township, Greene County	321	7 694	5 562	486	2 291	2 149
Pine township, Allegheny County	323	7 683	4 048	451	2 500	1 514
Wilson borough, Northampton County	324	7 682	7 830	311	3 345	3 325
Camp Hill borough, Cumberland County	325	7 636	7 831	292	3 529	3 589
Shenango township, Lawrence County	326	7 633	7 187	360	2 996	2 667
Conshohocken borough, Montgomery County	327	7 589	8 064	294	3 518	3 397
Downingtown borough, Chester County	327	7 589	7 749	332	3 197	3 157
Dunbar township, Fayette County	329	7 562	7 460	339	3 152	2 912
Lehman township, Pike County	330	7 515	3 055	206	4 655	3 975
Kennedy township, Allegheny County	331	7 504	7 265	362	2 980	2 726
Gettysburg borough, Adams County	332	7 490	7 025	394	2 759	2 812
Glenolden borough, Delaware County	333	7 476	7 260	331	3 198	3 055
Conemaugh township, Somerset County	334	7 452	7 737	348	3 089	3 070
Lower Windsor township, York County	335	7 405	7 051	350	3 057	2 624
Hatboro borough, Montgomery County	336	7 393	7 382	343	3 121	3 061
Washington township, Westmoreland County	337	7 384	7 725	367	2 961	2 867
North Coventry township, Chester County	338	7 381	7 506	346	3 114	2 896
New Hanover township, Montgomery County	339	7 369	5 956	421	2 615	2 076
New Cumberland borough, Cumberland County	340	7 349	7 665	303	3 417	3 410
Duquesne city, Allegheny County	341	7 332	8 525	273	3 768	4 106
Penn township, Lancaster County	342	7 312	6 760	410	2 671	2 335
West View borough, Allegheny County	343	7 277	7 734	318	3 304	3 352
Derry township, Mifflin County	344	7 256	7 650	336	3 161	3 055
Franklin city, Venango County	345	7 212	7 329	322	3 281	3 430
Ridley Park borough, Delaware County	346	7 196	7 592	335	3 167	3 152
Upper Makefield township, Bucks County	347	7 180	5 949	428	2 598	2 024
Tamaqua borough, Schuylkill County	348	7 174	7 943	283	3 602	3 594
Butler township, Luzerne County	349	7 166	6 023	398	2 747	2 146
Chartiers township, Washington County	350	7 154	7 603	373	2 938	2 964
West Brandywine township, Chester County	351	7 153	5 984	423	2 610	2 062
Kingston township, Luzerne County	352	7 145	6 763	375	2 923	2 573
Palmyra borough, Lebanon County	353	7 096	6 910	330	3 363	3 120
Perkiomen township, Montgomery County	354	7 093	3 200	412	2 556	1 240
Thornbury township, Delaware County	354	7 093	4 728	812	1 387	1 021
New Sewickley township, Beaver County	356	7 076	7 075	381	2 879	2 628
West Caln township, Chester County	357	7 054	6 143	456	2 458	2 075
Blakely borough, Lackawanna County	358	7 027	7 222	357	3 010	2 928
Chippewa township, Beaver County	359	7 021	6 988	374	2 933	2 780
Cranberry township, Venango County	360	7 014	7 256	351	3 054	2 975

**Table 7a. Rank by 2000 Population and Housing Units: 1990 and 2000—Con.**

[For information concerning historical counts, see "User Notes." For information on nonsampling error and definitions, see text]

State Minor Civil Division [2,500 or More Population]	Population			Housing units		
	2000 rank	2000	1990	2000 rank	2000	1990
<b>THE STATE—Con.</b>						
Bushkill township, Northampton County	361	6 982	5 512	459	2 406	1 883
Folcroft borough, Delaware County	362	6 978	7 506	420	2 629	2 623
Ligonier township, Westmoreland County	363	6 973	6 979	288	3 556	3 411
West Cocalico township, Lancaster County	364	6 967	5 521	464	2 383	1 890
Allegheny township, Blair County	365	6 965	7 023	386	2 847	2 832
Schuylkill township, Chester County	366	6 960	5 538	416	2 652	2 115
Edinboro borough, Erie County	367	6 950	7 736	497	2 242	2 030
Salem township, Westmoreland County	368	6 939	7 282	345	3 117	3 071
Huntingdon borough, Huntingdon County	369	6 918	6 843	390	2 817	2 715
Wilkins township, Allegheny County	370	6 917	7 585	302	3 432	3 370
Oakmont borough, Allegheny County	371	6 911	6 961	324	3 269	3 177
Upper Milford township, Lehigh County	372	6 889	6 304	435	2 576	2 222
Robeson township, Berks County	373	6 869	5 954	438	2 568	2 181
Upper Uwchlan township, Chester County	374	6 850	4 396	515	2 167	1 390
Corry city, Erie County	375	6 834	7 216	384	2 868	2 941
Forest Hills borough, Allegheny County	376	6 831	7 335	330	3 203	3 159
Buffalo township, Butler County	377	6 827	6 317	422	2 612	2 321
Indiana township, Allegheny County	378	6 809	6 024	457	2 457	2 208
Clifton Heights borough, Delaware County	379	6 779	7 111	380	2 883	2 836
Adams township, Butler County	380	6 774	3 911	446	2 544	1 418
North Londonderry township, Lebanon County	381	6 771	5 630	391	2 782	2 173
West Earl township, Lancaster County	382	6 766	6 434	487	2 283	2 033
Mount Joy borough, Lancaster County	383	6 765	6 398	369	2 957	2 628
Somerset borough, Somerset County	384	6 762	6 454	317	3 313	3 100
Bern township, Berks County	385	6 758	5 748	584	1 964	1 719
Georges township, Fayette County	386	6 752	6 525	397	2 749	2 522
Souderton borough, Montgomery County	387	6 730	5 957	407	2 720	2 423
Stowe township, Allegheny County	388	6 706	7 681	288	3 556	3 674
Crafton borough, Allegheny County	388	6 706	7 188	312	3 344	3 384
Brecknock township, Lancaster County	390	6 699	5 197	519	2 161	1 662
Middlesex township, Cumberland County	391	6 669	5 780	462	2 392	2 017
Providence township, Lancaster County	392	6 651	6 071	452	2 486	2 181
Milton borough, Northumberland County	393	6 650	6 746	358	3 000	2 806
New Brighton borough, Beaver County	394	6 641	6 854	359	2 999	3 116
Clearfield borough, Clearfield County	395	6 631	6 633	315	3 326	3 233
McKees Rocks borough, Allegheny County	396	6 622	7 691	305	3 402	3 676
Prospect Park borough, Delaware County	397	6 594	6 764	409	2 683	2 712
Catasauqua borough, Lehigh County	398	6 588	6 662	398	2 747	2 625
Washington township, Lehigh County	398	6 588	6 356	430	2 594	2 340
Cumberland township, Greene County	400	6 564	6 742	377	2 893	2 836
Maidencreek township, Berks County	401	6 553	3 397	477	2 357	1 259
East Pikeland township, Chester County	402	6 551	5 825	425	2 604	2 014
West Donegal township, Lancaster County	403	6 539	5 605	440	2 560	1 631
Polk township, Monroe County	404	6 533	4 517	389	2 824	2 246
Skippack township, Montgomery County	405	6 516	8 790	454	2 477	1 784
Plymouth borough, Luzerne County	406	6 507	7 134	325	3 260	3 318
West Hanover township, Dauphin County	407	6 505	6 125	434	2 584	2 250
Adams township, Cambria County	408	6 495	6 820	417	2 642	2 602
Taylor borough, Lackawanna County	409	6 475	6 941	383	2 872	2 828
Kennett township, Chester County	410	6 451	4 624	449	2 526	1 835
Ambler borough, Montgomery County	411	6 426	6 609	424	2 605	2 629
Bethel township, Delaware County	412	6 421	3 330	565	2 017	1 148
South Williamsport borough, Lycoming County	413	6 412	6 496	379	2 884	2 732
North Braddock borough, Allegheny County	414	6 410	7 036	326	3 250	3 347
North Cornwall township, Lebanon County	415	6 403	4 886	425	2 604	2 024
Redstone township, Fayette County	416	6 397	6 454	372	2 943	2 822
Bellefonte borough, Centre County	417	6 395	6 358	370	2 953	2 772
Mount Carmel borough, Northumberland County	418	6 390	7 196	280	3 629	3 725
Greenville borough, Mercer County	419	6 380	6 734	405	2 723	2 859
Jackson township, Lebanon County	420	6 338	5 732	453	2 478	2 010
Antis township, Blair County	421	6 328	6 176	412	2 661	2 440
Cambria township, Cambria County	422	6 323	6 357	531	2 105	2 050
Delaware township, Pike County	423	6 319	3 527	300	3 453	2 995
East Marlborough township, Chester County	424	6 317	4 781	510	2 188	1 682
Monaca borough, Beaver County	425	6 286	6 739	378	2 892	2 772
Honey Brook township, Chester County	426	6 278	5 449	523	2 134	1 802
Punxsutawney borough, Jefferson County	427	6 271	6 782	352	3 042	3 111
Sewickley township, Westmoreland County	428	6 230	6 642	411	2 669	2 680
Archbald borough, Lackawanna County	429	6 220	6 291	430	2 594	2 458
Dickson City borough, Lackawanna County	430	6 205	6 276	376	2 913	2 795
Clarion borough, Clarion County	431	6 185	6 457	506	2 192	1 917
Earl township, Lancaster County	432	6 183	5 515	526	2 126	1 656
South Huntingdon township, Westmoreland County	433	6 175	6 352	433	2 585	2 557
Swarthmore borough, Delaware County	434	6 170	6 157	550	2 064	2 115
West Mahanoy township, Schuylkill County	435	6 166	3 606	759	1 503	1 553
Tobyhanna township, Monroe County	436	6 152	4 318	130	6 199	5 671
Red Lion borough, York County	437	6 149	6 130	404	2 729	2 572
Titusville city, Crawford County	438	6 146	6 434	403	2 742	2 746
Southampton township, Franklin County	439	6 138	5 484	475	2 359	2 107
Coraopolis borough, Allegheny County	440	6 131	6 747	344	3 119	3 263
North Sewickley township, Beaver County	441	6 120	6 178	481	2 326	2 248
Spring township, Centre County	442	6 117	5 318	441	2 559	2 101
Jackson township, York County	443	6 095	6 244	473	2 364	2 177
Turtle Creek borough, Allegheny County	444	6 076	6 556	364	2 969	3 067
Upper Mount Bethel township, Northampton County	445	6 063	5 476	436	2 574	2 254
Farrell city, Mercer County	446	6 050	6 835	396	2 752	3 027
Nazareth borough, Northampton County	447	6 023	5 713	413	2 658	2 546
Marshall township, Allegheny County	448	5 996	4 010	564	2 018	1 382
Norwood borough, Delaware County	449	5 985	6 162	474	2 363	2 267
Maxatawny township, Berks County	450	5 982	5 724	817	1 384	1 270

**Table 7a. Rank by 2000 Population and Housing Units: 1990 and 2000—Con.**

[For information concerning historical counts, see "User Notes." For information on nonsampling error and definitions, see text]

State Minor Civil Division [2,500 or More Population]	Population			Housing units		
	2000 rank	2000	1990	2000 rank	2000	1990
<b>THE STATE—Con.</b>						
Jackson township, Monroe County .....	451	5 979	3 757	402	2 744	1 970
Chanceford township, York County .....	452	5 973	5 026	491	2 257	1 806
Exeter borough, Luzerne County .....	453	5 955	5 691	418	2 641	2 255
Shrewsbury township, York County .....	454	5 947	5 898	503	2 206	2 053
Hellam township, York County .....	455	5 930	5 123	447	2 538	2 101
Upper Yoder township, Cambria County .....	456	5 862	5 435	489	2 275	2 187
Steelton borough, Dauphin County .....	457	5 858	5 152	448	2 533	2 302
Quincy township, Franklin County .....	458	5 846	5 704	603	1 917	1 739
East Brandywine township, Chester County .....	459	5 822	5 179	557	2 035	1 749
Sayre borough, Bradford County .....	460	5 813	5 791	406	2 722	2 602
St. Thomas township, Franklin County .....	461	5 775	5 861	485	2 292	2 181
Stroudsburg borough, Monroe County .....	462	5 756	5 312	419	2 630	2 550
East Buffalo township, Union County .....	463	5 730	5 245	610	1 894	1 718
East Earl township, Lancaster County .....	464	5 723	5 491	646	1 795	1 710
Cumberland township, Adams County .....	465	5 718	5 431	471	2 365	2 034
Conewago township, Adams County .....	466	5 709	4 532	508	2 189	1 657
Jefferson township, Butler County .....	467	5 690	4 812	582	1 970	1 682
Carroll township, Washington County .....	468	5 677	6 210	479	2 344	2 434
Smithfield township, Monroe County .....	469	5 672	4 692	355	3 028	2 382
Plainfield township, Northampton County .....	470	5 668	5 444	507	2 191	2 051
Arnold city, Westmoreland County .....	471	5 667	6 113	363	2 976	3 022
Donora borough, Washington County .....	472	5 653	5 928	368	2 958	2 957
Shenandoah borough, Schuylkill County .....	473	5 624	6 221	313	3 339	3 440
Lewisburg borough, Union County .....	474	5 620	5 785	597	1 938	1 855
Longswamp township, Berks County .....	475	5 608	5 387	534	2 097	1 925
Hellertown borough, Northampton County .....	476	5 606	5 662	437	2 570	2 476
Union township, Washington County .....	477	5 599	6 322	468	2 376	2 492
German township, Fayette County .....	478	5 595	5 596	480	2 333	2 211
Wright township, Luzerne County .....	479	5 593	4 685	548	2 071	1 612
Middlesex township, Butler County .....	480	5 586	5 578	531	2 105	1 990
Moosic borough, Lackawanna County .....	481	5 575	5 397	503	2 206	1 157
Schuylkill Haven borough, Schuylkill County .....	482	5 548	5 610	444	2 551	2 491
Lehighton borough, Carbon County .....	483	5 537	5 914	445	2 546	2 469
Media borough, Delaware County .....	484	5 533	5 957	366	2 966	3 023
Monroe township, Cumberland County .....	485	5 530	5 468	517	2 165	2 004
Summit township, Erie County .....	486	5 529	5 284	502	2 212	1 977
Tyrone borough, Blair County .....	487	5 528	5 743	439	2 567	2 524
Westmont borough, Cambria County .....	488	5 523	5 789	468	2 376	2 413
East Nottingham township, Chester County .....	489	5 516	3 841	628	1 837	1 288
Old Lycoming township, Lycoming County .....	490	5 508	5 526	470	2 369	2 250
Vernon township, Crawford County .....	491	5 499	5 605	427	2 599	2 397
East Vincent township, Chester County .....	492	5 493	4 161	586	1 960	1 550
South Heidelberg township, Berks County .....	493	5 491	4 382	560	2 027	1 475
Sharon Hill borough, Delaware County .....	494	5 468	5 771	495	2 246	2 251
South Londonderry township, Lebanon County .....	495	5 458	4 502	522	2 138	1 679
Vandergrift borough, Westmoreland County .....	496	5 455	5 904	393	2 772	2 852
Penn Forest township, Carbon County .....	497	5 439	2 895	199	4 806	3 484
Fox Chapel borough, Allegheny County .....	498	5 436	5 319	593	1 942	1 887
Ross township, Monroe County .....	499	5 435	3 696	578	1 974	1 416
Bedford township, Bedford County .....	500	5 417	4 945	461	2 403	2 292
East Donegal township, Lancaster County .....	501	5 405	4 484	568	2 010	1 563
Selinsgrove borough, Snyder County .....	502	5 383	5 384	604	1 912	1 839
Holidaysburg borough, Blair County .....	503	5 368	5 624	462	2 392	2 395
Bridgeville borough, Allegheny County .....	504	5 341	5 445	414	2 656	2 617
Sugarcreek borough, Venango County .....	505	5 331	5 532	496	2 245	2 230
East Hanover township, Dauphin County .....	506	5 322	4 569	552	2 043	1 736
Bangor borough, Northampton County .....	507	5 319	5 383	493	2 249	2 253
Avalon borough, Allegheny County .....	508	5 294	5 784	387	2 845	2 869
Conewago township, York County .....	509	5 278	4 997	528	2 113	1 890
California borough, Washington County .....	510	5 274	5 748	538	2 092	2 038
Kennett Square borough, Chester County .....	511	5 273	5 218	583	1 967	1 984
Colebrookdale township, Berks County .....	512	5 270	5 469	558	2 030	1 943
Collier township, Allegheny County .....	513	5 265	4 841	476	2 358	1 785
London Grove township, Chester County .....	513	5 265	3 922	684	1 698	1 310
West Pennsboro township, Cumberland County .....	515	5 263	4 945	566	2 016	1 802
Lower Nazareth township, Northampton County .....	516	5 259	4 483	637	1 821	1 491
Slippery Rock township, Butler County .....	517	5 251	4 638	769	1 470	1 260
Palmerton borough, Carbon County .....	518	5 248	5 394	471	2 365	2 254
West Mead township, Crawford County .....	519	5 227	5 401	511	2 184	2 132
Londonderry township, Dauphin County .....	520	5 224	4 926	535	2 095	2 240
Benner township, Centre County .....	521	5 217	5 111	813	1 386	1 307
Penn township, Butler County .....	522	5 210	5 080	576	1 980	1 829
East Rockhill township, Bucks County .....	523	5 199	3 753	612	1 883	1 359
Clay township, Lancaster County .....	524	5 173	5 050	645	1 801	1 669
Swyersville borough, Luzerne County .....	525	5 157	5 630	478	2 356	2 334
East Fallowfield township, Chester County .....	525	5 157	4 433	619	1 860	1 531
Findlay township, Allegheny County .....	527	5 145	4 500	525	2 128	1 872
Girard township, Erie County .....	528	5 133	4 722	546	2 073	1 896
Clarks Summit borough, Lackawanna County .....	529	5 126	5 433	490	2 273	2 201
Valley township, Chester County .....	530	5 116	4 007	578	1 974	1 509
Reading township, Adams County .....	531	5 106	3 828	574	1 982	1 495
Union township, Lawrence County .....	532	5 103	5 581	499	2 227	2 223
Carroll township, Perry County .....	533	5 095	4 597	556	2 036	1 660
New Holland borough, Lancaster County .....	534	5 092	4 484	520	2 159	1 885
East Manchester township, York County .....	535	5 078	3 714	572	1 986	1 449
West Pittston borough, Luzerne County .....	536	5 072	5 590	466	2 381	2 411
Kutztown borough, Berks County .....	537	5 067	4 704	594	1 940	1 805
Birdsboro borough, Berks County .....	538	5 064	4 222	601	1 927	1 634
Hopewell township, York County .....	539	5 062	3 177	627	1 842	1 169
Shillington borough, Berks County .....	540	5 059	5 062	482	2 321	2 256

**Table 7a. Rank by 2000 Population and Housing Units: 1990 and 2000—Con.**

[For information concerning historical counts, see "User Notes." For information on nonsampling error and definitions, see text]

State Minor Civil Division [2,500 or More Population]	Population			Housing units		
	2000 rank	2000	1990	2000 rank	2000	1990
<b>THE STATE—Con.</b>						
Athens township, Bradford County .....	541	5 058	4 755	508	2 189	1 996
Newport township, Luzerne County .....	542	5 006	4 593	516	2 166	2 082
Tarentum borough, Allegheny County .....	543	4 993	5 674	442	2 556	2 649
Glassport borough, Allegheny County .....	543	4 993	5 582	460	2 405	2 508
Martic township, Lancaster County .....	545	4 990	4 362	648	1 789	1 524
Edwardsville borough, Luzerne County .....	546	4 984	5 399	432	2 587	2 553
Tunkhannock township, Monroe County .....	547	4 983	2 060	365	2 967	2 196
Olyphant borough, Lackawanna County .....	548	4 978	5 222	466	2 381	2 229
Springfield township, Bucks County .....	549	4 963	5 177	580	1 972	1 938
Kiskiminetas township, Armstrong County .....	550	4 950	5 456	545	2 074	2 201
Montgomery township, Franklin County .....	551	4 949	4 558	623	1 849	1 610
Scott township, Lackawanna County .....	552	4 931	5 350	527	2 123	2 020
Jackson township, Cambria County .....	553	4 925	5 213	563	2 025	1 996
East Allen township, Northampton County .....	554	4 903	4 572	606	1 907	1 637
Danville borough, Montour County .....	555	4 897	5 165	450	2 523	2 461
Granville township, Mifflin County .....	556	4 895	5 090	530	2 110	2 069
Upper Hanover township, Montgomery County .....	557	4 885	4 604	659	1 764	1 594
Leacock township, Lancaster County .....	558	4 878	4 668	767	1 476	1 375
Center township, Indiana County .....	559	4 876	5 257	524	2 132	2 080
Oxford township, Adams County .....	559	4 876	3 437	662	1 753	1 144
Honesdale borough, Wayne County .....	561	4 874	4 972	458	2 414	2 313
Charleroi borough, Washington County .....	562	4 871	5 014	414	2 656	2 637
West Manheim township, York County .....	563	4 865	4 590	666	1 745	1 549
Middle Paxton township, Dauphin County .....	564	4 823	5 129	571	1 988	1 984
North Franklin township, Washington County .....	565	4 818	4 997	551	2 052	1 787
Bradford township, McKean County .....	566	4 816	5 065	622	1 851	1 852
Jim Thorpe borough, Carbon County .....	567	4 804	5 048	505	2 193	2 098
Bedminster township, Bucks County .....	567	4 804	4 602	616	1 868	1 733
Lower Frederick township, Montgomery County .....	569	4 795	3 396	643	1 806	1 268
South Hanover township, Dauphin County .....	570	4 793	4 626	652	1 772	1 630
Kittanning borough, Armstrong County .....	571	4 787	5 120	492	2 251	2 391
Southampton township, Cumberland County .....	571	4 787	3 552	664	1 748	1 253
Manheim borough, Lancaster County .....	573	4 784	5 011	544	2 075	2 104
Montoursville borough, Lycoming County .....	574	4 777	4 983	514	2 169	2 098
Beaver borough, Beaver County .....	575	4 775	5 028	484	2 297	2 365
Scottdale borough, Westmoreland County .....	576	4 772	5 184	501	2 214	2 289
Scott township, Columbia County .....	577	4 768	4 423	539	2 090	1 866
Greene township, Erie County .....	577	4 768	4 959	649	1 784	1 676
Monongahela city, Washington County .....	579	4 761	4 928	465	2 382	2 419
Mount Pleasant borough, Westmoreland County .....	580	4 728	4 787	499	2 227	2 189
Summit township, Butler County .....	580	4 728	4 284	660	1 755	1 557
Wayne township, Schuylkill County .....	582	4 721	3 929	580	1 972	1 566
Green Tree borough, Allegheny County .....	583	4 719	4 905	562	2 026	1 969
Jessup borough, Lackawanna County .....	584	4 718	4 605	546	2 073	1 913
Carroll township, York County .....	585	4 715	3 287	671	1 733	1 210
Dickinson township, Cumberland County .....	586	4 702	3 870	629	1 834	1 498
Paradise township, Lancaster County .....	587	4 698	4 430	721	1 600	1 436
Larksville borough, Luzerne County .....	588	4 694	4 700	596	1 939	1 808
Gregg township, Union County .....	589	4 687	1 114	1 042	354	375
Luzerne township, Fayette County .....	590	4 683	4 909	552	2 043	2 029
Harris township, Centre County .....	591	4 657	4 167	620	1 855	1 654
Mahanoy City borough, Schuylkill County .....	592	4 647	5 209	429	2 595	2 788
Menallen township, Fayette County .....	593	4 644	4 739	584	1 964	1 893
Duryea borough, Luzerne County .....	594	4 634	4 869	521	2 151	2 089
McKean township, Erie County .....	595	4 619	4 503	677	1 714	1 578
Fountain Hill borough, Lehigh County .....	596	4 614	4 637	559	2 029	1 936
Chester township, Delaware County .....	597	4 604	5 388	661	1 754	1 876
North East borough, Erie County .....	598	4 601	4 617	646	1 795	1 835
Ridgway borough, Elk County .....	599	4 591	4 793	540	2 089	2 141
Franklin township, Adams County .....	600	4 590	4 086	635	1 824	1 790
Blair township, Blair County .....	601	4 587	3 994	625	1 846	1 577
Jenkins township, Luzerne County .....	602	4 584	4 729	626	1 843	1 902
New London township, Chester County .....	603	4 583	2 721	810	1 390	922
Forty Fort borough, Luzerne County .....	604	4 579	5 049	533	2 098	2 126
Smith township, Washington County .....	605	4 567	4 844	600	1 928	2 014
Foster township, McKean County .....	606	4 566	4 691	592	1 947	1 925
East Coventry township, Chester County .....	606	4 566	4 450	693	1 684	1 559
Sellersville borough, Bucks County .....	608	4 564	4 479	633	1 827	1 703
Minersville borough, Schuylkill County .....	609	4 552	4 877	483	2 312	2 322
Straban township, Adams County .....	610	4 539	4 565	640	1 816	1 727
Washington township, Erie County .....	611	4 526	4 102	674	1 720	1 500
Bethel township, Lebanon County .....	611	4 526	4 343	679	1 710	1 575
Anrville township, Lebanon County .....	613	4 518	4 294	737	1 556	1 442
Franklin township, York County .....	614	4 515	3 852	655	1 769	1 447
Shippensburg township, Cumberland County .....	615	4 504	4 606	1 031	938	864
Kelly township, Union County .....	616	4 502	4 561	823	1 369	1 130
Sharpsville borough, Mercer County .....	617	4 500	4 729	566	2 016	2 041
Pine township, Mercer County .....	618	4 493	4 193	712	1 619	1 509
Jersey Shore borough, Lycoming County .....	619	4 482	4 353	607	1 904	1 816
Jenkintown borough, Montgomery County .....	620	4 478	4 574	542	2 085	2 072
Lower Alsace township, Berks County .....	620	4 478	4 627	587	1 956	1 984
Williams township, Northampton County .....	622	4 470	3 982	668	1 738	1 504
Shippensburg borough, Cumberland County .....	623	4 467	4 328	537	2 093	1 903
Smithfield township, Huntingdon County .....	624	4 466	4 181	541	637	624
Washington township, Fayette County .....	625	4 461	4 613	591	1 948	1 919
Fallowfield township, Washington County .....	625	4 461	4 972	614	1 878	1 927
Brecknock township, Berks County .....	627	4 459	3 770	714	1 611	1 332
Jackson township, Luzerne County .....	628	4 453	5 336	1 013	1 004	907
East Petersburg borough, Lancaster County .....	629	4 450	4 197	656	1 766	1 601
Warrington township, York County .....	630	4 435	4 275	656	1 766	1 587

**Table 7a. Rank by 2000 Population and Housing Units: 1990 and 2000—Con.**

[For information concerning historical counts, see "User Notes." For information on nonsampling error and definitions, see text]

State Minor Civil Division [2,500 or More Population]	Population			Housing units		
	2000 rank	2000	1990	2000 rank	2000	1990
<b>THE STATE—Con.</b>						
Slatington borough, Lehigh County .....	631	4 434	4 678	617	1 867	1 849
Upper Nazareth township, Northampton County .....	632	4 426	3 413	827	1 364	1 036
Mount Pleasant township, Adams County .....	633	4 420	4 076	694	1 681	1 463
Peach Bottom township, York County .....	634	4 412	3 444	621	1 852	1 606
Windber borough, Somerset County .....	635	4 395	4 756	512	2 177	2 215
Baden borough, Beaver County .....	636	4 377	5 074	572	1 986	2 181
Bridgeport borough, Montgomery County .....	637	4 371	4 287	541	2 088	1 894
Irwin borough, Westmoreland County .....	638	4 366	4 604	488	2 277	2 289
Lake township, Wayne County .....	639	4 361	3 276	293	3 524	3 200
Frackville borough, Schuylkill County .....	639	4 361	4 700	536	2 094	2 049
Hummelstown borough, Dauphin County .....	641	4 360	3 981	590	1 953	1 838
Pequea township, Lancaster County .....	642	4 358	4 512	707	1 626	1 600
Tinicum township, Delaware County .....	643	4 353	4 440	615	1 876	1 796
Delaware township, Northumberland County .....	644	4 341	4 018	658	1 765	1 528
West York borough, York County .....	645	4 321	4 283	568	2 010	2 003
Lower Oxford township, Chester County .....	646	4 319	3 264	1 007	1 018	809
Oxford borough, Chester County .....	647	4 315	3 769	634	1 825	1 613
Aldan borough, Delaware County .....	648	4 313	4 549	639	1 817	1 816
Franklin township, Beaver County .....	649	4 307	3 821	676	1 715	1 570
Tunkhannock township, Wyoming County .....	650	4 298	4 371	636	1 822	1 818
Caernarvon township, Lancaster County .....	651	4 278	3 946	858	1 303	1 155
White Deer township, Union County .....	652	4 273	3 958	670	1 734	1 479
Salem township, Luzerne County .....	653	4 269	4 503	602	1 924	1 824
Mahoning township, Montour County .....	654	4 263	4 134	741	1 542	1 299
Peters township, Franklin County .....	655	4 251	4 090	675	1 718	1 628
Royersford borough, Montgomery County .....	656	4 246	4 458	554	2 039	1 942
Franklin township, Carbon County .....	657	4 243	3 706	638	1 819	1 442
Narberth borough, Montgomery County .....	658	4 233	4 278	575	1 981	2 044
West Rockhill township, Bucks County .....	658	4 233	4 518	681	1 701	1 684
Manor township, Armstrong County .....	660	4 231	4 482	613	1 879	1 901
Lansford borough, Carbon County .....	661	4 230	4 583	498	2 228	2 215
Brookville borough, Jefferson County .....	661	4 230	4 184	577	1 976	1 910
Port Vue borough, Allegheny County .....	663	4 228	4 641	594	1 940	1 957
Birmingham township, Chester County .....	664	4 221	2 636	796	1 413	866
Tinicum township, Bucks County .....	665	4 206	4 167	629	1 834	1 709
Northern Cambria borough, Cambria County .....	666	4 199	(NA)	589	1 954	(NA)
Waynesburg borough, Greene County .....	667	4 184	4 270	642	1 811	1 805
Brothersvalley township, Somerset County .....	667	4 184	2 395	603	1 917	875
Bethel township, Berks County .....	669	4 166	3 676	739	1 551	1 373
Lackawaxen township, Pike County .....	670	4 154	2 832	274	3 750	3 248
Washington township, Northampton County .....	671	4 152	3 759	695	1 670	1 478
Lower Heidelberg township, Berks County .....	672	4 150	2 209	730	1 578	870
Wharton township, Fayette County .....	673	4 145	3 390	663	1 750	1 507
Weisenberg township, Lehigh County .....	674	4 144	3 246	752	1 514	1 119
Youngwood borough, Westmoreland County .....	675	4 138	3 272	720	1 601	1 573
Kane borough, McKean County .....	676	4 126	4 590	570	1 993	2 018
Zellenople borough, Butler County .....	677	4 123	4 158	528	2 113	1 838
Hamburg borough, Berks County .....	678	4 114	3 987	599	1 932	1 801
Upper Pottsgrove township, Montgomery County .....	679	4 102	3 315	772	1 459	1 196
Dallastown borough, York County .....	680	4 087	3 974	680	1 707	1 638
Cresson township, Cambria County .....	681	4 055	3 284	949	1 129	917
Jenner township, Somerset County .....	682	4 054	4 147	651	1 773	1 720
Charlestown township, Chester County .....	683	4 051	2 754	809	1 397	876
West Reading borough, Berks County .....	684	4 049	4 142	650	1 783	1 778
Lawrence Park township, Erie County .....	685	4 048	4 310	707	1 626	1 631
Akron borough, Lancaster County .....	686	4 046	3 869	690	1 687	1 593
Shenango township, Mercer County .....	687	4 037	4 339	687	1 693	1 709
Millvale borough, Allegheny County .....	688	4 028	4 341	542	2 085	2 078
North Beaver township, Lawrence County .....	689	4 022	3 982	728	1 580	1 473
Strasburg township, Lancaster County .....	690	4 021	3 688	864	1 295	1 192
Fleetwood borough, Berks County .....	691	4 018	3 478	710	1 623	1 412
Rochester borough, Beaver County .....	692	4 014	4 156	609	1 900	1 952
Monroe township, Snyder County .....	693	4 012	3 881	652	1 772	1 605
Throop borough, Lackawanna County .....	694	4 010	4 070	641	1 813	1 688
Hempfield township, Mercer County .....	695	4 004	3 826	702	1 646	1 503
Lemoine borough, Cumberland County .....	696	3 995	3 959	560	2 027	1 953
Green township, Indiana County .....	696	3 995	4 095	731	1 577	1 531
Fairview township, Luzerne County .....	696	3 995	3 014	761	1 502	1 133
Armagh township, Mifflin County .....	699	3 988	3 627	587	1 956	1 836
Mahoning township, Carbon County .....	700	3 978	4 198	687	1 693	1 617
Mount Oliver borough, Allegheny County .....	701	3 970	4 160	618	1 864	1 893
Amwell township, Washington County .....	702	3 960	4 176	735	1 566	1 529
Rush township, Schuylkill County .....	703	3 957	3 472	736	1 563	1 460
Littlestown borough, Adams County .....	704	3 947	2 974	689	1 692	1 265
Clinton township, Lycoming County .....	704	3 947	3 086	1 030	948	872
Swatara township, Lebanon County .....	706	3 941	3 318	763	1 487	1 231
Boyertown borough, Berks County .....	707	3 940	3 759	611	1 885	1 713
Pine Grove township, Schuylkill County .....	708	3 930	3 699	686	1 696	1 473
Upper Paxton township, Dauphin County .....	708	3 930	3 680	746	1 528	1 355
Etna borough, Allegheny County .....	710	3 924	4 200	598	1 934	1 867
Edgmont township, Delaware County .....	711	3 918	2 735	751	1 515	1 265
Conewango township, Warren County .....	712	3 915	4 475	696	1 659	1 713
Conneaut township, Erie County .....	713	3 908	1 938	1 040	771	739
Portage township, Cambria County .....	714	3 906	4 089	738	1 552	1 546
Greenfield township, Blair County .....	715	3 904	3 802	685	1 697	1 604
Sewickley borough, Allegheny County .....	716	3 902	4 134	555	2 037	2 116
East Franklin township, Armstrong County .....	717	3 900	3 923	698	1 656	1 530
Chalfont borough, Bucks County .....	717	3 900	3 069	802	1 404	1 144
Springfield township, York County .....	719	3 889	3 918	757	1 506	1 395
Barrett township, Monroe County .....	720	3 880	3 216	518	2 164	1 902

**Table 7a. Rank by 2000 Population and Housing Units: 1990 and 2000—Con.**

[For information concerning historical counts, see "User Notes." For information on nonsampling error and definitions, see text]

State Minor Civil Division [2,500 or More Population]	Population			Housing units		
	2000 rank	2000	1990	2000 rank	2000	1990
<b>THE STATE—Con.</b>						
Waterford township, Erie County .....	721	3 878	3 402	781	1 447	1 173
Reserve township, Allegheny County .....	722	3 856	3 866	717	1 605	1 489
West Penn township, Schuylkill County .....	723	3 852	3 693	715	1 607	1 493
Brown township, Mifflin County .....	723	3 852	3 320	748	1 523	1 326
Franklin township, Chester County .....	725	3 850	2 779	903	1 237	942
Lynn township, Lehigh County .....	726	3 849	3 220	777	1 453	1 210
Elizabeth township, Lancaster County .....	727	3 833	3 691	844	1 334	1 269
Heidelberg township, Lebanon County .....	728	3 832	3 797	811	1 389	1 304
Springdale borough, Allegheny County .....	729	3 828	3 992	644	1 802	1 846
West Pottsgrove township, Montgomery County .....	730	3 815	3 829	716	1 606	1 500
South Franklin township, Washington County .....	731	3 796	3 665	780	1 450	1 283
Pymatuning township, Mercer County .....	732	3 782	3 736	705	1 632	1 496
Penn township, Snyder County .....	733	3 781	3 208	876	1 270	962
Ruscombmanor township, Berks County .....	734	3 776	3 129	793	1 421	1 163
Forward township, Allegheny County .....	735	3 771	3 877	713	1 616	1 561
Rockland township, Berks County .....	736	3 765	2 675	824	1 368	989
Ralpho township, Northumberland County .....	737	3 764	3 625	721	1 600	1 448
Laureldale borough, Berks County .....	738	3 759	3 726	692	1 685	1 643
Ohioville borough, Beaver County .....	738	3 759	3 865	783	1 439	1 396
Conestoga township, Lancaster County .....	740	3 749	3 470	800	1 409	1 289
Burrell township, Indiana County .....	741	3 746	3 669	705	1 632	1 501
Fox township, Elk County .....	742	3 734	3 392	733	1 569	1 438
Greencastle borough, Franklin County .....	743	3 722	3 600	664	1 748	1 614
Point township, Northumberland County .....	743	3 722	3 466	748	1 523	1 373
Saltlick township, Fayette County .....	745	3 715	3 253	667	1 743	1 368
Northumberland borough, Northumberland County .....	746	3 714	3 860	652	1 772	1 718
Ingram borough, Allegheny County .....	747	3 712	3 901	700	1 650	1 679
Pitcairn borough, Allegheny County .....	748	3 689	4 087	608	1 901	1 917
Alsace township, Berks County .....	748	3 689	3 459	759	1 503	1 377
Salem township, Wayne County .....	750	3 664	r 2 943	395	2 757	r 2 389
Damascus township, Wayne County .....	751	3 662	r 3 091	494	2 248	r 1 958
Pulaski township, Lawrence County .....	752	3 658	3 469	830	1 358	1 261
Connoquenessing township, Butler County .....	753	3 653	3 093	774	1 458	1 247
Sugarloaf township, Luzerne County .....	754	3 652	r 3 531	859	1 302	r 1 186
Codorus township, York County .....	755	3 646	3 653	807	1 398	1 316
Jackson township, Butler County .....	756	3 645	3 078	783	1 439	1 242
Freeland borough, Luzerne County .....	757	3 643	3 909	624	1 847	1 754
Centre township, Berks County .....	758	3 631	3 154	805	1 399	1 137
Blooming Grove township, Pike County .....	759	3 621	2 022	323	3 273	3 104
Wesleyville borough, Erie County .....	760	3 617	3 655	753	1 512	1 538
Lower Milford township, Lehigh County .....	760	3 617	3 269	856	1 308	1 151
Pen Argyl borough, Northampton County .....	762	3 615	3 492	757	1 506	1 438
Masonstown borough, Fayette County .....	763	3 611	3 759	681	1 701	1 646
Blairsville borough, Indiana County .....	764	3 607	3 595	632	1 830	1 780
Paradise township, York County .....	765	3 600	3 180	829	1 359	1 123
Sharpsburg borough, Allegheny County .....	766	3 594	3 781	605	1 911	1 864
Mifflinburg borough, Union County .....	766	3 594	3 480	717	1 605	1 442
Jefferson township, Lackawanna County .....	768	3 592	3 438	745	1 529	1 446
Lower Chichester township, Delaware County .....	769	3 591	3 660	832	1 356	1 335
Butler township, Schuylkill County .....	770	3 588	4 099	742	1 540	1 639
Winfield township, Butler County .....	771	3 585	3 162	818	1 381	1 141
Oley township, Berks County .....	772	3 583	3 425	791	1 425	1 281
Homestead borough, Allegheny County .....	773	3 569	4 179	548	2 071	2 370
Churchill borough, Allegheny County .....	774	3 566	3 883	734	1 567	1 567
West Salem township, Mercer County .....	775	3 565	3 547	782	1 441	1 330
Tilden township, Berks County .....	776	3 553	2 622	831	1 357	887
West Pikeland township, Chester County .....	777	3 551	2 323	898	1 240	837
Woodward township, Clearfield County .....	778	3 550	1 621	1 038	863	712
Brackenridge borough, Allegheny County .....	779	3 543	3 784	683	1 700	1 756
West Hazleton borough, Luzerne County .....	780	3 542	4 136	629	1 834	1 999
East Drumore township, Lancaster County .....	781	3 535	3 225	981	1 079	968
Hanover township, Beaver County .....	782	3 529	3 470	796	1 413	1 255
Hegins township, Schuylkill County .....	783	3 519	3 561	742	1 540	1 464
Nockamixon township, Bucks County .....	784	3 517	3 329	798	1 411	1 260
Little Britain township, Lancaster County .....	785	3 514	2 701	941	1 156	855
New Freedom borough, York County .....	786	3 512	2 920	839	1 340	1 055
Richmond township, Berks County .....	787	3 500	3 439	764	1 484	1 343
Pennsbury township, Chester County .....	787	3 500	3 326	785	1 438	1 141
Muncy Creek township, Lycoming County .....	789	3 487	3 401	777	1 453	1 353
Cornwall borough, Lebanon County .....	790	3 486	3 231	884	1 261	1 211
Towamensing township, Carbon County .....	791	3 475	3 111	774	1 458	1 272
Rush township, Centre County .....	792	3 466	r 3 424	690	1 687	r 1 585
Union City borough, Erie County .....	793	3 463	3 537	792	1 422	1 477
Union township, Berks County .....	794	3 453	3 440	822	1 370	1 244
Ford City borough, Armstrong County .....	795	3 451	3 413	678	1 713	1 701
Pittston township, Luzerne County .....	796	3 450	2 725	787	1 437	1 022
Mahoning township, Lawrence County .....	797	3 447	3 560	788	1 436	1 405
Daugherty township, Beaver County .....	798	3 441	3 433	852	1 317	1 256
West Brunswick township, Schuylkill County .....	799	3 428	3 227	804	1 402	1 265
Mount Pleasant township, Washington County .....	800	3 422	3 555	837	1 348	1 350
Athens borough, Bradford County .....	801	3 415	3 468	762	1 500	1 515
Mansfield borough, Tioga County .....	802	3 411	3 538	1 009	1 012	976
Raccoon township, Beaver County .....	803	3 397	3 426	913	1 227	1 177
Centerville borough, Washington County .....	804	3 390	3 842	776	1 455	1 638
Coplay borough, Lehigh County .....	805	3 387	3 267	764	1 484	1 350
Greenwich township, Berks County .....	806	3 386	2 977	846	1 330	1 078
Springfield township, Erie County .....	807	3 378	3 218	771	1 462	1 338
Shrewsbury borough, York County .....	807	3 378	2 672	825	1 367	1 075
Harmony township, Beaver County .....	809	3 373	3 694	754	1 509	1 534
Parkeburg borough, Chester County .....	809	3 373	2 981	850	1 321	1 155

**Table 7a. Rank by 2000 Population and Housing Units: 1990 and 2000—Con.**

[For information concerning historical counts, see "User Notes." For information on nonsampling error and definitions, see text]

State Minor Civil Division [2,500 or More Population]	Population			Housing units		
	2000 rank	2000	1990	2000 rank	2000	1990
<b>THE STATE—Con.</b>						
Snyder township, Blair County	811	3 358	3 163	790	1 430	1 285
Washington township, Berks County	812	3 354	2 799	891	1 250	969
Pocopson township, Chester County	813	3 350	3 266	1 036	890	830
North Wales borough, Montgomery County	814	3 342	3 802	846	1 330	1 515
Potter township, Centre County	815	3 339	3 020	770	1 467	1 331
Denver borough, Lancaster County	816	3 332	2 861	860	1 298	1 091
Halifax township, Dauphin County	817	3 329	3 449	848	1 327	1 411
Wheatfield township, Perry County	817	3 329	3 097	870	1 283	1 153
Wellsboro borough, Tioga County	819	3 328	3 430	719	1 602	1 516
Douglass township, Berks County	820	3 327	3 570	900	1 239	1 228
Foster township, Luzerne County	821	3 323	3 376	697	1 657	1 617
West Providence township, Bedford County	821	3 323	3 233	726	1 590	1 514
Bradford township, Clearfield County	823	3 314	2 504	861	1 296	945
Union township, Mifflin County	824	3 313	3 265	896	1 242	1 175
Edgewood borough, Allegheny County	825	3 311	3 581	672	1 730	1 725
Spring City borough, Chester County	826	3 305	3 433	755	1 508	1 474
Paint township, Somerset County	827	3 300	3 491	813	1 386	1 362
Walker township, Centre County	828	3 299	2 801	888	1 257	1 028
Rayne township, Indiana County	829	3 292	3 339	851	1 318	1 196
Carroll Valley borough, Adams County	830	3 291	1 457	884	1 261	642
Tulpehocken township, Berks County	831	3 290	2 843	992	1 052	875
Nesquehoning borough, Carbon County	832	3 288	3 364	723	1 599	1 527
North Manheim township, Schuylkill County	833	3 287	3 404	840	1 339	1 223
Ashland borough, Schuylkill County	834	3 283	3 856	673	1 724	1 790
Heidelberg township, Lehigh County	835	3 279	3 250	906	1 234	1 089
Clarion township, Clarion County	836	3 273	3 306	723	1 599	1 357
Freedom township, Blair County	837	3 261	2 959	849	1 324	1 162
Colerain township, Lancaster County	837	3 261	2 867	1 020	989	835
St. Clair borough, Schuylkill County	839	3 254	3 524	701	1 647	1 653
Fayette township, Juniata County	840	3 252	3 002	821	1 372	1 192
Harmar township, Allegheny County	841	3 242	3 144	704	1 637	1 530
Wallace township, Chester County	842	3 240	2 541	995	1 045	780
Wilkes-Barre township, Luzerne County	843	3 235	3 572	732	1 572	1 685
Charleston township, Tioga County	844	3 233	2 957	836	1 350	1 183
Mount Joy township, Adams County	845	3 232	2 848	882	1 267	1 039
Lower Mount Bethel township, Northampton County	846	3 228	3 187	838	1 347	1 213
Wyoming borough, Luzerne County	847	3 221	3 255	728	1 580	1 564
Trappe borough, Montgomery County	848	3 210	2 115	834	1 351	865
Buffalo township, Union County	849	3 207	2 877	918	1 215	1 011
Lehman township, Luzerne County	850	3 206	3 076	803	1 403	1 361
Trafford borough, Westmoreland County	851	3 205	3 255	711	1 621	1 516
Stonycreek township, Cambria County	852	3 204	3 654	723	1 599	1 629
Patterson township, Beaver County	853	3 197	3 074	845	1 332	1 331
Pine Creek township, Clinton County	854	3 184	3 188	819	1 379	1 251
Slippery Rock township, Lawrence County	855	3 179	3 196	868	1 285	1 199
Hereford township, Berks County	856	3 174	3 026	875	1 271	1 106
Lower Towamensing township, Carbon County	857	3 173	2 948	861	1 296	1 123
Myerstown borough, Lebanon County	858	3 171	3 236	840	1 339	1 232
Chadds Ford township, Delaware County	859	3 170	3 118	842	1 338	1 288
West Vincent township, Chester County	859	3 170	2 262	955	1 121	846
Girard borough, Erie County	861	3 164	2 879	879	1 269	1 162
Greene township, Pike County	862	3 149	2 097	392	2 780	2 563
Palmyra township, Pike County	863	3 145	1 976	267	3 838	3 911
Bedford borough, Bedford County	864	3 141	3 137	703	1 640	1 579
Upper Frederick township, Montgomery County	864	3 141	2 165	978	1 088	707
Midland borough, Beaver County	866	3 137	3 321	699	1 651	1 688
Rochester township, Beaver County	867	3 129	3 247	881	1 268	1 246
New Britain borough, Bucks County	868	3 125	2 174	1 033	930	828
Verona borough, Allegheny County	869	3 124	3 260	766	1 480	1 404
East St. Clair township, Bedford County	870	3 123	2 765	801	1 406	1 256
Manheim township, York County	871	3 119	2 692	956	1 119	897
Springfield township, Fayette County	872	3 111	2 968	870	1 283	1 137
Orwigsburg borough, Schuylkill County	873	3 106	2 780	915	1 217	1 162
Marlborough township, Montgomery County	874	3 104	3 120	914	1 222	1 142
East Greenville borough, Montgomery County	875	3 103	3 117	933	1 173	1 135
Hayfield township, Crawford County	876	3 092	2 937	893	1 249	1 155
Ebensburg borough, Cambria County	877	3 091	3 872	768	1 474	1 643
Armstrong township, Indiana County	878	3 090	3 048	909	1 232	1 125
Keating township, McKean County	879	3 087	3 070	866	1 293	1 277
Ohio township, Allegheny County	880	3 086	2 459	931	1 177	850
West Newton borough, Westmoreland County	881	3 083	3 152	799	1 410	1 453
Oakland township, Butler County	882	3 074	2 820	935	1 168	973
Slippery Rock borough, Butler County	883	3 068	3 008	998	1 039	887
Conoy township, Lancaster County	884	3 067	2 687	948	1 130	953
Morris township, Clearfield County	885	3 063	2 680	861	1 296	1 104
Briar Creek township, Columbia County	886	3 061	3 010	834	1 351	1 182
Malvern borough, Chester County	887	3 059	2 944	794	1 419	1 319
Philipsburg borough, Centre County	888	3 056	3 035	747	1 527	1 523
Nanty-Glo borough, Cambria County	889	3 054	3 190	828	1 362	1 296
Earl township, Berks County	890	3 050	3 016	925	1 202	1 108
Penbrook borough, Dauphin County	891	3 044	2 791	807	1 398	1 305
Macungie borough, Lehigh County	892	3 039	2 597	795	1 418	1 147
Lower Yoder township, Cambria County	893	3 029	3 339	755	1 508	1 543
Sadsbury township, Lancaster County	894	3 025	2 712	1 035	899	803
Towanda borough, Bradford County	895	3 024	3 242	772	1 459	1 464
Upper Salford township, Montgomery County	895	3 024	2 719	985	1 074	927
Decatur township, Mifflin County	897	3 021	2 735	903	1 237	1 046
Mount Penn borough, Berks County	898	3 016	2 883	843	1 335	1 303
Penn township, Perry County	899	3 013	3 283	896	1 242	1 260
Cowanshannock township, Armstrong County	900	3 006	2 813	921	1 210	1 145

**Table 7a. Rank by 2000 Population and Housing Units: 1990 and 2000—Con.**

[For information concerning historical counts, see "User Notes." For information on nonsampling error and definitions, see text]

State Minor Civil Division [2,500 or More Population]	Population			Housing units		
	2000 rank	2000	1990	2000 rank	2000	1990
<b>THE STATE—Con.</b>						
Johnsonburg borough, Elk County .....	901	3 003	3 350		1 435	1 440
Bart township, Lancaster County .....	901	3 003	2 774	1 039	836	791
Derry borough, Westmoreland County .....	903	2 991	2 950	852	1 317	1 320
Union township, Adams County .....	904	2 989	2 178	961	1 112	780
Kulpmont borough, Northumberland County .....	905	2 985	3 233	744	1 532	1 438
Upland borough, Delaware County .....	906	2 977	3 334	916	1 216	1 224
Woodcock township, Crawford County .....	907	2 976	2 412	963	1 107	988
Summit Hill borough, Carbon County .....	908	2 974	3 332	779	1 451	1 431
Decatur township, Clearfield County .....	908	2 974	3 004	854	1 316	1 220
Springhill township, Fayette County .....	908	2 974	2 800	876	1 270	1 112
Menallen township, Adams County .....	908	2 974	2 700	911	1 229	1 195
South Beaver township, Beaver County .....	908	2 974	2 942	944	1 139	1 065
Heidelberg township, York County .....	913	2 970	2 622	965	1 104	942
Mohnton borough, Berks County .....	914	2 963	2 484	886	1 259	1 044
Aspinwall borough, Allegheny County .....	915	2 960	2 880	727	1 584	1 532
Paupack township, Wayne County .....	916	2 959	1 696	307	3 398	3 164
Luzerne borough, Luzerne County .....	917	2 952	3 206	750	1 520	1 521
South Annville township, Lebanon County .....	918	2 946	3 008	949	1 129	1 098
North Buffalo township, Armstrong County .....	919	2 942	2 897	924	1 203	1 111
Sadsbury township, Crawford County .....	920	2 941	2 575	512	2 177	2 031
Millcreek township, Lebanon County .....	921	2 921	2 687	976	1 090	968
Bradlock borough, Allegheny County .....	922	2 912	4 682	709	1 624	2 641
Lower Chanceford township, York County .....	923	2 899	2 454	934	1 169	999
Delmar township, Tioga County .....	924	2 893	3 048	816	1 385	1 329
Harveys Lake borough, Luzerne County .....	925	2 888	2 746	669	1 735	1 685
Shade township, Somerset County .....	926	2 886	3 177	872	1 276	1 355
Ashley borough, Luzerne County .....	927	2 866	3 291	813	1 386	1 433
East Hanover township, Lebanon County .....	928	2 858	3 058	974	1 091	1 105
East Caln township, Chester County .....	929	2 857	2 619	872	1 276	1 082
South Pymatuning township, Mercer County .....	929	2 857	2 775	935	1 168	1 076
Avoca borough, Luzerne County .....	931	2 851	2 897	882	1 267	1 131
Conewago township, Dauphin County .....	932	2 847	2 832	987	1 069	1 012
West Chillisquaque township, Northumberland County .....	933	2 846	3 119	869	1 284	1 259
Cherryhill township, Indiana County .....	934	2 842	2 764	968	1 099	978
Wrightstown township, Bucks County .....	935	2 839	2 426	1 022	986	863
Portage borough, Cambria County .....	936	2 837	3 105	825	1 367	1 380
Hepburn township, Lycoming County .....	937	2 836	2 834	946	1 138	1 050
Boggs township, Centre County .....	938	2 834	2 686	938	1 162	998
West Wyoming borough, Luzerne County .....	939	2 833	3 117	898	1 240	1 262
Fulton township, Lancaster County .....	940	2 826	2 688	997	1 043	1 006
North Catasauqua borough, Northampton County .....	941	2 814	2 867	928	1 186	1 110
Wind Gap borough, Northampton County .....	942	2 812	2 741	865	1 294	1 164
Penn township, Chester County .....	942	2 812	2 257	973	1 093	848
Lake City borough, Erie County .....	944	2 811	2 519	983	1 076	921
Penn township, Cumberland County .....	945	2 807	2 425	1 017	996	848
Brownsville borough, Fayette County .....	946	2 804	3 164	740	1 550	1 541
Ridgway township, Elk County .....	947	2 802	2 617	903	1 237	1 127
Independence township, Beaver County .....	947	2 802	2 563	987	1 069	951
Strasburg borough, Lancaster County .....	949	2 800	2 568	947	1 135	1 032
London Britain township, Chester County .....	950	2 797	2 671	1 025	979	901
Manor borough, Westmoreland County .....	951	2 796	2 627	996	1 044	978
West Buffalo township, Union County .....	952	2 795	2 254	942	1 149	824
Hanover township, Washington County .....	952	2 795	2 883	954	1 124	1 122
Perry township, Fayette County .....	954	2 786	2 817	894	1 245	1 117
South Buffalo township, Armstrong County .....	955	2 785	2 687	994	1 048	1 009
Clinton township, Butler County .....	956	2 779	2 556	984	1 075	962
Wilmington township, Lawrence County .....	957	2 760	2 467	1 019	991	873
Parks township, Armstrong County .....	958	2 754	2 739	928	1 186	1 146
Washington township, Schuylkill County .....	959	2 750	2 423	980	1 082	921
Ross township, Luzerne County .....	960	2 742	2 634	887	1 258	1 167
Mount Pocono borough, Monroe County .....	960	2 742	1 795	900	1 239	1 119
Pennsburg borough, Montgomery County .....	962	2 732	2 460	982	1 078	912
Cooper township, Clearfield County .....	963	2 731	2 590	920	1 211	1 109
Fawn township, York County .....	964	2 727	2 175	1 018	994	755
East Taylor township, Cambria County .....	965	2 726	3 073	951	1 128	1 201
Summerhill township, Cambria County .....	966	2 724	2 847	970	1 097	1 086
Highspire borough, Dauphin County .....	967	2 720	2 668	820	1 373	1 253
Dupont borough, Luzerne County .....	968	2 719	2 984	833	1 354	1 316
Morton borough, Delaware County .....	969	2 715	2 851	923	1 209	1 219
Pine Grove township, Warren County .....	970	2 712	2 756	926	1 193	1 101
Reynoldsville borough, Jefferson County .....	971	2 710	2 818	907	1 233	1 258
Wolf township, Lycoming County .....	972	2 707	2 617	966	1 102	1 013
Greene township, Beaver County .....	973	2 705	2 573	1 015	1 002	897
Clearfield township, Butler County .....	973	2 705	2 635	1 028	958	844
Mount Carmel township, Northumberland County .....	975	2 701	2 679	891	1 250	1 189
Somerset township, Washington County .....	975	2 701	2 947	952	1 126	1 135
Newton township, Lackawanna County .....	977	2 699	2 843	1 027	961	828
McSherrystown borough, Adams County .....	978	2 691	2 769	910	1 231	1 136
Marietta borough, Lancaster County .....	979	2 689	2 778	935	1 168	1 144
Complanter township, Venango County .....	980	2 687	2 968	930	1 179	1 204
Forward township, Butler County .....	980	2 687	2 339	977	1 089	1 013
Kenhorst borough, Berks County .....	982	2 679	2 918	889	1 254	1 286
Bath borough, Northampton County .....	983	2 678	2 358	952	1 126	914
Thornbury township, Chester County .....	983	2 678	1 131	971	1 095	388
Butler township, Adams County .....	983	2 678	2 514	1 006	1 024	918
Paradise township, Monroe County .....	986	2 671	2 251	857	1 306	1 317
Liberty borough, Allegheny County .....	987	2 670	2 744	938	1 162	1 144
Bridgewater township, Susquehanna County .....	988	2 668	2 368	894	1 245	1 063
Eldred township, Monroe County .....	989	2 665	2 202	987	1 069	884
Muncy borough, Lycoming County .....	990	2 663	2 702	907	1 233	1 150



**Table 7a. Rank by 2000 Population and Housing Units: 1990 and 2000—Con.**

[For information concerning historical counts, see "User Notes." For information on nonsampling error and definitions, see text]

State Minor Civil Division [2,500 or More Population]	Population			Housing units		
	2000 rank	2000	1990	2000 rank	2000	1990
<b>THE STATE—Con.</b>						
Fairfield township, Lycoming County	991	2 659	2 580	967	1 100	972
West Grove borough, Chester County	992	2 652	2 128	1 037	889	780
Curwensville borough, Clearfield County	993	2 650	2 924	889	1 254	1 263
Coudersport borough, Potter County	993	2 650	2 854	927	1 189	1 247
Price township, Monroe County	995	2 649	1 633	876	1 270	1 060
Sinking Spring borough, Berks County	996	2 639	2 467	879	1 269	1 198
West Nottingham township, Chester County	997	2 634	2 183	1 012	1 007	805
Allen township, Northampton County	998	2 630	2 626	1 004	1 030	943
Franklin township, Fayette County	999	2 628	2 640	986	1 072	1 047
Clay township, Butler County	999	2 628	2 360	1 000	1 036	898
Weatherly borough, Carbon County	1 001	2 612	2 640	1 001	1 033	994
Wormleysburg borough, Cumberland County	1 002	2 607	2 847	805	1 399	1 437
East Wheatfield township, Indiana County	1 002	2 607	2 735	958	1 115	1 081
Hatfield borough, Montgomery County	1 004	2 605	2 650	944	1 139	1 172
Morgan township, Greene County	1 005	2 600	2 887	957	1 117	1 037
Womelsdorf borough, Berks County	1 006	2 599	2 270	961	1 112	948
Emsworth borough, Allegheny County	1 007	2 598	2 892	912	1 228	1 279
Walker township, Juniata County	1 007	2 598	2 331	1 016	997	864
Winslow township, Jefferson County	1 009	2 591	2 526	959	1 114	993
Union township, Lebanon County	1 010	2 590	2 745	964	1 105	1 097
Gilpin township, Armstrong County	1 011	2 587	2 804	959	1 114	1 245
East Lansdowne borough, Delaware County	1 012	2 586	2 691	1 009	1 012	999
Coopersburg borough, Lehigh County	1 013	2 582	2 599	993	1 050	958
Sadsbury township, Chester County	1 013	2 582	2 510	1 005	1 025	915
Bear Creek township, Luzerne County	1 015	2 580	2 725	916	1 216	1 300
Rockledge borough, Montgomery County	1 016	2 577	2 679	974	1 091	1 119
Wyomissing Hills borough, Berks County	1 017	2 568	2 469	1 011	1 011	916
Hunlock township, Luzerne County	1 017	2 568	2 496	1 021	988	936
Millersburg borough, Dauphin County	1 019	2 562	2 729	855	1 315	1 294
Lackawannock township, Mercer County	1 020	2 561	2 677	1 029	952	937
Dallas borough, Luzerne County	1 021	2 557	2 567	972	1 094	1 058
Exeter township, Luzerne County	1 021	2 557	2 457	999	1 038	864
Upper Augusta township, Northumberland County	1 023	2 556	2 681	991	1 058	1 041
Warwick township, Chester County	1 023	2 556	2 575	1 001	1 033	976
Geistown borough, Cambria County	1 025	2 555	2 750	940	1 160	1 135
Fermanagh township, Juniata County	1 026	2 544	2 249	969	1 098	915
Madison township, Lackawanna County	1 027	2 542	2 207	1 023	985	802
Fairfield township, Westmoreland County	1 028	2 536	2 276	943	1 141	977
Pleasant township, Warren County	1 029	2 528	2 663	902	1 238	1 297
Jefferson township, Greene County	1 029	2 528	2 536	979	1 087	1 033
Latimore township, Adams County	1 029	2 528	2 209	1 026	973	792
Shirley township, Huntingdon County	1 032	2 526	2 494	874	1 272	1 126
Emporium borough, Cameron County	1 032	2 526	2 513	918	1 215	1 220
East Bethlehem township, Washington County	1 034	2 524	2 799	921	1 210	1 271
Nottingham township, Washington County	1 035	2 522	2 303	1 014	1 003	844
Perry township, Berks County	1 036	2 517	2 516	1 008	1 017	934
Lancaster township, Butler County	1 037	2 511	2 268	1 032	932	830
North Hopewell township, York County	1 038	2 507	2 205	1 024	984	806
Mount Union borough, Huntingdon County	1 039	2 504	2 878	867	1 288	1 373
Fawn township, Allegheny County	1 039	2 504	2 712	1 003	1 031	1 080
Bentleyville borough, Washington County	1 041	2 502	2 673	932	1 174	1 269
Texas township, Wayne County	1 042	2 501	2 613	990	1 062	1 061

**Table 8. Population by Urban and Rural and Size of Place: 2000**

[Places classified by population size. Portions of certain places may be classified as rural (see "Extended Place" in Appendix A). For information on nonsampling error and definitions, see text]

State Size of Place [Population]	Total			Urban							
	Population	Number of places	Percent of total population	Total	In place						Not in place
					All urban places (entirely or partly urban)		Entirely urban places		Partly urban places		
					Population	Number of places	Population	Number of places	Population	Number of places	
<b>The State</b> .....	<b>12 281 054</b>	<b>1 401</b>	<b>100.0</b>	<b>9 464 101</b>	<b>6 800 662</b>	<b>974</b>	<b>3 595 730</b>	<b>685</b>	<b>3 204 932</b>	<b>289</b>	<b>2 663 439</b>
<b>In place</b> .....	<b>7 166 594</b>	<b>1 401</b>	<b>58.4</b>	<b>6 800 662</b>	<b>6 800 662</b>	<b>974</b>	<b>3 595 730</b>	<b>685</b>	<b>3 204 932</b>	<b>289</b>	<b>(X)</b>
Place of—											
1,000,000 or more .....	1 517 550	1	12.4	1 517 550	1 517 550	1	—	—	1 517 550	1	(X)
500,000 to 999,999 .....	—	—	—	—	—	—	—	—	—	—	(X)
250,000 to 499,999 .....	334 563	1	2.7	334 563	334 563	1	—	—	334 563	1	(X)
100,000 to 249,999 .....	210 349	2	1.7	210 320	210 320	2	—	—	210 320	2	(X)
50,000 to 99,999 .....	339 265	5	2.8	338 114	338 114	5	135 173	2	202 941	3	(X)
25,000 to 49,999 .....	720 225	21	5.9	704 821	704 821	21	441 722	13	263 099	8	(X)
10,000 to 24,999 .....	1 113 567	77	9.1	1 089 898	1 089 898	77	909 637	63	180 261	14	(X)
5,000 to 9,999 .....	1 212 565	172	9.9	1 202 234	1 202 234	172	1 028 458	145	173 776	27	(X)
2,500 to 4,999 .....	908 894	256	7.4	875 188	875 188	253	712 949	201	162 239	52	(X)
2,000 to 2,499 .....	194 792	87	1.6	166 798	166 798	76	144 090	64	22 708	12	(X)
1,500 to 1,999 .....	191 511	111	1.6	153 905	153 905	93	108 851	63	45 054	30	(X)
1,000 to 1,499 .....	178 173	145	1.5	109 233	109 233	97	56 888	46	52 345	51	(X)
500 to 999 .....	164 159	222	1.3	80 365	80 365	113	49 836	64	30 529	49	(X)
200 to 499 .....	68 984	203	0.6	16 359	16 359	51	7 823	21	8 536	30	(X)
Less than 200 .....	11 997	98	0.1	1 314	1 314	12	303	3	1 011	9	(X)
<b>Cumulative summary:</b>											
Place of—											
1,000,000 or more .....	1 517 550	1	12.4	1 517 550	1 517 550	1	—	—	1 517 550	1	(X)
500,000 or more .....	1 517 550	1	12.4	1 517 550	1 517 550	1	—	—	1 517 550	1	(X)
250,000 or more .....	1 852 113	2	15.1	1 852 113	1 852 113	2	—	—	1 852 113	2	(X)
100,000 or more .....	2 062 462	4	16.8	2 062 433	2 062 433	4	—	—	2 062 433	4	(X)
50,000 or more .....	2 401 727	9	19.6	2 400 547	2 400 547	9	135 173	2	2 265 374	7	(X)
25,000 or more .....	3 121 952	30	25.4	3 105 368	3 105 368	30	576 895	15	2 528 473	15	(X)
10,000 or more .....	4 235 519	107	34.5	4 195 266	4 195 266	107	1 486 532	78	2 708 734	29	(X)
5,000 or more .....	5 448 084	279	44.4	5 397 500	5 397 500	279	2 514 990	223	2 882 510	56	(X)
2,500 or more .....	6 356 978	535	51.8	6 272 688	6 272 688	532	3 227 939	424	3 044 749	108	(X)
2,000 or more .....	6 551 770	622	53.3	6 439 486	6 439 486	608	3 372 029	488	3 067 457	120	(X)
1,500 or more .....	6 743 281	733	54.9	6 593 391	6 593 391	701	3 480 880	551	3 112 511	150	(X)
1,000 or more .....	6 921 454	878	56.4	6 702 624	6 702 624	798	3 537 768	597	3 164 856	201	(X)
500 or more .....	7 085 613	1 100	57.7	6 782 989	6 782 989	911	3 587 604	661	3 195 385	250	(X)
200 or more .....	7 154 597	1 303	58.3	6 799 348	6 799 348	962	3 595 427	682	3 203 921	280	(X)
<b>Not in place</b> .....	<b>5 114 460</b>	<b>(X)</b>	<b>41.6</b>	<b>2 663 439</b>	<b>(X)</b>	<b>(X)</b>	<b>(X)</b>	<b>(X)</b>	<b>(X)</b>	<b>(X)</b>	<b>2 663 439</b>

**Table 8. Population by Urban and Rural and Size of Place: 2000—Con.**

[Places classified by population size. Portions of certain places may be classified as rural (see "Extended Place" in Appendix A). For information on nonsampling error and definitions, see text]

Rural								State Size of Place [Population]
Total	In place						Not in place	
	All rural places (entirely or partly rural)		Entirely rural places		Partly rural places			
	Population	Number of places	Population	Number of places	Population	Number of places		
<b>2 816 953</b>	<b>365 932</b>	<b>716</b>	<b>259 693</b>	<b>427</b>	<b>106 239</b>	<b>289</b>	<b>2 451 021</b>	<b>The State</b>
<b>365 932</b>	<b>365 932</b>	<b>716</b>	<b>259 693</b>	<b>427</b>	<b>106 239</b>	<b>289</b>	(X)	<b>In place</b>
—	—	1	—	—	—	1	(X)	Place of— 1,000,000 or more
—	—	—	—	—	—	—	(X)	500,000 to 999,999
—	—	1	—	—	—	1	(X)	250,000 to 499,999
29	29	2	—	—	29	2	(X)	100,000 to 249,999
1 151	1 151	3	—	—	1 151	3	(X)	50,000 to 99,999
15 404	15 404	8	—	—	15 404	8	(X)	25,000 to 49,999
23 669	23 669	14	—	—	23 669	14	(X)	10,000 to 24,999
10 331	10 331	27	—	—	10 331	27	(X)	5,000 to 9,999
33 706	33 706	55	8 550	3	25 156	52	(X)	2,500 to 4,999
27 994	27 994	23	23 736	11	4 258	12	(X)	2,000 to 2,499
37 606	37 606	48	30 303	18	7 303	30	(X)	1,500 to 1,999
68 940	68 940	99	57 558	48	11 382	51	(X)	1,000 to 1,499
83 794	83 794	158	78 458	109	5 336	49	(X)	500 to 999
52 625	52 625	182	50 555	152	2 070	30	(X)	200 to 499
10 683	10 683	95	10 533	86	150	9	(X)	Less than 200
								<b>Cumulative summary:</b>
—	—	1	—	—	—	1	(X)	Place of— 1,000,000 or more
—	—	1	—	—	—	1	(X)	500,000 or more
—	—	2	—	—	—	2	(X)	250,000 or more
29	29	4	—	—	29	4	(X)	100,000 or more
1 180	1 180	7	—	—	1 180	7	(X)	50,000 or more
16 584	16 584	15	—	—	16 584	15	(X)	25,000 or more
40 253	40 253	29	—	—	40 253	29	(X)	10,000 or more
50 584	50 584	56	—	—	50 584	56	(X)	5,000 or more
84 290	84 290	111	8 550	3	75 740	108	(X)	2,500 or more
112 284	112 284	134	32 286	14	79 998	120	(X)	2,000 or more
149 890	149 890	182	62 589	32	87 301	150	(X)	1,500 or more
218 830	218 830	281	120 147	80	98 683	201	(X)	1,000 or more
302 624	302 624	439	198 605	189	104 019	250	(X)	500 or more
355 249	355 249	621	249 160	341	106 089	280	(X)	200 or more
<b>2 451 021</b>	(X)	(X)	(X)	(X)	(X)	(X)	<b>2 451 021</b>	<b>Not in place</b>

**Table 9. Population, Housing Units, and Land Area by Urban and Rural and Size of Urban Area: 2000**

[Areas classified by population size. For information on nonsampling error and definitions, see text]

State Urban and Rural Size of Urban Area [Population]	Population		Housing units		Land area		Number of urban areas		
	Total	Percent distribution	Total	Percent distribution	In square miles	Percent distribution	Total	Entirely in state	Partly in state
<b>The State</b> .....	<b>12 281 054</b>	<b>100.0</b>	<b>5 249 750</b>	<b>100.0</b>	<b>44 816.61</b>	<b>100.0</b>	<b>142</b>	<b>126</b>	<b>16</b>
<b>Urban</b> .....	<b>9 464 101</b>	<b>77.1</b>	<b>4 012 828</b>	<b>76.4</b>	<b>4 255.97</b>	<b>9.5</b>	<b>142</b>	<b>126</b>	<b>16</b>
In central place .....	3 354 704	27.3	1 486 707	28.3	573.65	1.3	(X)	(X)	(X)
Not in central place .....	6 109 397	49.7	2 526 121	48.1	3 682.32	8.2	(X)	(X)	(X)
In urbanized area .....	8 210 985	66.9	3 476 313	66.2	3 453.20	7.7	22	16	6
In central place .....	2 732 769	22.3	1 208 397	23.0	348.80	0.8	(X)	(X)	(X)
Not in central place .....	5 478 216	44.6	2 267 916	43.2	3 104.40	6.9	(X)	(X)	(X)
1,000,000 or more .....	5 326 763	43.4	2 249 214	42.8	1 968.49	4.4	2	1	1
In central place .....	1 906 079	15.5	844 368	16.1	200.62	0.4	(X)	(X)	(X)
Not in central place .....	3 420 684	27.9	1 404 846	26.8	1 767.88	3.9	(X)	(X)	(X)
500,000 to 999,999 .....	547 056	4.5	223 920	4.3	273.80	0.6	1	-	1
In central place .....	177 774	1.4	75 519	1.4	33.28	0.1	(X)	(X)	(X)
Not in central place .....	369 282	3.0	148 401	2.8	240.52	0.5	(X)	(X)	(X)
250,000 to 499,999 .....	1 111 461	9.1	480 402	9.2	585.45	1.3	4	3	1
In central place .....	180 733	1.5	82 267	1.6	29.91	0.1	(X)	(X)	(X)
Not in central place .....	930 728	7.6	398 135	7.6	555.54	1.2	(X)	(X)	(X)
100,000 to 249,999 .....	632 762	5.2	265 338	5.1	301.48	0.7	5	3	2
In central place .....	225 757	1.8	97 785	1.9	34.04	0.1	(X)	(X)	(X)
Not in central place .....	407 005	3.3	167 553	3.2	267.45	0.6	(X)	(X)	(X)
50,000 to 99,999 .....	592 943	4.8	257 439	4.9	323.97	0.7	10	9	1
In central place .....	242 426	2.0	108 458	2.1	50.96	0.1	(X)	(X)	(X)
Not in central place .....	350 517	2.9	148 981	2.8	273.02	0.6	(X)	(X)	(X)
In urban cluster .....	1 253 116	10.2	536 515	10.2	802.77	1.8	120	110	10
In central place .....	621 935	5.1	278 310	5.3	224.85	0.5	(X)	(X)	(X)
Not in central place .....	631 181	5.1	258 205	4.9	577.92	1.3	(X)	(X)	(X)
25,000 or more .....	426 404	3.5	182 089	3.5	262.64	0.6	13	11	2
In central place .....	178 158	1.5	77 601	1.5	50.02	0.1	(X)	(X)	(X)
Not in central place .....	248 246	2.0	104 488	2.0	212.62	0.5	(X)	(X)	(X)
10,000 to 24,999 .....	437 026	3.6	189 290	3.6	279.11	0.6	29	24	5
In central place .....	213 410	1.7	97 311	1.9	72.24	0.2	(X)	(X)	(X)
Not in central place .....	223 616	1.8	91 979	1.8	206.87	0.5	(X)	(X)	(X)
5,000 to 9,999 .....	225 054	1.8	92 315	1.8	148.63	0.3	31	30	1
In central place .....	125 184	1.0	55 303	1.1	53.96	0.1	(X)	(X)	(X)
Not in central place .....	99 870	0.8	37 012	0.7	94.67	0.2	(X)	(X)	(X)
2,500 to 4,999 .....	164 632	1.3	72 821	1.4	112.40	0.3	47	45	2
In central place .....	105 183	0.9	48 095	0.9	48.63	0.1	(X)	(X)	(X)
Not in central place .....	59 449	0.5	24 726	0.5	63.76	0.1	(X)	(X)	(X)
<b>Cumulative summary:</b>									
Urban area of—									
1,000,000 or more .....	5 326 763	43.4	2 249 214	42.8	1 968.49	4.4	2	1	1
In central place .....	1 906 079	15.5	844 368	16.1	200.62	0.4	(X)	(X)	(X)
Not in central place .....	3 420 684	27.9	1 404 846	26.8	1 767.88	3.9	(X)	(X)	(X)
500,000 or more .....	5 873 819	47.8	2 473 134	47.1	2 242.29	5.0	3	1	2
In central place .....	2 083 853	17.0	919 887	17.5	233.90	0.5	(X)	(X)	(X)
Not in central place .....	3 789 966	30.9	1 553 247	29.6	2 008.40	4.5	(X)	(X)	(X)
250,000 or more .....	6 985 280	56.9	2 953 536	56.3	2 827.74	6.3	7	4	3
In central place .....	2 264 586	18.4	1 002 154	19.1	263.81	0.6	(X)	(X)	(X)
Not in central place .....	4 720 694	38.4	1 951 382	37.2	2 563.94	5.7	(X)	(X)	(X)
100,000 or more .....	7 618 042	62.0	3 218 874	61.3	3 129.22	7.0	12	7	5
In central place .....	2 490 343	20.3	1 099 939	21.0	297.84	0.7	(X)	(X)	(X)
Not in central place .....	5 127 699	41.8	2 118 935	40.4	2 831.38	6.3	(X)	(X)	(X)
50,000 or more .....	8 210 985	66.9	3 476 313	66.2	3 453.20	7.7	22	16	6
In central place .....	2 732 769	22.3	1 208 397	23.0	348.80	0.8	(X)	(X)	(X)
Not in central place .....	5 478 216	44.6	2 267 916	43.2	3 104.40	6.9	(X)	(X)	(X)
25,000 or more .....	8 637 389	70.3	3 658 402	69.7	3 715.84	8.3	35	27	8
In central place .....	2 910 927	23.7	1 285 998	24.5	398.82	0.9	(X)	(X)	(X)
Not in central place .....	5 726 462	46.6	2 372 404	45.2	3 317.02	7.4	(X)	(X)	(X)
10,000 or more .....	9 074 415	73.9	3 847 692	73.3	3 994.95	8.9	64	51	13
In central place .....	3 124 337	25.4	1 383 309	26.3	471.06	1.1	(X)	(X)	(X)
Not in central place .....	5 950 078	48.4	2 464 383	46.9	3 523.89	7.9	(X)	(X)	(X)
5,000 or more .....	9 299 469	75.7	3 940 007	75.1	4 143.57	9.2	95	81	14
In central place .....	3 249 521	26.5	1 438 612	27.4	525.02	1.2	(X)	(X)	(X)
Not in central place .....	6 049 948	49.3	2 501 395	47.6	3 618.56	8.1	(X)	(X)	(X)
2,500 or more .....	9 464 101	77.1	4 012 828	76.4	4 255.97	9.5	142	126	16
In central place .....	3 354 704	27.3	1 486 707	28.3	573.65	1.3	(X)	(X)	(X)
Not in central place .....	6 109 397	49.7	2 526 121	48.1	3 682.32	8.2	(X)	(X)	(X)
<b>Rural</b> .....	<b>2 816 953</b>	<b>22.9</b>	<b>1 236 922</b>	<b>23.6</b>	<b>40 560.64</b>	<b>90.5</b>	<b>(X)</b>	<b>(X)</b>	<b>(X)</b>

# Appendixes

---

Several appendixes traditionally found in printed reports are now available in a separate volume. See PHC-3-A, *Population and Housing Unit Counts, Selected Appendixes*, in print or on the Internet at <http://www.census.gov/prod/cen2000/phc-3-a.pdf> for the following:

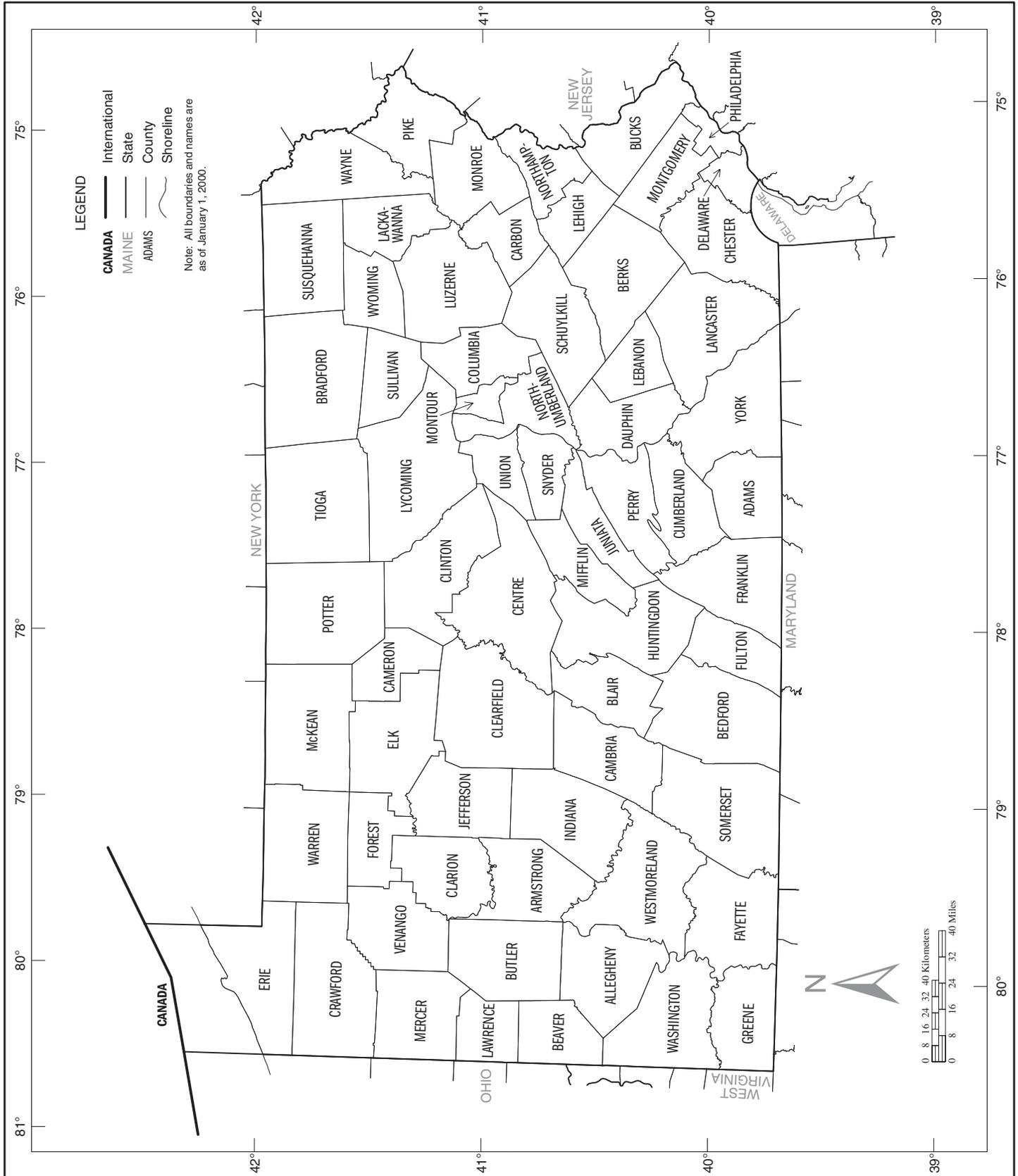
- Appendix A. Geographic Terms and Concepts
- Appendix B. Definitions of Subject Characteristics
- Appendix C. Data Collection and Processing Procedures
- Appendix D. Questionnaire
- Appendix E. Data Products and User Assistance
- Appendix G. Accuracy of the Data
- Appendix H. Acknowledgments

This Appendix section contains:

- Appendix F. Maps

# Appendix F. Maps

## Counties

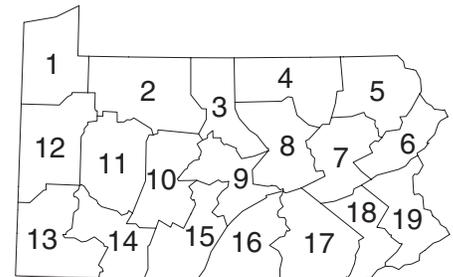


# County Subdivision Outline Map Legend and County Location Index

## Map Legend

---	International
---	State
<b>ERIE</b>	County
---	YORK
---	County Subdivision <sup>1</sup>
---	ROME
---	Incorporated Place <sup>1</sup>
---	Zena
---	Census Designated Place <sup>1</sup>
---	Lake Erie
---	Large River, Lake, Water Body, or Shoreline
←	A fishhook joins contiguous and/or discontinuous parts of the same geographic entity

## Map Sections



<sup>1</sup> A '\*' following a place name indicates that the place is coextensive with a separate county subdivision. The county subdivision name is shown only if different than the name of the place. A '10' following a place name indicates that the place is an independent place or independent city. An independent place is not part of any legal county subdivision and thus serves as the statistical equivalent of a legal county subdivision. An independent city is not part of any county or legal county subdivision and thus serves as both the statistical equivalent of a county and a legal county subdivision. The name for the county subdivision is always the same as that of the place and never shown separately on the map.

Note: All legal boundaries and names are as of January 1, 2000. Where international, state, county, and/or county subdivision boundaries coincide, the map shows the boundary symbol for the highest level of these geographic entities. The county boundary is always shown. Where a county subdivision boundary coincides with a place boundary, the map does not show the place boundary symbol. Any geographic entity name may include '(pt.)' if some portion of the entity extends beyond the limits of the map area displayed on the page, or if multiple discontinuous pieces of the entity have been discretely labeled on the page. A geographic entity name may include '(pts.)' if many discontinuous pieces exist for that entity that cannot be discretely labeled. The boundaries shown on this map are for Census Bureau statistical data collection and tabulation purposes only; their depiction and designation for statistical purposes does not constitute a determination of jurisdictional authority or rights of ownership or entitlement.

## County Location Index

This list presents the reference coordinates for each county on the county subdivision outline map. Map section numbers refer to the county subdivision outline maps only.

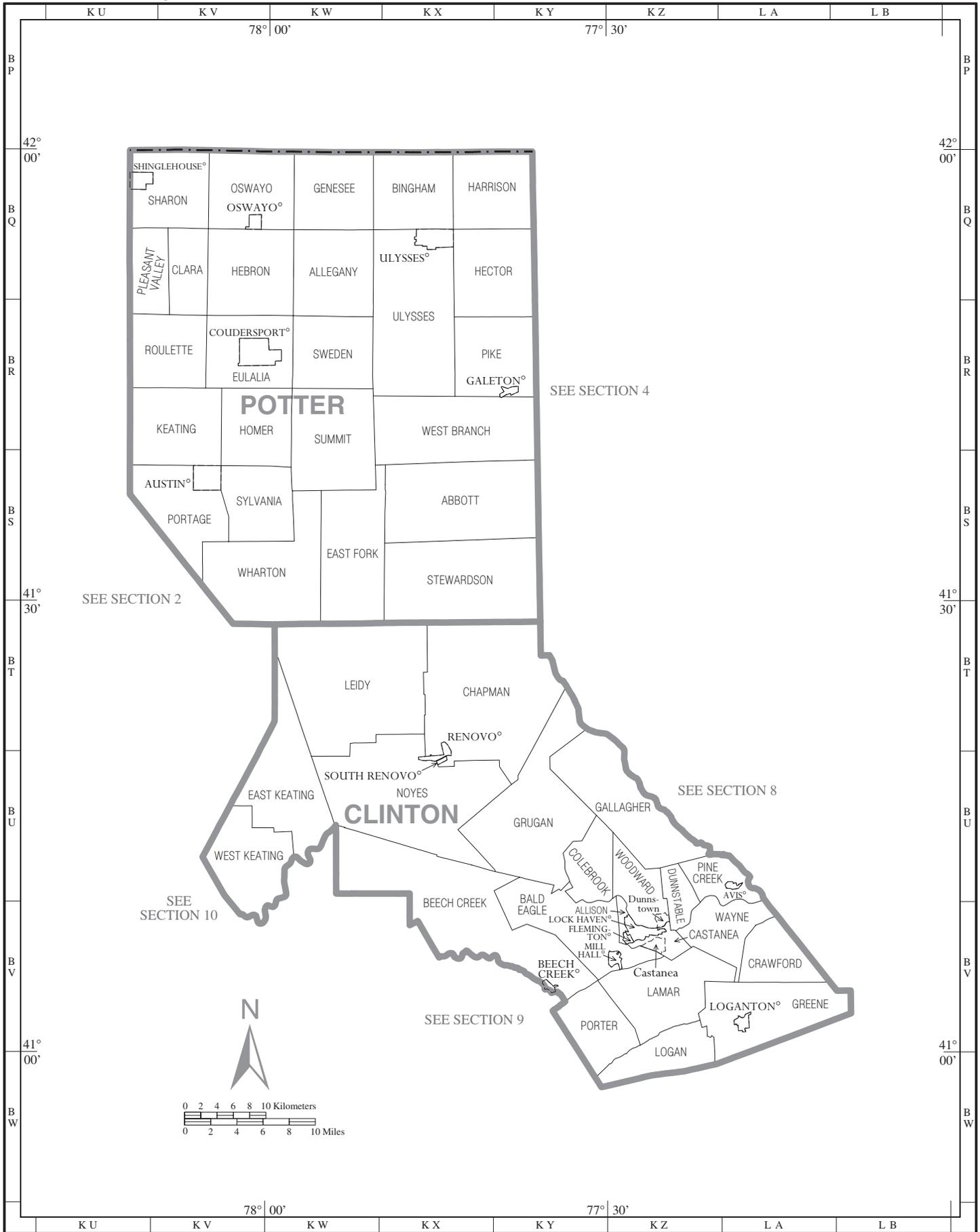
COUNTY	MAP SEC	MAP REF	COUNTY	MAP SEC	MAP REF	COUNTY	MAP SEC	MAP REF
Adams.....	16	LA-CC	Fulton.....	15	KV-CC	Sullivan.....	4	LE-BT
Allegheny.....	13	KK-BZ	Greene.....	13	KI-CC	Susquehanna.....	5	LJ-BR
Armstrong.....	11	KN-BX	Huntingdon.....	15	KW-BZ	Tioga.....	4	LA-BR
Beaver.....	12	KH-BX	Indiana.....	11	KP-BY	Union.....	8	LB-BW
Bedford.....	15	KT-CB	Jefferson.....	11	KQ-BV	Venango.....	12	KL-BT
Berks.....	18	LI-BZ	Juniata.....	9	KZ-BY	Warren.....	2	KO-BR
Blair.....	10	KT-BZ	Lackawanna.....	5	LK-BT	Washington.....	13	KI-CA
Bradford.....	4	LE-BR	Lancaster.....	17	LG-CB	Wayne.....	5	LM-BS
Bucks.....	19	LN-BZ	Lawrence.....	12	KH-BW	Westmoreland.....	14	KN-CA
Butler.....	12	KK-BW	Lebanon.....	17	LF-BZ	Wyoming.....	5	LH-BS
Cambria.....	10	KR-BZ	Lehigh.....	19	LK-BY	York.....	17	LD-CC
Cameron.....	2	KU-BT	Luzerne.....	7	LI-BU			
Carbon.....	6	LJ-BW	Lycoming.....	8	LB-BT			
Centre.....	9	KX-BW	McKean.....	2	KS-BR			
Chester.....	18	LJ-CC	Mercer.....	12	KI-BU			
Clarion.....	11	KN-BU	Mifflin.....	9	KY-BY			
Clearfield.....	10	KT-BV	Monroe.....	6	LL-BV			
Clinton.....	3	KY-BU	Montgomery.....	19	LL-CA			
Columbia.....	7	LF-BV	Montour.....	8	LE-BV			
Crawford.....	1	KJ-BR	Northampton.....	19	LM-BX			
Cumberland.....	16	LA-CB	Northumberland.....	8	LD-BW			
Dauphin.....	17	LD-BZ	Perry.....	16	LA-BZ			
Delaware.....	19	LL-CC	Philadelphia.....	19	LN-CB			
Elk.....	2	KS-BT	Pike.....	6	LN-BU			
Erie.....	1	KJ-BP	Potter.....	3	KW-BR			
Fayette.....	13	KM-CC	Schuylkill.....	7	LG-BX			
Forest.....	2	KO-BS	Snyder.....	8	LB-BX			
Franklin.....	16	KX-CC	Somerset.....	14	KP-CC			



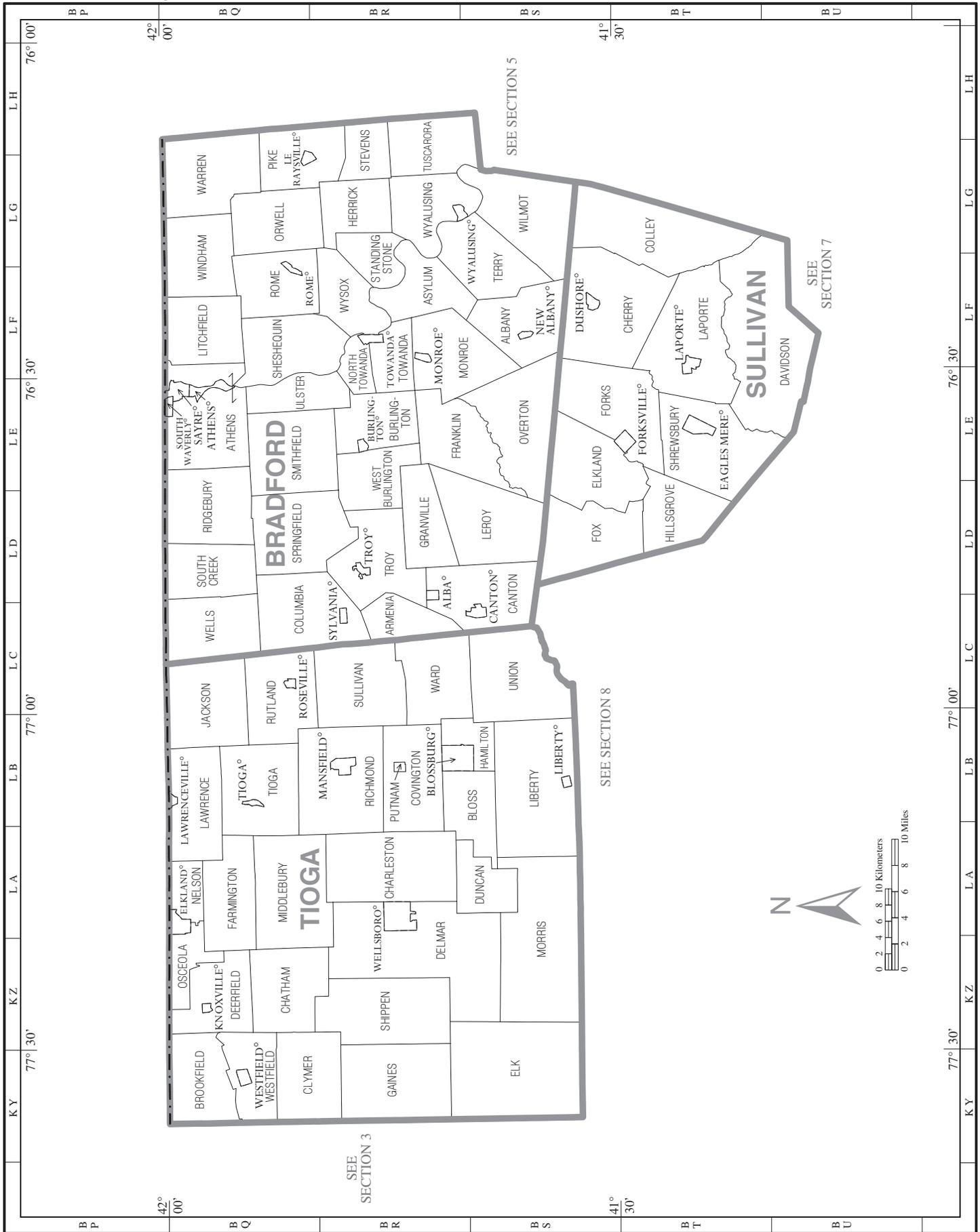




**Counties, County Subdivisions, and Places – Section 3**



# Counties, County Subdivisions, and Places - Section 4

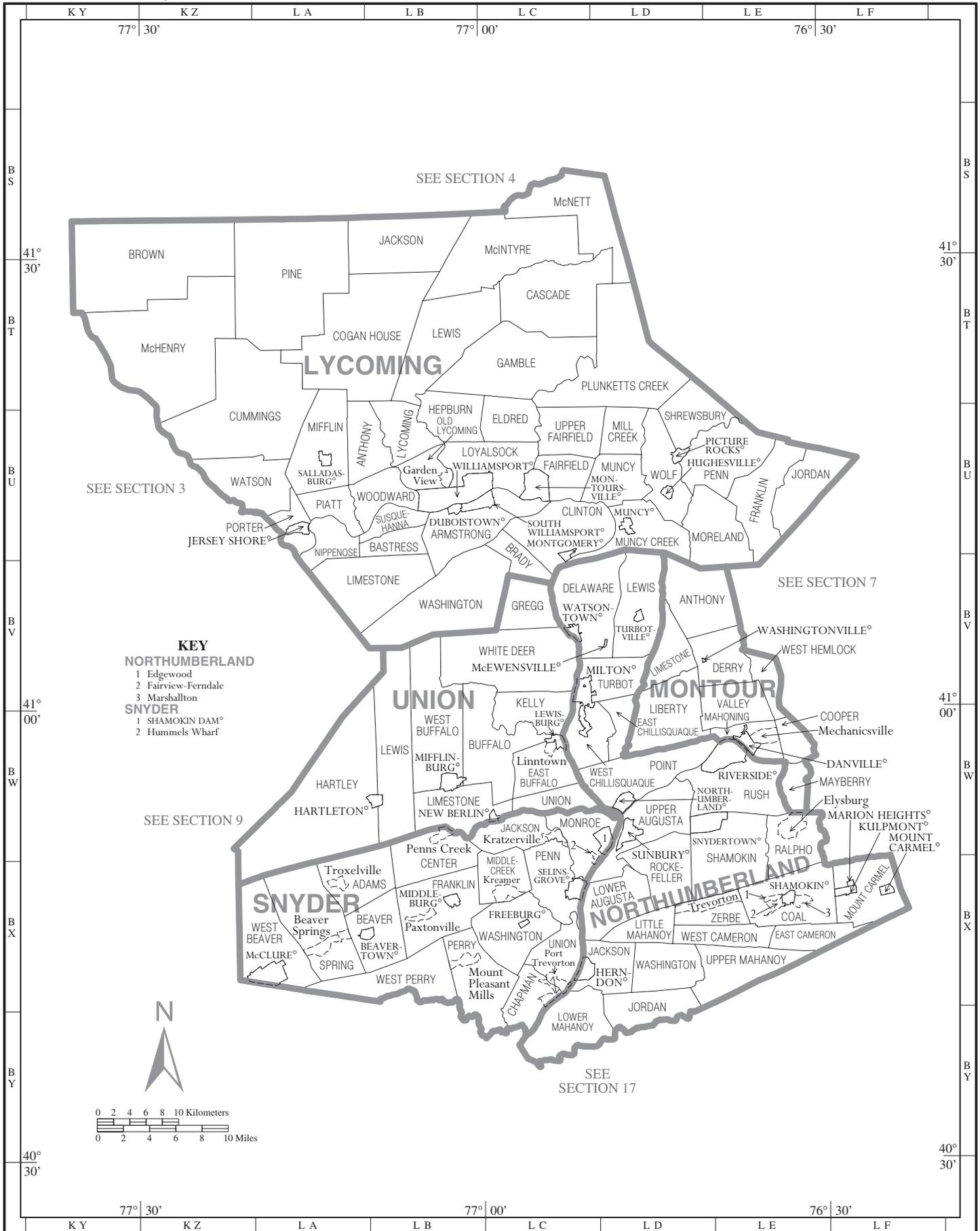








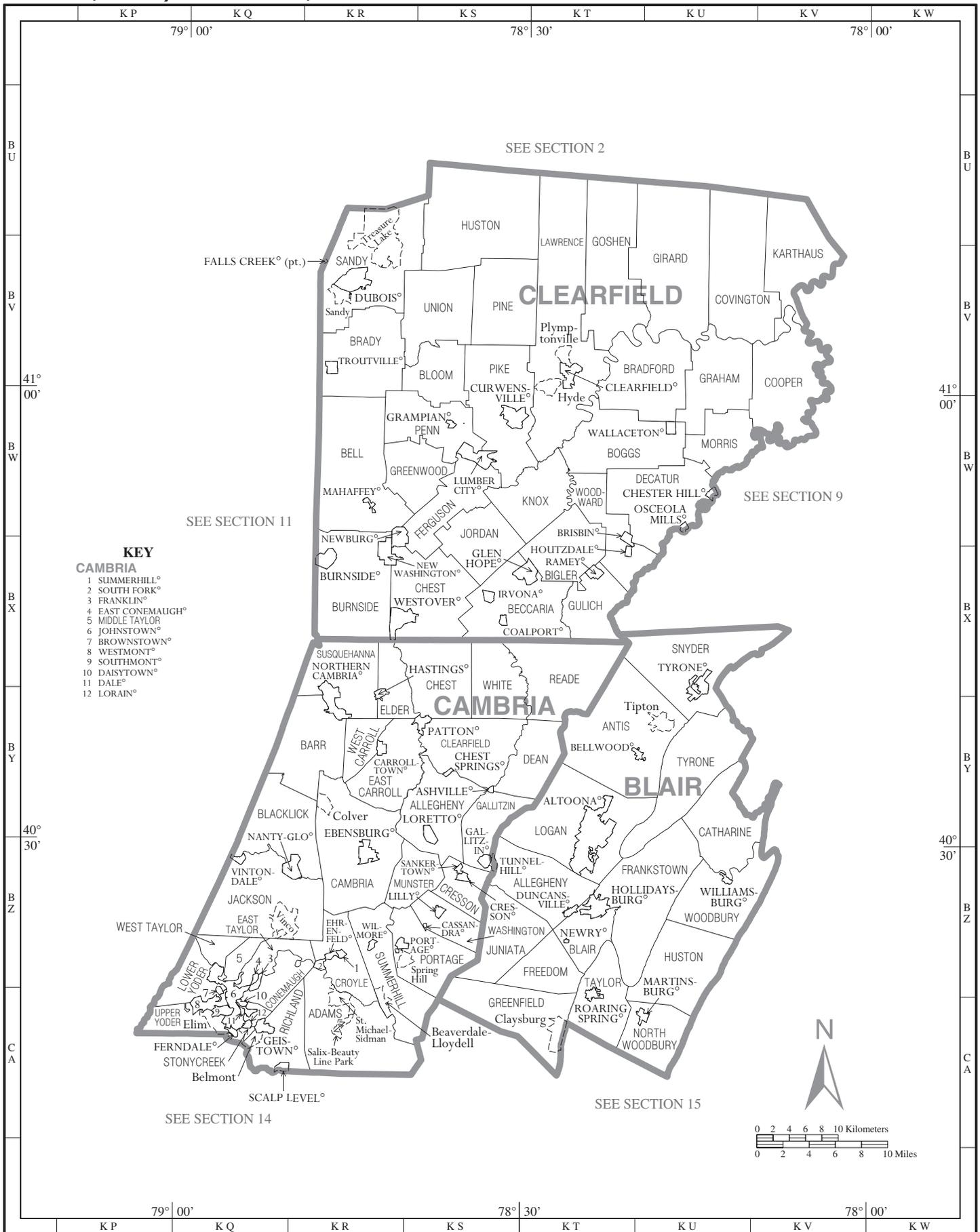
**Counties, County Subdivisions, and Places – Section 8**





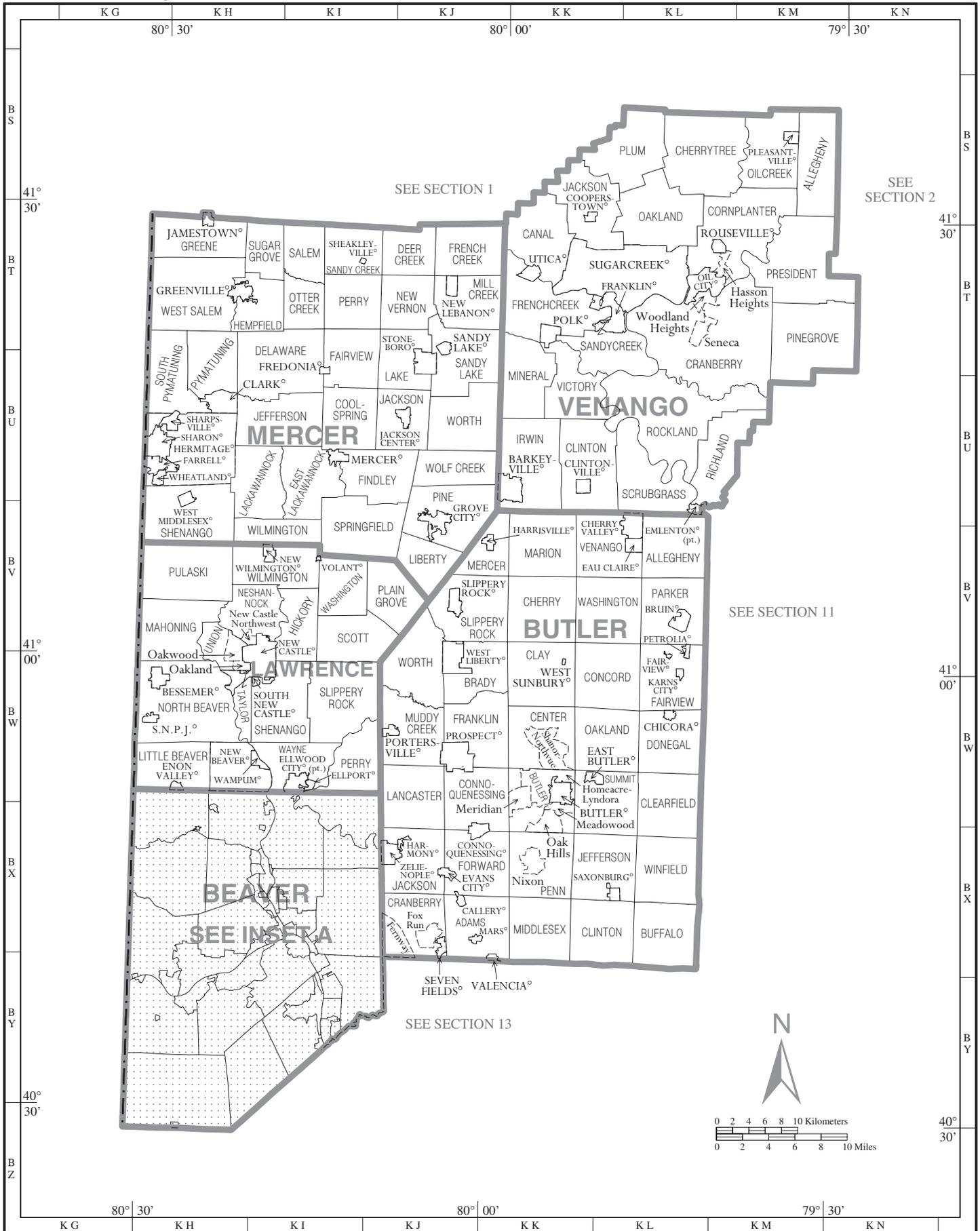


**Counties, County Subdivisions, and Places – Section 10**



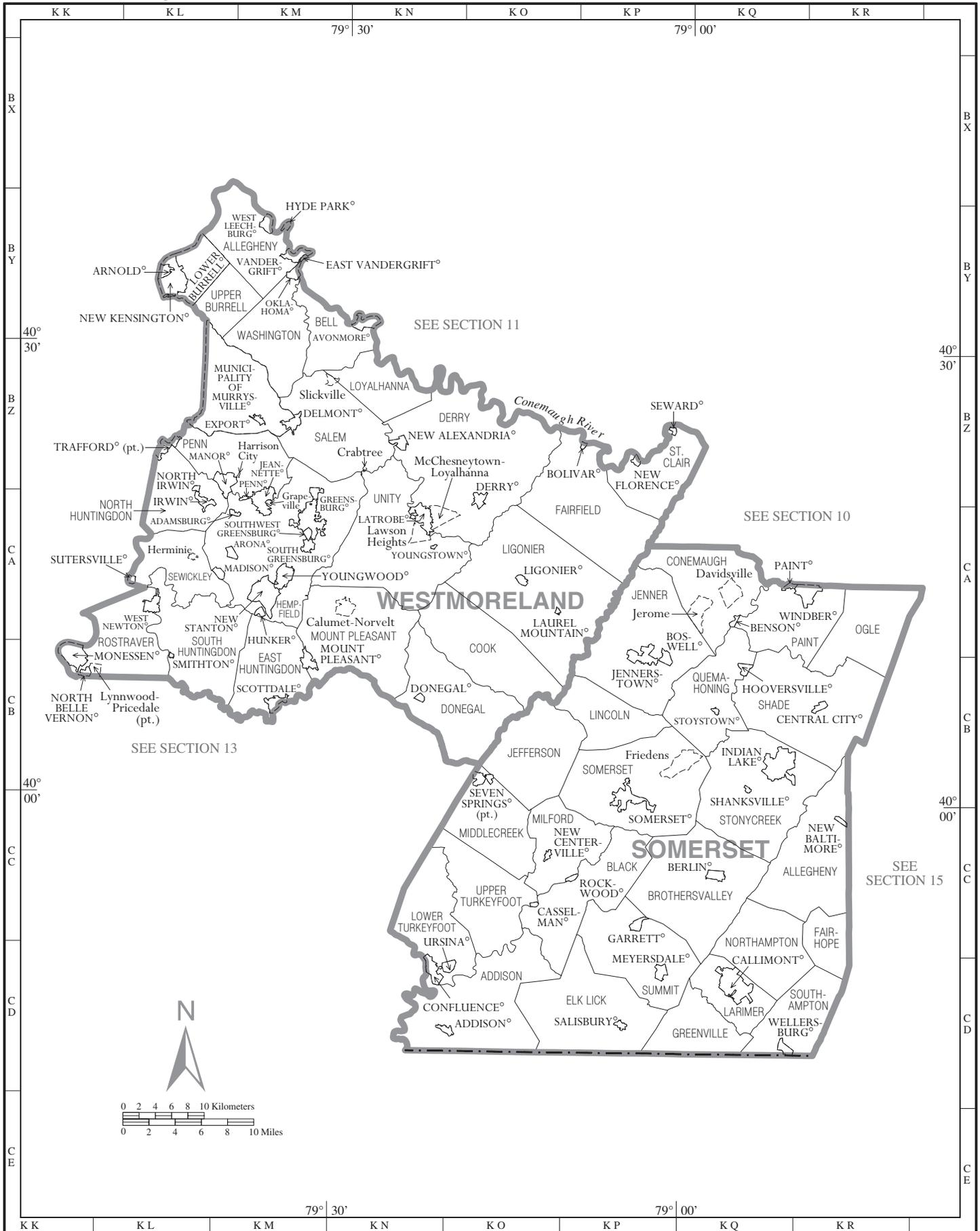


**Counties, County Subdivisions, and Places – Section 12**

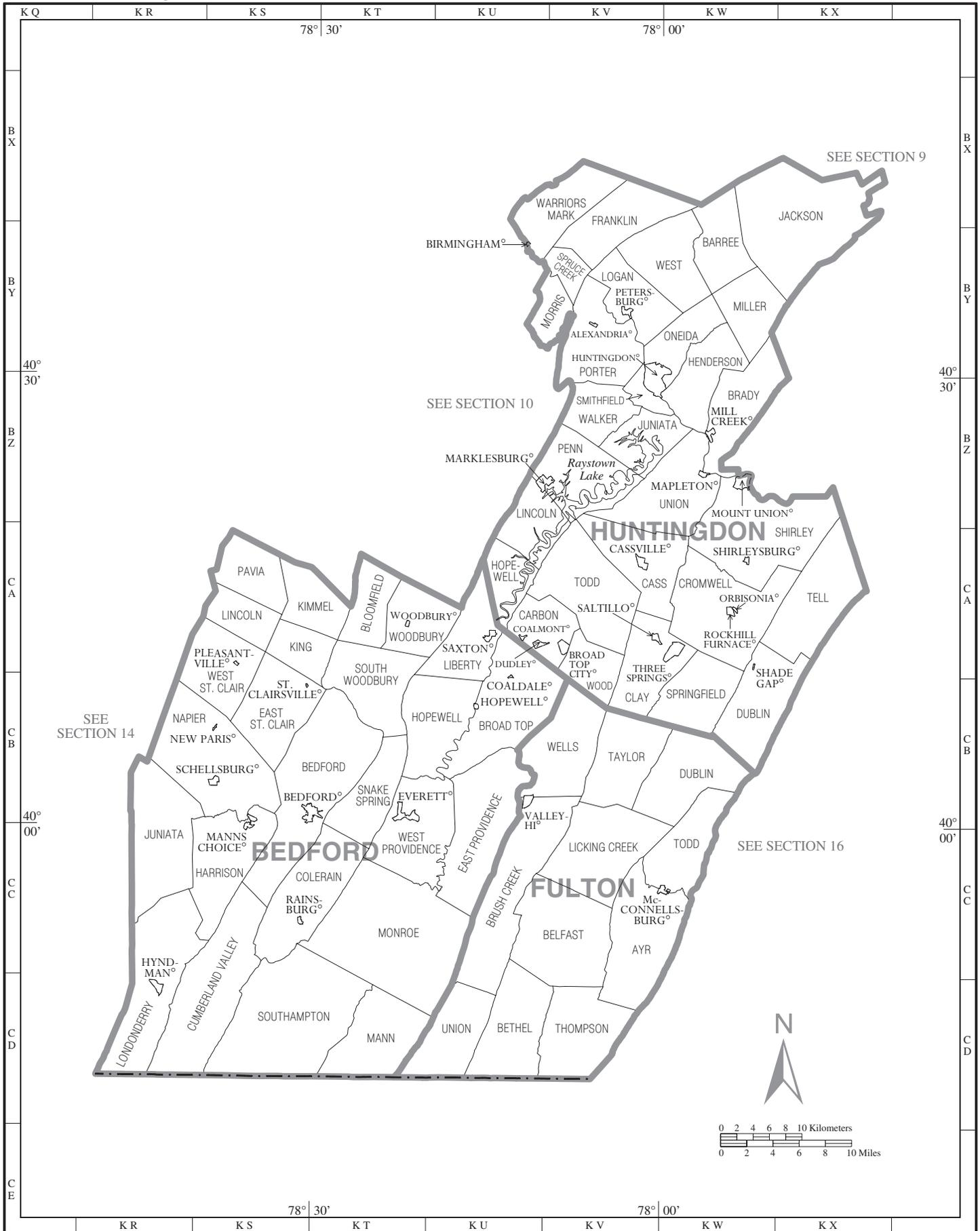




**Counties, County Subdivisions, and Places – Section 14**

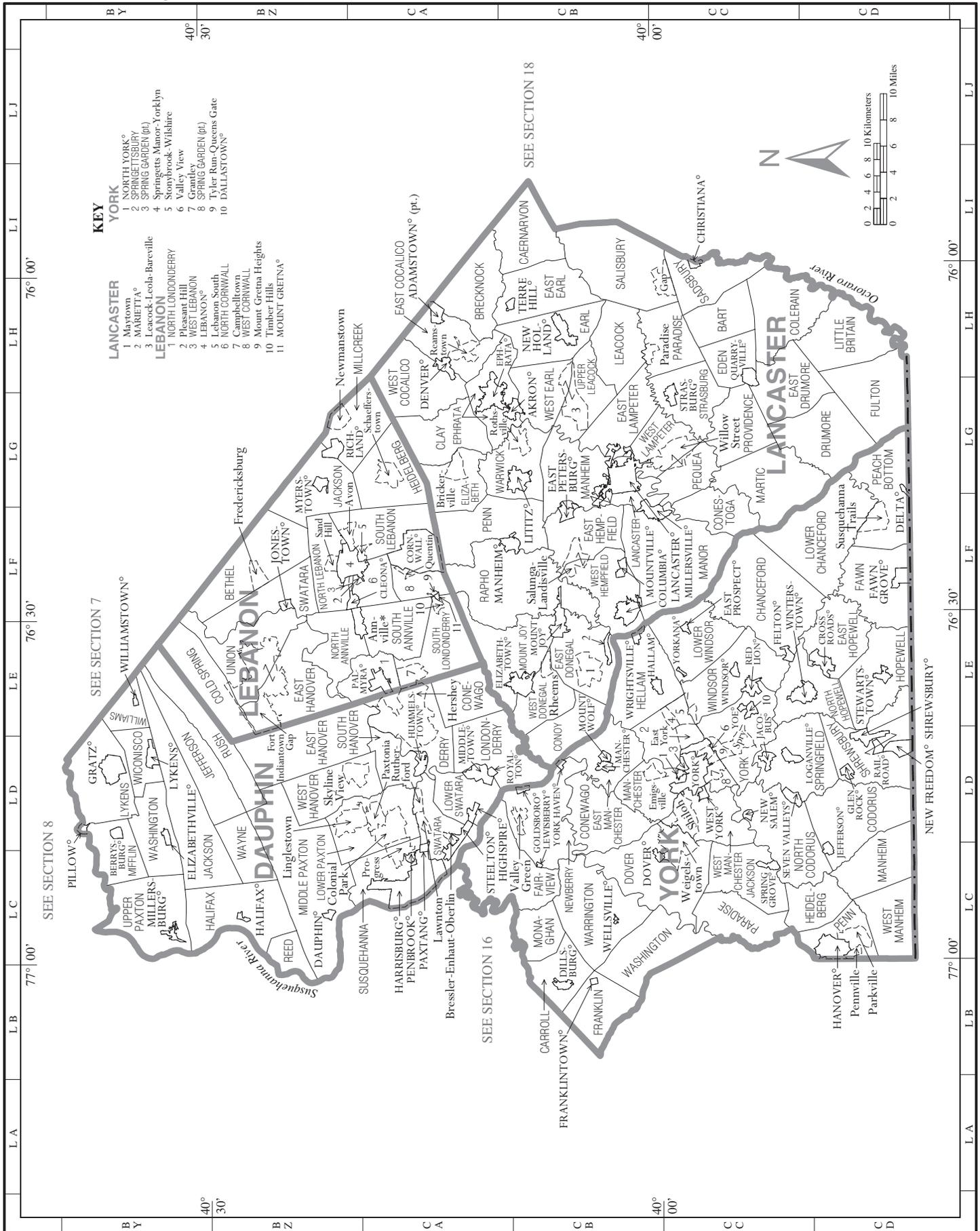


**Counties, County Subdivisions, and Places – Section 15**



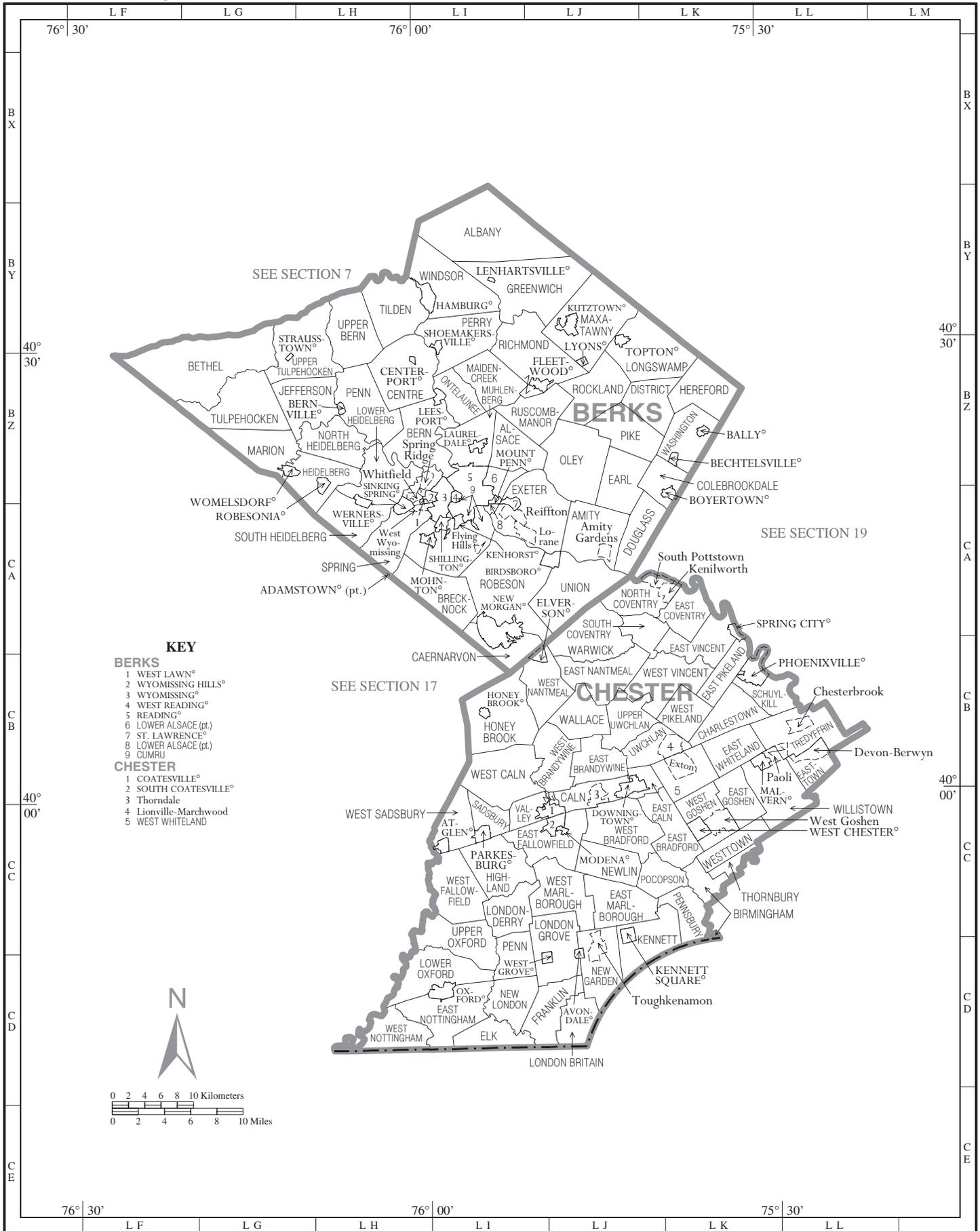


# Counties, County Subdivisions, and Places – Section 17

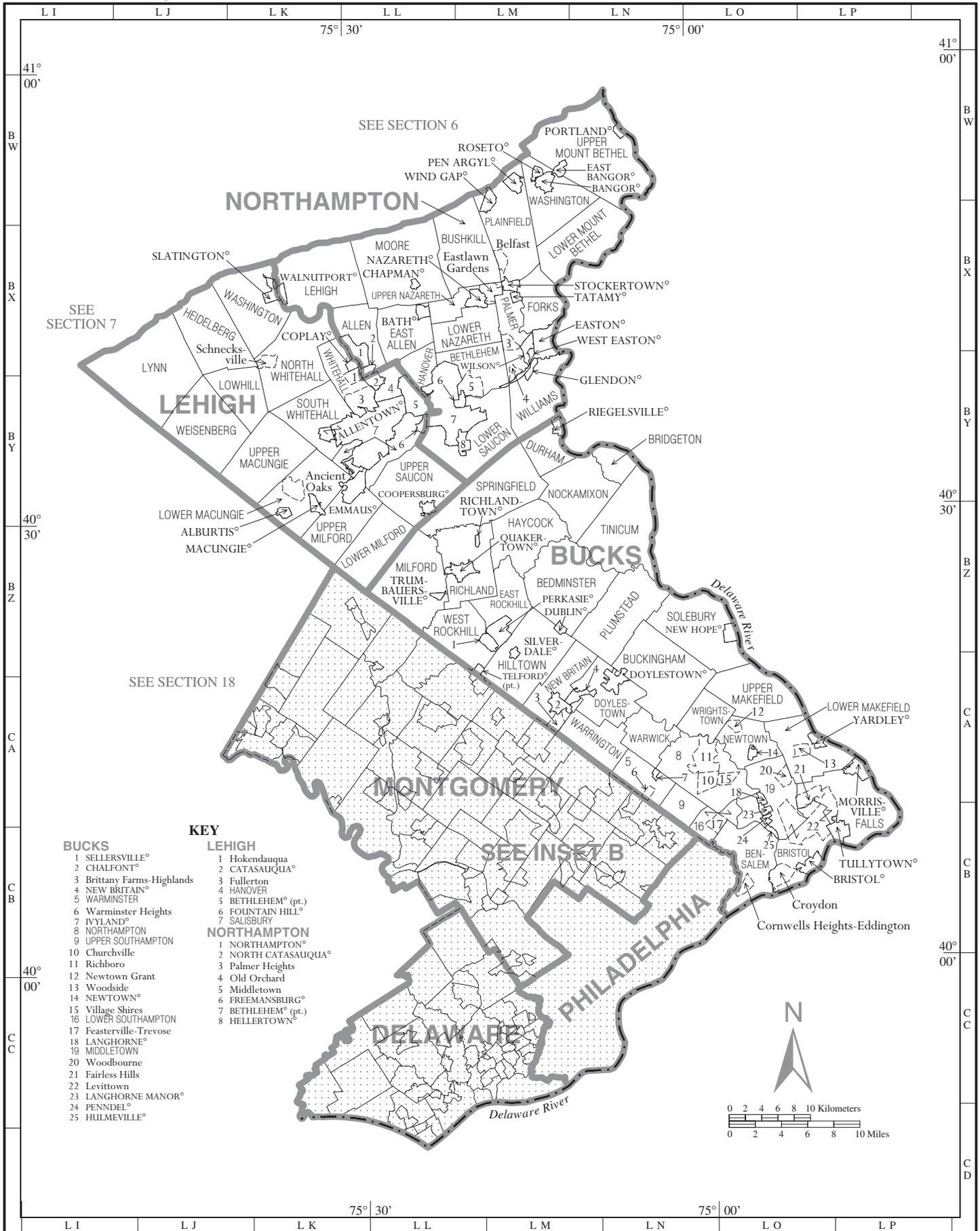




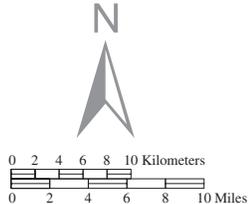
# Counties, County Subdivisions, and Places – Section 18



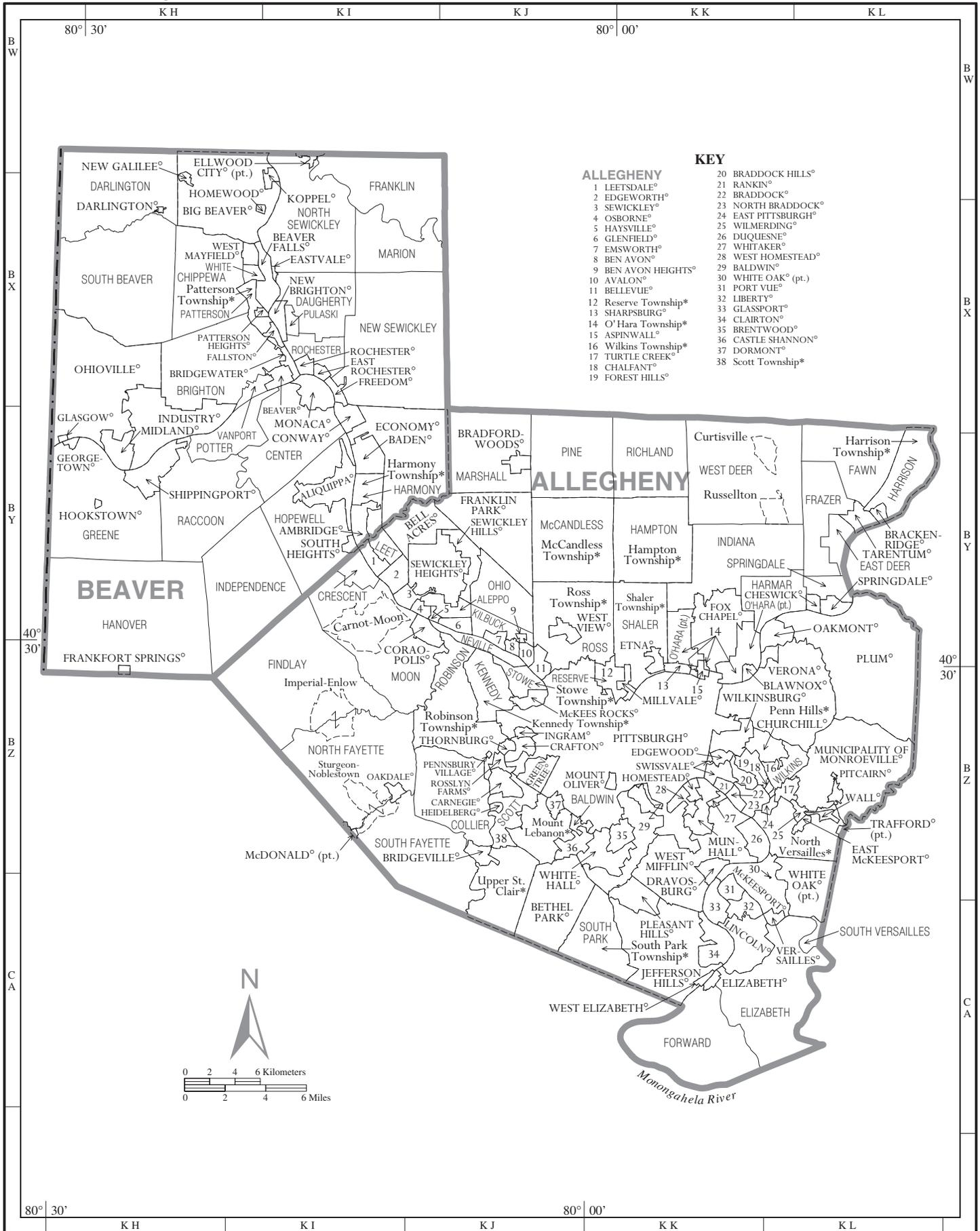
**Counties, County Subdivisions, and Places – Section 19**



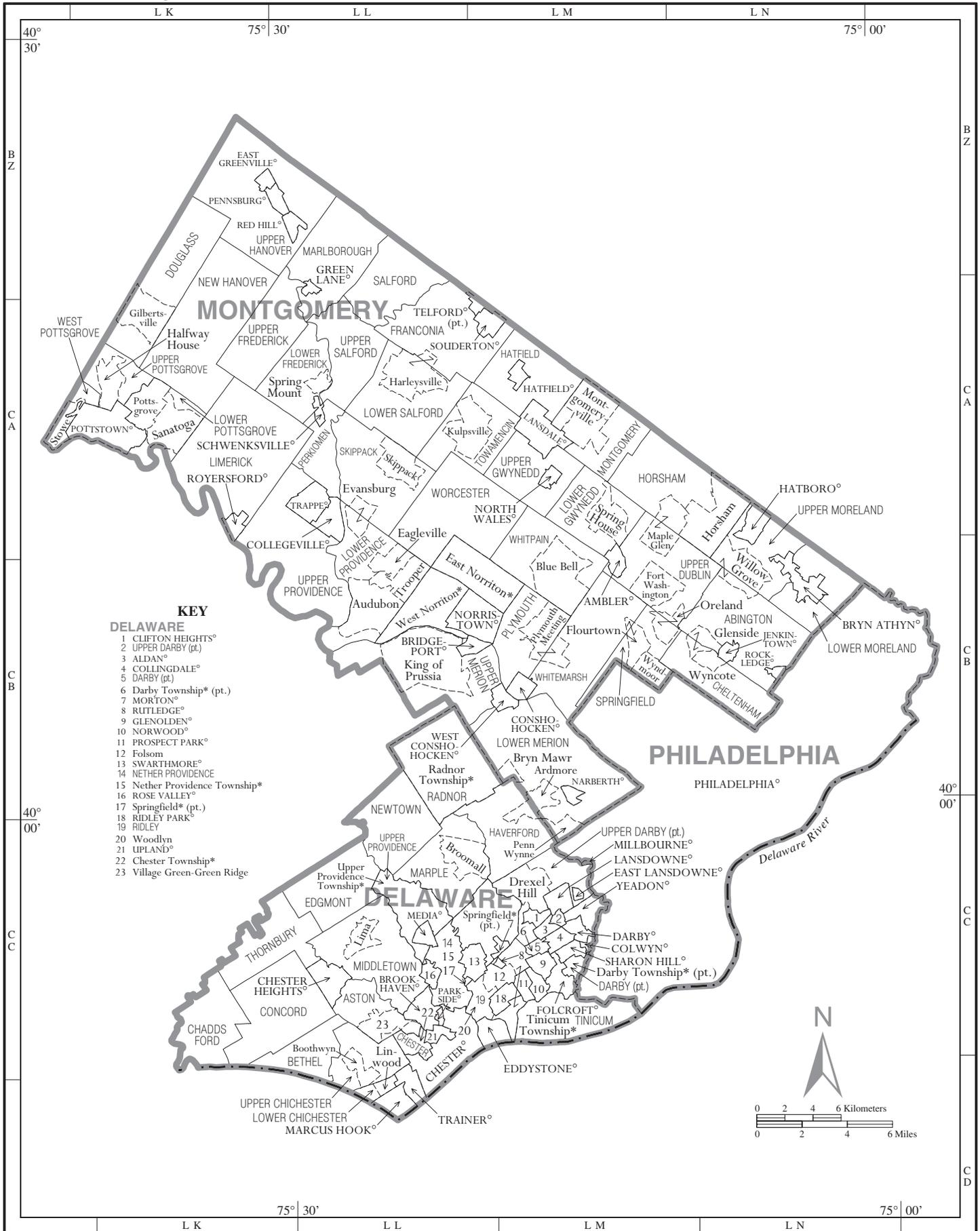
- KEY**
- BUCKS**
    - 1 SELLERSVILLE°
    - 2 CHALFONT°
    - 3 BRITANNY FARMS-HIGHLANDS
    - 4 NEW BRITAIN°
    - 5 WARMINSTER
    - 6 WARMINSTER HEIGHTS
    - 7 IYLAND°
    - 8 NORTHAMPTON
    - 9 UPPER SOUTHAMPTON
    - 10 Churchville
    - 11 Newtown Grant
    - 12 Woodside
    - 13 NEWTOWN°
    - 14 Village Shires
    - 15 LOWER SOUTHAMPTON
    - 16 Feasterville-Trevose
    - 17 LANGHORNE°
    - 18 MIDDLETOWN
    - 19 Woodbourne
    - 20 Fairless Hills
    - 21 Levittown
    - 22 LANGHORNE MANOR°
    - 23 PENNDEL°
    - 24 HULMEVILLE°
  - LEHIGH**
    - 1 Hokendauqua
    - 2 CATASAUQUA°
    - 3 Fullerton
    - 4 HANOVER
    - 5 BETHLEHEM° (pt.)
    - 6 FOUNTAIN HILL°
    - 7 SALISBURY
  - NORTHAMPTON**
    - 1 NORTHAMPTON°
    - 2 NORTH CATASAUQUA°
    - 3 Palmer Heights
    - 4 Old Orchard
    - 5 Middletown
    - 6 FREEMANSBURG°
    - 7 BETHLEHEM° (pt.)
    - 8 HELLERTOWN°



# Counties, County Subdivisions, and Places – Inset A



**Counties, County Subdivisions, and Places – Inset B**



# Metropolitan Areas, Counties, and Central Cities

