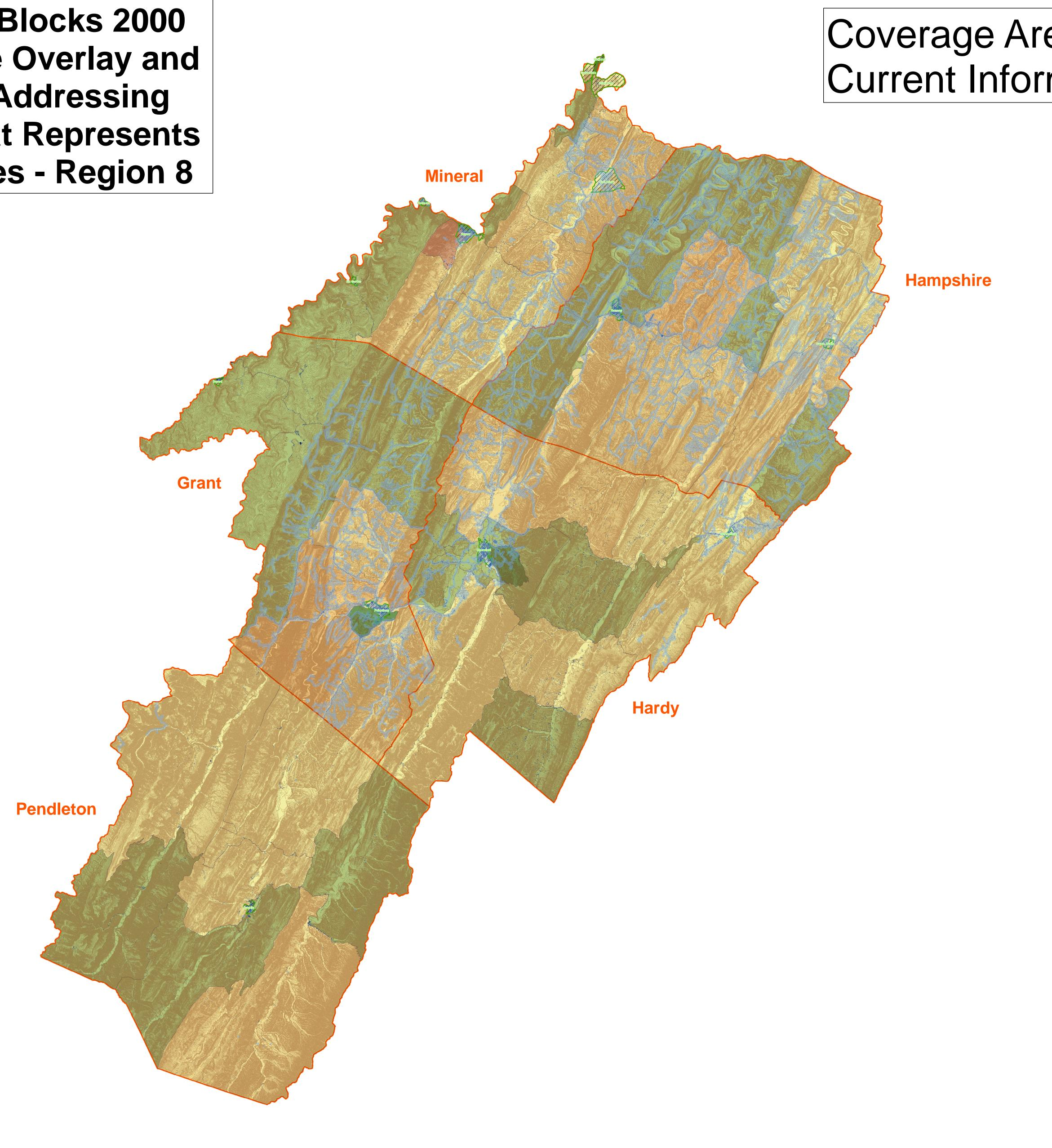
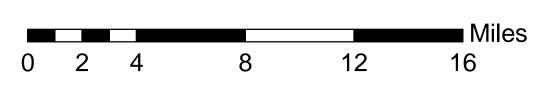


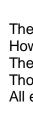


West Virginia Census Blocks 2000 with 20 ft. Contour Line Overlay and Sites from Statewide Addressing and Mapping Board that Represents Multiple Structure Types - Region 8











Coverage Areas based on Current Information Provided

The representations contained herein are for information purposes only. Best efforts are undertaken to insure the accuracy of this information. However, all warranties regarding the accuracy of this map and any representations or inferences derived there from are hereby expressly disclaimed. The State of West Virginia and its partners neither assume nor accept any liability for the accuracy of these data. Those relying upon this information assume the risk of loss exclusively for any potential inaccuracy. All errors and omissions brought to the attention of the State of West Virginia will be promptly corrected.





