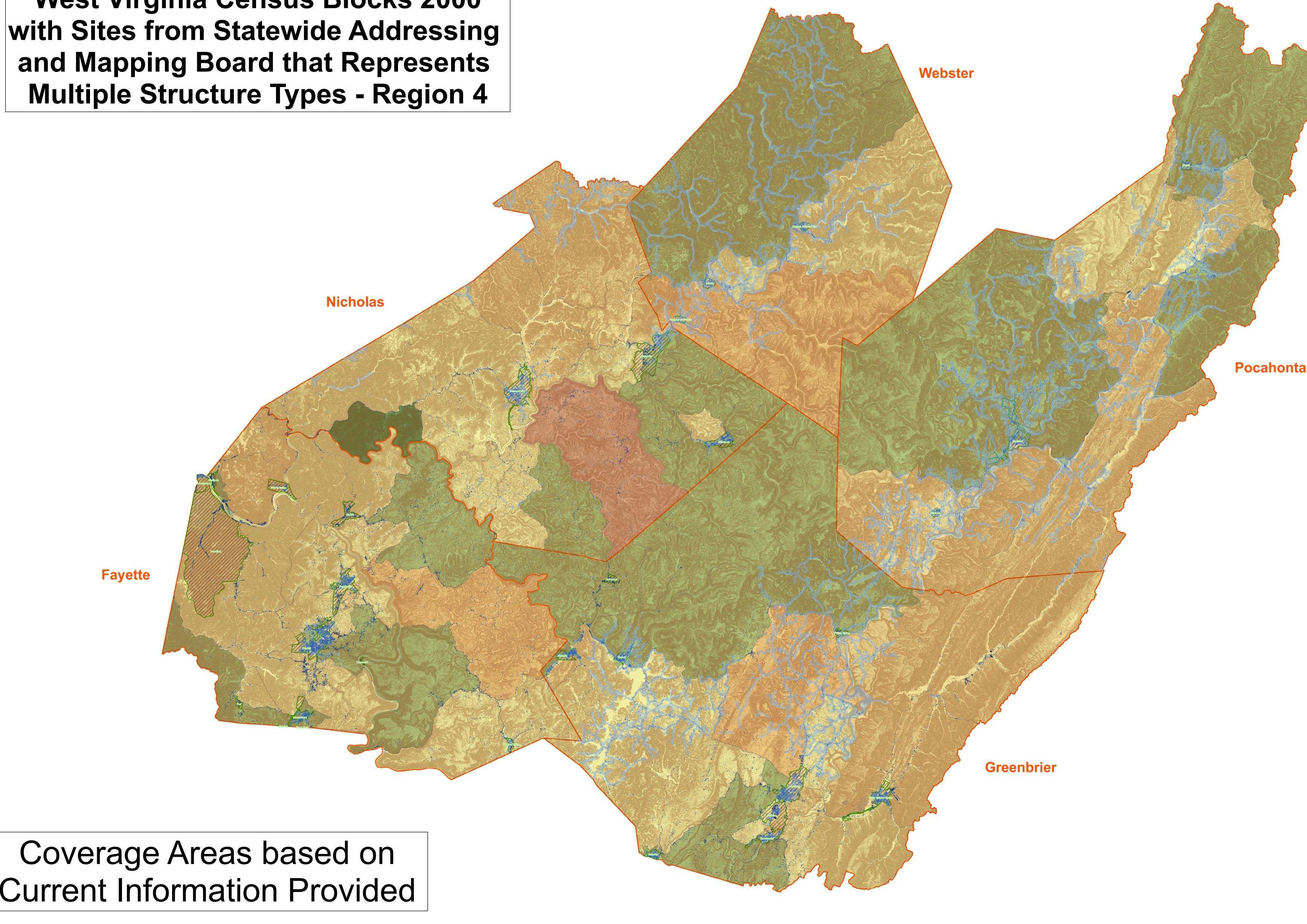




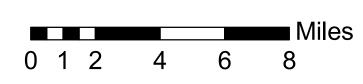
West Virginia Census Blocks 2000

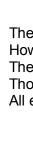


Coverage Areas based on Current Information Provided

Projection: Transverse_Mercator Coordinate System: NAD 1983 UTM Zone 17N









The representations contained herein are for information purposes only. Best efforts are undertaken to insure the accuracy of this information. However, all warranties regarding the accuracy of this map and any representations or inferences derived there from are hereby expressly disclaimed. The State of West Virginia and its partners neither assume nor accept any liability for the accuracy of these data. Those relying upon this information assume the risk of loss exclusively for any potential inaccuracy. All errors and omissions brought to the attention of the State of West Virginia will be promptly corrected.



as		
Г		
	Legend	
	Region 4 Sites	
	20 ft. Contours	
	Coverage	
	Counties WV Census Blocks	
	POP2000	
	0 - 499	
	500 - 999	
	1000 - 1499	
	1500 - 1999	
	2000 - 2999	
	3000 - 3999	
	4000 - 4999	
	4000 - 4999 5000 - 6999	

July 23, 2009