





NOAA National Weather Service

Serving the Nation's Environmental Forecasting Needs




Dr. Jack Hayes

Assistant Administrator for Weather Services



April 3, 2009

Outline





- ➤ Mission
- Impacts on Society
- NWS Overview
- Issues &
 Challenges



Mission

- Provide climate, water, weather forecasts and warnings to protect life and property and enhance the economy.
- NWS information and infrastructure are vital for other government organizations, private sector, public, and global community
 Y6 billion



- > 1.5 million forecasts
- > 50,000 warnings

observations

Impacts on Society In the News

Southeast gets a soaking

More showers and storms are forecast for parts of the Gulf (heavy rainfall last week. Twenty river gauges in the region a or major flood today.

Major flooding

Extensive inundation of structures and roads. Significant evacuations of people and/or transfer of property to higher elevations.

Moderate flooding Some inundation of

structures and roads streams. Some evacua of people and/or prop are necessary.



The New York Times

River Receding Despite Snowstorm

By KIRK JOHNSON Published: March 31, 2009

FARGO, N.D. - A powerful spring snowstorm that began on Monday here intensified into Tuesday, with blowing and drifting snow and blizzard conditions in rural areas near the city. But neither the storm nor the accompanying winds were expected to immediately affect water levels in Red River, which have fallen more than two feet since a record-setting crest level set over the weekend, and continued to fall into the morning.

National Weather Service confirms tornado touch down

Posted: Monday, March 30, 2009 3:27 pm

Email E Print


The National Weather Service confirmed a tornado Street and wreaked havoc for about a mile before and Clark boulevards.

"It was a really short lived tornado," explained Tim County Emergency Services.


The NWS classified the tornado as an EF-0 with ma maximum width of 50 yards and path of one mile. estimated more than \$4.4 million in property dama



Giving a voice to Tennessee's most dynamic city



Impacts on Society Increased National Needs—2008



Devastating Tornado Year More Than 1,600 Tornadoes | 125 Fatalities

- Feb. 5-6 "Super Tuesday" Outbreak | 57 Fatalities
- May 10-11 "Mother's Day" Outbreak | 24 Fatalities



Record-Breaking Floods Heavy Rainfall Across Central and Southern U.S.

 36,000 people affected | Millions of acres of land submerged

20 Fatalities | Floods exceeded 500-year levels in some



Record-Breaking Hurricane Season 16 Named Storms (incl. 8 Hurricanes) in Atlantic

- · Fourth most active season on record
- Six consecutive named storms made landfall on U.S. mainland
- NWS issued accurate pre- and mid-season outlooks.









Impacts on Society Increased National Needs

1/3 of US GDP sensitive to weather and climate (\$4.5 trillion*)

A Typical Year Brings



6 Hurricanes

1270 Tornadoes

loes 5000 F





10,000 Violent Thunderstorms

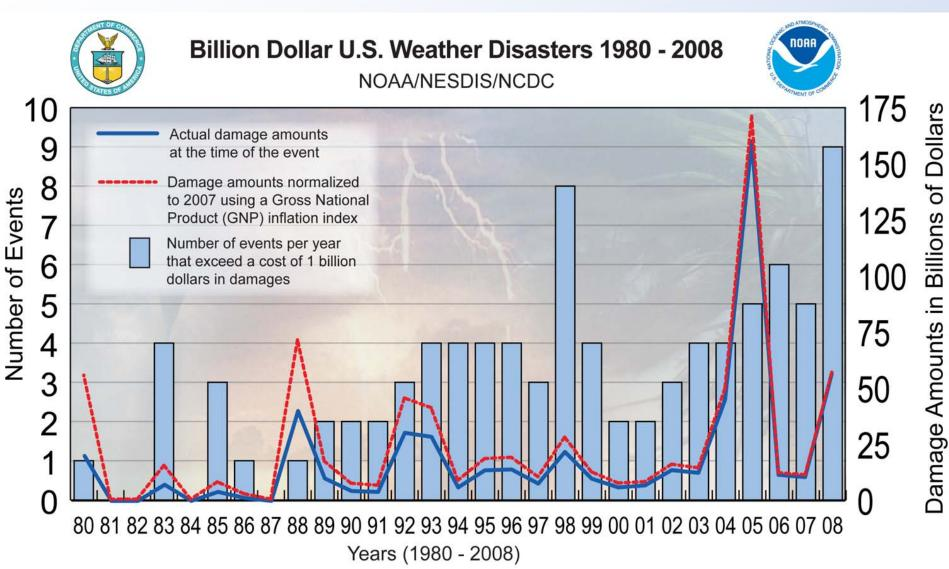


Drought Conditions 500 Deaths 5000 Injuries \$14B in Losses



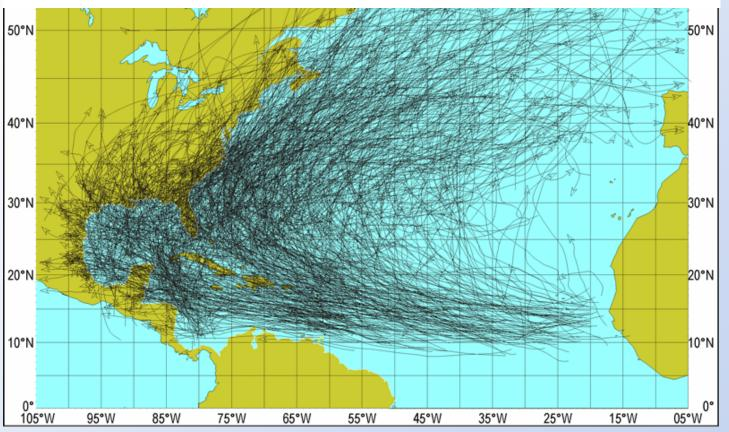


Impacts on Society Economic Losses





Atlantic Tropical Cyclones since 1886







Impacts on Society Severe Weather

January 10, 2008 Caledonia, MS





- > EF-3 Tornado
- > 41 min. lead time
- 2,000 people inside no fatalities, 3 minor injuries





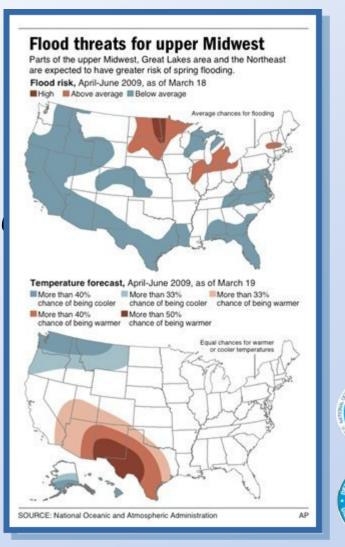



Impacts on Society Water Resources

Red River of the North Flooding

- > Outlook Issued January 9
- Warning Issued March 19
- Warning Updated March 2







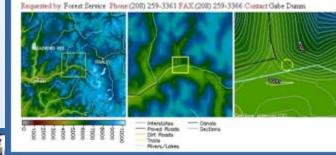


Impacts on Society Wildfires

Fire Weather Support 2008

1,781 IMET days
20,025 Red Flag Warnings

Lowman Corridor/ Wapiti (Proposed ignition time: 930 MD/T 10/20/04) (Requested 753 MD/T 10/19/04) Forecast complete at 739 MD/T 10/20/04





National Weather Service

and Property

Protecting

Impacts on Society Marine and Coastal Use

- Coastal & Ocean weather
- Tsunami detection and warning
- Ocean wave forecasts





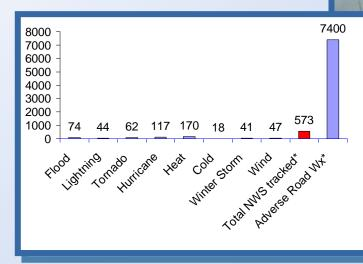






Impacts on Society Surface Transportation


- The impacts of adverse weather, annually, on the Nation's roads are signific
 - ➤ 7,400 deaths
 - > 1.4 million crashes
 - > More than 600,000 injuries
 - \$42 billion in economic los



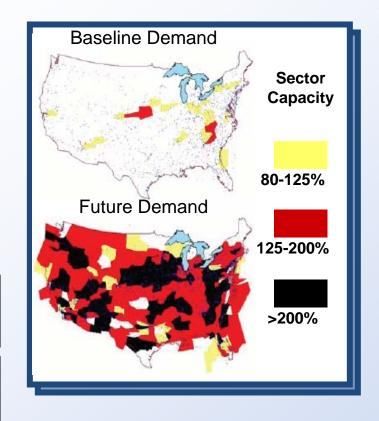








Impacts on Society Air Transportation



\$41B cost of Air Traffic Delays

- 67% of delays are weather related 2/3 avoidable
- Improved Forecasts offer potential savings of \$18B annually


National Weather Service

Protecting Lives and Property


Impacts on Society Solar Activity

Rapidly growing National need for Space Weather forecasts Aviation – polar routes

- GPS used in drilling, surveying,
 - surveying, agriculture, aviation, DoD operations, much more
- Space Operations commercial space industry, commercial human space flight










Impacts on Society Climate Variability




Climate Services

- Seasonal Outlooks
 - Hurricanes
 - Drought
 - > Precip/Temperature
 - Spring Flood Outlook

Broad Societal Impacts

- > Agriculture
- Wildfires
- Energy
- > Water resources







Impacts on Society Energy Resources

Money


06/19/2001 - Updated 09:29 AM ET Forecast: 1 degree is worth \$1B in power savings

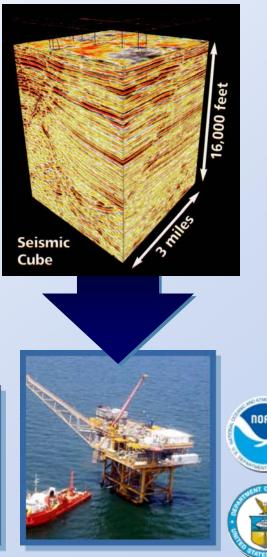
By Del Jones, USA TODAY

CHATTANOOGA, Tenn. — The annual cost of electricity could decrease by at least \$1 billion if the accuracy of weather forecasts improved 1 degree Fahrenheit.




































NWS Overview The average person only sees the tip of the iceberg

NWR Internet **Private Weather Companies**

SERVICE

122 Weather Forecast Offices

Issue Local Forecasts &

Warnings

ΤV

Radio

National Centers for Environmental Prediction

Model Simulations Climate & Seasonal Outlooks Aviation & Marine Forecasts Storm & Tornado Prediction Hurricane Forecasts Space Weather Forecasts

13 River Forecast Centers

Hydropower, Flood warnings Irrigation, River Navigation

Observations

Radar Network, Satellites, Weather Balloons, Ground-level Observations at Airports, Aircraft, Lightning Network, Data Buoys, Stream Gauge Network, 11,000 Volunteer Daily-data Collectors, Thousands of Volunteer Storm Spotters

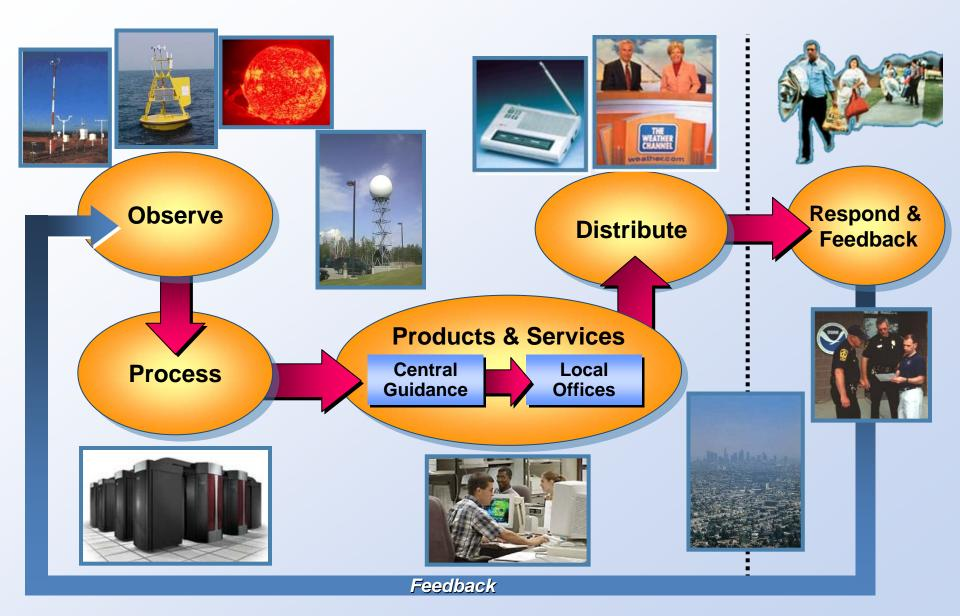







NWS Overview Budget





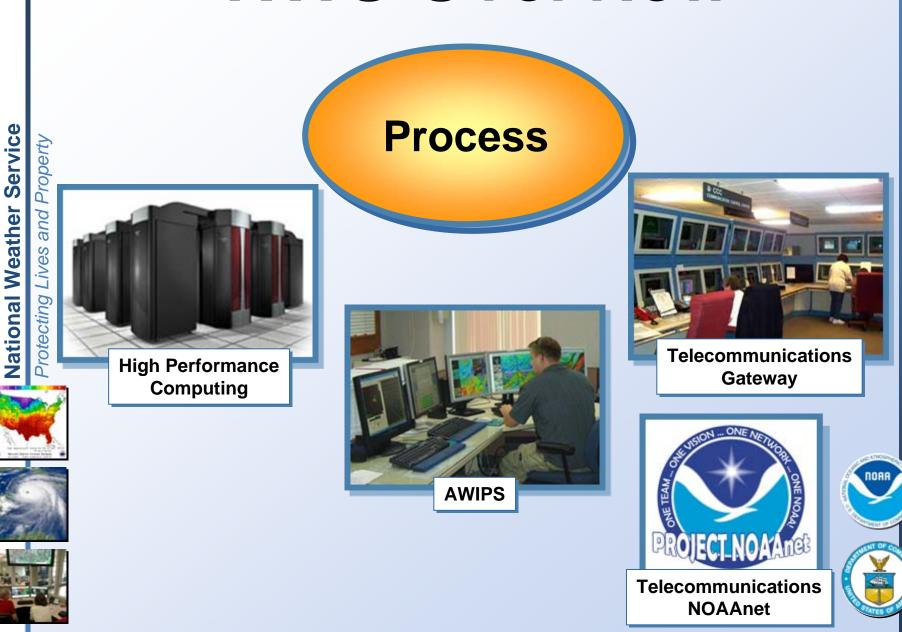


22

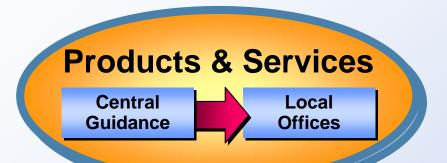


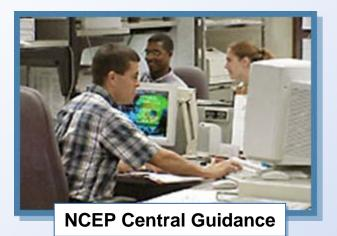






23









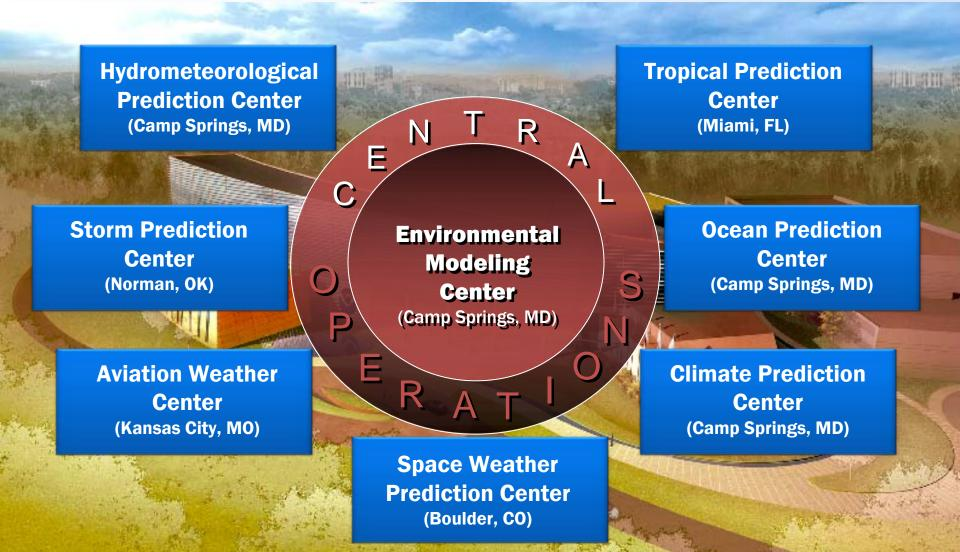
 National Weather Service

 Protecting Lives and Property





NWS Overview NCEP-Centralized National Guidance






National Weather Service

26

National Weather Service Protecting Lives and Property





NOAA Weather Radio All Hazards

an

Distribute

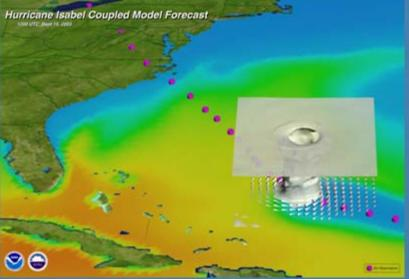




NWS Overview NWS Next

> Key 2009 Goal: Update **NWS Strategic Plan**

- > Respond to:
 - Anticipated **National needs**
 - One NOAA perspecti
 - Enterprise operation:
 - > Partnerships
- > Target date: >Fall 2009








NWS Overview NWS Next

Transformational Concepts

- Focusing on decision support services
- Delivering customer-centric information



Integrating and improving earth system models



Implementing next generation science and technology



Issues & Challenges

- > Hurricane Forecast Improvement Project
- Next Generation Air Transportation System
- Center Weather Service Units supporting FAA
- Water Resources
- > NWS infrastructure
 - Buoy recapitalization
- IT Security
 - Space Weather Prediction Center
- Radar coverage in Pacific Northwest

